## Southwest Kansas

7 MILES SOUTH OF GARDEN CITY / JUST OFF HWY, 83

**Finney County** 

GOOD WATER High G.P.M. Irrigation



# INFORMATION BOOKLET

AANDAUCTION PRODUCTIVE TILLABLE LAND

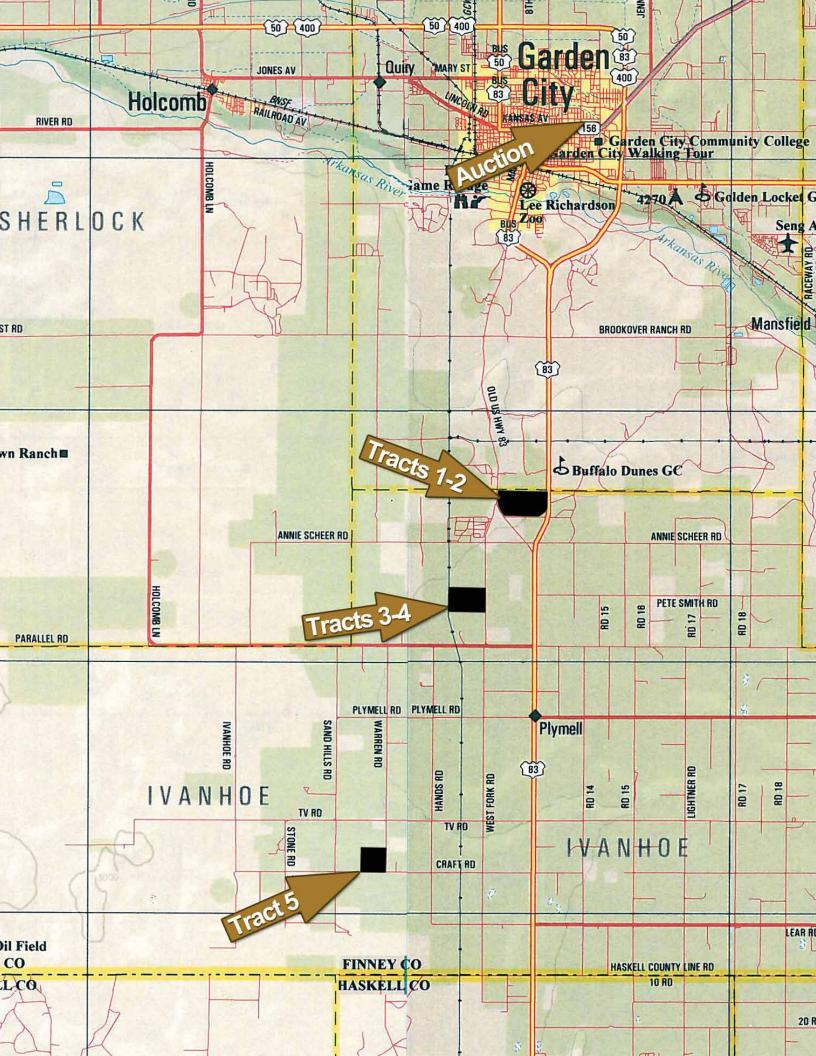


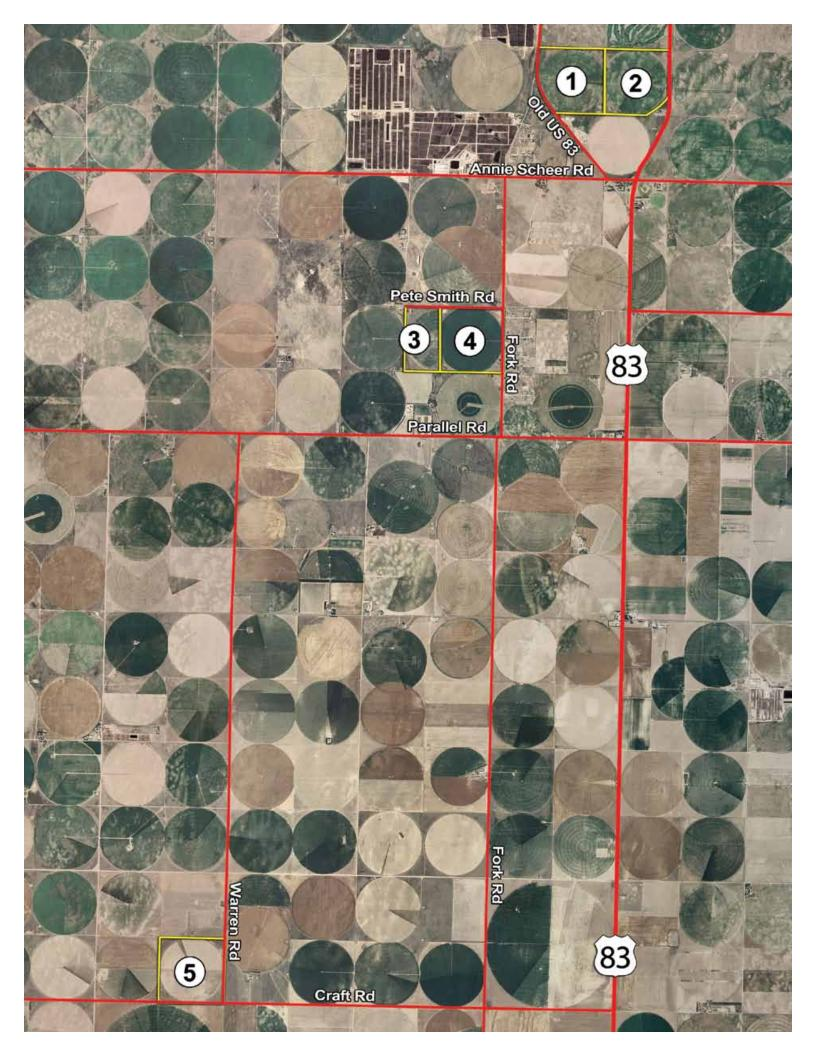
In Cooperation with TUN

call **800.451.2709** www.schraderauction.com

WEDNESDAY, DECEMBER 14 • 6PM

Auction Held at the Clarion Inn - Garden City, KS





## **FLOW TESTS**

Auction Tract	Total Ac.	Irrigated Ac.	Pivot	Power Unit	Meter Needle	Test Rate	RPM	PSI	Date	Comments	Location
1	151±	127±	'02 Valley 8000	Chevy 496	NA	675	1768	20	10/13/11	NO AIR	NW/4 19-25-32
2	151±	127±	'02 Valley 8000	Chevy 496	NA	760	1682	26	10/13/11	NO AIR	NE/4 19-25-32
3	80±	64±	'06 Valley 8000	Chevy 496	NA	362	1650	13	10/13/11	NO AIR	W/2, NW/4 36- 25-33
4	160±	129±	'96 Valley 6000	Chevy 496	NA	731	1646	19	10/13/11	NO AIR	E/2, NW/4 & W/2, NE/4 36- 25-33
5	157±	68±	Valley 8000	Isuzu A-6BGLQA	NA	208	1550	16	10/13/11	NO AIR	SE/4 21-26-33

Baker Irrigation, PO Box 247 Hugoton, KS 67951 620-544-8064

## **FSA INFORMATION**

	FSA INFORMATION											
Auction Tract	DCP Cropland	Base Acres	Corn Acres	Direct Yield	Soybean Acres	Direct Yield						
1	127.2	127.2	63.5	141	62.3	40						
2	127.2	127.2	63.4	141	62.2	40						
3	63.8	62.2	48.7	140	13.9	46						
4	129.4	126.3	98.9	140	27.0	46						
5	158.4	83.4	78.2	140	NA	NA						

### **TRACTS 1-2 FSA 156 EZ**

**FARM: 4549** 

U.S. Department of Agriculture

Farm Service Agency

Crop Year: 2012

Report ID: FSA-156EZ

Abbreviated 156 Farm Record

Page: 3 of 4

Prepared: 10/27/11 10:44 AM

Tract Number: 2191

Kansas

Finney

Description N 1/2 19-25-32

FAV/WR History

GRP 0.0

**BIA Range Unit Number:** 

HEL Status: HEL: conservation system is being actively applied

Wetland Status: Tract does not contain a wetland

WL Violations:

TTE TIOILLIONS:							
Farmland	Cropland	DCP Cropland	d	WBP	WRP/	EWP	CRP Cropland
306.9	251.4	251.4		0.0	0.6	0	0.0
State Conservation	Other Conservation	Effective DCP Crople	-	Double Cropped	NA	.P	MPL/FWP
0.0	0.0	251.4		0.0	0.0	0	0.0
Сгор	Base Acreage	Direct Yield	CC Yield	CRP Reduction	CRP Pending	CRP Yield	CCC-505 CRP Reduction
CORN	126.9	39	141	0.0	0.0	0	0.0
SOYBEANS	124.5	40	48	0.0	0.0	0	0.0
Total Base	Acres: 251.4						

Owners: GREG STONE Other Producers: None

ANGELA STONE

## **TRACTS 3-4 FSA 156 EZ**

FARM: 4549

U.S. Department of Agriculture

Prepared: 10/27/11 10:44 AM . Crop Year: 2012

Farm Service Agency Finney Abbreviated 156 Farm Record

Page: 1 of 4

Tract Number: 229

Report ID: FSA-156EZ

Kansas

Description NW1/4;W1/2NE1/4 36-25-33

FAV/WR History

**BIA Range Unit Number:** 

HEL Status: HEL: conservation system is being actively applied

Υ

Wetland Status: Tract does not contain a wetland

WL Violations:

Farmland	Cropiand	DCP Cropland		WBP	WRP/	EWP	CRP Cropland	GRP
237.9	193.2	193.2		0.0	0.	0	0.0	0.0
State Conservation C	Other Conservation	Effective DCP Cropla		Double Cropped	NA	<b>NP</b>	MPL/FWP	
0.0	0.0	193.2		0.0	0.	0	0.0	
Crop	Base Acreage	Direct Yield	CC Yield	CRP Reduction	CRP Pending	CRP Yield	CCC-505 CRP Reduction	
WHEAT	40.9	46	46	0.0	0.0	0	0.0	
CORN	147.6	140	140	0.0	0.0	0	0.0	
Total Base Acr	ne: 188 5							

Total Base Acres:

188.5

Owners: GREG STONE

ANGELA STONE

Other Producers: None

## TRACT 5 FSA 156 EZ

Kansas

U.S. Department of Agriculture

FARM: 4549, Prepared: 10/27/11 10:44 AM

Finney

Report ID: FSA-156EZ

Farm Service Agency Abbreviated 156 Farm Record Crop Year: 2012

Page: 2 of 4

Tract Number: 1297

Description N1/2SE1/4 21-26-33

FAV/WR History

BIA Range Unit Number:

Ν

Wetland Status: Tract does not contain a wetland

HEL Status: HEL: conservation system is being actively applied

WL Violations:

None

Farmland	Cropland	DCP Cropland		WBP	WRP/	EWP	CRP Cropland	GRP
78.6	78.6	78.6		0.0	0.0	0	0.0	0.0
State Conservation	Other Conservation	Effective DCP Croplan	d	Double Cropped	NA	.P	MPL/FWP	
0.0	0.0	78.6		0.0	0.	0	0.0	
Crop	Base Acreage	Direct Yield	CC Yield	CRP Reduction	CRP Pending	CRP Yield	CCC-505 CRP Reduction	
WHEAT	2.6	47	44	0.0	0.0	0	0.0	
CORN	39.1	140	187	0.0	0.0	. 0	0.0	
Total Base Ac	res: 41.7							

Owners: GREG STONE

Other Producers: None Tract Number: 7049

Description \$1/2 \$E1/4 21-26-33

FAV/WR History N

**BIA Range Unit Number:** 

HEL Status: HEL: conservation system is being actively applied

Wetland Status: Tract does not contain a wetland

W. Violations: None

WL Violations:	None								
Farmland	Crop	oland	DCP Cropland		WBP	WRP/	EWP	CRP Cropland	GRP
79.8	79	9.8	79.8		0.0	0.0	0	0.0	0.0
State Conservation		her rvation	Effective DCP Cropla		Double Cropped	NA	.P	MPL/FWP	
0.0	0	.0	79.8		0.0	0.0	0	0.0	
Crop		Base Acreage	Direct Yield	CC Yield	CRP Reduction	CRP Pending	CRP Yield	CCC-505 CRP Reduction	
WHEA	т	2.6	47	44	0.0	0.0	0	0.0	
ÇORN		39.1	140	187	0.0	0.0	0	0.0	
Total I	Base Acres:	41.7							

Owners: GREG STONE Other Producers: None



## SOIL MAPS





Maps provided by:

www.AgriDataInc.com



19-25S-32W **Finney County** Kansas

scale: 5273

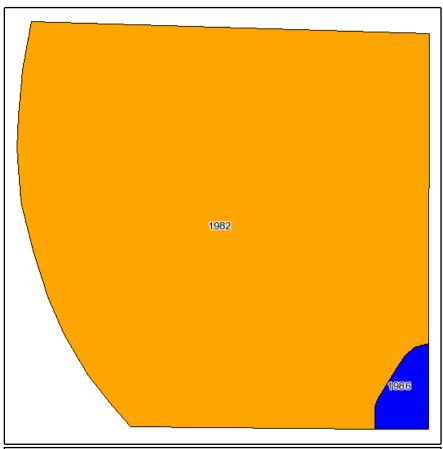


11/2/2011

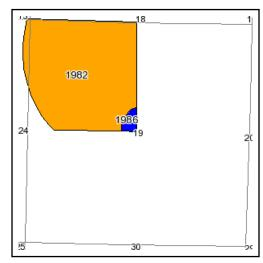
Field borders provided by Farm Service Agency as of 5/21/2008. Aerial photography provided by Aerial Photograpy Field Office.

## TRACT 1

#### Soils Map



Fsa borders provided by the Farm Service Agency as of May 23, 2008. Soils data provided by USDA and NRCS.



State: Kansas County: Finney

Location: 019-025S-032W

Township: Ivanhoe
Acres: 153.6
Date: 11/2/2011






Maps provided by:



©AgriData, Inc 2008 www.AgriDataInc.com

Code	Soil Description		Percent of field	Irr class Legend	-	Irr Class
1982	Valent fine sand, 5 to 20 percent slopes	150.2	97.8%		VIIe	Vle
1986	Valent-Vona loamy fine sands, 0 to 15 percent slopes	3.4	2.2%		Vle	IVe





Maps provided by:



©AgriData, Inc. 2011 www.AgriDataInc.com

19-25S-32W **Finney County** Kansas

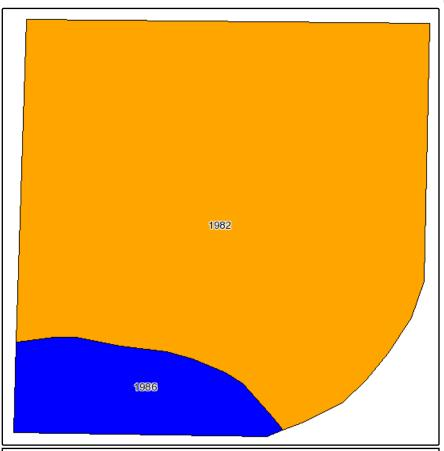
scale: 5047



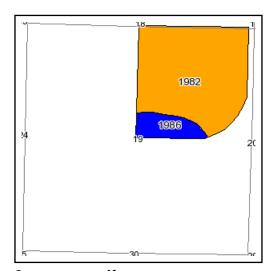
11/2/2011

## TRACT 2

#### Soils Map



Fsa borders provided by the Farm Service Agency as of May 23, 2008. Soils data provided by USDA and NRCS.



State: Kansas County: Finney

Location: 019-025S-032W

Township: Ivanhoe
Acres: 148.1
Date: 11/2/2011



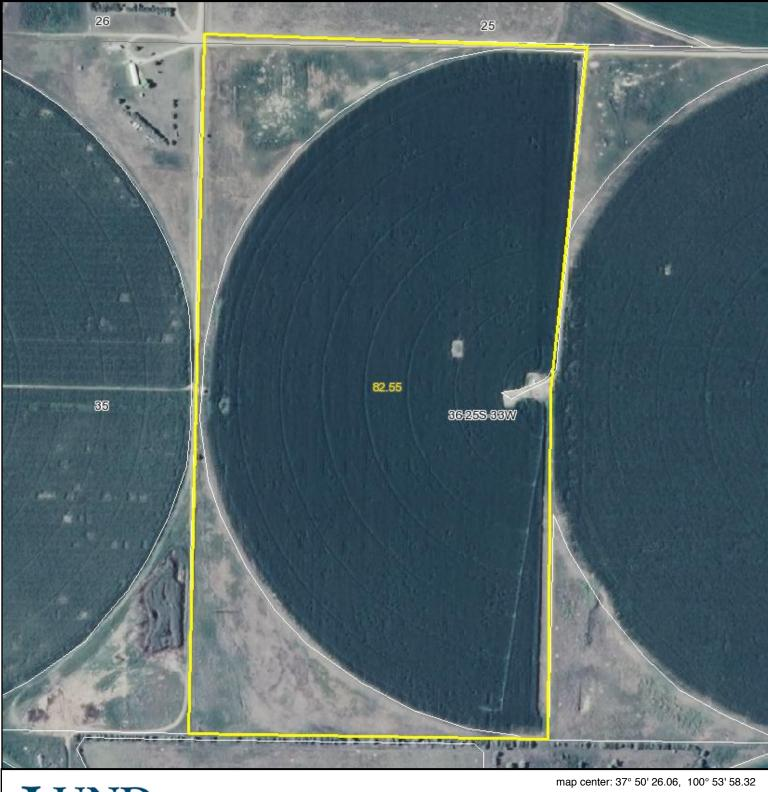


Maps provided by:

www.AgriDataInc.com



Code	Soil Description	Acres	Percent of field	Irr class Legend	Non-Irr Class	Irr Class
1982	Valent fine sand, 5 to 20 percent slopes	129.3	87.3%		VIIe	Vle
1986	Valent-Vona loamy fine sands, 0 to 15 percent slopes	18.8	12.7%		Vle	IVe





Maps provided by:




©AgriData, Inc. 2011 www.AgriDataInc.com 36-25S-33W Finney County Kansas scale: 5047




11/2/2011

## TRACT 3

#### Soils Map



Fsa borders provided by the Farm Service Agency as of May 23, 2008. Soils data provided by USDA and NRCS.



State: Kansas County: Finney

Location: 036-025S-033W

Township: Ivanhoe
Acres: 82.6
Date: 11/2/2011





Maps provided by:



©AgriData, Inc 2008 www.AgriDataInc.com

Code	Soil Description	Acres	Percent of field	Irr class Legend	1 -	Irr Class
1987	Vona loamy fine sand, 0 to 5 percent slopes	82.6	100.0%		IVe	IVe





Maps provided by:



www.AgriDataInc.com


36-25S-33W Finney County Kansas scale: 5047



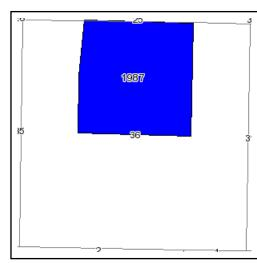
11/2/2011

## TRACT 4

#### Soils Map



Fsa borders provided by the Farm Service Agency as of May 23, 2008. Soils data provided by USDA and NRCS.



State: Kansas County: Finney

Location: 036-025S-033W

Township: Ivanhoe
Acres: 157
Date: 11/2/2011





Maps provided by:



Code	Soil Description	Acres	Percent of field	 Non-Irr Class	Irr Class
1987	Vona loamy fine sand, 0 to 5 percent slopes	157	100.0%	IVe	IVe





Maps provided by:



©AgriData, Inc. 2011 www.AgriDataInc.com

21-26S-33W **Finney County** Kansas

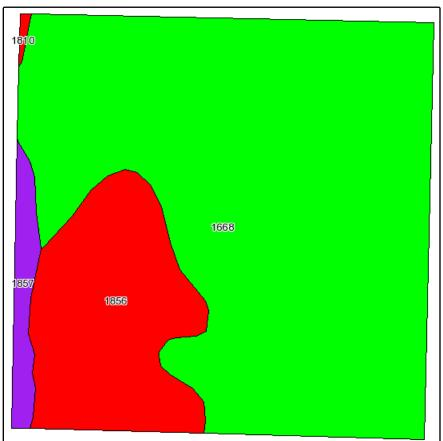
scale: 5382



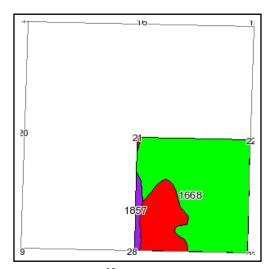
11/2/2011

## TRACT 5

#### Soils Map



Fsa borders provided by the Farm Service Agency as of May 23, 2008. Soils data provided by USDA and NRCS.



State: Kansas County: Finney

Location: 021-026S-033W

Township: Ivanhoe
Acres: 159.7
Date: 11/2/2011





Maps provided by:

www.AgriDataInc.com



Code	Soil Description	Acres	Percent of field	 Non-Irr Class	Irr Class
1668	Manter fine sandy loam, 1 to 3 percent slopes	121.9	76.3%	IIIe	IIIe
1856	Ulysses silt loam, 0 to 1 percent slopes	32.4	20.3%	IIc	1
1857	Ulysses silt loam, 1 to 3 percent slopes	5.1	3.2%	lle	lle
1810	Satanta loam, 0 to 1 percent slopes	0.3	0.2%	llc	I



# COUNTY PARCEL TAX SHEETS

Detail Information Page 1 of 2

These Links May Require Adobe Acrobat Reader, Click <u>here</u> to Download it.

<u>View Sketch --- View Valuation Notice --- Back to Search Page --- Home</u>

#### The Parcel Number for this Property is 028-304-19-0-00-002.01-0 Quick Ref ID: 14347

Owner(s) Name and Mailing Address

	0 11 11 (0) 11 a 11
Owner Name	STONE, GREGORY D & ANGELA L
Address	2043 KENSINGTON BLVD GARDEN CITY, KS 67846-8500

#### **Property Situs Address**

Address	00000 SEC 19 25-32, Garden City, KS 67846

**Land Based Classification System** 

Function	Farming / ranch land (no improvements)
Activity	Farming, plowing, tilling, harvesting, or related activities
Ownership	Private-fee simple
Site	Dev Site - crops, grazing etc - no structures

**General Property Information** 

Prop Class	Agricultural Use - A
Living Units	
Zoning	
Neighborhood	124
Tax Unit Group	125

#### **Property Factors**

Topography	Above Street - 2 Rolling - 4
Utilities	None - 8
Access	Semi Improved Road - 2
Fronting	Major Strip or CBD - 1
Location	Major Strip - 4
Parking Type	None - 0
Parking Quantity	None - 0
Parking Proximity	Far - 0
Parking Covered	
Parking Uncovered	

**Current Appraised Value** 

Class	Land	Building	Total
Agricultural Use - A	4,320	0	4,320
Total	4,320	0	4,320

#### **Tract Description**

S19, T25, R32W, ACRES 303.1, N2 EX SOUTHBEND RANCH ADD ALSO LESS RD R/W SECTION 19 TOWNSHIP 25 RANGE 32W

#### **Deed Information**

Book1	Page1	Book2	Page2	Book3	Page3	Book4	Page4
0287	0341	0287	0340	0286	0943	0260	0505

#### **Agricultural Land**

## **Tracts 1-2 County Parcel Sheets**

Detail Information Page 2 of 2

Ад Туре	Ag Acres	Soil Unit	Irr Type	Well Depth	Acre Feet	Acre Ft/Ac	Adj Code	Govt Prog	Base Rate	Adj Rate	Ag Value
Irrigated Land - IR	236.86	1982	С	400	357	1			10	11	2,610
Irrigated Land - IR	13.1	1986	С	400	357	1			80	90	1,180
Native Grass - NG	41.44	1982							10	10	410
Native Grass - NG	10.2	1986							10	10	100
Native Grass - NG	1.5	9994							10	10	20

#### **Ag Land Summary**

Dry Land Acres	0
Irrigated Acres	249.96
Native Grass Acres	53.14
Tame Grass Acres	0
Total Ag Acres	303.1
Total Ag Use Value	4,320
Total Ag Market Value	379,960

These Links May Require Adobe Acrobat Reader, Click <u>here</u> to Download it.

<u>View Sketch --- View Valuation Notice --- Back to Search Page --- Home</u>

Detail Information Page 1 of 2

These Links May Require Adobe Acrobat Reader, Click <u>here</u> to Download it.

<u>View Sketch --- View Valuation Notice --- Back to Search Page --- Home</u>

#### The Parcel Number for this Property is 028-317-36-0-00-002.00-0 Quick Ref ID: 14501

Owner(s) Name and Mailing Address

Owner Name	STONE, GREGORY D & ANGELA L
Address	2043 KENSINGTON BLVD GARDEN CITY, KS 67846-8500

#### **Property Situs Address**

Address	00000 SEC 36 25-33, Garden City, KS 67846

#### **Land Based Classification System**

Function	ming / ranch land (no improvements)		
Activity	Farming, plowing, tilling, harvesting, or related activities		
Ownership	Private-fee simple		
Site	Dev Site - crops, grazing etc - no structures		

#### **General Property Information**

Prop Class	Agricultural Use - A
Living Units	
Zoning	
Neighborhood	124
Tax Unit Group	125

#### **Property Factors**

Topography	Level - 1 Rolling - 4
Utilities	None - 8
Access	Dirt Road - 3
Fronting	Secondary Street - 3
Location	Neighborhood or Spot - 6
Parking Type	None - 0
Parking Quantity	None - 0
Parking Proximity	Far - 0
Parking Covered	
Parking Uncovered	

#### **Current Appraised Value**

Class	Land	Building	Total
Agricultural Use - A	42,950	0	42,950
Total	42,950	0	42,950

#### **Tract Description**

S36, T25, R33W, ACRES 240.8, NW4 & W2 NE4 LESS RD R/W SECTION 36 TOWNSHIP 25 RANGE 33W

#### **Deed Information**

Book1	Page1	Book2	Page2	Book3	Page3	Book4	Page4
0292	<u>0273</u>	0292	<u>0272</u>	0272	<u>0035</u>	0267	<u>0433</u>

#### **Agricultural Land**

## **Tracts 1-2 Tax Detail Sheets**

Finney County: Tax Roll Search - Statement Details

Page 1 of 1

**Tax Year: 2010** 

**Stmt:** 24116 **Type:** REAL ESTATE **Parcel ID:** 028-304-19-0-00-002.01-0-00

**Legal Description:** 

 $\ensuremath{\mathsf{N2}}$  EX SOUTHBEND RANCH ADD ALSO

LESS RD R/W

**Property Address:** 

SEC 19 25-32 IVANHOE 67846

T/U: 125 - I 457 City/Twp: IVANHOE Sub Div: RURAL NON-PLATTED USD: 457

Levy: 108.508 Sec: 19 Twp: 25 Rng: 32W Lot: Blk:

 General Tax:
 \$116.86
 Owner Information:

 Specials:
 50.40
 STONE GREGORY D & ANGELA L

 Total Tax:
 182.66
 2043 KENSINGTON BLVD GARDEN CITY KS 67846-8500

 Rec To-Dt:
 182.66

 Balance:
 0.00

 Int-To-Dt (As of 10/13/2011):
 0.00

 Fees:
 0.00

**Total Due:** \$0.00

#### **Receipt Information**

Type	Receipt Number	Date	Tax	Int/Fee
CUR *	04 3101	12/06/2010	182.66	0.00

#### **Additional Years Statements**

T	ax Year	Stmt #	Redemption #	Owner Name	<b>Taxpayer Name</b>	<b>Total Due</b>
21	009	24093		STONE GREGORY D &		\$0.00
	008	1511		BATCHELDER ROGER L &		\$0.00
2	007	1622		BATCHELDER ROGER L &		\$0.00
2	<u> </u>	1695		BATCHELDER ROGER L &		\$0.00
2	005	1637		BATCHELDER ROGER L &		\$0.00
2	<u>004</u>	1789		BATCHELDER ROGER L &		\$0.00

## **Tracts 3-4 County Parcel Sheets**

Detail Information Page 2 of 2

Ag Type	Ag Acres	Soil Unit	Irr Type	Well Depth	Acre Feet	Acre Ft/Ac	Adj Code	Govt Prog	Base Rate	Adj Rate	Ag Value
Irrigated Land - IR	127.7	1987	С	300	306	2			188	220	28,090
Irrigated Land - IR	67.6	1987	С	300	249	1			188	207	13,990
Dry Land - DR	16.1	1987							19	19	310
Dry Land - DR	29.3	1987							19	19	560

Ag Land	Summary
---------	---------

7.9	
Dry Land Acres	45.4
Irrigated Acres	195.3
Native Grass Acres	0
Tame Grass Acres	0
Total Ag Acres	240.7
Total Ag Use Value	42,950
Total Ag Market Value	347,430

These Links May Require Adobe Acrobat Reader, Click <u>here</u> to Download it.

<u>View Sketch --- View Valuation Notice --- Back to Search Page --- Home</u>

Detail Information Page 1 of 2

These Links May Require Adobe Acrobat Reader, Click <u>here</u> to Download it.

<u>View Sketch</u> --- <u>View Valuation Notice</u> --- <u>Back to Search Page</u> --- <u>Home</u>

#### The Parcel Number for this Property is 028-345-21-0-00-004.00-0 Quick Ref ID: 14769

Owner(s) Name and Mailing Address

Owner Name	STONE, GREGORY D
Address	2043 KENSINGTON BLVD GARDEN CITY, KS 67846-8500

#### **Property Situs Address**

-	Address	00000 SEC 21 26-33, Garden City, KS 67846

#### **Land Based Classification System**

Function	arming / ranch land (no improvements)	
Activity	Farming, plowing, tilling, harvesting, or related activities	
Ownership	Private-fee simple	
Site	Dev Site - crops, grazing etc - no structures	

#### **General Property Information**

Prop Class	Agricultural Use - A
Living Units	
Zoning	
Neighborhood	124
Tax Unit Group	125

#### **Property Factors**

Topography	Level - 1
Utilities	None - 8
Access	Dirt Road - 3
Fronting	Secondary Street - 3
Location	Neighborhood or Spot - 6
Parking Type	None - 0
Parking Quantity	None - 0
Parking Proximity	Far - 0
Parking Covered	
Parking Uncovered	

#### **Current Appraised Value**

Class	Land	Building	Total
Agricultural Use - A	19,960	0	19,960
Total	19,960	0	19,960

#### **Tract Description**

S21, T26, R33W, ACRES 157.2, SE4 LESS RD R/W SECTION 21 TOWNSHIP 26 RANGE 33W

#### **Deed Information**

Book1	Page1	Book2	Page2	Book3	Page3	Book4	Page4
0084	0892	0073	0857	0054	0423	0184	0293

#### **Agricultural Land**

## **Tracts 3-4 Tax Detail Sheets**

Finney County: Tax Roll Search - Statement Details

Page 1 of 1

Tax Year: 2010

Stmt: 24109 Type: REAL ESTATE Parcel ID: 028-317-36-0-00-002.00-0-00

**Legal Description:** 

NW4 & W2 NE4 LESS RD R/W

**Property Address:** 

SEC 36 25-33 IVANHOE 67846

T/U: 125 - I 457 City/Twp: IVANHOE Sub Div: RURAL NON-PLATTED USD: 457

Levy: 108.508 Sec: 36 Twp: 25 Rng: 33W Lot: Blk:

**General Tax:** \$1,082.69 **Specials:** 40.80 **Total Tax:** 1,135.53 **Rec To-Dt:** 1,135.53 **Balance:** 0.00 Int-To-Dt (As of 0.00 10/13/2011): Fees: 0.00 \$0.00 **Total Due:** 

**Owner Information:** 

STONE GREG & ANGELA 2043 KENSINGTON BLVD GARDEN CITY KS 67846-8500

#### **Receipt Information**

Type	Receipt Number	Date	Tax	Int/Fee
CUR *	04 3095	12/06/2010	1,135.53	0.00

#### **Additional Years Statements**

Tax Year	Stmt #	${\bf Redemption}\ \#$	Owner 1	Name	Taxpayer Name	<b>Total Due</b>
2000	10778		HINEC	FARMS /		\$0.00
<u>2009</u> <u>2008</u>	10801			FARMS /		\$0.00
2007	12053		HINES	FARMS /		\$0.00
<u>2006</u>	12468		HINES !	FARMS /		\$0.00
<u>2005</u>	28013		WESTE	RN STATE BANK		\$0.00
<u>2004</u>	10402		GIGOT	GERALD W		\$0.00
<u>2003</u>	10167		GIGOT	GERALD W		\$0.00

## **Tract 5 County Parcel Sheets**

Detail Information Page 2 of 2

Ag Type	Ag Acres	Soil Unit	Irr Type	Well Depth	Acre Feet	Acre Ft/Ac	Adj Code	Govt Prog	Base Rate	Adj Rate	Ag Value
Dry Land - DR	82.81	1668				0			44	44	3,640
Dry Land - DR	0.17	1810				0			74	74	10
Dry Land - DR	9.3	1856				0			47	47	440
Dry Land - DR	3.52	1857				0			44	44	150
Irrigated Land - IR	37.3	1668	С	300	109	2			212	252	9,400
Irrigated Land - IR	22.77	1856	С	300	109	2			221	263	5,990
Irrigated Land - IR	1.29	1857	С	300	109	2			212	252	330

#### **Ag Land Summary**

Dry Land Acres	95.8
Irrigated Acres	61.36
Native Grass Acres	0
Tame Grass Acres	0
Total Ag Acres	157.16
Total Ag Use Value	19,960
Total Ag Market Value	215,260

These Links May Require Adobe Acrobat Reader, Click <u>here</u> to Download it.

<u>View Sketch --- View Valuation Notice --- Back to Search Page --- Home</u>

## **Tract 5 Tax Detail Sheets**

Finney County: Tax Roll Search - Statement Details

Page 1 of 1

Tax Year: 2010

Stmt: 24112 Type: REAL ESTATE Parcel ID: 028-345-21-0-00-00-004.00-0-00

**Legal Description:** SE4 LESS RD R/W

**Property Address:** 

SEC 21 26-33 IVANHOE 67846

**General Tax:** 

T/U: 125 - I 457 City/Twp: IVANHOE Sub Div: RURAL NON-PLATTED USD: 457

Levy: 108.508 Sec: 21 Twp: 26 Rng: 33W Lot: Blk:

\$912.44

 Specials:
 10.90

 Total Tax:
 931.20

 Rec To-Dt:
 931.20

Balance: 0.00
Int-To-Dt (As of 10/13/2011): 0.00
Fees: 0.00

Total Due: \$0.00

Owner Information:

STONE GREGORY D 2043 KENSINGTON BLVD GARDEN CITY KS 67846-8500

#### **Receipt Information**

Type	Receipt Number	Date	Tax	Int/Fee
CUR *	04 3098	12/06/2010	931.20	0.00

#### **Additional Years Statements**

Tax Year	Stmt #	Redemption #	Owner Name	<b>Taxpayer Name</b>	<b>Total Due</b>
<u>2009</u>	24089		STONE GREGORY D		\$0.00
<u>2008</u>	23881		STONE GREGORY D		\$0.00
<u>2007</u>	25669		STONE GREGORY D		\$0.00
<u>2006</u>	26086		STONE GREGORY D		\$0.00
<u>2005</u>	25679		STONE GREGORY D		\$0.00
<u>2004</u>	25770		STONE GREGORY D		\$0.00
2003	25256		STONE GREGORY D		\$0.00



# IRRIGATION WELLS & WATER INFORMATION

## **Tract 1 Well Information**

KGS--Water Wells Query Answer--Specific Water Well Detail

Page 1 of 2





Specific Water Well Detail

#### Well T25S, R32W, Sec. 19, NW SW SW, Action: Constructed

<b>Location Info</b>						
County: Finney	County: Finney Location: T25S, R32W, Sec. 19, NW SW SW					
Owner: Gigot, Dean	Status: Cons	truc	eted			
<b>Directions:</b> 6.5 S of Garder	n City on Hwy	83,	.25 W, S into field			
<b>Longitude:</b> -100.8821025	<b>Longitude:</b> -100.8821025 <b>Latitude</b> : 37.8614735					
Longitude and latitude calcusection-quarter calls. Only g						
View well on interactive m						
display an interactive map of	of this well and	its	neighbors.			
General Info						
Well Depth: 510 ft.		Ele	vation: ft.			
Static Water Level: 125 ft.		We	ll Use: Irrigation			
Est. Yield: gpm.		Oth	ner ID:			
Driller Info						
<b>Driller:</b> Minter-Wilson Dri	Driller: Minter-Wilson Drig. Co., Inc.   License #: 208					
<b>Comp. Date:</b> 30-Apr-1980		I	<b>DWR Applic. #:</b> 30156			
Scanned Form						
View form(s) on screen	Dov	vnlo	oad scan(s)			
The file you download contains one or more TIFF images compressed into a ZIP archive. Your browser may be already set up to decompress these files. Commercial software to perform this is available from <a href="PKWARE">PKWARE</a> , Inc., the company that invented the format. A web page from a group of people creating shareware or public domain software is available at <a href="Info-ZIP">Info-ZIP</a> . The TIFFs are 300 dpi archival-quality scans of the WWC5 forms and can be viewed by software like Corel PhotoPaint or Adobe PhotoShop.						
Chemical Sample Submitt	Chemical Sample Submitted?: N					
Casing Info						
Casing Type:						
<b>Diam:</b> 0 in. to 0 ft.						
Diam: 0 in. to 0 ft.						
Diam: 0 in. to 0 ft.						
Grout Info						
Grout used: other						
From: 0 to 0 ft.						
From: 0 to 0 ft.						

## **Tract 1 Well Information**

KGS--Water Wells Query Answer--Specific Water Well Detail

D	$\sim$	- C	$\sim$
Page	2	OI	2

From: 0 to 0 ft.					
Contamination Info					
Contamination type: none					
Direction:	Distance: 0				
Screen and Perforation Info					
Screen Type: OTHER	Screen Openings: OTHER				
<b>From:</b> 290 ft. to 300 ft.	<b>From:</b> 350 ft. to 360 ft.				
<b>From:</b> 470 ft. to 490 ft.	<b>From:</b> 0 ft. to 0 ft.				
Lithologic Log					
(log data not edited or checked by the	1				
From: 0 ft. to 1 ft.	Type: CLAY				
From: 1 ft. to 22 ft.	Type: FINE SAND				
From: 22 ft. to 55 ft.	Type: SANDY CLAY				
<b>From:</b> 55 ft. <b>to</b> 142 ft.	Type: GRAVEL				
<b>From:</b> 142 ft. <b>to</b> 166 ft.	Type: CLAY				
<b>From:</b> 166 ft. <b>to</b> 177 ft.	Type: SAND & GRAVEL				
<b>From:</b> 177 ft. <b>to</b> 191 ft.	Type: SANDY CLAY				
<b>From:</b> 191 ft. <b>to</b> 235 ft.	Type: SAND & GRAVEL				
<b>From:</b> 235 ft. <b>to</b> 240 ft.	Type: CLAY				
<b>From:</b> 240 ft. <b>to</b> 256 ft.	Type: SAND				
From: 256 ft. to 272 ft.	Type: SANDY CLAY				
From: 272 ft. to 304 ft.	Type: SAND & GRAVEL				
From: 304 ft. to 320 ft.	Type: SANDY CLAY				
From: 320 ft. to 333 ft.	Type: SAND & GRAVEL				
<b>From:</b> 333 ft. <b>to</b> 341 ft.	Type: SANDY CLAY				
<b>From:</b> 341 ft. <b>to</b> 347 ft.	Type: SAND				
From: 347 ft. to 352 ft.	Type: SANDY CLAY				
From: 352 ft. to 366 ft.	Type: SAND & GRAVEL				
From: 366 ft. to 383 ft.	Type: SANDY CLAY				
From: 383 ft. to 391 ft.	Type: SAND				
From: 391 ft. to 403 ft.	Type: CLAY				
From: 403 ft. to 409 ft.	Type: SAND				
From: 409 ft. to 429 ft.	Type: SAND & GRAVEL				
From: 429 ft. to 460 ft.	Type: SANDY CLAY				
From: 460 ft. to 488 ft.	Type: SAND & GRAVEL				
From: 488 ft. to 515 ft.	Type: SHALE				

Kansas Geological Survey Comments to webadmin@kgs.ku.edu URL=http://www.kgs.ku.edu/Magellan/WaterWell/index.html Display Programs Updated July 29, 2004 Data added continuously.

## Tract 1 WIMAS Water Right Info. Sheet

WIMAS Water Right Information Sheet

Page 1 of 1









**WIMAS Water Right Information Sheet** 

Water Right Information represents conditions as of 10/10/2011.

Information shown on this page depends on a water right's selected **Type(s)** of **Use** and point of diversion, **PD(s)**. If there are multiple uses and/or multiple points of diversion, the page will update details, quantity and rate, and reported water use depending on which entry is selected from those list boxes.

Because water rights can overlap both in points of diversion and places of use (which in turn can affect the authorized quantities and rate) AND water usage is often aggregated into a single report, you cannot determine if a water right has reported more water use than authorized from this page only.

Water Right Location Map					
Water Right: 20238 - 00 1 Type(s) of Use: IRR - 2 PD(s): 19-25S-32W 1					
Link to the Kansas Geological Survey Website: Search WWC5 Search Wizard					
Water Right Details					
Source: G Right Type: A Total Acres Authorized: 252 Net Acres Authorized: 252 Use of Water Active: Y					
Water Right Status: NK Place(s) of Use: 19-25S-32W SE NE (active) Total Acres: 31.5, Net Acres: 31.5					
Priority Date: 02/23/1973 Action Trail: 02/23/1973- PENDING INITIAL REVIEW -					
Point of Diversion Details					
Pd Active: Y Feet North: 3960 Feet West: 3980 Qualifiers: NC NW County: FINNEY					
GMD Num: 3 Number of Wells: 1 Subbasin: ARKANSAS RIVER Stream Number:					
Special Use Area(s): Comment: NC NW					
Authorized Quantity & Rate					
Quantity Stored By: Point of Diversion Authorized Quantity (AF): 252 Net Quantity (AF): 252					
Rate Stored By: Point of Diversion Authorized Rate (GPM): 795 Net Rate (GPM): 795					
Reported Water Use Graph Water Use History					
Water Use Year(s): 2009 Total Water Used (AF): 249.00 Acres Irrigated: 125					
Water Use Reported on Right Num: Reel Number: 62 Blip Number: 1580					
Metered Quantity: 249 Meter Unit: 2 Depth to Water: Depth of Well:					
Beginning Meter Reading: 525 Ending Meter Reading: 774					
System Type: 4 Hours Pumped: Pump Rate: 650 Date of Measurement:					
Date Report Received: 03/04/2010 Chemigation Indicator: Water Use Code: A Crop Code: 1					
Current Water Use Correspondent(s): GREGORY D & ANGELA L STONE					
Print ASCII Report					



Disclaimer

For information on the WRIS/WIMAS database, please contact <u>Jim Bagley</u>. For water right related questions, please contact <u>Ken Kopp</u>. For web page or internet based comments, please contact <u>webadmin@kgs.ku.edu</u>. WIMAS Program updated October, 2005. Data updated daily.



## **Tract 1 WWC5 Form**

KGS--Water Wells Query Answer--Scan of WWC5 Form

Page 1 of 2



Water Well Database Query

Scan of WWC5 Form

LOCATION OF WATER WEL					
Jacobinent of Ministry Men			Section Number	Township Number	Range Number
County: Finney	NW	1/4 SW 1/4 SW	19	T 25 S	R 32 E
on Hiway 83 - 4 Wee	st - South i		Reet address of well if	located within city?	
WATER WELL OWNER:	Dean Gigot				
RR#, St. Address, Box # :	River Terr	ace Dr.			e, Division of Water Resources
City, State, ZIP Code :	Garden Cit	y, KS 67846		Application Numbe	
DEPTH OF COMPLETED V	WELL510	ft. Bore Hole Diameter 2	6 in. to 51	0ft., and	in. to ft.
Well Water to be used as:	5 Public	water supply	8 Air conditioning	11 Injection w	rell
1 Domestic 3 Feedlot	6 Oil field	f water supply	9 Dewatering	12 Other (Spe	ecify below)
2 migation 4 Industrial		and garden only	10 Observation well		
Well's static water level 125	Approx <sub>R bek</sub>	ow land surface measured on .	Decemberm		. day 1977 year
Pump Test Data Est. Yield gr		was ft. after .		hours pumping	gpm gpm
TYPE OF BLANK CASING	USED:	5 Wrought iron	8 Concrete tile		gpm ued Clamped
□ Steel 3	RMP (SR)	6 Asbestos-Cement	9 Other (specify below	v) W	elded X
2 PVC 4	ABS	7 Fiberglass		Th	readed
Blank casing dia 16	in. to	510 ft., Dia	in. to	ft., Dia	in. to ft.
Casing height above land surfa	ice12	in., weight	36.4lbs	./ft. Wall thickness or gaug	e No
TYPE OF SCREEN OR PERF			7 PVC	10 Asbestos-ce	
	Stainless steel	5 Fiberglass	8 RMP (SR)	11 Other (spec	ify)
2 Brass	alvanized steel	6 Concrete tile	9 ABS	12 None used	(open hole)
Screen or Perforation Opening			d wrapped	8 Saw cut	11 None (open hole)
1 Continuous slot	3Mill slot	6 Wire w		9 Drilled holes	
2 Louvered shutter	4 Key punche			10 Other (specify)	
Screen-Perforation Dia 16		510. ft., Dia			
Screen-Perforated Intervals:	From Perf. 20	0-290 ftxto .Screen . 2	90-300 ft. From:	Perf . 300-320 flats	Screen 320-330 ft.
	From Perf. 33	30-350 ftxto Screen 3	50-360 . ftxxxxx	Perf .360-370	Perf. 410-470
Gravel Pack Intervals:	From 1	.0ft. to	10 ft., XXXX	Screen 470-490mm	Perf . 490-510 ft
D. C.	From	ft. to	ft., From	ft. to	ft.
T					
51 GROUT MATERIAL:	1 Neat cement	2. Cement grout	3 Bentonite 4	Other	
GROUT MATERIAL:	1 Neat cement	Cement grout		Other	
Grouted Intervals: From (	D ft. to	10 ft., From		ft., From	
Grouted Intervals: From	D ft. to possible contamina	10 ft., From	ft. to 10 Fuel	storage 14	ft. toft. Abandoned water well
Grouted Intervals: From	D ft. to possible contamina 4 Cess pool	10	ft. to 10 Fuel on 11 Fertil	storage 14	ft. toft. Abandoned water well Oil well/Gas well
Grouted Intervals: From	D ft. to possible contamina 4 Cess pool 5 Seepage pit	10tt., Fromation: 7 Sewage lagor 8 Feed yard 9 Livestock pee	ft. to	storage 14 izer storage 15 ticide storage 16 rtight sewer lines Center	ft. toft. Abandoned water well Oil well/Gas well Other (specify below)
Grouted Intervals: From	D ft. to possible contamina 4 Cess pool 5 Seepage pit	10tt., Fromation: 7 Sewage lagor 8 Feed yard 9 Livestock pee	ft. to	storage 14 izer storage 15 ticide storage 16 rtight sewer lines Center	ft. toft. Abandoned water well Oil well/Gas well Other (specify below)
Grouted Intervals: From	D ft. to possible contamina 4 Cess pool 5 Seepage pit 6 Pit privy		n	th. From	ft. tot. Abandoned water well Oil well/Gas well Other (specify below) of & Section N/A No X
Grouted Intervals: From	Dft. to possible contamina 4 Cess pool 5 Seepage pit 6 Pit privy sample submitted	10	n ft. to	th, From storage 14 izer storage 15 idicide storage 16 idicide storage 16 idight sewer lines Center Well Disinfected? Yes	ft. toft. Abandoned water well Oil well/Gas well Other (specify below) r. of X Section N/A No X
Grouted Intervals: From	D	10	ft. to	th, From storage 14 izer storage 15 idicide storage 16 idicide storage 16 idight sewer lines Center Well Disinfected? Yes	ft. to ft. Abandoned water well Oil well/Gas well Other (specify below) r. of X Section N/A. No X If yes, date sample
Grouted Intervals: From	D ft. to possible contamina 4 Cess pool 5 Seepage pit 6 Pit privy	10 ft. From  7 Sewage lagor 8 Feed yard 9 Livestock pen How many feet to Department? Yes	ft. to 10 Fuel on 11 Feel on 11 Feel on 12 Insects is 13 Water	fit. From storage 14 izer storage 15 izer storage 15 izer storage 16 izer storage 16 izer storage 16 izer sewer lines Center Well Disinfected? Yes	f. to ft. Abandoned water well Oil well/Gas well Other (specify below) of & Section N/A No X If yes, date sample No Volts
Grouted Intervals: From	Dft. to possible contamina 4 Cess pool 5 Seepage pit 6 Pit privy sample submitted	10	ft. to 10 Fuel on 11 Fersion 12 Insection 13 Water No	th, From storage 14 (zer storage 15 (des storage 15 (des storage 16 (des stora	ft. to ft. Abandoned water well Oil well/Gas well Other (specify below) r. of & Section N/A No X If yes, date sample No Volts gal./min.
Grouted Intervals: From	Dft. to possible contamina 4 Cess pool 5 Seepage pit 6 Pit privy sample submitted	10	ft. to 10 Fuel on 11 Fersion 12 Insection 13 Water No	th, From storage 14 (zer storage 15 (des storage 15 (des storage 16 (des stora	ft. to ft. Abandoned water well Oil well/Gas well Other (specify below) r. of & Section N/A No X If yes, date sample No Volts gal./min.
Grouted Intervals: From	D. ft. to possible contamina 4 Cess pool 5 Seepage pit 6 Pit privy sample submittedmonthmonthmosthmosthmosthmosthmosthmosthmosthmosthmosthmosthmosthmosthmosth	10	ft. to 10 Fuel on 11 Fertil 12 Insection 13 Water 13 Water 10 Year: Pump Installe Model No	fit. From 14 storage 14 storage 15 storage 15 storage 15 storage 16 storage 16 storage 16 storage 17 storage 17 storage 18 storage 1	ft. to ft. Abandoned water well coll well/Gas well Cother (specify below) r. of & Section N/A.  No X  If yes, date sample No your gall/min. tating 6 Other under my jurisdiction and was
Grouted Intervals: From	Dft. to possible contamina 4 Cess pool 5 Seepage pit 6 Pit privy sample submittedmonthmonth	10	ft. to 10 Fuel on 11 Fertil 12 Insection 13 Water No	fit. From 14 storage 15 storage 15 storage 15 storage 15 storage 16 storage 16 storage 16 storage 16 storage 17 storage 17 storage 18 storage 1	f. to ft. Abandoned water well Other (Ispacify below) r. of & Section N/A. No X If yes, date sample No Volts. gall/min. ating 6 Other under my jurisdiction and was
Grouted Intervals: From	D	10	ft. to 10 Fuel on 11 Fersil 12 Insection 13 Water 13 Water 10 Wate	fit. From storage 14 izer storage 15 icide storage 16 irtight sewer lines Center Well Disinfected? Yes. X HP  irrifugal 5 Reciproca onstructed, or (3) plugged 1980 io. 208	fit to ft. Abandoned water well Oil well(Gas well Other (specify below) of X Section N/A No X if yes, date sample No Volts gal.imin. ating 6 Other under my jurisdiction and was year
Grouted Intervals: From	D. ft. to possible contamina 4 Cess pool 5 Seepage pit 6 Pit privy sample submitted month ame. Custon Submersible DOWNER'S CERT 1.	10. ft. From  7 Sewage lagor 8 Feed yard 9 Livestock pen How many feet to Department? Yes day ner's Pump ft.  2)Turbine  IFICATION: This water well wa month ge and belief. Kansas Water w December	ft. to  10 Fuel on 11 Fersie 12 Insection 13 Water N. Water Nouse Pump Install Model No. Pumps Capacity rated at 3 Jets 4 Ceru as Donstructed, (2) rec. day eli Contractor's License N onth	ift. From storage 14 izer storage 15 izer storage 15 iticide storage 16 itight sewer lines Center Well Disinfected? Yes X d? Yes X HP  irifugal 5 Reciprocur onstructed, or (3) plugged 1980  1980  day 1980	f. to ft. Abandoned water well Other (Ispacify below) r. of & Section N/A. No X If yes, date sample No Volts. gall/min. ating 6 Other under my jurisdiction and was
Grouted Intervals: From	D	7 Sewage lagor 8 Feed yard 9 Livestock pen How many feet to Department? Yes day ner's Pump ft.  2 Turbine IFICATION: This water well will month 30 ge and belief. Kansas Water W December Co., Inc. b	ft. to  10 Fuel on 11 Fertil 12 Insection 13 Water 13 Water 13 Water 14 Water N 15 Year: Pump Install Model No. Pumps Capacity rated at 3 Jets 4 Cem as 5 Oonstructed, (2) recommended to the section of	fit. From storage 14 storage 15 storage 15 sticide storage 16 sticide storage 17 sticide	fit to ft. Abandoned water well Oil well(Gas well Other (specify below) of X Section N/A No X if yes, date sample No Volts gal.imin. ating 6 Other under my jurisdiction and was year
Grouted Intervals: From	D. ft. to possible contamina 4 Cess pool 5 Seepage pit 6 Pit privy sample submittedmonth	7 Sewage lagor 8 Feed yard 9 Livestock pen How many feet to Department? Yes day ner's Pump ft.  2 Turbine IFICATION: This water well will month 30 ge and belief. Kansas Water W December Co., Inc.	ft. to  10 Fuel on 11 Fertil 12 Insection 13 Water 13 Water 13 Water 14 Water N 15 Year: Pump Install Model No. Pumps Capacity rated at 3 Jets 4 Cem as 5 Oonstructed, (2) recommended to the section of	fit. From  titorage 14 izer storage 15 fiticide storage 16 fiticide storage 17 fiticide 17 fit	ft. to ft. Abandoned water well in the coll well-Gas well in the collection of t
Accuted Intervals: From	D. ft. to possible contamina 4 Cess pool 5 Seepage pit 6 Pit privy sample submittedmonth	7 Sewage lagor 8 Feed yard 9 Livestock pen How many feet to Department? Yes day ner's Pump ft.  2 Turbine IFICATION: This water well will month 30 ge and belief. Kansas Water W December Co., Inc. b	ft. to  10 Fuel on 11 Fertil 12 Insection 13 Water 13 Water 13 Water 14 Water N 15 Year: Pump Install Model No. Pumps Capacity rated at 3 Jets 4 Cem as 5 Oonstructed, (2) recommended to the section of	fit. From storage 14 storage 15 storage 15 sticide storage 16 sticide storage 17 sticide	ft. to ft. Abandoned water well in the coll well-Gas well in the collection of t
What is the nearest source of  1 Septic tank 2 Sewer lines 3 Lateral lines Direction from well Was a chemical/bacteriological was submitted 1 Yes: Pump Manufacturer's n Depth of Pump Intake Type of pump:  1 CONTRACTOR'S OR LAN! Completed on April and this record is true to the b This Water Well Record was oname of Minter Wils.	D. ft. to possible contamina 4 Cess pool 5 Seepage pit 6 Pit privy sample submittedmonth	7 Sewage lagor 8 Feed yard 9 Livestock pen How many feet to Department? Yes day ner's Pump ft.  2 Turbine IFICATION: This water well will month 30 ge and belief. Kansas Water W December Co., Inc. b	ft. to  10 Fuel on 11 Fertil 12 Insection 13 Water 13 Water 13 Water 14 Water N 15 Year: Pump Install Model No. Pumps Capacity rated at 3 Jets 4 Cem as 5 Oonstructed, (2) recommended to the section of	fit. From storage 14 storage 15 storage 15 sticide storage 16 sticide storage 17 sticide	ft. to ft. Abandoned water well in the coll well/Gas well in the collection of t
What is the nearest source of  1 Septic tank 2 Sewer lines 3 Lateral lines Direction from well Was a chemical/bacteriological was submitted 1 Yes: Pump Manufacturer's n Depth of Pump Intake Type of pump:  1 CONTRACTOR'S OR LAN! Completed on April and this record is true to the b This Water Well Record was oname of Minter Wils.	D. ft. to possible contamina 4 Cess pool 5 Seepage pit 6 Pit privy sample submittedmonth	7 Sewage lagor 8 Feed yard 9 Livestock pen How many feet to Department? Yes day ner's Pump ft.  2 Turbine IFICATION: This water well will month 30 ge and belief. Kansas Water W December Co., Inc. b	ft. to  10 Fuel on 11 Fertil 12 Insection 13 Water 13 Water 13 Water 14 Water N 15 Year: Pump Install Model No. Pumps Capacity rated at 3 Jets 4 Cem as 5 Oonstructed, (2) recommended to the section of	fit. From storage 14 storage 15 storage 15 sticide storage 16 sticide storage 17 sticide	ft. to ft. Abandoned water well in the coll well/Gas well in the collection of t
Arcuted Intervals: From	D. ft. to possible contamina 4 Cess pool 5 Seepage pit 6 Pit privy sample submittedmonth	7 Sewage lagor 8 Feed yard 9 Livestock pen How many feet to Department? Yes day ner's Pump ft.  2 Turbine IFICATION: This water well will month 30 ge and belief. Kansas Water W December Co., Inc. b	ft. to  10 Fuel on 11 Fertil 12 Insection 13 Water 13 Water 14 Water 15 Water 16 Water 17 Water 18 Water 18 Water 19 Wat	fit. From storage 14 storage 15 storage 15 sticide storage 16 sticide storage 17 sticide	f. to ft. Abandoned water well Other (specify below) f. of X Section. N/A. No X If yes, date sample No Volts. gal.min. ating 6 Other under my jurisdiction and was year year under the business
routed Intervals: From	D. ft. to possible contamina 4 Cess pool 5 Seepage pit 6 Pit privy sample submittedmonth	7 Sewage lagor 8 Feed yard 9 Livestock pen How many feet to Department? Yes day ner's Pump ft.  2 Turbine IFICATION: This water well will month 30 ge and belief. Kansas Water W December Co., Inc. b	n ft. to  10 Fuel on 11 Feel on 12 Insection 12 Insection 13 Water No	fit. From storage 14 storage 15 storage 15 sticide storage 16 sticide storage 17 sticide	f. to ft. Abandoned water well Other (specify below) f. of X Section. N/A. No X If yes, date sample No Volts. gal.min. ating 6 Other under my jurisdiction and was year year under the business
routed Intervals: From	D. ft. to possible contamina 4 Cess pool 5 Seepage pit 6 Pit privy sample submittedmonthmonthmonthmonthmot	10	n ft. to  10 Fuel on 11 Feel on 12 Insection 12 Insection 13 Water No	fit. From storage 14 storage 15 storage 15 sticide storage 16 sticide storage 17 sticide	f. to ft. Abandoned water well Other (specify below) f. of X Section. N/A. No X If yes, date sample No Volts. gal.min. ating 6 Other under my jurisdiction and was year year under the business
What is the nearest source of  1 Septic tank 2 Sewer lines 3 Lateral lines Direction from well Was a chemical/bacteriological was submitted 1 Yes: Pump Manufacturer's n Depth of Pump Intake Type of pump:  1 CONTRACTOR'S OR LAN! Completed on April and this record is true to the b This Water Well Record was oname of Minter Wils.	D. ft. to possible contamina 4 Cess pool 5 Seepage pit 6 Pit privy sample submittedmonthmonthmonthmonthmot	10	n ft. to  10 Fuel on 11 Feel on 12 Insection 12 Insection 13 Water No	fit. From storage 14 storage 15 storage 15 sticide storage 16 sticide storage 17 sticide	f. to ft. Abandoned water well Other (specify below) f. of X Section. N/A. No X If yes, date sample No Volts. gal.min. ating 6 Other under my jurisdiction and was year year under the business
routed Intervals: From	D. ft. to possible contamina 4 Cess pool 5 Seepage pit 6 Pit privy sample submittedmonthmonthmonthmonthmot	10	n ft. to  10 Fuel on 11 Feel on 12 Insection 12 Insection 13 Water No	fit. From storage 14 storage 15 storage 15 sticide storage 16 sticide storage 17 sticide	f. to ft. Abandoned water well Other (specify below) f. of X Section. N/A. No X If yes, date sample No Volts. gal.min. ating 6 Other under my jurisdiction and was year year under the business
Grouted Intervals: From	D. ft. to possible contamina 4 Cess pool 5 Seepage pit 6 Pit privy sample submittedmonthmonthmonthmonthmot	10	n ft. to  10 Fuel on 11 Feel on 12 Insection 12 Insection 13 Water No	fit. From storage 14 storage 15 storage 15 sticide storage 16 sticide storage 17 sticide	ft. to ft. Abandoned water well in the coll well/Gas well in the collection of t
Grouted Intervals: From	D. ft. to possible contamina 4 Cess pool 5 Seepage pit 6 Pit privy sample submittedmonthmonthmonthmonthmot	10	n ft. to  10 Fuel on 11 Feel on 12 Insection 12 Insection 13 Water No	fit. From storage 14 storage 15 storage 15 sticide storage 16 sticide storage 17 sticide	ft. to ft. Abandoned water well in the coll well-Gas well in the collection of t
Grouted Intervals: From	D. ft. to possible contamina 4 Cess pool 5 Seepage pit 6 Pit privy sample submitted month ame. Custon Submersible DOWNER'S CERT 1 Lest of my knowled completed on. Drilling DN FROM	7 Sewage lagor 8 Feed yard 9 Livestock pen How many feet to Department? Yes day ners Pump ft. 2 Turbine IFICATION: This water well will month 30 ge and belief. Kansas Water W December To LITHOLOGI	ft. to  10 Fuel on 11 Fertil 12 Insects 13 Water N Year: Pump Install Model No. Pumps Capacity rated at 3 Jobs 4 Cem as Donstructed, (2) rec day eli Contractor's License N onth. 11 yy (signature) C LOG FRO	fit. From	ft. to
Grouted Intervals: From	D	10	ft. to  10 Fuel on 11 Fersit on 11 Fersit on 11 Fersit on 12 Insect on 13 Water on 13 Water on 13 Water on 13 Water on 14 Cent on 15 Water	fit. From storage 14 storage 15 storage 15 sticer storage 15 sticide storage 16 sticide storage 17 sticide s	Abandoned water well Oil well(Sas well Other (Specify below) C of & Section N/A No X If yes, date sample No Volts gal./min. ating 6 Other under my jurisdiction and was year  year under the business LITHOOSIC LOG sheet if needed)
routed Intervals: From	D	7 Sewage lagor 8 Feed yard 9 Livestock pen How many feet to Department? Yes day ners Pump ft. 2 Turbine IFICATION: This water well will month 30 ge and belief. Kansas Water W December To LITHOLOGI	ft. to  10 Fuel on 11 Fersit on 11 Fersit on 11 Fersit on 12 Insect on 13 Water on 13 Water on 13 Water on 13 Water on 14 Cent on 15 Water	fit. From storage 14 storage 15 storage 15 sticer storage 15 sticide storage 16 sticide storage 17 sticide s	f. to ft. Abandoned water well Oil well/Gas well Other (specify below) of & Section N/A. No X  If yes, date sample No Volts gal.min. ating 6 Other under my jurisdiction and was year year under the business LITHOCOSIC LOG

### **Tract 1 WWC5 Form**

KGS--Water Wells Query Answer--Scan of WWC5 Form

Page 2 of 2

```
Parferies 20th AINTER-WILSON DRILLING CO.
   Phone 276-8269 . P.O. Box A . GARDEN CITY, KANSAS 67846
                      Dean Gigot
                      Finney County
12-10-77
 Location: SW 19-25-32 5 mile west from test 1
 Static Water Level- 125'
 Test #2 Pivot B
                           TD 5069
                Top soil
         22
               Fine sand
      55 Brown
142 Coarse grav
166 Brown clay
                Brown sandy clay
  22
  55
                Coarse gravel
 142
         177
               Fine to med. sand and gravel
 166
 177
               Brown sandy clay
         191
               Fine to med. sand and gravel 20% clay
         202
  191
         219
               Fine to med. sand and gravel
  202
         229
               Pine to med. sand and gravel 15% clay
  219
         235
               Fine to med. sand and gravel Loose
  229
  235
         240
                Brown clay
  240
         256
                Fine to med. sand
  256
         272
                Brown sandy clay
  272
               Fine to med.sand and gravel Loose
               Brown sandy clay small sand streak
Fine to med. sand and gravel
  304
  320
                Brown sendy clay
         347
               Fine to med. sand
  347
         352
                Frown sandy clay
               Fine to med. sand and gravel Loose
  352
         366
  366
         383
               Brown sandy clay
  383
         391
               Fine to med .sand
               Brown clay
Fine to med. sand
  391
         403
         409
  403
               Fine to med. sand and gravel 10% clay
  409
         429
  429
         460
               Brown sandy clay
               Fine to med. sand and gravel
         470
  460
         488 Fine to med, sand and gravel mixed with
                yellow rock
                Brown sandy clay
Fine to med. sand and gravel
  488
         503
  503
         509
                Brown clay yellow clay mixed hard
  509
         512
  512
         515
                Shale
```

## **Tract 2 Well Information**

KGS--Water Wells Query Answer--Specific Water Well Detail

Page 1 of 2



Water Well Database Query

Specific Water Well Detail

#### Well T25S, R32W, Sec. 19, SE, Action: Constructed

Location Info			
	T 4 !	- TOEC	D22W C 10 CE
County: Finney			R32W, Sec. 19, SE
Owner: Gigot, Dean	Status: C		
<b>Directions:</b> from Garden City:	ī		
<b>Longitude:</b> -100.8695414	Latitude		
Longitude and latitude calculat section-quarter calls. Only good			
View well on interactive map display an interactive map of the			
General Info			
Well Depth: 471 ft.		Elevation	on: ft.
Static Water Level: 104 ft.		Well Us	se: Irrigation
Est. Yield: 1950 gpm.		Other I	
Driller Info			
Driller: Minter-Wilson Drig. C	o Inc		License #: 208
Comp. Date: 28-Feb-1978	., mc.		DWR Applic. #:
			Б і і К Аррііс. π.
Scanned Form			
View form(s) on screen		wnload s	
The file you download contains into a ZIP archive. Your brows these files. Commercial softwa PKWARE, Inc., the company t from a group of people creating available at Info-ZIP. The TIFF the WWC5 forms and can be v or Adobe PhotoShop.	er may be a re to perfor hat invente g shareward Fs are 300 c	already somethics is the form this is the form or publication.	set up to decompress s available from rmat. A web page lic domain software is val-quality scans of
Chemical Sample Submitted	?: N		
Casing Info			
Casing Type:			
<b>Diam:</b> 0 in. to 0 ft.			
<b>Diam:</b> 0 in. to 0 ft.			
<b>Diam:</b> 0 in. to 0 ft.			
Grout Info			
Grout used: other			
From: 0 to 0 ft.			
From: 0 to 0 ft.			
From: 0 to 0 ft.			

# **Tract 2 Well Information**

KGS--Water Wells Query Answer--Specific Water Well Detail

Page 2 of 2

Contamination Info	
Contamination type: none	
Direction:	Distance: 0
Screen and Perforation Info	
Screen Type: OTHER	Screen Openings: OTHER
<b>From:</b> 368 ft. to 388 ft.	<b>From:</b> 448 ft. to 468 ft.
<b>From:</b> 0 ft. to 0 ft.	<b>From:</b> 0 ft. to 0 ft.
Lithologic Log (log data not edited or checked by	the KGS.)
From: 0 ft. to 1 ft.	Type: CLAY
<b>From:</b> 1 ft. <b>to</b> 43 ft.	Type: FINE SAND
<b>From:</b> 43 ft. <b>to</b> 136 ft.	Type: COARSE GRAVEL
<b>From:</b> 136 ft. <b>to</b> 174 ft.	Type: CLAY
From: 174 ft. to 197 ft.	Type: SAND & GRAVEL
From: 197 ft. to 212 ft.	Type: CLAY
From: 212 ft. to 233 ft.	Type: SAND & GRAVEL
From: 233 ft. to 241 ft.	Type: CLAY
From: 241 ft. to 277 ft.	Type: SAND & GRAVEL
From: 277 ft. to 284 ft.	Type: SANDY CLAY
From: 284 ft. to 295 ft.	Type: SAND & GRAVEL
From: 295 ft. to 307 ft.	Type: SANDY CLAY
From: 307 ft. to 311 ft.	Type: SAND & GRAVEL
From: 311 ft. to 341 ft.	Type: SANDY CLAY
From: 341 ft. to 368 ft.	Type: SAND
From: 368 ft. to 421 ft.	Type: SAND & GRAVEL
From: 421 ft. to 431 ft.	Type: CLAY
<b>From:</b> 431 ft. <b>to</b> 437 ft.	Type: SAND & GRAVEL
<b>From:</b> 437 ft. <b>to</b> 449 ft.	Type: CLAY
<b>From:</b> 449 ft. <b>to</b> 471 ft.	Type: SAND & GRAVEL
<b>From:</b> 471 ft. <b>to</b> 475 ft.	Type: CLAY
From: 475 ft. to 485 ft.	Type: SHALE

# **Tract 2 Well Log**

																								. :						-					
	:	<u>.</u> .						- } -		- :-	<u>-</u>	!					: :	· · · · -	1				† - <b>1</b>			!	;	. :		¦	· i	.	į	i	
.;				<u> </u>				<u>-</u> .	-	‡	:	: 3		·						[[.		! 	 	 	:	1	}			i I	.	∤	i	:	
:		Į	log	ėr.	В,	atı	be	1de	Ė:		St	one	Ac	res			- 	<u>.</u> 	: -				! 	]	<u>.</u>	i	- ;	- ¦						!	
	i			¦ 	_į		! .—–	.i	<u></u>			<u></u> .	i !	<u>.</u> . !		ļ	į	: .	: —	! 		ļ	ļ	: ::	· · · · · · · · · · · · · · · · · · ·	. ļ		;	:						·
		,	ie 1	11	9-	25.	32	Ĺ 	Fi	nnie		Cor	int	<u>;</u>			į	!		:				İ			i								
	i		•	المرا	7	<b>-4,-</b> E.			7		-y			•		•	:	:	[	!"			Ì						:	i		!	ļ		
/- <del> </del> /- <del> -</del>	-:	··	 L -	†-	ij		·	†	1				:	<u>.</u>		: 	÷	·;	<u> </u>	i		i	1	ſ			į	- ; 		-·· i	,		, [	<u>:</u>	
	:		(e.i i	<u>.</u>	de	pt.	h -	36	ر بارا ا	YE,	• <del>[</del>		į ·					. <u></u>	į				ļ	í ·			{	}					j · · <del> </del>	i	ĺ
·		ورو				-	-	·		-	:			:	<u>.</u>		ļ	÷	3-2	26-0	3 -	· I	ή <b>ν</b>	#00	092	66						· -	i -	!	
			-				ļ 	:	_	_:	i		: .	<u>.</u>	:	: <del> </del>	·		200	) <b>'</b> -	. 8'	X	25	X be a	15	Co	1.00	<u>n,</u>	RH	Woo	dli	ne !	أ		
			٦					<u>.</u>	:	į	,		: <del>-</del>	: 	; .	<u>.</u>	: ;			ļ	ı ;–		}- ·	ļ		· ··			·			ļ	;		ļ
				T.			j.,		ļ	!	!		<u> </u>	<u> </u>	; 				į	<u> </u>	8'	C	a11	for	ıla-	Wes	ter	n I	)isc	har	ge	Hea	ıd		İ
			2				1	'	1	į	:			ļ	1 :	i		:	-	!	! :	: !	i	-	100	ļ 		_ 1	ļ				!		Ĺ
							ļ" 	ļ	Ϊ-	ŗ			1	· · · · · ·	ļ Ļ	1	ľ	Į			ļ - 5	St	age	SP	ZB	511	HEKYT	15 1	jow:				i !	! ! :	
	H						ļ	1.	<del> </del>	<u>-</u>		- · -	Γ	1	,,,,,,,,,,,,,,,,,,,,,,,,,,,,,,,,,,,,,,	1.		÷ . :	Ť	† <del></del> .	F	80	Ran	do1	pri (	Gea:	Dī	1ve	4	3 1	lat:	ю		[	ļ.,
			ŽĮ.		(5 1÷7	70	42	260.	·	I	6	P1	ain 	Ca	5 <b>1</b> 11.	<b>g</b> .	·	· · · ·	<i></i>	≟	i		s/	n 8	Ò68(	§ -···						·	1		
<u></u> į				, <u></u> .	H		<del>-</del>	<del> </del>			;		i		<u>!</u>		į ·	-}	;			¦	ļ.,	i		1	į.	i	:	ļ	ļ	ļ. 	: :		:
		X.				<u> </u>	<u>-</u>	-i		{		- · -	ļ	·	i 7 ·	: •	i	<del>.</del>		٠.	; 	÷	-	·	<u>.</u>		<u>-</u>			<u></u> -	Ì	ļ			
			¥7	2		_	<u>:</u>							:	:	ļ.	· 	: 	ļ	ļ.,	! ;··- ·	ļ	. 1	ļ		:	ļ	ļ	}	ļ		ļ.,	 -	ļ	ļ
i			*				<u>. </u>	· [	!				<u>.</u>		:		: :: :	! .	· 	<u>.</u>	]	!	ļ	-{ ·	¦	ļ <u>.</u>	¦ 4	ļ <u>.</u>	ļ.,	ļ.,		ļ	ļ .j	ļ	
								ļ	1	•		i	:	ļ				!	;		!		!		ļ	i		ļ	Ĺ.			<u> </u>	!   .		ļ.
-							-		ì	:		! · · ·	-		1	-	ř		. L	;	]		1 -		i	İ					İ				
	٠					-			+	ŕ		 	1	1	•	}·			i"	i		1	`.	1,		1		İ				ļ.,	1	j	i
				Ž.				-i		i		<u>.</u>	ļ.	·	į		<del></del> .	· † ·	-	;	;	ή.	ij	.' :			<u> </u>	1	ļ. · · ·		<del> </del>	( 		ļ	
				7				j			·		.i	. ! -	ŀ		÷		 i		÷	·	-	·		ł :	¦· ·	ļ	.i.	-	ŗ	- <del> </del>	ţ.	£	ļ
	_					ļ	÷	. <u>.</u> .	. i''	j		! !	· 	i. To	¦	. <del> </del>		. !				+ -	ļ	- <del>-</del>			· · ·	i			ļ	-			7
;-							ļ	100	<u> </u>	- 1		₩	A 1	TOW	mp S	CTE	en			: -; · ·	İ	-		!		·	į		;	:	ļ.		-	i.	I
							<u>.</u>	<u>†</u>	1			<u> </u>	<u> </u>	<u>!</u> 	.,	Ţ	Ţ.,	<u>.</u>	: 		- <b>-</b>		 		· 	ļ 	{····			1	i 	<u> </u>	ļ	.ļ	- <b>i</b> -
							;	!	1					!	ļ	i	i		į.	Ĺ		:	ļ		! . :	<u> </u>	ļ	. <u>i</u>	•		;	 	: .↓	<u> </u>	į
			المال.		-19:44	¶	1	i				[	1			- [		•				ļ	1		į	:	ļ.				!	į			; i
			1-	1		1	1	Ť	- ⊢			<del></del>	<u> </u>	<u> </u>	T	-	`   ` ·	 	-	]	->	i i	+	!- '	1	İ		[	]	į	[ .	İ		ļ	!
		÷ · · ·	·	+		-{ i	j	· ·   ·	· · ·	! -		<del> </del>	. <u></u>	1		- }	1	· [ ·			;;;	r	†···	·		}	i				Ý	į	<u> </u>		÷.
		<u>.</u> -		+		<u></u> -	<u>:</u>	<del>-</del> -	<u>3    </u>	> 6	3	1	1 <b>/</b> 1.7	10.1	O#	DER	LL	EU#		- 16	v ++	)				- <b>i</b> ·	ŀ		÷	- <u>i</u>	¦	<u>.</u>	"		1
		<u>!</u> :				<u>:</u>	-   -	.	-	<del>-</del> · .		ļ		; -	:		÷-	-	-   -	.ļ	- <del> </del>		;	į	-i · · ·		¦	-∤	÷ -	<del> </del>	- <del> </del>	- 1		÷	-
		ļ	ļ			1	į.,	.	υIJ	Ē.	<u>D i D</u>	NC	7.1	12.16	ų .	(H)	s, u	医上	<u>#</u>		<del> </del>	<del> </del>		- <u>:</u>	į		. <u>.</u>	;				ļ		} -	ļ
			. .					; ·}	<u> </u>		ļ 	<u> </u>	<u> </u>		. j	į	.;	<u>:</u>	_	. ļ	<u></u>	. ļ	<u></u>	: . <u>.</u>	. <u> </u>		. <u>.</u>	ļ	: 	. <u>.</u>			-	<u>.</u>	! -†
								]			: 	ļ -}			. <u>.</u>		.   .   .		:	. <u> </u>		!				· [	ļ	į		Ļ	ļ	- ]	· -‡	ļ	
	*	: "	1			!	ĺ	;							1	i				İ	i	Ĺ	;	-	1		<u>.</u>		Ĺ.	_	ļ	! .	<u> </u>	į.	1.
	• • •	[	-			-	-		1					Ţ	j	·	Ţ	. , .	-	;	-	1					1	;	Τ	•	Ī		1	[	
·;		.:	}	-:			-;-	· - <u>-</u> -	<u>-</u> -		<u>-</u>	i ·	. '	· · · · · · ·		+ .	·		·-:†		i	į			·	1	1	1	:	- <b>\$</b>	·- <del>i -</del> ···		".  		`````
		·		1		·	}	· :			 !	-	:		·- <u>-</u>		!	· ¦	!		1	. <u>.</u>			. !	_i		i			· †·			7	ļ.
- :	· <b>-</b>	· 	-i	٠,		i	; -					.;		:		:	;	. !	- - I	<u> </u>		: :		;	·			÷.	<u>-</u>	¦	- <del> </del>	i	+	ŀ	.  .
		· ·	-  -	;		.ļ				<b>.</b>	ļ	ļ			1 .			<u>:</u>	İ	[	<u>.</u>		- į .	<del></del>			1		<u> </u> 		· <del></del> -				
		1	.¦.				:		:		<u> </u>	!		<u> </u>	: 	_		:	.	.,	<u>.</u>	. <u> </u> . <del> </del>		<b>i</b>	. ; ,		<u>.</u>	. <u>.</u>	.				: :	ļ	
		j		. !			:	. i.	<u>.</u> <u>.</u>		]	:		!		<u>.</u>					:		!		_	.	ļ·	1 . <u>i</u>	-	!	.	_{		.; ;	
				Ĭ		:	! '	-								1		İ	į		!		;	Ì	1	į		.	1	.				.i	_ l .
— ·¬.		-	-1	:		1	1	. [			!			;			1		ε.	į		-1	į.	!	!	1	1			\	!		!	i	
						w j	us:	4.1	İ		:			Ϊ.	i I	Ï			-1	Ť			Ţ	i	1	·	1	1	1	- j	į	į. "	1	ŗ	" -
<u>-</u>		• •			••	ı			··		;	·i-	· į ·	· į ·	ļ	:	,-	- j	·į				į	··- ;	·	··¦		- j- ·	· i	ł.	i	<u>-</u> -	.   .		···. ·

### Tract 2 WIMAS Water Right Info. Sheet

WIMAS Water Right Information Sheet

Page 1 of 1









**WIMAS Water Right Information Sheet** 

Water Right Information represents conditions as of 10/10/2011.

Information shown on this page depends on a water right's selected **Type(s)** of **Use** and point of diversion, **PD(s)**. If there are multiple uses and/or multiple points of diversion, the page will update details, quantity and rate, and reported water use depending on which entry is selected from those list boxes.

Because water rights can overlap both in points of diversion and places of use (which in turn can affect the authorized quantities and rate) AND water usage is often aggregated into a single report, **you cannot determine if a water right has reported more water use than authorized from this page only.** 

Water Right Location Map
Water Right: 20238 - 00 1 Type(s) of Use: IRR · 2 PD(s): 19-25S-32W 1 ·
Link to the Kansas Geological Survey Website: Search WWC5 Search Wizard
Water Right Details
Source: G Right Type: A Total Acres Authorized: 252 Net Acres Authorized: 252 Use of Water Active: Y
Water Right Status: NK Place(s) of Use: 19-25S-32W SE NE (active) Total Acres: 31.5, Net Acres: 31.5
Priority Date: 02/23/1973 Action Trail: 02/23/1973- PENDING INITIAL REVIEW -
Point of Diversion Details
Pd Active: Y Feet North: 3960 Feet West: 3980 Qualifiers: NC NW County: FINNEY
GMD Num: 3 Number of Wells: 1 Subbasin: ARKANSAS RIVER Stream Number:
Special Use Area(s): Comment: NC NW
Authorized Quantity & Rate
Quantity Stored By: Point of Diversion Authorized Quantity (AF): 252 Net Quantity (AF): 252
Rate Stored By: Point of Diversion Authorized Rate (GPM): 795 Net Rate (GPM): 795
Reported Water Use Graph Water Use History
Water Use Year(s): 2009 Total Water Used (AF): 249.00 Acres Irrigated: 125
Water Use Reported on Right Num: Reel Number: 62 Blip Number: 1580
Metered Quantity: 249 Meter Unit: 2 Depth to Water: Depth of Well:
Beginning Meter Reading: 525 Ending Meter Reading: 774
System Type: 4 Hours Pumped: Pump Rate: 650 Date of Measurement:
Date Report Received: 03/04/2010 Chemigation Indicator: Water Use Code: A Crop Code: 1
Current Water Use Correspondent(s): GREGORY D & ANGELA L STONE
Print ASCII Report



Disclaimer

For information on the WRIS/WIMAS database, please contact <u>Jim Bagley</u>. For water right related questions, please contact <u>Ken Kopp</u>. For web page or internet based comments, please contact <u>webadmin@kgs.ku.edu</u>. WIMAS Program updated October, 2005. Data updated daily.



### **Tract 2 WWC5 Form**

KGS--Water Wells Query Answer--Scan of WWC5 Form

Page 1 of 2



Water Well Database Query

Scan of WWC5 Form

USE TYPEWRITER OR BALL POINT PEN-PRESS FIRMLY, PRINT CLEARLY.	WATER WELL RECC KSA 82e-1201-12	15			Konsas Department of Hi (revironment-Division of Water well Contractors) Topeka, Konsas 66620	Environment
County	Vaction	Section n	umber	Township number	Range number	
Finney Co.	WW1/4 NE1/4 SE 1/4	19	)	⊤ 25	s R 32	E/W
Location of well:    Finney Co.	J South on Hiway 3.00 Parden City R.R.	Section in 19 mer of well: or street: share, zip co	De 17	an Gigot  OP Parkwood  rden City, KS  6. Bore hole dia. 26  6. Bore hole dia. 26  6. Bore hole dia. 26  Hollow rod _ let  7 Cable tool _ Rol Hollow rod _ let  8. User _ Domestir  X. Insignifica _ Lown  9. Caning: Material St  10. Lown  9. Caning: Material St  10. Lown  10. Screen: Monufacture  10. Screen: Monufacture  10. Screen: Monufacture  10. Screen: Monufacture  10. Screen: Monufacture  10. Screen: Monufacture  10. Screen: Monufacture  10. Screen: Monufacture  10. Screen: Monufacture  10. Screen: Monufacture  10. Screen: Monufacture  10. Screen: Monufacture  10. Screen: Monufacture  10. Screen: Monufacture  10. Screen: Monufacture  10. Screen: Monufacture  10. Screen: Monufacture  10. Screen: Monufacture  11. Well head completion  12. Pumping level below  13. Wiels grouted? YE.S  15. Well grouted? YE.S  16. Nearest source of port  17. Pump:  18. Nearest source of port  17. Pump:  19. Submartible  19. Jet  19. Caentifugal  20. Water well contract  11. Well contract  11. Well contract  12. Pumping draphed in the port  13. Well grouted? YE.S  15. Nearest source of port  17. Pumping  19. Submartible  20. Water well contract  17. Pumping  20. Water well contract  18. This well was dilled and  18. This well was dil	in. Completion date  in. Completion date  in. Completion date  in. Completion date  ary	2-28-78  rg verse rotary Industry Stock Other relative inches or 219  8. Perf. 8. 448+ Perf. 9. 1-78  0. g.p.m. 0. /day/yr. 1-78  0. g.p.m. 0. /day/yr. 1-78  Concrete regrade Concrete regrad
Topography:				Minter-Wilson	Drilling	icense No.
HIII				Business nome	landen Olt.	ve 670
Slope			-	Address Box A, C	arden Kity,	2 / - by89
Upland				Rolled Jary Marthorized	To Sergia Do	63/29 =
_X Valley				Authorized	representative	
Forward the white, blue and pink copies to the Departs	nent of Health and Environment				Form W	VWC-5
						H1-1083

### **Tract 2 WWC5 Form**

KGS--Water Wells Query Answer--Scan of WWC5 Form

Page 2 of 2

```
MINTER-WILSON DRILLING CO.
  Phone 276-8269 . P.O. Box A . GARDEN CITY, KANSAS 67846
                     DEAN GIGOT
                     FINNEY COUNTY
Location: SE 19-25-32 Garden 7 4/10 miles south of riv
               er bridge on Hiway 183, 30 ft. north point 4
Static Water Level- 126'
Test #1
                     TD 471
               Top soil
              Fine sand 15% clay
 43
       136
               Coarse gravel
136
174
       174
               Brown clay
       190
               Fine to med. sand and gravel
190
197
       197
               Fine to me.d sand and gravel 15% clay
       212
               Brown c lay
       233
212
               Fine to med. sand and gravel
233
               Brown clay
Fine to med. sand and gravel
Fine to med. sand and gravel 15% clay
       241
241
       250
250
       277
277
               Brown sandy clay
284
               Fine to med. sand and gravel Loose
295
       307
               Brown sandy clay
307
               Fine to med. sand and gravel
311
       332
               Brown sandy clay
332
       341
               Frown sandy clay
341
368
       368
               Fine tomed. sand
       421
               Fine to med. sand and gravel Loose
421
               Brown clay
Fine to med. sand and gravel Loose
       431
431
437
449
       437
449
               Brown clay
Fine to med. sand and gravel mixed yellow
               rock Loose
471
       475
               Yellow clay
       485
               Shale
```

# **Tract 3 Well Log**

1	1			į	~ ~	-			[		انوا	ı			ļ	-		T		Т			. 1	. 1		i	- 1	J	1	i	į	]	
 MW-	् ः	`	6-2	5-1	<b>1</b>		Fi	ne	v c	bun	1	 !		ŀ F	<del> </del> —	-		+	+	Ì	1	 1			<del>¦</del>		_	!					
	1		-		۲	Ť		1	<u> </u>	Juli	-	<u> </u>	$\vdash$				$\dagger$	$\dagger$	} ¦	+	1	_	$\neg$	-~[					· · · 	_	$\dashv$		
-		······································	Ci	got	~ <b></b> . -[	-		! 	 				$\vdash$		<u> </u>	i	╁	+	+	$\dashv$	{   						<del>}</del>				寸	一ţ	
	<u>~}</u>	-,				+							$\vdash$	$\vdash$		+	+	+		$\dashv$	Ť				}			—  	$\neg$	$-\dagger$			
Ψ.		1	— 1 – i		<del> </del>	4	. 1	967	! - :	200			$\vdash$	<del> </del> -	├~	†-	╅╴	+	$\dagger$	i	╡							_		$\dashv$	<u></u>		—
- n	7			118	<del>- 1</del>	<del>-4</del>	. 1	707		102	$\vdash$	<u>!</u>	╁	<del> </del>	ļ	<del> -</del> -	+	Ť	$\dagger$	+			ļ,						-		$\dashv$	$\neg$	
	+		_	$\vdash$	<del> </del> -	$\dashv$		<u>i</u>	<u> </u>	<u> </u>	<u> </u>		╀	┼─		Ť	+	+	+	$\dashv$						i		-		$\dashv$	$\neg$		·
- -	╁			╁	╁	11	te	Eo]	low	ing	pe		ur	rec	ÒTÓ	ļ ls e	o£.	Ju]	v 2	200	4.									1			
- -		Sign S		-	╀	$\dashv$		_		<u>! ~</u>	-	<del> </del>	-	<u> </u>	$\vdash$		+-		1	$\dashv$			<u> </u>				ŶŦij						<u> </u>
			37		╬		··· •,··		ļ	├—		├-	╄	<del> </del>	ļ	-	╬╌			$\dashv$		290	<del>  -</del>	8"	X.	2 <u>4 ''</u>	X	3"	_Co.	Lumn δ	L,I Sh:	.E.	
- 18		7 (A)		<u> </u>  _	+	33	f+	-	]   16	v p	1 21	<u> </u>	 ¦asi	<del> </del> -	<del> </del>	<u>ا</u> ۔۔۔	-	╬	-\-	1			<u> </u>		ļ	-	-						<u> </u>
					+	-		_	120	*		<u> </u>		15	<u></u> .	-1	. <u>!</u>	+	$\dashv$	- 1		<u> </u> 	<del></del>	0 1	1		} 1		D.t.	1-1-		е Ве	
5,72	14		8		$\perp$				<u> </u>	-		ļ	∔~	-	<u> </u>	+	+		-	$\dashv$			-	0 1		) A .		las	DIE	CHa	IFE		ad
		731		ļ	<u> </u>		_ · _		<u> </u>	Ļ <u>.</u> .	ļ	ļ	$\bot$	Ļ_	<u> </u>	<u>:</u>	∔	$\downarrow$	<u> </u>	_		<u></u>	Ļ.				ļ	<u> </u>	<u> </u>		j	-	<u>-</u>
_[_	4	are et al-	234	4				ļ. —.	[- 	ļ	↓_		i.	<u>  </u>	╄	1				_ [		<u> </u>	<u> </u>	5W.		EZM {—	1823	moi	is :		Uni	e Bo it	)Wl
		(167 <del>1721</del>		_	1			_	_	Ļ		Ļ	<u> </u>	<u> </u>	ļ	 	- <del>-</del> -	1	_			-	ļ. <u> </u>	ļ	ļ		-	<u>{</u> √	! !—		<u> </u>	<del> </del>	<u> </u>
100					1			<u> </u>	<u> </u>	1_	<u> </u>	Ļ	┸		ļ ———	_ _	_	-	1			<u> </u>	ļ <del></del>	GL:	ر 5	kan	գույ	þ <b>h</b> _J	[ear	n.	ive	<u> </u>	_
	Ţ			_	1			<u> </u>	<u> </u>	<u> </u>		L	<u> </u>	1	<u> </u> _	1	_		<u> </u>			Ļ.	ļ	<u> </u>	<u> </u>	4:3	Rat	tio	<u>}</u> :	3/N	91:	3493	<u>}</u> _
	ी			1_	20	<del>)</del> 9	ft	<u>: -</u>	16	ΪΪ	ay1	φr	For	ge	Sp	Lra	1   P	erf	•	!		ļ	Ļ	<u> </u>	<u> </u>	<u> </u>	.	[	ļ		<u> </u>	; •-	 
					!		<u> </u>	<u> </u>	<u> </u>	<u> </u>	<u> </u>	_			L		Ĺ					<u> </u>	<u> </u>		<u> </u>	Ì	<u> </u>	; 	<u> </u>	<u> </u>	Ļ	Ì	Ļ
_		· · · ):		1.	_[_	Fo	an	рa	<b>ţch</b>	at	22	<u> إ</u>		<u> </u>	<u> </u>							<u> </u>	<u> </u>	Ļ.,	Ì	<u> </u>		<u> </u>	<u> </u>		 ∤——		i 
1.			<u> </u> -	<u>.</u>	ļ			Ĺ	<u> </u>	<u> </u>	<u> </u>	_			1				ţ		_	ļ	ļ	<u> </u>		<u> </u>	<u> </u>	<u>.</u>	ļ_	<u> </u>	<u> </u>	ļ	<u> </u>
- R2	۶۲ 	Ů,	jo				Ĺ_	<u>;</u>	<u> </u>	ì		-		<u> </u>			ļ						ļ	<u> </u>		<u> </u>	$\perp$	 	ļ.—	ļ ;——	Ļ.	į	<u> </u>
6)										ļ	ì			ţ 	-	i		-					<u> </u>	<u> </u> 	<u> </u>	<u> </u>	<u> </u>	<u> </u>	!	<u> </u>	L	ļ	 √-
-			Γ		ļ				ļ	İ	!	İ.	1_		į	!		Ì			_				!	Ĺ.	<u>[</u>			<u>.</u>	L_	<u>_</u>	<u> </u>
			1		ĺ		i	]_	6.	;- 39-	94	45	74	ne. 1	viA1	TE R	. LE	UEI	۾[	210	Ĥ.	<u> </u>	Ĺ	<u> </u>	<u> </u>	<u> </u>	<u> </u>	! 	<u> </u>	<u>l</u> .	L	]	L
			Ţ	Ţ			ļ	Ī	i	1		7	1	-	7	İ		ļ					!	Į		1	-	  -	ļ 1				Ĺ
			Ī	7	Ť		İ	-	†			1		Ī		1		i				T	i	1	1	Ţ							<u> </u>
	7		†	+	<u>.</u> i		ļ	Ť	i	<del> </del>	1	1-	1	†	+			寸	i			T		丅		1	1	- <del></del>		Ī	!	ĺ	Ţ
		<u> </u>	Ť	_	┪		T	† ··		Ť			-	+	7	_	 				T	1	Ţ		Ţ	Τ,		1	Ţ	1		1	T
- ! ~		- ~	†-	-†	-ţ			"	Ï	-	1	7	†	+-	-	Ť	†	1					1	1	Ť	7		ī		ī	1	1	]
`		L··	<del> </del>	1	Ť		Ì	- <del>į</del>	1	1		7	~ -	i	╁		+	T		•	-		<del> </del>	Ť	Ì	Ţ-	17"	-	<del> </del>	<del>-</del>	ī		T
	_	<u> </u>	-j	$^{+}$	- ‡		<b>{-</b> -	T		- <del> </del>	ļ			_	†"	Ť	+	$\dashv$	; ;	۰	<del> </del> -	†	<del> </del>	<del>                                     </del>		1			1	Ţ	·+	†	
		Ϊ-	+	+	+	_	†∵	<del>-</del> -	<del>-</del>	$\dashv$	<del></del> -	۲	·	+	$\dagger$	+	Ť		<del> </del>		+-	<del> </del>	1	$\top$	1	1	1	T	İ	†	<del> </del>		<del></del> ;
<u> </u>		<u> </u>	$\dagger$	+	<u>-</u> -		+	+	+	+	+	+	╌├╴	<del>-</del>		$\top$	+	<b>-</b> ∤	1			╁	-	Τ-	$\dagger$	+-	$\dagger$	<u> </u>	- <u></u>		1		†-
—ļ-		$\vdash$	-i-	-   -			<del> </del> -	- <del>i</del>		-[-	+	+	+			<u>-</u>	$\dashv$	$\dashv$			<del>!</del>	╄-		<del>-</del>	+	<del>-</del> i	+	+-		<b>-</b>	+-		+
		<u> </u>	-		-†		+		+-	+		+	[-		<del></del>	+			$\dashv$	<del></del>	-	+	-	†-	-{-	+	+-	- [	Ė	7-	+	+	
	-	<u> </u>	- <del> </del>	-   .	-		.l	<u>.</u> !			·		+	┽	+-	+	<del>†</del>	$\dashv$			+	+	-			<u>!</u>	-}∙-	+	+	+	+-	+…	-:
		<u> </u>	<u> </u> _	1	$\dashv$		╁	÷	<del>.</del>	+	+	+	· <del> </del>	+	+	+	$\dashv$				$\vdash$	<u>†</u> -	-	+	-		$\dot{+}$	<b>-</b>		<del>-</del>	<del>-</del> -	- 1	j
<u> </u>		ļ-	+	+	<u>!</u> 		: 	+	+	+	+		+-			+	+	<u>f</u>	-	<u> </u>	$\vdash$	+		+-	+	1	+-	$\dot{+}$	+		+		+
· į		į	-			4.	- <del> </del>	_!	<u>.</u>	+			- -	+	+	+	-+	-+	j	-	<del> </del>		+	<del>-</del>		-{-			+	<u> </u>	Ţ	-}	
•		1	1	ŀ	- 1		!	i	!	1	ţ	ŧ	]	- 1	-	i	,				1	- 1	- 1	- 1	1_	+	1	1	-1	1	_ե ֊		<b>_</b>

### Tract 3 WIMAS Water Right Info. Sheet

WIMAS Water Right Information Sheet

Page 1 of 1









WIMAS Water Right Information Sheet

Water Right Information represents conditions as of 10/10/2011.

Information shown on this page depends on a water right's selected **Type(s) of Use** and point of diversion, **PD(s)**. If there are multiple uses and/or multiple points of diversion, the page will update details, quantity and rate, and reported water use depending on which entry is selected from those list boxes.

Because water rights can overlap both in points of diversion and places of use (which in turn can affect the authorized quantities and rate) AND water usage is often aggregated into a single report, you cannot determine if a water right has reported more water use than authorized from this page only.

Water Right Location Map
Water Right: 20238 - 00 1 Type(s) of Use: IRR · 2 PD(s): 19-25S-32W 1 ·
Link to the Kansas Geological Survey Website: Search WWC5 Search Wizard
Water Right Details
Source: G Right Type: A Total Acres Authorized: 252 Net Acres Authorized: 252 Use of Water Active: Y
Water Right Status: NK Place(s) of Use: 19-25S-32W SE NE (active) Total Acres: 31.5, Net Acres: 31.5
Priority Date: 02/23/1973 Action Trail: 02/23/1973- PENDING INITIAL REVIEW
Point of Diversion Details
Pd Active: Y Feet North: 3960 Feet West: 3980 Qualifiers: NC NW County: FINNEY
GMD Num: 3 Number of Wells: 1 Subbasin: ARKANSAS RIVER Stream Number:
Special Use Area(s): - Comment: NC NW
Authorized Quantity & Rate
Quantity Stored By: Point of Diversion Authorized Quantity (AF): 252 Net Quantity (AF): 252
Rate Stored By: Point of Diversion Authorized Rate (GPM): 795 Net Rate (GPM): 795
Reported Water Use Graph Water Use History
Water Use Year(s): 2009 · Total Water Used (AF): 249.00 Acres Irrigated: 125
Water Use Reported on Right Num: Reel Number: 62 Blip Number: 1580
Metered Quantity: 249 Meter Unit: 2 Depth to Water: Depth of Well:
Beginning Meter Reading: 525 Ending Meter Reading: 774
System Type: 4 Hours Pumped: Pump Rate: 650 Date of Measurement:
Date Report Received: 03/04/2010 Chemigation Indicator: Water Use Code: A Crop Code: 1
Current Water Use Correspondent(s): GREGORY D & ANGELA L STONE
Print ASCII Report



Disclaimer

For information on the WRIS/WIMAS database, please contact <u>Jim Bagley</u>. For water right related questions, please contact <u>Ken Kopp</u>. For web page or internet based comments, please contact <u>webadmin@kgs.ku.edu</u>. WIMAS Program updated October, 2005. Data updated daily.



### **Tract 4 Well Information**

KGS--Water Wells Query Answer--Specific Water Well Detail

Page 1 of 2



Water Well Database Query

Specific Water Well Detail

#### Well T25S, R33W, Sec. 36, NE SE NE, Action: Constructed

Location Info									
County: Finney	Location: T25S, R33W, Sec. 36, NE SE NE								
Owner: Jones, Taylor	Status: Constructed								
<b>Directions:</b> 7.75 S of Garden	<b>Directions:</b> 7.75 S of Garden City, 35' E, 30 feet S of pivot								
<b>Longitude:</b> -100.8843578	<b>Latitude</b> : 37.8396769								
0	Longitude and latitude calculated by Survey from township-range-section-quarter calls. Only good to within the quarter call accuracy.								
View well on interactive madisplay an interactive map of	This link will create a new window and this well and its neighbors.								

#### General Info

Well Depth: 335 ft.	Elevation: ft.
Static Water Level: 92 ft.	Well Use: Irrigation
Est. Yield: 1750 gpm.	Other ID:

#### **Driller Info**

<b>Driller:</b> Minter-Wilson Drig. Co., Inc.	License #: 208
<b>Comp. Date:</b> 28-Feb-1979	DWR Applic. #:

#### Scanned Form

View form(s) on screen	Download scan(s)

The file you download contains one or more TIFF images compressed into a ZIP archive. Your browser may be already set up to decompress these files. Commercial software to perform this is available from PKWARE, Inc., the company that invented the format. A web page from a group of people creating shareware or public domain software is available at Info-ZIP. The TIFFs are 300 dpi archival-quality scans of the WWC5 forms and can be viewed by software like Corel PhotoPaint or Adobe PhotoShop.

#### **Chemical Sample Submitted?:** N

#### **Casing Info**

Casing Type:
Diam: 0 in. to 0 ft.
Diam: 0 in. to 0 ft.

**Diam:** 0 in. to 0 ft.

#### **Grout Info**

Grout used: other
From: 0 to 0 ft.
From: 0 to 0 ft.

## **Tract 4 Well Information**

KGS--Water Wells Query Answer--Specific Water Well Detail

Page	2	of	2
rage	~	OI	_

From: 0 to 0 ft.									
Contamination Info									
Contamination type: none	Contamination type: none								
Direction:	Distance: 0								
Screen and Perforation Info									
Screen Type: OTHER	Screen Openings: OTHER								
<b>From:</b> 180 ft. to 200 ft.	<b>From:</b> 310 ft. to 330 ft.								
<b>From:</b> 0 ft. to 0 ft.	<b>From:</b> 0 ft. to 0 ft.								
Lithologic Log									
(log data not edited or checked by t									
From: 0 ft. to 10 ft.	Type: FINE SAND								
<b>From:</b> 10 ft. <b>to</b> 26 ft.	Type: SANDY CLAY								
<b>From:</b> 26 ft. <b>to</b> 197 ft.	Type: COARSE GRAVEL								
<b>From:</b> 197 ft. <b>to</b> 261 ft.	Type: CLAY								
<b>From:</b> 261 ft. <b>to</b> 270 ft.	Type: SANDY CLAY								
<b>From:</b> 270 ft. <b>to</b> 278 ft.	Type: SAND & GRAVEL								
<b>From:</b> 278 ft. <b>to</b> 311 ft.	Type: SANDY CLAY								
<b>From:</b> 311 ft. <b>to</b> 333 ft.	Type: SAND & GRAVEL								
<b>From:</b> 333 ft. <b>to</b> 390 ft.	Type: SHALE & LIMESTONE								
<b>From:</b> 390 ft. <b>to</b> 475 ft.	Type: SANDY CLAY								
<b>From:</b> 475 ft. <b>to</b> 487 ft.	Type: SHALE & LIMESTONE								
<b>From:</b> 487 ft. <b>to</b> 496 ft.	Type: ROCK								
<b>From:</b> 496 ft. <b>to</b> 510 ft.	Type: CLAY								

# **Tract 4 Well Log**

1. 1				<del> </del>	† –	$\vdash$	<del> </del>	; <del></del>											:	+	¦. 1. i	:	i		j		+	$\dashv$		—-
NE	3	 5—2	 5-3	3 _	F1	DDA	e C	211171	- - <b>v</b> - 1	_		j			-	[		!		-	: 1					┪	1	-		
MIS	, J	<b>,</b> —2.		, <u> </u>		Time:	<u> </u>				 i				-		一					!		ij	<del>-</del>		j	-		
Jer	ΞV	Gi	zot	<u> </u>	T	<b>†</b>				<del></del> -	-	-		. <b>-</b>										— ţ	7		$\dashv$	_		
1			,			†-																		1		—-i	i	7		
Wel	1	lr1	lle	1 1	ħ-ī	967	-	392						¦		— <u>İ</u>							···	一	<del>-  </del>	$\neg$	_	$\neg$		
1 1	<b></b>	<u> </u>			<del></del>	<del> </del>		<del> </del>								-										1	i	 		_
1		_		_	<u> </u>	f	-		 							<del>-</del>								i	   	_	_	$\neg$		·
1 -			T	he	fol	low	ing	рe	r 01	ır :	ec	prd	; ; o	S	pte	mbe	I I	990	<b>)</b> _											
						1	一				<del>!</del>					!								-				_		
						T	Ι.	Ĺ			<u> </u>	<u> </u>		¦			220	<del> -</del>	8'	x	23'	X	13'	Co	Lue	m.	LH	Woo	d11	ne
				<del> </del> −8	2-1	<b>t.</b> -	I-	6"	P-l-a:	<u>in</u> –		† —	_	<u>-</u>				!	_	_	Tul	e i	Sì	aft	:				^-	
-				<u> </u>	{-									-								{ 					~			
			-	<del>  -</del>	<del> </del>	`		<b>†</b> ~~	f.,		<b>∤</b>			 		} 		-	8	X .	61	v.:	. 1	lsc	har	ge	Hea	d		<u> </u>
	222				T	<del>-[</del>	<del> </del> -	1	{ ]		<del> </del>			<u> </u>			;		<u> </u>	\ i	i— İ_		;— - İ.						_	i —
100 m			-		$\vdash$	+	<del> </del>	†·	Τ.						<u> </u>	,		<del> </del>	1.7	ZRJI	9C - 0	Sou∃ 	lds-	5—£	ita 	}e−1 [	10M1	.~-Uτ	13.E-	
			L	†-	1	┪		<del> </del> -	╁					-	-	ļ —			F	30	kan.	i ioli	h (	ear	Dı	100	4:	3 1	lati	Lo Lo
			┞	12	0 6		1,	<u> </u>	 	1 8	lot	Pe	-f.	[		†-··					-	_							 	Ϊ
	3		†		<del>-</del>	-	<u> </u>	T	1		1	<u> </u>	<u> </u>	<u> </u>			2-	26-	10	- I	pv.	#0	148	72 -	T	ook	σ <b>f</b> .	F 1	00	hp
	1	100	<u> </u> -`	Ţ	-		+	J	<u> </u>	ļ	†	ļ ~		†····	·		Ra	ndo	106	Ge	ar	bri	ve	3:2 	Гa	ΙÓ			<del> </del>	1
		187				$\dagger$	┼ ̄				<del> </del>			İ	İ	<u> </u>	sp	are	F1	4—= 25	Ran	w_s dol	pac ph	Gea	r D	riv	μи <u> —</u> ė 4	3	Rat	ļo
	181.						1	j		1		<u> </u>	-	ļ	<del> </del>		S/	N 9	645	7.		†				<u>!</u>	!	!		
		ŗ		;	1	$\uparrow$	ţ-			l		i	┌╴	Ţ				†	†-·		ţ		-		-	j			<u> </u>	j
			1	19	90	ĔĖ.	+ 1	611	Tay	lor	Fo	fge	Sp	ira	P	erf	:			:		Γ.		İ	<u> </u>		ļ.—	~ 	;  —	-
		3	1			T***	T	Ī	Ţ	<del></del>	]			1 -	-		6-	30	10	-	LDA	)#( 	115	59 413	- ]	lool	of	f (	125	\$ 57
				ĺ	-F		$\top$					Ī	-		1	1	Po	ut (	<b>dn</b> ]	eb	dil'	¢ G	125	Rat	do.	lph	Gea	r l	riv	/e
77.77 6.77a		- 10 - 17				7			Ţ		1	1			Ť		4	4	Rat	to.	S	/N	190	4034	i -	Ţ	,			!
920					Ţ								T -	T	Ţ		!			Ì		<u> </u>	]_		<u> </u>					!
9 <del>5</del> 5				-		1	7	Ţ	[	Τ	Ţ		1	1	1	-	:			] _	Ţ			]	<u> </u>			Ì		Ĺ.
	<u></u>				-		<u> </u>	9	1904	70 -	577	arre	. u	147	1 12 L	E UE	L -	155	,				<u> </u>	}	}		: L	<u> </u>		<u> </u>
	1	}	j.		Ì		İ	ĺ			-	-									1					<u> </u>	<u> </u>	l Į		
		L									Ĺ		L						! :	_			, ,		L		<u>i</u>			<u> </u>
	Ĺ.,	J	}					İ.,		ļ						<u> </u>	<u>.</u>				<u> </u>			י 	L	Ĺ.	ļ 	<u> </u>	$oxedsymbol{oldsymbol{oxed}}$	L
											!		}										ļ		ļ		_	ļ		_
	 																				!			<u> </u>		<u> </u>	; +-		<u> </u> _	i
]	ļ	-								1																I				, _i
			}				]				[						!						L				<u> </u>			$\perp$
	Ĺ			1	Ĺ		-									]_											<u> </u>	<u> </u>		]
					Ţ <u></u>				[					<u> </u>													!			1
								Ĺ		<u> </u>	ĺ							]			!					4.		j		
1										1	1	1 7		1 7	1	1 7		1 7	L				1 7				1 1			1

### Tract 4 WIMAS Water Right Info. Sheet

WIMAS Water Right Information Sheet

Page 1 of 1









**WIMAS Water Right Information Sheet** 

Water Right Information represents conditions as of 10/10/2011.

Information shown on this page depends on a water right's selected **Type(s) of Use** and point of diversion, **PD(s)**. If there are multiple uses and/or multiple points of diversion, the page will update details, quantity and rate, and reported water use depending on which entry is selected from those list boxes.

Because water rights can overlap both in points of diversion and places of use (which in turn can affect the authorized quantities and rate) AND water usage is often aggregated into a single report, **you cannot determine if a water right has reported more water use than authorized from this page only.** 

Water Right Location Map
Water Right: 12822 - 00 1 Type(s) of Use: IRR · 2 PD(s): 36-25S-33W 1
Link to the Kansas Geological Survey Website: Search WWC5 Search Wizard
Water Right Details
Source: G Right Type: A Total Acres Authorized: 204 Net Acres Authorized: 204 Use of Water Active: Y
Water Right Status: NK Place(s) of Use: 36-25S-33W NW NW (active) Total Acres: 34, Net Acres: 34
Priority Date: 02/24/1967 Action Trail: 02/24/1967- PENDING INITIAL REVIEW -
Point of Diversion Details
Pd Active: Y Feet North: 3894 Feet West: 2600 Qualifiers: NC N2 County: FINNEY
GMD Num: 3 Number of Wells: 1 Subbasin: ARKANSAS RIVER Stream Number:
Special Use Area(s): Comment: NC N2
Authorized Quantity & Rate
Quantity Stored By: Point of Diversion Authorized Quantity (AF): 272 Net Quantity (AF): 272
Rate Stored By: Point of Diversion Authorized Rate (GPM): 885 Net Rate (GPM): 885
Reported Water Use Graph Water Use History
Water Use Year(s): 2009 Total Water Used (AF): 249.00 Acres Irrigated: 130
Water Use Reported on Right Num: Reel Number: 60 Blip Number: 433
Metered Quantity: 249 Meter Unit: 2 Depth to Water: Depth of Well:
Beginning Meter Reading: 579 Ending Meter Reading: 827
System Type: 4 Hours Pumped: Pump Rate: 700 Date of Measurement:
Date Report Received: 02/05/2010 Chemigation Indicator: Y Water Use Code: A Crop Code: 1
Current Water Use Correspondent(s): GREGORY D & ANGELA L STONE
Print ASCII Report



Disclaimer

For information on the WRIS/WIMAS database, please contact <u>Jim Bagley</u>. For water right related questions, please contact <u>Ken Kopp</u>. For web page or internet based comments, please contact <u>webadmin@kgs.ku.edu</u>. WIMAS Program updated October, 2005. Data updated daily.



### **Tract 4 WWC5 Form**

KGS--Water Wells Query Answer--Scan of WWC5 Form

Page 1 of 3



Water Well
Database
Query

Scan of WWC5 Form

#### CORRECTION TO WATER WELL RECORD (WWC-5)

The following correction(s) was made to the attached WWC-5 log, in order to file the item or to rectify lacking or incorrect information.

Fraction ( 1/4 1/4) Section-Township-Range changed:
listed as SE NE, 36-25 5-33W
changed toNE SE NE , 36-255-33 W
Other changes: Initial statements: 774 South of Garden City, 35 East,
30' South of Pivot.
Changed to: 73/4 South of Garden City, 35 East,
30' South of Pivot.
Comments:
verification method: Legal & written description on form, location writte
on Ariller's log, & Finney Co. 1:100,000 topo map initials: DRA date: 4/4/99
submitted by: Kansas Geological Survey, Data Resources Library, 1930 Constant Ave., Lawrence, KS 66047-3726

#### KGS--Water Wells Query Answer--Scan of WWC5 Form


Garden City, 35 East, 30' South of Pivot		Township number  T 25 s Rage number number  Rage number number  Rage n
Carden City, 35 East, 30' South of Pivot  R.R. or of City, ste  4. Locate with "X" in section below:  N  Skatch maps  Skatch maps  Skatch maps  E	street:	6. Bore hole dig. 26 in. Completion do Well depth. 335 fr.  7 Coble tool _ Rotray _ Driven _ Dug Hollow rod _ Jetted _ Bored X Reverse rotary  8. Ute: _ Domestic _ Public supply _ Industry X _ Irrigation _ Air conditioning _ Stock _ Lown _ Col (Field water _ Other _ Other _ P. Casing, Motorial Stock _ Lown _ Driven _ Lown _ Col (Field water _ Other _ P. Casing, Motorial Stock _ Lown _ Driven _ Lown _ Col (Field water _ Other _ P. Casing, Motorial Stock _ Lown _ Driven _ Lown _ Driven _ Lown _ Driven _ Lown _ Driven _ Lown _ Driven _ Lown _ Driven _ Lown _ Driven _ Lown _ Driven _ Lown _ Driven _ Lown _ Driven _
N		Well depth. 335 fr.  7Coble toolRotaryDrivenDugPolice rodJettedBored X Reverse rutary  8. Ute:DomesticPublic usplyIndustry XIrrigationAir conditioningStockLownCill field waterOther  9. Casing: Material SteelItelght; Above or below
W		7Coble toolRotary Driven Dug Hollow rod Jetted Bored _X Reverse rotary  8. Ute: Domestic Public supply Industry Irrigation Air conditioning Stock Lown Coll field water Other  9. Casing, Moterial Steel Height, Above or below
5 1 Mile		RMP PVC Weight 36.87 tbs./ft. Die.16. in. to 335/rt. depth Wall Thickness: icobe or Dioin. to ft. depth gage No219
5. Type and color of meterial	From To	Diain. toiff. depth gage No
Casing Schedule		Typ-Johnson Galv. 100-16"
0 - 150 Plain		Slot/gauze Length
150 - 180 Perf. 180 - 200 Screen		Gravel pock? Yes Size range of material 4 to 5/8
200 - 260 Plain		11. Static water level:  92 ft. below land surface Date 1-20-79
260 - 310 Perf. 310 - 330 Screen		92 ft. below land surface Date 1-20-/9  12. Pumping level below land surfaces:
330 - 335 Perf.		12. Ampring level televis land without 1100 g.p.m.  103 ft. ofter
		13. Water sample submitted: mb./day/yr. Yes X No Date  14. Well head completion: Fitless adapter  1 ft mches above grade
		15. Well grouted? Yes With: Near cement Bentsnite X Concrete Depth From 0 ft, to 10 ft.
		ft Direction Type No
		Monufacturer's none Gotald 5 sts. 12" Bow1  Model number HP 125 Volts  Length of drop pipe 200 ft. capacity 1009.p.m.
		Submersible Turbine Reciprocating
(Use a second sheet if needed)  19. Remarks:		Centrifugal Other
opography:  X HIII  Slape Upland Valley	7	Minter Wilson Drilling Co. 208  Minter Wilson Drilling Co. 508  License No.  Active Box A. Carsen City, KS 65866  Active Box A. Carsen City, KS 65866

http://chasm.kgs.ku.edu/pls/abyss/wwc5.wwc5d2.scanpage?well\_id=19118

### **Tract 4 WWC5 Form**

KGS--Water Wells Query Answer--Scan of WWC5 Form

Page 3 of 3



Brown Sandy Clay 197 Coarse Gravel Loose 197 200 Brown Clay 200 261 270 278 261 Blue Clay Brown Sandy Clay 270 278 Fine to Medium Sand and Gravel 25% Clay 311 Brown Sandy Clay 311 333 Fine to Medium Sand and Gravel Brown Sandy Clay Mixed White Rock Brown Sandy Clay 333 390 390 475 487 Brown Yellow Clay Mixed with Brown Rock No Good Brown Rock Tight No Good Brown Yellow Clay Hard 487 495 496

TD 335

### **Tract 5 Well Information**

KGS--Water Wells Query Answer--Specific Water Well Detail

Page 1 of 1



Water Well Database Query

Specific Water Well Detail

#### Well T26S, R33W, Sec. 21, SE, Action: Constructed

Location Info									
County: Finney	Location: T26S, R33W, Sec. 21, SE								
Owner: SCS Farms	Status: Constructed								
Directions: from Garden City: 12 mi S, 3.25 mi W, .25 mi N									
<b>Longitude:</b> -100.9299536	37.7694705								
Longitude and latitude calculated by Survey from township-range-section-quarter calls. Only good to within the quarter call accuracy.									
View well on interactive map This link will create a new window and display an interactive map of this well and its neighbors.									
General Info	General Info								
Well Depth: 344 ft.	Well Depth: 344 ft. Elevation: ft.								
Static Water Level: 138 ft.		Well Use: Irrigation							
Est. Yield: 1500 gpm.		Other ID:							
Driller Info	Driller Info								
<b>Driller:</b> Minter-Wilson Drig. C	Driller: Minter-Wilson Drig. Co., Inc. License #: 208								
<b>Comp. Date:</b> 27-Jul-1984	Comp. Date: 27-Jul-1984 DWR Applic. #: 34769								
Scanned Form									
View form(s) on screen	Do	wnload scan(s)							

The file you download contains one or more TIFF images compressed into a ZIP archive. Your browser may be already set up to decompress these files. Commercial software to perform this is available from <a href="PKWARE">PKWARE</a>, Inc., the company that invented the format. A web page from a group of people creating shareware or public domain software is available at <a href="Info-ZIP">Info-ZIP</a>. The TIFFs are 300 dpi archival-quality scans of the WWC5 forms and can be viewed by software like Corel PhotoPaint or Adobe PhotoShop.

## **Tract 5 Well Log**

	SCS Farms SEt 21-26-33 I Total depth 34	Pinney County 14' - drilled 7-27-1	984	
		1	2201-8" x 2½" x 1½" o	olumn, Tube & Shaft
			1- 8" x 8" x 16½" Died	charge Head
	gada	1801-Plain	1-125 HP Gear Drive 4	The second secon
		- 40' Screen	9-30-95 - Inv. \$00035 repaired 5 stage 12JH	03 - Fulled 220' pump.
		25' Plain 20' Screen	Gear drive 4:3 Ratio	- S/N 924924 - set 220'.
		201 Screen & Perf	83107 - fnv. #01312	8 - Lowered 40 now 320 - 23 - repaired 7100 5:5 Ratio - changed to 1:1
.put down	a new 6 Stage.	SW122M4J, Simmons Boy	S/N 93274.	cleaned 75°, balled well, tube & shaft, serviced
F100 Rand	orph Gear Dilv	e 1:1 Mac10 - 3/N 9.	Jan Jan Jan Jan Jan Jan Jan Jan Jan Jan	Pump.
		:		
-1.		:		
	1   2   3   3   3   3   3   3   3   3   3	; ; . •		

### Tract 5 WIMAS Water Right Info. Sheet

WIMAS Water Right Information Sheet

Page 1 of 1









**WIMAS Water Right Information Sheet** 

Water Right Information represents conditions as of 10/10/2011.

Information shown on this page depends on a water right's selected **Type(s) of Use** and point of diversion, **PD(s)**. If there are multiple uses and/or multiple points of diversion, the page will update details, quantity and rate, and reported water use depending on which entry is selected from those list boxes.

Because water rights can overlap both in points of diversion and places of use (which in turn can affect the authorized quantities and rate) AND water usage is often aggregated into a single report, you cannot determine if a water right has reported more water use than authorized from this page only.

Water Right Location Map								
Water Right: 34769 - 00 1 Type(s) of Use: IRR - 1 PD(s): 21-26S-33W 2 -								
Link to the Kansas Geological Survey Website: Search WWC5 Search Wizard								
Water Right Details								
Source: G Right Type: A Total Acres Authorized: 68 Net Acres Authorized: 68 Use of Water Active: Y								
Water Right Status: NK Place(s) of Use: 21-26S-33W SE SE (active) Total Acres: 34, Net Acres: 34	-							
Priority Date: 12/03/1980 Action Trail: 12/03/1980- PENDING INITIAL REVIEW -								
Point of Diversion Details								
Pd Active: Y Feet North: 1300 Feet West: 1320 Qualifiers: NC SE County: FINNEY								
GMD Num: 3 Number of Wells: 1 Subbasin: ARKANSAS RIVER Stream Number:								
Special Use Area(s): Comment: NC SE								
Authorized Quantity & Rate								
Quantity Stored By: Water Right Authorized Quantity (AF): 109 Net Quantity (AF): 109								
Rate Stored By: Water Right Authorized Rate (GPM): 1000 Net Rate (GPM): 1000								
Reported Water Use Graph Water Use History	у							
Water Use Year(s): 2009 Total Water Used (AF): 12.33 Acres Irrigated: 62								
Water Use Reported on Right Num: Reel Number: 62 Blip Number: 1580								
Metered Quantity: 4018700 Meter Unit: 1 Depth to Water: Depth of Well:								
Beginning Meter Reading: 4584800 Ending Meter Reading: 8603500								
System Type: 4 Hours Pumped: Pump Rate: 600 Date of Measurement:								
Date Report Received: 03/04/2010 Chemigation Indicator: Water Use Code: M Crop Code: 15								
Current Water Use Correspondent(s): GREGORY D & ANGELA L STONE	-							
Print ASCII Report								



Disclaimer

For information on the WRIS/WIMAS database, please contact <u>Jim Bagley</u>. For water right related questions, please contact <u>Ken Kopp</u>. For web page or internet based comments, please contact <u>webadmin@kgs.ku.edu</u>. WIMAS Program updated October, 2005. Data updated daily.



### **Tract 5 WWC5 Form**

KGS--Water Wells Query Answer--Scan of WWC5 Form

Page 1 of 1



Water Well Database Query


Scan of WWC5 Form

		TER WELL RECORD 1	Form WWC-5				r
LOCATION OF WATE	ER WELL: Fraction		Sec	tion Number	Township Nun		Range Number
County: Finney Distance and direction f	rom nearest town or city street	V4 V4 S	E 1/4   within city?	21		s	R 33 E₩)
	en City 12 miles So ER: S.C.S. Farms	. JZ miles west	Z mile	10.			
	# : So. Star Rt.				Board of Ag	iculture. [	Division of Water Resources
City, State, ZIP Code	Garden City, Ks.	67846			Application 1		
	CATION WITH 4 DEPTH OF	COMPLETED WELL	344	ft FLEVAT			· · · · · ·
AN "X" IN SECTION		ndwater Encountered 1.					
: T		IC WATER LEVEL 13					
	1   Pin						mping 1250 gpm
NW -							nping 1500 gpm
ا أ ا ف		meter26in. to .	344	ft., a	and	in.	toft.
§ w	I WELL WATER	TO BE USED AS:	5 Public water	r supply	8 Air conditioning	11	Injection well
ī sw l	1 Domesti		6 Oil field wat		9 Dewatering		Other (Specify below)
'''	2krrigation	n 4 Industrial 7	7 Lawn and g	arden only 1	<ul> <li>Observation well</li> </ul>		
<u>  i  </u>	Was a chemica	al/bacteriological sample si	ubmitted to De				mo/day/yr sample was sub-
5	mitted				er Well Disinfected?		No X.
5 TYPE OF BLANK CA		5 Wrought iron	8 Concre		CASING JOIN	TS: Glued	Clamped
<b>⊕</b> Steel	3 RMP (SR)	6 Asbestos-Cement		specify below	0	Weld	VVV
2 PVC Blank casing diameter .	16 <sup>4 ABS</sup> 180	7 Fiberglass		220-275		Threa	
	. T	n., Dia	05 in. to		ft., Dia t. Wall thickness or		n. 10 11.
Casing height above lan	PERFORATION MATERIAL:	in., weight 42.	7 PW			gauge No dos-ceme	
OStool	3 Stainless steel	5 Fiberglass	, , , ,	P (SR)			
2 Brass	@Galvanized steel	6 Concrete tile	9 ABS			used (op	
	ATION OPENINGS ARE:		d wrapped	,	8 Saw cut	asea (op	11 None (open hole)
1 Continuous slot	(3)Mill slot	(S)Vire w			9 Drilled holes		Trans (opening)
2 Louvered shutte		7 Torch			10 Other (specify)		
SCREEN-PERFORATED				ft., Fron	1 1 77		)
	From	245 ft. to					o
GRAVEL PAC	K INTERVALS: From	10 ft. to	. 344	ft., Fron	n	ft. to	o,
	From	ft. to		ft., Fron	n	ft. to	tt.
GROUT MATERIAL:	1 Neat cement	@Cement grout	3 Bento				\
	0ft. to10		ft. 1				
	rce of possible contamination:			10 Livest			pandoned water well
1 Septic tank	4 Lateral lines	7 Pit privy		11 Fuel s			I well/Gas well
2 Sewer lines	5 Coss pool	8 Sewage lago	on		ter storage		her (specify below)
	r lines 6 Seepage pit	9 Feedyard					A
PROM TO	LITHOLOGIC	CIOG	FROM	How man		THOLOG	C 1 0G
110		o Lou	111.02.00				
	Test log attache	ed					
							,
	TARRET T	O PROCURE					
	UNABLE						
		CHMENT					
	A336	W17,000					
-							
			L				
Z CONTRACTOR'S OF	R LANDOWNER'S CERTIFICA	TION: This water well wa	s 🕡 construc	ted, (2) recor	nstructed, or (3) plu	gged und	er my jurisdiction and was
	ear) 7-27-84			and this recor	d is true to the best	of my kno	wledge and belief. Kansas
Water Well Contractor's		75 This Water We	I Record was	s completed o	n (mo/day/yr) 9	-12-54	
under the business nam	e of Minter Wilson D	Tilling Co.	00000		ure) L.H. Dani		
	pewriter or ball point pen, PLEA epartment of Health and Enviror						
OWNER and retain one	for your records.	OTHOUS OF ENVIOLE			, economi, ropono, m		











950 North Liberty Drive, Columbia City, IN 46725 800.451.2709 / 260.244.7606 www.schraderauction.com



120 Regency Parkway, Ste. 116, Omaha, NE 68114 402.548.4006 / 402.981.8831 www.lundco.com

