Excellent Wildlife Habitat & Hunting

200.451.2709 SchraderAuction.com

Lakes with Great Fishing

935± Acres Tillable Farmland

525± Acres Woodland

Productive Soils

Wonday, June 10th • 5:30 Est

• Əllivasen

ueipu

151

S2 Metar

alliveiuo

sngwnj

Detroit

UBNE

plaitening

Chicag

stjodeuelou

SINOT IS

SUCTION TERMS & CONDITIONS:

ot bebbs ad lliw muimar's Premium will be added to and the total property may compete determined by the Auctioneer. Bids on tracts, tract combinations open bidding on all tracts and combinations during the auction as tracts, any combination of tracts and as a total unit. There will be PROCEDURE: The property will be offered in 34 individual

for an insured closing shall be shared 50:50 between Buyer(s) and thereatter as applicable closing documents are completed. Costs which will take place within 30 days after auction day, or as soon CLOSING: The balance of the purchase price is due at closing, DEED: Seller shall provide a Special Warranty Deed(s) insurance policy in the amount of the purchase price. EVIDENCE OF TITLE: Seller shall provide an owner's title are subject to the Sellers' acceptance or rejection. immediately following the close of the auction. All final bid prices required to enter into Purchase Agreements at the auction site ACCEPTANCE OF BID PRICES: All successful bidders will be inancing, it needed, and are capable of paying cash at closing. CONDITIONAL UPON FINANCING, so be sure you have arranged personal check, or corporate check. YOUR BIDDING IS NOT The down payment may be made in the form of cashier's check DOWN PAYMENT: 10% down payment on the day of auction. he final bid price and included in the contract purchase price.

owned by the current owner. MINERALS: Sale of the property shall include all mineral rights Farm rental income for 2013 shall be prorated to the date of closing. nclude restrictions relative to building and property improvements. (Tracts 1-34) and coal leases (Tracts 1-5 & 8-24). Some leases farm leases for the 2013 crop year and existing oil and gas lease POSSESSION: Possession shall be given at closing subject to the

2014 and thereatter. of the Buyer(s) beginning with taxes due and payable in November REAL ESTATE TEXES: Real estate taxes will be the responsibility

the property. No party shall be deemed an invitee of the property by responsibility for Bidder's safety during any physical inspection or with auction personnel. Further, Seller disclaims any and all Inspection dates have been scheduled and will be statted investigations, inquiries and due diligence concerning the property. for conducting, at their own risk, their own independent inspections, PROPERTY INSPECTION: Each potential Bidder is responsible

boundaries are approximate and have been estimated based on ACREAGE: All tract acreages, dimensions, and proposed

virtue of the offering of the property for sale.

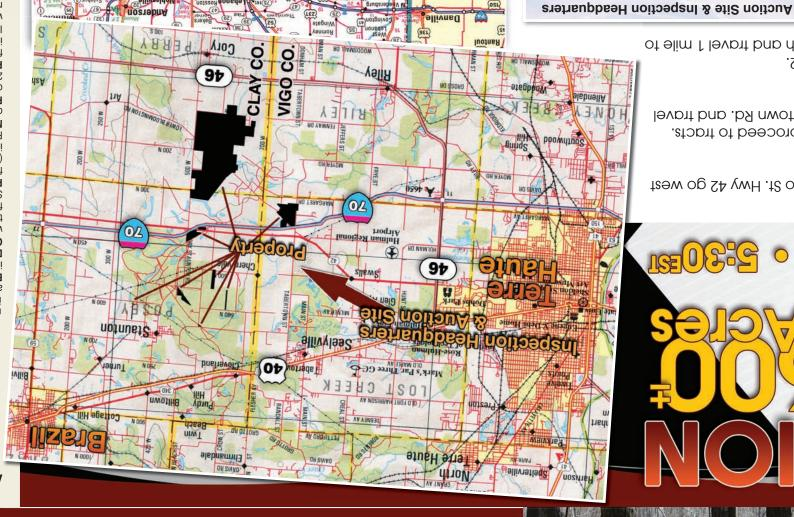
TRACT 34 EASEMENT: Seller reserves an easement 200 feet in will receive a perimeter survey only. and sufficient for providing title insurance. Combination purchases survey. The type of survey performed shall be at the Seller's option successful bidder shall each pay half (50:50) of the cost of the new survey shall be determined solely by the Seller. Seller and are created by the tract divisions in this auction. Any need for a there is no existing legal description or where new boundaries SURVEY: The Seller shall order and provide a new survey where current legal descriptions and/or aerial photos.

sketches and dimensions in the brochure are approximate. Each the property is made by the Seller or the Auction Company. All warranty or representation, either expressed or implied, concerning on bns, sized "SI 3H3HW, SI SA" na no blos gnied si ynegorg the terms and conditions outlined in the Purchase Agreement. The contained in this brochure and all related materials are subject to DISCLAIMER AND ABSENCE OF WARRANTIES: All information representatives are exclusive agents of the Seller. AGENCY: Schrader Real Estate & Auction Company, Inc. and its width (100 teet on each side) of the existing rail line on 1 ract 34.

PART ANNOUNCEMENTS MADE THE DAY OF Isnit et al a suction of the Auctioneer are tinal any question as to the person's credentials, ntness, etc. the right to preclude any person from bidding it there is of the Auctioneer. The Seller and Selling Agents reserve increments of bidding are at the direction and discretion or the Auction Company. Conduct of the auction and accuracy, errors, or omissions is assumed by the Seller verification by all parties relying on it. No liability for its The information contained in this brochure is subject to inquiries, and due diligence concerning the property. her own independent inspections, investigations, potential bidder is responsible for conducting his or

STOCK PHOTOGRAPHY: Some photos may be for STNEMETATS JARO REHTO YNA RO JAIRETAM THE SALE TAKE PRECEDENCE OVER PRINTED

OWNER: RLF Chinook Properties, LLC llustrative purposes and were not taken on the property.



WOR EAN JURE 10th Clay & Vigo Counties Near Terre Haute, Indiana

PROPERTY DIRECTIONS:

4 miles to Co. Rd. 500W. teaw og 24 vwh. 12 ot selim E. ntuos og (82. R1. 23 (51. R1. 23) go south ... Hwy 42 go west

TRACTS 1-24: Turn south and travel 1 mile.

.7 miles to tracts. **TRACTS 32-34:** Continue 3 miles to Tabertown Rd. then turn south on Tabortown Rd. and travel **TRACTS 25-31:** Continue .1 mile and turn north on Cory Staunton Rd. and proceed to tracts.

Tracts 1-24. TRACTS 1-24: Turn east on SR 42 and travel 7.3 miles to CR 500 W. Turn south and travel 1 mile to **FROM TERRE HAUTE:** take I-70 east to St. Rt. 46 go north 2.2 miles to St. Rt. 42.

then turn south and travel .7 miles to tracts 32-34. **TRACTS 32-34:** Turn east and travel 4.3 miles to Tabertown Road Staunton Rd. turn north and proceed to Tracts 25-31. TRACTS 25-31: Turn east on SR 42 and travel 7.2 miles to Cory

AUCTION SITE: DIRECTIONS TO THE INSPECTION HEADQUARTERS AND

Address: 599 South Tabortown Road, Terre Haute, IN. THE WABASH FAMILY SPORTS CENTER

north (left) .6 miles to the facility. 42. At St. Hwy 42, go east (right) 4.3 miles to Tabortown Road. At Tabortown Road go Take I-70 east to Exit 11 (St. Hwy 46) and go north 2.2 miles to St. Hwy

to the facility. selim 6. (tight) 7 miles to Tabortown Road. At Tabortown Road go north (right) .6 miles TA. 24 WH .12 of alim E. Aluos og bna (95, Hwy 59) and go south .3 mile to 51, Hwy 42. At

Wabash Valley Family Sports Center, INSPECTION HEADQUARTERS:

SPORTS CENTER

FAMILY

Monday, June 10th • 12:30PM-2:30PM Tuesday, May 28th • 4:00PM-6:00PM Thursday, May 16th • 4:00PM-6:00PM 599 South Tabortown Road, Terre Haute, IN.

and for additional information. Meet a Schrader Representative with any questions

10 Minutes East of Terre Haute 50 Minutes West of Indianapolis

EVANSVIII




 Itel Estate and Auction Company, Inc.
 800.451.2709

Monday, June 10th At The Wabash Valley Family Sports Center - Terre Haute, IN







IN Auctioneer #AU09200182 R. D. Schrader Broker #PB21300150 #VC03001204

800,451,2709 moo.noitouAlebouhas

Auctioneer

Lakes with Great Fishing

525± Acres Woodland

Excellent Wildlife Habitat & Hunting

935± Acres Tillable Farmland **Productive Soils**

34 Tracts Ranging from 1.7 to 109 Acres Near Terre Haute, Indiana • Clay & Vigo Counties Just 1 Hour West of Indianapolis - Off I-70



SGHRADER

ONLINE BIDDING

AVAILABLE

=S1

SchraderAuction.com

800.451.2709

Near Terre Haute, Indiana • Clay & Vigo Counties 34 Iracts Ranging from 1.7 to 109 Acres

Excellent Wildlife Habitat & Hunting

200.451.2709 SchraderAuction.com

Lakes with Great Fishing

935± Acres Tillable Farmland

525± Acres Woodland

Productive Soils

Wonday, June 10th • 5:30 Est

SUCTION TERMS & CONDITIONS:

ot bebbs ad lliw muimar's Premium will be added to and the total property may compete determined by the Auctioneer. Bids on tracts, tract combinations open bidding on all tracts and combinations during the auction as tracts, any combination of tracts and as a total unit. There will be PROCEDURE: The property will be offered in 34 individual

for an insured closing shall be shared 50:50 between Buyer(s) and thereatter as applicable closing documents are completed. Costs which will take place within 30 days after auction day, or as soon CLOSING: The balance of the purchase price is due at closing, DEED: Seller shall provide a Special Warranty Deed(s) insurance policy in the amount of the purchase price. EVIDENCE OF TITLE: Seller shall provide an owner's title are subject to the Sellers' acceptance or rejection. immediately following the close of the auction. All final bid prices required to enter into Purchase Agreements at the auction site ACCEPTANCE OF BID PRICES: All successful bidders will be inancing, it needed, and are capable of paying cash at closing. CONDITIONAL UPON FINANCING, so be sure you have arranged personal check, or corporate check. YOUR BIDDING IS NOT The down payment may be made in the form of cashier's check DOWN PAYMENT: 10% down payment on the day of auction. he final bid price and included in the contract purchase price.

owned by the current owner. MINERALS: Sale of the property shall include all mineral rights Farm rental income for 2013 shall be prorated to the date of closing. nclude restrictions relative to building and property improvements. (Tracts 1-34) and coal leases (Tracts 1-5 & 8-24). Some leases farm leases for the 2013 crop year and existing oil and gas lease POSSESSION: Possession shall be given at closing subject to the

2014 and thereatter. of the Buyer(s) beginning with taxes due and payable in November REAL ESTATE TEXES: Real estate taxes will be the responsibility

the property. No party shall be deemed an invitee of the property by responsibility for Bidder's safety during any physical inspection or with auction personnel. Further, Seller disclaims any and all Inspection dates have been scheduled and will be statted investigations, inquiries and due diligence concerning the property. for conducting, at their own risk, their own independent inspections, PROPERTY INSPECTION: Each potential Bidder is responsible

boundaries are approximate and have been estimated based on ACREAGE: All tract acreages, dimensions, and proposed

virtue of the offering of the property for sale.

TRACT 34 EASEMENT: Seller reserves an easement 200 feet in will receive a perimeter survey only. and sufficient for providing title insurance. Combination purchases survey. The type of survey performed shall be at the Seller's option successful bidder shall each pay half (50:50) of the cost of the new survey shall be determined solely by the Seller. Seller and are created by the tract divisions in this auction. Any need for a there is no existing legal description or where new boundaries SURVEY: The Seller shall order and provide a new survey where current legal descriptions and/or aerial photos.

sketches and dimensions in the brochure are approximate. Each the property is made by the Seller or the Auction Company. All warranty or representation, either expressed or implied, concerning on bns, sized "SI 3H3HW, SI SA" na no blos gnied si ynegorg the terms and conditions outlined in the Purchase Agreement. The contained in this brochure and all related materials are subject to DISCLAIMER AND ABSENCE OF WARRANTIES: All information representatives are exclusive agents of the Seller. AGENCY: Schrader Real Estate & Auction Company, Inc. and its width (100 teet on each side) of the existing rail line on 1 ract 34.

PART ANNOUNCEMENTS MADE THE DAY OF Isnit et al a suction of the Auctioneer are tinal any question as to the person's credentials, ntness, etc. the right to preclude any person from bidding it there is of the Auctioneer. The Seller and Selling Agents reserve increments of bidding are at the direction and discretion or the Auction Company. Conduct of the auction and accuracy, errors, or omissions is assumed by the Seller verification by all parties relying on it. No liability for its The information contained in this brochure is subject to inquiries, and due diligence concerning the property. her own independent inspections, investigations, potential bidder is responsible for conducting his or

STNEMETATS JARO REHTO YNA RO JAIRETAM THE SALE TAKE PRECEDENCE OVER PRINTED

OWNER: RLF Chinook Properties, LLC llustrative purposes and were not taken on the property. STOCK PHOTOGRAPHY: Some photos may be for • Əllivasen

ueipu

151

S2 Metar

alliveiuo

sngwnj

Detroit

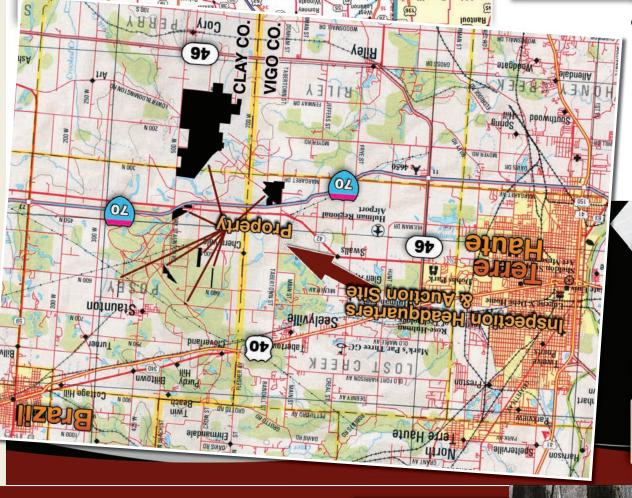
UBNE

plaitening

Chicag

stjodeuelou

SINOT IS



10 Minutes East of Terre Haute

50 Minutes West of Indianapolis

EVANSVIII

WOR EAN JURE 10th Clay & Vigo Counties Near Terre Haute, Indiana

PROPERTY DIRECTIONS:

4 miles to Co. Rd. 500W. teaw og 24 vwh. 12 ot selim E. ntuos og (82. R1. 23 (51. R1. 23) go south ... Hwy 42 go west

TRACTS 1-24: Turn south and travel 1 mile.

.7 miles to tracts. **TRACTS 32-34:** Continue 3 miles to Tabertown Rd. then turn south on Tabortown Rd. and travel **TRACTS 25-31:** Continue .1 mile and turn north on Cory Staunton Rd. and proceed to tracts.

Tracts 1-24. TRACTS 1-24: Turn east on SR 42 and travel 7.3 miles to CR 500 W. Turn south and travel 1 mile to **FROM TERRE HAUTE:** take I-70 east to St. Rt. 46 go north 2.2 miles to St. Rt. 42.

then turn south and travel .7 miles to tracts 32-34. **TRACTS 32-34:** Turn east and travel 4.3 miles to Tabertown Road Staunton Rd. turn north and proceed to Tracts 25-31. TRACTS 25-31: Turn east on SR 42 and travel 7.2 miles to Cory

AUCTION SITE: DIRECTIONS TO THE INSPECTION HEADQUARTERS AND

Address: 599 South Tabortown Road, Terre Haute, IN. THE WABASH FAMILY SPORTS CENTER

north (left) .6 miles to the facility. 42. At St. Hwy 42, go east (right) 4.3 miles to Tabortown Road. At Tabortown Road go Take I-70 east to Exit 11 (St. Hwy 46) and go north 2.2 miles to St. Hwy

to the facility. selim 6. (tight) 7 miles to Tabortown Road. At Tabortown Road go north (right) .6 miles TA. 24 WH .12 of alim E. Aluos og bna (95, Hwy 59) and go south .3 mile to 51, Hwy 42. At

Wabash Valley Family Sports Center, INSPECTION HEADQUARTERS:

SPORTS CENTER

FAMILY

Auction Site & Inspection Headquarters

Monday, June 10th • 12:30PM-2:30PM Tuesday, May 28th • 4:00PM-6:00PM Thursday, May 16th • 4:00PM-6:00PM 599 South Tabortown Road, Terre Haute, IN.

and for additional information. Meet a Schrader Representative with any questions

 Itel Estate and Auction Company, Inc.
 800.451.2709



Monday, June 10th At The Wabash Valley Family Sports Center - Terre Haute, IN







IN Auctioneer #AU09200182 R. D. Schrader Broker #PB21300150 #VC03001204

800,451,2709 moo.noitouAlebouhas

Near Terre Haute, Indiana • Clay & Vigo Counties

Auctioneer

34 Iracts Ranging from 1.7 to 109 Acres

Lakes with Great Fishing

525± Acres Woodland

Excellent Wildlife Habitat & Hunting

935± Acres Tillable Farmland **Productive Soils**

34 Tracts Ranging from 1.7 to 109 Acres Near Terre Haute, Indiana • Clay & Vigo Counties Just 1 Hour West of Indianapolis - Off I-70

SGHRADER

ONLINE BIDDING

AVAILABLE

=S1

SchraderAuction.com

800.451.2709

84 Tracts Ranging from 1.7 to 109 Acres

Just 1 Hour West of Indianapolis - Off I-70

Monday, June 10th • 5:30EST

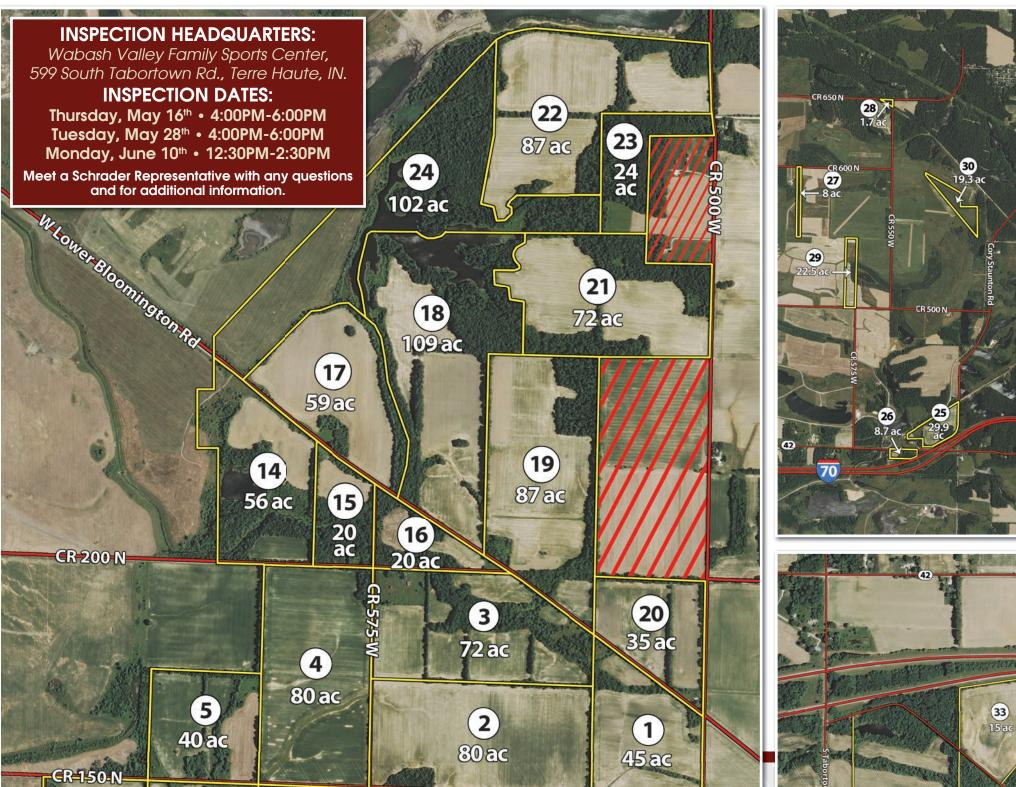
At The Wabash Valley Family Sports Center - Terre Haute, IN



DON'T MISS THIS OPPORTUNITY TO PURCHASE PRODUCTIVE FARMLAND, POTENTIAL BUILDING SITES & RECREATIONAL TRACTS. IN THE SCHRADER METHOD OF AUCTION YOU MAY PUT TOGETHER THE COMBINATION OF TRACTS THAT BEST FITS YOUR NEEDS!

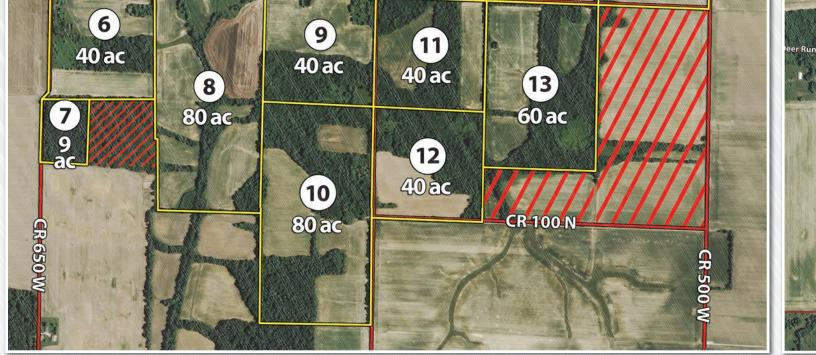
es

TRACT	ACRES	FSA TILLABLE ACRES	WOODS & TREES	LAKE (IMPROVEMENT)
1	45	36.89	Х	
2	80	74.57		
3	72	44.91	Х	
4	80	72.99		
5	40	33.65		
6	40	20.92	Х	
7	9		Х	
8	80	57.90	Х	
9	40	19.30	Х	
10	80	35.80	Х	
11	40	18.93	Х	
12	40	14.92	Х	
13	60	27.73	Х	
14	56	19.50	Х	Х
15	20	5.80	Х	
16	20	9.13	Х	
17	59	38.50	Х	
18	109	54.60	Х	Х
19	87	66.76	Х	
20	35	30.05		
21	72	45.76	Х	
22	87	68.00	Х	
23	24		Х	
24	102	30±	Х	Х
25	29.9	18.83	Х	
26	8.7	3.57	Х	(38' x 62' steel sided building constructed in 1960 with height of 16')
27	8	5.76	Х	
28	1.7		Х	
29	22.5	19±	Х	
30	19.3			
31	1.8			
32	72	49.87	Х	
33	15	12.89		
34	45		Х	










TRACTS 17, 18 & 24



34 45 ac

32





TRACT 14

You may bid online during the auction at **www. schraderauction.com**. You must register by **May 31**st to bid online. For information on registering for online bidding, call Schrader Auction Company at **800-451-2709**.

Contact Auction Company for Detailed Information Book with Additional Due-Diligence Materials on the Property.







84 Tracts Ranging from 1.7 to 109 Acres

Just 1 Hour West of Indianapolis - Off I-70

Monday, June 10th • 5:30EST

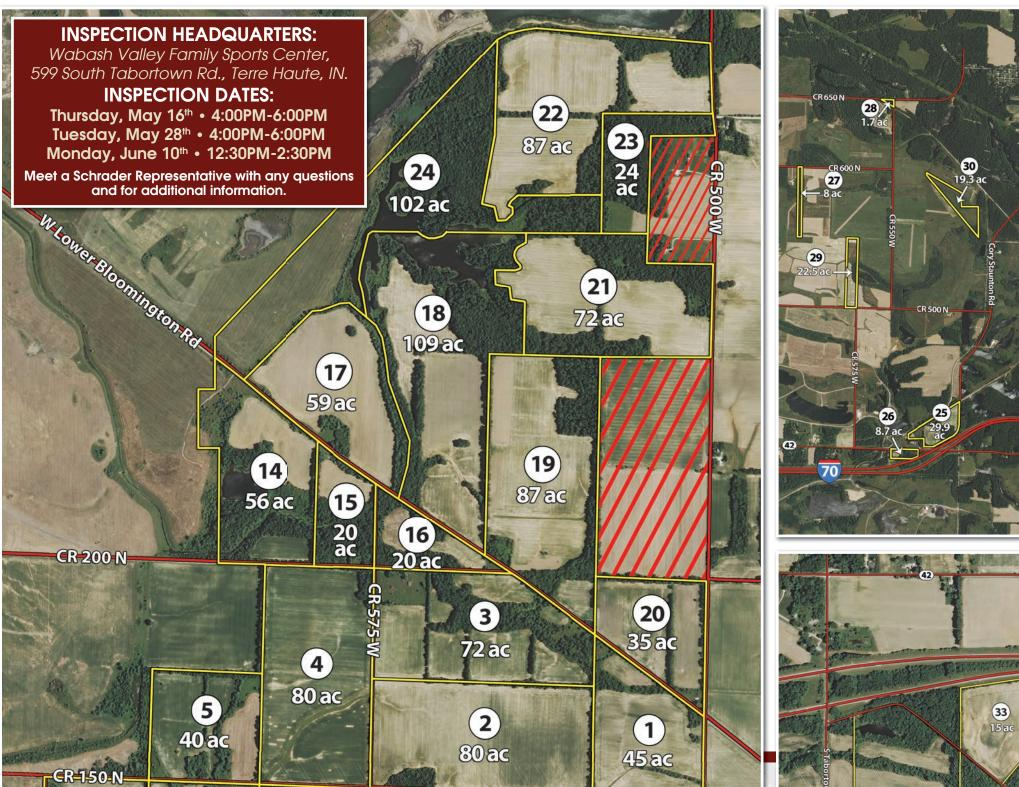
At The Wabash Valley Family Sports Center - Terre Haute, IN



DON'T MISS THIS OPPORTUNITY TO PURCHASE PRODUCTIVE FARMLAND, POTENTIAL BUILDING SITES & RECREATIONAL TRACTS. IN THE SCHRADER METHOD OF AUCTION YOU MAY PUT TOGETHER THE COMBINATION OF TRACTS THAT BEST FITS YOUR NEEDS!

es

TRACT	ACRES	FSA TILLABLE ACRES	WOODS & TREES	LAKE (IMPROVEMENT)
1	45	36.89	Х	
2	80	74.57		
3	72	44.91	Х	
4	80	72.99		
5	40	33.65		
6	40	20.92	Х	
7	9		Х	
8	80	57.90	Х	
9	40	19.30	Х	
10	80	35.80	Х	
11	40	18.93	Х	
12	40	14.92	Х	
13	60	27.73	Х	
14	56	19.50	Х	Х
15	20	5.80	Х	
16	20	9.13	Х	
17	59	38.50	Х	
18	109	54.60	Х	Х
19	87	66.76	Х	
20	35	30.05		
21	72	45.76	Х	
22	87	68.00	Х	
23	24		Х	
24	102	30±	Х	Х
25	29.9	18.83	Х	
26	8.7	3.57	Х	(38' x 62' steel sided building constructed in 1960 with height of 16')
27	8	5.76	Х	
28	1.7		Х	
29	22.5	19±	Х	
30	19.3			
31	1.8			
32	72	49.87	Х	
33	15	12.89		
34	45		Х	







INFORMATION BOOKLET



TRACTS 17, 18 & 24



TRACT 2 A ANTA SHARW THE REAL AND A MARKED

32



by **May 31**st to bid online. For information on registering for online bidding, call Schrader Auction Company at **800-451-2709**.

TRACT 14

Contact Auction Company for Detailed Information Book with Additional Due-Diligence Materials on the Property.





