# LAND AUCTION



# SP/S ACRES

- 376 CROPLAND ACRES (FSA)
- 5 MILES SOUTH OF INDIANOLA
- 2 WELLS FOR CENTER PIVOT
  - & FLOOD IRRIGATION

## MISSISSIPPI FARM C INFORMATION BOOKLET

SCHRADER
Real Estate & Auction Co., Inc.
800.451.2709
SchraderAuction.com



IN COOPERATION WITH: WALKER AUCTIONS 901.322.2139



Held at the Washington County Convention Center - Greenville, MS

WEDNESDAY, OCTOBER 22ND • 10AM



#### **DISCLAIMER:**

This information booklet includes information obtained or derived from third-party sources. Although believed to be accurate and from reliable sources, such information is subject to verification and is not intended as a substitute for a prospective buyer's independent review and investigation of the property. Prospective buyers are responsible for completing their own due diligence.

THIS PROPERTY IS OFFERED "AS IS, WHERE IS". NO WARRANTY OR REPRESENTATION, STATED OR IMPLIED, IS MADE CONCERNING THE PROPERTY. Without limiting the foregoing, Owner, Auction Company and Cooperating Broker, and their respective agents and representatives, assume no liability for (and disclaim any and all promises, representations and warranties with respect to) the information and reports contained herein.

Seller: Proventus II, LLC

Auction Company: Schrader Real Estate and Auction Company, Inc.



MIssissippi Auction Firm #1411F Mississippi Auctioneer: Rex D. Schrader II #1410



Mississippi Broker, Lance E. Walker #BR14289 1930 Exeter Rd. Germantown, TN 38138 901.322.2139

Mississippi Real Estate Firm: #15128

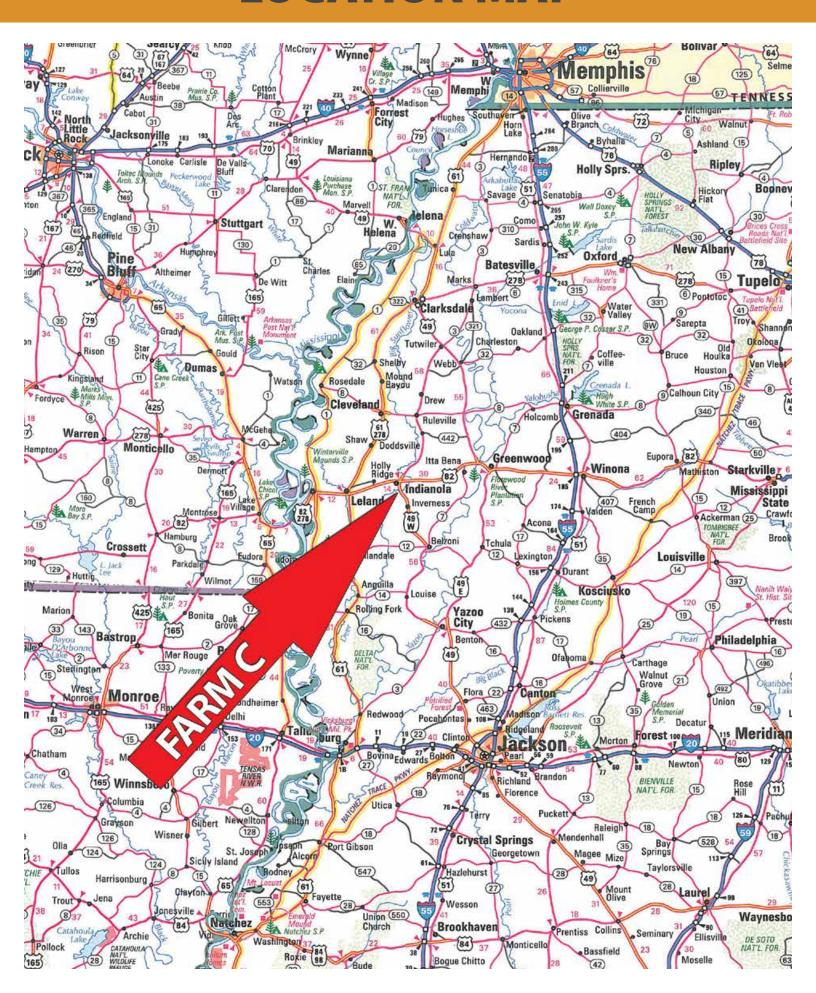
#### **BOOKLET INDEX**

- LOCATION MAP & GAZETEER MAP
- AERIAL MAPS
- LEGAL DESCRIPTIONS
- SURVEYS
- SOIL MAPS & SOIL TESTS
- YIELD INFORMATION
- FSA INFORMATION & MAPS
- MINERAL RIGHTS
- WELL & IMPROVEMENTS SUMMARY
- IRRIGATION SUMMARY
- TAX RECORDS
- PRELIMINARY TITLE

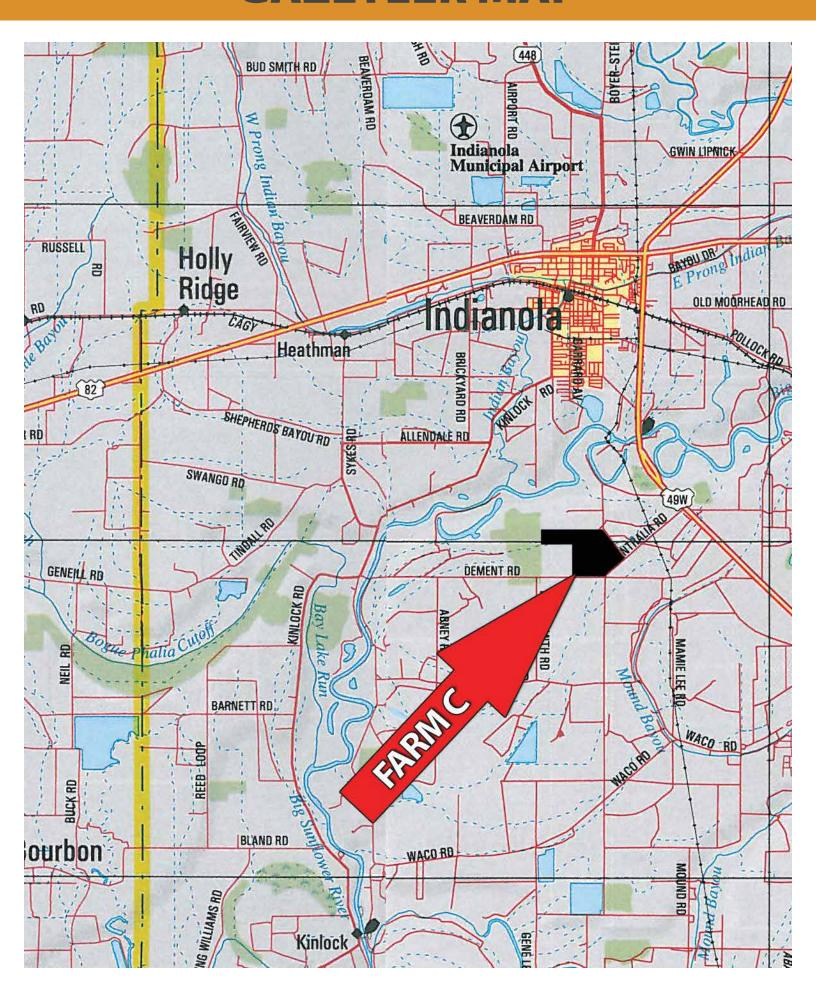


# **MAPS**

#### **LOCATION MAP**



#### **GAZETEER MAP**



#### **AERIAL MAP**



#### **LEGAL DESCRIPTION**

Date: May 24, 2011

R.E.# PR2-6 Sunflower 49

#### EXHIBIT A

#### AGRICULTURAL LEASE

FARMLAND MANAGEMENT SERVICES,

LESSOR

AND

PATTERSON & SONS PARTNERSHIP,

LESSEE

#### **Legal Description**


the following

described real property lying and being situate in Sunflower County Mississippi, to-wit:

404 acres, more or less, in Section 19 and Section 20, Township 18 North, Range 4 West, Sunflower County, Mississippi, described as follows: Commence at the northeast corner of Section 20, Township 18 North, Range 4 West; thence West along said section line 2390.4 feet; thence South 1 degree 44' East 2631.4 feet to the north boundary of a public road; thence South 50 degree 19' West along said road 19966.8 feet to the point of beginning; thence continue South 50 degree 19' West 2152.1 feet to the corner of Sections 19, 10, 29, and 30; thence West 2662.85 feet to the southwest corner of the SE1/4 of Section 19; thence North 2640 feet to the center of Section 19; thence West 2696.35 feet to the southwest corner of the NW1/4 of said section; thence North on west line of said section 1320 feet to northwest corner of SW1/4 of NW1/4 of said section; thence East 5292.70 feet to the northeast corner 35 degree 47' 40" East 3001.6 feet to the point of beginning.


Subject to all rights-of-way easements for roads, canals and all public utilities.

#### **SURVEY MAP**



## **SOIL INFORMATION**

#### **SOIL MAP**



Soils

State: Mississippi
County: Sunflower
Location: 2-22N-4W
Township: District 5
Acres: 616.29
Date: 7/2/2014







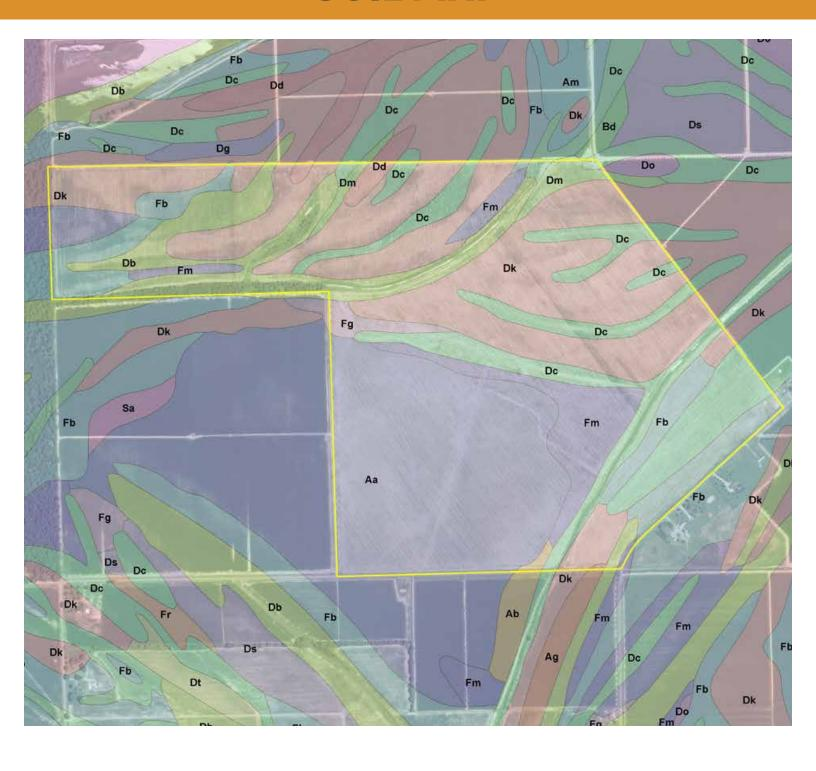
Area S	Symbol: MS1	33, Soil	Area Ver	sion: 8											
Code	Soil Description	Acres	Percent of field	Non-Irr Class Legend	Non- Irr Class	Common bermudagrass	Corn	Cotton lint	Improved bermudagrass	Rice	Rice Irrigated	Soybeans	Tall fescue	Tall fescue Irrigated	Wheat
Dc	Dowling soils, overwash phases (sharkey)	223.68	36.3%		IVw	4.5						30			45
Fb	Forestdale silt loam, 0.5 to 3 percent slopes	166.20	27.0%		IIIw	6.5	50	600			130	35	9		40
Dk	Dundee silt loam, 0 to 3 percent slopes	105.84	17.2%		llw		85	750	9			40	9		45
Fm	Forestdale silty clay loam, 0.5 to 3 percent slopes	52.90	8.6%		IIIw	6.5	50	600			130	35	9		40
Fg	Forestdale silty clay, 0.5 to 3 percent slopes	31.98	5.2%		IIIw	6.5	50	600			130	35	9		40
Ds	Dundee very fine sandy loam, 0 to 3 percent slopes	21.30	3.5%		llw		85	750	9			40	9		45

#### **SOIL MAP**

Fc	Forestdale silt loam, 3 to 7 percent slopes	9.29	1.5%		IIIw	6.5	50	600			130	35	9		40
Fr	Forestdale very fine sandy loam, 0.5 to 3 percent slopes	2.95	0.5%		IIIw	6.5	50	600			130	35	9		40
Ag	Alligator silty clay, 0.5 to 3 percent slopes	2.15	0.3%		IIIe	6.5		550	9	6		30	9	45	47
				ghted Av	•				1.9		00.0			0.2	42.9

Field borders provided by Farm Service Agency as of 5/21/2008. Aerial photography provided by Aerial Photography Field Office.

#### **SOIL MAP**



### **YIELD INFORMATION**

FARMLAND MANAGEMENT SERVICES CROP YIELD REPORT

Crop Year: 2011

FARM NAME: Sunflower 49

OPERATOR NAME: Patterson + Sons

FIELD\*

NUMBER	ACRES	CROP	YIELD	COMMENTS
/	109.46	Soy beans	63	good start, good growing conditions
3	95.76	11	63	grading contentions
4	21.22	"	63	11
5	108.14	"	63	u/
6	42,25	//	63	1)
		3		v v

<sup>\*</sup> Please attach field maps indicating crop location.



Farm: 3993 Tract: 439

0 500 1,000 2,000 3,000

Wetland Determination Identifiers

Restricted use

VLimited Restrictions

Exempt from Conservation
Compliance Provisions



USDA Farm Service Agency Sunflower County, Mississippi Printed Date: August 17, 2010 Photography Date: 2009

Feet

4,000

Disclaimer: Wetland identifiers do not represent size, shape, or specific determination of area. Refer to your original determination (CPA-026 and attached maps) for exact wetland boundaries and determinations, or contact NRCS.

FARMLAND MANAGEMENT SERVICES CROP YIELD REPORT

Crop Year: 2012

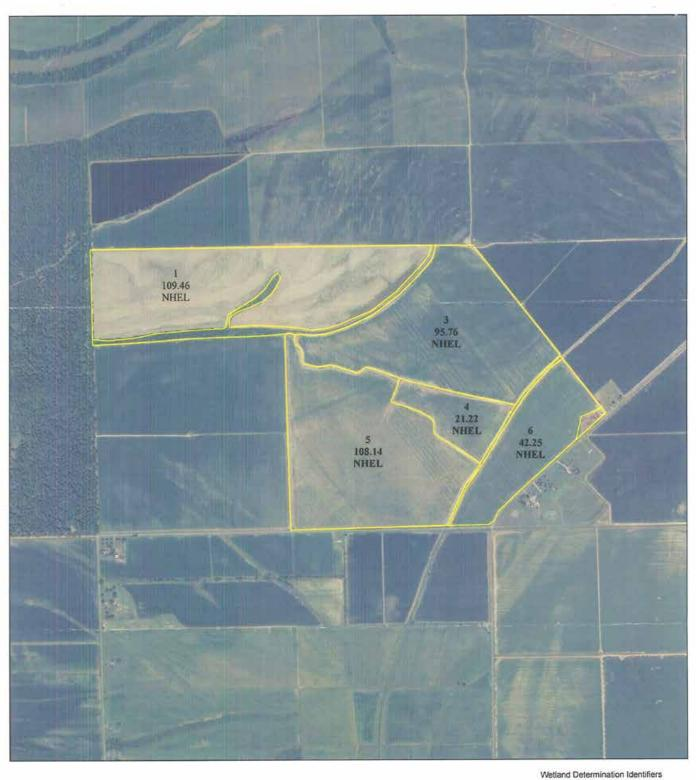
FIELD\*

FARM NAME: SUNFlower 49

OPERATOR NAME: Patterson + Sons

NUMBER	ACRES	CROP	YIELD	COMMENTS	
/	109.46	Soybeans	54	turrow-innigated	
3	95.76	Soybeans	48	pivet-irrinated	
4	21.22	Soybeans	48	pivot-intigated	
5	108.14	Soybeans	48	pivot-irrigated	
6	42,25	Sybeurs	48	pivot-irrigated	
		1		7	

<sup>\*</sup> Please attach field maps indicating crop location.



Farm: 3993 Tract: 439

0 500 1,000 2,000

4,000

Pestricted use

VLimited Restrictions

Exempt from Conservation
Compliance Provisions



Printed Date: August 17, 2010 Photography Date: 2009


Disclaimer: Wetland identifiers do not represent size, shape, or specific determination of area. Refer to your original determination (CPA-026 and attached maps) for exact wetland boundaries and determinations, or contact NRCS.

3,000

			-
FARMLAND MANAGEMENT SERVICES	FMS FARM NAME:	Sunflower 49	
CROP YIELD REPORT			
Crop Year: 2013	OPERATOR NAME:	Patterson + Sons	

FIELD* NUMBER	ACRES	CROP	YIELD	COMMENTS
1	109.46	SOY	52	Had a few problems with the pivot this year
3	25.76	Soy	52	
4	21.22	501	52	
5	108.14	Soy	52	
6	42,25	Soy	52	
			_	
				lt .

<sup>\*</sup> Please attach field maps indicating crop location.



USDA Farm Service Agency Sunflower County, Mississippi

Printed Date:

June 18, 2008

Photography Date: 2007

Disclaimer: Wetland identifiers do not represent size, shape, or specific determination of area. Refer to your original determination (CPA-026 and attached maps) for exact wetland boundaries and determinations, or contact NRCS.

#### **CROP REPO**

FARM NAME: SLUKBOLDES 49 FAIM # 3893 FARMLAND MANAGEMENT SERVICES

CROP INFORMATION REPORT Crop Year: 2011

FIELD \*

OPERATOR NAME: Left cuson & Sons Farm

FERTILIZER

PLANTING

NUMBER	ACRES	CROP	VARIETY	DATE	LBS ACTUAL/ACRE		TILLAGE METHOD - (Circle all that apply)
,	109.46	Soybeans	ASGNOW 4605	5-14-11	Ä		No-Till - Moldboard Plow - Chisel Plow (Disk) (Field Cultivate - Strip Till
٣	95.76	Soybeans	_	5-13-11	Ä	K: No-Till	No-Till - Moldboard Plow - (Chisel Plow - Disk) (Field Cultivate) - Strip Till
4	21.22	Soy beans	Asgrow	5-13-11	Ä	K: No-Till	No-Till - Moldboard Plow - Chisel Plow Disk Field Cultivates - Strip Till
5	108.14	Soybeans	١.	5-13-11	Ä	K: No-Till	No-Till - Moldboard Plow (Chisel Plow Disk)-(Field Cultivate)- Strip Till
9	42.29	Soybeans		5-13-11		K: No-Till	No-Till - Moldboard Plow Chisel Plow Disk Field Cultivate - Strip Till
						K: No-Till	No-Till - Moldboard Plow - Chisel Plow - Disk - Field Cultivate - Strip Till
						K: No-Till	No-Till – Moldboard Plow – Chisel Plow – Disk – Field Cultivate – Strip Till
							No-Till - Moldboard Plow - Chisel Plow - Disk - Field Cultivate - Strip Till
					Ä		No-Till - Moldboard Plow - Chisel Plow - Disk - Field Cultivate - Strip Till
						K: No-Till	No-Till – Moldboard Plow – Chisel Plow – Disk – Field Cultivate – Strip Till
						K: No-Til	No-Till - Moldboard Plow - Chisel Plow - Disk - Field Cultivate - Strip Till
					ä		No-Till - Moldboard Plow - Chisel Plow - Disk - Field Cultivate - Strip Till
						K: No-Til	No-Till - Moldboard Plow - Chisel Plow - Disk - Field Cultivate - Strip Till
					:ĕ	K: No-Til	No-Till - Moldboard Plow - Chisel Plow - Disk - Field Cultivate - Strip Till
						K: No-Til	No-Till - Moldboard Plow - Chisel Plow - Disk - Field Cultivate - Strip Till
FIELD NUMBER	LIMESTONE ** APPLIED/ACRE	*	HERBICIDE TYPE OF APPLICATION (Circle)	SH	HERBICIDES USED – Include rate/acre	Include rate/acre	INSECTICIDE USED – Include rate/acre
/		Н	PER POST BAND SPOT	Latias 1.	withere Sea	as laintface Separace 2/2 sintsface.	Bauthroid 20ints/acre Belt. 1/202/acre
		PPI (PR)E	ROST BAND SPOT	Rounday 2	22 02. 30, 20,00		Orthere 1/2 16, 1000
		$ \mathcal{V} $	POST BAND SPOT	1			
2		PPI (BRC)	CPOSTO BAND SPOT	Latigo 10,	lointlaure Seg	Sequence 2/2 mints/acre	ucra Baythroid, 2 pints/acre, Belt, 1/2 oz/acre
			POST BAND		١.	1	orthene
		PPI PRE	POST BAND SPOT	,	1		
+		PPI CPRO	PPI CERP COST BAND SPOT	Catigo Inint	lacre	Sequence 21/2 wints/acre	"e Baythroid 2 wints lacore Belt 1/2 02/acre
		PPI PRE	POST BAND SPOT	2	02. 100		Orthene, 1/2
		PPI PRE	POST BAND SPOT				
5		PPI CPRE	FOST BAND SPOT	Latigo 100	laintlaine Sea	Seguence 2/2 sints/acre	e Barthroid, 2pints/aure, Belt 1/202, Jacob
		PPI PRE	POST BAND SPOT	١.	1.0	1 1	
		PPI PRE	POST BAND SPOT				
8		PPI PRE	POST BAND SPOT				
		PPI (PRE)	ROS)		ointlacre Sea	lacre Sequence 2/2 wints ner acre	acord Barthroid 2 pints facue Belt 1/2 02, facue
		PPI PRE		Rounday 27 02	12 ner aco		Orthene "12 16. 1 4cre
* Dlooco	* Diose attach Gald "	and the distant	ľ				

\* Please attach field maps indicating crop location. \*\* Please submit copies of limestone invoices and field map indicating area applied.

COMMENTS: Latigo and Sequence were explied preemonge, Rounday and all insecticides were postemongs applied, All land was also nowed up the previous fall,

#### 1 CROP REPO 1

Sunflower, Mississippi

FSA - 578 (02-01-91)

Farm Number: 3993

PATTERSON & SONS PARTNERSHIP 299 FRONT ST ANGUILLA, MS 38721-9423 Operator Name and Address

# REPORT OF COMMODITIES **FARM SUMMARY**

PROGRAM YEAR: 2011

DATE: 7-19-2011

PAGE: 2

Cropland: 376.9

Farmland: 396.0

Revision: Original:

NOTE:

The authority for collecting the following information is Pub.L 107-76. This authority allows for the collection of information without prior OMB approval mandated by the Paperwork Reduction Act of 1995. The data will be used to determine eligibility for assistance. Furnishing the data is voluntary, however, without it assistance cannot be provided. The data may be furnished to any agency responsible for enforcing the provisions of the Act. Producer Name 00 Share C/C Share C/C Share C/C Share

Operator's Signature (By) OPERATOR'S CERTIFICATION: I certify to the best of my knowledge and belief that the acreage of crops and land uses listed herein are true and correct and that all required crops and land uses have been reported for the farms as applicable. The signing of this form gives FSA representatives authorization to enter and inspect crops and land uses on the above identified land. Crop/ Commodity PATTERSON & SONS PARTNERSHIP Variety/ Type COM Irrigation Practice Intended Use GR. Reported Quantity 376.90 SOYBN Determined Quantity 100.00 Crop/ Commodity Date Variety/ Type Irrigation Practice Intended Use Reported Quantity Determined Quantity

This program or activity will be conducted on a nendiscriminatory basis without regard to race, color, religion, national origin, sex, age, marital status, or disability hillie ( Mas ya

Sunflower, Mississippi

FSA - 578 (02-01-91)

Farm Number: 3993

Operator Name and Address

PATTERSON & SONS PARTNERSHIP 299 FRONT ST ANGUILLA, MS 38721-9423

# REPORT OF COMMODITIES FARM AND TRACT DETAIL LISTING

Revision: Cropland: 376.9


PROGRAM YEAR: 2011

DATE: 7-19-2011 PAGE: 1

Original:

Farmland: 396.0

Tract Number	CLU/ Field	Crop/ Commodity	Variety/ Type	ty/ Irr	Int	Actual Use	Land Use	C/C Status	Repo	Reporting Unit	Reported Quantity	Determined Quantity	Crop	Official /Measured		Planting Date	Planting Period	End
439	-	SOYBN	COM	z	GR			-	1	A	109.50		Yes		5-1	5-14-2011		
		Pro	Producer PATTERSON & SONS PARTNERSHIP	TERSON &	SONS P	ARTNERSH	Ь		Share 100.00	00.00		RMA Unit	ŧ					
	3	SOYBN	COM		N GR			-	4	_	95.80		Yes		5-1	5-13-2011		
		Pro	Producer PATTERSON & SONS PARTNERSHIP	TERSON 8	SONS P	ARTNERSH	۵		Share 100.00	00.00		RMA Unit	ij					
	4	SOYBN	COM	z	GR			_	4	4	21.20		Yes		5-1	5-13-2011		
		Pro	Producer PATTERSON & SONS PARTNE	TERSON 8	SONS P	<b>ARTNERSHIP</b>	۵		Share 100.00	00.00		RMA Unit	Ħ					
	2	SOYBN	COM		N GR			-	٩	٧	108.10		Yes		5-1;	5-13-2011		
		Pro	Producer PATTERSON & SONS PARTNERSHIP	TERSON 8	SONS P	RTNERSH	Ы		Share 100.00	00.00		RMA Unit	ij					
	9	SOYBN	COM		N GR			_	٩		42.30		Yes		5-1	5-13-2011		
		Pro	Producer PATTERSON & SONS PARTNERSHIP	TERSON 8	SONS P	RTNERSH	۵		Share 100.00	00.00		RMA Unit	æ					
Cr/Co SOYBN	Var/Type COM	Cr/Co Var/Type Irr Prc Int Use Non-Irrig SOYBN COM N GR 376.90	Int Use GR	Non-Irrig 376.90	Irrigated	d Cr/Co		Var/Type	Irr Pro	Int Use	Non-Irrig	Irrigated	Cr/Co	Var/Type	Irr Prc	Int Use	Non-Irrig	Irrigated
Photo Number/Legal Description: E-21 S19,20, T18N, R4W	r/Legal De.	scription: E-2	21 \$19,20, 7	718N, R4W														
	Cropland: 376.90	376.90		Re	ported on	Reported on Cropland: 376.90	06.92				Difference: 0.00	0.00		Report	ed on Non	Reported on Non-Cropland: 0	0 :	



49	
Sun Flower	
FARM NAME:	

OPERATOR NAME: Patterson + Sons

FARMLAND MANAGEMENT SERVICES
CROP INFORMATION REPORT
Crop Year: 2012

		7	701		3 ]		LO	0	1					1		
	TILLAGE METHOD - (Circle all that apply)	No-Till - Moldboard Plow - Chisel Plow (Disk) (Field Cultivate) Strip Till	No-Till - Moldboard Plow - Chisel Plow - Disky (Field Cultivate) - Strip Till	No-Till - Moldboard Plow - Chisel Plow - Dis A-Field Cultivate - Strip Till	No-Till - Moldboard Plow - Chisel Plow - Disp-Greid Cultivate - Strip Till	No-Till – Moldboard Plow – Chisel Plow (Disk) (Field Cultivate →Strip Till	No-Till - Moldboard Plow - Chisel Plow - Disk - Field Cultivate - Strip Till	No-Till - Moldboard Plow - Chisel Plow - Disk - Field Cultivate - Strip Till	No-Till - Moldboard Plow - Chisel Plow - Disk - Field Cultivate - Strip Till	No-Till - Moldboard Plow - Chisel Plow - Disk - Field Cultivate - Strip Till	No-Till - Moldboard Plow - Chisel Plow - Disk - Field Cultivate - Strip Till	No-Till - Moldboard Plow - Chisel Plow - Disk - Field Cultivate - Strip Till	No-Till - Moldboard Plow - Chisel Plow - Disk - Field Cultivate - Strip Till	No-Till - Moldboard Plow - Chisel Plow - Disk - Field Cultivate - Strip Till	No-Till - Moldboard Plow - Chisel Plow - Disk - Field Cultivate - Strip Till	No-Till - Moldboard Plow - Chisel Plow - Disk - Field Cultivate - Strip Till
	RE	K: 0	K: 0	K: 0	К: О	K: 0	К:	.X	Ж.	:2	Ά.	:3	:3	:3	Ξ.	Κ.
FERTILIZER	LBS ACTUAL/ACRE	P: 0	P: 0	P: 0	P: 0	P: 0	.i.	.H	.E.	 	.i.	.: :-	.i.	 	<u>-</u>	ë.
FE	LBS A	N: 0	N: 0	N: 0	N: 0	N:	ë	z	ż	ż	ż	ż	ż	ż	ż	ž
PLANTING	DATE	5-2-12	4-27-12	4-27-12	4-27-12 N.	4-27-12 N:										
	VARIETY	Asanow 4633	A Sarow 4633	Asanow 4633	Asarow 4633	Asacow 4633										
	CROP	Say house	Soubeauc	San boune	Shubeans	Salabanas	1									
	ACRES	109.44	95.76	21.22	41 200	42.25										
FIELD *	NUMBER	`	.00	4		9										

		_	_	_	_	_	_	_	_	_	_	_	_	_	_	_
	INSECTICIDE USED - Include rate/acre	~	whole term													
	HERBICIDES USED – Include rate/acre	Rogaland 197, Jame + 2,4,0112 st. Jame are thenlytiland	Prefix on whole farm,													
	(Circle)	SPOT			SPOT	SPOT	SPOT	SPOT	SPOT	SPOT	SPOT	SPOT	SPOT	SPOT	SPOT	SPOT
3	TYPE OF APPLICATION (Circle)	BAND	BAND	BAND	BAND				BAND			BAND			BAND	
HERBICIDE	VPPLIC.	CISO	FOST	POST	POST)	POST)	POST	POST				POST	1	POST	POST	POST
HE	PE OF A	PREX	PRE	PRE &	CRE X	CRE )	PRE	PRE		PRE		PRE		PRE	PRE	PRE
*		PPI (	PPI (	PPIC	PPI	PPI (	PPI	PPI	Idd	PPI	PPI	PPI	PPI	PPI	PPI	Idd
LIMESTONE **	APPLIED/ACRE	0	0	0	0	0										
FIELD	NUMBER	_	~	4	10	9										

\* Please attach field maps indicating crop location. \*\* Please submit copies of limestone invoices and field map indicating area applied.

COMMENTS: A150 subspiled and Rowell up on whole tarm,



Farm: 3993 Tract: 439 500 1,000 2,000 3,000 4,000

Restricted use
 VLimited Restrictions
 Exempt from Conservation
 Compliance Provisions



USDA Farm Service Agency Sunflower County, Mississippi Printed Date: August 17, 2010 Photography Date: 2009

Feet

Disclaimer: Wetland identifiers do not represent size, shape, or specific determination of area. Refer to your original determination (CPA-026 and attached maps) for exact wetland boundaries and determinations, or contact NRCS.

FARMLAND MANAGEMENT SERVICES CROP INFORMATION REPORT Crop Year: 2013

FMS FARM NAME: Suntlower 49

OPERATOR NAME: Nattenson + Sons

TILLAGE METHOD – (Circle all that apply)	No-Till - Moldboard Plow - Chisel Plow - Disk - Field Cultivate - Strip Till	No-Till - Moldboard Plow - Chisel Plow - DISR- (Field Cultivate - Strip Till	No-Till - Moldboard Plow - Chisel Plow (Disk) (Field Cultivate ) Strip Till	No-Till - Moldboard Plow - Chisel Plow - Chisel Cutrivate Strip Till	No-Till - Moldboard Plow - Chisel Plow - DISP (Field Cultivate > Strip Till	No-Till - Moldboard Plow - Chisel Plow - Disk - Field Cultivate - Strip Till	No-Till - Moldboard Plow - Chisel Plow - Disk - Field Cultivate - Strip Till	No-Till - Moldboard Plow - Chisel Plow - Disk - Field Cultivate - Strip Till	No-Till - Moldboard Plow - Chisel Plow - Disk - Field Cultivate - Strip Till	No-Till - Moldboard Plow - Chisel Plow - Disk - Field Cultivate - Strip Till	No-Till - Moldboard Plow - Chisel Plow - Disk - Field Cultivate - Strip Till	No-Till – Moldboard Plow – Chisel Plow – Disk – Field Cultivate – Strip Till	No-Till - Moldboard Plow - Chisel Plow - Disk - Field Cultivate - Strip Till	No-Till - Moldboard Plow - Chisel Plow - Disk - Field Cultivate - Strip Till	No-Till - Moldboard Plow - Chisel Plow - Disk - Field Cultivate - Strip Till
FERTILIZER LBS ACTUAL/ACRE	P: K:	P: K:	P: K:	P: K:	P: K:	P: K:	P: K:	P: K:	P: K:	P: K:	P: K:	P: K:	P: K:	P: K:	P: K:
	5-15-13 N:	S-15-13 N:	5-15-13 N:	S-15-13 N:	S-15-13 N:	ż	ż	ż	ä	ë	ż	ż	ż	ż	ż
	Asanow 4531														
CROP		200													
ACRES	109.46	95.76	21.22	108.14	42,25										
HELD *	/	8	4	5	9										

INSECTICIDE USED - Include rate/acre	32 or Roundup + 1/2 ots. 2.4.0 / 3002 Rounday Post. Insecticide - 2 or Karate														
SED – Inch	/e- 2					,									
TICIDE U	ecticia	$\hat{}$	\	_	/										
INSEC	St. Ins														
	Soundan	1													
	3002. K														
e/acre	2.4.0 /	/ / /													
nclude rate	. ots.	. ,													
HERBICIDES USED - Include rate/acre	1/1 + 00	,				1									
ERBICIDE	Round	^	_		_	/									
H															
ircle)	SPOT PAC-	SPOT	OT	OT	OT	OT	OT	OT	SPOT	OT	OT	OT	OT	OT	OT
TYPE OF APPLICATION (Circle)	BAND SP	BAND SP	BAND SP						BAND SP						
HEKBICIDE VF APPLICAT	POST/B	POST B	FOST) B	PÓŚT) B	POST B	POST B	POST B		POST B	POST B		POST B	POST B	POST B	POST B
PE OF A	(PRE)	PREC	(FRE)		PREZ	PRE	PRE	PRE	PRE	PRE	PRE	PRE	PRE	PRE	PRE
	PPI	PPI	PPI	PPI	PPI	PPI	PPI	PPI	PPI	PPI	PPI	PPI	PPI	PPI	PPI
APPLIED/ACRE															
FIELD	`	24	t	Ŋ	9										

\* Please attach field maps indicating crop location. \*\* Please submit copies of limestone invoices and field map indicating area applied.

COMMENTS:

1 N F 7 N F OCT 2 5 2013

## **FSA INFORMATION**

#### **FSA FORM 156EZ**

Sunflower 49

orm: FSA-156EZ

USDA

United States Department of Agriculture Farm Service Agency

Program Year: 2014 Date

: Jan 13, 2014

See Page 2 for non-discriminatory Statements

Abbreviated 156 Farm Record

State : MISSISSIPPI

Farm Number: 3993

County: SUNFLOWER

Operator Name

: PATTERSON & SONS PARTNERSHIP

Farms Associated with Operator: 28-125-19, 28-125-62, 28-125-198, 28-125-159, 28-125-1511, 28-125-1518, 28-125-1830, 28-125-1978,

28-125-2015, 28-133-3162, 28-133-3993

**CRP** contract numbers

				Farm Land	Data					
Farmland	Cropland	DCP Cropland	WBP	WRP	CRP	GRP	Farm	Status	Number Of Tracts	
392.59	376.83	376.83	0.00	0.00	0.00	0.00	Active		1	
State Conservation	Other Conservation	Effective DCP Cropland	Double Cropped	MPL	FWP	FAV/WR History	Acre Election	EWP	DCP Ag. Related Activity	
0.00	0.00	376.83	0.00	0.00	0.00	No	No	0.00	0.00	

DCP Crop Data								
Crop Name	Base Acres	CCC-505 CRP Reduction Acres	PTPP Reduction	Direct Yield	Counter Cyclical Yield			
Wheat	83.00	0.00	0.00	37	37			
Upland Cotton	292.80	0.00	0.00	662	662			
TOTAL	375.90	0.00	0.00					

NOTES

State : MISSISSIPPI

County: SUNFLOWER

Farm Number : 3993

Tract Number : 439

Description

: E-21 S19,20, T18N, R4W

FAV/WR History : No

BIA Unit Range Number :

HEL Status

: NHEL: No agricultural commodity planted on undetermined fields

Wetland Status

: Wetland determinations not complete

WL Violations

Owners

: PROVENTUS II LLC

Other Producers

	-		Tract Land [	Data		-Cic	P. B. Sales and P.
Farm Land	Cropland	DCP Croplane	WBP		WRP	CRP	GRP
392.59	376.83	376.83	0.00	0.00		0.00	0.00
State Conservation	Other Conservation	Effective DCP Cropland	Double Cropped	MPL	FWP	EWP	DCP Ag. Related Activity
0.00	0.00	376.83	0.00	0.00	0.00	0.00	0.00

DCP Crop Data							
Crop Name	Base Acres	CCC-505 CRP Reduction Acres	PTPP Reduction Acres	Direct Yield	Counter Cyclical Yield		
Wheat	83.00	0.00	0.00	37	37		
Upland Cotton	292.80	0.00	0.00	662	662		

#### **FSA FORM 156EZ**

Sunflower 49

Program Year: 2014

Date

: Jan 13, 2014

orm: FSA-156EZ

USDA

United States Department of Agriculture Farm Service Agency

Abbreviated 156 Farm Record

TOTAL

375.80

0.00

0.00

NOTES

The U.S. Department of Agriculture (USDA) prohibits discrimination against its outstorners, employees, and applicents for employment on the basis of race, color, national origin, ege, disability, ser, gender identity, religion, reprisel, and where applicable, political beliefs, martiel status, familial status, sexual orientation, or all or part of an individual's income is derived from any public assistance program, or professed genetic information in employment or in any program or activity conducted or funded by the Department. (Not all prohibbled bases will apply to all programs and/or employment activities.) Persons with disabilities who wish to file a program complaint, write to the address below or if you nequire effamative meens of communication for program information (e.g., Braille, large print, audiotape, etc.) please contact USDA's TARGET Center of (201) 720-2500 (voice and TDD). Individuals who are deal, hard of nearing, or have speech disabilities and wish to file either an EEO or program complaint, please contact USDA through the Federal Relay Service at (800) 845-6136 (in Spenish).

If you wish to file a Civil Rights program complaint of discrimination, complaint Form, found online at http://www.exec.uada.gov/complaint\_filing\_cual.html, or at any USDA office, or call (869) 832-992 to request the form. You may also write a letter containing all of the information requested in the form. Sand your complaint form or faller by mail to U.S. Department of Agriculture, Director, Office of Adjudication, 1400 independence Avenue, S.W., Washington, D.C. 20250-9410, by fax (202) 690-7442 or email at program.Intel®uada.gov. USDA is an equal opportunity provider and employer.

#### **FSA INFORMATION**



Farm: 3993 Tract 439

USDA USDA Farm Service Agency

Sunflower County, Mississippi

Printed Date: Photography Date: 2012

February 12, 2013

Dis claimen Wetland identifiers do not represent size, shape, or specific determination of area. Refer to your original determination (CPA-026 and attached maps) for exact wetland boundaries and determinations, or contact, NRCS.

# MINERAL RIGHTS

# MINERAL RIGHTS INFORMATION

- Item 1. Any prior reservation or conveyance, together with release of damages, of minerals of every kind and character, including, but not limited to, oil, gas, sand and gravel in, on and under the Land.
- Item 3. A 1/4 undivided interest in al oil, gas and mineral rights reserved by James C. Baird, Jr. in warranty deed dated December 5, 1953, filed for record December 5, 1953 and recorded in Book C-13 at page 65 of the records in the office of the Chancery Clerk of Sunflower County, Mississippi.





# **WELL INFORMATION**

## **WELL & IRRIGATION MAP**





## **IRRIGATION SUMMARY**

Mississippi Farm C has two turbine irrigation wells, and a nine tower irrigation center pivot in place on the cropland. Some underground irrigation pipe and risers were also noted during the inspection of the cropland.





## WELL PERMIT

SUNFLOWER 49

#### STATE OF MISSISSIPPI

Department of Environmental Quality Office of Land and Water Resources P. O. Box 2309 Jackson, Mississippi 39225

#### PERMIT

## TO DIVERT OR WITHDRAW FOR BENEFICIAL USE THE PUBLIC WATERS

This permit is issued to the landowner named below in accordance with the provisions of the Mississippi Water Laws, Mississippi Code Sections 51-3-1, et seq.(1972, as amended), and the regulations and standards as promulgated thereunder. Whether or not specifically named in this permit or in the applications for this permit, anyone using water from the diversion/withdrawal point described below shall do so in compliance with the provisions of this permit. Neither this permit, nor any authority conferred hereby, may be sold, conveyed, encumbered, assigned, or otherwise aliened, for any period of time or under any conditions whatsoever. This permit may not be modified, transferred or revoked without prior action by the Permit Board. Any attempts to modify, transfer or revoke this permit, or to take any other action on this permit, shall be invalid and unenforceable and may result in immediate revocation or suspension of this permit. The holder of this permit shall at all times be responsible for adherence to the terms and conditions of this permit. No agreement between the permit holder and any other party shall affect the obligations and liabilities of the permit holder. Water use under this permit is allowed only when the streamflow, lake level elevation, or static groundwater level (whichever, if any, is applicable) is above the established minimum, pursuant to Mississippi Code Section 51-3-7. Authorization is hereby granted to divert/withdraw water for the beneficial use designated herein, and for no other purpose, subject to the following terms, conditions, and limitations:

Permit Number: MS-GW-43302

Landowner Name: PROVENTUS II LLC

Landowner Address: 1803 WOODFIELD DR STE B

SAVOY

Source Of Water: MISSISSIPPI RIVER VALLEY ALLUVIAL AQUIFER

Beneficial Use: IRRIGATION

Diversion/Withdrawal Location: SE 1/4 of the NW 1/4 Section: 19 Township:18N Range: 04W

IL 61874

County: SUNFLOWER Quad: INDIANOLA

Maximum Volume: 167 Acre-Feet/Year equivalent to .1491 Million Gallons/Day

Maximum Rate: 2300 Gallons/Minute

Applicant Name: FARMLAND MANAGEMENT SREVICES

Applicant Address: 1803 WOODFIELD DR STE B

SAVOY 61874

Date Permit Issued: 03/22/2010 Date Permit Expires: 03/22/2020

Date Permit Modified: Date Permit Re-issued:

This permit shall be deemed null and void if construction has not begun within one (1) year of permit

issue date

SPECIAL TERMS AND CONDITIONS: NONE

Sam Mabry Office Director

## WELL REPORT INTRODUCTION

## Proventus Delta Irrigation Wells, Relifts & Pivots Pumping Plant Assessments

Sunflower County, MS; Catahoula Parish, LA; Chicot County, AR

Dennis K, Carman, P.E; Merritt McDougall
August 23, 2014

#### **Introduction**

Flow capacity, salinity, and depth to groundwater were assessed on 6 farms across Southeastern Arkansas (Chicot County), West Central Mississippi (Sunflower County), and North Eastern Louisiana (Catahoula County).

Flow capacity in the field was performed using one of two instruments. The primary flow measurement instrument used was a <u>Sierra 210i Ultrasonic Flowmeter</u>. The Sierra is a non-intrusive instrument that uses ultrasonic sound waves to measure velocity of water through irrigation pipe. Most locations had enough available above ground pipe to obtain an accurate assessment of flow using the Sierra flowmeter. Where existing conditions such as available pipe lengths or limited access existed a PVC pipe equipped with a <u>Badger SDI series</u> insertion propeller flowmeter was used. Where not enough pipe was available to implement the Sierra, one of these PVC sections was plumbed into a riser bonnet or pipe outlet through which all of the water being pumped was diverted. The Badger flowmeter has a digital read-out that provides a quick and accurate assessment of flow through the pipe. The two methods of flow measurement were cross-checked where both methods could be implemented. When both methods were simultaneously executed, very similar flow values were reported.

Salinity testing was performed using an Oakton portable EC meter (ppm).

Static water level (SWL), or depth to groundwater before pumping, was tested using a <u>Solinst well sounding tape</u>. In a few cases, the well casing could be accessed so that a pumping water level (PWL), or operational depth to groundwater, could be measured.

Most of the systems tested within this assessment were powered by diesel or propane engines, which give the grower the flexibility of speeding or slowing the system depending on water needs and/or system setup. Since different speeds result in different flows, the flow measurements during this assessment were performed at the speed which the grower typically operates the system. Therefore, some reported flow values are lower than the actual capability of the system in place, but higher speeds were sometimes not tested due to system setup limitations (ex: high pressure will damage polypipe). Where maximum speeds could not be assessed, the system was evaluated by retrieving a pump curve and estimating the range of flows the system was realistically capable of providing.

## **WELL REPORT**

#### **SUNFLOWER 49 FARM: AUCTION TRACT 7**

#### Location Map:



#### Summary:

The Sunflower 49 farm consists of 2 diesel powered irrigation pumping plants. One pumping plant is a well that currently services poly-pipe with a pumping capacity of 1750 gpm at a speed of 1800 RPM. The other diesel well provides just over 1200 gpm at 2060 RPM to a 9 tower Valley center pivot system. The SWL at both wells was approximately 47 ft., and the Center Pivot had a Pumping Water Level measured at 55 ft. (drawdown = 8 ft.). **Salinity** measurements at both wells had EC measurements under 500 ppm. Details are shown in the table below.

#### Testing Results:

Tract	ID	Flow (gpm)	RPM	SWL (ft.)	PWL (ft.)	EC (ppm)
7	S 49 Pivot	1210	2060	47	55	470
7	S 49 Well	1750	1800	46		490

## **WELL REPORT SUMMARY**

#### **OVERALL WELL TABLE**

	Sunflower 32 Farm											
	ID	Flow	RPM	SWL	PWL	Drawdown	EC	Pump	Motor	Energy Source	Lat	Long
3	Well 37357	1600	1500	44			520	American Marsh	Portable	Propane	33.901	-90.641
		2100	1800									
3	Well 37356	1300	1800	43			380	Randolph gear box	Portable	Propane	33.909	-90.639
3	Well 11635	1700	1800	44			630	Randolph gear box	Portable	Propane	33.906	-90.657
2	Well 11138	1200	1800	44			530	Randolph gear box	Portable	Propane	33.917	-90.64
2	Well 38131	1200	1800				460	Johnson gear box	Portable	Propane	33.922	-90.644
1	Center Pivot	1200*	1800*						John Deere 6 cylinder	Diesel	33.926	-90.645
1	6" Submersible South	650-650*							Electric	Commer- cial	33.909	-90.634
3	6" Submersible North	650-700*							Electric	Commer- cial	33.931	-90.651
	* Estimate from	ı experienc	ce and c	onfirm	ed by th	e tenant far	mer du	ring the site	visit. Confi	dence level	High	·

	Sunflower Drew Farm											
Tract	ID	Flow	RPM	SWL	PWL	Drawdown	EC	Pump	Motor	Energy Source	Lat	Long
5	11817	340	1500	47	56	9	500	Mid-South	John Deere	Diesel	33.82	-90.587
		560	1800									
5	42263	680	1500	46.5			640	Delta	Case	Diesel	33.807	-90.582
		1050	1800									
6	37063	720	1500	47			620	Delta	Case	Diesel	33.808	-90.590
		900	1800									
6	42264A	1000	1500	50			700	Delta	Case	Diesel	33.802	-90.582
		1500	1800									
6	42264B	1000	1500	47			600	omni gear box	Case	Disel	33.807	-90.582
		1500	1800									
	Sunflower 49 Farm											
	ID	Flow	RPM	SWL	PWL	Drawdown	EC	Pump	Motor	Energy Source	Lat	Long
7	S49 Pivot	1210	2060	47	55	8	470			Diesel	33.4	-90.6
7	S49 Well	1750	1800	46			490			Diesel	33 4	-90.6

## **WELL REPORT SUMMARY**

### **OVERALL WELL TABLE**

	Chicot East Farm											
	ID	Flow	RPM	SWL	PWL	Drawdown	EC	Pump	Motor		Lat	Long
8	CE Relift 1	3250	1800		12			Thrush	Norwood	Electric	33.286	-91.368
8	CE Well 1	1450	1800	41			1200	National	American	Electric	33.286	-91.366
8	CE Relift 2	2850	1500		12			Abbot	GMC	Propane	33.286	-91.361
8	CE Relift 3	1800	1200		12			Abbot	GMC	Propane	33.286	-91.358
8	CE Relift 4	3500	2000		40			Riceland	John Deere	Diesel	33.292	-91.358

	Chicot West Farm											
	ID	Flow	RPM	SWL	PWL	Drawdown	EC	Pump	Motor	Energy Source	Lat	Long
9	CW Well 1	2150	1800	34.5			1100	American Marsh		Diesel	33.264	-91.408
9	CW Relift 1	800	1100				200		Isuzu	Diesel	33.264	-91.408
		1200	1300									
9	CW Well 2	1950	1800	35			1100	National		Diesel	33.265	-91.42
9	CW Relift 2	2200	1500				200	Abbot	John Deere	Diesel	33.263	-91.425
9	CW Relift 3	2250	1350				210	Deran	John Deere	Diesel	33.271	-91.425

	Catahoula 8 Farm											
	ID	Flow	RPM	SWL	PWL	Drawdown	EC	Pump	Motor	Energy Source	Lat	Long
10	C8 1	1850	1800	25			600	American Marsh	Case	Diesel	31.771	-91.705
10	C8 2	1100	1800	26			1500	American Marsh	Case	Diesel	31.767	-91.705
10	C8 3	1910	1800	28			400	American Marsh	Case	Diesel	31.771	-91.71
10	C8 4	1850	1800	27			470	American Marsh	Case	Diesel	31.771	-91.72
10	C8 5	2050	1800	30			700	American Marsh	Case	Diesel	31.779	-91.71
10	C8 6	2100	1800	28			450	American Marsh	Case	Diesel	31.779	-91.704

# **TAX RECORDS**

# Sunflower 49 Real Estate Taxes Sunflower County, MS

Fund:	Proventus II
Account	06121
Sub	716E
Dist. Total:	\$4,624.62
Due Date:	1-Feb-14

ID/Parcel Number	Acres	<b>Total Due</b>
104-19-00-005.00	317.17	\$2,066.72
104-20-00-004.00	77.80	\$982.95
104-19-00-005.00	city taxes	\$1,574.95
Total:	394.97	\$4,624.62

Tax per Acre: \$11.71

Prepared by:

Approved by:

REAL PROPERTY - BULLS FIRST-CLASS MAIL WER COUNTY, MS U.S. POSTAGE LLECTOR'S OFFICE PAID .O. BOX 1080 PERMIT NO. 40 NOLA, MS 38751 2013-10029-00 DEC 0 6 2013 -00-005 00 IST - 2022 WN 18 RNG: 04W BY:\_\_\_\_ 317.17 ACC SE1/4 & S1/2 APPR ASSD ,占包引 31,753 Tax Due: \_\_\_\_2, 066, 72 317.70 It is the responsibility of the taxpayer 2,024,16 OLD PCL: 11040 verify discissionnation 00500 2026.16 40.00 Receipt# 2013-10029-00 .56:104 -19-00-005.00 Delinquent After 02/01/2014 PROVENTUS II. LLC FARMLAND MANAGEMENT SERVICE 1803 WOODFIELD DR STE B BAVOY IL 61874 ֈֈֈովորոկակովըկոցներերնինըըիրիթոնկրոցիցնկերնիրոնկրթութի REAL PROPERTY - 2013 VER COUNTY, MS FIRST-CLASS MAIL U.S. POSTAGE LLECTOR'S OFFICE PAID .O. BOX 1080 PERMIT NO. 40 NOLA, MS 38751 2013-10030-00 DEC 0 6 2013 -00-004.00IST - 2002 WN: 18 RNG: 0414 77.8 ACC PT WI/2 N DF RD APPR ASSD , 605 8,071 782, 95 Tax Due: \_ 77. 80 944. 95 It is the responsibility of the taxpayer OLD PCL: 11040 redivension of the contraction of th 944, 951 38.00:Receipt# 2013-10030-00 1104 -20-00-004.00 Delinquent After 02/01/2014 PROVENTUS II, LLC % FARMLAND MANAGEMENT BERVICE 1803 WODDFIELD DR STE B 985 GE SAVOY IL 61874

լուկել իւկն<u>դուիցուլ</u> եղ Սիլի հրդույի հիրդինի հ

	RECEIPT NUMBER		
JANE EVANS	prog. Stq. Jt. 3	PRE-SORTED	
CITY CLERK INTITUTION	! <del>!!!\EX#!! 3.9.?!}#\$\\!!</del> !!!!	L'ANTENNA L'ANTE	PAID MS 38751
INDIANOLA MS 3875:	1	PERMIT #56	
RECEIPT NUMBER DISTRICT	2013 60	RETURN SERV	ICE REQUESTED
3041 0 2023	DELINQUENT AT 1% PER MONTH AFTER FEB. 1, 2014		5218
PARCEL NUMBER	NOT RESPONSIBLE FOR PAYMENTS LOST IN MAIL	104 -19-00-	-005. 00
104 -19-00-005.00	317.17 AC	C SE1/4 & S	31/2 N1/2
	OLD PCL: 1	104 1900000	0000500
MAIL THIS PORTION WITH YOUR PAYMENT.	3 DB 5008 D	P 6541 ME	CEIWED
MAIL THIS PORTION WITH YOUR PAYMENT.	T	[n]	
	1		EC 0 6 2013 JUJ
	1		0 2010 15
PROVENTUS II, LLC	ZMDGGUED	TOTAL TRUE BY	MCD ASSESSED
ACRES 31-7 70 21149	7	211404	(5) 4 (7) (2.75)
ADVALOREM TAX HOMESTEAD CREDIT	-		TOTAL TAXES DUE
NET ADVALOREM 1574. 91	157	4. 95	1, 574. 95
2.27	PROVENTUS	II, LLC	
	"V T"ADAR AB	773 MAAAAAA73754755177	a top has hard to the top them
E CONTRACTOR DE	1803 WDOD	ID MANAGEMENT FIELD DR STE	
TOTAL DUE \$1,574.95	SAVOY		1874 0000
	1		
$-n_0$	երումերինի անևարից	րություրությունի	ાર્થ

į

#### CHICAGO TITLE INSURANCE COMPANY

#### COMMITMENT FOR TITLE INSURANCE

issued by

#### CHICAGO TITLE INSURANCE COMPANY

Chicago Title Insurance Company, a Missouri corporation ("Company"), for a valuable consideration, commits to issue its policy or policies of title insurance, as identified in Schedule A, in favor of the Proposed Insured named in Schedule A, as owner or mortgagee of the estate or interest in the land described or referred to in Schedule A, upon payment of the premiums and charges and compliance with the Requirements; all subject to the provisions of Schedules A and B and to the Conditions of this Commitment.

This Commitment shall be effective only when the identity of the Proposed Insured and the amount of the policy or policies committed for have been inserted in Schedule A by the Company.

All liability and obligation under this Commitment shall cease and terminate 6 months after the Effective Date or when the policy or policies committed for shall issue, whichever first occurs, provided that the failure to issue the policy or policies is not the fault of the Company.

The Company will provide a sample of the policy form upon request.

IN WITNESS WHEREOF, Chicago Title Insurance Company has caused its corporate name and seal to be affixed by its duly authorized officers on the date shown in Schedule A.

CISICAGO TITLE INSURANCE COMPANY

Countersigned:

Authorized Signatory

#### CHICAGO TITLE INSURANCE COMPANY

100 Corporate Ridge, Suite 120 Birmingham AL 35242 Phone 205-980-7485

#### SCHEDULE A

Title Officer: Joe Powell File No. MS 14-5511

- 1. Effective date: May 22, 2014 at 8:00am
- 2. Policy or Policies to be issued:
  - (a) ALTA Owner's Policy (06/17/06)
     Policy Amount: \$1000.00

     Proposed Insured: TBD
     (b) ALTA Loan Policy (06/17/06)
     Policy Amount: \$ NONE
     Proposed Insured:NONE
- The estate or interest in the land described or referred to in this Commitment is:

FEE SIMPLE

4. Title to the FEE SIMPLE estate or interest in the land is at the Effective Date vested in:

PROVENTUS II, LLC, a Delaware Limited Liability Company

5. The land referred to in this Commitment is described as follows: SEE EXHIBIT "A" ATTACHED HERETO AND MADE A PART HEREOF

#### CHICAGO TITLE INSURANCE COMPANY

#### LEGAL DESCRIPTION

EXHIBIT "A"

File No. MS 14-5511

THE LAND REFERRED TO HEREIN BELOW IS SITUATED IN THE COUNTY OF SUNFLOWER, STATE OF MISSISSIPPI AND IS DESCRIBED AS FOLLOWS:

A parcel of land located in the South Half of the North Half and in the Southeast Quarter of Section 19 and in the Southwest Quarter of the Northwest Quarter and in the Southwest Quarter of Section 20, all in Township 18 North, Range 4 West, Sunflower County, Mississippi, described as follows:

Commencing from a four (4) inch iron pipe at the Northwest Corner of Section 20. Township 18 North. Range 4 West, Sunflower County, Mississippi; thence South 01° 17' 14" East 1,335.09 feet along the West Line of said Section 20 to an iron pin at the Northwest Corner of the Southwest Quarter of the Northwest Quarter of said Section 20; thence South 13° 36' 49" East 125.50 feet to an iron pin, which is the Point of Beginning; thence South 36° 46' 22" East 2,903.59 feet along the Eastern edge of a field road to an iron bar on the North Right of Way of Centralia Road; thence South 49° 25' 27" West 1,912.28 feet along said Road Right of Way to an iron pin; thence along said Road Right of Way to an iron pin at the common corner of Sections 19, 20, 29 and 30, Township 18 North, Range 4 West, which is South 35° 49' 01" West 385.55 feet from the aforesaid point; thence North 89° 35' 57" West 2,699.19 feet along the South Line of said Section 19 to an iron pin in Dement Road, which is the South Quarter Corner thereof, thence North 00° 41' 14" West 2,792.55 feet along the North South Centerline of said Section 19 to the center of a ditch; thence North 88° 11' 30" West 542.21 feet along said ditch to a point; thence South 88° 16' 52" West 735.58 feet along said ditch to a point; thence South 84° 43' 24" West 1,398.22 feet along said ditch to an iron pin at the West Quarter Corner of said Section 19; thence North 00° 05' 01" West 1,319.97 feet to an iron pin at the Northwest Corner of the Southwest Quarter of the Northwest Quarter of said Section 19; thence North 89° 55' 53" East 1,418.22 feet to an iron pin on the Northern edge of a field road; thence South 89° 30' 41" East 1,529.20 feet to an iron pin on the Northern edge of a field road; thence South 88° 58' 15" East 2,146.62 feet to an iron pin on the Northern edge of a field road; thence South 81° 02′ 16" East 141.10 feet to an iron pin on the Northern edge of a field road; thence South 68° 35' 24" East 119.09 feet to the Point of Beginning, all in Sunflower County, Mississippi.

#### CHICAGO TITLE INSURANCE COMPANY

#### SCHEDULE B I- SECTION I

#### REQUIREMENTS

File No. MS 14-5511

The following requirements must be met:

- Pay the agreed amounts for the interest in the land and/or the mortgage to be insured.
- 2. Pay us the premiums, fees and charges for the policy.
- 3. Documents satisfactory to us creating the interest in the land and/or the mortgage to be insured must be signed, delivered and recorded.
  - (a) Warranty Deed from Proventus II, LLC to any Buyer, conveying subject property, must be executed and filed for record.
  - (b) Mortgage, if any, conveying subject property, must be executed and filed for record.
  - (c) Deed of Trust from Proventus II, LLC, a Delaware Limited Liability Company,

which instrument was filed for record on March 24, 2011, at 12:43 p.m., in the Office of the Chancery Clerk of Sunflower County, Mississippi, as Document No. 2011001456 must be paid off and release filed of record.

- 4. You must tell us in writing the name of anyone not referred to in this Commitment who will get an interest in the land or who will make a loan on the land. We may then make additional requirements or exceptions.
- Payment of all taxes, charges, assessments, levied and assessed against subject premises, which
  are due and payable.
- 6. Satisfactory evidence should be had that improvements and/or repairs or alterations thereto are completed; that contractor, subcontractor, labor and materialmen are all paid.
- 7. The following must be furnished in form and substance satisfactory to the Company to delete or amend (in accordance with the facts established) the Standard Exceptions set forth on the inside cover of this Commitment:
  - A. <u>As to Standard Exception Number 1:</u> Receipt of satisfactory proof in affidavit form establishing who is in possession of Subject Property.
  - B. <u>As to Standard Exception Numbers 2 and 3:</u> Receipt of a current accurate survey and surveyor's inspection report on Subject Property.
  - C. <u>As to Standard Exception Number 4:</u> Satisfactory evidence should be had that improvements and/or repairs or alterations thereto are completed; that contractors, subcontractors, laborers and materialmen are paid in full.
  - D. As to Standard Exception Number 5: Receipt of satisfactory proof of payment of all taxes, charges, assessments, levied and assessed against subject property, which are due and payable, together with an affidavit from the owner of Subject Property as of the effective date of insured instrument, stating that all taxes, charges, assessments, levied and assessed against Subject Property which are due and payable have been paid, and that said owner has no knowledge of any pending assessments.

#### END OF SCHEDULE BI - SECTION I

#### CHICAGO TITLE INSURANCE COMPANY

#### SCHEDULE BII - SECTION II

#### **EXCEPTIONS**

File MS 14-5511

Schedule B of the policy or policies to be issued will contain exceptions to the following matters unless the same are disposed of to the satisfaction of the Company:

- 1. Defects, liens, encumbrances, adverse claims, or other matters, if any, created, first appearing in the public records or attaching subsequent to the effective date hereof but prior to the date the proposed Insured acquires for value of record the estate or interest or mortgage thereon covered by this Commitment.
- 2. Any owner's policy issued pursuant hereto will contain under Schedule B the standard exceptions set forth on the inside cover. Any loan policy will also contain under Schedule B thereof, the standard exceptions set forth on the inside cover of this commitment relating to the owner's policy.
- 3. Standard Exceptions 2 and 3 may be removed from the policy when a satisfactory survey and inspection of the premises is made.
- 4. All taxes for the year 2014 and subsequent years, not yet due and payable.
- 5. Any encroachment, encumbrance, violation, variation, or adverse circumstances affecting the title that would be disclosed by an accurate and complete survey of the land.
- 6. Rights or claims of parties in possession not shown by the public records.
- 7. Easements or claims of easements, not shown by the public records.
- 8. Any lien, or right to a lien, for services, labor or material heretofore or hereafter furnished, imposed by law and not shown by the public records.
- 9. Taxes or special assessments which are not shown as existing liens by the public records.
- 10. Any prior reservation or conveyance, together with release of damages of minerals of every kind and character, including, but not limited to, oil, gas, sand and gravel in, on and under subject property.
- 11. Any rights, matters, things—and liability under any environmental protection law, including, but not limited to the Comprehensive Environmental Response Compensation and Liability Act (CERCLA), or similar federal, state, or local environmental protection law or regulation.
- 12. Right of way easement dated December 13, 1947 and recorded March 20, 1948 On Book B-11, Page 450 in favor of Mississippi Power & Light Company.
- 13. An ¼ undivided interest in all oil, gas and mineral rights reserved by James C. Baird, Jr. in warranty deed dated December 5, 1953 and recorded December 5, 1953 in Book C-13, page 65.

#### CHICAGO TITLE INSURANCE COMPANY

#### CONDITIONS

- The term mortgage, when used herein, shall include deed of trust, trust deed, or other security instrument.
- 2. If the proposed Insured has or acquired actual knowledge of any defect, lien, encumbrance, adverse claim or other matter affecting the estate or interest or mortgage thereon covered by this Commitment other than those shown in Schedule B hereof, and shall fail to disclose such knowledge to the Company in writing, the Company shall be relieved from liability for any loss or damage resulting from any act of reliance hereon to the extent the Company is prejudiced by failure to so disclose such knowledge. If the proposed Insured shall disclose such knowledge to the Company, or if the Company otherwise acquires actual knowledge of any such defect, lien, encumbrance, adverse claim or other matter, the Company at its option may amend Schedule B of this Commitment accordingly, but such amendment shall not relieve the Company from liability previously incurred pursuant to paragraph 3 of these Conditions.
- 3. Liability of the Company under this Commitment shall be only to the named proposed Insured and such parties included under the definition of Insured in the form of policy or policies committed for and only for actual loss incurred in reliance hereon in undertaking in good faith (a) to comply with the requirements hereof, or (b) to eliminate exceptions shown in Schedule B, or (c) to acquire or create the estate or interest or mortgage thereon covered by this Commitment. In no event shall such liability exceed the amount stated in Schedule A for the policy or policies committed for and such liability is subject to the insuring provisions and Conditions and the Exclusions from Coverage of the form of policy or policies committed for in favor of the proposed Insured which are hereby incorporated by reference and are made a part of this Commitment except as expressly modified herein.
- 4. This Commitment is a contract to issue one or more title insurance policies and is not an abstract of title or a report of the condition of title. Any action or actions or rights of action that the proposed Insured may have or may bring against the Company arising out of the status of the title to the estate or interest or the status of the mortgage thereon covered by this Commitment must be based on and are subject to the provisions of this Commitment.
- 5. The policy to be issued contains an arbitration clause. All arbitrable matters when the Amount of Insurance is \$2,000,000 or less shall be arbitrated at the option of either the Company or the Insured as the exclusive remedy of the parties. You may review a copy of the arbitration rules at <a href="http://www.alta.org/">http://www.alta.org/</a>.









Mississippi Broker, Lance E. Walker #BR14289 1930 Exeter Rd. Germantown, TN 38138 901.322.2139

Mississippi Real Estate Firm: #15128