

# SHIP STATES

Prime Tillable Farmland

in 3 Tracts

# INFORMATION BOOKLET

SCHRADER Real Estate and Auction Company, Inc.

800.451.2709

www.schraderauction.com

Thursday, November 13 · 6pm

Held at the Beck Agricultural Center - West Lafayette, IN

#### **DISCLAIMER**

All information contained is believed to be accurate and from accurate resources. However, buyers are encouraged to do their own due diligence. Schrader Auction Company assume no liability for the information provided.





Real Estate and Auction Company, Inc.

950 N. Liberty Drive, Columbia City, IN 46725 800-451-2709 www.schraderauction.com

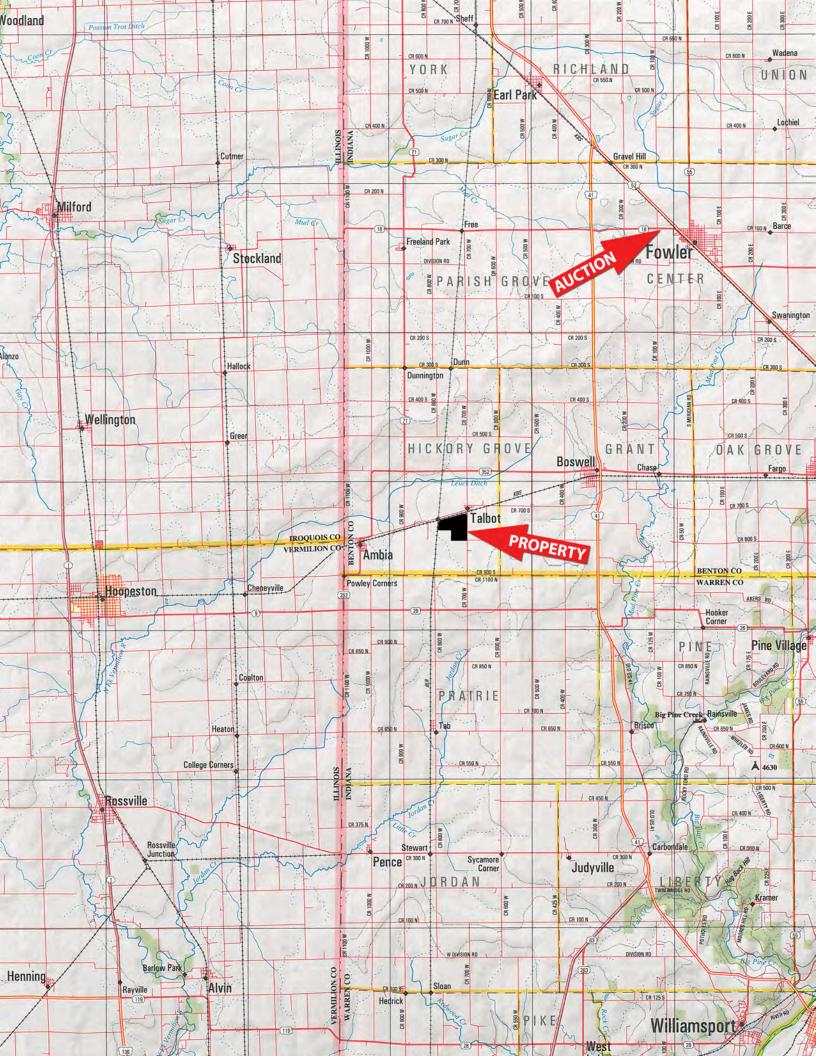


WHITE Freeman Wadena Roth Par 43 Earl 193 71 Chalmers Gingrid Park BENTON Fowler 18 **Brookston** 188 Freeland 18) Park 10 Swanington 19 Dunnington Tippecanoe 22 52 Battlefield Americus (25 231 7 Oxford Templeton St. Mem. Battle Boswell Talbot Ground Buc Otterbein Klondike Cre Pine Delp Village Montmorenci 3 175 Heath w. Lafayette Green Rainsville ab Hill & Mor WARREN **Purdue Univ** Day Judyville Shadeland Carbondale 168 Independence Pence Hills Westpoint Kramer TIPPECANOE Hedrick Riverside Stockwell 3 Attica Williamsport \_ Odell Monroe

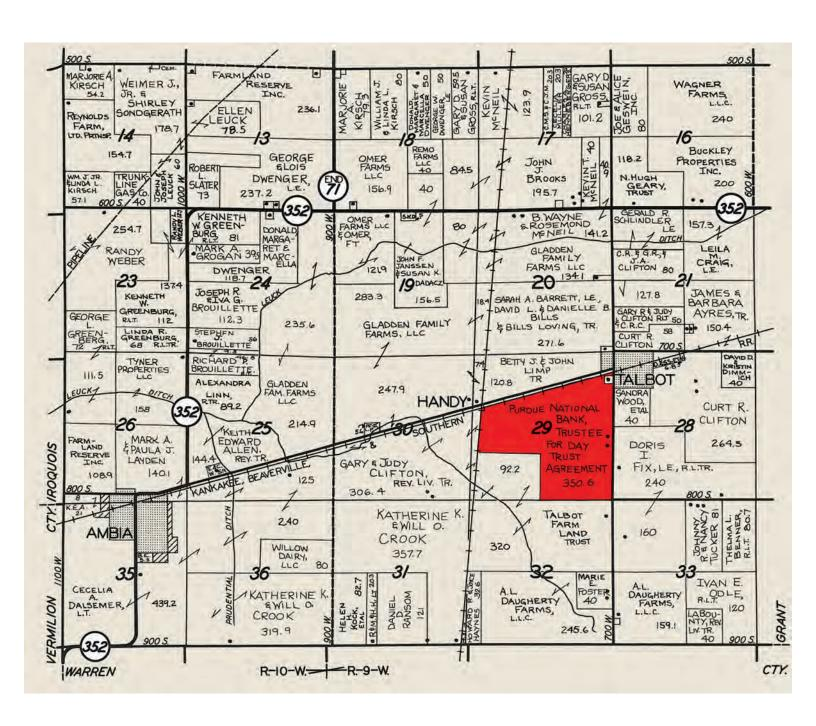
**AUCTION LOCATION:** Benton County Country Club - Fowler, IN. 3 blocks west of the intersection of US Hwy. 52 and St. Rd. 18 on St. Rd. 18. **Address:** 602 West 4th Street, Fowler, IN

#### **PROPERTY LOCATION:**

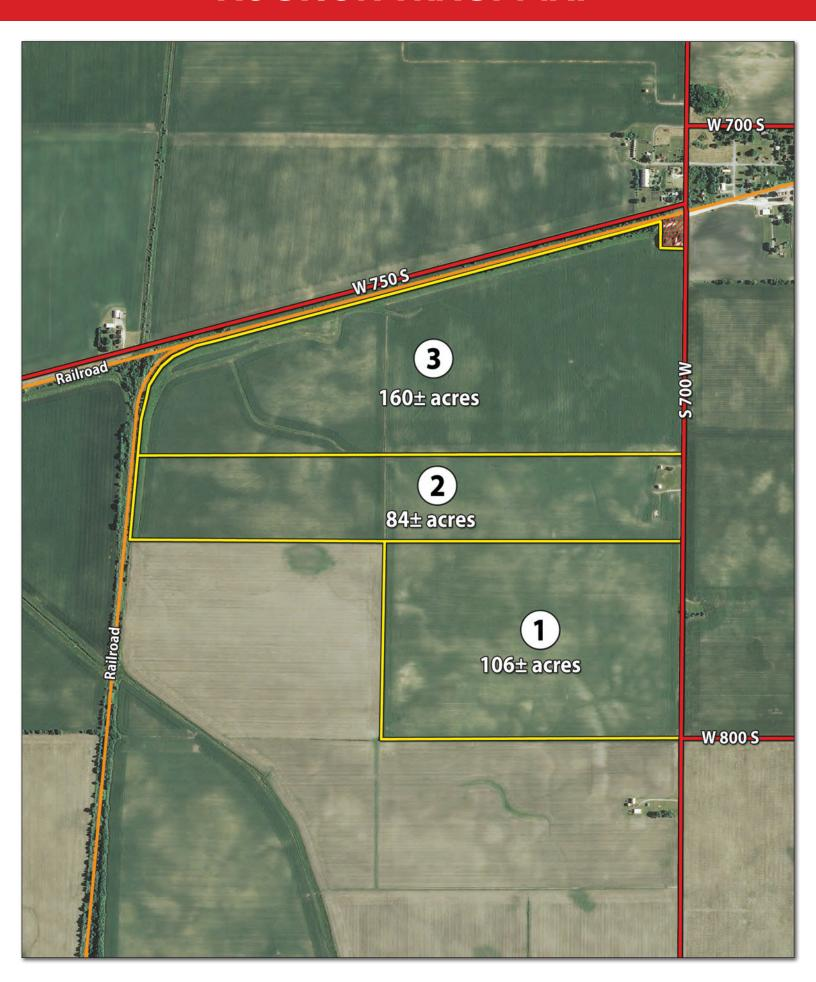
From the intersection of US Hwy. 41 and St. Rd. 352 in Boswell, IN, Travel west on St. Rd. 352 for 4 miles to Co. Rd. 700 West then turn south (left) and go 1.2 miles to the farm on the right side of the road.



## PROPERTY PLAT MAP



# **AUCTION TRACT MAP**



# **LEGAL DESCRIPTION**

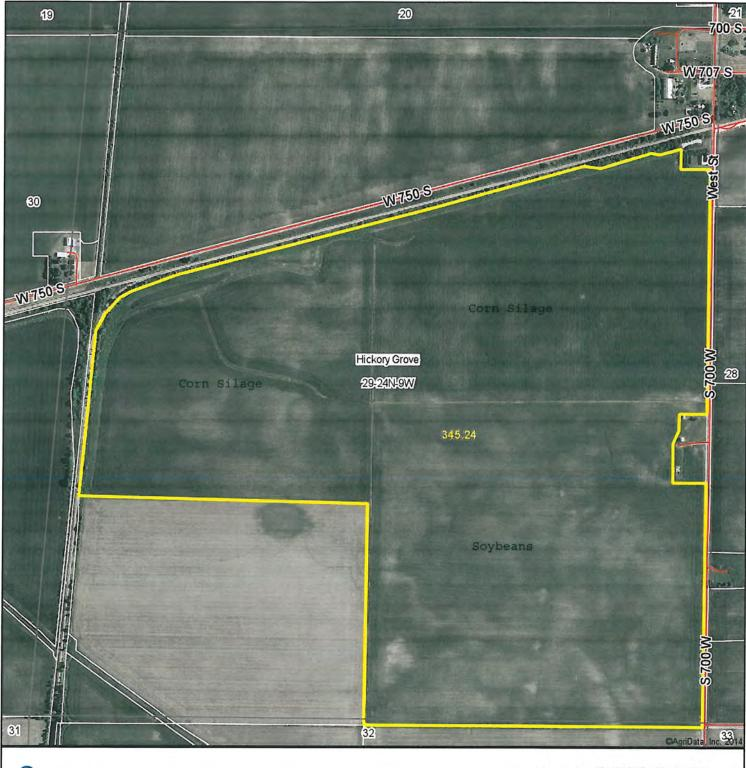
#### **Day Trust Legal Description**

All that part of Section Twenty-nine (29), Township Twenty-four (24) North, of Range Nine (9) West lying South of the Nickel Plate Railroad and East of the New York Central Railroad, EXCEPTING that part of the West Half of said Section Twenty-nine (29) that is 1745.5 feet of even width from North to South across the South portion thereof, and that part of the Northeast Quarter of said Section which commences at a point on the Eastline of said Quarter Section 28.19 chains North of the Southeast corner of said quarter section and running thence South 105.5 feet on said East line for a PLACE OF BEGINNING; thence South 140 feet; thence West 220 feet; thence North 110 feet; and thence Northeasterly to the place of beginning.

Containing in all after said exceptions approximately 350.61 acres, more or less, and located in Hickory Grove Township, Benton County, Indiana.



# **SURETY AERIAL MAP**





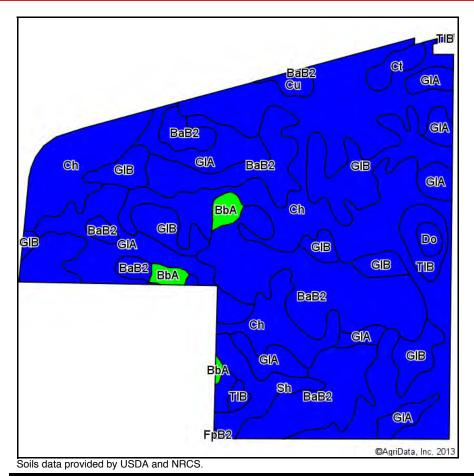
29-24N-9W Benton County Indiana map center: 40.498895, -87.463573 scale: 9510

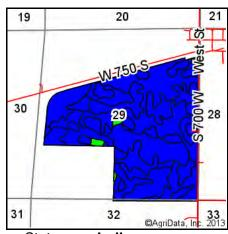




Field borders provided by Farm Service Agency as of 5/21/2008. Aerial photography provided by Aerial Photography Field Office.

# **SURETY SOILS MAP**





State: Indiana
County: Benton
Location: 29-24N-9W
Township: Hickory Grove

Acres: **350.03**Date: **12/10/2013** 







Code	Soil Description	Acres	Percent of field	Non-Irr Class Legend	Non-Irr Class	Corn	Grass legume hay	Pasture	Soybeans	Winter wheat
Ch	Chalmers silty clay loam	136.57	39.0%		llw	190	6.3	12.5	54	76
BaB2	Barce loam, 2 to 6 percent slopes, eroded	82.67	23.6%		lle	150	5	9.9	49	68
GIA	Gilboa silt loam, 0 to 2 percent slopes	52.88	15.1%		llw	165	5.4	10.9	51	74
GIB	Gilboa silt loam, 2 to 4 percent slopes	40.55	11.6%		lle	165	5.4	10.9	51	74
Sh	Selma silty clay loam, till substratum	17.24	4.9%		llw	175	5.8	11.6	49	70
TIB	Tippecanoe silt loam, 2 to 4 percent slopes	7.23	2.1%		lle	145	4.8	9.6	47	65
BbA	Barce silt loam, 0 to 2 percent slopes	4.77	1.4%		I	155	5.1	10.2	51	70
Ct	Crane silt loam	3.75	1.1%		llw	165	5.4	10.9	51	74
Cu	Crane loam, till substratum	2.21	0.6%		llw	165	5.4	10.9	51	74
Do	Darroch silt loam	1.95	0.6%		llw	165	5.4	10.9	51	74
FpB2	Foresman silt loam, till substratum, 1 to 5 percent slopes, eroded	0.21	0.1%		lle	150	5	9.9	49	68
				Weighte	d Average	171.1	5.7	11.3	51.5	72.9



























## **FSA - 156 EZ**

FARM: 560

U.S. Department of Agriculture

Prepared: 10/15/14 9:30 AM

Benton

Farm Service Agency

Crop Year: 2014

Report ID: FSA-156EZ

Abbreviated 156 Farm Record

Page: 1 of 1

DISCLAIMER: This is data extracted from the web farm database. Because of potential messaging failures in MIDAS, this data is not guaranteed to be an accurate and complete representation of data contained in the MIDAS system, which is the system of record for Farm Records.

**Operator Name** 

Indiana

Farm Identifier

Recon Number

JEFFREY L FOSTER

Farms Associated with Operator:

422, 827, 2829, 2907, 3341, 3705, 3798, 3957, 4183, 4343, 4400, 4401

CRP Contract Number(s): 719, 1005

Farmland	Cropland	DCP Cropland	WBP	WRP/EWP	CRP Cropland	GRP	Farm Status	Number of Tracts
348.28	344.67	344.67	0.0	0.0	16.2	0.0	Active	1
State Conservation	Other Conservation	Effective DCP Cropland	Double Cropped	MPL/FWP			FAV/WR History	
0.0	0.0	328.47	0.0	0.0			N	

Crop	Base Acreage	Direct Yield	CC Yield	CCC-505 CRP Reduction	PTPP Reduction
CORN	179.7	121	121	0.0	0.0
SOYBEANS	146.1	34	34	0.0	0.0
Total Base Acres:	325.8				

Tract Number: 383

Description: C9/1B SEC 29 T24N-R9W HICKORY GROVE

FAV/WR History N

BIA Range Unit Number:

HEL Status: NHEL: no agricultural commodity planted on undetermined fields

Wetland Status: Tract does not contain a wetland

WL Violations:


None

Farmland	Cropland	DCP Cropland	i.	WBP	WRP/EWP	CRP Cropland	GRP
348.28	344.67	344.67		0.0	0.0	16.2	0.0
State Conservation	Other Conservation	Effective DCP Cropia		Double Cropped	MPL/FWP		
0.0	0.0	328.47		0.0	0.0		
Сгор	Base Acreage	Direct Yield	CC Yield	CCC-505 CRP Reduction	PTPP Reduction		
CORN	179.7	121	121	0.0	0.0		
SOYBEANS	146.1	34	34	0.0	0.0		
Total Base Ac	res: 325.8						

Owners: DAY TRUST

Other Producers: KATHIE JO FOSTER

# **FSA INFORMATION**



# **FSA INFORMATION**

PROGRAM YEAR: 2014

DATE: 10-15-2014 PAGE: 1

Original Revision: Cropland: 344.67 Farmland: 348.28

REPORT OF COMMODITIES FARM AND TRACT DETAIL LISTING

Operator Name and Address

FSA - 578 (02-01-91)

Benton, Indiana

Farm Number: 560

JEFFREY L FOSTER 4235 S STATE ROAD 71 FOWLER, IN 47944-8377

Tract	CLU/ Field	Commodity	Variety/ Type	e Prc	c Use	Actual	Land	C/C Status	Reporting	Reported	Determined Quantity	Crop	Field	Official/ Measured	Planting Date	Planting	End
383	4	CORN	YE	YEL N	N GR			7	A	179.00		Yes			4-24-2014	0.0	
		Produ	cer KATH	Producer KATHIE JO FOSTER	STER				Share 50.00		œ	RMA Unit			NAP U	NAP Unit 549	
			JEFF	JEFFREY L FOSTER	STER				50.00	0							
	18	SOYBN		COM	N GR			j	٧	148.00		Yes			5-7-2014	10	
		Produ	cer KATH	Producer KATHIE JO FOSTER	STER				Share 50.00	0	æ	RMA Unit			NAPU	NAP Unit 549	
			JEFF	JEFFREY L FOSTER	STER				50.00	0							
	2	GRASS		FTA N	N LS			-	٨	0.94		Yes			5-1-2005	01	
		Produ	cer KATH	Producer KATHIE JO FOSTER	STER				Share 50.00	0	ď	RMA Unit			NAP	NAP Unit 549	
			JEFF	JEFFREY L FOSTER	STER				50.00	0							
	m	GRASS		FTA N	rs			-	4	0.53		Yes			5-1-2005	10	
		Produ	cer KATH	Producer KATHIE JO FOSTER	STER				Share 50.00		œ	RMA Unit			NAP	NAP Unit 549	
			JEFF	JEFFREY L FOSTER	STER				50.00	0							
	4	CRP	08A	Z				1	A	5.00		Yes		RO		90	2020
		Produ	Producer DAY TRUST	TRUST					Share 100.00		2	RMA Unit			NAPLI	NAP Unit 958	
	2	CRP	033	3				-	K	11,20		Yes		RM		10	2016
		Produ	Producer DAY TRUST	TRUST					Share 100.00			RMA Unit			NAP U	NAP Unit 958	
Cr/Co	Var/Type	Cr/Co Var/Type Irr Prc Int Use Non-Irrig	It Use	Non-Irrig	irrigated		Cr/Co	Var/Type	Irr Prc Int	Int Use Non-Irrig	rig Irrigated	J Cr/Co	Var/Type	voe Irr Pro	Int Use	Non-Irrig	Impated
CORN	YEL	z	GR	179.00		Ö	CRP	08A	z			T				147	) )
SOYBN	COM	z	GR	148.00		Ö	CRP	033	Z	11.20	0						
Photo Numb	sr/Legal Des	Photo Number/Legal Description: C9/1B SEC 29 T24N-R9W HICKORY GROVE	3 SEC 29	T24N-R9	W HICK	ORY GROV	Ę,										
	Cropland: 344.67	344.67		Re	ported on	Reported on Cropland: 344.67	344.67			Differ	Difference: 0.00			Reported on Non-Cropland: 0.00	Jon-Cropland	000	

# **FSA INFORMATION**

Benton, Indiana

FSA - 578 (02-01-91)

JEFFREY L FOSTER 4235 S STATE ROAD 71 FOWLER, IN 47944-8377 Operator Name and Address Farm Number: 560

# REPORT OF COMMODITIES FARM SUMMARY

PROGRAM YEAR: 2014

DATE: 10-15-2014 PAGE: 2

Original:

Cropland: 344.67 Revision:

Farmland: 348.28

NOTE: The authority for collecting the following information is Pub.L 107-76. This authority allows for the collection of information without prior OMB approval mandated by the Papenwork Reduction Act of 1995. The data will be used to determine eligibility for assistance. Furnishing the data is voluntary, however, without it assistance cannot be provided. The data may be furnished to any agency responsible for enforcing the provisions of the Act.

1	authorization to e			Date						are (By)	Operator's Signature (By)
s/co hase	required crop	nd correct and that all required crops/commodities and land uses have which NAP coverage has been purchased, I certify that the applicable of FSA representatives authorization to enter and inspect.	n are true and or ny crop for which is form gives FS be captured.	CERTIFICATION: I certify to the best of my knowledge and belief that the acreage of crops/commodities and land uses listed herein are true and correct and that all required crops/commodities and land uses have been reported for the farms as applicable. Absent in different or contrary prior subsequent certification flied by any producer for any crop for which NAP coverage has been purchased, I certify that the applicable crop type, practice, and intended use is not planted if it is not included on the Report of Commodities for this crop year. The signing of this form gives FSA representatives authorization to enter and inspect crops/commodities and land uses on the above identified land. A signature date (the date the producer signs the FSA-578) will also be captured.	ommodities and it prefification filed be ses for this crop you producer signs i	ge of crops/c subsequent of f Commodit (the date the	at the acrea intrary prior the Report anature date	ge and belief the ny different or co i not included on ntified land. A sig	est of my knowled plicable. Absent a is not planted if it is on the above ider	I certify to the b the farms as app intended use is and land uses.	CERTIFICATION: been reported for type, practice, and crops/commodities
							11.20		z	033	CRP
	GR	z	COM	SOYBN			1.47	LS	z	FTA	GRASS
		z	08A	CRP		0	179.00	GR	z	TEV.	CORN
	Intended	Irrigation Practice	Variety/ Type	Crop/ Commodity	Determined Quantity		Reported	Intended Use	Irrigation Practice	Variety/ Type	Crop/ Commodity
					100.00	CRP			DAY TRUST	DAYT	
-	N 50.00	SOYBN	50.00	GRASS	50.00	CORN			JEFFREY L FOSTER	JEFFREY	
	N 50.00	SOYBN	50.00	GRASS	50.00	CORN			KATHIE JO FOSTER	KATHIE JO	
	Share	C/C	Share	C/C	Share	0/0			LICONORI INGILIE	Flound	

rins program or activity will be conducted on a nondiscriminatory basis without regard to race, color, religion, national origin, sex. age, marital status, or disability

NICHOLSON

# Jeff Foster

#### Soil Test Results

Prepared For: Jeff Foster

Farm: Jeff Foster Field: Day Trust

Crop Zone: 2014

Crop Year:

Acres: 335.06

County: Twp Benton, IN

Rng Sec: Directions:

SVAP Nomo:	2011 Cail Audit	
ayer wante.	2011 Soil Audit	Date Sampled: March 31, 2014

SampleID	LabiD	CEC	pН	ВрН		P1	Ca	Mg	К	Ca%	ed: Marc	
	none	meq/100g	none	none	34	LbsPer	Acre LbsPerA	cre LbsPerAcr	e LbaPerAcre	%	%	%
1	72868	21.6	6.3	6.8	4.6	60	5840	762	370	67.5	14.7	2.2
2	72869	24.1	6.6	6.9	5.8	84	6978	850	430	72.2	14.7	2.3
3	72870		5.5	6.6	3.7	76	4096	452	392	51.6	9.5	2.5
4	72871	17.4	6.1	6.7	3.8	82	4570	518	440	65.7	12.4	3.2
5	72872		6.1	6.8	3.2	108	3582	388	440	65.4	11.8	4.1
6	72873	12.7	5.5	6.7	3.3	68	2604	294	280	51.2	9.6	2.8
7	72874	27.3	5.6	6.5	5.1	72	5898	698	452	54.0	10.7	2.1
8	72875	14.0	5.6	6.7	3.4	104	3022	326	336	54.0	9.7	3.1
9	72876	15.1	5,8	6.7	3.6	84	3578	400	366	59.1	11.0	3.1
10	72877	21.4	6.4	6.8	5.1	86	5946	720	424	69.4	14.0	2.5
11	72878	17.8	5.7	6.7	4.0	120	4072	418	420	57.2	9.8	3.0
12	72879	13.4	5.8	6.7	2.7	78	3162	364	322	58.8	11.3	3.1
13	72880	23.6	6.8	7.0	4.5	54	6952	922	422	73.8	16.3	2.3
14	72883	16.2	5.6	6.7	3.3	88	3526	390	282	54.5	10.0	2.2
15	72884	18.5	6.4	6.8	4.3	112	5204	564	456	70.2	12.7	3.2
16	72885	23.8	7.1	7.0	5.9	118	7312	932	450	76.9	16.3	2.4
17		18.3	6.7	6.9	4.5	94	5342	684	350	72.8	15.5	2,4
18	72887	20.0	6.6	6.9	4.7	88	5738	720	378	71.8	15.0	2.4
19	72888	14.7	6.6	6.9	3.7	130	4216	454	526	71.7	12.9	4.6
20	72889	24.5	6.8	7.0	5.9	94	7312	914	456	74.5	15.5	2.4
21	72890	18.2	6.3	6.8	3.5	116	4962	602	348	68.2	13.8	2.5
22	72891	18.3	6.4	6.8	3.8	128	5072	616	396	69.2	14.0	2.8
23	72892	16.9	6.5	6.9	4.0	88	4724	582	428	70.0	14.4	3.3
24		15.0	6.2	6.8	3.9	88	4110	426	314	68.3	11.8	2.7
25			6.9	7.0	5.5	56	7190	714	402	78.7	13.0	2.3
26			6.3	6.8	3.9	88	4486	328	304	73.0	8.9	2.5
27			6.2	6.8	4.1	78	4896	440	310	70.0	10.5	2.3
28			6.6	6.9	5.4	96	6584	634	412	74.8	12.0	2.4
29			6.4	6.9	4.1	82	4440	404	330	72.3	11.0	2.8
30			6.2	6.9	2.6	50	3524	304	278	69.9	10.1	2.8
31			6.7	6.9	3.4	80	6166	636	338	75,7	13.0	2.1
32			6.7	6.9	3.3	90	6226	486	376	78.2	10.2	2.4
33	72902	24.1	7.0	7.0	5.0	74	7696	786	408	79.8	13.6	2.2

NICHOLSON

# Jeff Foster

#### Soil Test Results

Prepared For: Jeff Foster Farm: Jeff Foster Field: Day Trust

Crop Zone: 2014 Crop Year:

Acres: 335.06

County: Twp Benton, IN Rng Sec:

Directions:

Crop rea	IF:			A	cres: 33	5.06						
Layer Name:	2013	Soil Aud	lit					-	Date	Sample	ed: Marc	th 14, 2013
SampleID	LabiD	CEC meq/100g	pH	BpH	OM %	P1 LbsPe	Ca rAcre LbsPerA	Mg cre LbsPerAd	к	Ca%	Mg%	K%
1	64514	33.7	5.3	6.4	5.7	102	6196	794	384	45.9	0.0	
2	64515	30.6	5.9	6.6	6.6	104	7516	934	544	61.4	9.8 12.7	1.5
3	64516	21.5	5.5	6.6	4.7	78	4374	536	390	50.9	10.4	2.3
4	64517	19.1	5.8	6.7	4.3	102	4494	542	386	58.8	11.8	2.3
5	64518	17.7	5.7	6.7	3.4	84	3928	486	428	55.5	11.4	2.6
6	64519	17.8	5.5	6.6	3.6	110	3616	424	390	50.9	9.9	3,1
7	64520	24.7	6.0	6.7	5.6	112	6236	822	480	63.2		2.8
8	64521	16.6	5.7	6.7	3.3	84	3810	386	358	57.5	13.9 9.7	2.5
9	64524	18.2	5.9	6.7	4.3	84	4520	508	372	62.1		2.8
10	64525	24.8	5.9	6.6	5.1	84	6036	800	404	60.9	11.6	2.6
11	64526	17.0	5.7	6.7	3.9	84	3786	454	404		13,4	2.1
12	64527		5.8	6.7	3.4	86	3474	418		55.8	11.2	3.1
13	64528		6.6	6.9	4.4	64	5982	798	416	58.0	11.6	3.6
14	64529	17.9	5.8	6.7	3.6	90	4238	470	298	71.5	15.9	1.8
15	64530	16.9	6.2	6.8	4.3	88	4416	592	404	59.3	11.0	2.9
16	64531		7.0	7.0	4.6	74	7052	794	400	65.2	14.6	3.0
17	64532	18.5	6.5	6.9	4.5	64	5148		356	78.8	14.8	2.0
18	64533		6.4	6.8	5.0	92	5878	704	284	69.7	15.9	2.0
19	64534	15.9	6.2	6.8	4.1	118	4184	760 482	362	69.0	14.9	2.2
20	64535	26.8	6.7	6.9	6.2	128	7656		550	65.7	12.6	4.4
21	64536	17.3	6.3	6.8	3.8	80	4568	1098	496	71.4	17.1	2.4
22	64537	17.4	6.4	6.8	3.9	82	4694	628	438	66.0	15.1	3.2
23	64538	18.7	6.1	6.7	4.5	94	4790	648	426	67.4	15,5	3.1
24	64539	15.6	6.2	6.8	4.0	82	4230	620	474	64.2	13.8	3.3
25	64540	28.2	6.3	6.7	6.4	156		440	422	67.6	11.7	3.5
26	64541	14.8	6.1	6.8	3.7	84	7558	988	604	67.0	14.6	2.7
27	64542	17.4	6.1	6.7	3.8	92	3952	396	414	66.6	11.1	3.6
28		20.8	6.0	6.7	4.8	82	4568	540	368	65.7	12.9	2.7
29		21.3	6.5	6.8			5390	628	390	64.6	12.6	2.4
30	64545	14.4	6.2	6.8	3.8	80	6280	576	458	73.6	11.3	2.8
31			6.6	6.9	3.4	80	3902	410	386	67.5	11.8	3.4
32			6.3		4.2	88	6168	596	426	74.6	12.0	2.6
33				6.8	4.6	76	5048	568	422	68.6		2.9
24	04540	20,5	6.7	6.9	5.5	90	7830	922	510	73.8	14.5	2.5
					-							

NICHOLSON

#### Jeff Foster

#### Soil Test Results

Prepared For: Jeff Foster

Farm: Jeff Foster Field: Day Trust

Crop Zone: 2014 Crop Year:

Acres: 335.06

County: Twp Benton, IN

Rng Sec: Directions:

Layer Name: 2009 Soil Audit Date Sampled: March 30, 2009

SampleID	LabID	CEC meq/100g	pH	BpH	OM %	P1 LbsPer/	Ca Acre LbsPerAc	Mg re LbsPerAc	K re LbsPerAcre	Ca%	Mg%	K%
1	66924	22.6	6.0	6.7	5.5	72	5662	830	306	62.6	15.3	1.7
2	66925	25.5	5.7	6.6	6.3	92	5660	768	410	55.4	12.5	2.1
3	66926	21.2	5.2	6.5	4.4	62	3696	444	294	43.5	8.7	1.8
4	66927	17.1	5.7	6.7	3.7	52	3684	582	282	53.7	14.1	2.1
5	66928	11.6	5.4	6.7	2.5	42	2124	334	230	45.8	12.0	2.5
6	66929	14.4	5.1	6.6	3.4	54	2306	306	206	40.1	8.9	1.8
7	66930	22.3	5.8	6,6	4.7	94	5038	794	332	56.5	14.8	1.9
8	66931	14.2	5.2	6.6	3.3	48	2380	336	242	41.9	9.9	2.2
9	66932	17.9	5.4	6.6	4.1	52	3422	454	276	47.8	10.6	2.0
10	66933	22.6	5.8	6.6	5.2	94	5170	762	336	57.2	14.1	1.9
11	66934	16.5	5.4	6.6	3.6	60	3058	490	236	46.2	12.3	1.8
12	66935	12.4	5.4	6.7	3.1	56	2318	348	200	46.7	11.7	2.1
13	66936	23.3	6.2	6.7	5.7	70	5880	1006	310	63.1	18.0	1.7
14	66937	12.9	6.1	6.8	3.5	56	3274	488	190	63.6	15.8	1.9
15	66938	15.8	6.2	6.8	4.1	70	4008	638	346	63.2	16.8	2.8
16	66939	21.9	6.2	6.7	5.7	86	5550	872	458	63.5	16.6	2.7
17	66940	19.1	6.5	6.9	4.5	54	5068	888	258	66.5	19.4	1.7
18	66941	18.7	6.2	6.8	4.4	76	4770	758	342	63.6	16.8	2.3
19	66942	15.0	5.8	6.7	4.7	122	3402	462	434	56.7	12.8	3.7
20	66943	25.4	6.5	6.8	5.8	64	6874	1128	284	67.7	18.5	1.4
21	66944	15.6	5.7	6.7	3.7	46	3398	504	258	54.4	13.5	2,1
22	66945	15.0	5.8	6.7	4.0	48	3348	562	206	55.8	15.6	1.8
23	66946	16.7	5.6	6.7	4.4	54	3534	486	226	52.9	12.1	1.7
24		14.7	5.9	6.7	3.6	64	3506	508	268	59.7	14.4	2.3
25	66948	23.6	6.3	6.7	6.3	100	6318	872	352	67.1	15.4	1.9
26	66949	15.0	5.8	6.7	3.4	60	3670	378	206	61.0	10.5	1.8
27	66950	15.9	6.0	6.7	3.3	50	4106	516	208	64.4	13.5	1.7
28	66951	20.7	6.1	6.7	3.9	60	5450	682	252	66.0	13,8	1.6
29	66952	13.3	5.9	6.8	3.6	42	3334	368	246	62.5	11.5	2.4
30	66953		6.0	6.8	3.4	56	3356	376	208	65.3	12.2	2.1
31	66954		6.3	6.8	4.8	52	6000	796	264	67.9	15.0	1.5
32	66957		5.8	6.7	4.1	46	4136	454	220	60.5	11.1	1.6
33	66958	22.3	6.1	6.7	5.4	78	5778	812	254	64.7		1.5

NICHOLSON

# Jeff Foster

#### Soil Test Results

Prepared For: Jeff Foster

Farm: Jeff Foster Field: Day Trust

Crop Zone: 2014

Crop Year:


Acres: 335.06

County: Twp Benton, IN

Rng Sec: Directions:

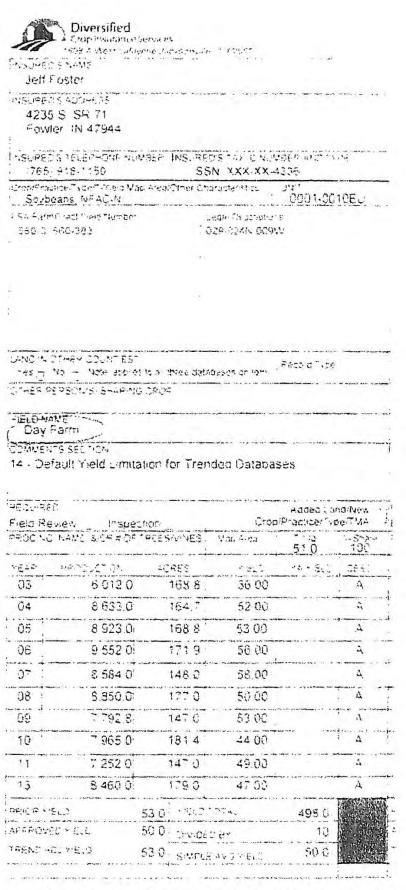
Layer Name:	2005 soil audit	Date Sampled: April 07, 2005

		on addit							Date	agitible	u. Apili	37, 2000
SampleID	LabID	CEC meq/100g	pH	BpH	OM %	P1 LbsPerA	Ca cce LbsPerAce	Mg re LbsPerAcre	K e LbsPerAcre	Ca%	Mg%	K%
1		26.3	5.7	6.6	5.3	114	5666	896	390	53.9	14.2	1.9
2		30.3	5.6	6.5	6.0	114	6262	980	376	51.7	13.5	1.6
3		19.5	4.9	6.5	4.9	82	2688	414	334	34.4	8.8	2.2
4		19.1	5.3	6.6	4.1	102	3214	576	374	42.1	12.6	2.5
5		14.4	5.1	6.6	4.1	96	2078	388	390	36.1	11.2	3.5
6		13.7	5.0	6.6	3.5	108	1940	292	340	35.5	8.9	3.2
7		28.5	5.3	6.4	5.5	128	4946	814	408	43.4	11.9	1.8
В		14.3	5.0	6.6	3.5	90	2050	304	342	35.7	8.8	3.1
9		19.8	5.1	6.5	4.8	62	3076	470	320	38.8	9.9	2.1
10		26.7	5.3	6.5	5.0	164	4576	788	426	42.9	12.3	2.0
11		19.9	5.1	6.5	4.5	116	3102	454	364	39.0	9.5	2.3
12		12.0	4.9	6.6	2.8	74	1518	300	316	31.6	10.4	3,4
13		24.5	6.1	6.7	5.7	104	6032	1070	328	61.4	18.2	1.7
14		13.7	5.0	6.6	3.4	148	1828	338	442	33.2	10.2	4.1
15		17.5	5.7	6.7	4.5	98	3612	662	354	51.6	15.8	2.6
16		27.0	6.5	6.8	5.5	110	7126	1298	350	65.9	20.0	1.7
17		18.4	5.7	6.7	4.5	108	3662	762	402	49.9	17.3	2.8
18		26.6	5.5	6.5	5,4	114	5074	904	384	47.6	14.1	1.8
19		15.6	5.7	6.7	4.2	202	3034	594	688	48.5	15.8	5.6
20		23.4	5.8	6.6	5.6	144	5034	966	380	53.9	17.2	2.1
21		15.6	5.4	6.6	3.3	64	2632	590	284	42.3	15.8	2.3
22		15.0	5.4	6.6	3.5	78	2510	572	332	41.7	15.8	2.8
23		15.0	5.4	6.6	2.8	52	2502	588	294	41.6	16.3	2.5
24		15.7	5.7	6.7	4.0	62	3248	566	406	51.7	15.0	3.3
25		26.3	6.2	6.7	4.7	96	6746	1064	372	64.1	16.9	1.8
26		14.6	5.4	6.7	3.3	80	2820	342	246	48.4	9.8	2.2
27		16.8	5.5	6.6	2.8	80	3352	468	260	50.0	11.6	2.0
28		22.5	5.8	6.6	4.8	106	5262	678	368	58.5	12.6	2.1
29		14.3	5.5	6.7	3.2	68	2814	388	328	49.3	11,3	2.9
30		13.8	5.5	6.7	3.0	54	2776	362	246	50.4	10.9	2.3
31		21.9	5.9	6.7	3.6	92	5292	730	364	60.4	13.9	2.1
32		17.7	5.8	6.7	3.9	66	4062	572	324	57.4	13.5	2.3
33		25.7	5.8	6.6	5.4	128	5800	910	428	56.3	14.7	2.1



Day F	ie )	niman kala (a minapa	en estado en el caracte ()	t til te vije i trovi tori komplete meken	
сомуел 9 - Yield least one	Sisention Adjustment Elec Annua, Yield or	tion 60%	T-yield substi	lution app	lled to
Feld Rev			Jrap	-doed in	
escint No	SAME SCHAOL	RESO NAS	Mas week	170 a	100
+7.00	9800.CO:	- 34 55	5 pk. 六	74 + 164 Z	. 2630
04	29 915 O	168 8	177 00	****	A
05	30 595 0	164 7	186 00		~ <u>~</u>
06	26.863 0	156 9	171 00		Ā
- C7	28 320 0	177.5	160 00		+- ~~
08	27.579 0	147.0	188 00	* *(******* * * *****	 Д
96	32 173 6	182 0	177 DC	1999 16 6 4	4
	23 680 0	7470	161 00	· <del>***************</del> *********************	· · · · · · · · · · · · · · · · · · ·
15	27 769 5	1815	153 00	A Maria Agrico Cal	~
15 11L			73 00	98.	A
	25.748 1	326 5			
11L	25.748 1 25.218 1	326 5 145 0	170 00	Management of the Company	4

THE MET ALL IN SECTIONS SHOP THE SHOP THE SECTION OF THE ASSESSMENT OF SHOP THE SHOP



The state from the module is not supplied the state of th

OWNERSHIP ADMINISTRATIVE INFORMATION

PARCEL NUMBER 04-14-29-900-005.000-008

Parent Parcel Number

Property Address 7618 S 700 W

Hickory Grove Homesites Property Class 199 Agri Other agricultural use Neighborhood 8301 His

TAXING DISTRICT INFORMATION 005 Gilboa 29,000 7.00 z 800 53 Routing Number Section & Plat Junsdiction Corporation District Area

Site Description

Public Utilities: Electric Topography. Level

Street or Road: Paved

Neighborhood: Static

Legal Acres: 350.6100 Zoning

Tax ID 0080023000

Printed 8/18/2014

Purdue Nat'l Bank Of Lafayette % ICG Dallas, TX 75381-0490 PT W1/2 SE1/4 - S PT NE1/4 S OF RY 29-24-09 350 61A DAY FARM

# VALUATION RECORD

AGRICULTURAL

The second second									
Assessment Year		03/01/2008	03/01/2008	03/01/2008	03/01/2009	03/01/2010	03/01/2011	03/01/2012	03/01/2013
Reason For Change 51- A	1ge 51-	~	Homestead Chang	Allocations	19-Annual Adius	19-Annual Adlus	19. Annual Adius	0	
VALUE TO THOM		VOCOOP	000007			color more a	eniny igniliand	Os- Ceneral Rev	51- Annual Reas
Appraised Value	101	11300 499300	488000 11300 499300	488000 11300 499300	520000 520000	524600 11300 535900	609900 11400 621300	662800 14700 677500	715700 16300 732000
/ALUATION rue Tax Value	-1 B F	488000 11300 499300	488000 11300 499300	488000 11300 499300	508200 11800 520000	524600 11300 535900	609900 11400 621300	662800 14700 677500	715700 16300 732000

# LAND DATA AND CALCULATIONS

PUBLIC ROAD/ROW ELA TILLABLE LAND BAB2 TILLABLE LAND BABA TILLABLE LAND Ch	2.5040 83.9340 4 3300	Base	Adjusted	Extended	Influence	Value
LAND LAND LAND LAND LAND LAND LAND	83.9340	2050 00	20 0300	Briss	ractor	Value
LAND LAND LAND LAND LAND LAND	4 3300	2050.00	2090,00	175540	0 -100%	
LAND LAND LOINGS	2000	2050.00	2473.00	0440		175510
LAND LAND LOINGS	137 3340	2050.00	2624.00	360360		9410
LAND	4.2140	2050.00	2091.00	8810		30030
LDINGS	1 4610	2050.00	2173.00	5720		5720
TILLABLETAND	0.7790	2050,00	2276.00	3300		3300
	0.1610	2050.00	2276.00	1770	0 40%	1060
TILLABLE LAND	52 6840	2050.00	1825.00	290		290
TILLABLE LAND	42 9770	2050,00	2358.00	124230		124230
TILLABLE LAND	076891	2050,00	2358.00	101340		101340
TILLABLE LAND	8,1140	2050.00	2624.00	44330		44330

Supplemental Cards TRUE TAX VALUE

FARMLAND COMPUTATIONS

851330

715700

715700

358.0100 2378 Supplemental Cards TOTAL LAND VALUE ΞŦ TRUE TAX VALUE FARMLAND Measured Acreage Average True Tax Value/Acre Classified Land Total Homesite(s) Value Excess Acreage Value 350,6100 2,5040 R51330 348 1060 TITI

TOTAL ACRES FARMLAND

TRUE TAX VALUE

Parcel Acreage 81 Legal Drain NV 82 Public Roads NV 83 UT Towers NV 9 Homesites(s) 91/92 Excess Acreage

#### **Property Record Page**

printed 9/15/2014 (page 4 of 6)

**TaxBill History Information** 

T V	Taxbill History In		
Tax Year	Spi	ring	Fall
2013 PAY 2014		3905.83	3905.83
	HICKORY GROVE	3774.35	3774.35
	LEUCK/MITCHELL	131.48	131.48
2012 PAY 2013		3222.15	3222.15
	HICKORY GROVE	3090.67	3090.67
	LEUCK/MITCHELL	131.48	131.48
2011 PAY 2012		3749.71	3749.71
	HICKORY GROVE	3618.23	3618.23
	LEUCK/MITCHELL	131.48	131.48
2010 PAY 2011		3696.11	3696.11
	HICKORY GROVE	3564.63	3564.63
	LEUCK/MITCHELL	131.48	131.48
2009 PAY 2010		3844.30	3844.30
	HICKORY GROVE	3712.82	3712.82
	LEUCK/MITCHELL	131.48	131.48
2008 PAY 2009		3743.39	3743.39
	HICKORY GROVE	3611.91	3611.91
	LEUCK/MITCHELL	131.48	131.48
2007 PAY 2008		4692.17	4692.17
	HICKORY GROVE	4560.69	4560.69
	LEUCK/MITCHELL	131.48	131.48
2006 PAY 2007		3669.40	3669.40
	HICKORY GROVE	3537.92	3537.92
	LEUCK/MITCHELL	131.48	131.48
2005 PAY 2006		3020.70	3020.70
	HICKORY GROVE	2889.22	2889.22
	LEUCK/MITCHELL	131.48	131.48
004 PAY 2005		3419.49	3419.49
	HICKORY GROVE	2805.92	2805.92
	LEUCK/MITCHELL	613.57	613.57

#### **Property Record Page**

printed 9/15/2014 (page 2 of 6)

**Assessment History Information** 

Tax Year	ent History information	ount
2013 PAY 2014	All	732000
2013 FAT 2014	Non Posidontial Improvements	
	Non-Residential Improvements	16300
2012 PAY 2012	Non-Residential Land	715700
2012 PAY 2013		677500
	Non-Residential Land	662800
The second secon	Non-Residential Improvements	14700
2011 PAY 2012		621300
	Non-Residential Land	609900
	Non-Residential Improvements	11400
2010 PAY 2011		535900
	Non-Residential Land	524600
	Non-Residential Improvements	11300
2009 PAY 2010		520000
Not at the second of the	Non-Residential Land	508200
	Non-Residential Improvements	11800
2008 PAY 2009		499300
	Non-Residential Improvements	11300
	Non-Residential Land	488000
2007 PAY 2008		474900
	Non-Residential Land	463700
	Non-Residential Improvements	11200
2006 PAY 2007	and the second s	368400
	Non-Residential Improvements	10500
	Non-Residential Land	357900
2005 PAY 2006	THOM INCOME THAT LAND	370100
3 0 17 4 5 4 4 4 5 4 5 4 5 4 5 5 5 5 5 5 5 5	Non-Residential Land	357900
	Non-Residential Improvements	12200
	Mon-Residential improvements	12200

#### **Property Record Page**

printed 9/15/2014 (page 1 of 6)

#### Owner and General Parcel Information

	Owner and General Parcel Information
Property Card	Show Property Card
Tax History Data	Show Tax History
Images	Show Images(3)
Sketches	Show Sketches(1)
Owner Name	Purdue Nat'l Bank Of Lafayette
State Parcel Number	04-14-29-900-005.000-008
Parcel Number	04-14-29-900-005.000-008
Map Number	008-00230-00
Legal Description	PT W1/2 SE1/4 - S PT NE1/4 S OF RY 29-24-09 350.61A DAY FARM
Acreage	0.00000
Instrument Number	
Book Number	
Page Number	
	7618 S 700 W FOWLER,IN 47944
	PO Box 810490 Dallas,TX 75381-0490
Note	

### **TITLE WORK**

# BENTON COUNTY ABSTRACT AND TITLE COMPANY, INC.

S. Gregory Howard, CEO Anne G. Howard, Office Manager

202 N. Madison Avenue P.O. Box 346 Fowler, Indiana 47944-0346

Title Insurance Insured Real Estate Closings

Telephone (765) 884-1140 FAX (765) 884-0839

August 19, 2014

Cassidy Turley 721 Emerson, Ste 333 St. Louis, MO 63141

ATTN: Bill Phelps

RE: Purdue National Bank of Lafayette Pt. W1/2SE1/4 - S pt NE1/4 S of RY 29/24/09 Cont. 350.61 (Day Farm)

WRITTEN SEARCH

SINCE: NOVEMBER 17, 1976

Dear Bill:

Pursuant to your request of August 18, 2014 for a Written Search on the above captioned real estate, the following was revealed in our search of those public records which affect real estate:

SOURCE OF TITLE: Warranty Deed from Harvey L. Day and Kathleen L. Day, husband and wife, "Grantor" to Purdue National Bank of Lafayette, dated 11/11/1976 and recorded 11/17/1976 at 2:10 o'clock P.M. in Deed Record #88 pages 481-482 in the Office of the Recorder, Benton County, Indiana.

Taxes for the year 2013 payable 2014 have been assessed and are payable as follows, to-wit:

Parcel No. 04-14-29-900-005.000-008 (008-00230-00) Purdue National Bank of Lafayette Pt. W1/2SE1/4 - S pt. NE1;4 S of RY 29/24/09 350.61 acre (Day Farm)

### **TITLE WORK**

BENTON COUNTY ABSTRACT AND TITLE COMPANY, INC.

ANNE G. HOWARD

AGH/tms





Real Estate and Auction Company, Inc.

950 N. Liberty Drive, Columbia City, IN 46725 800-451-2709 www.schraderauction.com