

FSA INFORMATION & MAPS

FSA-156EZ Form:

USDA United States Department of Agriculture Farm Service Agency

Program Year: 2015

See Page 25 for non-discriminatory State

: Apr 9, 2015

Farm Number: 4993

Abbreviated 156 Farm Record

SOUTH DAKOTA State :

CORSON Operator Name County:

Farms Associated with Operator: 38-037-1188, 38-037-1332, 38-037-1333, 38-037-3622, 38-037-3827, 46-105-3952, 46-031-4993

CRP contract numbers

Number Of Tracts	39		DCP Ag. Related Activity	000
n Status	ctive		EWP	0.00
Farr	1		Acre	No
GRP	0.00		FAV/WR History	No
CRP	0.00		FWP	0.00
WRP	0.00		MPL	0.00
WBP	0.00		Double	0.00
DCP Cropland	7,838.46		Effective DCP Cropland	7,838.46
Cropland	7,838.46		Other Conservation	00.00
Farmland	18,558.77			0.00
	Cropland DCP Cropland WBP WRP CRP GRP Farm Status	Cropland DCP Cropland WBP WRP CRP GRP Farm Status 7,838.46 7,838.46 0.00 0.00 0.00 Active	Cropland DCP Cropland WBP WRP CRP GRP Farm Status 7,838.46 7,838.46 0.00 0.00 0.00 Active	Cropland DCP Cropland WBP WRP CRP GRP Farm Status 7,838.46 7,838.46 0.00 0.00 0.00 Active Other Effective DCP Cropped Double Cropped MPL FWP FWP FAV/WR Flection Election

		DCP Crop Data			
Crop Name	Base Acres	CCC-505 CRP Reduction Acres	PTPP Reduction Acres	Direct Yield	Counter Cyclical Yield
Wheat	3,205.70	0.00	0.00	17	17
Oats	882.80	0.00	0.00	36	36
Com	219.80	0.00	0.00	31	31
Grain Sorghum	5.80	0.00	0.00	24	24
Barley	418.70	0.00	0.00	28	28
TOTAL	4732.80	0.00	0.00		

NOTES

SOUTH DAKOTA County: CORSON State :

Farm Number : 4993 Tract Number: 1481 FAV/WR History: No

: SW11 W of RD 2226

BIA Unit Range Number:

HEL field on tract. Conservation system being actively applied Wetland determinations not complete Wetland Status HEL Status

WL Violations

WILDER BUFFALO RANCH

Other Producers

			Tract Land Data	i Data			
Farm Land	Cropland	DCP Cropland	WBP		WRP	CRP	GRP
76.86	57.91	57.91	0.00		0.00	0.00	0.00
	Othor	C. C					
State Conservation	Conservation	Cropland	Double Cropped	MPL	FWP	EWP	DCP Ag. Related Activity
0.00	0.00	57.91	0.00	0.00	0.00	00.0	000

p Name	Base Acres	CCC-505 CRP Reduction Acres	PTPP Reduction Acres	Direct Yield	Counter Cyclical Yiel

Page: 1 of 25

FSA-156EZ Form:

USDA United States Department of Agriculture Farm Service Agency

: Apr 9, 2015 Program Year: 2015 Date

Abbreviated 156 Farm Record

Wheat	8.20	0.00	0.00	18	18
Oats	7.80	0.00	0.00	37	37
Com	09:0	0.00	0.00	32	32
Ватеу	1.50	0.00	0.00	30	30
TOTAL	18.10	0.00	0.00		
		NOTES		91	

SOUTH DAKOTA CORSON County:

FAV/WR History: No Tract Number : SW33 2327

: 4993 : 1572

Farm Number

BIA Unit Range Number

Description

HEL field on tract. Conservation system being actively applied HEL Status

Wetland determinations not complete Wetland Status

WL Violations

: WILDER BUFFALO RANCH Owners

Other Producers

Electrica	_	_
	GRP	0.00
	CRP	0.00
	WRP	0.00
Tract Land Data	WBP	0.00
	DCP Cropland	0.00
	Cropland	0.00
	Farm Land	160.49

DCP Ag. Related Activity 0.00 **EWP** 0.00 FWP 0.00 MPL 0.00 **Double Cropped** 0.00 Effective DCP Cropland 0.00 Other Conservation 0.00 State Conservation 0.00

Counter Cyclical Yield Direct Yield PTPP Reduction Acres DCP Crop Data CCC-505 CRP Reduction Acres Base Acres Crop Name

NOTES

SOUTH DAKOTA CORSON County: State

Tract Number: 1591 FAV/WR History: No : W34 2326 Description

Farm Number: 4993

BIA Unit Range Number

HEL field on tract. Conservation system being actively applied HEL Status

Wetland determinations not complete Wetland Status WL Violations

WILDER BUFFALO RANCH Owners

arm Land	Cropland	DCP Cropland	WBP	WRP	CRP	GRP
16.30	169.32	169.32	0.00	0.00	0.00	000

Form: FSA-156EZ

USDA United States Department of Agriculture Farm Service Agency

Program Year: 2015

: Apr 9, 2015 Date

Abbreviated 156 Farm Record

DCP Ag. Related Activity	0.00
EWP	0.00
FWP	0.00
MPL	0.00
Double Cropped	0.00
Effective DCP Cropland	169.32
Other Conservation	0.00
State Conservation	0.00

		DCP Crop Data			
Crop Name	Base Acres	CCC-505 CRP Reduction Acres	PTPP Reduction Acres	Direct Yield	Direct Yield Counter Cyclical Yield
Wheat	75.90	0.00	0.00	15	15
Oats	54.60	0.00	00:00	32	32
Barley	6.00	0.00	0.00	28	28
TOTAL	136.50	0.00	0.00		
		NOTES			

SOUTH DAKOTA CORSON County: State

Farm Number: 4993 Tract Number: 1708 FAV/WR History: No

> : S25 NE36 2326 S19 SEC30 E NW31 2327 Description

BIA Unit Range Number:

HEL field on tract. Conservation system being actively applied : Wetland determinations not complete Wetland Status HEL Status

: WILDER CORP OF DELAWARE WL Violations

Other Producers

7
Cropiand
Cropland

			_	
GRP	0.00	DCP Ag. Related	Activity	0.00
CRP	0.00	EWP		0.00
WRP	0.00	FWP		0.00
		MPL		0.00
WBP	0.00	Double Cropped		0.00
DCP Cropland	475.27	Effective DCP	oropiario	475.27
Cropland	475.27	Other	COLISCI VALIDII	0.00
Farm Land	1,888.65	State Conservation		0.00

	2	DCP Crop Data			
Crop Name	Base Acres	CCC-505 CRP Reduction Acres	PTPP Reduction Acres	Direct Yield	Direct Yield Counter Cyclical Yield
Wheat	186.70	0.00	0.00	15	15
Oats	24.60	0.00	0.00	40	40
Grain Sorghum	4.80	0.00	0.00	24	24
Barley	30.00	0.00	0.00	28	28
TOTAL	246.10	0.00	0.00		

NOTES

Page: 3 of 25

Form: FSA-156EZ

USDA United States Department of Agriculture Farm Service Agency

: Apr 9, 2015 Program Year: 2015 Date

: 4993

Farm Number

Abbreviated 156 Farm Record

SOUTH DAKOTA County:

Tract Number: 1709 FAV/WR History: No : W29 2327 CORSON Description

BIA Unit Range Number:

HEL field on tract. Conservation system being actively applied HEL Status

Tract does not contain a wetland Wetland Status

WL Violations

: WILDER CORP OF DELAWARE Owners

Other Producers

			Tract Land Data	l Data			
Farm Land	Cropland	DCP Cropland	WBP		WRP	CRP	GRP
313.90	103.86	103.86	00:00		0.00	0.00	0.00
State Conservation	Other Conservation	Effective DCP Cropland	Double Cropped	MPL	FWP	EWP	DCP Ag. Related Activity
0.00	0.00	103.86	0.00	0.00	0.00	0.00	0.00

		DCP Crop Data			
Crop Name	Base Acres	CCC-505 CRP Reduction Acres	PTPP Reduction Acres	Direct Yield	Direct Yield Counter Cyclical Yield
Wheat	62.40	0.00	0.00	15	15
Grain Sorghum	1.00	0.00	00:00	24	24
Barley	6.20	0.00	0.00	28	28
TOTAL	69.60	0.00	0.00		

NOTES

SOUTH DAKOTA State

Farm Number: 4993 Tract Number: 1801 FAV/WR History: No : NW6 2227 CORSON Description County:

BIA Unit Range Number:

HEL field on tract. Conservation system being actively applied HEL Status

Wetland determinations not complete Wetland Status

WL Violations

: WILDER CORP OF DELAWARE Owners

			Iract Land Data	Data			
Farm Land	Cropland	DCP Cropland	WBP		WRP	CRP	GRP
155.89	154.89	154.89	0.00		0.00	0.00	0.00
State Conservation	Other	Effective DCP Cropland	Double Cropped	MPL	FWP	EWP	DCP Ag. Related Activity
0.00	0.00	154.89	0.00	0.00	0.00	0.00	0.00

Form: FSA-156EZ

USDA Unite

United States Department of Agriculture Farm Service Agency

Program Year: 2015

: Apr 9, 2015

Date

Abbreviated 156 Farm Record

Crop Name Base Acres CCC-505 CRP Reduction Acres PTPP Reduction Acres Direct Yield Acres Counter Cyclical Yield Acres Wheat 85.50 0.00 16 16 Oats 26.10 0.00 30 30 TOTAL 111.60 0.00 0.00 30			DCP Crop Data			
t 85.50 0.00 0.00 16 26.10 0.00 0.00 30 AL 111.60 0.00 0.00 NOTES NOTES	Crop Name	Base Acres	CCC-505 CRP Reduction Acres	PTPP Reduction Acres	Direct Yield	Counter Cyclical Yield
AL 111.60 0.00 0.00 30 30 AL 111.60 0.00 0.00 0.00 NOTES	Wheat	85.50	0.00	0.00	16	16
111.60 0.00 NOTES	Oats	26.10	0.00	0.00	30	30
NOTES	TOTAL	111.60	0.00	0.00		
			NOTES			

State : SOUTH DAKOTA
County: CORSON

Farm Number: 4993 Tract Number: 1921

FAV/WR History: No : SW24 2327 Description

BIA Unit Range Number:

NHEL: No agricultural commodity planted on undetermined fields Wetland determinations not complete Wetland Status HEL Status

W. Violations : Wedan determinate

Owners : WILDER BUFFALO RANCH

Other Producers

			Tract Land Data	Data			
Farm Land	Cropland	DCP Cropland	WBP		WRP	CRP	GRP
169.33	167.49	167.49	0.00		0.00	0.00	0.00
State Conservation	Other Conservation	Effective DCP Cropland	Double Cropped	MPL	FWP	EWP	DCP Ag. Related
0.00	0.00	167.49	0.00	00:00	0.00	0.00	0.00

Crop Name Base Acres CCC-505 CRP Reduction Acres PTPP Reduction Acres Direct Yield Acres Counter Cyclical Yield Acres Wheat 29.80 0.00 0.00 23 23 23 Comb 6.20 0.00 0.00 36 36 36 TOTAL 116.30 0.00 0.00 31 31 31 NOTES NOTES NOTES Acres NOTES Acres Acres Acres Acres Acres 36			DCP Crop Data			
If 29.80 0.00 0.00 23 80.30 0.00 0.00 36 6.20 0.00 0.00 31 AL 116.30 0.00 0.00	Crop Name	Base Acres	CCC-505 CRP Reduction Acres	PTPP Reduction Acres	Direct Yield	Counter Cyclical Yield
80.30 0.00 3.6 3.6 6.20 0.00 0.00 31 4L 116.30 0.00 0.00 0.00 31 NOTES	Wheat	29.80	0.00	0.00	23	23
AL 116.30 0.00 0.00 31 0.00 AL 116.30 0.00 0.00 0.00 0.00	Oats	80.30	0.00	0.00	36	36
116.30 0.00 NOTES	Com	6.20	0.00	0.00	31	31
NOTES	TOTAL	116.30	0.00	0.00		
			NOTES			

Farm Number: 4993 Tract Number: 9748 FAV/WR History: No : SEC35 2326 SOUTH DAKOTA County: CORSON Description State

BIA Unit Range Number:

HEL field on tract. Conservation system being actively applied **HEL Status**

Wetland Status : Wetland determinations not complete

WL Violations :

Owners : WILDER BUFFALO RANCH

Form: FSA-156EZ

USDA United States Department of Agriculture Farm Service Agency

Program Year: 2015

: Apr 9, 2015 Date

Abbreviated 156 Farm Record

Other Producers

			Tract Land Data	i Data			
Farm Land	Cropland	DCP Cropland	WBP		WRP	CRP	GRP
632.65	272.04	272.04	0.00		0.00	0.00	0.00
State Conservation	Other Conservation	Effective DCP Cropland	Double Cropped	MPL	FWP	EWP	DCP Ag. Related Activity
0.00	0.00	272.04	0.00	0.00	0.00	0.00	0.00

		DCP Crop Data				
Crop Name	Base Acres	CCC-505 CRP Reduction Acres	PTPP Reduction Acres		Direct Yield Counter Cyclical Yield	
Oats	14.80	0.00	0.00	37	37	
Barley	14.90	0.00	0.00	30	30	
TOTAL	29.70	0.00	0.00			

NOTES

State : SOUTH DAKOTA County : CORSON

: SEC19 W20 2328

Tract Number : 10051 Farm Number: 4993

FAV/WR History: No

BIA Unit Range Number:

HEL Status

Description

HEL field on tract. Conservation system being actively applied Wetland determinations not complete

Wetland Status WL Violations

WILDER BUFFALO RANCH Owners

Other Producers

			Tract Land Data	I Data			
Farm Land	Cropland	DCP Cropland	WBP		WRP	CRP	GRP
618.51	174.99	174.99	0.00		0.00	00.00	0.00
State Conservation	Other	Effective DCP Cropland	Double Cropped	MPL	FWP	EWP	DCP Ag. Related Activity
0.00	0.00	174.99	0.00	0.00	0.00	0.00	0.00

		DCP Crop Data			
Crop Name	Base Acres	CCC-505 CRP Reduction Acres	PTPP Reduction Acres	Direct Yield	Direct Yield Counter Cyclical Yield
Wheat	109.10	0.00	0.00	18	18
Oats	16.70	0.00	0.00	37	37
Barley	10.50	0.00	0.00	30	30
TOTAL	136.30	0.00	0.00		
		NOTES			

Page: 6 of 25

Form: FSA-156EZ

USDA United States Department of Agriculture Farm Service Agency

: Apr 9, 2015 Program Year: 2015 Date

Abbreviated 156 Farm Record

State : SOUTH DAKOTA County: CORSON

FAV/WR History: No : Cropland in SE31 129-80 Description

: 10053 : 4993

Farm Number Tract Number

BIA Unit Range Number:

NHEL: No agricultural commodity planted on undetermined fields HEL Status

Wetland determinations not complete Wetland Status

WL Violations

WILDER BUFFALO RANCH Owners

Other Producers

Tract Land Data

_			_
GRP	0.00	DCP Ag. Related Activity	000
CRP	0.00	EWP	0.00
WRP	0.00	FWP	0.00
- 3-3		MPL	0.00
WBP	0.00	Double Cropped	0.00
DCP Cropland	98.22	Effective DCP Cropland	98.22
Cropland	98.22	Other Conservation	0.00
Farm Land	98.22	State Conservation	0.00

		DCP Crop Data			
Crop Name	Base Acres	CCC-505 CRP Reduction Acres	PTPP Reduction Acres	Direct Yield	Direct Yield Counter Cyclical Yield
Wheat	13.40	0.00	0.00	16	16
Oats	16.70	0.00	0.00	35	35
Barley	13.20	0.00	0.00	30	30
TOTAL	43.30	0.00	0.00		

NOTES

SOUTH DAKOTA CORSON County: State

Farm Number: 4993

: 10054 FAV/WR History: No Tract Number : SE31 less CRP SE N32 SE N33 129-80 Description

BIA Unit Range Number

HEL field on tract. Conservation system being actively applied Wetland determinations not complete HEL Status

Wetland Status WL Violations : WILDER BUFFALO RANCH

	GRP	0.00
	CRP	0.00
	WRP	0.00
וומכר במוות במום	WBP	0.00
	DCP Cropland	62.97
	Cropland	62.97
	Farm Land	1,014.43

0.00	DCP Ag. Related Activity	0.00	
0.00	EWP	00:00	
0.00	FWP	0.00	
	MPL	0.00	
0.00	Double Cropped	00:00	
02.31	Effective DCP Cropland	62.97	
02.31	Other Conservation	0.00	
01:101	State Conservation	0.00	

Form: FSA-156EZ

USDA United States Department of Agriculture Farm Service Agency

: Apr 9, 2015 Program Year: 2015

Date

Abbreviated 156 Farm Record

lame Ba					
	cres	CCC-505 CRP Reduction Acres	PTPP Reduction Acres	Direct Yield	Direct Yield Counter Cyclical Yield
Wheat 49.90	0	0.00	00:00	18	18
Oats 7.80		0.00	0.00	37	37
Barley 4.90		0.00	0.00	30	30
TOTAL 62.60	0	0.00	0.00		
		NOTES			

SOUTH DAKOTA CORSON County: State

FAV/WR History: No : NE36 129-82 Description

Tract Number: 10108 Farm Number: 4993

BIA Unit Range Number

HEL field on tract. Conservation system being actively applied Wetland determinations not complete Wetland Status HEL Status

WL Violations

: WILDER BUFFALO RANCH

Other Producers

			Tract Land Data	d Data			
Farm Land	Cropland	DCP Cropland	WBP		WRP	CRP	GRP
159.55	46.11	46.11	00:00		0.00	0.00	0.00
State Conservation	Other Conservation	Effective DCP Cropland	Double Cropped	MPL	FWP	EWP	DCP Ag. Related
0.00	0.00	46.11	0.00	0.00	0.00	0.00	0.00

Crop Name Base Acres CCC-505 CRP Reduction Acres PTPP Reduction Acres PTPP Reduction Acres COUNTED COUNTED COUNTED COUNTED Acres Counter Cyclical Yield Wheat 20.40 0.00 0.00 18 18 18 Barley 0.80 0.00 0.00 37 37 TOTAL 24.00 0.00 0.00 30 30 NOTES			DCP Crop Data			
t 20.40 0.00 0.00 18 2.80 0.00 0.00 37 7 0.80 0.00 30 AL 24.00 0.00 0.00 NOTES	Crop Name	Base Acres	CCC-505 CRP Reduction Acres	PTPP Reduction Acres	Direct Yield	Counter Cyclical Yield
7. 0.80 0.00 0.00 37 37 4.	Wheat	20.40	0.00	00:00	18	18
24.00 0.00 0.00 30 30 NOTES	Oats	2.80	0.00	00:00	37	37
24.00 0.00 NOTES	Barley	0.80	0.00	0.00	30	30
NOTES	TOTAL	24.00	0.00	0.00		
			NOTES			

Tract Number: 10133 Farm Number: 4993 SOUTH DAKOTA CORSON County: State

: SE23 E26 NE35 129-82 Description

FAV/WR History: No

BIA Unit Range Number:

HEL field on tract. Conservation system being actively applied **HEL Status**

Wetland determinations not complete Wetland Status

WL Violations

Form: FSA-156EZ

USDA

United States Department of Agriculture Farm Service Agency

Program Year: 2015 Date

: Apr 9, 2015

Abbreviated 156 Farm Record

: WILDER BUFFALO RANCH Other Producers Owners

DCP Ag. Related Activity 0.00 GRP 0.00 EWP 0.00 CRP 0.00 FWP 0.00 WRP 0.00 MPL 0.00 Tract Land Data WBP 0.00 Double Cropped 0.00 DCP Cropland Effective DCP Cropland 369.83 369.83 Other Conservation Cropland 369.83 0.00 State Conservation Farm Land 646.71 0.00

		DOI CIOD DAIA			
Crop Name	Base Acres	CCC-505 CRP Reduction Acres	PTPP Reduction Acres	Direct Yield	Direct Yield Counter Cyclical Yield
Wheat	231.10	0.00	0.00	18	18
Oats	78.90	00:00	0.00	37	37
TOTAL	310.00	0.00	0.00		
		NOTES			

SOUTH DAKOTA CORSON County: State

Description

Farm Number: 4993 Tract Number: 10134 FAV/WR History: No : N SE NSW SESW27 W26 129-82

BIA Unit Range Number

HEL field on tract. Conservation system being actively applied Wetland determinations not complete Wetland Status HEL Status

WL Violations

WILDER BUFFALO RANCH

			I ract Land Data	1 Data			
Farm Land	Cropland	DCP Cropland	WBP		WRP	CRP	GRP
912.05	372.20	372.20	00.00		0.00	0.00	0.00
State Conservation	Conservation	Effective DCP Cropland	Double Cropped	MPL	FWP	EWP	DCP Ag. Related
000	-						6
0.00	0.00	372.20	0.00	0.00	0.00	0.00	0.00

Crop Name	Base Acres	CCC-505 CRP Reduction Acres	PTPP Reduction Acres	Direct Yield	Counter Cyclical Yield
Wheat	200.70	0.00	0.00	18	18
Oats	117.20	0.00	0.00	37	37
Com	28.80	0.00	0.00	32	32
Barley	1.90	0.00	0.00	30	30
TOTAL	348.60	0.00	0.00		
		NOTES			

Form: FSA-156EZ

USDA United States Department of Agriculture

Program Year: 2015

: Apr 9, 2015 Date

Abbreviated 156 Farm Record

SOUTH DAKOTA County: CORSON State

: SE34 2326 Description

Tract Number: 10396

FAV/WR History: No

: 4993

Farm Number

BIA Unit Range Number

HEL field on tract. Conservation system being actively applied HEL Status

Wetland determinations not complete Wetland Status

WL Violations

WILDER BUFFALO RANCH Other Producers

Owners

Tract Land Data	400
	Property and

			Tract Land Data	i Data				
Farm Land	Cropland	DCP Cropland	WBP		WRP	CRP	GRP	
160.10	8.35	8.35	00:00		0.00	0.00	0.00	
State Conservation	Other Conservation	Effective DCP Cropland	Double Cropped	MPL	FWP	EWP	DCP Ag. Related	
000							fundament.	
0.00	0.00	8.35	0.00	0.00	0.00	0.00	0.00	

		DCP Crop Data			
Crop Name	Base Acres	CCC-505 CRP Reduction Acres	PTPP Reduction Acres	Direct Yield	Direct Yield Counter Cyclical Yield
Wheat	2.30	0.00	0.00	18	18
Oats	0.40	0.00	0.00	37	37
Barley	0.20	0.00	0.00	30	30
TOTAL	2.90	0.00	0.00		

NOTES

SOUTH DAKOTA CORSON County: State

FAV/WR History: No : NW11 2226 Description

Tract Number: 10397 Farm Number: 4993

BIA Unit Range Number:

HEL field on tract. Conservation system being actively applied Wetland determinations not complete HEL Status

Wetland Status WL Violations

WILDER BUFFALO RANCH Owners

Other Producers

			Tract Land Data	d Data			
Farm Land	Cropland	DCP Cropland	WBP		WRP	CRP	GRP
147.95	127.46	127.46	0.00		0.00	0.00	0.00
		100					
state Conservation	Conservation	Cropland	Double Cropped	MPL	FWP	EWP	DCP Ag. Related
000							CHAIR
0.00	0.00	127.46	0.00	0.00	0.00	0.00	000

Page: 10 of 25

Form: FSA-156EZ

·156EZ

USDA United States Department of Agriculture Farm Service Agency

Program Year: 2015

: Apr 9, 2015

Date

Abbreviated 156 Farm Record

Crop Name Base Acres CCC-505 CRP Reduction Acres PTPP Reduction Acres Direct Yield Acres Counter Cyclical Yield Acres Wheat 47.80 0.00 0.00 18 18 18 Oats 7.40 0.00 0.00 37 37 Barley 2.60 0.00 0.00 30 30 TOTAL 57.80 0.00 0.00 30 30 NOTES NOTES Acres Acres Acres			DCP Crop Data				
t 47.80 0.00 0.00 18 7.40 0.00 0.00 37 1 2.60 0.00 0.00 30 3L 57.80 0.00 0.00 0.00 NOTES NOTES NOTES 0.00 0.00	Prop Name	Base Acres	CCC-505 CRP Reduction Acres	PTPP Reduction Acres	Direct Yield	Counter Cyclical Yield	
7.40 0.00 0.00 37 2.60 0.00 0.00 30 AL 57.80 0.00 0.00	Wheat	47.80	0.00	0.00	18	18	
57.80 0.00 0.00 30 ST.80 NOTES	Dats	7.40	0.00	0.00	37	37	
57.80 0.00 NOTES	Sarley	2.60	0.00	0.00	30	30	
NOTES	TOTAL	57.80	0.00	0.00			
			NOTES				

SOUTH DAKOTA CORSON County: State

Farm Number: 4993 Tract Number: 10464

FAV/WR History: No

Description : SE24 2327

HEL field on tract. Conservation system being actively applied BIA Unit Range Number HEL Status

Wetland Status : Wetland determinations not complete

WL Violations :

Owners : WILDER BUFFALO RANCH

Other Producers :

			Tract Land Data	Data			
Farm Land	Cropland	DCP Cropland	WBP		WRP	CRP	GRP
184.16	127.94	127.94	000		000	000	000
					2000	0.00	0.00
1	Other	Effective DCD					
State Conservation	Conservation	Cropland	Double Cropped	MPL	FWP	EWP	DCP Ag. Related Activity

0.00		Direct Yield Counter Cyclical Yield	18
0.00		Direct Yield	18
00.00		PTPP Reduction Acres	0.00
0.00 0.00	DCP Crop Data	CCC-505 CRP Reduction Acres	0.00
127.94		Base Acres	57.80
0.00			
0.00		Crop Name	Wheat

		Reduction Acres	Acres	Direct Yield	Direct Yield Counter Cyclical Yield	
Wheat	57.80	00:00	0.00	18	18	
Oats	7.10	00:00	0.00	37	37	
Com	0.10	00:00	0.00	32	32	
Barley	0.70	0.00	0.00	30	30	
TOTAL	65.70	0.00	0.00			
		NOTES				

State : SOUTH DAKOTA County : CORSON

Farm Number: 4993 Tract Number: 10490

FAV/WR History: No

HEL field on tract. Conservation system being actively applied BIA Unit Range Number: HEL Status

: E4 SEC3 NW10 226

Description

Wetland Status : Wetland determinations not complete

Page: 11 of 25

Form: FSA-156EZ

USDA United States Department of Agriculture Farm Service Agency

Abbreviated 156 Farm Record

Program Year: 2015

: Apr 9, 2015 Date

: WILDER BUFFALO RANCH WL Violations

Other Producers

Owners

DCP Ag. Related Activity 0.00 GRP 0.00 **EWP** 0.00 CRP 0.00 FWP 0.00 WRP 0.00 MPL 0.00 Tract Land Data WBP 0.00 Double Cropped 0.00 DCP Cropland Effective DCP Cropland 383.32 383.32 Other Conservation Cropland 383.32 0.00 State Conservation Farm Land 1,098.24 0.00

		DCP Crop Data			
Crop Name	Base Acres	CCC-505 CRP Reduction Acres	PTPP Reduction Acres		Direct Yield Counter Cyclical Yield
Wheat	196.10	0.00	0.00	18	18
Oats	31.60	0.00	0.00	37	37
Barley	30.40	0.00	0.00	30	30
TOTAL	258.10	0.00	0.00		

NOTES

SOUTH DAKOTA CORSON County: State

Tract Number: 10496 Farm Number: 4993

FAV/WR History: No

BIA Unit Range Number

HEL field on tract. Conservation system being actively applied

: SEC26 LESS CRP NE27 2326

Description

HEL Status

Wetland determinations not complete Wetland Status WL Violations

: WILDER BUFFALO RANCH Owners

Other Producers

			Tract Land Data	i Data			
Farm Land	Cropland	DCP Cropland	WBP		WRP	CRP	GRP
308.70	46.18	46.18	00:00		0.00	0.00	0.00
State Conservation	Other	Effective DCP Cropland	Double Cropped	MPL	FWP	EWP	DCP Ag. Related Activity
0.00	0.00	46.18	0.00	00.00	0.00	0.00	0.00

Crop Name					
	Base Acres	CCC-505 CRP Reduction Acres	PTPP Reduction Acres	Direct Yield	Direct Yield Counter Cyclical Yield
Wheat	37.30	0.00	0.00	18	18
Oats	6.40	0.00	0.00	37	37
Barley	1.60	0.00	0.00	30	30
TOTAL	45.30	0.00	0.00		
		NOTES			

Page: 12 of 25

Form: FSA-156EZ

USDA

United States Department of Agriculture Farm Service Agency

Program Year: 2015

: Apr 9, 2015

Date

Farm Number: 4993

Abbreviated 156 Farm Record

SOUTH DAKOTA CORSON County: State

Tract Number: 10497 FAV/WR History: No : E7 2227 Description

BIA Unit Range Number

HEL field on tract. Conservation system being actively applied HEL Status

Wetland determinations not complete Wetland Status

WL Violations

: WILDER BUFFALO RANCH Owners

Other Producers

		-
	GRP	000
	CRP	000
	WRP	000
Tract Land Data	WBP	000
	DCP Cropland	308.49
	Cropland	308 49
	Farm Land	309.79

0.00	DCP Ag. Related Activity	0.00
0.00	EWP	0.00
0.00	FWP	0.00
	MPL	0.00
2000	Double Cropped	0.00
	Effective DCP Cropland	308.49
	Other Conservation	0.00
	State Conservation	0.00

0.00 0.00 0.00 0.00 28.60 28.60 TOTAL Wheat

16

16

NOTES

SOUTH DAKOTA State

Tract Number: 10498 Farm Number: 4993 County: CORSON

: N SW NSE4 SEC5 2227 Description

FAV/WR History: No

BIA Unit Range Number:

HEL field on tract. Conservation system being actively applied HEL Status

Wetland determinations not complete Wetland Status

WL Violations

WILDER BUFFALO RANCH Owners

	Γ	T	pet	Γ
	GRP	0.00	DCP Ag. Related Activity	000
	CRP	0.00	EWP	0.00
	WRP	0.00	FWP	0.00
Data			MPL	0.00
I ract Land Data	WBP	0.00	Double Cropped	0.00
	DCP Cropland	611.44	Effective DCP Cropland	611.44
	Cropland	611.44	Other	0.00
	Farm Land	1,174.59	State Conservation	00.00

		DCP Crop Data			
Name	Base Acres	CCC-505 CRP Reduction Acres	PTPP Reduction Acres	Direct Yield	Counter Cyclical Yield

FSA-156EZ Form:

USDA United States Department of Agriculture Farm Service Agency

Program Year: 2015

: Apr 9, 2015 Date

Abbreviated 156 Farm Record

266.70 0.00 0.00 18 37.20 0.00 0.00 37 0.50 0.00 0.00 37 9.40 0.00 0.00 30 313.80 0.00 0.00 0.00		_
37.20 0.00 0.00 0.50 0.00 0.00 9.40 0.00 0.00 313.80 0.00 0.00		
0.50 0.00 0.00 9.40 0.00 0.00 313.80 0.00 0.00		
313.80 0.00 0.00 0.00 0.00	32	_
0.00	30 30	
		_
NOTES		

SOUTH DAKOTA CORSON County:

Farm Number: 4993 Tract Number: 10499

FAV/WR History: No : SW23 2326 Description

BIA Unit Range Number

HEL Status

HEL field on tract. Conservation system being actively applied Wetland determinations not complete Wetland Status

WL Violations

: WILDER BUFFALO RANCH Owners

Other Producers

			Tract Land Data	i Data			
Farm Land	Cropland	DCP Cropland	WBP		WRP	CRP	GRP
163.46	124.29	124.29	0.00		0.00	0.00	0.00
State Conservation	Other	Effective DCP Cropland	Double Cropped	MPL	FWP	EWP	DCP Ag. Related Activity
0.00	0.00	124.29	0.00	0.00	0.00	0.00	0.00

		DCP Crop Data			
Crop Name	Base Acres	CCC-505 CRP Reduction Acres	PTPP Reduction Acres	Direct Yield	Direct Yield Counter Cyclical Yield
Wheat	18.10	0.00	0.00	16	16
Oats	22.60	0.00	0.00	35	35
Barley	17.90	0.00	0.00	30	30
TOTAL	58.60	0.00	0.00		

NOTES

SOUTH DAKOTA CORSON County: State

Farm Number: 4993 Tract Number: 10500

FAV/WR History: No : N SE21 N SW ESE22 SE 23 2326 Description

BIA Unit Range Number:

HEL field on tract. Conservation system being actively applied HEL Status

Wetland determinations not complete Wetland Status

WL Violations

: WILDER BUFFALO RANCH Owners

Form: FSA-156EZ

S

USDA United States Department of Agriculture Farm Service Agency

Program Year: 2015

Date : Apr 9, 2015

Abbreviated 156 Farm Record

		Т		Γ
	GRP	0.00	DCP Ag. Related Activity	0.00
	CRP	00.00	EWP	0.00
	WRP	00.00	FWP	0.00
Data			MPL	0.00
Tract Land Data	WBP	00.00	Double Cropped	0.00
	DCP Cropland	78.45	Effective DCP Cropland	78.45
	Cropland	78.45	Other Conservation	0.00
	Farm Land	751.24	State Conservation	0.00

		DCP Crop Data				
Crop Name	Base Acres	CCC-505 CRP Reduction Acres	PTPP Reduction Acres	Direct Yield	Direct Yield Counter Cyclical Yield	
Wheat	71.00	0.00	00:00	18	18	
Oats	4.60	0.00	0.00	37	37	
Barley	1.20	0.00	0.00	30	30	
TOTAL	76.80	0.00	0.00			
		NOTES				

State : SOUTH DAKOTA County : CORSON

Farm Number: 4993 Tract Number: 10502

FAV/WR History: No

: E28 SE 29 NE S32 NW SE33 2327 Description

BIA Unit Range Number:

HEL field on tract. Conservation system being actively applied Wetland determinations not complete Wetland Status HEL Status

WL Violations :

Owners : WILDER BUFFALO RANCH
Other Producers :

				-
	GRP	0.00	DCP Ag. Related Activity	00:00
	CRP	0.00	EWP	00:00
	WRP	0.00	FWP	0.00
Data			MPL	0.00
Tract Land Data	WBP	00:00	Double Cropped	0.00
	DCP Cropland	158.51	Effective DCP Cropland	158.51
	Cropland	158.51	Other Conservation	0.00
	Farm Land	1,229.38	State Conservation	0.00

Crop Name Base Acres CCC-505 CRP Reduction Acres PTPP Reduction Acres Direct Yield Acres Counter Cyclical Yield Acres Wheat 49.90 0.00 0.00 18 18 18 Oats 20.50 0.00 0.00 37 37 Barley 5.20 0.00 0.00 32 32 TOTAL 75.80 0.00 0.00 30 30	Name Base Acres CCC-505 CRP Reduction Acres PTPP Reduction Acres Direct Yield Counter Count			DCP Crop Data			
t 49.90 0.00 18 18 18 20.50 0.00 0.00 18 37 20.50 0.00 0.00 3.7 20.50 0.00 0.00 3.2 3.7 2.0 3.0 3.0 3.0 3.0 3.0 3.0 3.0 3.0 3.0 3	t 49.90 0.00 0.00 18 20.50 0.00 0.00 37 7 5.20 0.00 0.00 32 30 0.00 0.00 30 30 4L 75.80 0.00 0.00 0.00	Crop Name	Base Acres	CCC-505 CRP Reduction Acres	PTPP Reduction Acres	Direct Yield	Counter Cyclical Yield
75.80 0.00 0.00 37 37 37 37 37 37 37 37 37 37 37 37 37	20.50 0.00 0.00 37 1 0.20 0.00 0.00 32 2 5.20 0.00 0.00 30 3 75.80 0.00 0.00 0.00	Wheat	49.90	0.00	0.00	18	18
y 0.20 0.00 0.00 32 strong 0.00 0.00 30 AL 75.80 0.00 0.00 0.00	V 0.20 0.00 0.00 32 AL 5.20 0.00 0.00 30 AL 75.80 0.00 0.00 0.00	Oats	20.50	0.00	0.00	37	37
L 75.80 0.00 0.00 30 30 L	L 75.80 0.00 0.00 30 100 100 100 100 100 100 100 100 10	Сот	0.20	0.00	0.00	32	32
75.80 0.00	75.80 0.00	Barley	5.20	0.00	00:00	30	30
		TOTAL	75.80	0.00	0.00		

NOTES

Page: 15 of 25

Form: FSA-156EZ

USDA United States Department of Agriculture Farm Service Agency

 Program Year: 2015

 Date
 : Apr 9, 2015

Abbreviated 156 Farm Record

State : SOUTH DAKOTA
County : CORSON

: 127.5 AC CRP S25 129-82

: 10503

Farm Number Tract Number FAV/WR History: No

BIA Unit Range Number:

Description

NHEL: No agricultural commodity planted on undetermined fields HEL Status

Wetland Status : Wetland determinations not complete

WL Violations :

Owners : WILDER BUFFALO RANCH

Other Producers

			Tract Land Data	1 Data			
Farm Land	Cropland	DCP Cropland	WBP		WRP	CRP	GRP
127.17	127.17	127.17	0.00		0.00	0.00	0.00
State Conservation	Other	Effective DCP	Double Cropped	MD	GARD	Civil	DCP Ag. Related
	Conservation	Cropland	naddo lo alganoa	11111	LAAL	EWP.	Activity
00.00	00.00	127.17	00:00	0.00	0.00	0.00	0.00

		DCP Crop Data			
Crop Name	Base Acres	CCC-505 CRP Reduction Acres	PTPP Reduction Acres		Direct Yield Counter Cyclical Yield
Wheat	8.20	0.00	0.00	16	16
TOTAL	8.20	0.00	0.00		

NOTES

State : SOUTH DAKOTA County : CORSON

: S25 129-82 Less CRP Description

Tract Number: 10504

FAV/WR History: No

Farm Number: 4993

BIA Unit Range Number:

HEL field on tract. Conservation system being actively applied Wetland determinations not complete Wetland Status HEL Status

WL Violations :

Owners : WILDER BUFFALO RANCH

Г	Т	1	ъ	Т
GRP	0.00		DCP Ag. Related Activity	0.00
CRP	0.00		EWP	0.00
WRP	0.00		FWP	0.00
			MPL	0.00
WBP	00:00		Double Cropped	0.00
DCP Cropland	151.85		Effective DCP Cropland	151.85
Cropland	151.85		Other Conservation	00.00
Farm Land	187.42		State Conservation	00:00

		DCP Crop Data			
Crop Name	Base Acres	CCC-505 CRP Reduction Acres	PTPP Reduction Acres	Direct Yield	Counter Cyclical Yield
Wheat	123.40	0.00	0.00	18	18

Form: FSA-156EZ

USDA United States Department of Agriculture Farm Service Agency

Program Year: 2015

: Apr 9, 2015

Abbreviated 156 Farm Record

Oats	08 8	000	000			F
Cais	0.00	0.00	0.00	3/	37	
Com	0.20	0.00	00.00	32	32	
Barley	2.20	00:00	0.00	30	30	Т
TOTAL	134.60	0.00	0.00			7
		NOTES				

SOUTH DAKOTA State

CORSON County:

Farm Number: 4993
Tract Number: 10506

FAV/WR History: No

: \$36 129-82 Description

HEL field on tract. Conservation system being actively applied BIA Unit Range Number

Wetland determinations not complete Wetland Status

HEL Status

WL Violations

: WILDER BUFFALO RANCH Owners

Other Producers

0.00	DCP Ag. Related Activity	0.00
0.00	EWP	0.00
0.00	FWP	00.00
	MPL	0.00
00:00	Double Cropped	0.00
135.47	Effective DCP Cropland	135.47
135.47	Other Conservation	0.00
314.18	State Conservation	0.00

		DCP Crop Data				
Crop Name	Base Acres	CCC-505 CRP Reduction Acres	PTPP Reduction Acres	Direct Yield	Direct Yield Counter Cyclical Yield	
Wheat	81.70	0.00	0.00	18	18	
Oats	11.40	0.00	0.00	37	37	
Corn	0.20	0.00	0.00	32	32	
Barley	2.90	00:00	0.00	30	30	
TOTAL	96.20	0.00	0.00		-	

NOTES

Tract Number: 10509 Farm Number: 4993 SOUTH DAKOTA County: CORSON State

FAV/WR History: No

BIA Unit Range Number:

: W SE36 2326

Description

HEL field on tract. Conservation system being actively applied HEL Status

Wetland determinations not complete Wetland Status

WL Violations

WILDER BUFFALO RANCH Other Producers Page: 17 of 25

Form: FSA-156EZ

USDA United States Department of Agriculture

Program Year: 2015 Date

: Apr 9, 2015

Abbreviated 156 Farm Record

			Tract Land Data	Data			
Cropland DCP Cropland	DCP Crop	and	WBP		WRP	CRP	GRP
424.10 424.10	424.10	1 1	00:00		0.00	0.00	0.00
Other Effective DCP Conservation Cropland	Effective DCP Cropland		Double Cropped	MPL	FWP	EWP	DCP Ag. Related Activity
0.00 424.10	424.10	-	0.00	0.00	0.00	0.00	0.00

		DCP Crop Data			
Crop Name	Base Acres	CCC-505 CRP Reduction Acres	PTPP Reduction Acres	Direct Yield	Direct Yield Counter Cyclical Yield
Wheat	91.30	0.00	0.00	15	15
Oats	72.10	0.00	0.00	37	37
Barley	17.00	0.00	0.00	30	30
TOTAL	180.40	0.00	0.00		
		NOTES			

SOUTH DAKOTA CORSON County: State :

: SEC2 N1 2226 Description

Farm Number: 4993 Tract Number: 10510

FAV/WR History: No

BIA Unit Range Number

HEL field on tract. Conservation system being actively applied Wetland determinations not complete Wetland Status HEL Status

WL Violations

: WILDER BUFFALO RANCH Owners

Other Producers

arm Land Cropland	DCP Cropland	WBP	WRP	CRP	GRP
957.65 353.55	353.55	0.00	0.00	0.00	0.00

_				
GRP	0.00	DCP Ag. Related Activity	00:00	
CRP	0.00	EWP	0.00	
WRP	0.00	FWP	00:00	
		MPL	0.00	
WBP	00.00	Double Cropped	0.00	
DCP Cropland	353.55	Effective DCP Dr Cropland	353.55	
Cropland	353.55	Other Conservation	0.00	
Farm Land	957.65	State Conservation	0.00	

		DOL CION Data			
Crop Name	Base Acres	CCC-505 CRP Reduction Acres	PTPP Reduction Acres		Direct Yield Counter Cyclical Yield
Wheat	210.10	0.00	0.00	18	18
TOTAL	210.10	0.00	0.00		
		NOTES			

Page: 18 of 25

FSA-156EZ Form:

USDA United States Department of Agriculture Farm Service Agency

: Apr 9, 2015 Program Year: 2015 Date

Abbreviated 156 Farm Record

SOUTH DAKOTA CORSON County: State :

FAV/WR History: No Tract Number Farm Number : CRP IN SEC27 2327

: 10511 : 4993

BIA Unit Range Number:

Description

HEL field on tract. Conservation system being actively applied HEL Status

Wetland determinations not complete Wetland Status

WL Violations

WILDER BUFFALO RANCH Owners

Other Producers

	_			
	GRP	0.00	DCP Ag. Related Activity	0.00
	CRP	0.00	EWP	0.00
	WRP	0.00	FWP	0.00
Data			MPL	0.00
Tract Land Data	WBP	00:00	Double Cropped	0.00
	DCP Cropland	138.29	Effective DCP Cropland	138.29
	Cropland	138.29	Other Conservation	0.00
	Farm Land	143.85	State Conservation	0.00

		DCP Crop Data				
Crop Name	Base Acres	CCC-505 CRP Reduction Acres	PTPP Reduction Acres	Direct Yield	Direct Yield Counter Cyclical Yield	
Wheat	66.50	0.00	0.00	18	18	_
Oats	1.70	0.00	0.00	37	37	
Com	13.60	0.00	0.00	32	32	
Barley	17.40	0.00	00:00	30	30	
TOTAL	99.20	0.00	0.00			

NOTES

SOUTH DAKOTA CORSON County: State

FAV/WR History: No : CRP IN NW34 2327 Description

Tract Number: 10512

: 4993

Farm Number

HEL field on tract. Conservation system being actively applied BIA Unit Range Number HEL Status

Wetland determinations not complete Wetland Status

WL Violations

: WILDER BUFFALO RANCH

Other Producers

Owners

	GRP	0.00	DCP Ag. Related Activity	0.00
	CRP	0.00	EWP	0.00
	WRP	0.00	FWP	0.00
Dala			MPL	0.00
Hact Lallu Data	WBP	0.00	Double Cropped	0.00
	DCP Cropland	76.72	Effective DCP Cropland	76.72
	Cropland	76.72	Other	0.00
	Farm Land	78.52	State Conservation	00:00

Page: 19 of 25

Form: FSA-156EZ

USDA United States Department of Agriculture Farm Service Agency

: Apr 9, 2015 Program Year: 2015 Date

Abbreviated 156 Farm Record

		DCP Crop Data			
Crop Name	Base Acres	CCC-505 CRP Reduction Acres	PTPP Reduction Acres	Direct Yield	Direct Yield Counter Cyclical Yield
Wheat	36.20	0.00	00:00	18	18
Oats	0.90	0.00	0.00	37	37
Com	7.40	0.00	00.00	32	32
Barley	9.40	00:00	0.00	30	30
TOTAL	53.90	0.00	0.00		
		NOTES			

SOUTH DAKOTA CORSON County: State

Farm Number: 4993 Tract Number: 10513

FAV/WR History: No

: N25 2327 Description

BIA Unit Range Number

HEL field on tract. Conservation system being actively applied HEL Status

Wetland Status

Wetland determinations not complete : WILDER BUFFALO RANCH : WL Violations

Other Producers Owners

		_
	GRP	0.00
	CRP	00.00
	WRP	0.00
Tract Land Data	WBP	0.00
	DCP Cropland	156.32
	Cropland	156.32
	Farm Land	317 48

-			
	0.00	DCP Ag. Related Activity	0.00
	00:00	EWP	0.00
-	0.00	FWP	0.00
		MPL	0.00
	00:00	Double Cropped	0.00
Dor Clopiand	156.32	Effective DCP Cropland	156.32
Cropialia	156.32	Other	0.00
Larm Land	317.48	State Conservation	0.00

		DCP Crop Data			
Crop Name	Base Acres	CCC-505 CRP Reduction Acres	PTPP Reduction Acres	Direct Yield	Direct Yield Counter Cyclical Yield
Wheat	78.20	0.00	00.00	18	18
Oats	2.00	0.00	00.00	37	37
Corn	16.00	0.00	00:00	32	32
Barley	20.50	0.00	0.00	30	30
TOTAL	116.70	0.00	0.00		
		NOTES			

Tract Number: 10514 Farm Number SOUTH DAKOTA CORSON County: State

: 4993

FAV/WR History: No

BIA Unit Range Number:

HEL field on tract. Conservation system being actively applied HEL Status

: CRP IN S23 2327

Wetland determinations not complete Wetland Status

Form: FSA-156EZ

USDA United States Department of Agriculture Farm Service Agency

Program Year: 2015

: Apr 9, 2015 Date

Abbreviated 156 Farm Record

WL Violations

: WILDER BUFFALO RANCH Other Producers Owners

Farm Land Cropland DCP Cropland WBP WRP CRP GRP 209.31 209.31 0.00 <th></th> <th></th> <th></th> <th>Tract Land Data</th> <th>l Data</th> <th></th> <th></th> <th></th> <th></th>				Tract Land Data	l Data				
Conservation 0.00 Effective DCP and 0.00 Double Cropped 0.00 MPL FWP EWP 0.00 209.31 0.00 0.00 0.00 0.00 0.00 0.00	Farm Land	Cropland	DCP Cropland			WRP	CRP	GRP	
Other Cropland Effective DCP Cropland Double Cropped MPL FWP EWP 0.00 209.31 0.00 0.00 0.00 0.00 0.00	209.31	209.31	209.31	00:00		0.00	0.00	0.00	
0.00 209.31 0.00 0.00 0.00 0.00	State Conservation	Other Conservation	Effective DCP Cropland	Double Cropped	MPL	FWP	EWP	DCP Ag. Related Activity	
	0.00	0.00	209.31	0.00	0.00	0.00	0.00	0.00	_

-			_								
GRP	0.00	DCP Ag. Related Activity	00:00		Direct Yield Counter Cyclical Yield	18	37	32	30		
CRP	0.00	EWP	0.00		Direct Yield	18	37	32	30		
WRP	0.00	FWP	00:00		PTPP Reduction Acres	0.00	0.00	0.00	0.00	0.00	
WBP	0.00	Double Cropped MPL	0.00 00.00	DCP Crop Data	CCC-505 CRP Reduction Acres	0.00	0.00	0.00	0.00	0.00	NOTES
DCP Cropiand	209.31	Effective DCP Dou	209.31		Base Acres	100.40	2.60	20.60	26.30	149.90	
Cropiana	209.31	Other Conservation	0.00								
rarm Land	209.31	State Conservation	00:00		Crop Name	Wheat	Oats	Com	Barley	TOTAL	

SOUTH DAKOTA State

CORSON County:

: ESE EESE23 2327

Tract Number: 10515

FAV/WR History: No

Farm Number: 4993

BIA Unit Range Number

Description

HEL field on tract. Conservation system being actively applied HEL Status

Wetland determinations not complete Wetland Status WL Violations

: WILDER BUFFALO RANCH : Owners

	GRP	0.00	DCP Ag. Related Activity	0.00	
	CRP	0.00	EWP	0.00	
	WRP	00.00	FWP	0.00	
2010			MPL	0.00	
	WBP	0.00	Double Cropped	0.00	
	DCP Cropland	0.00	Effective DCP Cropland	0.00	
	Cropland	00:00	Other Conservation	0.00	
	Farm Land	94.46	State Conservation	0.00	

- NO COC-000	100	Base Acres	CCC-505 CRP	PTPP Reduction	Disco 4	N Leafler O codering
--------------	-----	------------	-------------	----------------	---------	----------------------

NOTES	Crop Name	Base Acres	Reduction Acres	Acres	Direct Yield	Direct Yield Counter Cyclical Yield
NOTES						
			NOTES			

Form: FSA-156EZ

United States Department of Agriculture Farm Service Agency USDA

: Apr 9, 2015 Program Year: 2015 Date

Abbreviated 156 Farm Record

SOUTH DAKOTA CORSON County: State

Tract Number: 10516 : 4993 Farm Number

FAV/WR History: No

BIA Unit Range Number:

HEL Status

: E SW26 SEC27 less CRP NW34 less CRP 2327 Description

HEL field on tract. Conservation system being actively applied Wetland determinations not complete Wetland Status

WILDER BUFFALO RANCH WL Violations Owners

Other Producers

DCP Ag. Related Activity GRP 0.00 EWP CRP 0.00 FWP WRP 0.00 MPL **Tract Land Data** WBP 0.00 **Double Cropped** DCP Cropland Effective DCP Cropland 186.73 Other Conservation Cropland 186.73 State Conservation Farm Land 1,049.14

Crop Name	Base Acres	CCC-505 CRP Reduction Acres	PTPP Reduction Acres	Direct Yield	Direct Yield Counter Cyclical Yield
Wheat	100.90	0.00	0.00	18	18
Oats	5.10	0.00	0.00	37	37
Barley	6.20	0.00	0.00	30	30
TOTAL	112.20	0.00	0.00		

NOTES

Farm Number: 4993 SOUTH DAKOTA CORSON County: State

FAV/WR History: No Tract Number : SEC26 2326

: 10610

Description

BIA Unit Range Number:

HEL field on tract. Conservation system being actively applied HEL Status

Wetland determinations not complete Wetland Status WL Violations

: WILDER BUFFALO RANCH Owners

			Tract Land Data	d Data			
Farm Land	Cropland	DCP Cropland	WBP		WRP	CRP	GRP
488.80	447.85	447.85	0.00		0.00	0.00	0.00
State Conservation	Other Conservation	Effective DCP Cropland	Double Cropped	MPL	FWP	EWP	DCP Ag. Related Activity
0.00	0.00	447.85	0.00	0.00	0.00	00.00	0.00

Form: FSA-156EZ

USDA

United States Department of Agriculture Farm Service Agency

: Apr 9, 2015 Program Year: 2015 Date

Abbreviated 156 Farm Record

Counter Cyclical Yield 16 35 30 Direct Yield 16 35 PTPP Reduction Acres 0.00 0.00 0.00 0.00 DCP Crop Data CCC-505 CRP Reduction Acres NOTES 0.00 0.00 0.00 0.00 Base Acres 197.60 60.20 61.30 76.10 Crop Name TOTAL Wheat Barley Oats

SOUTH DAKOTA County: CORSON State

Tract Number: 10611 Farm Number: 4993

FAV/WR History: No

Description

: CRP IN SW27 2326

HEL field on tract. Conservation system being actively applied BIA Unit Range Number: HEL Status

Wetland determinations not complete Wetland Status

WILDER BUFFALO RANCH WL Violations Owners

Other Producers

	GRP	00.00
	CRP	0.00
	WRP	0.00
Tract Land Data	WBP	00:00
	DCP Cropland	147.30
	Cropland	147.30
	Farm Land	160.04

_	-
DCP Ag. Related Activity	0.00
EWP	0.00
FWP	0.00
MPL	0.00
Double Cropped	0.00
Effective DCP Cropland	147.30
Other Conservation	0.00
State Conservation	0.00
	Effective DCP Double Cropped MPL FWP EWP I

		DCP Crop Data			
Crop Name	Base Acres	CCC-505 CRP Reduction Acres	PTPP Reduction Acres	Direct Yield	Counter Cyclical Yield
Wheat	9.30	0.00	0.00	16	16

NOTES

0.00

0.00

9.30

TOTAL

SOUTH DAKOTA CORSON County: State

: E6 2227

Description

BIA Unit Range Number:

Tract Number: 11024

FAV/WR History: No

Farm Number: 4993

HEL field on tract. Conservation system being actively applied

Wetland determinations not complete HEL Status

Wetland Status WL Violations

: WILDER BUFFALO RANCH Owners

Form: FSA-156EZ

USDA United States Department of Agriculture Farm Service Agency

: Apr 9, 2015 Program Year: 2015 Date

Abbreviated 156 Farm Record

			Tract Land Data	I Data			
Farm Land	Cropland	DCP Cropland	WBP		WRP	CRP	GRP
311.35	309.38	309.38	0.00		0.00	0.00	0.00
State Conservation	Other	Effective DCP Cropland	Double Cropped	MPL	FWP	EWP	DCP Ag. Related Activity
0.00	0.00	309.38	0.00	0.00	0.00	0.00	0.00

Crop Name Base Acres CCC-505 CRP Reduction Acres PTPP Reduction Acres PTPP Reduction Acres Oirect Yield Counter Cyclical Acres Wheat 228.70 0.00 0.00 16 16 16 Oats 11.00 0.00 0.00 33 33 33 Barley 23.10 0.00 0.00 25 25 TOTAL 262.80 0.00 0.00 25 25	Base Acres CCC-505 CRP Reduction Acres PTPP Reduction Acres Direct Yield Counter Cou			DCP Crop Data			
t 228.70 0.00 0.00 16 16 11.00 0.00 0.00 25 25.10 0.00 0.00 0.00 25 NOTES	t 228.70 0.00 16 16 16 11.00 0.00 0.00 16 33 34 23.10 0.00 0.00 25 25 80 80 80 80 80 80 80 80 80 80 80 80 80	Crop Name	Base Acres	CCC-505 CRP Reduction Acres	PTPP Reduction Acres	Direct Yield	Counter Cyclical Yield
AL 23.10 0.00 0.00 33 NOTES NOTES NOTES 33	AL 262.80 0.00 0.00 33 NOTES NOTES 33 25	Wheat	228.70	0.00	00.00	16	16
23.10 0.00 25 25 0.00 262.80 0.00 0.00 NOTES	23.10 0.00 0.00 25 262.80 0.00 0.00 NOTES NOTES	Oats	11.00	00.00	00.00	33	33
262.80 0.00 NOTES	262.80 0.00 NOTES	Barley	23.10	0.00	0.00	25	25
NOTES	NOTES	TOTAL	262.80	0.00	0.00		
				NOTES			

SOUTH DAKOTA CORSON County: State

Tract Number: 11025 Farm Number: 4993

FAV/WR History: No

: N24 ALL13 129-82 Description

BIA Unit Range Number:

HEL field on tract. Conservation system being actively applied Tract contains a wetland or farmed wetland HEL Status

Wetland Status WL Violations

: WILDER BUFFALO RANCH Owners

			Tract Land Data	Data			
Farm Land	Cropland	DCP Cropland	WBP		WRP	CRP	GRP
			000		000	000	000
955.56	474.89	474.89	0.00		00.0	0.00	00:0
:	Other	Effective DCP	Pounda Cranno	IOM	FWP	EWP	DCP Ag. Related
State Conservation	0	Propland	nonnie or obben	1	:		Activity

		474.89
Double Cropped	Double	Effective DCP Double Cropland
0.00		

		200 202 000	acidebed darra		
Crop Name	Base Acres	Reduction Acres	Acres	Direct Yield	Direct Yield Counter Cyclical Yield
Wheat	160.80	00:00	00:00	14	14
Oats	105.00	00:00	0.00	32	32
Com	125.40	00:00	0.00	31	31
Barley	74.40	00.00	00:00	23	23
TOTAL	465.60	0.00	0.00		
		NOTES			

Form:

FSA-156EZ

USDA

United States Department of Agriculture Farm Service Agency

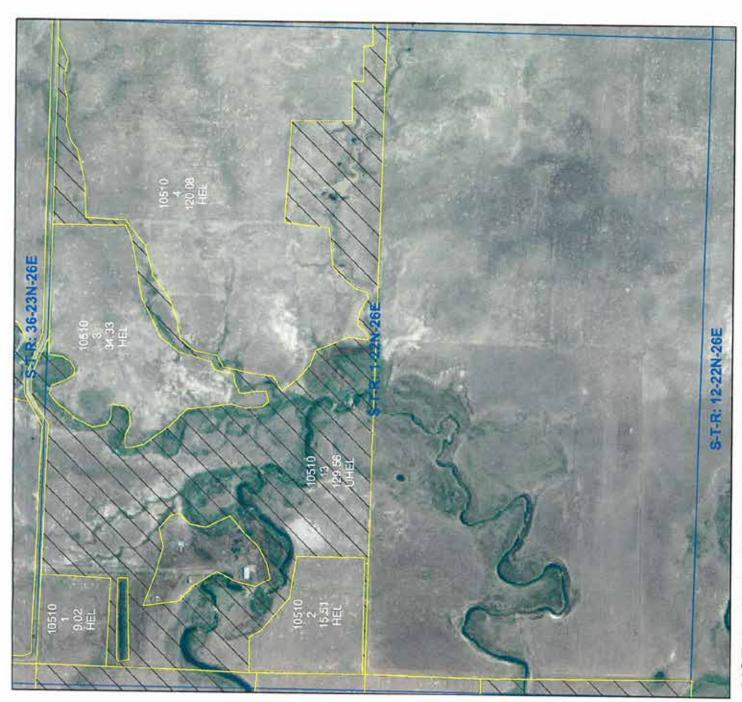
Program Year: 2015

: Apr 9, 2015 Date

Abbreviated 156 Farm Record

The U.S. Department of Agriculture (USDA) prohibits discrimination against its customers, employees, and applicants for employment on the basis of race, color, national origin, age, disability, sex, gender identity, reprised, and where applicable, political beliefs, married status, familiar or parental status, sexual orientation, or all or part of an individual's income is derived from any public assistance program, or protected genetic information in employment or in any program or activities.) Persons with disabilities genetic information in employment or in any program or activity conducted of funded by the Department. (Not all probleted bases will apply to all programs and/or employment activities.) Persons with disabilities and program complaint, write to the address below or if you require alternative means of communication for program information (e.g., Braille, large print, audiciape, etc.) please contact USDA through the Federal Relay Center at (202) 720-2600 (voice and TDD). Individuals who are deaf, hard of hearing, or have speech disabilities and wish to file either an EEO or program complaint, please contact USDA through the Federal Relay Service at (800) 817-8339 or (800) 845-6136 (in Spanish).

If you wish to file a Civil Rights program complaint of discrimination, complete the USDA Program Discrimination Complaint Form, found online at http://www.ascr.usda.gov/complaint_filing_cust.html, or at any USDA office, or call (866), 632-8992 to request the form. You may also write a letter containing all of the information requested in the form. Send your complaint form or letter by mail to U.S. Department of Agriculture, Director, Office of Adjudication, 1400 Independence Avenue, S.W., Washington, D.C. 20250-9410, by fax (202), 690-7442 or email at program.intake@usda.gov. USDA is an equal opportunity provider and employer.



United States Department of Agriculture Farm Service Agency

PLSS: 1_22N_26ECorson County, SD Fam: 4824

Disclaimer: Wetland identifiers do not represent the size, shape or specific determination of the area Refer to your original dermination (CPA-026 and attached maps) for exact wetland boundaries and determinations, or contact NRCS. 1:8,228



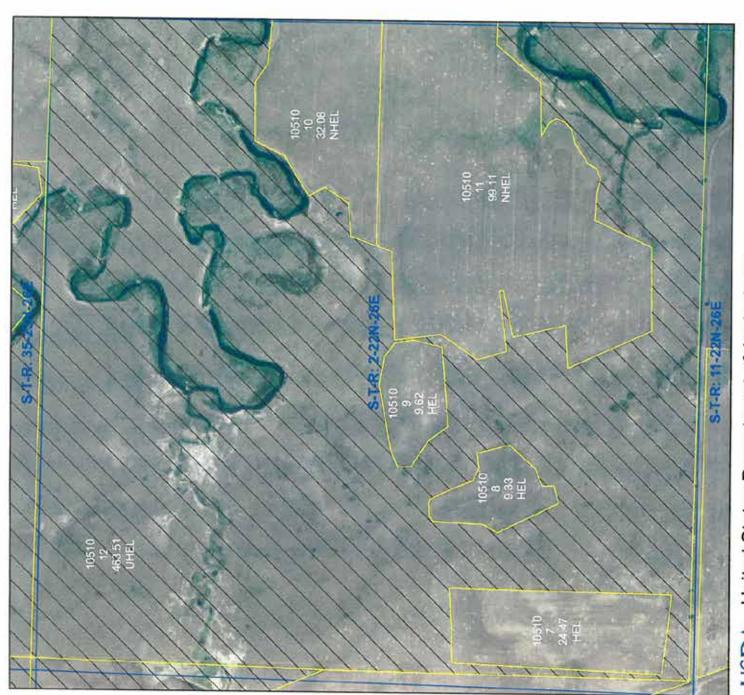
Wetland Determination Identifiers

Restricted Use

Limited Restrictions

Common Land Units





United States Department of Agriculture Farm Service Agency

22N 26F Corson County, SD PLSS: 2

1:8,257

Disclaimer. Wetland identifiers do not represent the size, shape or specific determination of the area. Refer to your original dermination (CPA-026 and attached maps) for exact wetland boundaries and determinations, or contact NRCS.

February 07, 2011

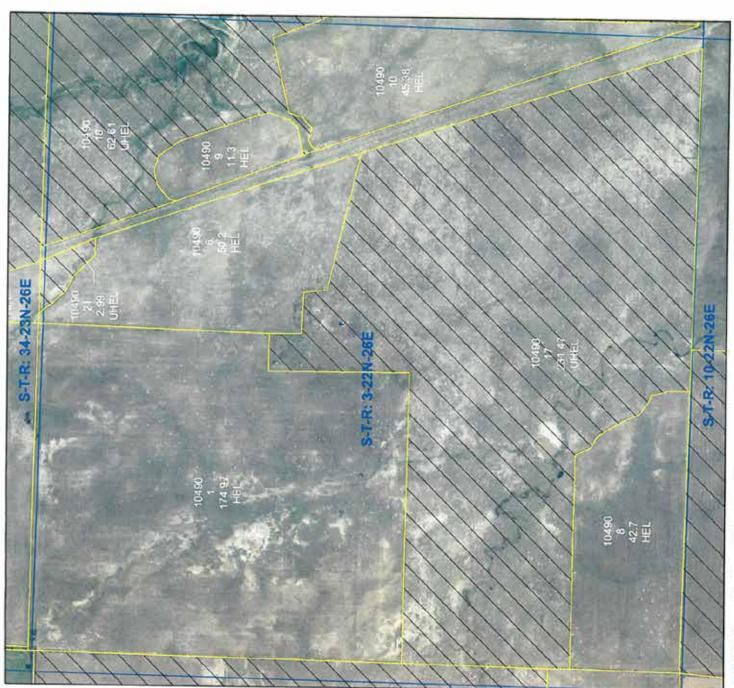
Wetland Determination Identifiers

Restricted Use

Umited Resorctors

Common Land Units

W Non Cropland



United States Department of Agriculture Farm Service Agency

PLSS: 3_22N_26FCorson County, Farm: 4824

1:8,371



February 07, 2011

Wetland Determination Identifiers

Restricted Use

Limited Restrictions

Common Land Units

//// Non Cropland

2010 Ortho-Photography - Not to Scale

Disclaimer. Wetland identifiers do not represent the size, shape or specific determination of the area. Refer to your original dermination (CPA-026 and attached maps) for exact wetland boundaries and determinations, or contact NRCS.



United States Department of Agriculture Farm Service Agency

ZZN Z6FCorson County, PLSS: 4

1:8,256

Farm: 4824



Wetland Determination Identifiers

Restricted Use

Limited Restrictions

Common Land Units



Disclaimer: Wetland identifiers do not represent the size, shape or specific determination of the area. Refer to your original dermination (CPA-026 and attached maps) for exact wetland boundaries and determinations, or contact NRCS.



United States Department of Agriculture Farm Service Agency

PLSS: 10_22N_26 Corson County, SD Farm: 4824

1:8,334

Disclaimer. Wetland identifiers do not represent the size, shape or specific determination of the area. Refer to your original dermination (CPA-026 and attached maps) for exact wetland boundaries and determinations, or contact NRCS.



February 07, 2011

Common Land Units



W// Non Cropland

2010 Ortho-Photography - Not to Scale



United States Department of Agriculture Farm Service Agency

PLSS: 11_2ZN_26 Corson County,

1:8,373

Disclaimer. Wetland identifiers do not represent the size, shape or specific determination of the area. Refer to your original dermination (CPA-026 and attached maps) for exact wetland boundaries and determinations, or confact NRCS.





Wetland Determination Identifiers

Restricted Use

United Restrictions

Common Land Units

Www.Cropland



United States Department of Agriculture Farm Service Agency

PLSS: 4_22N_27ECorson County, SD

1:8,435

Disclaimer: Welland identifiers do not represent the size, shape or specific determination of the area Refer to your original dermination (CPA-026 and attached maps) for exact wetland boundaries and determinations, or contact NRCS.

February 07, 2011

Wetland Detarmination Identifiers

Restricted Use

Instal Reserved

Common Land Units

W Non Cropland

2010 Ortho-Photography - Not to Scale



United States Department of Agriculture

PLSS: 5_2ZN_27FCorson County, Farm Service Agency

1:8,269

Farm: 4824

Disclaimer: Wetland identifiers do not represent the size, shape or specific determination of the area Refer to your original dermination (CPA-026 and attached maps) for exact wetland boundaries and determinations, or contact NRCs.



February 07, 2011

Wetland Determination Identifiers

Resinced Use

Common Land Units

WW Non Cropland



USDA

United States Department of Agriculture Farm Service Agency

PLSS: 6_22N_27FCorson County, SD Farm: 4824

1:8,177

rebrua

February 07, 2011

Wetland Dotorn

Wetland Determination Identifiers

• Restricted Use

Tuming Restrictions

Exampt from Conservation Compilers

Common Land Units



2010 Ortho-Photography - Not to Scale

Disclaimer: Wetland identifiers do not represent the size, shape or specific determination of the area. Refer to your original dermination (CPA-026 and attached maps) for exact wetland boundaries and determinations, or confact NRCS.



United States Department of Agriculture Farm Service Agency

PLSS: 7_22N_27ECorson County, SD

1:8,154

Disclaimer: Wetland identifiers do not represent the size, shape or specific determination of the area. Refer to your original dermination (CPA-026 and attached maps) for exact wetland boundaries and determinations, or contact NRCS.





Wetland Determination Identifiers

Restricted Use

Common Land Units





United States Department of Agriculture Farm Service Agency

Zan ze Corson County, SD PLSS: 21

1:8,157

February 07, 2011

Wetland Determination Identifiers

Restricted Use

United Restrictors

Common Land Units

//// Non Cropland

2010 Ortho-Photography - Not to Scale

Disclaimer: Wetland identifiers do not represent the size, shape or specific determination of the area. Refer to your original dermination (CPA-026 and attached maps) for exact wetland boundaries and determinations, or contact NRCS.



United States Department of Agriculture Farm Service Agency

PLSS: 22_23N_26€orson County, SD Farm: 4824

1:8,277

February 07, 2011

Wetland Determination Identifiers

Restricted Use

United Restrictors

Common Land Units

//// Non Cropland

Disclaimer. Wetland identifiers do not represent the size, shape or specific determination of the area. Refer to your original dermination (CPA-026 and attached maps) for exact wetland boundaries and determinations, or confact NRCS.



United States Department of Agriculture Farm Service Agency

PLSS: 23_23N_26 Corson County, SD Farm: 4824 1:8,224

Disclaimer. Wetland identifiers do not represent the size, shape or specific determination of the area. Refer to your original dermination (CPA-026 and attached maps) for exact wetland boundaries and determinations, or confact NRCS.



February 07, 2011

Wetland Determination Identifiers

© Resinded Use

Immited Residence Limited Restrictions

Common Land Units







United States Department of Agriculture

PLSS: 25_23N_26 Corson County, SD Farm Service Agency

Farm: 4824

Disclaimer: Wetland identifiers do not represent the size, shape or specific determination of the area. Refer to your original dermination (CPA-026 and attached maps) for exact wetland boundaries and deleminations, or contact NRCS,

1:8,167



February 07, 2011

Wetland Determination Identifiers

Resincted Use

Limited Resinctions

Common Land Units





USDA

United States Department of Agriculture Farm Service Agency

PLSS: 26_23N_26 Corson County, SD Farm: 4824

1:8,323

Disclaimer: Wetland identifiers do not represent the size, shape or specific determination of the area. Refer to your original dermination (CPA-026 and attached maps) for exact wetland boundaries and determinations, or contact NRCS.



February 07, 2011

Wetland Determination Identifiers

Resincted Use

Limited Restrictions

Common Land Units





United States Department of Agriculture Farm Service Agency

Zan zeCorson County, SD Farm: 4824 PLSS: 27

1:8,220

Disclaimer: Welland identifiers do not represent the size, shape or specific determination of the area. Refer to your original dermination (CPA-028 and attached maps) for exact welfand boundaries and determinations, or contact NRCS.



February 07, 2011

Wetland Determination Identifier

Restricted Use

Limited Reserves

Common Land Units

Will Non Cropland



United States Department of Agriculture Farm Service Agency

PLSS: 34_23N_26 Corson County, SD 1:8,268 Farm: 4824

February 07, 2011

Wetland Determination Identifiers

Restricted Use

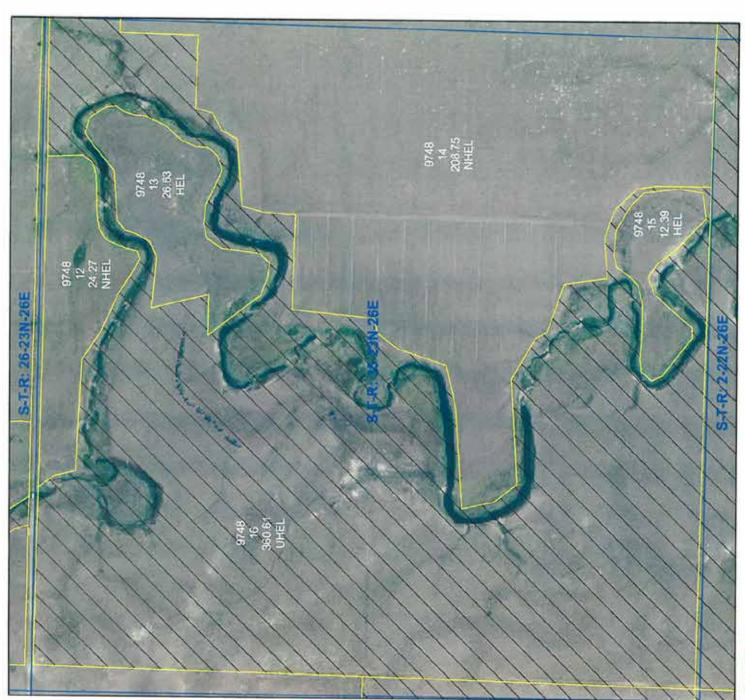
Limited Restrictors

Common Land Units



2010 Ortho-Photography - Not to Scale

Disclaimer: Wetland identifiers do not represent the size, shape or specific determination of the area. Refer to your original dermination (CPA-026 and attached maps) for exact wetland boundaries and determinations, or contact NRCS.

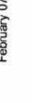


United States Department of Agriculture Farm Service Agency

PLSS: 35_23N_26 Corson County, SD Farm: 4824

1:8,232





February 07, 2011

Wetland Determination Identifiers

Resinded Use

United Resindrons

Common Land Units



Disclaimer. Wetland identifiers do not represent the size, shape or specific determination of the area. Refer to your original dermination (CPA-026 and attached maps) for exact wetland boundaries and determinations, or contact NRCS.



United States Department of Agriculture Farm Service Agency

PLSS: 36_23N_26€orson County, SD

Farm: 4824

1:8,308

February 07, 2011

Wetland Determination Identifiers

Pastrolled Use

United Restrictions

Exempt from Conservation Complian

Common Land Units

W Non Cropland

Disclaimer: Wetland identifiers do not represent the size, shape or specific determination of the area. Refer to your original dermination (CPA-026 and attached maps) for exact wetland boundaries and determinations, or contact NRCS.



United States Department of Agriculture Farm Service Agency

PLSS: 19_23N_27 Corson County, SD

Farm: 4824

1:8,214

Disclaimer. Wetland identifiers do not represent the size, shape or specific determination of the area. Refer to your original dermination (CPA-026 and attached maps) for exact wetland boundaries and determinations, or contact NRCS.

February 07, 2011

Wetland Determination Identifiers

Restricted Use

Limited Restrictors Exampt from Con

Common Land Units





United States Department of Agriculture Farm Service Agency

PLSS: 20_23N_27 Corson County, SD

Disclaimer: Wetland identifiers do not represent the size, shape or specific determination of the area. Refer to your original dermination (CPA-026 and attached maps) for exact wetland boundaries and determinations, or contact NRCS.

1:8,134



Wetland Determination identifiers

Restricted Use

Limited Restrictions

Common Land Units





United States Department of Agriculture Farm Service Agency

PLSS: 23_23N_27€orson County, SD Farm: 4824

1:8,088

Disclaimer: Wetland identifiers do not represent the size, shape or specific determination of the area. Refer to your original dermination (CPA-026 and attached maps) for exact wetland boundaries and determinations, or contact NRCS.




February 07, 2011

Wetland Determination Identifiers

Restricted Use

United Restrictors





SDA

United States Department of Agriculture Farm Service Agency

PLSS: 24_23N_27€orson County, SD Farm: 4824

1:8,241

z 💠

February 07, 2011

Wettand Determination identifiers

Restricted Use

United Restrictes

Exampt from Conservation Compliance

Common Land Units

Not to Scale

2010 Ortho-Photography - Not to Scale

Disclaimer. Wetland identifiers do not represent the size, shape or specific determination of the area. Refer to your original dermination (CPA-026 and attached maps) for exact wetland boundaries and determinations, or contact NRCS.



United States Department of Agriculture Farm Service Agency

PLSS: 25_23N_27 Corson County, SD 1:8,258

Disclaimer. Wetland identifiers do not represent the size, shape or specific determination of the area. Refer to your original dermination (CPA-026 and attached maps) for exact wetland boundaries and determinations, or contact NRCS.



February 07, 2011

Wetland Determination Identifiers

© Resided Use

Common Land Units





United States Department of Agriculture Farm Service Agency

PLSS: 26_23N_27 Corson County, SD Farm: 4824

1:8,180

February 07, 2011

Wetland Determination identifiers

© Restricted Use

V Limited Restrictions

Common Land Units



2010 Ortho-Photography - Not to Scale

Disclaimer: Wetland identifiers do not represent the size, shape or specific determination of the area. Refer to your original dermination (CPA-026 and attached maps) for exact wetland boundaries and determinations, or contact NRCS.





United States Department of Agriculture Farm Service Agency

SD 23N_27€orson County, PLSS: 27

Farm: 4824

Disclaimer: Wetland identifiers do not represent the size, shape or specific determination of the area. Refer to your original dermination (CPA-026 and attached maps) for exact wetland boundaries and determinations, or contact NRCS.

1:8,296



February 07, 2011

Wetland Determination Identifiers

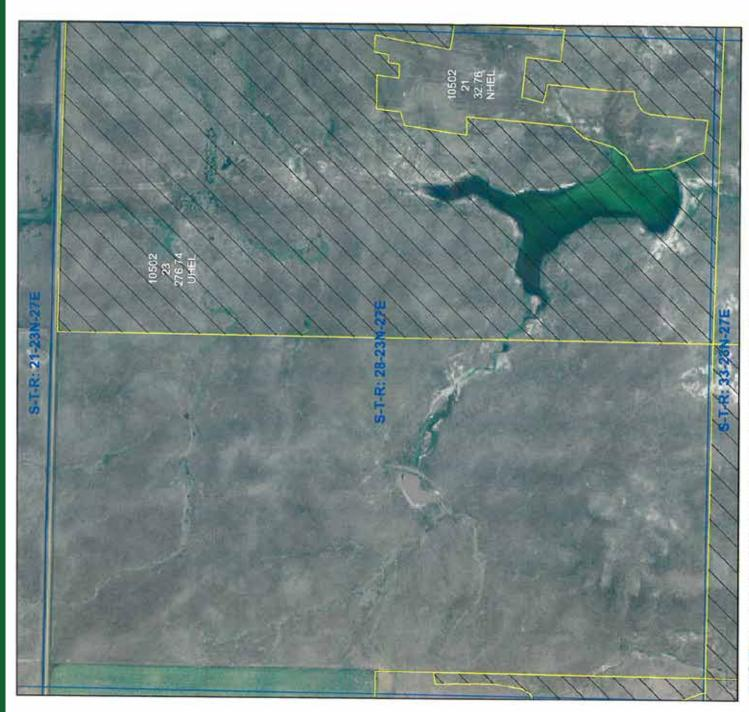
Pestinged Use

Implie Restrictions Limited Restrictions

Common Land Units



W// Non Cropland



United States Department of Agriculture Farm Service Agency

PLSS: 28_23N_27 Corson County, SD 1:8,270

Farm: 4824

February 07, 2011

Wetland Determination Identifiers

Resinded Use

Umited Restrictions

Common Land Units



2010 Ortho-Photography - Not to Scale

Disclaimer. Wetland identifiers do not represent the size, shape or specific determination of the area Refer to your original dermination (CPA-026 and attached maps) for exact wetland boundanes and determinations, or contact NRCS.

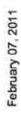


United States Department of Agriculture Farm Service Agency

PLSS: 29_23N_27 Corson County, SD Farm: 4824

1:8,245





Wetland Determination Identifiers

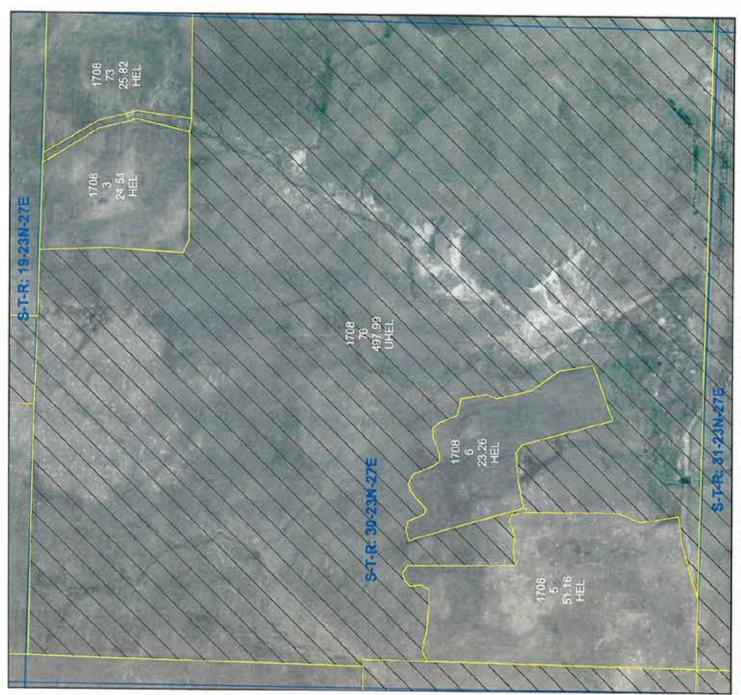
Restricted Use

Vinited Restrictors

Common Land Units

W Non Cropland

Disclaimer, Wetland identifiers do not represent the size, shape or specific determination of the area Refer to your original dermination (CPA-026 and attached maps) for exact wetland boundaries and determinations, or confact NRCS.



United States Department of Agriculture Farm Service Agency

SD PLSS: 30_23N_27@orson County, Farm: 4824 1:8,192 Disclaimer: Wetland identifiers do not represent the size, shape or specific determination of the area. Refer to your original dermination (CPA-026 and attached maps) for exact wetland boundaries and determinations, or contact NRCS.

February 07, 2011

Wetland Determination Identifiers

© Restricted Use

Tumled Restrictors

Common Land Units

W// Non Cropland





United States Department of Agriculture Farm Service Agency

PLSS: 31_23N_27@orson County, SD Farm: 4824

1:8,167

Disclaimer. Wetland identifers do not represent the size, shape or specific determination of the area. Refer to your original dermination (CPA-026 and attached maps) for exact wetland boundaries and determinations, or contact NRCS.



February 07, 2011

Wetland Determination Identifiers

Restricted Use

Innited Sessions

Umited Restrictions

Exempt from Contervalion Complians

Common Land Units





United States Department of Agriculture Farm Service Agency

PLSS: 32_23N_27 Corson County, SD

1:8,296

Farm: 4824

Disclaimer. Wetland identifiers do not represent the size, shape or specific determination of the area. Refer to your original dermination (CPA-026 and attached maps) for exact wetland boundaries and determinations, or contact NRCS.

February 07, 2011

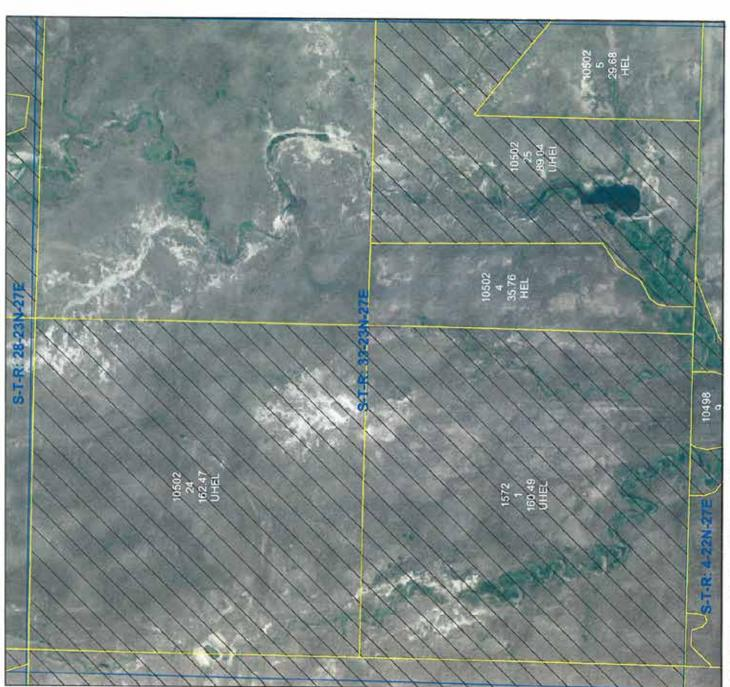
Wetland Determination Identifiers

Restricted Use

United Restrictions

Common Land Units

//// Non Cropland



United States Department of Agriculture Farm Service Agency

PLSS: 33_23N_27 Corson County, SD Farm: 4824

1:8,271




February 07, 2011

Wetland Determination Identifiers

Restricted Use

Limited Restrictions



Disclaimer, Welland identifiers do not represent the size, shape or specific determination of the area. Refer to your original dermination (CPA-026 and attached maps) for exact welland boundaries and determinations, or contact NRCS.



United States Department of Agriculture Farm Service Agency

PLSS: 34_23N_27 Corson County, SD Farm: 4824

1:8,221

Disclaimer. Wetland identifiers do not represent the size, shape or specific determination of the area. Refer to your original dermination (CPA-026 and attached maps) for exact wetland boundaries and determinations, or contact NRCS.

February 07, 2011

Wetland Determination Identifiers

Restricted Use

United Restrictions

Common Land Units

W Non Cropland



SDA

United States Department of Agriculture Farm Service Agency

PLSS: 19_23N_28 Corson County, SD Farm: 4824

1:8,284

Disclaimer: Wetland identifiers do not represent the size, shape or specific determination of the area. Refer to your original dermination (CPA-026 and attached maps) for exact wetland boundaries and determinations, or contact NRCS.



February 07, 2011

Wetland Determination Identifiers

Restinged Use

Exempt from Conservation Compliance





United States Department of Agriculture Farm Service Agency

PLSS: 20_23N_28 Corson County, SD Farm: 4824

1:8,189

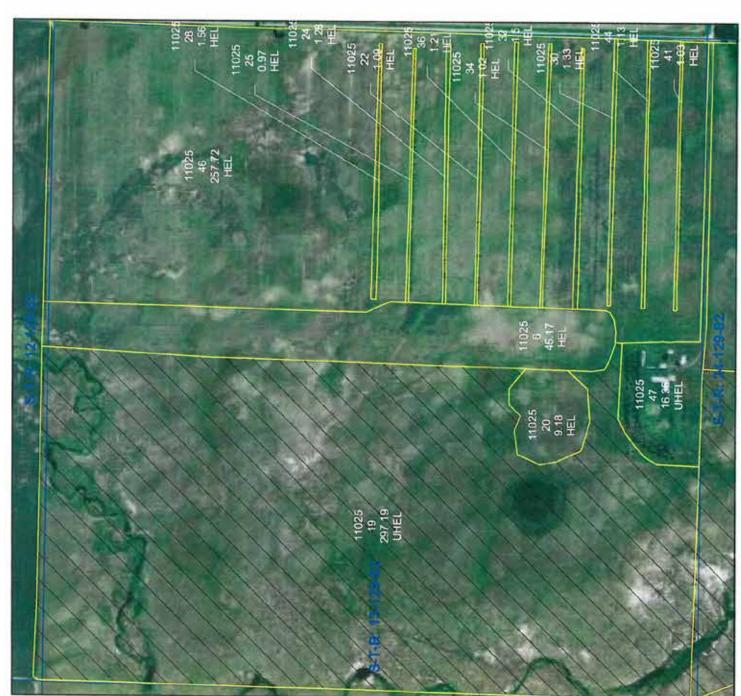
Disclaimer. Wetland identifiers do not represent the size, shape or specific determination of the area. Refer to your original dermination (CPA-026 and attached maps) for exact wetland boundaries and determinations, or confact NRCS.

February 07, 2011

Wetland Determination Identifiers

Common Land Units

W Non Cropland



United States Department of Agriculture Farm Service Agency

129-82 Corson County, SD 1:8,301 PLSS: 13_12 Farm: 4824

February 07, 2011

Wetland Determination Identifiers

© Restricted Use

United Restrictions

Common Land Units

7/// Non Cropland

Disclaimer: Wetland identifiers do not represent the size, shape or specific determination of the area. Refer to your original dermination (CPA-026 and attached maps) for exact wetland boundaries and determinations, or contact NRCS.





United States Department of Agriculture Farm Service Agency

129-82 Corson County, SD

1:8,365

Disclaimer: Wetland identifiers do not represent the size, shape or specific determination of the area. Refer to your original dermination (CPA-026 and attached maps) for exact wetland boundaries and determinations, or confact NRCS.



February 07, 2011

Wetland Determination Identifiers

Restricted Use

United Restrictions

Common Land Units





USDA

United States Department of Agriculture

Farm Service Agency

PLSS: 24_129_82**Corson County, SD** Farm: 4824 1:8,251 Disclaimer: Wetland identifiers do not represent the size, shape or specific determination of the area Refer to your original dermination (CPA-026 and attached maps) for exact wetland boundaries and determinations, or confact NRCS.

z 👉

February 07, 2011

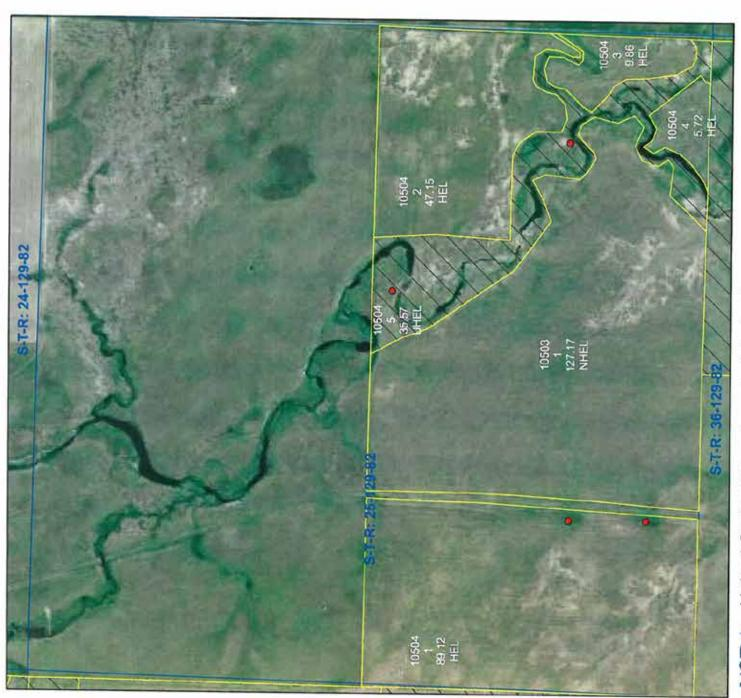
The second second second

Wetland Determination Identifiers © Restricted Use

Common Land Units



Scale



United States Department of Agriculture Farm Service Agency

PLSS: 25_129_82 Corson County, SD Farm: 4824

1:8,254

February 07, 2011



Wetland Determination Identifiers

Patrona Use

United Restriction

Exemptifion Conservation Compilars

Common Land Units



Disclaimer: Wetland identifiers do not represent the size, shape or specific determination of the area Refor to your original dermination (CPA-026 and attached maps) for exact wetland boundaries and determinations, or contact NRCS.





United States Department of Agriculture Farm Service Agency

729-82 Corson County, SD PLSS: 26_12 Farm: 4824

Discialmer: Wetland identifiers do not represent the size, shape or specific determination of the area. Refer to your original dermination (CPA-026 and attached maps) for exact wetland boundaries and determinations, or contact NRCS. 1:8,372



February 07, 2011

Wetland Determination Identifiers

Restricted Use

United Restrictions

Common Land Units WW Non Cropland



United States Department of Agriculture Farm Service Agency

PLSS: 27_129_82 Corson County, SD Farm: 4824



Wetland Determination Identifiers

Restricted Use

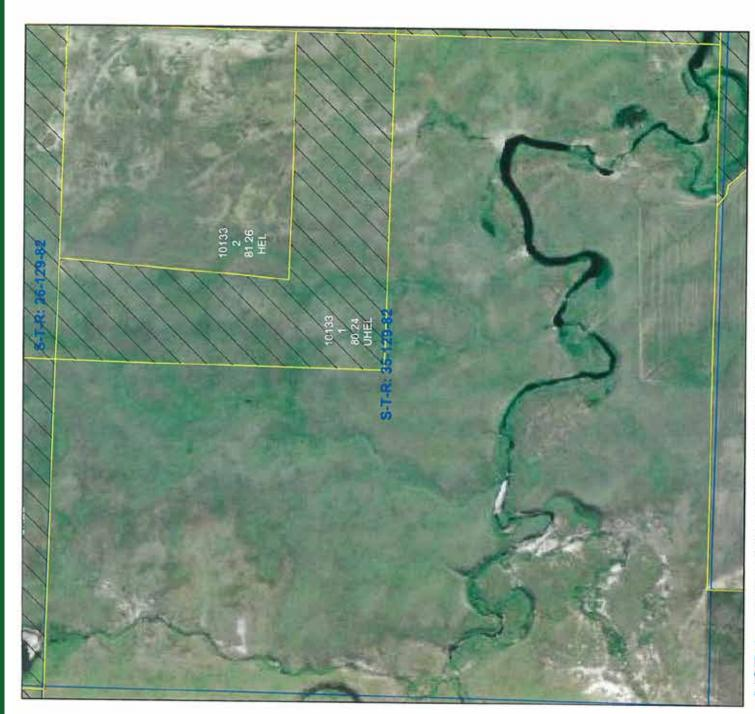
Limiter Restrictions

Common Land Units

W Non Cropland

Disclaimer: Wetland identifiers do not represent the size, shape or specific determination of the area. Refer to your original dermination (CPA-026 and attached maps) for exact wetland boundaries and determinations, or contact NRCS.

1:8,285



United States Department of Agriculture Farm Service Agency

PLSS: 35_129_82 Corson County, SD Farm: 4824 1:8,296



Wetland Determination Identifiers
Pastroted Use
Tumber Restrictors

Common Land Units Won Cropland

2010 Ortho-Photography - Not to Scale

Disclaimer: Wetland identifiers do not represent the size, shape or specific determination of the area Refer to your original dermination (CPA-026 and attached maps) for exact wetland boundaries and determinations, or contact NRCS.



United States Department of Agriculture

Farm Service Agency PLSS: 36_1; Farm: 4824

129-82 Corson County, SD

1:8,255

February 07, 2011

Wetland Determination Identifiers

Pestrated Use

United Restrations

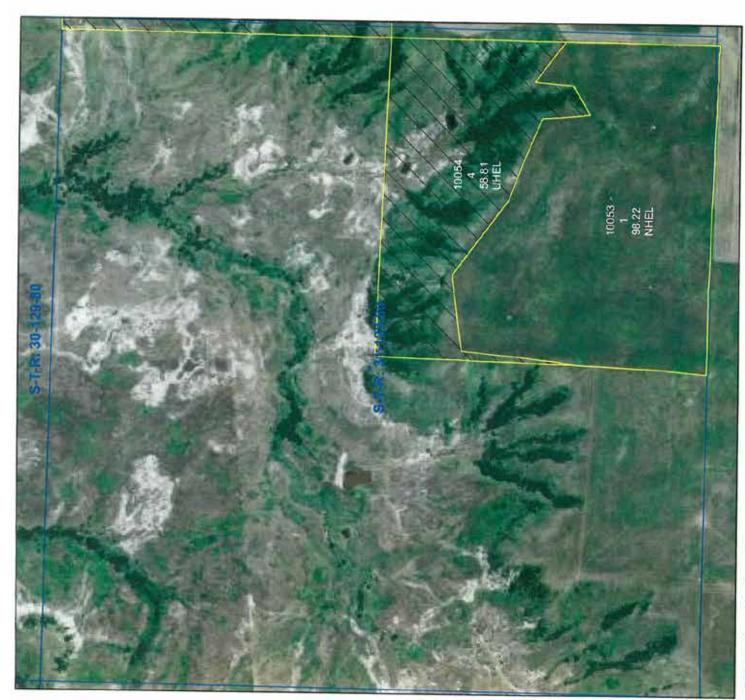
Exempt from Cons

Common Land Units

W// Non Cropland

2010 Ortho-Photography - Not to Scale

Disclaimer. Wetland identifiers do not represent the size, shape or specific determination of the area. Refer to your original dermination (CPA-026 and attached maps) for exact wetland. boundaries and determinations, or contact NRCS.



United States Department of Agriculture Farm Service Agency

PLSS: 31_129_80 Corson County, SD Farm: 4824

1:8,279

Disclaimer: Wetland identifiers do not represent the size, shape or specific determination of the area. Refer to your original dermination (CPA-026 and attached maps) for exact wetland boundaries and determinations, or contact NRCS.



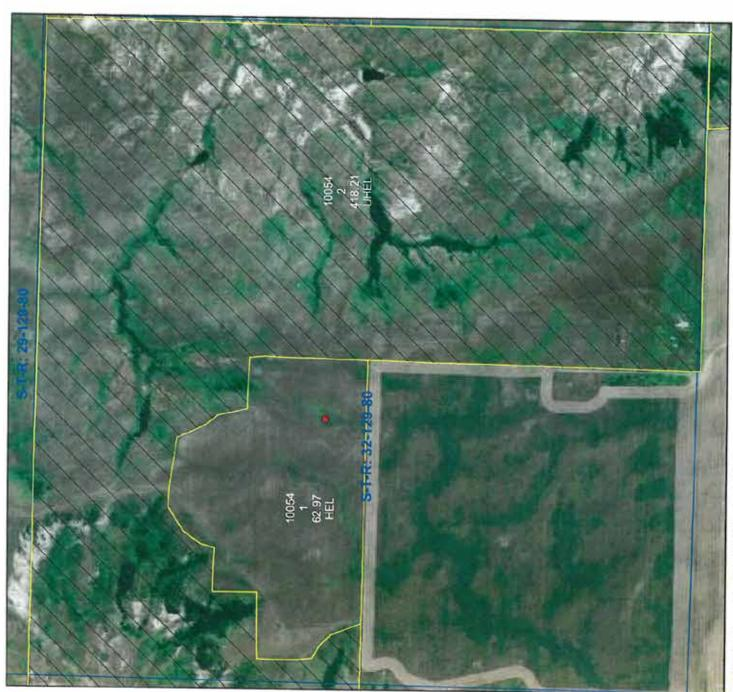
February 07, 2011

Wetland Determination Iden

Pastroled Use

Common Land Units





United States Department of Agriculture Farm Service Agency

PLSS: 32_129_80 Corson County, SD Farm: 4824

1:8,198

Disclaimer. Wetland identifiers do not represent the size, shape or specific determination of the area. Refer to your original dermination (CPA-026 and attached maps) for exact wetland boundaries and determinations, or confact NRCS.

February 07, 2011

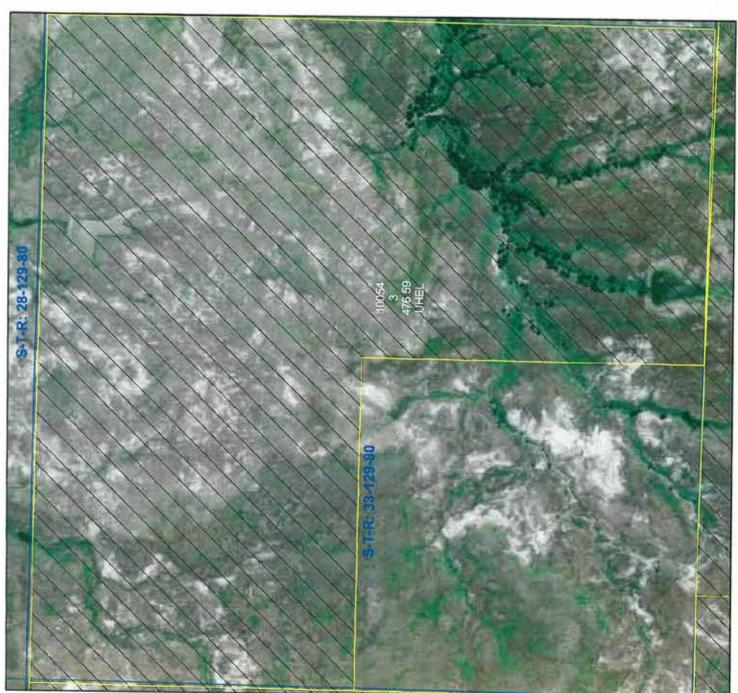
Wetland Determination Identifiers

Restricted Use

Limited Restrictions

Common Land Units





United States Department of Agriculture Farm Service Agency

Corson County, SD PLSS: 33_12 Farm: 4824

1:8,236

Disclaimer: Wetland identifiers do not represent the size, shape or specific determination of the area Refer to your original dermination (CPA-026 and attached maps) for exact wetland boundaries and determinations, or contact NRCS.



February 07, 2011

Wetland Determination Identifiers

Restricted Use

United Restrictors

Common Land Units

W Non Cropland

