

October 25









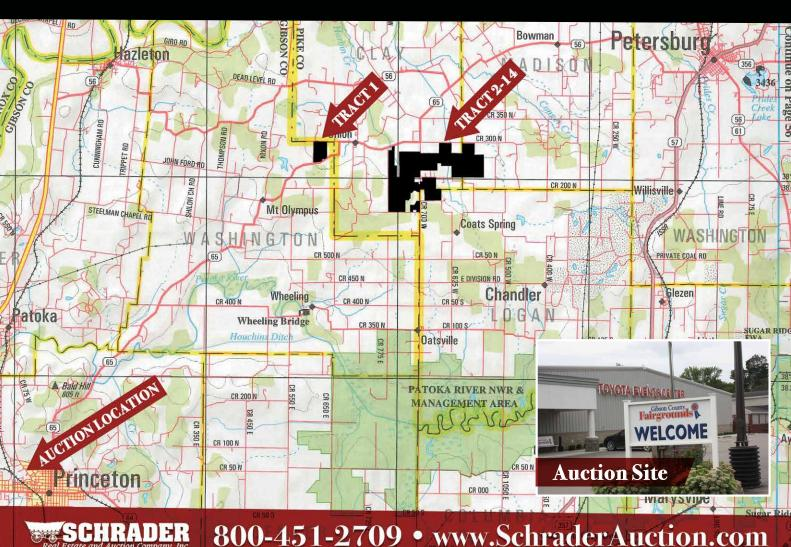
FROM PRINCETON, IN- take St Hwy 65 north approx 10.7 miles to tract 1, continue on Hwy 65 2.5 miles to Co Rd 700W (Coal Haul Rd) turn south .5 miles to tract 4.

Auction Location:

FROM PETERSBURG, IN- take St Hwy 56 approx 8 miles to St Hwy 65, continue on Hwy 65 1.3 miles to Co Rd 700W (Coal Embree St, Princeton IN 47670

Inspection Dates:

Monday, October 1 • 10am-Noon CST | Friday, October 19 • 10am-Noon CST | Meet a Schrader Representative at Tract 4



800-451-2709 • www.SchraderAuction.com





OPM CST (7PM EST) October 25 Thursday,

> **CELONKIOS VIA** əqn<u>i</u> moy 🗐 🚹

NOTE OF THE PROPERTY OF THE PR

Friday, October 19 • 10am-Noon Monday, October 1 • 10am-Noon Inspection Dates: Pike Co & Gibson Co, IN

SCHRADER Since August Inc. (Since and August Inc.)

Corportate Headquarters: 950 N Liberty Drive, Columbia City, IN 46725 800-451-2709 • www.SchraderAuction.com

Auction Manager: Brad Horrall

OCLOBER 7018						
Sat	iπΉ	ոՎԼ	Wed	ənT	noM	uns
9	ç	₹	E	7	I	
EI	71	П	10	6	8	2
07	61	81	21	91	12	ħΙ
27	97	52	7 7	53	77	17
			18	30	67	87

Monday, October 1 • 10am-Noon Friday, October 19 • 10am-Noon

Pike Co & Gibson Co, IV

OPM CST (7PM EST) October 25 **Lhursday**,

1, 15± acres in 14 tracts

Pike County & Gibson County, Indiana

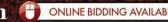


Thursday, October 25 • 6:00pm CST (7:00pm EST)

- 1100± Contiguous Acres
- 800± Tillable Acres
- Woods & Productive Soils
- Large, Modern Pole Building w/ Finished Apartment
- Tracts Range From 28± to 205± Acres



SCHRADER 800-451-2709 • www.SchraderAuction.com (†) ONLINE BIDDING AVAILABLE



Auction Manager's Statement:

John Shawhan and his late wife JoAnn spent the better part of their lifetime acquiring this farm. Starting in the 1950's with little money, but a strong desire, they bought their first farm (Auction Tract 1). Over the years they continued to add more acreage and improve the productivity of the land through fertility and clearing of woods, fence rows, ditches, etc. On October 25th you will have the opportunity to buy all, or a portion, of Mr Shawhan's legacy which you will enjoy for years to come. Don't miss this unique chance to own some of Pike County's most productive farmland! I look forward to meeting you at one of the inspections and at the auction October 25th.

TRACT 1: 86.3± ACRES, 81.4 tillable acres, frontage along Hwy 65 and Co Rd 300N, sloping topography with water control structures, and productive Alford & Wakeland soils.

TRACT 2: 50 ± ACRES, 48.7 tillable, frontage on CO Rd 700W, gently sloping to level topography and productive Muren, Alford & Wakeland soils.

TRACT 3: 50± ACRES, 50 tillable acres, frontage on Co Rd 700W, gently sloping to level topography, and productive Alford, Wakeland & Muren soils.

TRACT4: 47.5± ACRES, 46.8 tillable, frontage on Co Rds 700W & 225N, level to sloping topography, 2- steel grain bins with total capacity of 25,000 bushels, and productive Alford & Muren soils.

TRACT 5: 152± ACRES, 131 tillable acres, with frontage on Co Rd 700W & 300N. This tract has level to gently sloping topography, and productive Wakeland, Alford & Muren soils.

TRACT 6: 40± ACRES, 30.5 tillable, frontage on Co Rd 700W, small woods, productive Alford soils.

TRACT 7: 85.4± ACRES, this tract has been clear cut of timber within the past two years. It is ready to be cleared for farming, or it would make a great recreational/hunting tract. Level to sloping topography.

TRACT 8: 205 ± ACRES, 131.8 tillable (FSA), there is additional tillable acreage due to wooded area being cleared recently, frontage on Co Rd 300N, gently rolling to level topography, and productive Alford & Muren soils

TRACT 9: 119.5± ACRES, 91.4 tillable acres, frontage on Co Rd 225N & 175N, gently sloping topography, wooded areas, and productive Alford & Iva soils

TRACT 10: 50± ACRES, 41.4 tillable acres, frontage on Co Rd 225N, rolling topography, and productive Alford & Pike soils

TRACT 11: 70± ACRES, nearly all wooded, and frontage on Co Rd 150N. This would make an excellent hunting tract.

TRACT 12: 146± ACRES, 113 tillable acres, frontage on Co Rd's 775W, 225N & 150N, and rolling topography. Mostly tillable with pasture and pond for livestock. High tensile fence improved with a 45x120 modern machine shed, concrete floor, 18' eves, guttering and finished apartment. Additionally, there is a rustic, livestock

TRACT 13: 28±ACRES, 14.4 tillable acres, the remaining acreage is wooded, with frontage on Co Rd 700W & 150N. This could be a potential building site or hunting tract with income stream.

TRACT 14: 64.1± ACRES, 40.2 tillable acres, frontage on Co Rd 775W & Hwy 65. There is a mix of tillable and woods with many possible uses. Productive

OWNERS: Shawhan Family Farm LLC | AUCTION MANAGER: Brad Horrall



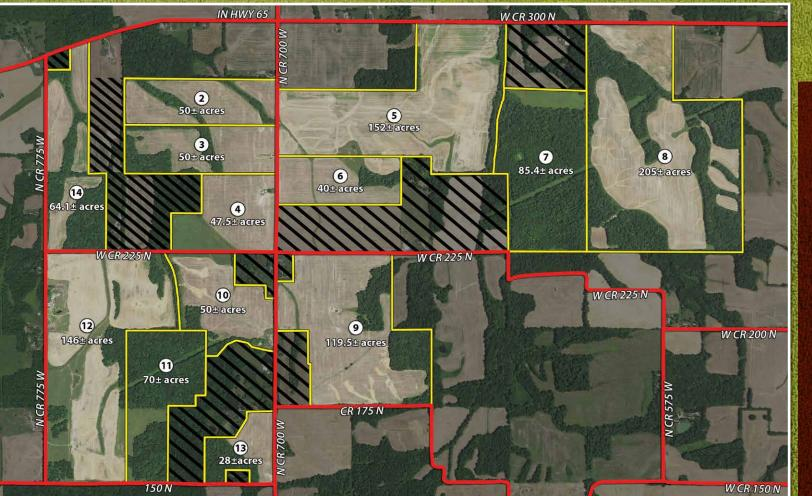












You may bid online during the auction at www.schraderauction.com. You must be registered One Week in Advance of the Auction to bid online. For online bidding information, call Schrader Auction Co. 800-451-2709.

Gibson Co, IN Fairgrounds **Toyota Events Center** Thursday, October 25 • 6PM CST (7PM EST)

Inspection Dates: Monday, October 1 • 10am-Noon CST Friday, October 19 • 10am-Noon CST Meet a Schrader Representative at Tract 4

PROCEDURE: The property will be offered in 14 individual tracts, any combination of tracts and as a total 1193± acre unit. There will be open bidding on all tracts and combinations during the

individual tracts or combinations of tracts. The down payment may be made in the form of cashier's check, personal check, or corporate check. YOUR BIDDING IS NOT CONDITIONAL UPON **FINANCING**, so be sure you have arranged financing, if needed, and are capable of paying cash at closing.

ACCEPTANCE OF BID PRICES: All successful bidders will be required to enter into Purchase Agreements at the auction site immediately following the close of the auction. All final bid prices are subject to the Sellers' acceptance or rejection. **EVIDENCE OF TITLE:** Seller shall provide an owner's title insurance policy in the amount of the purchase price.

DEED: Seller shall provide warranty deed(s).

CLOSING: The balance of the real estate purchase price is due at closing, which will take place within 15 days of presentation of insurable title. Cost for an insured closing shall be shared 50:50

between Buyer(s) and Seller. POSSESSION: Possession shall be granted at closing, subject to

MINERAL RIGHTS: Seller shall convey 100% of their mineral rights owned. Seller shall retain landowners royalty interest in all oil and gas production, if any, on auction tract 7. The sale of

the Buyer(s) beginning with taxes due in 2020 and thereafter. no warranty or representation, either expressed or implied, **PROPERTY INSPECTION:** Each potential Bidder is responsible for conducting, at their own risk, their own independent inspections, Company. All sketches and dimensions in the brochure are investigations, inquiries and due diligence concerning the property. Inspection dates have been scheduled and will be staffed his or her own independent inspections, investigations, inquirie with auction personnel. Further, Seller disclaims any and all and due diligence concerning the property. The information responsibility for Bidder's safety during any physical inspection of the property. No party shall be deemed an invitee of the property relying on it. No liability for its accuracy, errors, or omissions by virtue of the offering of the property for sale.

ACREAGE: All tract acreages, dimensions, and proposed boundaries are approximate and have been estimated based on current legal descriptions and/or aerial photos.

SURVEY: The Seller shall provide a new survey where there is no existing legal description or where new boundaries are created by the tract divisions in this auction. Any need for a new survey shall ANY ANNOUNCEMENTS MADE THE DAY OF THE SALE TAKE shall each pay half (50:50) of the cost of the survey. The type of the 2018 cash rental lease. Possession of the buildings situated on survey performed shall be at the Seller's option and sufficient for tract 12 will be granted on March 1, 2019.

The providing title insurance. Combination purchases will receive a

perimeter survey only.

AGENCY: Schrader Real Estate & Auction Company, Inc. and its

representatives are exclusive agents of the Seller. auction tract 10 is subject to royalty interest previously conveyed DISCLAIMER AND ABSENCE OF WARRANTIES: All information auction as determined by the Auctioneer. Bids on tracts, tract combinations and the total property may compete.

DOWN PAYMENT: 10% down payment on the day of auction for ESTATE TAXES: Real estate taxes will be the responsibility of The property is being sold on an "AS IS, WHERE IS" basis, and approximate. Each potential bidder is responsible for conducting the auction and increments of bidding are at the direction and discretion of the Auctioneer. The Seller and Selling Agents reserve the right to preclude any person from bidding if there is any

be determined solely by the Seller. Seller and successful bidder PRECEDENCE OVER PRINTED MATERIAL OR ANY OTHER ORAL

812-890-8255 • 800-451-2709 • www.SchraderAuction.com