Garvin, McClain, Grady and Roger Mills Counties, Oklahoma

## SIGNIFICANT LAND & PRODUCING MINERALS AUCTION 18 Mineral Packages 4 Surface Tracts

Quality Rush Creek Bottomland Farm 6-Month Avg. Cash Flow \$196,376/Mo. Producing SCOOP (Oil Window) Mineral Interests Select Operators Include:

- Newfield Mid-Continent
- <sup>°</sup> Sheridan Production Company
- <sup>°</sup> Apache Corporation
- <sup>o</sup> Merit Energy
- Casillas Operating
- <sup>°</sup> Jones Energy

BOO 451.2709

enraderAuction...com



# MINERAL PACKAGE 16 INFORMATION BOOKLET

JANUARY 31 • 1:00 PM

at The Springs Event Venue, Blanchard, OK 🙂 Online Bidding Available

### DISCLAIMER

This Information Booklet has been assembled for purposes of the auction to be conducted on January 31, 2019 by Schrader Real Estate and Auction Company, Inc. ("Auction Company"). The information in this booklet includes information and materials obtained and/or derived from various sources, including Owner and third parties, regarding the minerals and/or mineral rights to be offered at the auction (the "Property").

The Auction Company and its agents and representatives have not undertaken to evaluate, verify or vouch for any information, records or reports regarding any purported legal, title, geological, production and/or income information regarding any minerals and/or mineral rights. If there is any question regarding the source of any information, please contact the Auction Company for clarification.

The marketing materials prepared for this auction, including this Information Booklet, have been designed for prospective bidders who have (or have access to) the expertise necessary to independently evaluate any purported legal, title, geological, production and/or income information regarding the Property. The marketing materials are not intended as a complete record of information pertaining to the Property, nor are they intended as a substitute for a complete and independent investigation and evaluation by a prospective bidder and its qualified advisers. All prospective bidders are responsible for obtaining their own independent technical and legal advice and for conducting their own independent investigation and evaluation of the Property and the information and materials provided with respect thereto.

AUCTION COMPANY AND ITS AGENTS AND REPRESENTATIVES MAKE NO REPRESENTATION OR WARRANTY REGARDING THE PROPERTY. WITHOUT LIMITING THE FOREOING DISCLAIMER, AUCTION COMPANY AND ITS AGENTS AND REPRESENTATIVES DISCLAIM ANY REPRESENTATION OR WARRANTY AS TO THE NATURE, QUALITY, QUANTITY, USABILITY, SUITABILITY, MINEABILITY, VALUE OR CONDITION OF ANY MINERALS AND/OR MINERAL RIGHTS WHICH MAY OR MAY NOT BE INCLUDED WITH THE PROPERTY OR AS TO THE ACCURACY OF ANY INFORMATION, MATERIALS AND/OR REPORTS PROVIDED IN CONNECTION WITH THIS AUCTION FROM ANY SOURCE.

Auction Company: Schrader Real Estate and Auction Company, Inc.

4% Buyer's Premium

### AUCTION MANAGER

### BRENT WELLINGS • 972-768-5165 • brent@schraderauction.com

#### Summary of Terms

**BIDDING PROCEDURE:** All tracts will be offered individually, in any combination and as a whole unit. Bidding on individual tracts and all combinations will compete until the end of the auction. The final bids are subject to Seller's acceptance or rejection.

**PURCHASE CONTRACT:** Immediately following the close of bidding, each high bidder will sign purchase contract documents in the forms provided in the bidder packets. All statements and information in the marketing materials are subject to the terms and conditions of the purchase contract documents. Seller shall not be bound by any statement, promise or inducement that is not contained in the purchase contract documents.

**BUYER'S PREMIUM:** The purchase price will be the bid amount plus a 4% buyer's premium.

**PAYMENT:** 10% of the purchase price will be due as a down payment on the day of auction, with the balance due at closing. The down payment may be made in the form of cashier's check, personal check or corporate check. YOUR BIDDING IS NOT CONDITIONAL UPON FINANCING, so be sure you have arranged financing, if needed, and are capable of paying cash at closing.

ed, and are capable of paying cash at closing. **CLOSING:** The targeted closing period is on or before March 4, 2019. <u>Surface Tracts:</u>

**POSSESSION:** Possession will be delivered at closing except that possession of the cropland will be delivered subject to harvest of the existing wheat crop.

**REAL ESTATE TAXES:** Real estate taxes will be prorated to the date of closing.

**DEED:** The Surface Tracts will be conveyed by a deed without warranty, excluding all minerals. (Any purchased Mineral Tracts will be



#### conveyed by a separate mineral deed.)

**EVIDENCE OF TITLE:** Seller will furnish preliminary title insurance schedules before the auction and an updated title insurance commitment before closing. Buyer will pay for the issuance of any title insurance policy.

**SURVEY:** A new survey will be obtained only if necessary to record the conveyance or if otherwise deemed appropriate in Seller's sole discretion. If a new survey is obtained, the survey cost will be shared equally by Seller and Buyer and, unless otherwise provide in the purchase contract documents, the purchase price will be adjusted proportionately to reflect any difference between advertised and surveyed acres.

TRACT MAPS; ACRES: Tract maps and advertised acres are approximations based on existing tax parcel data, legal descriptions &/or aerial mapping data and are not provided as survey products. <u>Mineral Tracts:</u>

**DEED:** The Mineral Tracts will be conveyed by a mineral deed without warranty. With respect to any particular Mineral Tract, the Buyer will acquire all of Seller's right, title and interest with respect to the minerals in and under and that may be produced from the particular land identified with such Mineral Tract. The form of mineral deed will be available to review prior to the auction.

EVIDENCE OF TITLE: Seller has no obligation to provide a mineral title search report or opinion before or after the auction. A prospective bidder is responsible for examining the title prior to the auction. In any event, Buyer agrees to accept title in its current condition and accept the deed without any warranty of title, express or implied. **AS IS:** Mineral Tracts are offered on an as-is, where-is basis. No representation or warranty is or will be made for any purpose whatsoev-

950 N. Liberty Dr., Columbia City, IN 46725 800.451.2709 | 260.244.7606 www.schraderauction.com er as to the quality, quantity, usability, suitability, mineability, value or condition of any minerals which may or may not be included with the purchased Minerals Tract(s). *All Tracts:* 

ALL PROPERTY IS OFFERED "AS IS, WHERE IS". NO WARRANTY OR REPRESENTATION, STATED OR IMPLIED, IS MADE BY SELLER OR AUCTION COMPANY CONCERNING THE PROPERTY. Prospective bidders are responsible for conducting their own independent inspections, investigations, inquiries and due diligence concerning the property. The information contained in the marketing materials is provided in order to facilitate (and not as a substitute for) a prospective bidder's pre-auction due diligence. All marketing materials are subject to a prospective bidder's independent verification. Seller and Auction Company assume no liability for any inaccuracies, errors or omissions in such materials. All sketches and dimensions are approximate.

AGENCY: Schrader Real Estate and Auction Company, Inc. and its representatives are exclusively the agents of Seller.

**CONDUCT OF AUCTION:** The conduct of the auction and increments of bidding will be at the direction and discretion of the auctioneer. Seller and its agents reserve the right to preclude any person from bidding if there is any question as to the person's identity, credentials, fitness, etc. All decisions of the auctioneer at the auction are final.

CHANGES: Please arrive prior to scheduled auction time to review any changes and/or additional information. THE PURCHASE CON-TRACT DOCUMENTS (INCLUDING THE FINAL AUCTION DAY AN-NOUNCEMENTS) WILL SUPERSEDE THE MARKETING MATERIALS AND ANY OTHER PRIOR STATEMENTS.

Follow us and download our new Schrader iOS app



### THURSDAY, JANUARY 31 • 1:00 PM

# **BOOKLET INDEX**

**Real Estate Auction Registration Forms** 

**Rig/Plat Map** 

Lot Description

Well List

Area Activity Map

**Historical Production Curve** 

Well Data Card

**Check Stubs** 

**Division Orders** 

**Source Title Documents** 

**Conveying Mineral Deed** 

800.451.2709 SchraderAuction—com



### **BIDDER PRE-REGISTRATION FORM**

### THURSDAY, JANUARY 31, 2019 237 ACRES - LINDSAY, OKLAHOMA

For pre-registration, this form must be received at Schrader Real Esta P.O. Box 508, Columbia City, IN, 46725 Fax # 260-244-4431, no later than Thursday, Janua Otherwise, registration available onsite prior to t	5, ary 24, 2019.
<b>BIDDER INFORMATION</b>	
	(FOR OFFICE USE ONLY)
Name	Bidder #
Address	
City/State/Zip	
Telephone: (Res) (Office)	
My Interest is in Tract or Tracts #	
<b>BANKING INFORMATION</b>	
Check to be drawn on: (Bank Name)	
City, State, Zip:	
Contact: Phone No:	
HOW DID YOU HEAR ABOUT THIS A	UCTION?
🗆 Brochure 🗆 Newspaper 🗆 Signs 🗆 Internet 🗆 Radie	D 🗆 TV 🔲 Friend
Other	
WOULD YOU LIKE TO BE NOTIFIED OF FUT	<b>URE AUCTIONS?</b>
🗆 Regular Mail 🗖 E-Mail 🛛 E-Mail address:	
🗆 Tillable 🗆 Pasture 🛛 Ranch 🔲 Timber 🔲 Recreation	onal 🛛 Building Sites
What states are you interested in?	
Note: If you will be bidding for a partnership, corporation or other entity, y with you to the auction which authorizes you to bid and sign a Purchase Ag	ou must bring documentation
I hereby agree to comply with terms of this sale including, but not limited to, premiums, and signing and performing in accordance with the contract if I am	

Real Estate and Auction Company, Inc. represents the Seller in this transaction.

Signature: \_\_\_\_\_ Date: \_\_\_\_\_

### Online Auction Bidder Registration 237± Acres • Lindsay, Oklahoma Thursday, January 31, 2019

This form and deposit are only required if you cannot attend the auction and wish to bid remotely through our online bidding system.

This registration form is for the auction listed above only. The person signing this form is personally responsible for any bids placed on the auction site, whether bidding on behalf of their personal account or on behalf of a corporation or other third party. If you are bidding on behalf of a third party, you are responsible for obtaining the necessary documentation authorizing you to bid on behalf of the third party. Schrader Real Estate and Auction Co., Inc. will look to the herein registered bidder for performance on any bid placed on this auction if you are the successful high bidder.

As the registered bidder, I hereby agree to the following statements:

1. My name and physical address is as follows:

My phone number is:

- 2. I have received the Real Estate Bidder's Package for the auction being held on Thursday, January 31, 2019 at 1:00 PM.
- 3. I have read the information contained in the Real Estate Bidder's Package as mailed to me or by reading the documents on the website (www.schraderauction.com) and understand what I have read.
- 4. I hereby agree to comply with all terms of this sale, including paying all applicable buyer's premiums, and signing and performing in accordance with the Real Estate Purchase Agreement if I am the successful bidder.
- 5. I understand that Schrader Real Estate and Auction Co., Inc. represent the Seller in this transaction.
- 6. I am placing a deposit with Schrader Real Estate and Auction Co., Inc. Escrow in the amount of \$\_\_\_\_\_\_. I understand that the maximum bid or combination of bids I place may not exceed an amount equal to ten times the amount of my deposit. My deposit is being conveyed herewith in the form of a cashier's check payable to Schrader Real Estate and Auction, Co., Inc. Escrow or via wire transfer to the escrow account of Schrader Real Estate and Auction, Co., Inc. per the instructions below. I understand that my deposit money will be returned in full via wire transfer on the next business day if I am not the successful high bidder on any tract or combination of tracts.

Schrader Real Estate & Auction Company, Inc. 950 North Liberty Drive / P.O. Box 508, Columbia City, IN 46725 Phone 260-244-7606; Fax 260-244-4431

For wire instructions please call 1-800-451-2709.

- 7. My bank routing number is \_\_\_\_\_\_ and bank account number is \_\_\_\_\_\_. (This for return of your deposit money). My bank name, address and phone number is:
- 8. **TECHNOLOGY DISCLAIMER:** Schrader Real Estate and Auction Co., Inc., its affiliates, partners and vendors, make no warranty or guarantee that the online bidding system will function as designed on the day of sale. Technical problems can and sometimes do occur. If a technical problem occurs and you are not able to place your bid during the live auction, Schrader Real Estate and Auction Co., Inc., its affiliates, partners and vendors will not be held liable or responsible for any claim of loss, whether actual or potential, as a result of the technical failure. I acknowledge that I am accepting this offer to place bids during a live outcry auction over the Internet *in lieu of actually attending the auction* as a personal convenience to me.
- 9. This document and your deposit money must be received in the office of Schrader Real Estate & Auction Co., Inc. by **4:00 PM, Thursday, January 24, 2019**. Send your deposit and return this form via fax to: **260-244-4431**.

I understand and agree to the above statements.

Registered Bidder's signature

Date

Printed Name

This document must be completed in full.

Upon receipt of this completed form and your deposit money, you will be sent a bidder number and password via e-mail. Please confirm your e-mail address below:

E-mail address of registered bidder:

Thank you for your cooperation. We hope your online bidding experience is satisfying and convenient. If you have any comments or suggestions, please send them to: kevin@schraderauction.com or call Kevin Jordan at 260-229-1904.

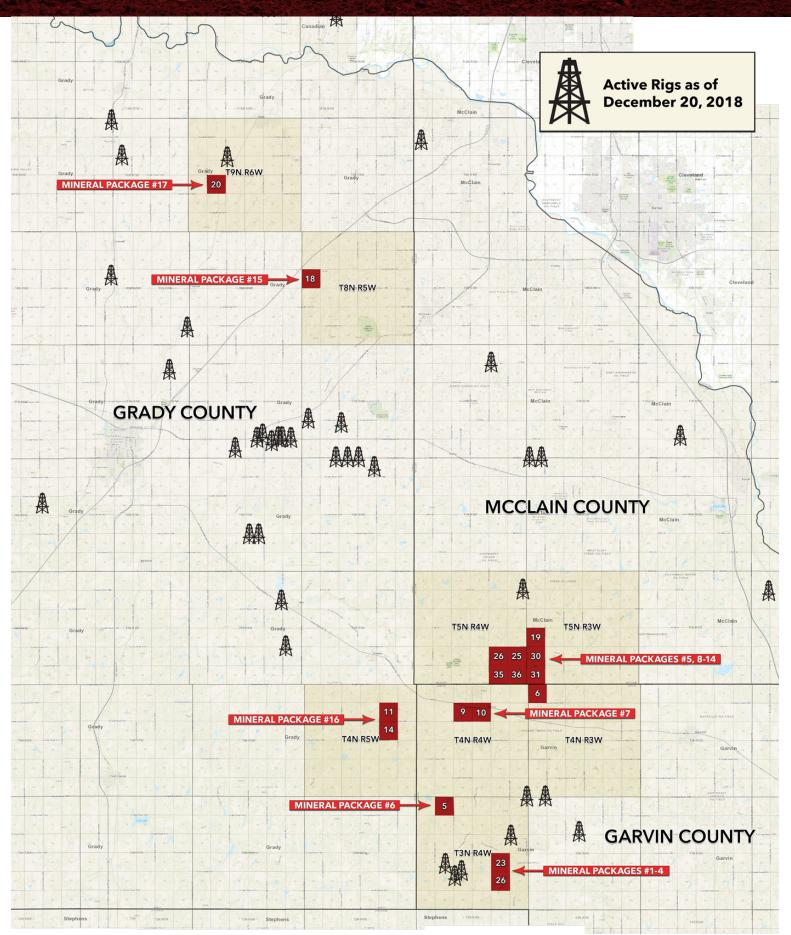
### THURSDAY, JANUARY 31 • 1:00 PM

# RIG/PLAT MAP





# **RIG/PLAT MAP**



"Data provided by and used with permission from Drillinginfo."

### THURSDAY, JANUARY 31 • 1:00 PM

# LOT DESCRIPTION





# LOT DESCRIPTION

### **Package Description**

### **Mineral Package 16**

### **Property Highlights:**

- 6-Month Average 8/8ths Production: 144.68 BOPD and 1,744.70 MCFPD
- 6 Month Average Net Income: \$219.69/Month
- Operators:
  - Newfield Mid-Continent
  - Merit Energy/Daylight Petroleum
- 8 Producing Wells
- Decimal Interest: .0002569 to .00352820

Seller is offering all its right, title and interest in this property that includes 8 wells currently being operated by Newfield Mid-Continent of Houston, TX and Merit Energy of Dallas, TX in Sections 11 & 14, T4N, R5W Grady County, OK. Combined these wells are currently producing approximately 144.68 BOPD and 1,744.70 MCFPD.

### Legal Description:

S/2 SW/4 & S/2 NW/4 SW/4 & SE/4 NE/4 SW/4 & S/2 SW/4 NE/4 SW/4, Section 11, T4N, R5W – Grady County, OK

NW/4 SW/4 & W/2 NW/4, Section 14, T4N, R5W - Grady County, OK

### **MONTHLY REVENUES – Package 16 Summary**

Accounting Month	Net Revenue
November 2018	\$137.36
October 2018	\$1,029.40
September 2018	\$39.13
August 2018	\$36.90
July 2018	\$38.79
June 2018	\$36.54

### "Reference source deed for full legal description."

### THURSDAY, JANUARY 31 • 1:00 PM

# WELL LIST





# WELL LIST

Well	List –	Pac	kage	16
		I uv	mage .	I U

Well Name	API #	Decimal Interest	Completi on Date	Operator	Avg. Daily Productio n Last 6 Months Oil - BBL	Avg. Daily Production Last 6 Months Gas - MCF
SPIES 1H-11X	35-051-24218	0.0002569	01/19/18	Newfield	133.29	1,714.72
SEBSSU A 010	35-051-35573	0.00105180	07/19/55	Merit/Daylight	7.24	0.00
SEBSSU B 09		0.00140250		Merit/Daylight	0.93	0.00
SEBSSU B P9 P10		0.00280510		Merit/Daylight	0.83	0.00
SEBSSU B Q9	35-051-35615	0.00352820	03/07/55	Merit/Daylight	0.68	0.00
SEBSSU B R9	35-051-35616	0.00352820	07/17/54	Merit/Daylight	0.94	0.00
SEBSSU B S9	35-051-35621	0.00050400	05/20/55	Merit/Daylight	0.77	0.00
SUE 1-11	35-051-23124	0.00195313	10/02/03	Newfield	0.00	29.98

\* Numbers represented above are estimates, based on information provided by third party sources. Buyers are responsible for verifying all information provided and conducting their own due diligence.

### "Data provided by and used with permission from Drillinginfo."

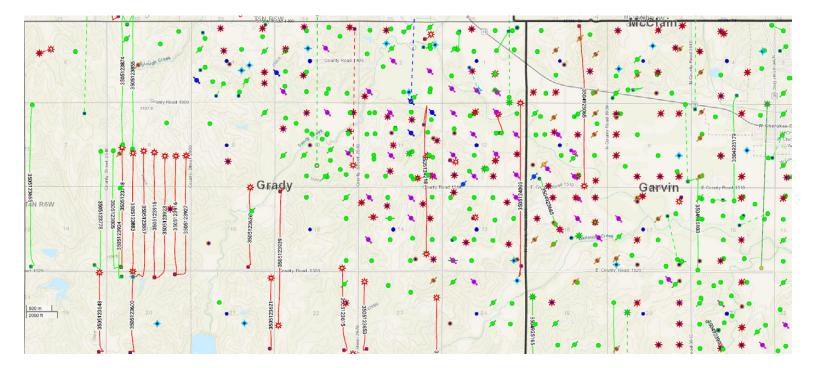
### THURSDAY, JANUARY 31 • 1:00 PM

# AREA ACTIVITY MAP& HISTORICAL PRODUCTION CURVE





### **AREA ACTIVITY MAP & HISTORICAL PRODUCTION CURVE**







### "Data provided by and used with permission from Drillinginfo."

### THURSDAY, JANUARY 31 • 1:00 PM

# WELL DATA CARD





						Real Providence				1. 1. 1.	
🛱 drilling	jinfo			v	Vell Ca	rd Detail	s				2018-12-11
	EY B UT S	S-9		-							2010 12 11
	350513562			GRAD'	X (0K)		0	4N	Last Completion	05-20-1	055
API #:	55051550	21	County:			Township:	0.	+14	Date:	05-20-1	555
Operator:	MERIT ENE	RGY	Lat, Lon:		.75208, - 12399	Range:	0!	5W	Wellbore Count:	1	
Status:	ACTIVE		Field:	GOLDI	EN TREND	Q/Q:		W4 SW4			
Completion Type	INJECTION		Survey:			Spud Date: First Comple		2-12-1955			
GL:	1106 ft		Section:	14		Date:	0!	5-20-1955			
					DI	ERMITS					
No permit data ava	ilable for this we	-//.									
					WE	LLBORES					
API # 350513	562100					LEDORES					
WELLBORE	502100										
API #:	350513562	2100	Formation:	SPRIN	GER	True Vert. D	epth: 10	)370 ft	Horizontal Leng	:h:	
Trajectory:	V		Total Depth:	10370	) ft	Lateral Leng	gth:		Elevation:	1106 ft	
WELLBORE TRA	JECTORY										
No trajectory data	available for this	well.									
					WEL	L DESIGN					
CASING									1		
API #	Casing Type	Casing Size (in)	Top Depth (ft)	Bottom Depth (ft)	Hole Size (in)	Casing Weight (lb/ft)	Casing Grade	Slurry Volume (cu ft)	Cement Amount (sacks)	Cement Class	Cement Top (ft)
35051356210000	SURFACE CASING	10.75	0	557		32.75			550		
35051356210000	PRODUCTION CASING	5.5		10358		15			825		
No casing data ava	ilable for this we	ell.									
LINER											
No liner data availa	ble for this well.										
TUBING											
No tubing data ava	ilable for this we	ell.									
					WE	LL LOGS					
LAS LOGS											
No LAS logs availab	le for this well.										
RASTER LOGS	la h la Gan th'a sual										
No raster logs avai	adie for this well	Ι.			001						
					CON	IPLETION					
API # 350513											
API #:	350513562	210000	Completion D	ate: 05-20	-1955	Upper Perf:	99	908 ft	Lower Perf:	10139 f	ť
No treatment job d	ata available for	this well.									
No completion data	available for th	is well.									
					FOR	MATIONS					
FORMATIONS											
Formation							Top (ft)				
SPRINGER	available for thic	well				I	9908				
	avanable for this	WC//.									
PRODUCTION					WEI	LL TESTS					
PRODUCTION No production test	data available fr	or this well.									
DRILL STEM TE											
No drill stem test d		this well.									
DRILL STEM TE											
No pipe recovery da			<i>II.</i>								
DRILL STEM TE	ST FLOW PER										

Page 1 of 10

WELL CARD DETAILS FOR: BRADLEY B UT S-9 - 3505135621

Copyright ©2018 by DrillingInfo, Inc. PO Box 5545 Austin, TX 78763 www.drillinginfo.com

### A drillinginfo

### **Well Card Details**

2018-12-11

				PR	DUCTION				
API # 350	51356210000								
SUMMARY	01000210000								
Producing E	ntity: WELL	Max Active W	ells:	1	Cumulative Gas:	46208	Oil EUR:		
Reservoir:	SPRINGER	First Prod Da		01-01-1978	Peak Oil:	1613	Gas EUR:		
District:	(N/A)	Last Prod Da		08-01-2018	Peak Gas:	778		HILLIP 66 COI	MPANY
Lease:	BRADLEY B U				Daily Oil:	7		/A)	
Latest Well	Count: 1	Cumulative O	il:	257102	Daily Gas:	0			
DDODUOTI									
PRODUCTIO	Monthly Oil (bbl)	Monthly Gas (Mcf)	Mont	hly Water (bbl)	Avg Daily Oil (bbl)	Ave Daily Gas (Mcf)	Ave Daily Water (bbl)	Wells	Dave
01-01-1978	342	Monthly Gas (Mcf)	Mont	hly Water (bbl)	11.03	Avg Daily Gas (Mcf)	Avg Daily Water (bbl)	1	Days
02-01-1978	342				12.21			1	
02-01-1978	342				11.03			1	
04-01-1978	342				11.05			1	
05-01-1978	342				11.03			1	
06-01-1978	342				11.05			1	
07-01-1978	342				11.4			1	
08-01-1978	342				11.03			1	
09-01-1978	342				11.03			1	
10-01-1978	342	29	0		11.4	0.94	0	1	
11-01-1978	342	29	0		11.05	0.94	0	1	
12-01-1978	342	15	0		11.4	0.48	0	1	
01-01-1979	1330	25	0		42.9	0.48	0	1	
02-01-1979	1380	74	0		49.29	2.64	0	1	
03-01-1979	1438	67	0		46.39	2.16	0	1	
04-01-1979	1613	123	0		53.77	4.1	0	1	
05-01-1979	1427	43	0		46.03	1.39	0	1	
06-01-1979	1313	237	0		43.77	7.9	0	1	
07-01-1979	1338	169	0		43.16	5.45	0	1	
08-01-1979	1315	204	0		42.42	6.58	0	1	
09-01-1979	1294	191	0		43.13	6.37	0	1	
10-01-1979	1207	161	0		38.94	5.19	0	1	
11-01-1979	1279	215	0		42.63	7.17	0	1	
12-01-1979	1295	75	0		41.77	2.42	0	1	
01-01-1980	1171	33	0		37.77	1.06	0	1	
02-01-1980	1026	29	0		35.38	1	0	1	
03-01-1980	1019	32	0		32.87	1.03	0	1	
04-01-1980	1148	88	0		38.27	2.93	0	1	
05-01-1980	1073	160	0		34.61	5.16	0	1	
06-01-1980	1209	93	0		40.3	3.1	0	1	
07-01-1980	1312	114	0		42.32	3.68	0	1	
08-01-1980	1170	33	0		37.74	1.06	0	1	
09-01-1980	1061	84	0		35.37	2.8	0	1	
10-01-1980	1231	201	0		39.71	6.48	0	1	
11-01-1980	1163	51	0		38.77	1.7	0	1	
12-01-1980	1053	43	0		33.97	1.39	0	1	1
01-01-1981	1075	83	0		34.68	2.68	0	1	
02-01-1981	899	36	0		32.11	1.29	0	1	
03-01-1981	954	21	0		30.77	0.68	0	1	1
04-01-1981	851	61	0		28.37	2.03	0	1	1
05-01-1981	1012	79	0		32.65	2.55	0	1	1
06-01-1981	957	50	0		31.9	1.67	0	1	1
07-01-1981	773	84	0		24.94	2.71	0	1	
08-01-1981	824	75	0		26.58	2.42	0	1	1
09-01-1981	901	63	0		30.03	2.1	0	1	1
10-01-1981	814	35	0		26.26	1.13	0	1	
11-01-1981	810	25	0		27	0.83	0	1	1
12-01-1981	860	25	0		27.74	0.81	0	1	1
	1	1	1		1	1	1		1

WELL CARD DETAILS FOR: BRADLEY B UT S-9 - 3505135621

Page 2 of 10

Copyright ©2018 by DrillingInfo, Inc. PO Box 5545 Austin, TX 78763 www.drillinginfo.com No part of this document may be reproduced or transmitted in any form or by any means, electronic, mechanical, photocopying, recording, or otherwise, without prior written permission.

	nginfo		Well Ca	ard Details			2019	12.11
Date	Monthly Oil (bbl)	Monthly Gas (Mcf)	Monthly Water (bbl)	Avg Daily Oil (bbl)	Avg Daily Gas (Mcf)	Avg Daily Water (bbl)	Wells	Days
01-01-1982	1243	40	0	40.1	1.29	0	1	
02-01-1982	747	38	0	26.68	1.36	0	1	
03-01-1982	1153	23	0	37.19	0.74	0	1	
04-01-1982	1145	54	0	38.17	1.8	0	1	
05-01-1982	1072	50	0	34.58	1.61	0	1	
06-01-1982	1123	10	0	37.43	0.33	0	1	
07-01-1982	1298	30	0	41.87	0.97	0	1	
08-01-1982	1281	79	0	41.32	2.55	0	1	
09-01-1982	1206	25	0	40.2	0.83	0	1	
10-01-1982	1232	17	0	39.74	0.55	0	1	
11-01-1982	1057	25	0	35.23	0.83	0	1	
12-01-1982	1254	7	0	40.45	0.23	0	1	
01-01-1983	1174	11	0	37.87	0.35	0	1	
							_	
02-01-1983	881	17	0	31.46	0.61	0	1	
03-01-1983	749	85	0	24.16	2.74	0	1	
04-01-1983	1029	6	0	34.3	0.2	0	1	
05-01-1983	1048	0	0	33.81	0	0	1	
06-01-1983	972	0	0	32.4	0	0	1	
07-01-1983	1138	0	0	36.71	0	0	1	ļ
08-01-1983	819	0	0	26.42	0	0	1	
09-01-1983	724	0	0	24.13	0	0	1	
10-01-1983	1253	0	0	40.42	0	0	1	
11-01-1983	1014	0	0	33.8	0	0	1	
12-01-1983	928	0	0	29.94	0	0	1	
01-01-1984	965	0	0	31.13	0	0	1	
02-01-1984	450	0	0	15.52	0	0	1	
03-01-1984	1016	0	0	32.77	0	0	1	
04-01-1984	1025	0	0	34.17	0	0	1	
05-01-1984	1079	0	0	34.81	0	0	1	
06-01-1984	901	0	0	30.03	0	0	1	1
07-01-1984	1165	0	0	37.58	0	0	1	
08-01-1984	996	0	0	32.13	0	0	1	
09-01-1984	951	0	0	31.7	0	0	1	
10-01-1984	865	0	0	27.9	0	0	1	
11-01-1984	931	0	0	31.03	0	0	1	
12-01-1984	820	0	0	26.45	0	0	1	
01-01-1985	853	0	0	27.52	0	0	1	
02-01-1985	900	0	0	32.14	0	0	1	
	497	0	0	16.03	0	0	1	
03-01-1985					-		_	
04-01-1985	414	0	0	13.8	0	0	1	
05-01-1985	435	0	0	14.03	0	0	1	
06-01-1985	417	0	0	13.9	0	0	1	-
07-01-1985	472	0	0	15.23	0	0	1	
08-01-1985	805	0	0	25.97	0	0	1	
09-01-1985	919	0	0	30.63	0	0	1	
10-01-1985	956	0	0	30.84	0	0	1	ļ
11-01-1985	820	0	0	27.33	0	0	1	
12-01-1985	738	0	0	23.81	0	0	1	
01-01-1986	883	0	0	28.48	0	0	1	
02-01-1986	896	0	0	32	0	0	1	
03-01-1986	843	0	0	27.19	0	0	1	
04-01-1986	658	0	0	21.93	0	0	1	
05-01-1986	743	0	0	23.97	0	0	1	
06-01-1986	739	0	0	24.63	0	0	1	
07-01-1986	840	0	0	27.1	0	0	1	1
08-01-1986	673	0	0	21.71	0	0	1	
09-01-1986	659	0	0	21.97	0	0	1	
	726	0	0	23.42	0	0	1	
10-01-1986								

Page 3 of 10

WELL CARD DETAILS FOR: BRADLEY B UT S-9 - 3505135621

Copyright ©2018 by DrillingInfo, Inc. PO Box 5545 Austin, TX 78763 www.drillinginfo.com

🕅 drilli	nginfo		Woll C	ard Details				
Date	Monthly Oil (bbl)	Monthly Gas (Mcf)	Monthly Water (bbl)	Avg Daily Oil (bbl)	Avg Daily Gas (Mcf)	Avg Daily Water (bbl)	2018 Wells	-12-11 Days
12-01-1986	538	0	0	17.35	0	0	1	24,5
01-01-1987	522	0	0	16.84	0	0	1	
02-01-1987	442	0	0	15.79	0	0	1	
03-01-1987	537	0	0	17.32	0	0	1	
04-01-1987	488	0	0	16.27	0	0	1	
05-01-1987	468	0	0	15.1	0	0	1	
06-01-1987	451	0	0	15.03	0	0	1	
07-01-1987	476	0	0	15.35	0	0	1	
08-01-1987	774	0	0	24.97	0	0	1	
09-01-1987	775	0	0	25.83	0	0	1	
10-01-1987	575	0	0	18.55	0	0	1	
	541	0	0		0	0	1	
11-01-1987				18.03		-		
12-01-1987	635	0	0	20.48	0	0	1	
01-01-1988	696	0	0	22.45	0	0	1	
02-01-1988	457	0	0	15.76	0	0	1	
03-01-1988	922	0	0	29.74	0	0	1	
04-01-1988	625	0	0	20.83	0	0	1	
05-01-1988	612	0	0	19.74	0	0	1	
06-01-1988	597	0	0	19.9	0	0	1	
07-01-1988	597	0	0	19.26	0	0	1	
08-01-1988	484	0	0	15.61	0	0	1	
09-01-1988	824	0	0	27.47	0	0	1	
10-01-1988	653	0	0	21.06	0	0	1	
11-01-1988	671	0	0	22.37	0	0	1	
12-01-1988	563	0	0	18.16	0	0	1	
01-01-1989	592	0	0	19.1	0	0	1	
02-01-1989	457	0	0	16.32	0	0	1	
03-01-1989	576	0	0	18.58	0	0	1	<u> </u>
04-01-1989	483	0	0	16.1	0	0	1	
05-01-1989	391	0	0	12.61	0	0	1	
06-01-1989	262	0	0	8.73	0	0	1	
07-01-1989	175	0	0	5.65	0	0	1	
08-01-1989	233	0	0	7.52	0	0	1	
09-01-1989	212	0	0	7.07	0	0	1	
10-01-1989	330	0	0	10.65	0	0	1	
11-01-1989	148	0	0	4.93	0	0	1	
12-01-1989	229	0	0	7.39	0	0	1	
01-01-1989						0		
	405	0	0	13.06	0	-	1	
02-01-1990	199	0	0	7.11	0	0	1	
03-01-1990	463	0	0	14.94	0	0	1	
04-01-1990	195	0	0	6.5	0	0	1	
05-01-1990	290	0	0	9.35	0	0	1	
06-01-1990	273	0	0	9.1	0	0	1	
07-01-1990	236	0	0	7.61	0	0	1	<u> </u>
08-01-1990	339	0	0	10.94	0	0	1	
09-01-1990	323	0	0	10.77	0	0	1	
10-01-1990	320	0	0	10.32	0	0	1	
11-01-1990	333	0	0	11.1	0	0	1	
12-01-1990	302	0	0	9.74	0	0	1	
01-01-1991	340	0	0	10.97	0	0	1	
02-01-1991	336	0	0	12	0	0	1	
03-01-1991	412	0	0	13.29	0	0	1	1
04-01-1991	310	0	0	10.33	0	0	1	<u> </u>
05-01-1991	203	0	0	6.55	0	0	1	-
06-01-1991	488	0	0	16.27	0	0	1	+
07-01-1991	372	0	0	12	0	0	1	+
08-01-1991	356	0	0	11.48	0	0	1	-
09-01-1991	269	0	0	8.97	0	0	1	
		0	0		0	0	_	
10-01-1991	423	۲ <b>۰</b>	v	13.65	۲ <b>۰</b>	v	1	1

Page 4 of 10

WELL CARD DETAILS FOR: BRADLEY B UTS-9 - 3505135621

Copyright ©2018 by DrillingInfo, Inc. PO Box 5545 Austin, TX 78763 www.drillinginfo.com

M OLIII	nginfo		Well C	ard Details			2019	-12-11
Date	Monthly Oil (bbl)	Monthly Gas (Mcf)	Monthly Water (bbl)	Avg Daily Oil (bbl)	Avg Daily Gas (Mcf)	Avg Daily Water (bbl)	Wells	Days
11-01-1991	203	0	0	6.77	0	0	1	
12-01-1991	383	0	0	12.35	0	0	1	1
01-01-1992	355	0	0	11.45	0	0	1	
02-01-1992	298	0	0	10.28	0	0	1	
03-01-1992	360	0	0	11.61	0	0	1	
04-01-1992	299	0	0	9.97	0	0	1	
05-01-1992	304	0	0	9.81	0	0	1	
06-01-1992	315	0	0	10.5	0	0	1	
07-01-1992	272	0	0	8.77	0	0	1	
08-01-1992	283	0	0	9.13	0	0	1	
09-01-1992	299	0	0	9.97	0	0	1	
10-01-1992	252	0	0	8.13	0	0	1	
11-01-1992	277	0	0	9.23	0	0	1	
12-01-1992	257	0	0	8.29	0	0	1	
01-01-1993	268	0	0	8.65	0	0	1	
02-01-1993	234	0	0	8.36	0	0	1	
03-01-1993	398	0	0	12.84	0	0	1	-
03-01-1993		0	0		0	0	1	-
	296	0	0	9.87		0	1	
05-01-1993	183			5.9	0		_	
06-01-1993	184	0	0	6.13	0	0	1	
07-01-1993	349	0	0	11.26	0	0	1	-
08-01-1993	269	0	0	8.68	0	0	1	
09-01-1993	261	0	0	8.7	0	0	1	
10-01-1993	285	0	0	9.19	0	0	1	
11-01-1993	142	0	0	4.73	0	0	1	
12-01-1993	127	0	0	4.1	0	0	1	
01-01-1994	452	0	0	14.58	0	0	1	
02-01-1994	186	0	0	6.64	0	0	1	
03-01-1994	284	0	0	9.16	0	0	1	
04-01-1994	1	0	0	0.03	0	0	1	
05-01-1994	210	0	0	6.77	0	0	1	
06-01-1994	197	0	0	6.57	0	0	1	
07-01-1994	157	0	0	5.06	0	0	1	
08-01-1994	291	0	0	9.39	0	0	1	
09-01-1994	194	0	0	6.47	0	0	1	
10-01-1994	119	0	0	3.84	0	0	1	
11-01-1994	253	0	0	8.43	0	0	1	
12-01-1994	326	0	0	10.52	0	0	1	
01-01-1995	117	0	0	3.77	0	0	1	
02-01-1995	99	0	0	3.54	0	0	1	
03-01-1995	322	0	0	10.39	0	0	1	
04-01-1995	99	0	0	3.3	0	0	1	
06-01-1995	246	0	0	8.2	0	0	1	
07-01-1995	82	0	0	2.65	0	0	1	1
08-01-1995	237	0	0	7.65	0	0	1	
09-01-1995	82	0	0	2.73	0	0	1	
10-01-1995	237	0	0	7.65	0	0	1	
11-01-1995	253	0	0	8.43	0	0	1	
12-01-1995	159	0	0	5.13	0	0	1	-
01-01-1995	163	0	0	5.26	0	0	1	
02-01-1996	173	0	0	5.97	0	0	1	
		0	0		0	0	1	-
03-01-1996	172			5.55			_	
04-01-1996	163	0	0	5.43	0	0	1	-
05-01-1996	246	0	0	7.94	0	0	1	
06-01-1996	167	0	0	5.57	0	0	1	
07-01-1996	166	0	0	5.35	0	0	1	
08-01-1996	173	0	0	5.58	0	0	1	ļ
09-01-1996	173	0	0	5.77	0	0	1	
10-01-1996	178	0	0	5.74	0	0	1	

Page 5 of 10

WELL CARD DETAILS FOR: BRADLEY B UTS-9 - 3505135621

Copyright ©2018 by DrillingInfo, Inc. PO Box 5545 Austin, TX 78763 www.drillinginfo.com

🕅 drilli	nginfo		Well C	ard Details			2010	10.11
Date	Monthly Oil (bbl)	Monthly Gas (Mcf)	Monthly Water (bbl)	Avg Daily Oil (bbl)	Avg Daily Gas (Mcf)	Avg Daily Water (bbl)	Wells	Days
11-01-1996	174	0	0	5.8	0	0	1	
12-01-1996	266	0	0	8.58	0	0	1	
01-01-1997	848	0	0	27.35	0	0	1	
02-01-1997	771	0	0	27.54	0	0	1	
03-01-1997	662	0	0	21.35	0	0	1	
04-01-1997	758	0	0	25.27	0	0	1	
05-01-1997	937	0	0	30.23	0	0	1	
06-01-1997	959	0	0	31.97	0	0	1	
07-01-1997	1021	0	0	32.94	0	0	1	
08-01-1997	1050	0	0	33.87	0	0	1	
09-01-1997	1130	0	0	37.67	0	0	1	
10-01-1997	1047	0	0	33.77	0	0	1	
11-01-1997	885	0	0	29.5	0	0	1	
12-01-1997	891	0	0	28.74	0	0	1	
01-01-1998	707	0	0	22.81	0	0	1	
02-01-1998	969	0	0	34.61	0	0	1	
03-01-1998	879	0	0	28.35	0	0	1	
04-01-1998	943	0	0	31.43	0	0	1	+
05-01-1998	957	0	0	30.87	0	0	1	+
06-01-1998	827	0	0	27.57	0	0	1	+
07-01-1998	943	0	0	30.42	0	0	1	
08-01-1998	1306	0	0	42.13	0	0	1	
09-01-1998	94	0	0	3.13	0	0	1	
10-01-1998	94	0	0	3.03	0	0	1	
11-01-1998	1110	0	0	37	0	0	1	
12-01-1998	966	0	0		0	0	1	
		0	0	31.16		0	1	
01-01-1999	948	0	0	37.29	0		1	
02-01-1999			0	33.86		0		
03-01-1999	1071	0		34.55	0		1	
04-01-1999	971	0	0	32.37	0	0	1	
05-01-1999	790	0	0	25.48	0	0	1	
06-01-1999	841	0	0	28.03	0	0	1	
07-01-1999	866	0	0	27.94	0	0	1	
08-01-1999	769	0	0	24.81	0	0	1	
09-01-1999	1035	0	0	34.5	0	0	1	
10-01-1999	955	0	0	30.81	0	0	1	
11-01-1999	788	0	0	26.27	0	0	1	<u> </u>
12-01-1999	799	0	0	25.77	0	0	1	
01-01-2000	790	0	0	25.48	0	0	1	
02-01-2000	792	0	0	27.31	0	0	1	
03-01-2000	712	0	0	22.97	0	0	1	
04-01-2000	758	0	0	25.27	0	0	1	
05-01-2000	705	0	0	22.74	0	0	1	
06-01-2000	701	0	0	23.37	0	0	1	
07-01-2000	613	0	0	19.77	0	0	1	
08-01-2000	521	0	0	16.81	0	0	1	
09-01-2000	615	0	0	20.5	0	0	1	<u> </u>
10-01-2000	441	0	0	14.23	0	0	1	<u> </u>
11-01-2000	709	0	0	23.63	0	0	1	
12-01-2000	517	0	0	16.68	0	0	1	<u> </u>
01-01-2001	623	0	0	20.1	0	0	1	
02-01-2001	616	0	0	22	0	0	1	
03-01-2001	608	0	0	19.61	0	0	1	
04-01-2001	429	0	0	14.3	0	0	1	
05-01-2001	514	0	0	16.58	0	0	1	
06-01-2001	426	0	0	14.2	0	0	1	
07-01-2001	337	0	0	10.87	0	0	1	
08-01-2001	260	0	0	8.39	0	0	1	
09-01-2001	324	0	0	10.8	0	0	1	1

Page 6 of 10

WELL CARD DETAILS FOR: BRADLEY B UT S-9 - 3505135621

Copyright ©2018 by DrillingInfo, Inc. PO Box 5545 Austin, TX 78763 www.drillinginfo.com

	nginfo		Well Ca	ard Details			2018	-12-11
Date	Monthly Oil (bbl)	Monthly Gas (Mcf)	Monthly Water (bbl)	Avg Daily Oil (bbl)	Avg Daily Gas (Mcf)	Avg Daily Water (bbl)	Wells	Days
10-01-2001	430	0	0	13.87	0	0	1	
11-01-2001	350	0	0	11.67	0	0	1	
12-01-2001	512	0	0	16.52	0	0	1	
01-01-2002	433	0	0	13.97	0	0	1	
02-01-2002	424	0	0	15.14	0	0	1	
03-01-2002	342	0	0	11.03	0	0	1	
04-01-2002	340	0	0	11.33	0	0	1	
05-01-2002	513	0	0	16.55	0	0	1	
06-01-2002	334	0	0	11.13	0	0	1	
07-01-2002	338	0	0	10.9	0	0	1	
08-01-2002	423	0	0	13.65	0	0	1	
09-01-2002	335	0	0	11.17	0	0	1	
10-01-2002	341	0	0	11	0	0	1	
11-01-2002	415	0	0	13.83	0	0	1	
12-01-2002	259	0	0	8.35	0	0	1	1
01-01-2003	341	0	0	11	0	0	1	1
02-01-2003	255	0	0	9.11	0	0	1	
03-01-2003	433	0	0	13.97	0	0	1	1
04-01-2003	251	0	0	8.37	0	0	1	1
05-01-2003	342	0	0	11.03	0	0	1	
06-01-2003	254	0	0	8.47	0	0	1	
07-01-2003	427	0	0	13.77	0	0	1	
08-01-2003	340	0	0	10.97	0	0	1	
09-01-2003	339	0	0	11.3	0	0	1	
10-01-2003	417	0	0	13.45	0	0	1	
11-01-2003	243	0	0	8.1	0	0	1	
12-01-2003	402	0	0	12.97	0	0	1	
01-01-2004	331	0	0	10.68	0	0	1	
02-01-2004	333	0	0	11.48	0	0	1	
03-01-2004	255	0	0	8.23	0	0	1	
04-01-2004	322	0	0	10.73	0	0	1	
05-01-2004	248	0	0	8	0	0	1	
06-01-2004	249	0	0	8.3	0	0	1	
07-01-2004	339	0	0	10.94	0	0	1	
08-01-2004	248	0	0	8	0	0	1	
09-01-2004	171	0	0	5.7	0	0	1	
10-01-2004	422	0	0	13.61	0	0	1	
11-01-2004	331	0	0	11.03	0	0	1	
12-01-2004	335	0	0	10.81	0	0	1	
01-01-2005	338	0	0	10.9	0	0	1	
02-01-2005	168	0	0	6	0	0	1	
03-01-2005	503	0	0	16.23	0	0	1	
04-01-2005	419	0	0	13.97	0	0	1	
05-01-2005		0	0		0	0	1	
	334		_	10.77	_		_	
06-01-2005	335	0	0	11.17	0	0	1	
	417			13.45	0	0	1	-
08-01-2005	250	0	0	8.06	0	0	1	
09-01-2005	406	0	0	13.53	0	0	1	
10-01-2005	334	0	0	10.77	0	0	1	
11-01-2005	329	0	0	10.97	0	0	1	-
12-01-2005	334	0	0	10.77	0	0	1	-
01-01-2006	418	0	0	13.48	0	0	1	
02-01-2006	252	0	0	9	0	0	1	-
03-01-2006	412	0	0	13.29	0	0	1	<u> </u>
04-01-2006	251	0	0	8.37	0	0	1	
05-01-2006	246	0	0	7.94	0	0	1	<u> </u>
06-01-2006	412	0	0	13.73	0	0	1	
07-01-2006	250	0	0	8.06	0	0	1	
08-01-2006	332	0	0	10.71	0	0	1	

Page 7 of 10

Copyright ©2018 by DrillingInfo, Inc. PO Box 5545 Austin, TX 78763 www.drillinginfo.com No part of this document may be reproduced or transmitted in any form or by any means, electronic, mechanical, photocopying, recording, or otherwise, without prior written permission. "Data provided by and used with permission from Drillinginfo."

	nginfo			ard Details			1	-12-1
Date	Monthly Oil (bbl)	Monthly Gas (Mcf)	Monthly Water (bbl)	Avg Daily Oil (bbl)	Avg Daily Gas (Mcf)	Avg Daily Water (bbl)	Wells	Day
09-01-2006	168	0	0	5.6	0	0	1	
0-01-2006	334	0	0	10.77	0	0	1	
1-01-2006	318	0	0	10.6	0	0	1	
2-01-2006	251	0	0	8.1	0	0	1	
01-01-2007	412	0	0	13.29	0	0	1	
02-01-2007	170	0	0	6.07	0	0	1	
03-01-2007	335	0	0	10.81	0	0	1	
04-01-2007	252	0	0	8.4	0	0	1	
05-01-2007	333	0	0	10.74	0	0	1	
06-01-2007	251	0	0	8.37	0	0	1	
07-01-2007	251	0	0	8.1	0	0	1	
08-01-2007	251	0	0	8.1	0	0	1	
09-01-2007	327	0	0	10.9	0	0	1	
10-01-2007	585	0	0	18.87	0	0	1	
L1-01-2007	838	0	0	27.93	0	0	1	
L2-01-2007	755	229	0	24.35	7.39	0	1	
01-01-2008	508	371	0	16.39	11.97	0	1	
02-01-2008	677	364	0	23.34	12.55	0	1	
03-01-2008	593	0	0	19.13	0	0	1	-
04-01-2008	840	379	0	28	12.63	0	1	-
05-01-2008	558	346	0	18	11.16	0	1	-
06-01-2008	671	384	0	22.37	12.8	0	1	-
07-01-2008	753	402	0	24.29	12.97	0	1	-
08-01-2008	839	363	0	27.06	11.71	0	1	-
09-01-2008	921		0	_	12.5	0	1	-
		375		30.7			_	-
10-01-2008	818	331	0	26.39	10.68	0	1	-
11-01-2008	753	337	0	25.1	11.23	0	1	-
12-01-2008	745	251	0	24.03	8.1	0	1	
01-01-2009	597	278	0	19.26	8.97	0	1	
02-01-2009	833	228	0	29.75	8.14	0	1	
03-01-2009	584	313	0	18.84	10.1	0	1	
04-01-2009	757	356	0	25.23	11.87	0	1	
05-01-2009	671	355	0	21.65	11.45	0	1	
06-01-2009	499	433	0	16.63	14.43	0	1	
07-01-2009	663	467	0	21.39	15.06	0	1	
08-01-2009	582	539	0	18.77	17.39	0	1	
09-01-2009	499	577	0	16.63	19.23	0	1	
10-01-2009	586	778	0	18.9	25.1	0	1	
11-01-2009	497	683	0	16.57	22.77	0	1	
12-01-2009	573	731	0	18.48	23.58	0	1	
01-01-2010	576	718	0	18.58	23.16	0	1	
02-01-2010	332	361	0	11.86	12.89	0	1	
03-01-2010	497	657	0	16.03	21.19	0	1	
04-01-2010	497	711	0	16.57	23.7	0	1	
05-01-2010	577	0	0	18.61	0	0	1	
06-01-2010	414	0	0	13.8	0	0	1	
07-01-2010	493	629	0	15.9	20.29	0	1	
08-01-2010	411	451	0	13.26	14.55	0	1	-
09-01-2010	498	507	0	16.6	16.9	0	1	-
10-01-2010	332	514	0	10.71	16.58	0	1	-
10-01-2010	416	488	0	13.87	16.27	0	1	
12-01-2010	329	474	0	10.61	15.29	0	1	-
		-						
01-01-2011	500	454	0	16.13	14.65	0	1	
02-01-2011	412	420	0	14.71	15	0	1	
03-01-2011	418	466	0	13.48	15.03	0	1	-
04-01-2011	332	481	0	11.07	16.03	0	1	1
05-01-2011	505	429	0	16.29	13.84	0	1	1
06-01-2011	416	427	0	13.87	14.23	0	1	
07-01-2011	333	287	0	10.74	9.26	0	1	

Page 8 of 10

WELL CARD DETAILS FOR: BRADLEY B UT S-9 - 3505135621

Copyright ©2018 by DrillingInfo, Inc. PO Box 5545 Austin, TX 78763 www.drillinginfo.com

	nginfo		Well Ca	ard Details			2018	-12-11
Date	Monthly Oil (bbl)	Monthly Gas (Mcf)	Monthly Water (bbl)	Avg Daily Oil (bbl)	Avg Daily Gas (Mcf)	Avg Daily Water (bbl)	Wells	Days
08-01-2011	333	359	0	10.74	11.58	0	1	
09-01-2011	329	417	0	10.97	13.9	0	1	
10-01-2011	494	476	0	15.94	15.35	0	1	
11-01-2011	332	348	0	11.07	11.6	0	1	
12-01-2011	411	330	0	13.26	10.65	0	1	
01-01-2012	415	389	0	13.39	12.55	0	1	
02-01-2012	418	353	0	14.41	12.17	0	1	
03-01-2012	332	387	0	10.71	12.48	0	1	
04-01-2012	414	402	0	13.8	13.4	0	1	
05-01-2012	332	443	0	10.71	14.29	0	1	
06-01-2012	418	458	0	13.93	15.27	0	1	
07-01-2012	341	445	0	11	14.35	0	1	
08-01-2012	337	380	0	10.87	12.26	0	1	
09-01-2012	326	355	0	10.87	11.83	0	1	
10-01-2012	419	442	0	13.52	14.26	0	1	
11-01-2012	246	420	0	8.2	14	0	1	
12-01-2012	297	385	0	9.58	12.42	0	1	
01-01-2013	485	196	0	15.65	6.32	0	1	
02-01-2013	168	257	0	6	9.18	0	1	
02-01-2013								
	416	438	0	13.42	14.13	0	1	
04-01-2013	418	440	0	13.93	14.67	0	1	
05-01-2013	323	458	0	10.42	14.77	0	1	
06-01-2013	84	475	0	2.8	15.83	0	1	ļ
07-01-2013	251	481	0	8.1	15.52	0	1	
08-01-2013	330	446	0	10.65	14.39	0	1	
09-01-2013	339	470	0	11.3	15.67	0	1	
10-01-2013	248	431	0	8	13.9	0	1	
11-01-2013	328	422	0	10.93	14.07	0	1	
12-01-2013	328	384	0	10.58	12.39	0	1	
01-01-2014	412	511	0	13.29	16.48	0	1	
02-01-2014	250	459	0	8.93	16.39	0	1	
03-01-2014	331	519	0	10.68	16.74	0	1	
04-01-2014	250	609	0	8.33	20.3	0	1	
05-01-2014	496	626	0	16	20.19	0	1	
06-01-2014	332	611	0	11.07	20.37	0	1	
07-01-2014	242	645	0	7.81	20.81	0	1	
08-01-2014	415	667	0	13.39	21.52	0	1	
09-01-2014	160	564	0	5.33	18.8	0	1	
10-01-2014	335	663	0	10.81	21.39	0	1	
11-01-2014	262	638	0	8.73	21.27	0	1	
12-01-2014	355	647	0	11.45	20.87	0	1	
01-01-2015	172	545	0	5.55	17.58	0	1	1
02-01-2015	355	541	0	12.68	19.32	0	1	1
03-01-2015	247	585	0	7.97	18.87	0	1	
04-01-2015	266	538	0	8.87	17.93	0	1	
05-01-2015	348	535	0	11.23	17.26	0	1	
06-01-2015	261	474	0	8.7	15.8	0	1	
07-01-2015	252	285	0	8.13	9.19	0	1	
08-01-2015	247	259	0	7.97	8.35	0	1	
09-01-2015	340	346	0	11.33	11.53	0	1	
	-							
10-01-2015	242	338	0	7.81	10.9	0	1	
11-01-2015	423	239	0	14.1	7.97	0	1	
12-01-2015	246	0	0	7.94	0	0	1	
01-01-2016	327	218	0	10.55	7.03	0	1	
02-01-2016	334	159	0	11.52	5.48	0	1	
03-01-2016	252	0	0	8.13	0	0	1	
04-01-2016	333	132	0	11.1	4.4	0	1	
05-01-2016	336	54	0	10.84	1.74	0	1	
06-01-2016	167	0	0	5.57	0	0	1	

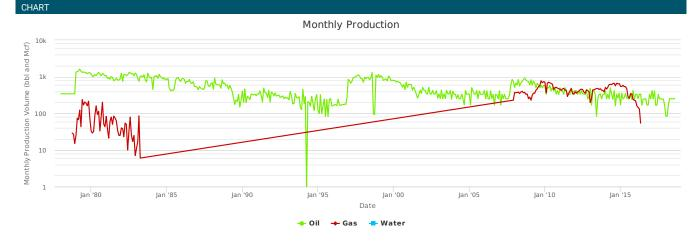
Page 9 of 10

WELL CARD DETAILS FOR: BRADLEY B UT S-9 - 3505135621

Copyright ©2018 by DrillingInfo, Inc. PO Box 5545 Austin, TX 78763 www.drillinginfo.com

	nginfo		Well Ca	ard Details			2018	-12-11
Date	Monthly Oil (bbl)	Monthly Gas (Mcf)	Monthly Water (bbl)	Avg Daily Oil (bbl)	Avg Daily Gas (Mcf)	Avg Daily Water (bbl)	Wells	Days
07-01-2016	243	0	0	7.84	0	0	1	
08-01-2016	246	0	0	7.94	0	0	1	
09-01-2016	252	0	0	8.4	0	0	1	
10-01-2016	168	0	0	5.42	0	0	1	
11-01-2016	169	0	0	5.63	0	0	1	
12-01-2016	332	0	0	10.71	0	0	1	
01-01-2017	253	0	0	8.16	0	0	1	
02-01-2017	421	0	0	15.04	0	0	1	
03-01-2017	249	0	0	8.03	0	0	1	
04-01-2017	407	0	0	13.57	0	0	1	
05-01-2017	165	0	0	5.32	0	0	1	
06-01-2017	169	0	0	5.63	0	0	1	
07-01-2017	329	0	0	10.61	0	0	1	
08-01-2017	249	0	0	8.03	0	0	1	
09-01-2017	250	0	0	8.33	0	0	1	
10-01-2017	245	0	0	7.9	0	0	1	
11-01-2017	246	0	0	8.2	0	0	1	
12-01-2017	167	0	0	5.39	0	0	1	
01-01-2018	83	0	0	2.68	0	0	1	
02-01-2018	84	0	0	3	0	0	1	
03-01-2018	165	0	0	5.32	0	0	1	
04-01-2018	251	0	0	8.37	0	0	1	
05-01-2018	253	0	0	8.16	0	0	1	
06-01-2018	245	0	0	8.17	0	0	1	
07-01-2018	253	0	0	8.16	0	0	1	
08-01-2018	252	0	0	8.13	0	0	1	

No production data available for this well.



No production time series data available for this well.

No production data available for this well.

	HISTORY	
HISTORY		
Effective Date	Operator	Activity
01-01-1978	MERIT ENERGY COMPANY	Production
05-20-1955	MERIT ENERGY	Completion
05-20-1955	MERIT ENERGY COMPANY	Production
02-12-1955	MERIT ENERGY	Spud

No history data available for this well.

Copyright ©2018 by DrillingInfo, Inc. PO Box 5545 Austin, TX 78763 www.drillinginfo.com No part of this document may be reproduced or transmitted in any form or by any means, electronic, mechanical, photocopying, recording, or otherwise, without prior written permission.

Page 10 of 10

"Data provided by and used with permission from Drillinginfo."

## WELL DATA CARD - S.E. BRADLEY A UNIT O-10

S.E. BRADLEY A UNIT O-10         API #:       3505135573       County:       GRADY (OK)       Township:       04N       Last Completion Date:       07-19-1955         Operator:       MERIT ENERGY       Lat, Lon:       34.8320049, - 97.6964869       Range:       05W       Wellbore Count:       1         Status:       ACTIVE       Field:       GOLDEN TREND       Q/Q:       S2 NE SW       Vellbore Count:       1         GL:       1068 ft       Section:       11       First Completion Date:       07-19-1955	🛱 drilling	info		Well Car	Well Card Details					
API #:3505135573County:GRADY (OK)Township:04NCompletion Date:07-19-1955Operator:MERIT ENERGYLat, Lon:34.8320049, - 97.6964869Range:05WWellbore Count:1Status:ACTIVEField:GOLDEN TRENDQ/Q:S2 NE SW1Completion Type:INJECTIONSurvey:Spud Date:05-14-1955-GL:1068 ftSection:11Completion Completion 07-19-195507-19-1955	<u> </u> S.E. B									
Operator:       MERITENERGY       Lat, Lon:       97.6964869       Range:       05W       Count:       1         Status:       ACTIVE       Field:       GOLDEN TREND       Q/Q:       S2 NE SW       Count:       1         Completion Type:       INJECTION       Survey:       Spud Date:       05-14-1955       6       1         GL:       1068 ft       Section:       11       Completion Completion 07-19-1955       07-19-1955       1	API #:	3505135573	County:	grady (ok)	Township:	04N	Completion	07-19-1955		
Completion Type:     INJECTION     Survey:     Spud Date:     05-14-1955       GL:     1068 ft     Section:     11     Completion     07-19-1955	Operator:	MERIT ENERGY	Lat, Lon:		Range:	05W		1		
Type:         NJECTION         Survey:         Spud Date:         05-14-1955           GL:         1068 ft         Section:         11         Completion         07-19-1955	Status:	ACTIVE	Field:	GOLDEN TREND	Q/Q:	S2 NE SW				
GL: 1068 ft Section: 11 Completion 07-19-1955		INJECTION	Survey:		Spud Date:	05-14-1955				
	GL:	1068 ft	Section:	11	Completion	07-19-1955				

### PERMITS

No permit data available for this well.

	WELLBORES										
API # 350513557300											
WELLBORE											
API #:	350513557300	Formation:	SPRINGER	True Vert. Depth:	Horizontal Length:	0 ft					
Trajectory:	U	Total Depth:	9850 ft	Lateral Length:	Elevation:	1068 ft					

#### WELLBORE TRAJECTORY

No trajectory data available for this well.

	WELL DESIGN											
CASING												
API #	Casing Type	Casing Size (in)	Top Depth (ft)	Bottom Depth (ft)	Hole Size (in)	Casing Weight (lb/ft)	Casing Grade	Slurry Volume (cu ft)	Cement Amount (sacks)	Cement Class	Cement Top (ft)	
35051355730000	SURFACE CASING	10.75	0	575		32.75	H-40		500			
35051355730000	PRODUCTION CASING	5.5		9793		17	J-55		325			
35051355730000	CASING	5.5		5092			J-55 N- 80 J-55		325			

No casing data available for this well.

LINER

No liner data available for this well.

#### TUBING

No tubing data available for this well.

WELL LOGS

LAS LOGS

No LAS logs available for this well.

RASTER LOGS										
Mnemonics	Log Date	Top (ft)	Bottom (ft)	KB (ft)	TD (ft)	Operator	Depth Registered			
NEU	12-05-1995				9687	OXY USA INC	No			
No raster logs availa	ble for this well.									

COMPLETION

API # 35051355730000 COMPLETION SUMMARY

WELL CARD DETAILS FOR: S.E. BRADLEY A UNIT 0-10 - 3505135573

Copyright ©2018 by DrillingInfo, Inc. PO Box 5545 Austin, TX 78763 www.drillinginfo.com No part of this document may be reproduced or transmitted in any form or by any means, electronic, mechanical, photocopying, recording, or otherwise, without prior written permission.

Page 1 of 3

## WELL DATA CARD - S.E. BRADLEY A UNIT O-10

🕅 drillingi	nfo		Well Car		2018-12-13		
API #:	35051355730000	Completion Date:	07-19-1955	Upper Perf:	9620 ft	Lower Perf:	9730 ft
TREATMENT .	IOB #1 - 35051355	5730000					
Source:	State Agency	Job Start Date:		Job End Date:	08-18-1998	Treatment Top:	9620 ft
Treatment Bottom:	9730 ft	Treatment Formation:	SPRINGER	Stage Count:		Total Proppant:	
Total Fluid:		Total Water:		Total Additive:		Max Treatment Rate:	
Max Treatment Pressure:		Frac Vendor:		Treatment Type:		Remarks:	Acid Type: NONE

#### TREATMENT DETAIL FOR JOB #1 - 35051355730000

No treatment detail data available for this treatment job.

No treatment job data available for this well.

No completion data available for this well.

FORMATIONS							
FORMATIONS							
Formation	Top (ft)						
SPRINGER	9652						

No formation data available for this well.

	WELL TESTS												
PRO	PRODUCTION												
Test Date	Hours Tested	GOR	Casing Pressure (psi)	Flowing Tubing Pressure (psi)	Initial Shut In Pressure (psi)	Choke Size	Oil/Liquid Gravity	Gas Gravity	Oil Volume (bbl)	Gas Volume (Mcf)	Water Volume (bbl)	Test Type	Production Method
												InitialPotentialTest	

No production test data available for this well.

#### DRILL STEM TESTS

No drill stem test data available for this well.

#### DRILL STEM TEST PIPE RECOVERY

No pipe recovery data data available for this well.

#### DRILL STEM TEST FLOW PERIODS

No flow period data available for this well.

#### PRODUCTION API # 35051355730000 SUMMARY Max Active Producing Cumulative Oil EUR: WELL 0 0 Entity: Wells: Gas: First Prod Peak Oil: Gas EUR: **Reservoir:** SPRINGER 0 Date: District: (N/A) Last Prod Date: Peak Gas: 0 **Oil Gatherer:** (N/A) S.E. BRADLEY A Months Lease: 0 Daily Oil: 0 Gas Gatherer: (N/A) UNIT Producing: Latest Well Daily Gas: 1 Cumulative Oil: 0 0 Count:

#### PRODUCTION

No production data available for this well.

#### CHART

No production time series data available for this well.

WELL CARD DETAILS FOR: S.E. BRADLEY A UNIT O-10 - 3505135573

Copyright ©2018 by DrillingInfo, Inc. PO Box 5545 Austin, TX 78763 www.drillinginfo.com

"Data provided by and used with permission from Drillinginfo."

## WELL DATA CARD - S.E. BRADLEY A UNIT O-10

### A drillinginfo

No production data available for this well.

Well Card Details

2018-12-13

	HISTORY								
HISTORY									
Effective Date	Operator	Activity							
07-19-1955	MERIT ENERGY	Completion							
07-19-1955	MERIT ENERGY COMPANY	Production							
05-14-1955	MERIT ENERGY	Spud							

No history data available for this well.

WELL CARD DETAILS FOR: S.E. BRADLEY A UNIT O-10 - 3505135573

Page 3 of 3

Copyright ©2018 by DrillingInfo, Inc. PO Box 5545 Austin, TX 78763 www.drillinginfo.com No part of this document may be reproduced or transmitted in any form or by any means, electronic, mechanical, photocopying, recording, or otherwise, without prior written permission.

### WELL DATA CARD - SE BRADLEY A UNIT (IDA THOMAS 2) Q-9 (1)

A drilling		NIT (IDA	Well Card THOMAS 2)				2018-12-13
API #:	3505135615	County:	GRADY (OK)	Township:	04N	Last Completion Date:	03-07-1955
Operator:	MERIT ENERGY	Lat, Lon:	34.8247876, - 97.701057	Range:	05W	Wellbore Count:	1
Status:	INACTIVE	Field:	GOLDEN TREND	Q/Q:	C NW NW		
Completion Type:	INJECTION	Survey:		Spud Date:	12-11-1954		
GL:	1052 ft	Section:	14	First Completion Date:	03-07-1955		
		·				•	

PERMITS

No permit data available for this well.

			WELL	BORES			
API # 35051	3561500						
WELLBORE							
API #:	350513561500	Formation:	SPRINGER	True Vert. Depth:	10193 ft	Horizontal Length:	
Trajectory:	V	Total Depth:	10193 ft	Lateral Length:		Elevation:	1052 ft

#### WELLBORE TRAJECTORY

No trajectory data available for this well.

				۷	VELL D	ESIGN					
CASING											
API #	Casing Type	Casing Size (in)	Top Depth (ft)	Bottom Depth (ft)	Hole Size (in)	Casing Weight (lb/ft)	Casing Grade	Slurry Volume (cu ft)	Cement Amount (sacks)	Cement Class	Cement Top (ft)
35051356150000	SURFACE CASING	10.75	0	584		32.75			450		
35051356150000	PRODUCTION CASING	5.5		10181					650		

No casing data available for this well.

### LINER

No liner data available for this well.

#### TUBING

No tubing data available for this well.

WELL LOGS

#### LAS LOGS

No LAS logs available for this well.

#### RASTER LOGS

No raster logs available for this well.

COMPLETION

API # 35051356150000
COMPLETION SUMMARY

Page 1 of 2

Copyright ©2018 by DrillingInfo, Inc. PO Box 5545 Austin, TX 78763 www.drillinginfo.com No part of this document may be reproduced or transmitted in any form or by any means, electronic, mechanical, photocopying, recording, or otherwise, without prior written permission.

### WELL DATA CARD - SE BRADLEY A UNIT (IDA THOMAS 2) Q-9 (1)

a come to de	And Andrew Street of F						
🕅 drilling	info		Well Car	d Details			2018-12-13
API #:	3505135615000	OCOMPLETION	03-07-1955	Upper Perf:	9252 ft	Lower Perf:	9366 ft
No treatment jo	b data available for	this well.					
No completion of	data available for th	is well.					
			FORM	ATIONS			
FORMATION	S						
Formation				Тор (	ft)		
SPRINGER				9252			
No formation da	ata available for this	well.					
			WELL	. TESTS			
PRODUCTIO	N						
No production t	est data available fo	or this well.					
DRILL STEM	TESTS						
No drill stem tes	st data available for	this well.					
DRILL STEM	TEST PIPE RECO	VERY					
No pipe recover	ry data data availabi	e for this well.					
DRILL STEM	TEST FLOW PER	IODS					
No flow period d	lata available for thi	is well.					
			PROD	UCTION			
API # 3505	1356150000						
SUMMARY							
Producing Entity:	WELL	Max Active Wells:	0	Cumulative Gas:	0	Oil EUR:	
Reservoir:	SPRINGER	First Prod Date:		Peak Oil:	0	Gas EUR:	
District:	(N/A)	Last Prod Date:		Peak Gas:	0	Oil Gatherer:	(N/A)
	SE BRADLEY A	Months	0		0	Cons Conthermore	

0

0

Gas Gatherer: (N/A)

Daily Oil:

Daily Gas:

CHART No production time series data available for this well. No production data available for this well.

**Producing:** 

Cumulative Oil: 0

0

	HISTORY	
HISTORY		
Effective Date	Operator	Activity
03-07-1955	MERIT ENERGY	Completion
03-07-1955	MERIT ENERGY COMPANY	Production
12-11-1954	MERIT ENERGY	Spud

No history data available for this well.

UNIT (IDA

1

No production data available for this well.

THOMAS 2)

Lease:

Count:

Latest Well

PRODUCTION

WELL CARD DETAILS FOR: SE BRADLEY A UNIT (IDA THOMAS 2) Q-9 - 3505135615

Page 2 of 2

"Data provided by and used with permission from Drillinginfo."

Copyright ©2018 by DrillingInfo, Inc. PO Box 5545 Austin, TX 78763 www.drillinginfo.com

	-				Vell Car	rd Detail	S				2018-12-1
SE BRA	ADLEY B U	I (IDA	HOMAS	51) R9							
PI #:	350513561	.6	County:	GRAD'	Y (OK)	Township:	04	Ν	Last Completion Date:	07-17-19	954
perator:	MERIT ENER		Lat, Lon:		1383, -97.7002	-	05		Wellbore Count:	1	
itatus: Completion Type	TA GAS		Field: Survey:	GOLDI	EN TREND	Q/Q: Spud Date:		SW4 NW4 -07-1954			
GL:	1068 ft		Section:	14		First Comple	tion				
	1068 IC			14		Date:	07	-17-1954			
					PE	RMITS					
PERMIT # 070	)54008										
GENERAL				SE BR	ADLEY B UT (ID	Address: und					
perator:	MERIT ENER	(GY	ease Name:	THOM		13727 NOEL R DALLAS, TX 75			Filing Purpose:	Recomp	lete
D:	10477 ft		Received:			Issued:	07-	-05-1994	RRC Lease ID #:	0	
hone:	972-628-15		Гуре:	V							
SURFACE LOCA	TION & ACREA		Section:	14		Survey:			County:	GRADY	
lock:			Abstract:			our rey.			county	GIVIDI	
FIELD											
ield Name:	GOLDEN TR	END	Permit Type:	GAS							
o permit data ava	ilable for this we	<i>".</i>									
					WEL	LBORES					
API # 3505135	561600										
WELLBORE	350513561	.600	ormation:	SPRIN	GER	True Vert. De	epth:		Horizontal Lengt	<b>h:</b> 0 ft	
rajectory:	U		Fotal Depth:	10477	/ ft	Lateral Leng			Elevation:	1068 ft	
CASING					WELL	DESIGN					
	Casing Type	Casing Size (in)	Top Depth (ft)	Bottom Depth (ft)	Hole Size	DESIGN Casing Weight (lb/ft)	Casing Grade	Slurry Volume (cu ft)	Cement Amount (sacks)	Cement Class	Cement Top (ft)
PI #	Casing Type SURFACE CASING				Hole Size (in)	Casing Weight					
<b>PI #</b>	SURFACE CASING PRODUCTION	Size (in)		Depth (ft)	Hole Size (in)	Casing Weight (lb/ft)	Grade		(sacks)		
PI # 5051356160000 5051356160000	SURFACE CASING PRODUCTION CASING	<b>Size (in)</b> 10.75 7	Depth (ft)	Depth (ft) 523	Hole Size (in)	Casing Weight (lb/ft)	Grade H-40		(sacks) 500		
PI # 5051356160000 5051356160000 o casing data ava	SURFACE CASING PRODUCTION CASING	<b>Size (in)</b> 10.75 7	Depth (ft)	Depth (ft) 523	Hole Size (in)	Casing Weight (lb/ft)	Grade H-40		(sacks) 500		
PI # 5051356160000 5051356160000 o casing data ava LINER	SURFACE CASING PRODUCTION CASING	<b>Size (in)</b> 10.75 7	Depth (ft)	Depth (ft) 523	Hole Size (in)	Casing Weight (lb/ft)	Grade H-40		(sacks) 500		
PI # 5051356160000 5051356160000 o casing data ava LINER o liner data availa	SURFACE CASING PRODUCTION CASING	<b>Size (in)</b> 10.75 7	Depth (ft)	Depth (ft) 523	Hole Size (in)	Casing Weight (lb/ft)	Grade H-40		(sacks) 500		
PI # 5051356160000 5051356160000 o casing data ava LINER o liner data availa TUBING	SURFACE CASING PRODUCTION CASING iilable for this well.	Size (īn)           10.75           7           ""	Depth (ft)	Depth (ft) 523	Hole Size (in)	Casing Weight (lb/ft) 32.75	Grade H-40		(sacks) 500		
PI # 5051356160000 5051356160000 o casing data ava LINER o liner data availa TUBING o tubing data ava	SURFACE CASING PRODUCTION CASING iilable for this well.	Size (īn)           10.75           7           ""	Depth (ft)	Depth (ft) 523	Hole Size (in)	Casing Weight (lb/ft)	Grade H-40		(sacks) 500		
CASING API # 35051356160000 a casing data ava LINER a liner data availa TUBING o tubing data ava LAS LOGS	SURFACE CASING PRODUCTION CASING Dilable for this well.	Size (īn)           10.75           7           ""	Depth (ft)	Depth (ft) 523	Hole Size (in)	Casing Weight (lb/ft) 32.75	Grade H-40		(sacks) 500		
PI # 5051356160000 5051356160000 o casing data ava LINER o liner data availa TUBING o tubing data ava LAS LOGS o LAS LOGS availab	SURFACE CASING PRODUCTION CASING Dilable for this well.	Size (īn)           10.75           7           ""	Depth (ft)	Depth (ft) 523	Hole Size (in)	Casing Weight (lb/ft) 32.75	Grade H-40		(sacks) 500		
NPI # 5051356160000 15051356160000 15051356160000 15051356160000 15051356160000 15051356160000 15051356160000 15051356160000 15051356160000 15051356160000 15051356160000 15051356160000 15051356160000 15051356160000 15051356160000 15051356160000 15051356160000 15051356160000 15051356160000 15051356160000 15051356160000 15051356160000 15051356160000 15051356160000 15051356160000 15051356160000 15051356160000 15051356160000 15051356160000 15051356160000 15051356160000 15051356160000 15051356160000 100500 100500 100500 100500 100500 100500 100500 100500 100500 100500 100500 100500 100500 100500 100500 100500 100500 100500 100500 100500 100500 100500 100500 100500 100500 100500 100500 100500 100500 100500 100500 100500 100500 100500 100500 100500 100500 100500 100500 100500 100500 100500 100500 100500 100500 100500 100500 100500 100500 100500 100500 100500 100500 100500 100500 100500 100500 100500 100500 100500 100500 100500 100500 100500 100500 100500 100500 100500 100500 100500 100500 100500 100500 100500 100500 100500 100500 100500 100500 100500 100500 100500 100500 100500 100500 100500 100500 100500 100500 100500 100500 100500 100500 100500 100500 100500 100500 100500 100500 100500 100500 100500 100500 100500 100500 100500 100500 100500 100500 100500 100500 100500 100500 100500 100500 100500 100500 100500 100500 100500 100500 100500 100500 100500 100500 100500 100500 100500 100500 100500 100500 100500 100500 100500 100500 100500 100500 100500 100500 100500 100500 100500 100500 100500 100500 100500 100500 100500 100500 100500 100500 100500 100500 100500 100500 100500 100500 100500 100500 100500 100500 100500 100500 100500 100500 100500 100500 100500 100500 100500 100500 100500 100500 100500 100500 100500 100500 100500 100500 100500 100500 100500 100500 100500 100500 100500 100500 100500 100500	SURFACE CASING PRODUCTION CASING illable for this well. illable for this well.	Size (în)           10.75           7           ""	Depth (ft)	Depth (ft) 523	Hole Size (in)	Casing Weight (lb/ft) 32.75	Grade H-40		(sacks) 500		
API # 5051356160000 5051356160000 o casing data ava LINER o liner data avalia TUBING o tubing data ava LAS LOGS o LAS LOGS o LAS logs availab RASTER LOGS	SURFACE CASING PRODUCTION CASING illable for this well. illable for this well.	Size (în)           10.75           7           ""	Depth (ft)	Depth (ft) 523	Hole Size (in)         Image: Image of the second	Casing Weight (Ib/ft) 32.75	Grade H-40		(sacks) 500		
API # 5051356160000 5051356160000 o casing data ava LINER o liner data avalia TUBING o tubing data ava LAS LOGS o LAS LOGS o LAS logs availab RASTER LOGS	SURFACE CASING PRODUCTION CASING hilable for this well. hilable for this well.	Size (în)           10.75           7           ""	Depth (ft)	Depth (ft) 523	Hole Size (in)         Image: Image of the second	Casing Weight (lb/ft) 32.75	Grade H-40		(sacks) 500		
API # 15051356160000 15051356160000 15051356160000 150 casing data ava LINER 10 liner data availa TUBING 10 tubing data ava LAS LOGS 10 LAS LOGS 10 LAS logs availab RASTER LOGS 10 raster logs avail	SURFACE CASING PRODUCTION CASING iilable for this well. iilable for this well. iilable for this well.	Size (în)           10.75           7           ""	Depth (ft)	Depth (ft) 523	Hole Size (in)         Image: Image of the second	Casing Weight (Ib/ft) 32.75	Grade H-40		(sacks) 500		
IPI #         5051356160000         5051356160000         5051356160000         5051356160000         50 casing data ava         LINER         50 liner data avalla         TUBING         50 LAS LOGS         50 LAS logs availab         RASTER LOGS         50 raster logs avail         API # 3505133         COMPLETION S	SURFACE CASING PRODUCTION CASING iilable for this well. iilable for this well. iilable for this well.	Size (īn)           10.75           7           ""	Depth (ft)	Depth (ft)           523           10464	Hole Size (in) WEL	Casing Weight (Ib/ft) 32.75	Grade H-40 N-80, J-55		(sacks) 500		Top (ft)
NPI # 5051356160000 5051356160000 b casing data ava LINER b liner data availa TUBING b tubing data ava LAS LOGS b LAS LOGS b LAS logs availab RASTER LOGS b raster logs availab COMPLETION S RPI #: TREATMENT JC	SURFACE CASING PRODUCTION CASING initable for this well initable for this well initable for this well initable for this well initable for this well Sole for this well Sole for this sole SUMMARY 350513561 DB #1 - 350513	<pre>size (în) 10.75 7 7</pre>	Depth (ft)         0         0         0         0         0         0         0         0         0         0         0         0         0         0         0         0         0         0         0         0         0         0         0         0         0         0         0         0         0         0         0         0         0         0         0         0         0         0         0         0         0         0         0         0         0         0         0         0         0         0         0         0         0         0         0      0	Depth (ft)           523           10464	Hole Size (in) WEL	Casing Weight (Ib/ft) 32.75 32.75 L LOGS PLETION Upper Perf:	Grade H-40 N-80, J-55 933	( <b>cu ft</b> )	(sacks) 500 600 	Class	Top (ft)
PI # 5051356160000 5051356160000 c casing data ava LINER c liner data availa TUBING c tubing data ava LAS LOGS c LAS LOGS c LAS logs availab RASTER LOGS c raster logs avail API # 3505138 COMPLETION S PI #: TREATMENT JC ource:	SURFACE CASING PRODUCTION CASING initable for this well. initable for this well.	Size (în)  10.75  7  7	Depth (ft)         0         0         0         0         0         0         0         0         0         0         0         0         0         0         0         0         0         0         0         0         0         0         0         0         0         0         0         0         0         0         0         0         0         0         0         0         0         0         0         0         0         0         0         0         0         0         0         0         0         0         0         0         0         0         0      0	Depth (ft)           523           10464           10464	Hole Size (in) WEL WEL	Casing Weight (Ib/ft) 32.75 32.75 L LOGS PLETION Upper Perf: Job End Date	Grade H-40 N-80, J-55 93: 93:	(cu ft)	(sacks) 500 600 	Class	Top (ft)
NPI # 5051356160000 5051356160000 o casing data ava LINER o liner data availa TUBING o tubing data ava LAS LOGS o LAS logs availab RASTER LOGS o raster logs avail API # 3505133	SURFACE CASING PRODUCTION CASING initable for this well. initable for this well.	Size (în)  10.75  7  7	Depth (ft)         0         0         0         0         0         0         0         0         0         0         0         0         0         0         0         0         0         0         0         0         0         0         0         0         0         0         0         0         0         0         0         0         0         0         0         0         0         0         0         0         0         0         0         0         0         0         0         0         0         0         0         0         0         0         0      0	Depth (ft)           523           10464	Hole Size (in) WEL WEL	Casing Weight (Ib/ft) 32.75 32.75 L LOGS PLETION Upper Perf:	Grade H-40 N-80, J-55 93: 93:	( <b>cu ft</b> )	(sacks) 500 600 	Class	Top (ft)

Copyright ©2018 by DrillingInfo, Inc. PO Box 5545 Austin, TX 78763 www.drillinginfo.com

Åd	rillin	ain	fo													
Max Tr	reatmen				Frac Vendor:		we	ll Ca	rd Deta				Remarks:		2018	3-12-13
Pressu										,pei			noniaritor			
					51356160000											
			available for ailable for thi		tment job.											
			able for this w													
								FOR	MATIONS							
FORM	IATIONS	;														
Forma										Top (f	t)					
SPRING			ble for this we							9355						
No Iom		a avallal	one for this we						L TESTS							
	UCTION	1						VVEL	LIESIS							
Test	Hours		Casing	Flow	ving Tubing	Initial	Shut In	Choke	Oil/Liquid	Gas	Oil	Gas	Water		Pro	oduction
Date	Tested	GOR	Pressure (psi)		ssure (psi)		ıre (psi)	Size	Gravity	Gravity	Volume (bbl)	Volume (Mcf)	Volume (bbl)	Test Type		thod
						İ								InitialPotentialT	est	
No prod	luction te	st data	available for t	his well.												
DRILL	STEM	TESTS														
			ailable for thi													
			IPE RECOVE													
	-		ta available fo		ell.											
NO NOW	perioù da	ild dVdill	able for this w	ien.				DDO	DUOTION							
	405051	25616	0000	_	_	_	_	PRO	DUCTION	_	_	_	_	_	_	
SUMN	# 35051	30010	0000	_		_				_					_	
	cing Enti	ty:	WELL		Max Active W	ells:	1		Cumulati	ve Gas:	8493		Oil EUR:			
Reserv	voir:	:	SPRINGER		First Prod Da	te:	01-01-1978	3	Peak Oil:		24		Gas EUR:			
Distric	t:		(N/A)		Last Prod Da	te:	12-01-1990	)	Peak Gas	:	122		Oil Gathere			0.1
Lease	:		SE BRADLEY B THOMAS 1)	UT (IDA	Months Prod	ucing:	156		Daily Oil:				Gas Gathe		NMOBIL ( ORATION	
Latest	Well Co	unt:	1		Cumulative O	il:	288		Daily Gas	:						
	UCTION															
Date 01-01-1		4onthly	Oil (bbl)	Month 0	ly Gas (Mcf)	Month 0	nly Water (	obl)	Avg Daily Oi	(bbl)	Avg Daily	Gas (Mcf)	Avg Daily V	Vater (bbl)	Wells	Days 0
01-01-1		:4		0		0			0		0		0		1	0
03-01-1		4		0		0			0		0		0		1	0
04-01-1	1978 2	4		0		0			0		0		0		1	0
05-01-1		4		0		0			0		0		0		1	0
06-01-1		:4 :4		0		0			0		0		0		1	0
08-01-1		.4 !4		0		0			0		0		0		1	0
09-01-1		4		0		0			0		0		0		1	0
10-01-1		4		107		0			0		3		0		1	0
11-01-1		24		90		0			0		3		0		1	0
12-01-1		24		88 74		0			0		2		0		1	0
02-01-1				81		0			0		2		0		1	0
03-01-1		)		101		0			0		3		0		1	0
04-01-1				92		0			0		3		0		1	0
05-01-1				78		0			0		2		0		1	0
06-01-1				65 67		0			0		2		0		1	0
07-01-1				64		0			0		2		0		1	0
09-01-1				61		0			0		2		0		1	0
											-				-	
10-01-1				61 73		0			0		1		0		1	0

WELL CARD DETAILS FOR: SE BRADLEY B UT (IDA THOMAS 1) R9 - 3505135616

Page 2 of 5

Copyright ©2018 by DrillingInfo, Inc. PO Box 5545 Austin, TX 78763 www.drillinginfo.com

	nginfo			ard Details				-12-1
Date	Monthly Oil (bbl)	Monthly Gas (Mcf)	Monthly Water (bbl)	Avg Daily Oil (bbl)	Avg Daily Gas (Mcf)	Avg Daily Water (bbl)	Wells	Day
2-01-1979	0	72	0	0	2	0	1	0
1-01-1980	0	61	0	0	1	0	1	0
2-01-1980	0	52	0	0	1	0	1	0
3-01-1980	0	47	0	0	1	0	1	0
4-01-1980	0	45	0	0	1	0	1	0
5-01-1980	0	59	0	0	1	0	1	0
06-01-1980	0	58	0	0	1	0	1	0
07-01-1980	0	60	0	0	1	0	1	0
08-01-1980	0	66	0	0	2	0	1	0
09-01-1980	0	70	0	0	2	0	1	0
10-01-1980	0	74	0	0	2	0	1	0
11-01-1980	0	68	0	0	2	0	1	0
12-01-1980	0	76	0	0	2	0	1	0
01-01-1981	0	67	0	0	2	0	1	0
02-01-1981	0	62	0	0	2	0	1	0
)3-01-1981	0	67	0	0	2	0	1	0
04-01-1981	0	82	0	0	2	0	1	0
)5-01-1981	0	83	0	0	2	0	1	0
06-01-1981	0	77	0	0	2	0	1	0
		-					_	
07-01-1981	0	82	0	0	2	0	1	0
08-01-1981	0	71	0	0	2	0	1	0
09-01-1981	0	82	0	0	2	0	1	0
10-01-1981	0	80	0	0	2	0	1	0
1-01-1981	0	68	0	0	2	0	1	0
12-01-1981	0	79	0	0	2	0	1	0
01-01-1982	0	77	0	0	2	0	1	0
02-01-1982	0	79	0	0	2	0	1	0
03-01-1982	0	118	0	0	3	0	1	0
04-01-1982	0	98	0	0	3	0	1	0
05-01-1982	0	122	0	0	3	0	1	0
06-01-1982	0	118	0	0	3	0	1	0
07-01-1982	0	119	0	0	3	0	1	0
08-01-1982	0	118	0	0	3	0	1	0
09-01-1982	0	104	0	0	3	0	1	0
10-01-1982	0	115	0	0	3	0	1	0
		-					_	
11-01-1982	0	91	0	0	3	0	1	0
12-01-1982	0	94	0	0	3	0	1	0
01-01-1983	0	105	0	0	3	0	1	0
02-01-1983	0	89	0	0	3	0	1	0
03-01-1983	0	97	0	0	3	0	1	0
04-01-1983	0	36	0	0	1	0	1	0
05-01-1983	0	77	0	0	2	0	1	0
06-01-1983	0	101	0	0	3	0	1	0
07-01-1983	0	93	0	0	3	0	1	0
08-01-1983	0	99	0	0	3	0	1	0
09-01-1983	0	88	0	0	2	0	1	0
10-01-1983	0	74	0	0	2	0	1	0
1-01-1983	0	59	0	0	1	0	1	0
12-01-1983	0	62	0	0	2	0	1	0
)1-01-1984	0	39	0	0	1	0	1	0
)2-01-1984	0	35	0	0	1	0	1	0
		-					_	-
3-01-1984	0	59	0	0	1	0	1	0
4-01-1984	0	73	0	0	2	0	1	0
05-01-1984	0	67	0	0	2	0	1	0
06-01-1984	0	65	0	0	2	0	1	0
07-01-1984	0	74	0	0	2	0	1	0
08-01-1984	0	70	0	0	2	0	1	0
9-01-1984	0	72	0	0	2	0	1	0
	0	68	0	0	2	0	1	0

Copyright ©2018 by DrillingInfo, Inc. PO Box 5545 Austin, TX 78763 www.drillinginfo.com

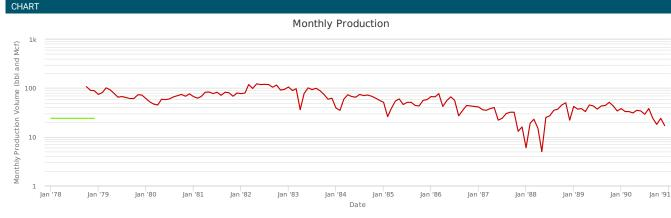
	nginfo	Mar. 1941		ard Details	A	A		-12-:
Date	Monthly Oil (bbl)	Monthly Gas (Mcf)	Monthly Water (bbl)	Avg Daily Oil (bbl)	Avg Daily Gas (Mcf)	Avg Daily Water (bbl)	Wells	Day
11-01-1984	0	62	0	0	2	0	1	0
2-01-1984	0	56	0	0	1	0	1	0
1-01-1985	0	51	0	0	1	0	1	0
02-01-1985	0	26	0	0	0	0	1	0
)3-01-1985	0	38	0	0	1	0	1	0
04-01-1985	0	54	0	0	1	0	1	0
05-01-1985	0	60	0	0	1	0	1	0
06-01-1985	0	46	0	0	1	0	1	0
07-01-1985	0	51	0	0	1	0	1	0
08-01-1985	0	51	0	0	1	0	1	0
09-01-1985	0	44	0	0	1	0	1	0
0-01-1985	0	43	0	0	1	0	1	0
1-01-1985	0	56	0	0	1	0	1	0
2-01-1985	0	58	0	0	1	0	1	0
			-			-	_	0
01-01-1986	0	67	0	0	2	0	1	-
2-01-1986	0	66	0	0	2	0	1	0
3-01-1986	0	77	0	0	2	0	1	0
4-01-1986	0	42	0	0	1	0	1	0
5-01-1986	0	55	0	0	1	0	1	0
6-01-1986	0	66	0	0	2	0	1	0
7-01-1986	0	56	0	0	1	0	1	0
8-01-1986	0	27	0	0	0	0	1	0
9-01-1986	0	35	0	0	1	0	1	0
0-01-1986	0	44	0	0	1	0	1	0
1-01-1986	0	43	0	0	1	0	1	0
2-01-1986	0	42	0	0	1	0	1	0
1-01-1987	0	41	0	0	1	0	1	0
2-01-1987	0	36	0	0	1	0	1	0
3-01-1987	0	35	0	0	1	0	1	0
04-01-1987	0	38	0	0	1	0	1	0
)5-01-1987	0	40	0	0	1	0	1	0
							_	
06-01-1987	0	22	0	0	0	0	1	0
07-01-1987	0	24	0	0	0	0	1	0
8-01-1987	0	30	0	0	0	0	1	0
9-01-1987	0	32	0	0	1	0	1	0
0-01-1987	0	32	0	0	1	0	1	0
1-01-1987	0	13	0	0	0	0	1	0
2-01-1987	0	16	0	0	0	0	1	0
1-01-1988	0	6	0	0	0	0	1	0
2-01-1988	0	19	0	0	0	0	1	0
)3-01-1988	0	23	0	0	0	0	1	0
4-01-1988	0	15	0	0	0	0	1	0
)5-01-1988	0	5	0	0	0	0	1	0
6-01-1988	0	25	0	0	0	0	1	0
7-01-1988	0	27	0	0	0	0	1	0
8-01-1988	0	35	0	0	1	0	1	0
9-01-1988	0	37	0	0	1	0	_	-
							1	0
.0-01-1988	0	45	0	0	1	0	1	0
1-01-1988	0	50	0	0	1	0	1	0
2-01-1988	0	22	0	0	0	0	1	0
1-01-1989	0	42	0	0	1	0	1	0
2-01-1989	0	37	0	0	1	0	1	0
3-01-1989	0	38	0	0	1	0	1	0
4-01-1989	0	33	0	0	1	0	1	0
5-01-1989	0	45	0	0	1	0	1	0
06-01-1989	0	43	0	0	1	0	1	0
7-01-1989	0	37	0	0	1	0	1	0
8-01-1989	0	43	0	0	1	0	1	0
9-01-1989	0	44	0	0	1	0	1	0
> 01-1303	1	1	1 .	1 .	1 *	1 .	1 *	10

Copyright ©2018 by DrillingInfo, Inc. PO Box 5545 Austin, TX 78763 www.drillinginfo.com

## WELL DATA CARD - SE BRADLEY B UT (IDA THOMAS 1) R9

drilli	drillinginfo Well Card Details 2018-12-13									
Date	Monthly Oil (bbl)	Monthly Gas (Mcf)	Monthly Water (bbl)	Avg Daily Oil (bbl)	Avg Daily Gas (Mcf)	Avg Daily Water (bbl)	Wells	Days		
10-01-1989	0	51	0	0	1	0	1	0		
11-01-1989	0	43	0	0	1	0	1	0		
12-01-1989	0	34	0	0	1	0	1	0		
01-01-1990	0	38	0	0	1	0	1	0		
02-01-1990	0	33	0	0	1	0	1	0		
03-01-1990	0	33	0	0	1	0	1	0		
04-01-1990	0	31	0	0	1	0	1	0		
05-01-1990	0	35	0	0	1	0	1	0		
06-01-1990	0	34	0	0	1	0	1	0		
07-01-1990	0	29	0	0	0	0	1	0		
08-01-1990	0	38	0	0	1	0	1	0		
09-01-1990	0	24	0	0	0	0	1	0		
10-01-1990	0	18	0	0	0	0	1	0		
11-01-1990	0	24	0	0	0	0	1	0		
12-01-1990	0	17	0	0	0	0	1	0		

No production data available for this well.





No production time series data available for this well.

No production data available for this well.

	HISTORY							
HISTORY	HISTORY							
Effective Date	Operator	Activity						
07-05-1994	MERIT ENERGY	Permit						
01-01-1978	MERIT ENERGY COMPANY	Production						
07-17-1954	MERIT ENERGY	Completion						
07-17-1954	MERIT ENERGY COMPANY	Production						
04-07-1954	MERIT ENERGY	Spud						

No history data available for this well.

Page 5 of 5

Copyright ©2018 by DrillingInfo, Inc. PO Box 5545 Austin, TX 78763 www.drillinginfo.com No part of this document may be reproduced or transmitted in any form or by any means, electronic, mechanical, photocopying, recording, or otherwise, without prior written permission.

drillingi			Well Car	d Details			2018-12-
SPIES 1	H-11X						
I #:	3505124218	County:	GRADY (OK)	Township:	04N	Last Completion Date:	01-19-2018
perator:	NEWFIELD EXPL	Lat, Lon:	34.8372996, - 97.6895975	Range:	05W	Wellbore Count:	1
atus:	ACTIVE	Field:	GOLDEN TREND	Q/Q:	NW SE NE		
ompletion Type:	GAS	Survey:		Spud Date:	11-21-2017		
L:	1042 ft	Section:	11	First Completion Date:	01-19-2018		
			PE	RMITS			
ERMIT # TEMF	24218A						
ENERAL	NEWFIELD	Lease Name:	SPIES	Address: CINDY HAW 24 WATERWAY AVE ST		Filing Purpose:	Amended
):	22167 ft	Received:	11-09-2010	THE WOODLANDS, TX		RRC Lease ID #:	0
none:	281-674-2521	Type:	Н	135000.	11-05-2017	RRC Lease ID #.	0
URFACE LOCATI							
istrict:		Section:	11	Survey:		County:	GRADY
ock:		Abstract:					
IELD							
eld Name:	GOLDEN TREND	Permit Type:	GAS				
PERMIT # TEMP	P582763853						
GENERAL							
perator:	NEWFIELD	Lease Name:	SPIES	Address: CINDY HAW 24 WATERWAY AVE ST THE WOODLANDS, TX	TE 900	Filing Purpose:	NewDrill
D:	22167 ft	Received:	11-09-2017	Issued:	11-09-2017	RRC Lease ID #:	0
none:	281-674-2521	Туре:	Н				
URFACE LOCATI	ON & ACREAGE						
strict: ock:		Section: Abstract:	11	Survey:		County:	GRADY
IELD eld Name:	GOLDEN TREND	Permit Type:	GAS				
permit data availa.	ble for this well.						
			WELI	BORES			
API # 35051242	1800						
VELLBORE							
PI #:	350512421800	Formation:	WOODFORD	True Vert. Depth:	12147.17 ft	Horizontal Length:	8093.75 ft
ajectory:	н	Total Depth:	20977 ft	Lateral Length:	8732 ft	Elevation:	1042 ft
VELLBORE TRAJ							
0k	ance from well head						
2.5k							
5k							
E 5k							
5k 7.5k							

No trajectory data available for this well.

WELL CARD DETAILS FOR: SPIES 1H-11X - 3505124218

Page 1 of 5

Copyright ©2018 by DrillingInfo, Inc. PO Box 5545 Austin, TX 78763 www.drillinginfo.com No part of this document may be reproduced or transmitted in any form or by any means, electronic, mechanical, photocopying, recording, or otherwise, without prior written permission.

drilling	,				Card Det	ails					201	8-12-11
				V	VELL DESIGN							
CASING		Casing	Top Botton	n Hole S	ize Casing Wei	ght Casi	ing Slurry V	/olume C	ement Amou	nt Ceme	nt Ce	ment
NPI #	Casing Ty	Size (in)	Depth (ft) Depth		(lb/ft)	Grad			sacks)	Class		p (ft)
5051242180000	SURFACE CASING	9.625	0 1510		36	J55		6	05			
5051242180000	PRODUCTIC CASING	DN 5.5	1989 20987		20	P110		3	254		198	39
o casing data ava	' ilable for thi	is well.			·		·	,				
LINER												ļ
o liner data availa	ble for this	well.										
TUBING												
o tubing data ava	ilable for thi	is well.										
401.000					WELL LOGS							
LAS LOGS o LAS logs availab	le for this w	ell.										
RASTER LOGS												ſ
o raster logs avai	lable for this	well.										
				C	OMPLETION							
API # 3505124	42180000	)										
COMPLETION S						_	1001-1				033.6	
API #:		242180000	Completion Date:	01-19-2018	Upper P	erf:	12210 ft		Lower Perf:	20	877 ft	
TREATMENT J			Job Start Date:	12-30-2017	Job End I	Date:	01-13-2018		Treatment To	)D:		
reatment Botto		-	Treatment		Stage Co				Total Proppa		485597 lb	s
otal Fluid:			Formation: Total Water:	340003 bbl	Total Ad		603662 lbs		 Max Treatme			
lax Treatment				UNIVERSAL PRE	COURT				Rate:			
Pressure:			Frac Vendor:	PUMPING	<sup>SSURE</sup> Treatme	nt Type:	LINEAR GEL H	iC	Remarks:			
TREATMENT D	ETAIL FOR	JOB #1 - 3505	1242180000					1			1	
							Material			<b>B</b>	1	
\PI #	Source	Purpose	Material Name	Trade Name	Material Amount	Material Unit	Mass Concentation (%)	Supplier Name	Proppant Type	Proppant Mesh Size	Sand Quality	Cemer Class
	Addition	Purpose	Material Name		Amount		Concentation	Supplier Name UNIVERSA PRESSURE PUMPING	Type	Mesh		
5051242180000	Additive Summary			Name	Amount 45049.92001	Unit	Concentation (%)	Name UNIVERSA PRESSURE	Type L	Mesh		Cemer Class
5051242180000	Additive Summary Additive Summary	ACIDS	Hydrochloric acid	PTLMP115	Amount 45049.92001	Unit	Concentation (%) 0.03	Name UNIVERSA PRESSURE PUMPING UNIVERSA PRESSURE	Type L L L L	Mesh		
5051242180000 5051242180000 5051242180000	Additive Summary Additive Summary Additive Summary	ACIDS	Hydrochloric acid	PTLMP115 PTLMP115	Amount           45049.92001           202724.64003           119239052.1	Unit Ibs Ibs	Concentation           (%)           0.03           0.15	Name UNIVERSA PRESSURE PUMPING UNIVERSA PRESSURE PUMPING UNIVERSA PRESSURE	Type           L              L              L              L              L              L              L              L              L              L              L              L              L                 L              L	Mesh		
5051242180000 5051242180000 5051242180000 5051242180000	Additive Summary Additive Summary Additive Summary Additive Summary	ACIDS ACIDS BASE FLUID BREAKERS AND BREAKER	Hydrochloric acid Hydrochloric acid Water Water Peroxydisulfuric acid (((HO)S(O)2]2O2),	Name       PTLMP115       PTLMP115       WATER       PTLBW112	Amount           45049.92001           202724.64003           119239052.1	Unit Ibs Ibs	Concentation           (%)           0.03           0.15           90.78	Name UNIVERSA PRESSURE PUMPING UNIVERSA PRESSURE PUMPING UNIVERSA PRESSURE PUMPING UNIVERSA	Type           L              L              L              L              L              L              L              L              L              L              L              L              L              L              L              L	Mesh		
<pre>Sost242180000 Sost242180000 Sost242180000 Sost242180000 Sost242180000 Sost242180000 Sost242180000</pre>	Additive Summary Additive Summary Additive Summary Additive Summary Additive	ACIDS ACIDS BASE FLUID BREAKERS AND BREAKERS AND BREAKERS AND BREAKERS AND	Hydrochloric acid       Hydrochloric acid       Water       Water       Peroxydisulfuric acid ([(HO)S(0)2]202), ammonium salt (1:2)       Peroxydisulfuric acid ([(HO)S(0)2]202),	Name       PTLMP115       PTLMP115       WATER       PTLBW112	Amount           45049.92001           202724.64003           119239052.1           4575.73997           2235.33852	Unit Ibs Ibs Ibs	Concentation (%) 0.03 0.15 90.78 0	Name UNIVERSA PRESSURE PUMPING UNIVERSA PRESSURE PUMPING UNIVERSA PRESSURE PUMPING UNIVERSA PRESSURE UNIVERSA	Type           L           L           L           L           L           L           L           L           L           L           L           L           L           L           L           L           L           L           L           L           L           L           L           L           L           L           L           L           L           L           L           L           L           L           L           L           L           L           L           L           L           L           L           L           L           L           L           L           L           L           L           L           L	Mesh		
5051242180000 5051242180000 5051242180000 5051242180000 5051242180000 5051242180000	Additive Summary Additive Summary Additive Summary Additive Summary Additive Summary	ACIDS ACIDS BASE FLUID BREAKERS AND BREAKERS AND BREAKERS AND BREAKERS AND BREAKERS AND BREAKERS AND BREAKERS AND	Hydrochloric acid       Hydrochloric acid       Water       Water       Peroxydisulfuric acid ([(HO)S(0)2]202), ammonium salt (1:2)       Peroxydisulfuric acid (((HO)S(0)2]202), ammonium salt (1:2)       Sodium perborate	Name           PTLMP115           PTLMP115           WATER           PTLBW112           PTLBW102           PTLBW104	Amount           45049.92001           202724.64003           119239052.1           4575.73997           2235.33852	Unit Ibs Ibs Ibs Ibs	Concentation (%) 0.03 0.15 90.78 0 0	Name UNIVERSA PRESSURE PUMPING UNIVERSA PRESSURE PUMPING UNIVERSA PRESSURE PUMPING UNIVERSA PRESSURE PUMPING UNIVERSA PRESSURE UNIVERSA	Type           L           L           L           L           L           L           L           L           L           L           L           L           L           L           L           L           L           L           L           L           L           L           L           L           L           L           L           L           L           L           L           L           L           L           L           L           L           L           L           L	Mesh		
5051242180000 5051242180000 5051242180000 5051242180000 5051242180000 5051242180000	Additive Summary Additive Summary Additive Summary Additive Summary Additive Summary Additive	ACIDS ACIDS BASE FLUID BREAKERS AND BREAKER CATALYSTS BREAKERS AND BREAKER CATALYSTS BREAKERS AND BREAKERS AND BREAKERS CATALYSTS	Hydrochloric acid       Hydrochloric acid       Water       Water       Peroxydisulfuric acid (((HO)S(0)2)202), ammonium salt (1:2)       Peroxydisulfuric acid (((HO)S(0)2)202), ammonium salt (1:2)       Sodium perborate tetrahydrate       Sodium hydroxide	Name           PTLMP115           PTLMP115           WATER           PTLBW112           PTLBW102           PTLBW104	Amount           45049.92001           202724.64003           119239052.1           4575.73997           2235.33852           693.04998	Unit Ibs Ibs Ibs Ibs Ibs	Concentation           (%)           0.03           0.15           90.78           0           0           0           0	Name UNIVERSA PRESSURE PUMPING UNIVERSA PRESSURE PUMPING UNIVERSA PRESSURE PUMPING UNIVERSA PRESSURE PUMPING UNIVERSA PRESSURE PUMPING UNIVERSA PRESSURE	Type           :	Mesh		
5051242180000 5051242180000 5051242180000 5051242180000 5051242180000	Additive Summary Additive Summary Additive Summary Additive Summary Additive Summary Additive Summary Additive Summary Additive	ACIDS ACIDS BASE FLUID BREAKERS AND BREAKERS AND	Hydrochloric acid       Hydrochloric acid       Water       Water       Peroxydisulfuric acid (((HO)S(0)2)202), ammonium salt (1:2)       Peroxydisulfuric acid (((HO)S(0)2)202), ammonium salt (1:2)       Sodium perborate tetrahydrate       Sodium hydroxide	Name           PTLMP115           PTLMP115           WATER           PTLBW112           PTLBW102           PTLBW104           PTLPH115	Amount         45049.92001         202724.64003         119239052.1         4575.73997         2235.33852         693.04998         2437.36506	Unit Ibs Ibs Ibs Ibs Ibs Ibs	Concentation (%) 0.03 0.15 90.78 0 0 0 0 0	Name UNIVERSA PRESSURE PUMPING UNIVERSA PRESSURE PUMPING UNIVERSA PRESSURE PUMPING UNIVERSA PRESSURE PUMPING UNIVERSA PRESSURE PUMPING UNIVERSA PRESSURE PUMPING UNIVERSA	Type           L           L           L           L           L           L           L           L           L           L           L           L           L           L           L           L           L           L           L           L           L           L           L           L           L           L           L           L           L           L           L           L           L           L           L           L           L           L           L           L           L           L           L           L           L           L           L           L           L           L           L           L           L	Mesh		
5051242180000 5051242180000 5051242180000 5051242180000 5051242180000 5051242180000 5051242180000	Additive Summary Additive Summary Additive Summary Additive Summary Additive Summary Additive Summary Additive Summary Additive Summary	ACIDS ACIDS BASE FLUID BREAKERS AND BREAKERS AND BREAKERS AND BREAKERS CATALYSTS BREAKERS AND BREAKER CATALYSTS BUFFER CLAY CONTROL CORROSION	Hydrochloric acid       Hydrochloric acid       Water       Vater       Peroxydisulfuric acid (((HO)S(0)2)202), ammonium salt (1:2)       Peroxydisulfuric acid (((HO)S(0)2)202), ammonium salt (1:2)       Sodium perborate tetrahydrate       Sodium hydroxide ((Na(OH))	Name           PTLMP115           PTLMP115           WATER           PTLBW112           PTLBW102           PTLBW104           PTLPH115           PTLPH125	Amount         45049.92001         202724.64003         119239052.1         4575.73997         2235.33852         693.04998         2437.36506         57139.88495	Unit Ibs Ibs Ibs Ibs Ibs Ibs Ibs	Concentation (%) 0.03 0.15 90.78 0 0 0 0 0 0 0 0	Name UNIVERSA PRESSURE PUMPING UNIVERSA PRESSURE PUMPING UNIVERSA PRESSURE PUMPING UNIVERSA PRESSURE PUMPING UNIVERSA PRESSURE PUMPING UNIVERSA PRESSURE PUMPING UNIVERSA PRESSURE PUMPING UNIVERSA	Type           I           I           I           I           I           I           I           I           I           I           I           I           I           I           I           I           I           I           I           I           I           I           I           I           I           I           I           I           I           I           I           I           I           I           I           I           I           I           I           I           I           I           I           I           I           I           I           I           I           I           I           I           I	Mesh		
5051242180000 5051242180000 5051242180000 5051242180000 5051242180000 5051242180000 5051242180000 5051242180000	Additive Summary       Additive Summary	ACIDS ACIDS ACIDS BASE FLUID BREAKERS AND BREAKER CATALYSTS BREAKERS AND BREAKERS AND BREAKERS CATALYSTS BUFFER CLAY CONTROL CORROSION INHIBITORS CORROSION	Hydrochloric acid       Hydrochloric acid       Water       Water       Peroxydisulfuric acid ([(HO)S(0)2]202), ammonium salt (1:2)       Peroxydisulfuric acid ([(HO)S(0)2]202), ammonium salt (1:2)       Sodium perborate tetrahydrate       Sodium hydroxide (Na(OH))       2-Propanol	Name           PTLMP115           PTLMP115           WATER           PTLBW112           PTLBW102           PTLBW104           PTLPH115           PTLCS226           PTLAI161	Amount         45049.92001         202724.64003         119239052.1         4575.73997         2235.33852         693.04998         2437.36506         57139.88495         103.86223	Unit Ibs Ibs Ibs Ibs Ibs Ibs Ibs Ibs	Concentation           0.03           0.15           90.78           0           0           0           0           0           0           0           0           0           0           0           0           0           0           0           0	Name UNIVERSA PRESSURE PUMPING UNIVERSA PRESSURE PUMPING UNIVERSA PRESSURE PUMPING UNIVERSA PRESSURE PUMPING UNIVERSA PRESSURE PUMPING UNIVERSA PRESSURE PUMPING UNIVERSA PRESSURE PUMPING UNIVERSA PRESSURE PUMPING UNIVERSA PRESSURE PUMPING	Type           I           I           I           I           I           I           I           I           I           I           I           I           I           I           I           I           I           I           I           I           I           I           I           I           I           I           I           I           I           I           I           I           I           I           I           I           I           I           I           I           I           I           I           I           I           I           I           I           I           I           I           I           I	Mesh		

WELL CARD DETAILS FOR: SPIES 1H-11X - 3505124218

Page 2 of 5

Copyright ©2018 by DrillingInfo, Inc. PO Box 5545 Austin, TX 78763 www.drillinginfo.com

No part of this document may be reproduced or transmitted in any form or by any means, electronic, mechanical, photocopying, recording, or otherwise, without prior written permission.

drilling				wen	Card Det	ans					2010	8-12-11
API #	Source	Purpose	Material Name	Trade Name	Material Amount	Material Unit	Material Mass Concentation (%)	Supplier Name	Proppant Type	Proppant Mesh Size	Sand Quality	Cemen Class
35051242180000	Additive Summary	CORROSION INHIBITORS		PTLAI161	51.93112	lbs	0	UNIVERSAL PRESSURE PUMPING				
35051242180000	Additive Summary	CROSSLINKERS AND RELATED ADDITIVES	Alcohols, C16-18, ethoxylated propoxylated	PTLCA104	1660.81506	lbs	0	UNIVERSAL PRESSURE PUMPING				
35051242180000	Additive Summary	CROSSLINKERS AND RELATED ADDITIVES	Borax (B4Na2O7.10H2O)	PTLCA335	241.31502	lbs	0	UNIVERSAL PRESSURE PUMPING				
35051242180000	Additive Summary	CROSSUNKERS AND RELATED ADDITIVES	Borax (B4Na2O7.10H2O)	PTLCA104	1660.81506	lbs	0	UNIVERSAL PRESSURE PUMPING				
35051242180000	Additive Summary	CROSSLINKERS AND RELATED ADDITIVES	Sodium hydroxide (Na(OH))	PTLCA104	1660.81506	lbs	0	UNIVERSAL PRESSURE PUMPING				
35051242180000	Additive Summary	FRICTION REDUCERS		PTLFR106	43929.34996	lbs	0.03	UNIVERSAL PRESSURE PUMPING				
35051242180000	Additive Summary	GELLING AGENTS		PTLGL341	211756.00001	lbs	0.16	UNIVERSAL PRESSURE PUMPING				
35051242180000	Additive Summary	IRON CONTROL	1,2,3- Propanetricarboxylic acid, 2-hydroxy-	PTLIS352	8846.99203	lbs	0.01	UNIVERSAL PRESSURE PUMPING				
35051242180000	Additive Summary	IRON CONTROL		PTLIS347	3298.24997	lbs	0	UNIVERSAL PRESSURE PUMPING				
35051242180000	Additive Summary	NONEMULSIFIERS	Alcohols, C10-16, ethoxylated	PTLNE353	14.90479	lbs	0	UNIVERSAL PRESSURE PUMPING				
35051242180000	Additive Summary	NONEMULSIFIERS		PTLNE353	298.095	lbs	0	UNIVERSAL PRESSURE PUMPING				
35051242180000	Additive Summary	PROPPANTS	Quartz (SiO2)	PTL4070	7948079.32896	lbs	6.05	UNIVERSAL PRESSURE PUMPING	SAND			
35051242180000	Additive Summary	PROPPANTS	Quartz (SiO2)	PTL100	3537518.27444	lbs	2.69	UNIVERSAL PRESSURE PUMPING	SAND			
35051242180000	Additive Summary	SURFACTANTS		PTLST219	15240.41999	lbs	0.01	UNIVERSAL PRESSURE PUMPING				

No treatment detail data available for this treatment job.

TREATMENT JOB #2 - 35051242180000							
Source:	State Agency	Job Start Date:		Job End Date:	01-19-2018	Treatment Top:	12210 ft
Treatment Bottom:	20877 ft	Treatment Formation:	WOODFORD	Stage Count:		Total Proppant:	11806980 lbs
Total Fluid:	341513 bbl	Total Water:		Total Additive:		Max Treatment Rate:	
Max Treatment Pressure:		Frac Vendor:		Treatment Type:		Remarks:	Acid Type: 678 BBLS HCL, Frac Type: TOTAL FLUIDS = 340.835 BBLSTOTAL PROPPANT = 11.806.980 LBS.

TREATMENT	DETAIL	FOR JOI	3 #2 - 35051	242180000	

API #	Source	Purpose	Material Name	Trade Name	Material Amount		Material Mass Concentation (%)	Supplier Name	Proppant Type	Proppant Mesh Size	Sand Quality	Cement Class
35051242180000	State Agency	ACID	acid type : hcl		28476	GALS						
35051242180000	State Agency	FLUID	frac type : total fl		14315070	GALS						
35051242180000	State Agency	PROPPANT	total proppant =		11806980	LBS			SAND			

No treatment detail data available for this treatment job.

No treatment job data available for this well.

No completion data available for this well.

### FORMATIONS

FORMATIONS

No formation data available for this well.

WELL TESTS

PRODUCTION

WELL CARD DETAILS FOR: SPIES 1H-11X - 3505124218

Copyright ©2018 by DrillingInfo, Inc. PO Box 5545 Austin, TX 78763 www.drillinginfo.com No part of this document may be reproduced or transmitted in any form or by any means, electronic, mechanical, photocopying, recording, or otherwise, without prior written permission.

drillinginfo Well Card Details 2018-12									018-12-11			
Hours Tested			Flowing Tubing Pressure (psi)	Initial Shut In Pressure (psi)	Choke Size	Oil/Liquid Gravity	Gas Gravity	Oil Volume (bbl)	Gas Volume (Mcf)	Water Volume (bbl)	Test Type	Production Method
	19765			1000	62.000	49		200	3953	638	InitialPotentialTest	
24	19765		87	1000	62	49		200	3953	638	InitialPotentialTest	FLOWING
	Hours Tested	Hours Tested GOR 19765	Hours TestedGORCasing Pressure (psi)1976519765	Hours Tested         GOR         Casing Pressure (psi)         Flowing Tubing Pressure (psi)           19765         19765         19765         19765	Hours Tested         GOR         Casing Pressure (psi)         Flowing Tubing Pressure (psi)         Initial Shut In Pressure (psi)           19765         19765         1000	Hours Tested         GOR         Casing Pressure (psi)         Flowing Tubing Pressure (psi)         Initial Shut In Pressure (psi)         Choke Size           19765         1900         62.000         1000         62.000	Hours Tested         GOR         Casing Pressure (psi)         Flowing Tubing Pressure (psi)         Initial Shut In Pressure (psi)         Choke Size         Oil/Liquid Gravity           19765         19765         1000         62.000         49	Hours Tested     GOR     Casing Pressure (psi)     Flowing Tubing Pressure (psi)     Initial Shut In Pressure (psi)     Choke Size     Oil/Liquid Gravity     Gas Gravity       19765     19765	Hours Tested     GOR     Casing Pressure (psi)     Flowing Tubing Pressure (psi)     Initial Shut In Pressure (psi)     Choke Size     Oil/Liquid Gravity     Gas Gravity     Oil/Volume (bbl)       19765     19765     0     0     1000     62.000     49     200	Hours Tested     GOR     Casing Pressure (psi)     Flowing Tubing Pressure (psi)     Initial Shut In Pressure (psi)     Choke Size     Oil/Liquid Gravity     Gas Gravity     Oil Volume (bbl)     Gas Volume (Mcf)       19765	Hours Tested     GOR     Casing Pressure (psi)     Flowing Tubing Pressure (psi)     Initial Shut In Pressure (psi)     Choke Size     Oil/Liquid Gravity     Gas Gravity     Oil Volume (bbl)     Gas Volume (bbl)     Water Volume (bbl)       19765	Hours Tested       GOR       Casing Pressure (psi)       Flowing Tubing Pressure (psi)       Initial Shut In Pressure (psi)       Choke Size       Oil/Liquid Gravity       Gas Gravity       Oil Volume (bbl)       Gas Volume (bbl)       Water Volume (bbl)       Test Type         19765       19765       1000       62.000       49       200       3953       638       InitialPotentialTest

No production test data available for this well.

#### DRILL STEM TESTS

No drill stem test data available for this well.

### DRILL STEM TEST PIPE RECOVERY

No pipe recovery data data available for this well.

### DRILL STEM TEST FLOW PERIODS

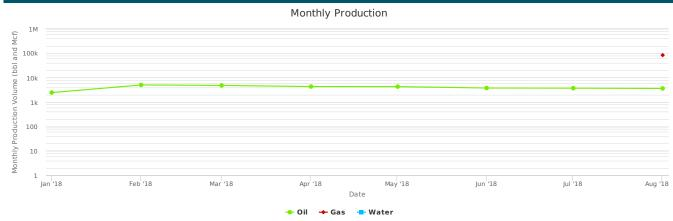
No flow period data available for this well.

			PROD	UCTION			
API # 350512421	80000						
SUMMARY							
Producing Entity:	WELL	Max Active Wells:	1	Cumulative Gas:	83908	Oil EUR:	
Reservoir:	WOODFORD	First Prod Date:	01-01-2018	Peak Oil:	5039	Gas EUR:	
District:	(N/A)	Last Prod Date:	08-01-2018	Peak Gas:	83908	Oil Gatherer:	NEWFIELD EXPLORATION MID-CON INC
Lease:	SPIES	Months Producing:	8	Daily Oil:	132	Gas Gatherer:	SOUTHWEST ENERGY LP
Latest Well Count:	1	Cumulative Oil:	32013	Daily Gas:	345		
PRODUCTION							

Date	Monthly Oil (bbl)	Monthly Gas (Mcf)	Monthly Water (bbl)	Avg Daily Oil (bbl)	Avg Daily Gas (Mcf)	Avg Daily Water (bbl)	Wells	Days
01-01-2018	2452	0	0	79.1	0	0	1	
02-01-2018	5039	0	0	179.96	0	0	1	
03-01-2018	4804	0	0	154.97	0	0	1	
04-01-2018	4318	0	0	143.93	0	0	1	
05-01-2018	4295	0	0	138.55	0	0	1	
06-01-2018	3771	0	0	125.7	0	0	1	
07-01-2018	3718	0	0	119.94	0	0	1	
08-01-2018	3616	83908	0	116.65	2706.71	0	1	

No production data available for this well.

#### CHART



No production time series data available for this well.

No production data available for this well.

	HISTORY						
HISTORY							
Effective Date Operator Activity							
02-20-2018		Well Test					
01-19-2018	NEWFIELD EXPL	Completion					
01-19-2018	D1-19-2018 NEWFIELD EXPLORATION COMPANY Production						
VELL CARD DETAILS FOR: SPIES 1H-11X - 3505124218 Page 4 of 5							

Copyright ©2018 by DrillingInfo, Inc. PO Box 5545 Austin, TX 78763 www.drillinginfo.com

No part of this document may be reproduced or transmitted in any form or by any means, electronic, mechanical, photocopying, recording, or otherwise, without prior written permission.

🛱 drillinginfo	Well Card Details	2018-12-11
Effective Date	Operator	Activity
01-01-2018	NEWFIELD EXPLORATION COMPANY	Production
11-21-2017	NEWFIELD EXPL	Spud
11-09-2017	NEWFIELD	Permit

No history data available for this well.

Copyright © 2018 by DrillingInfo, Inc. PO Box 5545 Austin, TX 78763 www.drillinginfo.com No part of this document may be reproduced or transmitted in any form or by any means, electronic, mechanical, photocopying, recording, or otherwise, without prior written permission.

## WELL DATA CARD - LOUTHAN 1-19

arilling 🕅			Well Car	d Details			2018-12
🖈 SUE 1-	11						
API #:	3505123124	County:	GRADY (OK)	Township:	04N	Last Completion Date:	10-02-2003
Operator:	NEWFIELD EXPL	Lat, Lon:	34.8293271, - 97.69667	Range:	05W	Wellbore Count:	1
Status:	ACTIVE	Field:	GOLDEN TREND	Q/Q:	N2 SE4 SW4		
Completion Type	: GAS	Survey:		Spud Date:	07-23-2003		
GL:	1027 ft	Section:	11	First Completion Date:	10-02-2003		
			PE	RMITS			
PERMIT # 062	53206						
GENERAL							
Operator:	NEWFIELD	Lease Name:	SUE	Address: KEVIN HOF 110 W 7TH STREET, S TULSA, OK 74119		Filing Purpose:	NewDrill
D:	13250 ft	Received:		Issued:	06-25-2003	RRC Lease ID #:	0
hone:	918/5822690	Туре:	v				
	TION & ACREAGE		11				CRADY
District: Block:		Section: Abstract:	11	Survey:		County:	GRADY
FIELD							
FIELD Field Name:	GOLDEN TREND	Permit Type:	GAS				
PERMIT # 072	14210						
GENERAL				Address: KEVIN HOF	F		
Operator:	NEWFIELD	Lease Name:	SUE	110 W 7TH STREET, S TULSA, OK 74119		Filing Purpose:	Amended
D:	13250 ft	Received:	07-21-2004	Issued:	11-08-2004	RRC Lease ID #:	0
Phone:	918/5822690	Туре:	V				
SURFACE LOCA	TION & ACREAGE						
District: Block:		Section: Abstract:	11	Survey:		County:	GRADY
		Abstract.					
FIELD Field Name:	GOLDEN TREND	Permit Type:	GAS				
PERMIT # 111							
GENERAL							
Operator:	NEWFIELD	Lease Name:	SUE	Address: KEVIN HOF 24 WATERWAY AVE ST THE WOODLANDS, TX	TE 900	Filing Purpose:	Amended
FD:	13250 ft	Received:	01-01-1970	Issued:	01-13-2005	RRC Lease ID #:	0
Phone:	918-582-2690	Туре:	V				
SURFACE LOCA	TION & ACREAGE						
District:		Section:	11	Survey:		County:	GRADY
Block:		Abstract:					
FIELD Field Name:	GOLDEN TREND	Permit Type:	GAS				
			WEL	LBORES			
API # 3505123	312400						
WELLBORE							
NPI #:	350512312400	Formation:	ORD-SIL	True Vert. Depth:	13250 ft	Horizontal Length:	
Trajectory:	V	Total Depth:	13250 ft	Lateral Length:		Elevation:	1027 ft
WELLBORE TRA							
	available for this well. vailable for this well.						
			WELL	DESIGN			
				DEGIGIN			

WELL CARD DETAILS FOR: SUE 1-11 - 3505123124

Page 1 of 6

Copyright ©2018 by DrillingInfo, Inc. PO Box 5545 Austin, TX 78763 www.drillinginfo.com No part of this document may be reproduced or transmitted in any form or by any means, electronic, mechanical, photocopying, recording, or otherwise, without prior written permission.

drilling	jinfo			W	/ell Ca	rd Detai	s				2018-12-1
API #	Casing Type	Casing Size (in)	Top Depth (ft)	Bottom Depth (ft)		Casing Weight (lb/ft)		Slurry Volume (cu ft)	Cement Amour (sacks)	nt Cement Class	Cement Top (ft)
35051231240000	SURFACE CASING	9.625	22	1122					650		
35051231240000	PRODUCTION CASING	5.5	8199	13249					985		
No casing data ava	ilable for this we	<i>II.</i>									
LINER											
No liner data availa	ble for this well.										
TUBING											
No tubing data ava	ilable for this we	<i>II.</i>									
					WE	LL LOGS					
LAS LOGS											
No LAS logs availab	le for this well.										
RASTER LOGS											
Mnemonics	Log Date	Тор (	ft) Bo	ttom (ft)	KB (ft)	TD (ft)	Operator		D	epth Registere	d
RES	09-01-2003					13220	NEWFIELD EXP	LOR MID-CONTI	N	0	
D-N	09-01-2003					13220	NEWFIELD EXP	LOR MID-CONTI	N	0	
No raster logs avai	lable for this well	!									
					COM	<b>IPLETION</b>					
API # 3505123	31240000										
COMPLETION S	UMMARY										
API #:	350512312	40000 <b>C</b>	ompletion [	Date: 10-02-2	2003	Upper Perf:			Lower Perf:		
No treatment job d	ata available for	this well.									
No completion data	available for thi	is well.									

FORMATIONS							
FORMATIONS							
Formation	Top (ft)						
CANEY	11530						
SYCAMORE	11670						
WOODFORD	11950						
HUNTON	12206						
ORDOVICIAN	12690						

No formation data available for this well.

						WELI	TESTS						
PRODU	JCTION												
	Hours Tested	GOR	Casing Pressure (psi)	Flowing Tubing Pressure (psi)	Initial Shut In Pressure (psi)	Choke Size	Oil/Liquid Gravity	Gas Gravity	Oil Volume (bbl)	Gas Volume (Mcf)	Water Volume (bbl)	Test Type	Production Method
04-01- 2004	24	46120							8	369		InitialPotentialTest	

No production test data available for this well.

#### DRILL STEM TESTS

No drill stem test data available for this well.

#### DRILL STEM TEST PIPE RECOVERY

No pipe recovery data data available for this well.

### DRILL STEM TEST FLOW PERIODS

No flow period data available for this well.

	PRODUCTION										
API # 350512312	240000										
SUMMARY											
Producing Entity:	WELL	Max Active Wells:	1	Cumulative Gas:	1028486	Oil EUR:					
Reservoir:	HUNTON, VIOLA	First Prod Date:	10-01-2003	Peak Oil:	382	Gas EUR:					
District:	(N/A)	Last Prod Date:	08-01-2018	Peak Gas:	515805	Oil Gatherer:	NEWFIELD EXPLORATION MID-CON INC				
Lease:	SUE	Months Producing:	174	Daily Oil:	0	Gas Gatherer:	DCP MIDSTREAM LP				
Latest Well Count:	1	Cumulative Oil:	4597	Daily Gas:	29						

WELL CARD DETAILS FOR: SUE 1-11 - 3505123124

Copyright ©2018 by DrillingInfo, Inc. PO Box 5545 Austin, TX 78763 www.drillinginfo.com

No part of this document may be reproduced or transmitted in any form or by any means, electronic, mechanical, photocopying, recording, or otherwise, without prior written permission.

Page 2 of 6

### A drillinginfo

### Well Card Details

2018-12-11

PRODUCTIO	)N							
Date	Monthly Oil (bbl)	Monthly Gas (Mcf)	Monthly Water (bbl)	Avg Daily Oil (bbl)	Avg Daily Gas (Mcf)	Avg Daily Water (bbl)	Wells	Days
10-01-2003	193	9929	0	6.23	320.29	0	1	0
11-01-2003	189	14300	0	6.3	476.67	0	1	0
12-01-2003	379	14431	0	12.23	465.52	0	1	0
01-01-2004	382	11489	0	12.32	370.61	0	1	0
02-01-2004	188	9485	0	6.48	327.07	0	1	0
03-01-2004	186	9442	0	6	304.58	0	1	0
04-01-2004	199	8544	0	6.63	284.8	0	1	0
05-01-2004	0	6940	0	0	223.87	0	1	0
06-01-2004	186	6940	0	6.2	231.33	0	1	0
07-01-2004	0	6991	0	0	225.52	0	1	0
08-01-2004	185	6657	0	5.97	214.74	0	1	0
09-01-2004	0	6208	0	0	206.93	0	1	0
10-01-2004	0	6007	0	0	193.77	0	1	0
11-01-2004	179	11242	0	5.97	374.73	0	1	0
	0		0			0		0
12-01-2004		5461		0	176.16		1	
01-01-2005	0	5291	0	0	170.68	0	1	0
02-01-2005	0	4569	0	0	163.18	0	1	0
03-01-2005	0	4849	0	0	156.42	0	1	0
04-01-2005	0	4538	0	0	151.27	0	1	0
05-01-2005	196	4527	0	6.32	146.03	0	1	0
06-01-2005	0	4197	0	0	139.9	0	1	0
07-01-2005	193	4203	0	6.23	135.58	0	1	0
08-01-2005	0	4085	0	0	131.77	0	1	0
09-01-2005	0	3710	0	0	123.67	0	1	0
10-01-2005	0	6023	0	0	194.29	0	1	0
11-01-2005	0	3599	0	0	119.97	0	1	0
12-01-2005	0	3578	0	0	115.42	0	1	0
01-01-2006	195	3512	0	6.29	113.29	0	1	0
02-01-2006	0	2797	0	0	99.89	0	1	0
03-01-2006	0	3348	0	0	108	0	1	0
04-01-2006	0	6407	0	0	213.57	0	1	0
05-01-2006	0	6275	0	0	202.42	0	1	0
06-01-2006	0	6000	0	0	200	0	1	0
07-01-2006	0	6036	0	0	194.71	0	1	0
08-01-2006	0	5119	0	0	165.13	0	1	0
09-01-2006	0	6042	0	0	201.4	0	1	0
10-01-2006	190	5803	0	6.13	187.19	0	1	0
	0	5442	0	0		0	1	0
11-01-2006					181.4			
12-01-2006	0	4529	0	0	146.1	0	1	0
01-01-2007	0	4283	0	0	138.16	0	1	0
02-01-2007	0	5055	0	0	180.54	0	1	0
03-01-2007	0	5328	0	0	171.87	0	1	0
04-01-2007	0	5007	0	0	166.9	0	1	0
05-01-2007	0	5042	0	0	162.65	0	1	0
06-01-2007	198	4893	0	6.6	163.1	0	1	0
07-01-2007	0	4913	0	0	158.48	0	1	0
08-01-2007	0	4813	0	0	155.26	0	1	0
09-01-2007	0	4606	0	0	153.53	0	1	0
10-01-2007	0	4640	0	0	149.68	0	1	0
11-01-2007	0	4430	0	0	147.67	0	1	0
12-01-2007	0	4436	0	0	143.1	0	1	0
01-01-2008	0	4313	0	0	139.13	0	1	0
02-01-2008	0	4057	0	0	139.9	0	1	0
03-01-2008	0	4209	0	0	135.77	0	1	0
04-01-2008	164	3989	0	5.47	132.97	0	1	0
05-01-2008	0	3981	0	0	128.42	0	1	0
			0			0	1	
06-01-2008	0	3885		0	129.5			0
07-01-2008	0	3979	0	0	128.35	0	1	0

WELL CARD DETAILS FOR: SUE 1-11 - 3505123124

Page 3 of 6

Copyright ©2018 by DrillingInfo, Inc. PO Box 5545 Austin, TX 78763 www.drillinginfo.com

No part of this document may be reproduced or transmitted in any form or by any means, electronic, mechanical, photocopying, recording, or otherwise, without prior written permission.

drillinginfo Well Card Details 2018-12-13										
Date	Monthly Oil (bbl)	Monthly Gas (Mcf)	Monthly Water (bbl)	Avg Daily Oil (bbl)	Avg Daily Gas (Mcf)	Avg Daily Water (bbl)	Wells	Day		
08-01-2008	0	3803	0	0	122.68	0	1	0		
9-01-2008	0	2969	0	0	98.97	0	1	0		
10-01-2008	0	4155	0	0	134.03	0	1	0		
11-01-2008	0	3871	0	0	129.03	0	1	0		
12-01-2008	0	3897	0	0	125.71	0	1	0		
01-01-2009	0	3760	0	0	121.29	0	1	0		
02-01-2009	0	3485	0	0	124.46	0	1	0		
03-01-2009	0	3767	0	0	121.52	0	1	0		
04-01-2009	0	3605	0	0	120.17	0	1	0		
05-01-2009	0	3679	0	0	118.68	0	1	0		
06-01-2009	0	3428	0	0	114.27	0	1	0		
07-01-2009	0	3373	0	0	108.81	0	1	0		
							_			
08-01-2009	0	3256	0	0	105.03	0	1	0		
09-01-2009	0	3074	0	0	102.47	0	1	0		
10-01-2009	185	3278	0	5.97	105.74	0	1	0		
11-01-2009	0	3102	0	0	103.4	0	1	0		
12-01-2009	0	3044	0	0	98.19	0	1	0		
01-01-2010	0	2850	0	0	91.94	0	1	0		
02-01-2010	0	1161	0	0	41.46	0	1	0		
03-01-2010	0	1624	0	0	52.39	0	1	0		
04-01-2010	0	4113	0	0	137.1	0	1	0		
05-01-2010	0	1503	0	0	48.48	0	1	0		
06-01-2010	0	1397	0	0	46.57	0	1	0		
07-01-2010	0	1438	0	0	46.39	0	1	0		
08-01-2010	0	1427	0	0	46.03	0	1	0		
			-	_			_			
09-01-2010	0	1257	0	0	41.9	0	1	0		
10-01-2010	187	1376	0	6.03	44.39	0	1	0		
11-01-2010	0	515805	0	0	17193.5	0	1	0		
12-01-2010	0	1329	0	0	42.87	0	1	0		
01-01-2011	0	1192	0	0	38.45	0	1	0		
02-01-2011	0	1140	0	0	40.71	0	1	0		
03-01-2011	0	1357	0	0	43.77	0	1	0		
04-01-2011	0	2911	0	0	97.03	0	1	0		
05-01-2011	0	10367	0	0	334.42	0	1	0		
06-01-2011	0	1297	0	0	43.23	0	1	0		
07-01-2011	0	1314	0	0	42.39	0	1	0		
08-01-2011	0	1237	0	0	39.9	0	1	0		
09-01-2011	0	1060	0	0	35.33	0	1	0		
		_					_			
10-01-2011	0	951	0	0	30.68	0	1	0		
11-01-2011	0	879	0	0	29.3	0	1	0		
12-01-2011	0	1009	0	0	32.55	0	1	0		
01-01-2012	0	1004	0	0	32.39	0	1	0		
02-01-2012	179	897	0	6.17	30.93	0	1	0		
03-01-2012	0	794	0	0	25.61	0	1	0		
04-01-2012	0	1105	0	0	36.83	0	1	0		
05-01-2012	0	1217	0	0	39.26	0	1	0		
06-01-2012	0	1021	0	0	34.03	0	1	0		
07-01-2012	0	1227	0	0	39.58	0	1	0		
08-01-2012	0	1205	0	0	38.87	0	1	0		
09-01-2012	0	1136	0	0	37.87	0	1	0		
10-01-2012	182	1130	0	5.87	36.58	0	1	0		
	0	_	0	0		0	1	0		
11-01-2012		1030			34.33		_			
12-01-2012	0	1049	0	0	33.84	0	1	0		
01-01-2013	0	1208	0	0	38.97	0	1	0		
02-01-2013	0	5669	0	0	202.46	0	1	0		
03-01-2013	0	1138	0	0	36.71	0	1	0		
04-01-2013	0	1147	0	0	38.23	0	1	0		
05-01-2013	0	1115	0	0	35.97	0	1	0		
					1					

WELL CARD DETAILS FOR: SUE 1-11 - 3505123124

Page 4 of 6

Copyright ©2018 by DrillingInfo, Inc. PO Box 5545 Austin, TX 78763 www.drillinginfo.com

No part of this document may be reproduced or transmitted in any form or by any means, electronic, mechanical, photocopying, recording, or otherwise, without prior written permission.

	nginfo			ard Details			2018	-12-11
Date	Monthly Oil (bbl)	Monthly Gas (Mcf)	Monthly Water (bbl)	Avg Daily Oil (bbl)	Avg Daily Gas (Mcf)	Avg Daily Water (bbl)	Wells	Days
07-01-2013	0	1133	0	0	36.55	0	1	0
08-01-2013	0	1096	0	0	35.35	0	1	0
09-01-2013	0	988	0	0	32.93	0	1	0
10-01-2013	0	1142	0	0	36.84	0	1	0
11-01-2013	0	967	0	0	32.23	0	1	0
12-01-2013	190	1009	0	6.13	32.55	0	1	0
01-01-2014	0	976	0	0	31.48	0	1	0
02-01-2014	0	875	0	0	31.25	0	1	0
03-01-2014	0	969	0	0	31.26	0	1	0
04-01-2014	0	938	0	0	31.27	0	1	0
05-01-2014	0	889	0	0	28.68	0	1	0
06-01-2014	0	923	0	0	30.77	0	1	0
07-01-2014	0	972	0	0	31.35	0	1	0
08-01-2014	0	974	0	0	31.42	0	1	0
09-01-2014	0	945	0	0	31.5	0	1	0
10-01-2014	0		0	0		0	1	0
		871			28.1		_	
11-01-2014	0	977	0	0	32.57	0	1	0
12-01-2014	0	994	0	0	32.06	0	1	0
01-01-2015	0	874	0	0	28.19	0	1	0
02-01-2015	0	891	0	0	31.82	0	1	0
03-01-2015	0	986	0	0	31.81	0	1	0
04-01-2015	0	975	0	0	32.5	0	1	
05-01-2015	0	919	0	0	29.65	0	1	0
06-01-2015	0	959	0	0	31.97	0	1	
07-01-2015	0	945	0	0	30.48	0	1	0
08-01-2015	0	929	0	0	29.97	0	1	
09-01-2015	0	909	0	0	30.3	0	1	0
10-01-2015	0	667	0	0	21.52	0	1	-
11-01-2015	0	539	0	0	17.97	0	1	0
12-01-2015	0	398	0	0	12.84	0	1	0
01-01-2016	201	1260	0	6.48	40.65	0	1	
02-01-2016	0	1170	0	0	40.34	0	1	
03-01-2016	0	1001	0	0	32.29	0	1	0
		-					1	
04-01-2016	0	783	0	0	26.1	0	_	
05-01-2016	0	640	0	0	20.65	0	1	
06-01-2016	0	698	0	0	23.27	0	1	
07-01-2016	0	953	0	0	30.74	0	1	
08-01-2016	0	505	0	0	16.29	0	1	
09-01-2016	71	645	0	2.37	21.5	0	1	0
10-01-2016	0	667	0	0	21.52	0	1	
11-01-2016	0	690	0	0	23	0	1	
12-01-2016	0	1061	0	0	34.23	0	1	
01-01-2017	0	824	0	0	26.58	0	1	
02-01-2017		451			16.11		1	
03-01-2017	0	1071	0	0	34.55	0	1	
04-01-2017	0	676	0	0	22.53	0	1	1
05-01-2017	0	916	0	0	29.55	0	1	1
06-01-2017	0	808	0	0	26.93	0	1	-
07-01-2017	0	953	0	0	30.74	0	1	+
08-01-2017	0	729	0	0	23.52	0	1	+
09-01-2017	-	962	-		32.07	-	1	+
		-					_	
10-01-2017	0	852	0	0	27.48	0	1	
11-01-2017	0	157	0	0	5.23	0	1	-
12-01-2017	0	898	0	0	28.97	0	1	
06-01-2018		1788			59.6		1	
07-01-2018		1204			38.84		1	
08-01-2018	1	613			19.77		1	1

WELL CARD DETAILS FOR: SUE 1-11 - 3505123124

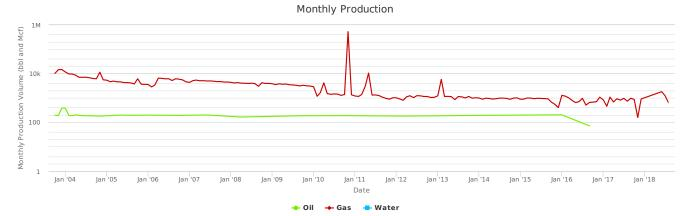
Page 5 of 6

Copyright ©2018 by DrillingInfo, Inc. PO Box 5545 Austin, TX 78763 www.drillinginfo.com No part of this document may be reproduced or transmitted in any form or by any means, electronic, mechanical, photocopying, recording, or otherwise, without prior written permission.

### A drillinginfo

### Well Card Details

2018-12-11



No production time series data available for this well.

No production data available for this well.

	HISTORY							
HISTORY								
Effective Date	Operator	Activity						
01-13-2005	NEWFIELD	Permit						
11-08-2004	NEWFIELD	Permit						
04-01-2004		Well Test						
10-02-2003	NEWFIELD EXPL	Completion						
10-02-2003	NEWFIELD EXPLORATION COMPANY	Production						
10-01-2003	NEWFIELD EXPLORATION COMPANY	Production						
07-23-2003	NEWFIELD EXPL	Spud						
06-25-2003	NEWFIELD	Permit						

No history data available for this well.

Copyright © 2018 by DrillingInfo, Inc. PO Box 5545 Austin, TX 78763 www.drillinginfo.com No part of this document may be reproduced or transmitted in any form or by any means, electronic, mechanical, photocopying, recording, or otherwise, without prior written permission.

### THURSDAY, JANUARY 31 • 1:00 PM

# **CHECK STUBS**





### Front Image

	Æ	MERIT ENERGY COM 13727 Noel Road, Suite 1200 Dallas, Texas 75240 972-628-1590 - Royalty Line	PANY	Co	ank Of America ontrolled Disbursement lank of America, N.A. a, Dekalb County, Georg	jia No.	0004534459 611	
<u> </u>		www.meritenergy.com			PAYEE NO.	DATE	PAY EXACTLY	
-				ļ	1010087000	11/20/18	\$271.36	
		vo Hundred And Seventy						
Pay to the order of	P O BOX 3			FRO	M COMPANY			
	TULSA OK	74101			_ Arg	controller		<b>₽</b>
	" <b>"</b> 000	4534459 <b>"</b> "C6	1112788:	9 2 9	996 1211"			

### MERIT ENERGY COMPANY CHECK 11-20-18 CHECK STUBS



### MERIT ENERGY COMPANY 13727 Noel Road, Suite 1200

Dallas, Texas 75240 972-628-1590 - Royalty Line www.meritenergy.com To sign up for Direct Deposit or to view your payment detail online, please visit https://secure.OildexDX.com/merit. Contact Oildex at 1-855-301-5241 for assistance with logging in to the website. Page 1 of 2

-

PAYEE NAME			PAYEE NO	DATE	CHECK NUMBER	AMOUNT
MARY AND JAMES	HARRISON F	OUNDATION	1010087000	11/20/2018	0004534459	\$271.36
PC/Product Codes	Interest Types	ADJ C	odes		CAPINE (	;
XX-Oil (BBLs)	WI-Working Interest	01-Non-Resident Alien Tax	09-Oklahoma Non-Resident /	Alien Tax		18
XX-Gas (MCF)	RI-Royalty Interest	02-Ad Valorem Recovery	10-Backup Withholding Tax		NOV 2 6 201	10
XX-Condensate (BBLs)	BL-Blanchard	04-Utah State Tax	12-Non-Resident Income Tax	(NM&OK)	2020	10
XX-Plant Products (GALS/BBLS)	OR-Overnding Royalty	05-Colorado State Tax	17-Other Settlement Difference	ces		
XX-Sulfur (TONS) eductions may include compression		06-Interest Paid			3Y	

Colorado and Wyoming Ad Valorem taxes will no longer be withheld monthly. The deduction will occur in the period Ment Energy Company pays the taxes to the proper tax authority. TJLCA For a copy of Ment's Privacy Policy, go to mentenergy com or contact the "Legal Department" at the address or phone number above Landowner Royalties (designated as RI below) on natural gas, natural gas liquids and helium produced from Kansas wells have been calculated as provided by the terms of the proposed settlement agreement in Freebird, Inc v Ment, as preliminarily approved by the US Distinct Court for the Distinct of Kansas For purposes of calculating landowner royalties the actual dollar amount of net sales proceeds received by Ment was increased by 5%, and the increased value (shown below as "Gross Value") was utilized as the basis for calculating RI "Owner Value," "Owner Tax" and "Net Share"

Property #	DOI #	Property Name	9	State	•	County			Legal Decimal					
Sale		TYP		GROSS	GROSS	GROSS	GROSS	GROSS		OWNER	OWNER	OWNER	ADJ	NET
Date	PC	INT	PRICE	QUANTITY	VALUE	TAX	TRANSP	DEDUCTS	PAID INT	VALUE	TAX	DEDUCTS	CODE	SHARE
		SEBSSU A O1	0	OK		GRADY								
		RI	70 23	115 39	8,104 39	583 54			0 00105180 *	8 53	0 60			7 93
		RI	70 24	92 73	6,514 09	469 02			0 00105180	6 85	0 50			6 35
30102113	400	RI	0 90	RI)-NGL'S OK 16,383 78	14,717 22	GARVIN 1,058 91			0 00011682	1 72	012			1 60
		SEBSSU B 09		10,383 78 OK	14,/1/ 22	GRADY			0 000 1 1002	172	012			100
	100	RI	70 21	11 85	831 74	59 89			0 00140250	1 17	0.08			1 09
		SEBSSU B P9		ОК	05174	GRADY			0 00140200		0.00			105
		RI	70 22	10 43	732 21	52 72			0 00280510	2 05	014			1 91
00102114		SEBSSU B Q9		OK		GRADY								
092018	100	RI	70 22	8 63	606 26	43 65			0 00352820	2 14	0 15			1 99
00102114		SEBSSU B R9		OK		GRADY								
	100	RI	70 22	11 94	838 22	60 35			0 00352820	2 96	0 21			2 75
		SEBSSU B S9		OK		GRADY								
	100	RI	70 21	981	688 49	49 58			0 00050400	0 35	0 02			0 33
		TAFT A 1-5		OK		GARVIN			0 01171875	0.50	0.04			0.00
	204 400	BL	1 45	205 73 1,934 08	298 48 882 37	21 50 63 48			0 01171875	3 50	0 24 0 72			3 26 9 62
		BL TAFT A 2-5	0 46	1,934 06 OK	002 37	GARVIN GARVIN			0011/10/5	10 34	072			9 02
	204	BL	1 45	127 47	184 97	13 33			0 01171875	2 17	0 15			2 02
	400	BL	0 49	1,985 66	976 82	70 28			0 01171875	11 45	0 79			10 66
		PAUL 1-31	0 40	OK		MC CLAIN				11 40	0.0			10 00
	204	BL	1 90	151 43	286 99	0 02		62 17	0 00344967	0 99		0 21		0 78
092018	400	BL	0 41	1,089 79	447 35	32 17			0 00344967	1 54	0 12			1 42
		WALLENBERG	G 1-31 GAS	OK		MC CLAIN								
	204	BL	2 21	421 06	932 38	67 15		191 93	0 00344963	3 22	0 23	0 66		2 33
		WALLENBERG		OK		MC CLAIN								
	400	BL	0 34	4,699 07	1,599 46	115 07			0 00344963	5 52	0 38			5 14
00112289		WALLENBERG				MC CLAIN			0.04754054		0.10			
	200	BL	2 96	42 78	126 68	912			0 01754951	2 22	0 16			2 06
		HARRISON B		OK 1,199 77	2,764 80	MC CLAIN 199 11		442.81	0 01573225	43 50	3 12	6 97		33 41
	204 400	BL	2 30 0 53	11,878 56	6,283 63	452 10		442.01	0 01573225	43 SU 98 86	7 08	0 97		91 78
		OR	1 43	1,199 77	1,715 07	123 65			0 00031275	0 54	0 04			0 50
092018		OR	0 53	8,671 35	4,587 06	330 05			0 00031275	1 43	0 10			1 33
		HARRISON B		0,071 35 OK		MC CLAIN			0 00001210	145	0.0			1.55
	00001			on		110 00,011								

### RECEIVED FROM COMPANY

PLEASE DETACH BEFORE PRESENTING FOR PAYMENT

### MERIT ENERGY COMPANY CHECK 11-20-18 CHECK STUBS



MERIT ENERGY COMPANY 13727 Noel Road, Suite 1200 Dallas, Texas 75240 972-628-1590 - Royalty Line www.meritenergy.com

Page 2 of 2

PAYE	E NAM	1E					PAYE	É NO	DATE	CHECK	NUMBER		MOUN	Г
MAF	RY A	ND JAN	IES HARR	ISON FOU	NDATI	ON	10100	87000	11/20/18	000	4534459		\$2	71.36
Property #	DOI #	Property N	ame	State		County			Legal Decimal					
Sale Date	PC		PRICE	GROSS	GROSS VALUE	GROSS TAX	GROSS	GROSS DEDUCTS	PAID INT	VALUE	OWNER TAX	OWNER DEDUCTS	ADJ	NET
92018 92018 00112602	204 400 00002	BL BL	2 10 0 40 I B 3-31 GAS	166 97 1,734 93 OK	350 70 691 13	25 26 49 72 MC CLAIN		73 :	34 0 01604500 0 01604500	5 63 11 09	0 41 0 78	1 18		4 04
92018 92018	204 204 00003	BL OR	2 10 1 69 I B 3-31 NGL	514 86 514 86 OK	1,081 38 868 55	77 89 60 81 MC CLAIN			79 0 01573225 89 0 00031279	17 01 0 27	1 23 0 02	3 68 0 01		12 10 0 24
00112602 092018 092018	400	BL	0 42 0 42	6,466 45 5,173 16	2,684 00 2,147 18	, 193 13 154 50			0 01573225 0 00031279	42 23 0 67	3 02 0 04			39 2° 0 63
00112602 092018	00004 200	BL	B 3-31 GAS BL 5 05	ONLY OK 40 66	205 32	MC CLAIN 12 98		25	01 0 09859467	20 30	1 32	2 41		16 5

	OWNER	OWNER	OWNER	NET		
	VALUE	TAXES	DEDUCTS	SHARE	TOTAL CHECK	\$27
CURRENT CHECK	308 25	21 77	15 12	271 36	TOTAL ONLOR	\$Z1
YEAR TO DATE	6,060 88	431 10	266 73	5,363 05		

		Front Im	age			
	THE FACE OF THIS	S CHECK IS PRINTED BLUE - THE	BACK CC	NTAINS A SIMULATED	WATERMARK	
	MERIT ENER 13727 Noel Road, Dallas, Texas 7524 972-628-1590 - Ro	0	Co	Bank Of America Introlled Disbursement Bank of America, N.A. a, Dekalb County, Georgia	a No.	0004521045 64-1278 611
	www.meritenergy.c			PAYEE NO.	DATE	PAY EXACTLY
				1010087000	10/20/18	\$628.46
Pay to the order of	MARY AND JAMES HARRI C/O BOKF, NA, AGENT					R 120 DAYS GY COMPANY
	TULSA OK 74101	RECEIVED FROM CO	MPAN	Y Angu	2 Abrington CONTROLLE	R MP
	"00045210451	. 10611157881	P5 E	996 1211.		

### **MERIT ENERGY COMPANY CHECK 10-20-18 CHECK STUBS**



### MERIT ENERGY COMPANY 13727 Noel Road, Suite 1200

Dallas, Texas 75240 972-628-1590 - Royalty Line www.meritenergy.com

To sign up for Direct Deposit or to view your payment detail online, please visit https://secure.OildexDX.com/merit. Contact Oildex at 1-855-301-5241 for assistance with logging in to the website.

Page 1 of 2

PAYEE NAME			PAYEE NO	DATE	CHECK NUMBER	AMOUNT	
MARY AND JAMES	S HARRISON F	OUNDATION	1010087000	10/20/2018	0004521045	ED \$628.4	
PC/Product Codes	Interest Types	ADJ C	odes				
PC/Product Codes         Interest Types         ADJ Codes           1XX-Oil (BBLs)         WI-Working Interest         01-Non-Resident Alien Tax         09-Oklahoma Non-Resident Alien Tax			OCT 24	2010			
2XX-Gas (MCF)	RI-Royalty Interest	02-Ad Valorem Recovery	10-Backup Withholding Tax		00124	2010	
XX-Condensate (BBLs)	BL-Blanchard	04-Utah State Tax	12-Non-Resident Income Tax	(NM&OK)			
XX-Plant Products (GALS/BBLS)	OR-Overriding Royalty	05-Colorado State Tax	17-Other Settlement Differen	ces	v.		
7XX-Sulfur (TONS)		06-Interest Paid			، I،		
Deductions may include compress Colorado and Wyoming Ad Valorer				nergy Company pays the	MINERAL MANAGEN taxes to the proper tax author	2018	

Colorado and Wyoming Ad Valorem taxes will no longer be withheld monthly. The deduction will occur in the period Merit Energy Company pays the taxes to the proper tax authority For a copy of Merit's Privacy Policy, go to mentenergy com or contact the "Legal Department" at the address or phone number above Landowner Royalities (designated as RI below) on natural gas, natural gas liquids and helium produced from Kansas wells have been calculated as provided by the terms of the proposed settlement agreement in Freebird, Inc v Merit, as preliminantly approved by the US District Court for the District of Kansas. For purposes of calculating flandowner royalities the actual dollar amount of net sales proceeds received by Ment was increased by 5%, and the increased value (shown below as "Gross Value") was utilized as the basis for calculating RI "Owner Value," "Owner Tax" and "Net Share"

roperty #	DOI#	Property Name		State	•	County			Legal Decimal					
Sale Date	PC	TYP INT I	PRICE	GROSS QUANTITY	GROSS VALUE	GROSS TAX	GROSS TRANSP	GROSS DEDUCTS	PAID INT	OWNER	OWNER TAX	OWNER DEDUCTS	ADJ CODE	NET SHARE
0102113	00022	SEBSSU A O10	C	OK		GRADY								
82018	100	RI	69 02	118 43	8,17541	588 46			0 00105180	8 60	0 60			80
82018	300	RI	69 03	103 59	7,150 42	514 83			0 00105180	7 52	0 55			6 9
0102113	00066	NGL PURDY PI		RI)-NGL'S OK		GARVIN								
82018	400	RI	0 81	16,630 77	13,480 74	969 94			0 00011682	1 57	0 11			14
0102114	00005	SEBSSU B O9		OK		GRADY								
82018	100	RI	69 00	36 16	2,494 77	179 61			0 00140250	3 50	0 24			32
0102114		SEBSSU B P9		OK		GRADY								
82018	100	RI	69 00	31 83	2,196 25	158 14			0 00280510	6 16	0 45			57
0102114		SEBSSU B Q9		OK		GRADY								
82018	100	RI	69 00	26 36	1,818 46	130 94			0 00352820	6 42	0 47			59
0102114	00013	SEBSSU B R9		OK		GRADY								
82018	100	RI SEBSSU B S9	69 00	36 44	2,514 20	181 01			0 00352820	8 87	0 64			82
0102114	00016	SEBSSU B S9		OK		GRADY								
82018 0102598	100	RI	69 00	29 93	2,065 09	148 69			0 00050400	1 04	0 07			09
0102598	00001	TAFT A 1-5		OK		GARVIN			0.01121025					
82018 82018	100	BL	69 00	162 97	11,244 96	809 64			0 01171875	131 78	9 49			122 2
82018	204	BL	1 57	231 38	363 97	26 22			0 01171875	4 27	0 30			39
82018	400	BL	0 41	2,211 78	896 04	64 44			0 01171875	10 50	073			97
0105446		TAFT A 2-5		OK		GARVIN								
82018 82018	100	BL	69 00	167 64	11,567 19	832 85			0 01171875	135 55	9 77			125 78
82018	204	BL	1 57	136 73	215 08	15 50			0 01171875	2 52	0 18			23
82018	400	BL	0 44	2,212 23	972 62	69 98			0 01171875	11 39	0 79			106
		PAUL 1-31		OK		MC CLAIN								
82018	204	BL	2 22	182 71	406 12	0 03		81 13	0 00344967	1 40		0 28		11
82018	400	BL	0 39	1,426 03	553 01	39 77			0 00344967	1 89	014			17
0112289	00002	WALLENBERG		OK		MC CLAIN								
82018	204	BL	2 35	524 92	1,234 76	88 91		235 13	0 00344963	4 26	0 30	0 81		31
0112289	00003	WALLENBERG		OK		MC CLAIN								
82018	400	BL	0 31	5,705 51	1,788 02	128 65			0 00344963	6 16	0 44			57
0112289	00004	WALLENBERG		TY OK		MC CLAIN								
72018	200	BL	3 05	55 20	168 23	12 12			0 01754951	2 95	0 21			27
0112600		HARRISON B 1		OK		MC CLAIN								
82018	204	BL	2 44	1,274 02	3,111 07	224 03		468 58	0 01573225	48 94	3 53	7,37		38 0
82018	400	BL	0 45	12,228 06	5,532 74	398 09			0 01573225	87 04	6 23			80 8
82018	204	OR	1 52	1,274 02	1,933 58	139 38			0 00031275	0 60	0 04			0.56
02010	204		1 52	1,274 02	1,000 00	100 00		RECEIV		DM COM				0
											FANY			
						ASE DETACH BE								

## MERIT ENERGY COMPANY CHECK 10-20-18 CHECK STUBS



MERIT ENERGY COMPANY 13727 Noel Road, Suite 1200 Dallas, Texas 75240 972-528-1590 - Royalty Line www.meritenergy.com

Page 2 of 2

PAYE	E NAN	1E				PAYE	ENO	DATE	CHECK	NUMBER	A	MOUN	r
MAF		ND JAMES HARF	RISON FOU	NDATI	ON	10100	B7000	10/20/18	0004	1521045		\$6	28.46
Property #	DOI #	Property Name	State	•	County			Legal Decimal	•				
Sale Date	PC	TYP INT PRICE	GROSS	GROSS VALUE	GROSS TAX	GROSS	GROSS DEDUCTS	PAID INT	VALUE	OWNER TAX	OWNER DEDUCTS	ADJ CODE	NET
082018 00112601	400	OR 0 45 HARRISON B 2-31	8,926 48 OK	4,038 89	290 61 MC CLAIN			0 00031275	1 26	0 07			1 19
082018 082018 00112602	204 400 00002	BL 2 42 BL 0 38 HARRISON B 3-31 GAS	1,011 05 11,396 90 OK	2,443 54 4,303 00	175 96 309 60 MC CLAIN		480 33	3 0 01604500 0 01604500	39 21 69 04	2 82 4 95	7 71		28 68 64 09
082018 082018 00112602		BL 2 42 OR 1 80 HARRISON B 3-31 NGL	623 66 623 66 OK	1,507 30 1,120 34	108 54 78 74 MC CLAIN			0 01573225 0 00031279	23 71 0 35	1 70 0 02	4 82 0 01		17 19 0 32
082018	400	BL 0 39 OR 0 39	8,485 76 6,788 61	3,320 79 2,656 64	238 93 191 14			0 01573225 0 00031279	52 24 0 82	3 75 0 05			48 49 0 77
00112602 082018	00004 200	HARRISON B 3-31 GAS BL BL 4 40	ONLY OK 53 39	234 74	MC CLAIN 14 53		32 85	5 0 09859467	23 22	1 43	3 25		18 54

CURRENT CHECK YEAR TO DATE	OWNER         OWNER           VALUE         TAXES           702 78         50 07           5,752 83         409 33	OWNER DEDUCTS 24 25 251 61	NET SHARE 628 46 5,091 69	TOTAL CHECK	\$62
-------------------------------	--------------------------------------------------------------------------------------------------------------------	-------------------------------------	------------------------------------	-------------	------

## **MERIT ENERGY CHECK - 9-20-18 CHECK STUBS**

	THE FACE	JE THIS CHECK IS PHINTED	BLOC - THE C	BACK CONTAINS	AGIMOLATE			
	TP 13727 Noel Dallas, Texa		12	Controlled I	f America Disbursement merica, N.A. O County, Georg	No.	0004506859 64-1278 611	
4	972-628-15 www.merite	90 - Royalty Line nergy.com		PA	YEE NO.	DATE	PAY EXACTLY	
				101	0087000	09/20/18	\$500.07	
Pay to the order of		ed And 07/100 US Dolla HARRISON FOUNDATION NT					R 120 DAYS GY COMPANY	
	TULSA OK 74101	REC	CEIVED F	ROM COM	PANY	controlle	ER	<b>₽</b>
	"°000 <b>4</b> 506 8	359# 1061112'	788:	329 996	12110	I		

Front Image

## **MERIT ENERGY CHECK - 9-20-18 CHECK STUBS**

MARY AND JAMES HARRISON FOUNDATION       1010087000       09/20/2018       0004506859       \$500.         PC/Product Codes       Interest Types       ADJ Codes       Interest Types       ADJ Codes       Interest Types		Dallas, Texas 75240 972-628-1590 - Roya www meritenergy co	alty Line	2	https://sec Oildex.at 1 logging in	ure.OildexD -855-301-52 to the webs		ce with				
Construction         Interest Types         ADJ Codes         File Construction         File Construction           CXX-06 (BBLs)         WW-Working Interest 202-40 values         01-Non-Resident Allen Tax         06-Oktahoma Non-Resident Allen Tax         07-Oktahoma Non-Resident Allen Tax         07-Oktahoma Non-Resident Allen Tax         07-Oktahoma Non-Resident Allen Tax         07-Oktahoma Non-Resident Income Tax (MNACK)         SEP 2 5 2018           CXX-Chair Products (GALS/BBLS) OR-Overding Registry         05-Oktahoma Non-Resident Income Tax (MNACK)         SEP 2 5 2018         07-Oktahoma Non-Resident Income Tax (MNACK)         SEP 2 5 2018           CXX-Chair Products (GALS/BBLS) OR-Overding, transportation or other marketing fees where applicable         05-Oktahoma Non-Resident Income Tax (MNACK)         SEP 2 5 2018           CXX-Chair (CMS)         Semethering to some threading to one control the Tax Taba Parketing Taba National Semethering Tox (MNACK)         SEP 2 5 2018           Control on other marketing fees where applicable         Control on other marketing fees where applicable         CV:         Semethering Tox (MNACK)           Control on other marketing fees where applicable         Control on other marketing fees where applicable         CV:         Semethering Tox (MNACK)           Control on other marketing fees where applicable         Control on other marketing fees where applicable         CV:         Control othering fees where applicable           Control on other marketing fees where applicab	PAYEE NAME				PAYEE	NO	DATE	CHEC	KNUMBER	A	MOUNT	
VXC-01 (BLs)         VX-Working Interest         01-Non-Resident Allen Tax         09-Oklahoma Non-Resident Nam Tax         CLU Interest           VXC-0arginater         BL-Banchard         CA-40 Valuem Recovery         01-Backup Withholing Tax         12-Non-Resident Income Tax (MKROk)         SEP 2 5 2018           VXC-Network         CS-100 Add Valuem Taxes will no longer be witheld monthly.         To Backup Withholing Tax         12-Non-Resident Income Tax (MKROk)         SEP 2 5 2018           VXC-Network         CS-100 add Valuem Taxes will no longer be witheld monthly.         The decision will could in the pencid Merc Engraphicable         SY:           Concernsor With Wert was increased by 5%, and the increased value (ahow below as "Gross Value") was utilized as the basis for calculating Indowner Tax' and "Net Share"         SY:           Opport # DOL#         Property Alloc         GROSS	MARY AND JAMES	S HARRISON FO	UNDATI	ON	101008	7000	09/20/2018	000	4506859		\$50	)0.07
CXC-Gas (MCC) XXC-Contensite (Bis) XXC-Contensite br>XXC-Contensite (Bis) XXC-Contensite XXC-Contensite XXC-Contensite XXC-Contensite XXC-Contensite XXC-Contensite XXC-Contensite XXC-Contensite XXC-Contensite XXC-Contensite XXC-Contensite XXC-Contensite XXC-Contensite XXC-Contensite XXC-Contensite XXC-Contensite XXC-Contensite XXC-Contensite XXC-Contensite XXC-Contensite XXC-Contensite XXC-Contensite XXC-Contensite XXC-Contensite XXC-Contensite XXC-Contensite XXC-Contensite XXC-Contensite XXC-Contensite XXC-Contensite XXC-Contensite XXC-Contensite XXC-Contensite XXC-Contensite XXC-Contensite XXC-Contensite XXC-Contensite XXC-Contensite XXC-Contensite XXC-Contensite XXC-Contensite XXC-Contensite XXC-Contensite XXC-Contensite XXC-Contensite XXC-Contensite XXC-Contensite XXC-Contensite XXC-Contensite XXC-Contensite XXC-Contensite XXC-Contensite XXC-Contensite XX									RECEIV	EU		
grammer in Precised in S. Y. Merit, as preliminarily approved by the US District Court for the (bisinct of Kansas For purposes of calculating landowner royalities the actual dollar amount of net sales increated by Merit was increased by 5%, and the increased value (shown below as "Gross Value") was ubliced as the basis for calculating RI "Owner Value," "Owner Value," and "Net Share"           operity # Dol #         Property Name         State         County         Legal Decimal           ite         PC         INT         PRICE         QUANTITY         GROSS         GROSS         GROSS         GROSS         GROSS         GROSS         00016180         93.9         0.67           102113         00022         SEBSU A O10         0.67         6.688.16         GRAV         0.00105180         93.9         0.67           102113         00022         SEBSU B O0         0.89         1.44.237.0         1.277.127         GRAV         0.00011682         1.49         0.10           102113         0008         NE PURDY PLANT REV (R)-NOL.         CK         327.17         GRAV         22.11         0.00011682         0.04           102113         0008         NE PURDY PLANT REV (R)-NOL.         CK         327.17         GRAV         20.11         0.00011682         0.04           102114         00005         SEBSU B O9         PO.0	XX-Gas (MCF) XX-Condensate (BBLs) XX-Plant Products (GALS/BBLS) XX-Sulfur (TONS) Deductions may include compress colorado and Wyoming Ad Valore or a copy of Mert's Privacy Policy	RI-Royalty Interest C BL-Blanchard C OR-Overriding Royalty C ion, processing, gathering C int taxes will no longer be wit , go to mentenergy com or c	2-Ad Valorem I 4-Utah State Ta 5-Colorado Sta 6-Interest Paid ransportation of hheld monthly ontact the "Leg	Recovery 1 ax 1 te Tax 1 r other marketing f The deduction wi al Department" at	10-Backup Withh 12-Non-Resident 17-Other Settlem fees where appli ill occur in the pet the address or p	nolding Tax Income Tax (NM eent Differences cable prod Merit Energ phone number a	//&OK) IV Company pays the bove	JY: taxes to the MINEH	AT MANAGEN	ENT-TUILS	A	
PC         INT         PRICE         QUANTITY         VALUE         TAX         TRANSP.         DEDUCTS         PAID INT         VALUE         TAX         DEDUCTS         CODE           102113         00022         SEBSU A 010         0K         6820 54         642 75         0.00105180         7.03         0.51         0.51         0.51         0.51         0.51         0.51         0.51         0.51         0.51         0.51         0.51         0.51         0.51         0.51         0.51         0.51         0.51         0.51         0.51         0.51         0.51         0.51         0.51         0.51         0.51         0.51         0.51         0.51         0.51         0.51         0.51         0.51         0.51         0.51         0.51         0.51         0.51         0.51         0.51         0.51         0.51         0.51         0.51         0.51         0.51         0.51         0.51         0.51         0.51         0.51         0.51         0.51         0.51         0.51         0.51         0.51         0.51         0.51         0.51         0.51         0.51         0.51         0.51         0.51         0.51         0.51         0.51         0.51         0.51	greement in Freebird, Inc v Merri roceeds received by Merri was in operty # DOI # Property Name	t, as preliminarily approved b creased by 5%, and the incre S	y the UŠ Distric ased value (sh tate	ct Court for the Dis own below as "Gr County	strict of Kansas oss Value") was	For purposes of utilized as the b	calculating landown asis for calculating F	er royalties t I "Owner Va	he actual dollar lue," "Owner Ta	amount of n x" and "Net S	et sales Share "	
2016       100       Ri       70.45       1.26 71       6.926 54       642 75       C 00105180       9.39       0.67         102115       0006       NGL PURDY PLANT REV (R)-NCL'S       OK       GARVIN       000101580       703       051         102115       0006       NGL PURDY PLANT REV (R)-NCL'S       OK       GARVIN       000011682       1.49       0.10         102115       0006       NE       0948       522       362 71       GARVIN       000011682       0.04         102115       0006       NE       948       522       362 71       GARVIN       000011682       0.04         102114       0000       NE       70.43       1197       843 56       0000101682       0.04         102114       0000       NE       70.43       105 74       231       534       0000050510       2.08       0.15         102114       0001       SEBSUB B P9 P10       OK       GRADY       GRADY       000352820       2.17       0.15         102114       0001       RESSUB B P9       70.43       967       67 50 26       000050400       0.35       0.02         10214       0001       RF1 A 1.5       OK       GRAVIN	ate PC INT I	PRICE QUANTITY	VALUE	TAX			PAID INT					NE SHA
Ti22113       00066       NGL PURDY PLANT REV (RI)-NCL'S       OK       GARVIN         102113       00068       NE PURDY PLANT REV (RI)-OIL       OK       GARVIN       000011682       149       010         102113       00068       NE PURDY PLANT REV (RI)-OIL       OK       GRADY       00011682       0.04         102114       00005       SEBSSU B 09       12,771 27       918 89       0.00011682       0.04         102114       00007       SEBSSU B 09       T0 43       1197       843 20       GRADY       0.00140250       118       0.08         10214       0007       SEBSSU B P9 P10       OK       GRADY       0.00280510       2.08       015         10214       0010       SEBSSU B P9 P10       OK       GRADY       0.00352820       2.17       0.15         10214       0018       ESBSSU B 9       OK       GRADY       0.00352820       3.00       0.21         10214       0016       ESBSSU B 9       OK       GRADY       0.00352820       3.00       0.21         10214       0017       REV 70 43       9.91       697 7       5.026       0.00050400       0.35       0.02         10218       0010       REV 7043 <td< td=""><td>2018 100 RI</td><td>70 45 126 71</td><td>8,926 54</td><td>642 75</td><td></td><td></td><td></td><td>9 39 7 03</td><td></td><td></td><td></td><td></td></td<>	2018 100 RI	70 45 126 71	8,926 54	642 75				9 39 7 03				
102113       0006s       NE       PURDY PLANT REV (RI)-OIL       OK       GARVIN         10214       0000       SEBSUB B C9       69       522       362 71       26 11       000011682       0.4         10214       0000       SEBSUB B C9       0K       843 20       60 71       0.001140250       118       0.08         10214       0000       SEBSUB B P9 P10       0K       GRADY       60 71       0.00140250       118       0.08         10214       0001       SEBSUB B P9 P10       0K       GRADY       61 462       GRADY       0.00352820       217       0.15         10214       00016       SEBSSU B S9       0K       GRADY       647 6       GRADY       0.00352820       300       021         10114       0016       SEBSSU B S9       0K       GRADY       50 26       0.00050400       0.35       0.02         10218       100       RL       167       253 81       424 23       30 56       0.01171875       136 73       9 85         10218       0001       TAFT A 1-5       0K       GARVIN       011711875       142       0.35       0.02         10218       000       TAFT A 1-5       0K       GARVIN<	102113 00066 NGL PURDY PI	LANT REV (RI)-NGL'S C	K	GARVIN								
DD18         100         Ri         70 43         11 97         843 20         60 71         0 00140250         118         008           D014         0007         SEBSSU B P9 P10         0K         GRADY         53 44         0 00280510         2 08         0 15           D018         100         RI         70 43         10 54         K         742 31         53 44         0 00280510         2 08         0 15           D018         100         RI         70 43         10 54         K         742 31         GRADY         0 00352820         2 17         0 15           D0214         00016         SEBSUB B 99         0 K         GRADY         GRADY         0 00352820         3 00         0 21           D0214         00016         SEBSUB B 59         0 K         GRADY         GRADY         0 00352820         3 00         0 21           D0218         100 RI         70 43         9 91         69 797         50 26         0 00050400         0 35         0 02           D18         204         BL         167         253 81         424 23         30 56         0 01171875         14 97         0 35           D18         400         BL         0 47 <td>102113 00068 NE PURDY PL/ 2018 300 RI</td> <td>ANT REV (RI)-OIL C 69 48 5 22</td> <td>K 362 71</td> <td>GARVIN 26 11</td> <td></td> <td></td> <td>0 00011682</td> <td></td> <td></td> <td></td> <td></td> <td></td>	102113 00068 NE PURDY PL/ 2018 300 RI	ANT REV (RI)-OIL C 69 48 5 22	K 362 71	GARVIN 26 11			0 00011682					
2018       100       RI       70.43       10.54       742.31       53.44       0.00280510       2.08       0.15         102114       00010       SEBSSU B G9       OK       GRADY       44.26       0.00352820       2.17       0.15         102114       00010       SEBSSU B R9       OK       GRADY       611.8       0.00352820       3.00       0.21         102114       00016       SEBSSU B S9       OK       GRADY       67.07       50.26       0.00050400       0.35       0.02         102114       00016       RI       70.43       165.66       11.667.86       840.08       0.01171875       136.73       9.85         10218       100       BL       167       253.81       424.23       30.56       0.01171875       13.46       0.96         10218       0001       TAFT A 2-5       OK       GARVIN       GARVIN       0.01171875       13.46       0.96         10218       204       BL       167       225.82       377.50       27.20       0.01171875       4.42       0.31       .57         10218       400       BL       0.52       3.635.47       1.877.90       27.20       0.01171875       4.42       0.	2018 100 RI	70 43 11 97	843 20	60 71			0 00140250	1 18	0 08			
2018       100       Ri       70 44       8 73       614 62       GRADY       2 17       0 15         102114       00013       SEBSSU B R9       0K       GRADY       61 18       0 00352820       3 00       0 21         102114       00016       SEBSSU B S9       0K       GRADY       61 18       0 00352820       3 00       0 21         102114       00016       SEBSSU B S9       0K       GRADY       0       000050400       0 35       0 02         102114       00016       RI       70 43       165 66       11,667 86       840 08       0 01171875       136 73       9 85         10218       100       BL       1 67       253 81       424 23       30 56       0 01171875       4 97       0 35         108       204       BL       1 67       225 82       377 50       GARVIN       0       0 01171875       4 42       0 31       .         105446       00001       TAFT A 2-5       0K       GARVIN       0       0 01171875       4 42       0 31       .       .       .       .       .       0 01171875       4 42       0 31       .       .       .       .       .       0 01171875	2018 100 RI	70 43 10 54	742 31	53 44			0 00280510	2 08	0 15			
2018       100       Ri       70 43       12 07       849 76       61 18       0 00352820       3 00       0 21         102114       00016       SEBSSU B S9       0K       GRADY       50 26       0 00050400       0 35       0 02         102598       00001       TAFT A 1-5       0K       GRADY       50 26       0 00050400       0 35       0 02         102598       0001       TAFT A 1-5       0K       GARVIN       01171875       136 73       9 85         2018       100       BL       167       253 81       424 23       30 56       0 01171875       4 97       0 35         2018       400       BL       0 47       2,430 36       1,150 39       82 77       0 01171875       13 48       0 96         105446       0001       TAFT A 2-5       0K       GARVIN       01171875       21 96       157         12270       0001       PAUL 1-31       0K       MC CLAIN       01171875       21 96       157         112280       0002       WALLENBERG 1.31 GAS       0K       MC CLAIN       000344967       1 91       0 28         112280       0002       WALLENBERG 1.31 ROSL       0K       MC CLAIN       000	2018 100 RI	70 44 8 73	614 62	44 26			0 00352820	2 17	0 15			
1010       Ri       70 43       9 91       697 97       50 26       0 00050400       0 35       0 02         102598       00001       TAFT A 1-5       OK       GARVIN       GARVIN       0 01171875       136 73       9 85         1018       204       BL       1 67       253 81       424 23       30 56       0 01171875       4 97       0 35         1018       204       BL       0 47       2,430 36       1,150 39       82 77       0 01171875       4 97       0 35         105446       00001       TAFT A 2-5       OK       GARVIN       0 01171875       4 42       0 31          1018       204       BL       0 52       3,855 47       1,873 38       134 79       0 01171875       21 96       157         112270       00001       PAUL 1-31       OK       MC CLAIN       MC CLAIN       0 28         112289       0002       WALLENBERG 1-31 GAS       OK       MC CLAIN       MC CLAIN       0 00344967       1 41       0 28         112289       00003       WALLENBERG 1-31 NGL       OK       MC CLAIN       MC CLAIN       MC CLAIN       0 00344963       5 56       0 41       1 04       0 28       112289	2018 100 RI	70 43 12 07	849 76	61 18			0 00352820	3 00	0 21			
D018       100       BL       70 43       165 66       11,667 86       840 08       0.01171875       136 73       985         D018       204       BL       167       253 81       424 23       30 56       0.01171875       136 73       985         D018       204       BL       0 47       2,430 36       1,150 39       82 77       0.01171875       13 48       0.96         D018       204       BL       1 67       225 82       377 50       27 20       0.01171875       4 42       0.31          D018       204       BL       0 52       3,635 47       1,873 38       134 79       0.01171875       21 96       157         D1270       0001       PAUL 1-31       OK       MC CLAIN       0.00344967       1 41       0.28         D18       204       BL       0.40       1,409 09       558 81       40 01       0.00344967       1 92       0.15         D128       2040       BL       0.33       7,381 12       MC CLAIN       MC CLAIN       0.00344963       8 31       0.56       0.41       1.04         D1289       00000       WALLENBERG 1.31 ROYALTY       OK       MC CLAIN       MC CLAIN       0.	2018 100 RI	70 43 9 91	697 97	50 26				0 35	0 02			
2018         204         BL         1 67         225 82         377 50         27 20         0 01171875         4 42         0 31         .           2018         400         BL         0 52         3,635 47         1,873 38         134 79         0 01171875         21 96         1 57         .         .         .         .         0 01171875         21 96         1 57         .         .         .         .         .         .         .         .         .         .         .         .         .         .         .         .         .         .         .         .         .         .         .         .         .         .         .         .         .         .         .         .         .         .         .         .         .         .         .         .         .         .         .         .         .         .         .         .         .         .         .         .         .         .         .         .         .         .         .         .         .         .         .         .         .         .         .         .         .         .         .         .         .	2018 100 BL 2018 204 BL 2018 400 BL	70 43 165 66 1 67 253 81 0 47 2,430 36	11,667 86 424 23 1,150 39	840 08 30 56 82 77			0 01171875	4 97	0 35			1
2018         204         BL         2 24         183 02         409 90         0.03         80 51         0.00344967         1 41         0.28           2018         400         BL         0.40         1,409 09         558 81         40 21         0.00344967         1 92         0.15           2018         204         BL         2.39         675 84         1,612 75         116 13         301 79         0.00344967         1 92         0.15           2018         204         BL         2.39         675 84         1,612 75         116 13         301 79         0.00344967         1 92         0.15           2018         2000         WALLENBERG 1-31 NGL         OK         MC CLAIN         MC CLAIN         0.00344963         8 31         0.58           2018         2000         WALLENBERG 1-31 ROYALTY         OK         MC CLAIN         MC CLAIN         0.01754951         3 11         0.22           2018         2000         BL         2.87         61 71         177 34         12 78         0.01754951         3 11         0.22           2018         2.04         BL         2.48         1,237 84         3.066 44         220 82         453 82         0.01754255         48 2	2018 204 BL 2018 400 BL	1 67 225 82 0 52 3,635 47	377 50 1,873 38	27 20 134 79								;
112289     00002     WALLENBERG 1-31 GAS     OK     MC CLAIN       1018     204     BL     2 39     675 84     1,612 75     116 13     301 79     0 00344963     5 56     0.41     1 04       1018     400     BL     0 33     7,381 12     2,406 45     173 15     0 00344963     8 31     0 58       1018     200     BL     2 37     61 71     177 34     12 78     0 01754951     3 11     0 22       1018     204     BL     2 48     1,237 84     3,066 44     220 82     453 82 0 01573225     48 24     3 48     7 14	2018 204 BL 2018 400 BL	2 24 183 02 0 40 1,409 09	409 90	0 03 40 21		80 51	0 00344967 0 00344967		0 15	0 28		
I12289         00003         WALLENBERG         1.31 NGL         OK         MC CLAIN           2018         400         BL         0.33         7,381 12         2,406 45         173 15         0.00344963         8.31         0.58           112289         00004         WALLENBERG         1.31 ROYALTY         OK         MC CLAIN         0           2018         200         BL         2.87         61.71         177.34         12.78         0.01754951         3.11         0.22           1/2600         00001         HARRISON B 1-31         OK         MC CLAIN         MC CLAIN         0           1/2600         0001         HARRISON B 1-31         OK         MC CLAIN         3.066 44         220 82         453 82 0.01573225         48.24         3.48         7.14	12289 00002 WALLENBERG 2018 204 BL	1-31 GAS C 2 39 675 84	K 1,612 75	MC CLAIN 116 13		301 79				1 04		
2018 200 BL 2.87 61.71 177.34 12.78 0.01754951 3.11 0.22 12600 00001 HARRISON B.1-31 OK MC CLAIN MC 0.21 018 204 BL 2.48 1,237.84 3,066.44 2.20.82 453.82.0.01573225 48.24 3.48 7.14	12289 00003 WALLENBERG 2018 400 BL	1-31 NGL C 0 33 7,381 12	K 2,406 45	MC CLAIN 173 15			0 00344963					
2018 204 BL 2 48 1,237 84 3,066 44 220 82 453 82 0 01573225 48 24 3 48 7 14	2018 200 BL	2 87 61 71	177 34	12 78			0 01754951	3 11	0 22			
	2018 204 BL	2 48 1,237 84	3,066 44	220 82		453 82				7 14		

## MERIT ENERGY CHECK - 9-20-18 CHECK STUBS



MERIT ENERGY COMPANY 13727 Noel Road, Suite 1200 Dallas, Texas 75240 972-628 15590 - Royalty Line www.meritenergy.com

Page 2 of 2

PAYE	E NAM	1E				PAYE	E NO.	DATE	CHECK	NUMBER		MOUNT	-
MAF		ND JAMES H	HARRISON FO	OUNDATI	ON	10100	87000	09/20/18	000	4506859		\$50	0.07
roperty #	DOI #	Property Name		State	County	L		Legal Decimal					
ale	PC	TYP INT PRIC	GROSS	GROSS VALUE	GROSS TAX	GROSS TRANSP	GROSS DEDUCTS	PAID INT	VALUE	OWNER TAX	OWNER	ADJ. CODE	NET
72018 72018 0112601	204 400		54 1,237 84 44 8,645 31	1,905 88 3,825 71 OK	137 39 275 25 MC CLAIN			0 00031275 0 00031275	0 60 1 20	0 04 0 07			1
72018 72018	00001 204 400	BL 2 BL 0	43 953 78 39 10,589 78	2,317 77 4,097 19 OK	166 90 294 80 MC CLAIN		448 6	5 0 01604500 0 01604500	37 19 65 74	2 68 4 71	7 20		2
0112602 72018 72018	00002 204 204	OR 1	43 618 16 82 618 16	1,502 18	108 17 78 85 MC CLAIN			0 0 01573225 5 0 00031279	23 63 0 35	1 69 0 02	4 73 0 01		1
0112602 72018 72018	00003 400 400	OR 0	40 8,294 41 40 6,635 53	3,329 45 2,663 56	239 56 191 66			0 01573225 0 00031279	52 37 0 84	3 75 0 06			4
0112602 22018 42018 72018	00004 200 200 200	BL 0	GAS BL ONLY 00 0 00 00 0 00 31 51 83	OK -55 92 36 07 223 64	MC CLAIN -2 22 2 63 13 81		-0 5	9 0 09859467 6 0 09859467 8 0 09859467	-5 52 3 56 21 99	-0 26 0 29 1 40	-2 46 -0 10 3 20		1

CURRENT CHECK
---------------

### Front Image

• • • • • • • •	THE ACE OF THE CHECK & PRINTE	) B. U THE BACK CONTAINS A SIMULA	TO WATERRARS	1947 - 19 1
	MERIT ENERGY COMPANY 13727 Noel Road, Suite 1200 Dallas, Texas 75240 972-628-1590 - Royalty Line	Bank Of America Controlled Disbursemen Bank of America, N.A. Atlanta, Dekalb County, Geo	no.	0004494748 611
	www.meritenergy.com	PAYEE NO.	DATE	PAY EXACTLY
		1010087000	08/20/18	\$357.07
	PAY EXACTLY Three Hundred And Fifty Seven An	d 07/100 US Dollars		
Pay to the order of	MARY AND JAMES HARRISON FOUNDATION C/O BOKF, NA, AGENT P O BOX 3499	RECEIVED FROM COMPANY	ť	
	TULSA OK 74101		gie Abrrington CONTROLLER	2 2 2
	<b>**************************</b> * <b>***</b> ******	788: 329 996 1211;	II <b>-</b>	

## **MERIT ENERGY CHECK - 8-20-18 CHECK STUBS**

	MERIT ENER 13727 Noel Road, Dallas, Texas 752 972-628-1590 - Ro www.mentenergy	40 oyalty Line	To sign up for Dire payment detail onl https://secure.Oild Oildex at 1-855-301 logging in to the w	ine, please visit exDX.com/merit. Co -5241 for assistance	ontact	Page 1 of 2
PAYEE NAME	×.	TION OC	PAYEE NO	DATE	CHECK NUMBER	AMOUNT
MARY AND JAME	S HARRISON F	OUNDATION	1010087000	08/20/2018	0004494748	\$357.07
PC/Product Codes	Interest Types	ADJ Co		Al T	RECEIVE	D
1XX-Oil (BBLs) 2XX-Gas (MCF)	WI-Working Interest	01-Non-Resident Alien Tax 02-Ag Valorem Recovery	09-Oklahoma Non-Resident 10-Backup Withholding Tax	Allen Tax		
3XX-Condensate (BBLs) 4XX-Plant Products (GALS/BBLS)	RI-Royalty Interest BL-Blanchard OR-Overriding Royalty	04-Utah State Tax 05-Colorado State Tax	12-Non-Resident Income Tax 17-Other Settlement Differen		AUG 212	018
7XX-Sulfur (TONS)		06-Interest Paid				
Deductions may include compress Colorado and Wyoming Ad Valore For a copy of Merit's Privacy Polic Landowner Royalties (designated agreement in Freebird, Inc v Meri proceeds received by Merit was in	em taxes will no longer be y, go to mentenergy com o as RI below) on natural ga at, as preliminantly approve	withheld monthly The deduction or contact the "Legal Department" as, natural gas liquids and helium	will occur in the period Merit E at the address or phone numb produced from Kansas wells h District of Kansas For purpose	er above have been calculated as pr s of calculating landowne	ovided by the terms of the p	NT TI I SA mount of net sales

Property # DO! # Property Name State County Legal Decimal OWNER OWNER OWNER TYP GROSS GROSS GROSS GROSS GROSS ADJ NET Sale Date PC INT PRICE QUANTITY VALUE TAX TRANSP DEDUCTS PAID INT VALUE TAX DEDUCTS CODE SHARE GRADY 590 92 18 18 00102113 00022 062018 100 SEBSSU A O10 OK 123 48 0 00105180 66 47 8.20/ 37 RI RI 0 80 0 61 0 50 8 02 062018 300 66 48 97 39 6,474 87 0 00105180 6.31 00102113 00066 062018 400 00102114 00005 NGL PURDY PLANT REV (RI)-NGL'S OK GARVIN 875 22 0 00011682 14,556 56 12,164 22 1 42 0 10 1 32 RI 084 SEBSSU B O9 OK GRADY 66 45 168 17 0 00140250 062018 100 RI 35 15 2,335 58 3 28 0 23 3 05 148 04 GRADY 00102114 00007 SEBSSU B P9 062018 100 RI 00102114 00010 SEBSSU B Q9 SEBSSU B P9 P10 OK 66 45 30 94 2,056 12 0 00280510 577 0 42 5 35 OK 25 62 0 00352820 062018 100 RI 66 45 1,702 43 601 0 44 5 57 00102114 00013 SEBSSU B R9 062018 100 RI 00102114 00016 SEBSSU B S9 35 42 OK GRADY 0 00352820 66 45 2,353 77 169 48 8 30 0 60 7 70 GRADY 29 09 139 20 062018 100 RI 66 45 1,933 33 0 00050400 0.97 0 07 0 90 00102598 00001 062018 204 TAFT A 1-5 BL 230 20 OK GARVIN 28 06 71 79 0 32 0 82 1 69 389 56 0 01171875 4 57 11 69 4 25 10 87 
 062018
 204

 062018
 400

 00105446
 00001

 062018
 204

 062018
 204

 062018
 400

 00112270
 00001
 0 45 2.207 97 BL 997 84 0 01171875 OK TAFT A 2-5 GARVIN 201 50 B 1 69 119 03 14 52 68 61 0 01171875 2 36 017 2 19 10 39 0 49 953 34 0 01171875 BL PAUL 1-31 1,933 36 OK MC CLAIN 062018 204 062018 400 00112289 00002 2 21 RI 155 54 343 12 0.02 66 50 0 00344967 1 18 1 50 0 23 0 95 1 39 BL 0 39 WALLENBERG 1-31 GAS 1,120 84 436 62 31 38 0 00344967 011 OK MC CLAIN 1,766 86 748 18 127 24 062018 339 09 0 00344963 204 BI 2 36 6 10 0 45 1 17 4 48 00112289 00003 062018 400 00112289 00004 WALLENBERG 1-31 NGL MC CLAIN 178 69 OK B 8,185 10 2,483 56 0 00344963 BL 0 30 WALLENBERG 1-31 ROYALTY 8 55 0 60 7 95 OK MC CLAIN 83 39 17 40 0 01754951 052018 200 BL 290 241 59 424 031 3 93 00112600 00001 062018 204 062018 400 HARRISON B 1-31 BL 2 MC CLAIN 216 89 344 95 OK 2 51 0 41 1,198 89 3,012 00 442 81 0 01573225 47 39 341 697 37 01 5 42 0 04 0 07 BL 0 OR 1 OR 0 HARRISON B 2-31 11,555 75 1,198 89 8,435 70 4,794 19 1,872 00 3,499 76 75 42 0 59 1 09 70 00 0 55 1 02 0 01573225 062018 400 062018 204 062018 400 00112601 00001 1 56 134 94 251 82 0.00031275 0 00031275 OK MC CLAIN

PLEASE DETACH BEFORE PRESENTING FOR PAYMENT

## MERIT ENERGY CHECK - 8-20-18 CHECK STUBS



MERIT ENERGY COMPANY 13727 Noel Road, Suite 1200 Dallas, Texas 75240 972-628-1559 - Royalty Line www.meritenergy.com

Page 2 of 2

PAYE	E NAN	1E				PAYE	ENO	DATE	CHECK	NUMBER	A	MOUNT	
MAF	MARY AND JAMES HARRISON FOUNDATION			ON	1010087000 08/20/18		0004	0004494748		\$357.			
Property #	DOI#	Property Name	Śt	ate	County			Legal Decimal					
Sale Date	PC	TYP INT PRIC	GROSS E QUANTITY	GROSS VALUE	GROSS TAX	GROSS	GROSS DEDUCTS	PAID INT	VALUE	OWNER TAX	OWNER DEDUCTS	ADJ	NET
062018 062018 00112602	204 400 00002	BL 23 BL 03 HARRISON B 3-31	8 10,632.09	2,456 75 4,028 10	176 91 289 82 MC CLAIN		469 03	0 01604500 0 01604500	39 42 64 64	2 84 4 65	7 53		29 05 59 99
062018 062018	204 204	BL 23 OR 18 HARRISON B 3-31	9 623 86 3 623 86	1,488 12 1,140 90	107 16 80 20 MC CLAIN			0 01573225 0 00031279	23 41 0 36	1 68 0 02	4 62 0 01		17 11 0 33
00112602 062018 062018	00003 400 400	BL 03 OR 03 HARRISON B 3-31 0	9 7,800 30 9 6,240 24	3,065 52 2,452 42	220 57 176 45 MC CLAIN		-	0 01573225 0 00031279	48 23 0 75	3 46 0 06			44 77 0 69
00112602 012018 062018	00004 200 200	BL 39	0 0 00	-60 77 200 47	-2 81 12 19			0 09859467 0 09859467	-6 01 19 76	-0 33 1 21	-2 14 3 08		-3 54 15 47

CURRENT CHECK	OWNER VALUE 407 60 4.488 61	OWNER TAXES 29 06 319 13	OWNER DEDUCTS 21 47 206 32	NET SHARE 357 07 3 963 16	TOTAL CHECK	\$357.07
YEAR TO DATE		319 13	206 32	3,963 16		

## **MERIT ENERGY CHECK - 7-20-18 CHECK STUBS**

	THE FACE OF THIS CHECK IS PRINTED BLUE	- THE BACK CO	NTAINS A SIMULATED	WATERMARK	
	MERIT ENERGY COMPANY 13727 Noel Road, Suite 1200 Dallas, Texas 75240 972-628-1590 - Royalty Line	C	Bank Of America ontrolled Disbursement Bank of America, N.A. ta, Dekalb County, Georg	/ No.	0004484865 <u>64-1278</u> 611
	www.meritenergy.com		PAYEE NO.	DATE	PAY EXACTLY
			1010087000	07/20/18	\$502.75
Pay to the order of	PAY EXACTLY Five Hundred And Two And 75/100 US I MARY AND JAMES HARRISON FOUNDATION C/O BOKF, NA, AGENT P O BOX 3499 TULSA OK 74101		FROM COMPA	void after MERIT ENERG ANY ie Abrington CONTROLLEF	
	"OOO4484865" CG1112788	<b>: 3</b> 29	996 1211#		

Front Image

## MERIT ENERGY CHECK - 7-20-18 CHECK STUBS

	Dallas, Texas 75240 972-628-1590 - Royalty Line www.meritenergy.com						To sign up for Direct Deposit or to view your payment detail online, please visit https://secure.OildexDX.com/merit.Contact Oildex at 1-855-301-5241 for assistance with logging in to the website.					/	/	
PAYE	ENAN	ΛE					PAYEE NO DATE			CHECI	KNUMBER		AMOUNT	
MAR	Y A	ND JAME	ES HARRI	SON FO	JNDATI	ON	10100	87000	07/20/2018	3 000	4484865		\$5	02.75
7XX-Sulfu Deduction Colorado a For a copy Landowne agreemen	BLs) (MCF) ensate Produc r (TONS s may ii and Wyo of Men er Royali t in Free	(BBLs) tts (GALS/BBL: 5) nclude compre oming Ad Valo it's Privacy Pol ites (designate ebird, inc v Me	icy, go to meriter d as RI below) or erit, as preliminar	nterest 01 erest 02 i 04 g Royalty 05 06 g, gathering, tra b longer be with hergy com or co n natural gas, m nly approved by	held monthly ntact the "Leg atural gas liqu the US Distri	Recovery ax ate Tax r other marketing The deduction v gal Department" a uids and helium p ct Court for the D	09-Oklahoma N 10-Backup With 12-Non-Residen 17-Other Settler fees where appl vill occur in the p at the address or produced from Ka istrict of Kansas	holding Tax ht Income Tax (h ment Difference: licable penod Merit Ene phone number ansas wells haw For purposes of	IM&OK) s rgy Company pays	남Y the taxes to the is provided by th wher royalties th	ne terms of the ne actual dollar	proposed so amount of r	ettlement net sales	
Property #	DOI#	Property Nan	ne	Sta	te	County			Legal Decimal					
Sale		TYP		GROSS	GROSS	GROSS	GROSS	GROSS		OWNER	OWNER	OWNER		NE
Date 00102113		INT SEBSSU A C	210	QUANTITY OK	VALUE	TAX GRADY	TRANSP.	DEDUCTS	PAID INT	VALUE		DEDUCTS	CODE	SHAI
	100 300	RI RI	69 06 69 07	117 58 96 95	8,119 93 6,696 29	584 66 482 12			0 00105180 0 00105180	8 54 7 04	0 60 0 51			
052018	00066 400 00068	RI	PLANT REV (RI) 0 96 LANT REV (RI)-0	13,317 48	12,773 76	GARVIN 919 07 GARVIN			0 00011682	1 49	0 10			
052018	300 00005	RI SEBSSU B O	68 09	5 08 0K	345 92	24 91 GRADY			0 00011682	0 04				
052018	100 00007	RI SEBSSU B P	69 04	36 38 OK	2,511 75	180 83 GRADY			0 00140250	3 52	0 24			
052018	100 00010	RI SEBSSU B Q	69 04	32 03 OK	2,211 20	159 20 GRADY			0 00280510	6 20	0 43			
052018	100 00013	RI SEBSSU B R	69 04	26 52 OK	1,830 83	131 83 GRADY			0 00352820	6 46	0 45			
052018	100 00016	RI SEBSSU B S	69 04	36 66 OK	2,531 31	182 24 GRADY			0 00352820	8 93	0 65			
052018	100	RI TAFT A 1-5	69 04	30 11 OK	2,079 16	149 71 GARVIN			0 00050400	1 05	0 07			
052018	100 204	BL BL	69 04 1 35	165 53 298 69	11,428 84 401 96	822 89 28 96			0 01171875 0 01171875	133 93 4 71	9 65 0 33			12
052018	400	BL TAFT A 2-5	0 48	2,918 81 OK	1,391 78	100 13 GARVIN			0 01171875	16 30	1 17			1
	204 400	BL BL	1 35 0 53	207 67 3,504 98	279 46 1,851 48	20 14 133 23			0 01171875 0 01171875	3 27 21 70	0 23 1 56			2
00112270	00001 204	PAUL 1-31 BL	1 93	178 10 OK	344 55	MC CLAIN 0 03		74 7	5 0 00344967	1 19	100	0 26		•
052018	400	BL WALLENBER	0 42	1,224 34 OK	517 39	37 23 MC CLAIN			0 00344967	1 78	0 12			
052018	204	BL	1 98	1,058 40 OK	2,092 90	150 74 MC CLAIN		458 6	4 0 00344963	7 22	0 53	1 58		
052018	400 00004	BL	0 32 G 1-31 ROYALT	11,207 28	3,594 50	258 63 MC CLAIN			0 00344963	12 40	0 88			1
042018	200 00001	BL HARRISON B	214	75 90 OK	162 80	11 73 MC CLAIN			0 01754951	2 86	0 21			
052018	204 400	BL BL	2 11 0 41	1,305 74 12,403 15	2,757 13 5,089 23	198 58 366 16		475 2	9 0 01573225 0 01573225	43 38 80 06	3 12 5 75	7 48		3 7
			RECEIVE			1734 ALV								

## MERIT ENERGY CHECK - 7-20-18 CHECK STUBS



MERIT ENERGY COMPANY 13727 Noel Road, Surte 1200 Dallas, Texas 75240 972-628 - 1559 - Royalty Line www.meritenergy.com

PAYE	E NAM	ΛE				PAYE	ENO	DATE	CHECK	NUMBER		AMOUNT	-
MAF	MARY AND JAMES HARRISON FOUNDATION			10100	87000	07/20/18	000	4484865		\$50	02.75		
Property #	DOI#	Property Name	10000000000000000000000000000000000000	State	County			Legal Decimal					
Sale Date	PC	TYP INT PRIC	GROSS CE QUANTITY	GROSS VALUE	GROSS TAX	GROSS TRANSP	GROSS DEDUCTS	PAID INT	VALUE	OWNER TAX	OWNER DEDUCTS	ADJ CODE	NET
052018 052018 00112601	204 400 00001	OR 1 OR 0 HARRISON B 2-31						0 00031275 0 00031275	0 54 1 16	0 04			0 50 1 07
052018	204 400	BL 2 BL 0	05 1,062 83 41 10,454 48	2,177 80	156 86 310 18		474 24	0 01604500 0 01604500	34 94 69 19	2 51 4 97	7 61		24 82 64 22
00112602 052018 052018	00002 204 204	OR 1	05 654 85 59 654 85	1,341 87 1,042 36	MC CLAIN 96 64 73 31			0 01573225 0 00031279	21 11 0 33	1 52 0 02	4 79 0 01		14 80 0 30
00112602 052018 052018	00003 400 400	OR 0	41 7,775 59 41 6,220 47	2,537 39	182 57			0 01573225 0 00031279	49 90 0 79	3 60 0 05			46 30 0 74
00112602 052018	00004 200	HARRISON B 3-31 BL 3	GAS BL ONLY 73 51 93	OK 193 93	MC CLAIN 10 87		42 94	0 09859467	19 11	1 05	4 21		13 85

Page 2 of 2

	OWNER	OWNER	OWNER	NET		
	VALUE	TAXES	DEDUCTS	SHARE	TOTAL CHECK	
CURRENT CHECK	569 14	40 45	25 94	502 75	TOTAL CHECK	\$50
YEAR TO DATE	4,081 01	290 07	184 85	3,606 09		

## **MERIT ENERGY CHECK - 6-20-18 CHECK STUBS**

	Front I	-		
	MERIT ENERGY COMPANY 13727 Noel Road, Suite 1200 Dallas, Texas 75240 972-628-1590 - Royalty Line	Bank Of America Controlled Disbursement Bank of America, N.A. Atlanta, Dekalb County, Georgia	// No.	0004472172 64-1278 811
1	www.meritenergy.com	PAYEE NO. 1010087000	DATE 06/20/18	PAY EXACTLY
Pay to the order of	MARY AND JAMES HARRISON FOUNDATION C/O BOKF, NA, AGENT P O BOX 3499		VOID AFTER MERIT ENERG	
	TULSA OK 74101	<u></u> 329 996 1211"	Abrington	<b>₽</b>

## MERIT ENERGY CHECK - 6-20-18 CHECK STUBS

₫	P	MERIT E 13727 Noel Dallas, Texa 972-628-153 www.meriter	Road, Suite as 75240 90 - Royalty	e 1200	ANY	payment of https://sei Oildex at	p for Direct detail online cure.Oildex	Deposit or to v please visit DX.com/merit. 241 for assista site.	view your Contact	COMPA	Page 1 c	ıf 2	
PAYEE NA	ME					PAYE	E NO	DATE	CHECH	< NUMBER		AMOUN	Т
MARY A	ND JAMES	S HARRIS	ON FOU	NDATI	ON	10100	87000	06/20/2018	000	4472172	5	\$4	73.82
7XX-Sulfur (TON Deductions may Colorado and W For a copy of Me Landowner Roya agreement in Fre	e (BBLs) icts (GALS/BBLS) IS) include compress yoming Ad Valorei nrt's Privacy Policy alties (designated a sebird, Inc v Merri	ion, processing, g m taxes will no lor , go to meritenerg as RI below) on na t, as preliminarily ;	rest 01-N st 02-A 04-L oyalty 05-C 06-Ir pathering, trans nger be withhe by com or cont atural gas, nat approved by th	ne US Distric	Recovery 1 ax 1 te Tax 1 r other marketing f The deduction wi hal Department" at ids and helium pro- ct Court for the Dis	9-Oklahoma N 10-Backup With 12-Non-Residen 17-Other Settler 18 occur in the p the address or oduced from Ka strict of Kansas	nt Income Tax (M ment Difference licable period Merit Ene phone number ansas wells hav For purposes of	IM&OK)	3Y. ''ΝΕΡΔΙ M he taxes to the s provided by the mer royalties th	ne actual dollar	IT.TIILS: hority	ettlement et sales Share "	
Property # DOI #	Property Name		State	)	County			Legal Decimal	·				
Sale Date PC			GROSS	GROSS VALUE	GROSS TAX	GROSS TRANSP.	GROSS DEDUCTS	PAID INT	OWNER	OWNER TAX	OWNER DEDUCTS		NET SHARE
00102113 00022 042018 100 042018 300 00102113 00066 042018 400 00102113 00068 042018 300	RI RI NGL PURDY PL RI NE PURDY PLA RI	65 50 65 51 ANT REV (RI)-NG	5,447 96 OK 11 04	7,932 62 6,086 27 14,164 53 712 34	GRADY 571 18 438 23 GARVIN 1,019 14 GARVIN 51 29			0 00105180 0 00105180 0 00011682 0 00011682	8 34 6 40 1 65 0 08	0 58 0 47 0 12 0 01			77/ 59 15
00102114 00005 042018 100 00102114 00007 042018 100	RI SEBSSU B P9 F	65 48 P10 65 48	OK 36 10 OK 31 78	2,364 08 2,081 20	GRADY 170 22 GRADY 149 87			0 00140250 0 00280510	3 32 5 84	0 23 0 43			3 C 5 4
0102114 00010 42018 100 0102114 00013	RI SEBSSU B Q9 RI SEBSSU B R9	65 48	26 32 OK	1,723 20	GRADY 124 07 GRADY			0 00352820	6 08	0 45			56
042018 100 00102114 00016 042018 100 00102598 00001	SEBSSU B S9 RI	65 48 65 49	36 38 OK 29 88 OK	2,382 49 1,956 92	171 56 GRADY 140 90 GARVIN			0 00352820 0 00050400	8 41 0 99	0 61 0 07			78
042018 100 042018 204 042018 400 00105446 00001	BL BL TAFT A 2-5		160 87 285 94 2,291 11 OK	10,534 25 280 76 714 27	758 50 20 24 51 39 GARVIN			0 01171875 0 01171875 0 01171875	123 45 3 29 8 37	8 89 0 23 0 59			114 5 3 ( 7 7
042018 204 042018 400 00112270 00001 042018 204	BL BL PAUL 1-31 BL	0 98 0 35 2 1 48	227 76 2,487 26 OK 204 33	223 64 867 52 301 95	16 11 62 43 MC CLAIN 0 03		84 3	0 01171875 0 01171875 1 0 00344967	2 62 10 16 1 04	0 18 0 71	0 29		24 94 07
42018 400 0112289 00002 42018 204	BL	0 41	1,365 11 OK 855 36	556 49 2,121 37	40 04 MC CLAIN 152 77			0 00344967	1 92 7 32	0 14 0 53	1 25		17
00112289 00003 042018 400 00112289 00004	WALLENBERG BL WALLENBERG	1-31 NGL 0 26 8 1-31 ROYALTY	OK 3,096 07 OK	2,097 18	MC CLAIN 150 91 MC CLAIN			0 00344963	7 25	0 50	125		67
032018 200 00112600 00001 042018 204 042018 400	BL HARRISON B 1- BL BL	2 03	55 20 OK 1,268 46 2,858 38	125 98 2,570 67 4,962 95	9 07 MC CLAIN 185 15 357 07		492 7	0 01754951 3 0 01573225 0 01573225	2 21 40 44 78 07	0 16 2 91 5 61	7 75		2 0 29 7 72 4
	;			PLE	ASE DETACH BE	FORE PRESE	NTING FOR PA	YMENT					

## **MERIT ENERGY CHECK - 6-20-18 CHECK STUBS**

Dallas, Texas 75240 972-628-1590 - Royalty Line www.meritenergy.com							
PAYEE NAME	PAYEE NO. DATE		CHECK	NUMBER	A	MOUNT	
MARY AND JAMES HARRISON FOUNDATION	1010087000		0004472172		\$473.82		3.82
perty #         DOI #         Property Name         State         County           a         TYP         OROSS         GROSS         GROSS         GROSS         GROSS         15779         TAX           018         200         OR         139         5389         62         15729         TAX           018         200         HARRISON B 2-31         73         982         88         1,709         77         7273         77         7273         77         7273         77         7273         77         7273         77         7273         77         7273         77         7273         77         7273         77         7273         77         7273         77         7273         77         7273         77         7273         77         7273         77         7273         77         7273         77         7273         737         737         737         737         737         737         737         737         737         737         737         737         737         737         737         737         737         737         737         737         737         737         737         737         737         737         737	3 3 3 3 3 3 3 3 3 3 3 3 3 3 3 3 3 3 3	Legal Decimal 255 5 PAID INT 0 00031275 0 00031275 0 00031275 0 01604500 28 95 0 011673228 28 95 0 01573228 29 50 01573228 20 50 01573228 20 20 00031279 41 10 00031280 50 66 0 00031279 41 20 00031279 30 20 00031279 30 20 00031279 31 97 0 00859467	OWNER VALUE 0 50 1 14 49 28 35 57 46 65 57 46 65 57 49 84 0 0 46 9 0 0 10 0 0 0 0 0 0 0 0 0 0 0 0 0 0 0 0	OWNER TAX 0 07 1 98 3 55 - 2 54 3 39 - 2 447 2 257 2 257 2 257 2 257 2 257 2 20 0 022 0 022 0 024 0 024 0 024 0 076	OWNER DEDUCTS 5 18 5 18 5 18 5 4 82 4 73 4 001 -0 01 0 01 0 01 0 01 0 01 3 20	CODE	NET SHAR: 0 1 18 57 400 -2-27 310 -0-0 0-0-0 0-0 0-0 0-0 0-0 0-0 0-0 0-
OWNER         OWNER         OWNER           VALUE         TAXES         DEDUCTS           CURRENT CHECK         536 38         36 26         24 28           YEAR TO DATE         3,511 87         249 62         158 91	NET SHARE 473 82 3,103 34		TOTAL	CHECK			\$473

Front Image

4 Waterway S The Woodlan Owner Relati 281-210-334 866-415-447( owner-relation Call Center H M-Th 8:00AM F 8:00AM CS	8 0 toil free ns@newfield.com 1ours: 1 CST - 3:30PM CST 3T - 12:00PM CST	DEIDER AND HACKGROUND PLUS A KNI	GHT & FINGERPHINT WATEF Remit Number 2125044 Date 11/30/18	Owner Number 118340 - 1 Check Number 1935374	5 <u>6'-362'</u> 412 Wels Fargo Bank, N.A. 115 Hospital Drive Van Wert OH 45891 Check Amount \$143,911.20	
PAY One H TO THE ORDER OF		ne Hundred Eleven Dollars and 20/10	0 Cents Void	Sound the days of	2755-0 issue	
<u> </u>	II® 0 1935374II®	10412038241 91	500088745#			r

									REORD		VT NO 5538290, 557550	8 5641183 5785353	5984364 603000
Newfield Mid-					~		M						-
4 Waterway So The Woodland					()				r Number			18340 - 1	-
Owner Relation					V				Number			1935374	
281-210-3348 866-415-4470	toll free				$\wedge$				Number			2125044	-
owner-relations	s@newfield	com			•			ate	Number			11/30/18	-
Call Center Ho M-Th 8 00AM (				ale				age 1 of 15	-				
F 8 00AM CST							P	age 1 of 15					
lihiimin	ullhahd	հոհեսեւ	ելլլունեպի	lfmlll	hund						e paid by I Owner R		
	PCE 00366				-111-		<b></b>						
		MES HARF		ΠΟΝ			TA PR PL	X F OVII EAS	DED V	S COPIE VHEN M/	UMBER AN	NOT BE QUIRIES,	
and the second se					and departments in the second			9/70 Z	organ i i i	wat de Yar Mar Ling.	a whiteheads *		
Newfield Explor Royalty (	ration is ac (Mineral) ii	tively aco nterest ple	uiring addition ease contact of	al inter ur Own	ests in its prope er Relations de	partment at	are interes	sted 470 o	in selling y or email: ow	our Working, mer-relations	Overriding R @newfield.co	oyalty or )	
ease Number	Prod	Product	MKT Volume	Price	MKT Gross	Deducts	MKT Net	Турэ	Payment	Owner Gross	Owner Deduct	Owner Net	
ease Name County, State	Date	U O M Factor			Ded Code				Decimal				
Intitled Interest	mm/yy			0.445	1 011 00		646 74	RI	0 00195313	1 98		4.00	
2750 SUE 1-11	09/18	MCF	419	2 415	1,011 38	NFXMC MKT	616 74	R		190		1 88	
GRADY, OK 00195313		1 0183			MCM MFL	106 13 107 26			0 00000000		0 00 0 00 0 00 0		
					MGT MKTG	106 13 25 28			0 00000000		0 00		
					TAX	49 84			0 00195313		0 10		
2750 UE 1-11	09/18	N GAL	2,856	0 755	2,156 75	NFXMC MKT	1,750 68	RI	0 00195313	4 21		3 94	
RADY, OK					MKTG	53 92			0 00000000		0 00		
00195313					MPROC TAX	212 26 139 91			0 00000000 0 00195313		0 00 0 27		
25532 ESKINS 1H-7X	02/17	G MCF	-6,444	3 559	-22,935 47	NFXMC MKT	-16,832 08	RI2	0 00148521	-34 05		-33 50	
GRADY, OK		1 0448			МСМ	-1,738 65			0 00000000		0 00		
00148521					MFL MGT	-1,603 73 -1,545 41			0 00000000		0 00 0 00 0 00 0 00 0 00 0 00 0 00 0 00 0		
					MGT3 MKTG	-261 35 -573 39			0 00000000		0 00		
				1	OKERRF	-17 79			0 00148521		-0 02		
					OKEXCS OKMARG	-16 90 -0 97			0 00148521 0 00148521		-0 02 0 00		
					OKPROD	-355 73			0 00148521		-0 51		
		G	6,423	3 571	22,939 95	NFXMC MKT	16,771 05	RI2	0 00148521	34 06		33 51	
	02/17												
ESKINS 1H-7X RADY, OK	02/17	MCF 1 0448			MCM	1,738 65			0 00000000		0 00		
ESKINS 1H-7X RADY, OK	02/17	MCF			MCM MFL MGT	1,674 98 1,545 41			0 00000000 0 00000000000000000000000000		0 00 0 00		
025532 DESKINS 1H-7X GRADY, OK 0 00148521	02/17	MCF			MFL MGT MGT3	1,674 98 1,545 41 256 89			0 0000000 0 0000000 0 0000000		0 00 0 00 0 00		
DESKINS 1H-7X GRADY, OK	02/17	MCF			MFL MGT MGT3 MKTG OKERRF	1,674 98 1,545 41 256 89 573 50 17 72			0 0000000 0 0000000 0 0000000 0 0000000 0 00148521		0 00 0 00 0 00 0 00 0 02		
DESKINS 1H-7X GRADY, OK	02/17	MCF			MFL MGT MGT3 MKTG	1,674 98 1,545 41 256 89 573 50			0 00000000 0 00000000 0 00000000 0 000000		0 00 0 00 0 00 0 00		

4 Waterway Squ The Woodlands Owner Relations	Texas 7	7380							Numb	S HARRIS		340 - 1	
281-210-3348 866-415-4470 to									Numb			935374	
owner-relations@	newfield (	com							Numbe		2'	125044	
M-Th 8 00AM C	ST - 3 30P	MCST					Da				1.	1/30/18	
F 8 00AM CST -	12 00PM	CST									Pa	ge 2 of 15	
ease Number ease Name county, State	Prod Date		MKT Volume	Price	MKT Gross Ded Code	Deducts	MKT Net	Туре	Payment Decimal	Owner Gross	Owner Deduct	Owner Net	
Intried Interest	mm/yy 02/17	Factor	-5,197	0 550	-2,857 82	NFXMC MKT	-372 75	RI2	0 00148521	-4 27		-4 27	
25522 DESKINS 1H-7X ISRADY, OK 00148521	02/17	GAL	-5, 197	0.550	MKTG MPROC OKERRF OKERCD	-71 45 -2,405 00 -0 45 -0 43 -9 06	-572 75	102	0 00000000 0 00000000 0 00148521 0 00148521 0 00148521		0 80 0 80 0 80 0 80 0 80		
25532 ESKINS 1H-7X IRADY, OK 00148521	02/17	N GAL	5,174	0 550	2,845 33 MKTG MPROC OKERRF	NFXMC MKT 71 13 2,396 97 0 45	368 68	RI2	0 00148521 0 00000000 0 00000000 0 00148521 0 00148521	4 23	0 00 0 00 0 00 0 00 0 00 0 00 0 00 0 00 0	4 23	
25532 DESKINS 1H-7X SRADY, OK 9 00148521	05/18	G MCF 1 0083	-11,134	2 482	OKEXCS OKPROD -27,638 84 MCM MEL	0 43 8 97 NFXMC MKT -3,944 74 -3,359 73	-15,185 22	RI2	0 00148521 0 00148521 0 00148521 0 00000000 0 00000000	<sup>`</sup> -41 06	0 00	-40 57	
100146521 125532 DESKINS 1H-7X	05/18	G	11,111	2 489	MIFL MGT3 MKT3 OKERRF OKEXCS OKMARG OKPROD 27,660 82	-3,506 13 -606 17 -690 97 -16 22 -15 41 -1 67 -324 44 NFXMC MKT	15,131 34	RI2	0 00000000 0 00000000 0 00148521 0 00148521 0 00148521 0 00148521 0 00148521 0 00148521	41 09	0 00 0 00 -0 02 -0 02 -0 02 -0 45	40 60	
DESKINS 1H-7X SRADY, OK 0 00148517	05/18	NCF 1 0083	-49,515	0 778	MCM MFL MGT MKTG OKERRF OKERRF OKMARG OKPROD -38,535 98	3,944 74 3,435 17 3,506 13 607 24 691 52 16 16 15 36 1 67 323 35 NFXMC MKT	-31,467 86	RI2	0 0000000 0 0000000 0 0000000 0 0000000 0 000000	-57 25	0 00 0 00 0 00 0 00 0 00 0 02 0 02 0 02	-56 18	
DESKINS 1H-7X GRADY, OK 0 00148521		GAL			MKTG MPROC OKERRF OKEXCS OKPROD	-963 40 -5,393 78 -33 14 -31 49 -662 84			0 0000000 0 0000000 0 00148521 0 00148521 0 00148521		0 00 0 00 -0 05 -0 04 -0 98		
325532 DESKINS 1H-7X GRADY, OK 0 00148517	05/18	GAL	49,410	0 778	38,454 12 MKTG MPROC OKERRF OKEXCS	NFXMC MKT 961 35 5,382 50 33 07 31 42	31,400 85	RI2	0 00148517 0 00000000 0 00000000 0 00148517 0 00148517	57 13	0 00 0 05 0 04	56 06	
325532 DESKINS 1H-7X GRADY, OK 0 00148517	09/18	G MCF 1 0194	2,520	2 294	OKPROD 5,780 10 MCM MFL MGT	661 43 NFXMC MKT 1,033 34 605 72 918 47	2,792 24	RI2	0 00148517 0 00148517 0 00000000 0 00000000 0 00000000	8 60	0 98 0 00 0 00 0 00	8 38	
					MGT3 MKTG MLTR3 OKERRF OKEXCS OKMARG OKPROD	918 47 127 12 144 51 0 00 3 09 2 94 0 38 154 77	10 000		0 0000000 0 0000000 0 00148517 0 00148517 0 00148517 0 00148517 0 00148517		0 00 0 00 0 00 0 00 0 00 0 00 0 00 0 22		
325532 DESKINS 1H-7X 3RADY, OK 000148517	09/18	N GAL	19,198	0 696	13,370 17 MKTG MPROC OKERRF OKEXCS OKPROD	NFXMC MKT 334 25 1,427 49 11 94 11 35 597 13	10,993 74		0 00148517 0 00000000 0 00000000 0 00148517 0 00148517 0 00148517	19 85	0 00 0 00 0 01 0 01 0 88	18 95	
325532 DESKINS 1H-7X GRADY, OK D 00148521	09/18	O BBLS	3,330	70 167	233,635 67 TAX	12,149 03	221,486 64	RI2	0 00148521 0 00148521	347 00	18 06	328 94	5
334591 FERGUSON 1H-14X GARVIN, OK 0 01044737	08/18	G MCF 1 0542	-2,884	2 605	-7,514 99 MCM MGL MKTG MLTR3 MLTR3 OKERFF OKEXCS OKMARG OKPROD	NFXMC MKT -1,221 58 -1,167 40 -329 22 -187 87 90 61 0 00 -4 89 -4 64 -0 43 -342 12	-4,364 13	RI2	0 01044737 0 00000000 0 00000000 0 00000000 0 000000	-78 52	0 00 0 00 0 00 0 00 0 00 0 00 -0 05 -0 05 -0 05 -0 357	-74 85	

281-210-3348 866-415-4470 toll owner-relations@ Call Center Hours M-Th 8 00AM CS	newfield.							mıt	Numb Numb		21	935374 125044 1/30/18
F 8 00AM CST -	12 00PM	CST										ge 3 of 15
ease Number ease Name ounty, State ntitled Interest	Prod Date mm/yy	Product U O M Factor	MKT Volume	Price	MKT Gross Ded Code	Deducts		Туре	Payment Decimal	Owner Gross	Owner Deduct	Owner Net
34591 ERGUSON 1H-14X ARVIN, OK 01044737	08/18	G MCF 1 0542	2,884	2 605	7,514 99 MCM MGT MKTG MLTR3 MTT OKERRF OKEXCS OKMARG OKPROD	NFXMC MKT 1,221 58 1,167 40 329 22 187 87 90 61 000 4 71 4 47 0 43 329 43	4,195 95		0 01044737 0 00000000 0 0000000 0 0000000 0 000000	78 52	0 00 0 00 0 00 0 00 0 00 0 00 0 00 0 0	74 99
34591 ERGUSON 1H-14X SARVIN, OK 0 01044737	08/18	N GAL	-30,631	0 603	-18,481 49 MKTG MPROC OKERRF OKEXCS OKPROD	NFXMC MKT -462 04 -1,809 72 -16 67 -15 84 -1,167 02	-15,051 23	RI2	0 01044737 0 00000000 0 00000000 0 01044737 0 01044737 0 01044737	-193 08	0 00 0 00 -0 17 -0 15 -12 19	-180 57
34591 ERGUSON 1H-14X 3ARVIN, OK 0 01044737	08/18	N GAL	30,631	0 603	18,481 49 MKTG MPROC OKERRF OKEXCS OKPROD	NFXMC MKT 462 04 1,809 72 16 67 15 84 1,167 02	15,051 23	RI2	0 01044737 0 00000000 0 00000000 0 01044737 0 01044737 0 01044737	193 08	0 00 0 00 0 17 0 15 12 19	180 57
134591 SERGUSON 1H-14X SARVIN, OK 0 01044737	09/18	G MCF 1 0542	3,030	2 615	7,922 92 MCM MGT MKTG MLTR3 MLTR3 OKERRF OKEXCS OKMARG OKPROD	NFXMC MKT 1,275 69 1,232 88 345 77 198 07 126 31 0 00 4 94 4 70 0 46 345 95	4,405 73	RI2	0 01044737 0 00000000 0 00000000 0 00000000 0 000000		0 00 0 00 0 00 0 00 0 00 0 00 0 05 0 05	79 05
334591 FERGUSON 1H-14X GARVIN, OK 0 01044737	09/18	N GAL	32,176	0 686	22,065 66 MKTG MPROC OKERRF OKEXCS OKPROD	NFXMC MKT 551 64 1,931 40 20 13 19 13 1,409 40	18,182 94	RI2	0 01044737 0 00000000 0 00000000 0 01044737 0 01044737 0 01044737	230 53	0 00 0 00 0 22 0 20 14 73	215 38
334591 FERGUSON 1H-14X GARVIN, OK 0 01044737	09/18	OBBLS	713	70 167	50,050 80 TAX	3,603 65	46,447 15	RI2	0 01044737	1	37 64	485 25
335081 TINA 1H-26X GARVIN, OK 0 02138135	08/18	G MCF 1 0189	-14,359	2 558	-36,728 72 MCM MFL MKTG MLTR3 MKTG OKERRF OKEXCS OKMARG OKPACD	NFXMC MKT -5,247 61 -5,028 20 -1,414 94 -918 22 451 11 0 00 -25 49 -24 21 -1,784 24	-22,795 28	RI2	0 02138135 0 0000000 0 0000000 0 0000000 0 02138135 0 0000000 0 02138135 0 02138135 0 02138135 0 02138135		0 00 0 00 0 00 9 65 0 00 -0 54 -0 51 -0 05 -38 15	
335081 TINA 1H-26X GARVIN, OK 0 02138135	08/18	G MCF 1 0189	14,359	2 558	36,728 72 MCM MFL MGT MKTG MLTR3 MLTR3 MTT OKERCF OKMARG OKPACD	NFXMC MKT 5,247 61 5,028 20 1,414 94 918 22 451 11 0 00 24 59 23 36 2 16	21,957 95	RI2	0 0213813 0 0000000 0 0000000 0 0000000 0 0000000	0 0 0 0 5 5 5 5 5 5 5 5 5 5 5 5	0 00 0 00 0 00 9 65 0 00 0 52 0 49 0 05 36 79	
335081 TINA 1H-26X GARVIN, OK 0 02138135	08/18	B N GAL	-108,805	0 575	-62,551 24 -62,551 24 MKTG MPROC OKERRF OKEXCS OKPROD	NFXMC MKT -1,563 78 -7,939 82 -54 61 -51 88	-49,221 38	RI2	0 0213813 0 0000000 0 0000000 0 0213813 0 0213813 0 0213813	5 -1,337 43 0 5 5	0 00 0 00 -1 17 -1 11 -81 73	-1,253 42

The Woodlands Owner Relations	Texas 7	Suite 100 7380							r Numb			340 - 1	
281-210-3348 866-415-4470 tol	l free								Numb			935374	
owner-relations@ Call Center Hour	S								Numbe	er		125044	
M-Th 8 00AM CS F 8 00AM CST -	T - 3.30P	M CST CST			Da	te			1				
												ige 4 of 15	
ease Number ease Name County, State Entitled Interest	Prod Date mm/yy	Product U O M Factor	MKT Volume	Price	MKT Gross Ded Code	Deducts	MKT Net	Туре	Payment Decimal	Owner Gross	Owner Deduct	Owner Net	
335081 FINA 1H-26X	08/18	N GAL	108,805	0 575	62,551 24	NFXMC MKT	49,221 38	RI2	0 02138135	1,337 43		1,253 42	
3ARVIN, OK 0 02138135 335081 FINA 1H-26X 3ARVIN, OK	09/18	G MCF 1 0197	12,560	2 575	MKTG MPROC OKERRF OKEXCS OKPROD 32,337 10 MCM	1,563 78 7,939 82 54 61 51 88 3,822 80 NFXMC MKT 4,629 29	19,142 78	RI2	0 00000000 0 00000000 0 02138135 0 02138135 0 02138135 0 02138135 0 02138135	691 41	0 00 0 00 1 17 1 11 81 73 0 00	647 21	
0 02138135					MFL MGT MKTG MLTR3 MTT OKERRF OKEXCS OKMARG	4,486 17 1,255 42 808 43 523 59 0 00 21 44 20 37 1 89			0 0000000 0 0000000 0 0000000 0 02138135 0 0000000 0 02138135 0 02138135 0 02138135		0 00 0 00 11 19 0 00 0 45 0 43 0 04		
- 335081 TINA 1H-26X GARVIN, OK D 02138135	09/18	N GAL	98,052	0 669	OKPROD 65,559 45 MKTG MPROC OKERRF OKERRF OKERCS	1,500 98 NFXMC MKT 1,638 99 7,136 43 58 42 55 50	52,688 49	RI2	0 02138135 0 02138135 0 00000000 0 00000000 0 02138135 0 02138135	1,401 76	32 09 0 00 0 00 1 25 1 18	1,311 89	
335081 TINA 1H-26X GARVIN, OK 0 02138135	09/18	O BBLS	717	70 067	OKPROD 50,256 24 TAX	4,089 61 . 3,618 45	46,637 79	RI2	0 02138135 0 02138135 0 02138135	1,074 55	87 44 77 37	997 18	
398091 FERGUSON 2H-14X GARVIN, OK 0 00655653	08/18	G MCF 1 0684	-17,299	2 585	-44,717 77 MCM MFL MGT	NFXMC MKT -6,743 79 -6,456 21 -1,818 58	-27,635 90	ŘI2	0 00655653	-293 19	0 00 0 00 0 00	-282 88	
398091 FERGUSON 2H-14X GARVIN, OK 0 00655653	08/18	G MCF 1 0684	17,299	2 585	MKTG MITR3 MTT OKERRF OKEXCS OKMARG OKPROD 44,717 77 MCM MGI MKTG MKTG MKTG MKTG OKERRF	-1,117 54 543 47 000 -30 24 -28 73 -2 60 -1,512 13 NFXMC MKT 6,743 79 6,458 21 1,818 58 1,117 94 543 47 0 000 29 15 27 70	26,605 41	RI2	0 0000000 0 0000000 0 0065653 0 00655653 0 00655653 0 00655653 0 00655653 0 00655653 0 0000000 0 0000000 0 0000000 0 0000000	293 19	0 000 0 000 - 0 19 - 0 18 - 0 02 - 9 92 - 9 92 - 0 00 0 00 0 00 0 000 0 000 0 000 0 000 0 000 0 017	283 26	
398091 FERGUSON 2H-14X GARVIN, OK 0 00655653	08/18	N GAL	-153,522	0 577	OKMARG OKPROD -88,653 35 MKTG MPROC OKERRF	2 60 1,457 79 NFXMC MKT -2,216 33 -10,253 77 -78 40	-72,278 67	RI2	0 00655653 0 00655653 0 00655653 0 00655653 0 0000000 0 00000000 0 00655653	-581 26	0 02 9 56 '0 00	-554 58	
398091 FERGUSON 2H-14X GARVIN, OK 0 00655653	08/18	N GAL	153,522	0 577	OKERKF OKERCS OKPROD 88,653 35 MKTG MPROC OKERRF	-76 40 -74 48 -3,919 98 NFXMC MKT 2,216 33 10,253 77 78 40	72,278 67	RI2	0 00655653 0 00655653 0 00655653 0 00655653 0 00000000 0 00000000 0 00655653	581 26	-0 50 -0 47 -25 71 0 00 0 00 0 50	554 58	
398091 FERGUSON 2H-14X GARVIN, OK	09/18	G MCF 1 0684	15,625	2 594	OKEXCS OKPROD 40,532 96 MCM	74 48 3,919 98 NFXMC MKT 6 037 91	24,050 67	RI2	0 00655653 0 00655653 0 00655653	265 77	0 47 25 71 0 00	256 79	
0 00655653					MFL MGT MKTG MLTR3 MTT OKERRF OKEXCS OKMARG OKPROD	5,847 28 1,637 66 1,013 32 651 37 0 00 26 36 2 5 04 2 34 1,317 94			0 0000000 0 0000000 0 0000000 0 0000000 0 000000		0 00 0 00 0 00 0 00 0 16 0 16 0 16 0 28 8 64		

Newfield Mid-Co 4 Waterway Squa The Woodlands	re Place								& JAME	SHARRIS		340 - 1
Owner Relations 281-210-3348								<u> </u>	(Numb			935374
866-415-4470 toll owner-relations@	free newfield.	com							Numb			25044
Call Center Hours M-Th 8 00AM CS							Da		Numb			/30/18
F 8 00AM CST - 1	12.00PM	CST										ge 5 of 15
ease Number	Prod	Product	MKT Volume	Price	MKT Gross	Deducts	MKT Net	Туре	Payment	Owner Gross	Owner Deduct	Owner Net
ease Name County, State	Date mm/yy	U O M Factor		1	Ded Code				Decimal			
Entitled Interest 398091	09/18	N	137,827	0 657	90,556 58	NFXMC MKT	74,893 51	RI2	0 00655653	593 74		566 09
ERGUSON 2H-14X 3ARVIN, OK 0 00655653		GAL			MKTG MPROC OKERRF OKEXCS OKPROD	2,263 91 9,352 51 81 20 77 14 4,060 20			0 0000000 0 00000000 0 00655653 0 00655653 0 00655653		0 00 0 00 0 53 0 49 26 63	
398091 FERGUSON 2H-14X 3ARVIN, OK 0 00655653	09/18	O BBLS	3,785	69 067	261,394 30 TAX	13,592 68	247,801 62	RI2	0 00655653 0 00655653	1,713 84	89 13	1,624 71
398093 FERGUSON 3H-14X	08/18	G MCF	-21,429	2 585	-55,392 87	NFXMC MKT	-34,233 14	RI2	0 00654956	-362 81	- 1	-350 04
2398093 FERGUSON 3H-14X	08/18	G MCF	21,429	2 585	MCM MGT MKTG MLTR3 MLTR3 OKERRF OKEXCS OKMARG OKMARG OKROD 55,392 87	-8,353 68 -7,997 44 -2,252 72 -1,384 82 673 21 0 00 -37 46 -35 59 -3 22 -1,873 11 NFXMC MKT	32,956 66	RI2	0 0000000 0 0000000 0 0000000 0 0000000 0 000000		0 00 0 00 0 00 0 00 0 00 -0 24 -0 23 -0 02 -12 28	350 50
GARVIN, OK 0 00654956		1 0684			MCM MFL MGT MKTG MLTR3 MTT OKERRF OKEXCS OKMARG OKPROD	8,353 68 7,997 44 2,252 72 1,384 82 673 21 0 00 36 12 34 31 3 22 1,805 79			0 0000000 0 0000000 0 0000000 0 0000000 0 000000		0 00 0 00 0 00 0 00 0 00 0 23 0 22 0 02 11 84	
398093 FERGUSON 3H-14X GARVIN, OK 0 00654956	08/18	GAL	-190,171	0 577	-109,816 81 MKTG MPROC OKERRF OKEXCS OKPROD	NFXMC MKT -2,745 42 -12,701 56 -97 11 -92 26 -4,855 76	-89,533 06	RI2	0 00654956 0 00000000 0 00054956 0 00654956 0 00654956		0 00 0 00 -0 63 -0 60 -31 82	-686 20
398093 FERGUSON 3H-14X GARVIN, OK 0 00654956	08/18	N GAL	190,171	0 577	109,816 81 MKTG MPROC	NFXMC MKT 2,745 42 12,701 56	89,533 06	RI2		719 25	0 00 0 00 0 63	686 20
398093 FERGUSON 3H-14X	09/18	G	22,522	2 594	OKERRF OKEXCS OKPROD 58,423 66	97 11 92 26 4,855 76 NFXMC MKT	34,666 25	RI2	0 00654956 0 00654956 0 00654956	382 66	0 60 31 82	369 73
GARVIN, OK 0 00654956 398093	09/18	1 0684	198,662	0 657	MCM MFL MGT MLTR3 MLTR3 MTT OKERRF OKERCS OKMARG OKMARG OKPROD 130,527 03	8,702 96 8,428 20 2,360 51 1,460 59 938 88 0 00 37 99 36 09 3 38 1,899 66 NFXMC MKT	107,950 39	RI2	0 00000000 0 0000000 0 0000000 0 0000000		0 00 0 00 0 00 0 00 0 00 0 00 0 24 0 23 0 02 12 44	815 06
FERGUSON 3H-14X GARVIN, OK 0 00654956		GAL			MKTG MPROC OKERRF OKEXCS OKPROD	3,263 18 13,480 57 117 05 111 20 5,852 32			0 0000000 0 0000000 0 00654956 0 00654956 0 00654956	5	0 00 0 00 0 77 0 72 38 34	
398093 FERGUSON 3H-14X GARVIN, OK 0 00654955	09/18	O BBLS	3,780	69 067	261,083 50 TAX	13,576 52	247,506 98	RI2	0 0065495		88 93	1,621 05
398095 FERGUSON 4H-14X GARVIN, OK 0 00692560	08/18	G MCF 1 0684	-19,545	2 582	-50,471 21 MCM MGT MKT MKTR MLTR3 MTT OKERRF	NFXMC MKT -7,499 86 -7,181 72 -2,022 47 -1,261 78 614 04 0 00 -34 38	-31,428 42	2 RI2	0 0069256 0 0000000 0 0000000 0 0000000 0 0000000 0 0000000 0 0000000 0 0000000 0 0000000 0 0000000		0 00 0 00 0 00 0 00 0 00 0 00 0 00 0 0	-337 18
					OKERRF OKEXCS OKMARG OKPROD	-34 38 -32 66 -2 93 -1,719 06			0 0069256 0 0069256 0 0069256 0 0069256		-0 23 -0 22 -0 02 -11 91	

4 Waterway Squa The Woodlands Owner Relations 281-210-3348		1380							r Numb			340 - 1 935374	,
866-415-4470 toll owner-relations@	newfield	com							Numbe			125044	
Call Center Hours M-Th 8 00AM CS F 8 00AM CST - 1	T - 3 30P	MCST					Da					1/30/18	
F 8 ODAIN CST -		031									Pa	ige 6 of 15	
Lease Number Lease Name County, State	Prod Date mm/yy	Product U O M Factor	MKT Volume	Price	MKT Gross Ded Code	Deducts	MKT Net	Туре	Payment Decimal	Owner Gross	Owner Deduct	Owner Net	
Entitled Interest 398095	08/18	G	19,545	2 582	50,471 21	NFXMC MKT	30,264 13	RI2	0 00692560	349 56		337 61	
FERGUSON 4H-14X SARVIN, 000692560	08/18	MCF 1 0684	-166.392		MCM MFL MGT MKTG MKTR3 MTT OKERRF OKEXCS OKMARG OKPROD -96,540 37	7,499 86 7,181 72 2,022 47 1,261 78 614 04 0 00 33 15 31 50 2 93 1,657 65 NFXMC MKT	-78,488 18	RI2	0 00000000 0 0000000 0 0000000 0 0000000	-668 59	0 00 0 00 0 00 0 00 0 00 0 23 0 21 0 02 11 49	-637 96	
SECUSION 4H-14X SARVIN, OK 0 00692560	08/18	N GAL	-100,382		MKTG MPROC OKERRF OKEXCS	-2,413 51 -11,403 35 -85 14 -80 88	-70,400 10	NI2	0 0000000 0 0000000 0 00692560 0 00692560	-000 00	0 00 0 00 -0 58 -0 56		
398095 FERGUSON 4H-14X GARVIN, OK D 00692560	08/18	N GAL	166,392	0 580	OKPROD 96,540 37 MKTG MPROC OKERRF	-4,256 85 NFXMC MKT 2,413 51 11,403 35 85 14	78,488 18	RI2	0 00692560 0 00692560 0 00000000 0 00000000	668 59	-29 49 0 00 0 00	637 96	
398095 FERGUSON 4H-14X	09/18	G MCF	23,789	2 590	OKERRF OKEXCS OKPROD 61,624 90 MCM	80 88 4,256 85 NFXMC MKT	36,866 37	Ri2	0 00692560 0 00692560 0 00692560 0 00692560	426 80	0 58 0 56 29 49 0 00	412 27	
398095 FERGUSON 4H-14X	09/18	1 0684 N GAL	200,881	0 659	MCM MFL MGT MLTR3 MLTR3 MLTR3 MLTR3 OKERRF OKERCF OKPROD 132,333 77	9,037 81 8,755 00 2,451 33 1,540 62 991 70 0 00 40 39 38 37 357 2,019 45 NFXMC MKT	109,135 77	RI2	0 0000000 0 0000000 0 0000000 0 0000000 0 000000	916 50	0 00 0 00 0 00 0 00 0 00 0 26 0 26 0 02 13 99	873 90	
280050000000000000000000000000000000000	09/18	O BBLS	5,112	69 067	MKTG MPROC OKERRF OKEXCS OKPROD 353,068 97 TAX	3,308 35 13,999 24 118 33 112 42 5,916 73 18,359 83	334,709 14	RI2	0 00000000 0 0000000 0 00692560 0 00692560 0 00692557 0 00692557	2,445 20	0 00 0 00 0 83 0 79 40 98 127 16	2,318 04	
0 00692557													
3980097 FERGUSON 5H-14X GARVIN, OK 0 00709645 3980097 FERGUSON 5H-14X	08/18	G MCF 1 0584 G MCF	-28,936	2 582 2 582	-74,719 73 MCM MFL MGT MKTG MLTR3 MKTT OKERRF OKEXCS OKMARG OKPROD 74,719 73	NFXMC MKT -11,103 11 -10,632 13 -2,994 15 -1,867 98 909 05 0 00 -50 90 -48 35 -4 34 -2,544 97 NFXMC MKT	-46,529 51	RI2	0 00709645 0 0000000 0 0000000 0 0000000 0 0000000	-530 25 530 25	0 00 0 00 0 00 0 00 0 00 - 0 32 - 0 32 - 0 33 - 18 07	-511 48	
GARVIN, OK 0 00709645 398007 FERGUSON 5H-14X	08/18	NCF 1 0684 N GAL	-246,334	0 580	MCM MFL MGT MLTR3 MLTR3 MTT OKERKF OKERKF OKERKF OKPROD -142,922 47 MKTG	11,103 11 10,632 13 2,994 16 1,887 99 909 05 0 00 49 08 46 63 4 34 2,454 06 NFXMC MKT -3 573 06	-116,200 17	RI2	0 0000000 0 0000000 0 0000000 0 0000000 0 000000	-1,014 24	0 00 0 000 0 000 0 000 0 033 0 031 0 03 17 41	-967 77	
GARVIN, OK 0 00709645					MPROC OKERRF OKEXCS OKPROD	-3,573 06 -16,882 01 -126 04 -119 74 -6,302 02			0 00000000 0 00709645 0 00709645 0 00709645		0 00 -0 90 -0 85 -44 72		

Owner Relations: 281-210-3348 866-415-4470 toll	free						Ch	eck	r Numb	er	19	340 - 1 935374
owner-relations@ Call Center Hours									Numb	er		125044
M-Th 8 00AM CS F 8 00AM CST -	T - 3 30P 12 00PM	CST					Da	te			-	1/30/18 ge 7 of 15
ease Number ease Name	Prod Date	Product U O M	MKT Volume	Price	MKT Gross	Deducts	MKT Net	Туре	Payment	Owner Gross	Owner Deduct	Owner Net
County, State	mm/yy	Factor			Ded Code							
198097 ERGUSON 5H-14X SARVIN, OK 1 00709845	08/18	n GAL	246,334 24,929	0 580	142,922 47 MKTG MPROC OKERRF OKERCS OKPROD 64,577 58	NFXMC MKT 3,573 06 16,882 01 126 04 119 74 6,302 02 NFXMC MKT	38,634 10	RI2 RI2	0 00709645 0 00000000 0 0000000 0 00709645 0 00709645 0 00709645 0 00709645	1,014 24	0 00 0 00 0 90 0 85 44 72	967 77 442 65
ERGUSON 5H-14X 3ARVIN, OK 00709645		MCF 1 0684			MCM MFL MGT MKTG MLTR3 MIT OKERRF OKERCS OKMARG OKPROD	9,470 85 9,174 48 2,568 78 1,614 44 1,039 22 000 42 32 40 21 3 74 2,116 21			0 00000000 0 00000000 0 00000000 0 000000		0 00 0 00 0 00 0 00 0 00 0 20 0 28 0 02 15 03	
398097 ERGUSON 5H-14X SARVIN, OK 0 00709645	09/18	N GAL	210,506	0 659	138,674 39 MKTG MPROC OKERRF OKEXCS	NFXMC MKT 3,466 86 14,670 00 124 01 117 80	114,367 75	RI2	0 00709645 0 0000000 0 0000000 0 00709645 0 00709645	984 10	0 00 0 00 0 88 0 84	938 39
398097 FERGUSON 5H-14X 3ARVIN, OK 0 00709645	09/18	O BBLS	. 5,113	69 O67	OKPROD 353,131 13 TAX	6,200 22	334,768 07	RI2	0 00709645 0 00709645 0 00709645	2,505 98	43 99 130 30	2,375 68
398099 FERGUSON 6H-14X 3ARVIN, OK 0 00686951	08/18	G MCF 1 0684	-20,958	2 582	-54,119 65 MCM MFL	NFXMC MKT -8,042 01 -7,700 87 -2,168 67	-33,699 93	RI2	0 00686951 0 00000000 0 00000000	-371 78	0 00	-358 62
398099	08/18	G MCF	20,958	2 582	MGT MKTG MLTR3 MTT OKERRF OKEXCS OKMARG OKPROD 54,119 65	-2,168 67 -1,352 99 658 43 0 00 -36 87 -35 02 -3 15 -1,843 33 NFXMC MKT	32,451 49	RI2	0 00000000 0 0000000 0 0000000 0 0000000	371 78	0 00 0 00 0 00 -0 25 -0 23 -0 02 -12 66	359 09
FERGUSON 6H-14X SARVIN, OK 0 00686951		MCF 1 0684			MCM MFL MGT MKTG MLTR3 MTT OKERRF OKEXCS OKMARG OKPROD	8,042 01 7,700 87 2,168 67 1,352 99 658 43 0 00 35 55 33 77 3 15 1,777 49			0 0000000 0 0000000 0 0000000 0 0000000 0 000000		0 00 0 00 0 00 0 00 0 00 0 23 0 23 0 02 12 21	
398099 FERGUSON 6H-14X GARVIN, OK D 00686951	08/18	GAL	-178,420	0 580	-103,519 04 MKTG MPROC OKERRF OKEXCS OKPROD	NFXMC MKT -2,587 97 -12,227 67 -91 29 -86 73 -4,564 57	-84,161 20	RI2	0 00686951 0 00000000 0 00000000 0 00686951 0 00686951 0 00686951	-711 12	0 00 0 00 -0 61 -0 59 -31 35	-678 57
398099 FERGUSON 6H-14X GARVIN, OK 0 00686951	08/18	N GAL	178,420	0 580	103,519 04 MKTG MPROC OKERRF OKEXCS OKPROD	NFXMC MKT 2,587 97 12,227 67 91 29 86 73 4,564 57	84,161 20		0 00686951 0 00000000 0 00000000 0 00686951 0 00686951 0 00686951	711 12	0 00 0 00 0 61 0 59 31 35	678 57
398099 EERGUSON 6H-14X GARVIN, OK 0 00686951	09/18	G MCF 1 0684	15,418	2 590	39,938 71 MCM MGL MKTG MLTR3 MTT OKERRF OKERRF OKERCS OKMARG OKPROD	NFXMC MKT 5,857 35 5,674 06 1,588 69 998 47 642 71 0 00 26 18 24 87 2 31 1,308 79	23,892 59	RI2	0 00686951 0 00000000 0 00000000 0 00000000 0 000000		0 00 0 00 0 00 0 00 0 00 0 00 0 17 0 16 0 02 8 99	265 02

4 Waterway Squa The Woodlands	Texas 7	Surte 100 7380							& JAME	S HARRIS er		DATION 340 - 1	
Owner Relations 281-210-3348 866-415-4470 tol									Numb			935374	
owner-relations@	newfield	com						-	Numbe			125044	
Call Center Houn M-Th 8.00AM CS	T - 3.30P	MCST					Da					/30/18	
F 8 00AM CST -	12 00PM	CST									Pa	ge 8 of 15	
ease Number ease Name county, State	Prod Date mm/yy	Product U O M Factor	MKT Volume	Price	MKT Gross Ded Code	Deducts	MKT Net	Туре	Payment Decimal	Owner Gross	Owner Deduct	Owner Net	
ntitled Interest	09/18	N	130,190	0 659	85,764 69	NFXMC MKT	70,729 64	RI2	0 00686951	589 17		561 81	
ERGUSON 6H-14X ARVIN, OK 00686951		GAL			MKTG MPROC OKERRF OKEXCS OKPROD	2,144 12 9,072 82 76 69 72 86 3,834 59			0 0000000 0 0000000 0 00686951 0 00686951 0 00686951		0 00 0 00 0 52 0 48 26 36		
98099 ERGUSON 6H-14X ARVIN, OK 00686951	09/18	O BBLS	3,417	69 067	236,015 65 TAX	12,272 97	223,742 68	RI2	0 00686951 0 00686951	1,621 32	84 32	1,537 00	
98101 INA 2H-23X SARVIN, OK 03580117	08/18	G MCF 1 0165	-32,170	2 551	-82,065 66 MCM MFL MGT	NFXMC MKT -11,694 87 -11,208 13 -3,153 73	-52,282 00	RI2	0 03580117 0 00000000 0 00000000 0 00000000	-2,938 04	- 0 00 0 00 0 00	-2,831 80	
398101	08/18	G	32,170	2 551	MKTG MLTR3 MTT OKERRF OKEXCS OKMARG OKPROD 82,065 66	-2,051 64 1,010 65 0 00 -57 02 -54 17 -4 83 -2,850 98 NFXMC MKT	50,365 71	RI2	0 00000000 0 00000000 0 03580117 0 03580117 0 03580117 0 03580117 0 03580117	2,938 04	0 00 0 00 -2 06 -1 94 -0 17 -102 07	2,835 58	
TINA 2H-23X 3ARVIN, OK 0 03580117		MCF 1 0165			MCM MFL MGT MKTG MLTR3 MTT OKERRF OKERCS OKMARG OKPROD	11,694 87 11,208 13 3,153 73 2,051 64 1,010 65 0 00 55 00 52 25 4 83 2,749 91			C 0000000 C 0000000 C 0000000 C 0000000 C 0000000 C 0000000 C 00580117 C 03580117 C 03580117		0 00 0 00 0 00 0 00 0 00 1 96 1 87 0 17 98 46		
398101 TINA 2H-23X GARVIN, OK D 03580117	08/18	N GAL	-241,855	0 571	-138,109 04 MKTG MPROC OKERRF OKEXCS	NFXMC MKT -3,452 73 -17,781 77 -120 33 -114 31	-111,096 55	RI2	0 03580117 0 00000000 0 00000000 0 03580117 0 03580117	-4,944 45	0 00 0 00 -4 30 -4 09	-4,720 66	
398101 Fina 2H-23X GARVIN, OK 0 03580117	08/18	N GAL	241,855	0 571	OKPROD 138,109 04 MKTG MPROC OKERRF	-6,016 36 NFXMC MKT 3,452 73 17,781 77 120 33	111,096 55	RI2	0 03580117 0 03580117 0 00000000 0 00000000 0 03580117	4,944 45	-215 40 0 00 0 00 4 30	4,720 66	
398101 FINA 2H-23X SARVIN, OK	09/18	G MCF 1 0205	24,618	2 576	OKEXCS OKPROD 63,415 02 MCM	114 31 6,016 36 NFXMC MKT 9,063 98	38,523 22	RI2	0 03580117 0 03580117 0 03580117 0 00000000	2,270 34	4 09 215 40 0 00	2,191 94	
03580117				-	MFL MGT MKTG MLTR3 MTT OKERRF OKERRF OKERCS OKMARG	8,785 14 2,458 42 1,585 38 1,026 25 0 00 42 08 39 98 3 70			0 0000000 0 0000000 0 0000000 0 0000000 0 000000		0 00 0 00 0 00 0 00 1 50 1 42 0 13		
898101 TINA 2H-23X 3ARVIN, OK 0 03580117	09/18	N GAL	192,649	D 658	OKPROD 126,678 98 MKTG MPROC OKERRF OKEXCS OKPROD	2,104 06 NFXMC MKT 3,166 97 14,039 77 112 64 107 01 5,631 96	104,054 49	RI2	0 03580117 0 03580117 0 00000000 0 00000000 0 03580117 0 03580117 0 03580117	4,535 26	75 35 0 00 0 00 4 03 3 83 201 63	<sup>-</sup> 4,325 77	
398101 TINA 2H-23X GARVIN, OK D 03580117	09/18	O BBLS	2,076	70 017	145,386 04 TAX	7,560 07	137,825 97	RI2	0 03580117 0 03580117 0 03580117	5,204 98	270 66	4,934 32	12200
398103 TINA 3H-23X SARVIN, OK 0 03628326	08/18	G MCF 1 0202	-37,118	2 565	-95,224 34 MFL MGT MKTG MLTR3 MLTR3 MTT OKERFF OKEXCS OKMARG OKPROD	NFXMC MKT -13,757 00 -13,180 43 -3,709 82 -2,380 61 1,166 09 0 00 -65 74 -62 46 -5 57 -3,287 16	-60,264 51	R12	0 03628326 0 0000000 0 0000000 0 0000000 0 0000000	-3,455 06	0 00 0 00 0 00 0 00 0 00 -2 40 -2 28 -0 20 -119 27	-3,330 91	_

281-210-3348 866-415-4470 toll fi owner-relations@n Call Center Hours	ee ewfield	com						_	Numb			25044
M-Th 8 00AM CST F 8 00AM CST - 12	- 3 30P 00PM	M CST CST					Da	te				/30/18 ge 9 of 15
ease Number ease Name County, State	Prod Date	Product U O M	MKT Volume	Price	MKT Gross Ded Code	Deducts	MKT Net	Туре	Payment Decimal	Owner Gross	Owner Deduct	Owner Net
Entitled Interest 398103	mm/yy 08/18	Factor	37,118	2 565	95,224 34	NFXMC MKT	58,053 49	RI2	0 03628326	3,455 06		3,335 29
TINA 3H-23X GARVIN, OK 0 03628326		MCF 1 0202			MCM MFL MGT MKTG MLTR3 MTT OKERRF OKEXCS OKMARG OKPROD	13,757 00 13,180 43 3,709 82 2,380 61 1,166 09 0 00 63 41 60 24 5 57 3,170 55			0 00000000 0 00000000 0 00000000 0 000000		0 00 0 00 0 00 0 00 0 00 2 32 2 20 0 20 115 05	
398103 TINA 3H-23X GARVIN, OK 0 03628326	08/18	GAL	-291,539	0 573	-167,144 41 MKTG MPROC OKERRF	NFXMC MKT -4,178 61 -20,917 18 -146 23	-135,018 83	RI2	0 03628326 0 00000000 0 00000000 0 03628326	-6,064 54	0 00 0 00 -5 30	-5,788 94
398103 TINA 3H-23X GARVIN, OK	08/18	N GAL	291,539	0 573	OKEXCS OKPROD 167,144 41 MKTG	-138 92 -7,311 36 NFXMC MKT 4,178 61	135,018 83	R12	0 03628326 0 03628326 0 03628326 0 00000000	6,064 54	-5 03 -265 27 0 00	5,788 94
398103 TINA 3H-23X	09/18	G MCF	33,536	2 575	MRTG MPROC OKERRF OKEXCS OKPROD 86,363 94	4,178 61 20,917 18 146 23 138 92 7,311 36 NFXMC MKT	52,457 97	RI2	0 0000000 0 03628326 0 03628326 0 03628326 0 03628326	3,133 57	0 00 5 30 5 03 265 27	3,025 38
GARVIN, OK 0 03628326	09/18	1 0202 N	262,418	0 658	MCM MFL MGT MKTG MLTR3 MLTR3 OKERRF OKEXCS OKMARG OKMARG OKMARG OKMARG	12,345 43 11,985 68 3,348 45 2,159 10 1,398 03 0 00 57 31 54 44 5 04 2,865 32	141,753 26	RIZ	0 0000000 0 0000000 0 0000000 0 0000000 0 000000	6,261 66	0 00 0 00 0 00 0 00 2 08 1 98 0 18 103 95	5,972 44
506103 TINA 3H-23X GARVIN, OK 0 03628326	09/18	GAL	202,410	0 656	MKTG MPROC OKERRF OKEXCS	4,314 43 19,122 62 153 45 145 78	141,753 26	RIZ	0 0000000 0 0000000 0 03628326 0 03628326	0,201 00	0 00 0 00 5 56 5 28	5,972 44
398103 TINA 3H-23X GARVIN, OK 0 03628326	09/18	O BBLS	2,763	70 Ö17	OKPROD 193,433 08 TAX	_7,672 72 10,058 52	183,374 56	RI2	0 03628326 0 03628326 0 03628326	7,018 39	278 38 <sub>.</sub> 364 96	6,653 43
398105 TINA 4H-23X GARVIN, OK 0 03565360	08/18	G MCF 1 0200	-45,677	2 564	-117,095 16 MCM MFL	NFXMC MKT -16,856 69 -16,151 29	-74,237 76	RI2	0 03565360		0 00	-4,024 64
398105 TINA 4H-23X	08/18	G MCF	45,677	2 564	MFL MGT MKTG MLTR3 MTT OKERRF OKEXCS OKMARG OKPROD 117,095 16	-10,151 29 -4,545 70 -2,927 38 1,434 98 0 00 -80 98 -76 93 -6 86 -4,048 82 NFXMC MKT	71,516 89	RI2	0 00000000 0 00000000 0 00000000 0 00365360 0 03565360 0 03565360 0 03565360 0 03565360		0 00 0 00 0 00 -2 89 -2 75 -0 24 -144 35	4,029 97
10/A #1-25A (ARVIN, OK 0 03565380 398105	08/18	1 0200	-354,742	0 574	MCM MFL MGT MKTG MLTR3 MLTR3 OKERR5 OKEXCS OKMARG OKPROD -203,715 15	16,856 69 16,151 29 4,545 70 2,927 38 1,434 98 0 00 78 11 74 20 6 86 3,905 33 NFXMC MKT	-164,440 43		0 0000000 0 0000000 0 0000000 0 0000000 0 000000		0 00 0 00 0 00 0 00 0 00 2 05 2 65 0 24 139 23	-6,933 31
GARVIN, OK 0 03565360		GAL		0.074	-203,713 13 MKTG MPROC OKERRF OKEXCS OKPROD	-5,092 88 -25,630 17 -178 08 -169 18 -8,904 25	- 104,440 43		0 00000000 0 00000000 0 03565360 0 03565360 0 03565360		0 00 0 00 -6 36 -6 04 -317 48	-0,000 0

4 Waterway Squ The Woodlands Owner Relations	Texas 7	7380							r Numb	S HARRISC er		340 - 1	
281-210-3348 866-415-4470 to							Ch	eck	Numb	er	19	35374	
owner-relations@ Call Center Hou	@newfield	com					Re	mit	Numbe	∍r	21	25044	
M-Th 8 00AM CS F 8 00AM CST -	ST - 3 30P	MCST					Da	te				/30/18	
											Pag	e 10 of 15	
ase Number ase Name bunty, State titled Interest	Prod Date mm/yy	Product U O M Factor	MKT Volume	Price	MKT Gross Ded Code	Deducts	MKT Net	Туре	Payment Decimal	Owner Gross	Owner Deduct	Owner Net	
ntied Interest 98105 NA 4H-23X	08/18	N GAL	354,742	0 574	203,715 15	NFXMC MKT	164,440 43	RI2	0 03565360	7,263 19		6,933 31	
ARVIN, OK 03565360 8105	09/18	G	41,881	2 574	MKTG MPROC OKERRF OKEXCS OKPROD 107,806 35	5,092 88 25,630 17 178 08 169 18 8,904 25 NFXMC MKT	65,487 07	RI2	0 00000000 0 0000000 0 03565360 0 03565360 0 03565360 0 03565360	3,843 70	0 00 0 00 6 36 6 04 317 48	- 3,710 96	
INA 4H-23X ARVIN, OK 03565360		MCF 1 0197			MCM MFL MGT MKTG MLTR3 MTT OKERRF	15,410 14 14,936 23 4,179 69 2,695 16 1,745 92 0 00 71 53 67 96			0 0000000 0 0000000 0 0000000 0 0000000 0 000000		0 00 0 00 0 00 0 00 0 00 0 00 2 56		
98105 INA 4H-23X SARVIN, OK	09/18	N GAL	326,745	0 661	OKEXCS OKMARG OKPROD 216,121 46 MKTG	67 96 6 29 3,576 72 NFXMC MKT 5 403 04	, 177,603 66	RI2	0 03565360 0 03565360 0 03565360 0 03565360 0 00000000	7,705 51	2 43 0 22 127 53	7,349 44	
98105 INA 4H-23X	09/18	O BBLS	2,551	70 017	MPROC OKERRF OKEXCS OKPROD 178,608 39	23,869 74 192 25 182 64 9,612 59	169,320 76	RI2	0 0000000 0 03565360 0 03565360 0 03565360 0 03565360 0 03565360	6,368 03	0 00 6 85 6 51 342 71 331 14	6,036 89	
GARVIN, OK 03565360					TAX	9,287 63					331 14		
98107 INA 5H-23X SARVIN, OK 03607346	08/18	G MCF 1 0192	-46,722	2 573	-120,202 48 MCM MFL MGT	NFXMC MKT -17,772 07 -17,020 44 -4,792 55	-75,218 18	RI2	0 03607346 0 00000000 0 00000000 0 00000000	-4,336 11	0 00 0 00 0 00	-4,182 03	
98107 INA 5H-23X	08/18	G MCF	46,722	2 573	MKTG MLTR3 MTT OKERRF OKEXCS OKMARG OKPROD 120,202 48	-3,005 06 1,467 82 0 00 -82 09 -77 98 -7 02 -4,104 26 NFXMC MKT	72,435 05	<b>R</b> 12	0 00000000 0 00000000 0 00000000 0 03607346 0 03607346 0 03607346 0 03607346 0 03607346	4,336 11	0 00 0 00 -2 96 -2 81 -0 25 -148 06	4,187 52	
98107	08/18	1 0192 N	-387,233	0 598	MCM MFL MGT MLTR3 MLTR3 MTT OKERF OKEXCS OKMARG OKPROD -221,736 66	17,772 07 17,020 44 4,792 55 3,005 06 1,467 82 0 00 79 15 75 19 7 02 3,957 48 NFXMC MKT	-189,075 52	RI2	0 00000000 0 00000000 0 00000000 0 000000	-8,359 55	0 00 0 00 0 00 0 00 2 86 2 72 0 25 142 76	-7,975 92	
TNA 5H-23X SARVIN, OK 03607346		GAL			MKTG MPROC OKERF OKEXCS OKPROD	-5,793 42 -27,021 99 -204 71 -194 48 -10,235 73			0 0000000 0 0000000 0 03607346 0 03607346 0 03607346		0 00 0 00 -7 37 -7 02 -369 24		
98107 INA 5H-23X SARVIN, OK 03607346	08/18	N GAL	387,233	0 598	231,736 66 MKTG MPROC	NFXMC MKT 5,793 42 27 021 99	189,075 52	RI2	0 03607346 0 00000000 0 00000000	8,359 55	0 00	7,975 92	
98107 INA 5H-23X BARVIN, OK	09/18	G MCF 1 0204	40,935	2 582	OKERRF OKEXCS OKPROD 105,704 52 MCM	204 71 194 48 10,235 73 NFXMC MKT 15,346 48	63,713 97	RI2	0 03607346 0 03607346 0 03607346 0 03607346 0 03607346	3,813 13	7 37 7 02 369 24 0 00	3,682 43	
ARVIN, OK 03607346		1 0204			MCM MFL MGT MKTG MLTR3 MTT OKERRF OKEXCS OKMARG OKPROD	15,346 48 14,869 66 4,162 43 2,642 61 1,706 47 0 00 69 62 66 14 6 15 3,480 97			0 0000000 0 0000000 0 0000000 0 0000000 0 000000		0 00 0 00 0 00 0 00 0 00 2 52 2 40 0 22 125 56		I

The Woodlands Owner Relations 281-210-3348 866-415-4470 toll owner-relations@ Call Center Hours M-Th 8 00AM CST - F 8 00AM CST -							0				440	240 4
866-415-4470 toll owner-relations@ Call Center Hours M-Th 8 00AM CS									r Numb			340 - 1 935374
Call Center Hours M-Th 8 00AM CS	free newfield (	om							Numb			25044
F 8 00AM CST - 1	5							_	Nump			1/30/18
	12:00PM	CST					Da	le				e 11 of 15
ease Number	Prod	Product	MKT Volume	Price	MKT Gross	Deducts	MKT Net	Туре	Payment	Owner Gross	Owner Deduct	Owner Net
ease Name County, State Entitled Interest	Date mm/yy	U O M Factor			Ded Code				Decimal			
98107 INA 5H-23X	09/18	N GAL	334,015	0 665	222,235 38	NFXMC MKT	183,354 98	RI2	0 03607346	8,016 79		7,644 87
SARVIN, OK 03607346		GAL			MKTG	5,555 88			0 00000000		0.00	
,					OKERRF	23,771 13 198 46 188 54			0 03607346		7 15	
-					OKPROD	9,923 21			0 03607346	8.271 38	357 96	. 7,841 28
98107 TNA 5H-23X	09/18	O BBLS	3,275	70 017	229,292 97		217,369 74	RI2	0 03607346	8,271 38		7,841 28
GARVIN, OK 03607346					TAX	11,923 23			0 03607346		430 10	
98109	08/18	G	-39,677	2 569	-101,931 39	NFXMC MKT	-64,110 08	RI2	0 03570944	-3,639 92		-3,509 92
INA 6H-23X SARVIN, OK		MCF 1 0195			MCM	-14,917 54 -14,289 17			0 00000000		0 00	
03570944					MGT	-4.022 78			0 00000000		0 00	
					MKTG MLTR3	-2,548 28 1,246 48 0 00			0 0000000000000000000000000000000000000		0 00	
					OKERRF	-69 95			0 03570944		-2 51	
					OKEXCS OKMARG	-66 45 -5 96			0 03570944		-2 51 -2 38 -0 21	
98109	08/18	G	39.677	2 569	0KPROD 101,931 39	-3,497 42 NFXMC MKT	61,746 63	RI2	0 03570944	3,639 92	-124 90	3,514 56
INA 6H-23X GARVIN, OK		G MCF 1 0195		2 000	MCM	14,917 54			0 00000000		0.00	
03570944					MFL	14,289 17 4,022 78			0 00000000		0.00	
	1				MKTG	2,548 28			0 00000000		0 00 0 00 0 00	
					MLTR3 MTT	0 00			0 00000000		0 00	
					OKERRF	67 46 64 08			0 03570944		2 42 2 30 0 21	
					OKMARG OKPROD	5 96 3,372 77			0 03570944	]	120 43	
98109 TNA 6H-23X	08/18	N GAL	-321,392	0 586	-188,278 66	NFXMC MKT	-152,933 23	RI2	0 03570944	-6,723 32		-6,416 14
GARVIN, OK 03570944					MKTG MPROC	-4,706 97 -22,681 75			0 0000000 0 0000000 0 03570944		0 00 0 00 -5 90	
					OKERRF	-165 60 -157 32			0 03570944		-5 90 -5 61	
398109	08/18	N	321,392	0 586	OKPROD 188,278 66	-8,279 85 NFXMC MKT	152,933 23	R12	0 03570944	6.723 32	-295 67	6.416 14
TINA 6H-23X GARVIN, OK	08/18	GAL	521,582	0.000	MKTG	4,706 97	132,800 23	1.12	0 00000000		0.00	
0 03570944					MPROC	22,681 75 165 60			0 00000000		0 00	
					OKEXCS	157 32			0 03570944		5 61 295 67	
398109	09/18	G	38,061	2 586	OKPROD 98,436 65	8,279 85 NFXMC MKT	59,035 67	RI2	0 03570944	3,515 14	295 67	3,395 22
TINA 6H-23X GARVIN, OK		MCF 1 0204			MCM	14,434 97			0 00000000		0.00	
0 03570944					MFL	13,983 67 3,915 20			0 0000000		0 00	
	1				MKTG MLTR3	2,460 92 1,586 66			0 00000000		0.00	
					MTT	0 00 64 52			0 00000000		0 00 2 31	
					OKEXCS	61 29 5 72		1	0 03570944		2 21	
					OKPROD	3,225 81		0	0 03570944	7	115 20	7,301 93
398109 TINA 6H-23X	09/18	GAL	318,269	0 674	214,461 14	NFXMC MKT	177,496 57	RI2	0 03570944			7,301.93
3ARVIN, OK 0 03570944					MKTG MPROC	5,361 53 22,359 24			0 00000000		0 00	
					OKERRF	192 10 182 50		1	0 03570944		6 85 6 53	
398109	09/18	0	2,879	70 017	OKPROD 201.604.06	9,605 10	191,120 65	RI2	0 03570944	7,199 15	342 98	6,824 78
598109 FINA 6H-23X GARVIN, OK 0 03570944	58/10	BBLS	2,379		TAX	10,483 41			0 03570944		374 37	
398229	09/18	G	36,996	2 416	89,399 51	NFXMC MKT	59,557 17	RI	0 00025690	22 97		15 82
SPIES 1H-11X GRADY, OK		MCF 1 0203			MCM	9,270 41			0 00025690		2 38	
0 00025690					MFL	9,369 11 9,270 41		1	0 00025690	S	2 39 2 38	
398229	09/18	N	248.056	0 723	MKTG 179.328 78	2,234 98	148,558 75	RI	0 00000000	46.06	0.00	39 17
SPIES 1H-11X	08/18	GAL	240,000	0123	179,32878 MKTG	4 483 22	140,000 70	1	0 00000000	1	0.00	
GRADY, OK 0 00025690					MPROC	18,540 82			0 00025690		4 78	
					OKERRF OKEXCS OKPROD	160 79 152 75 8,039 40		1	0 00025690	5	0 03 0 03 2 05	

Owner Relations 281-210-3348									(Numb			340 - 1 935374	
866-415-4470 to owner-relations@	Dnewfield	com							Numbe			125044	
Call Center Hour M-Th 8 00AM CS F 8 00AM CST -	ST - 3 30P	MCST					Da				11	1/30/18	
	12 001 101	001									Pag	e 12 of 15	
ease Number ease Name county, State intitled Interest	Prod Date mm/yy	Product U O M Factor	MKT Volume	Price	MKT Gross Ded Code	Deducts	MKT Net	Туре	Payment Decimal	Owner Gross	Owner Deduct	Owner Net	
398229 SPIES 1H-11X GRADY, OK 0 00025690	09/18	O BBLS	2,184	70 067	153,010 85 TAX	7,956 56	145,054 29	RI	0 00025690 0 00025690	39 30	2 05	37 25	
101752 FINA 7H-23X SARVIN, OK	08/18	G MCF 1 0196	-37,538	2 568	-96,400 17 MCM	NFXMC MKT	-60,727 12	RI2	0 03576013	-3,447 28	0 00	-3,323 98	
0 03576013 101752 FINA 7H-23X GARVIN, OK	08/18	G MCF 1 0196	37,538	2 568	MFL MGT MKTG MLTR3 OKERRF OKEXCS OKMARG OKFROD 96,400 17 MCM	-13,470 74 -3,792 16 -2,410 00 1,179 28 000 -66 25 -62 94 -5 64 -3,312 71 NFXMC MKT 14,062 33	58,491 08	RI2	0 00000000 0 0000000 0 0000000 0 0000000	3,447 28	0 000 0 000 0 000 -2 38 -0 20 -118 46 0 00	3,328 36	
0 03576013	08/18	N GAL	-302,831	0 576	MFL MGT MKTG MLTR3 MTT OKERRF OKERCS OKMARG OKPROD -174,333 03	13,470 74 3,792 16 2,410 00 1,179 28 0 00 63 90 60 70 5 64 3,194 78 NFXMC MKT	-141,245 02	RI2	0 0000000 0 0000000 0 0000000 0 0000000 0 03576013 0 03576013 0 03576013 0 03576013	-6,234 17	0 00 0 00 0 00 2 30 2 18 0 20 114 24	-5,950 03	
TINA 7H-23X GARVIN, OK D 03576013 401752 TINA 7H-23X	08/18	N GAL	302,831	0 576	MKTG MPROC OKERRF OKEXCS OKPROD 174,333 03	-4,358 33 -21,381 43 -152 95 -145 30 -7,647 58 NFXMC MKT	141,245 02	RI2	0 00000000 0 00000000 0 03576013 0 03576013 0 03576013 0 03576013	6,234 17	0 00 0 00 -5 47 -5 18 -273 49	5,950 03	
1000 / 11-23A GARVIN, OK 0 03576013 401752	09/18	G	34,566	2 584	MKTG MPROC OKERRF OKEXCS OKPROD 89,326 51	4,358 33 21,381 43 152 95 145 30 7,647 58 NFXMC MKT	53,705 51	RI2	0 0000000 0 0000000 0 03576013 0 03576013 0 03576013 0 03576013	3,194 31	0 00 0 00 5 47 5 18 273 49	3,085 09	
401152 GARVIN, OK D 03578013	03/18	MCF 1 0204	34,500	2 364	MCM MFL MGT MLTR3 MLTR3 MTT OKERRF OKEXCS OKMARG OKKARG	13,034 96 12,628 68 3,535 47 2,233 16 1,440 97 0 00 58 69 55 75 5 19 2,934 32	33,703 31	RIZ	0 0000000 0 0000000 0 0000000 0 0000000 0 000000	3, 194 31	0 00 0 00 0 00 0 00 0 00 2 11 2 00 0 19 104 92	3,003 08	
401752 TINA 7H-23X GARVIN, OK D 03576013	09/18	GAL	286,501	0 584	<ul> <li>190,192 93</li> <li>MKTG MPROC OKERRF OKEXCS OKPROD</li> </ul>	NFXMC MKT 4,754 82 20,190 69 170 00 161 50 8,500 11	-157,067 75	P'2	0 03576013 0 00000000 0 00000000 0 03576013 0 03576013 0 03576013	6,801 33	0 00 0 00 6 08 5 77 303 97	6,485 51	
401752 TINA 7H-23X GARVIN, OK 0 03576013	09/18	O BBLS	3,499	70 017	244,992 18 TAX	12,739 59	232,252 59	RI2	0 03576013 0 03576013	8,760 94	455 57	8,305 37	
401754 TINA 8H-26 SARVIN, OK 0 04292763	08/18	G MCF 1 0184	-19,071	2 563	-48,885 02 MFL MGT MKTG MLTR3 MITR3 OKERRF OKEXCS OKMARG OKKPROD	NFXMC MKT -7,099 74 -6,801 72 -1,914 57 -1,222 13 599 14 0 00 -33 67 -31 98 -2 86 -1,683 41	-30,836 75	R12	0 04292763 0 0000000 0 0000000 0 0000000 0 0000000	-2,098 51	0 00 0 00 0 00 25 72 0 00 -1 45 -1 38 -0 12 -72 27	-2,049 01	

The Woodlands T Owner Relations	exas 7	Suite 100 7380							r Numb		ON FOUN 118	340 - 1
281-210-3348 866-415-4470 toll	ree								Numb		19	935374
owner-relations@r	ewfield	com							Numb			125044
Call Center Hours M-Th 8 00AM CST							Da	te			1·	1/30/18
F 8 00AM CST - 1	2 00PM	CST									Pag	e 13 of 15
ease Number ease Name county, State	Prod Date	Product U O M	MKT Volume	Price	MKT Gross Ded Code	Deducts	MKT Net	Туре	Payment Decimal	Owner Gross	Owner Deduct	Owner Net
Entitled Interest	mm/yy 08/18	Factor	19,071	2 563	48,885 02	NFXMC MKT	29,700 72	RI2	0 04292763	2,098 51		2,000 24
'INA 8H-26 SARVIN, OK 04292763		MCF 1 0184			MCM MFL MGT MKTG MLTR3	7,099 74 6,801 72 1,914 57 1,222 13 599 14			0 0000000 0 0000000 0 0000000 0 0000000 0 000000		0 00 0 00 0 00 0 00 25 72	
101754	08/18	z	-151,461	0 579	MTT OKERRF OKEXCS OKMARG OKPROD -87,669 24	0 00 32 47 30 85 2 86 1,623 49 NFXMC MKT	-70,944 76	ŘI2	0 0000000 0 04292763 0 04292763 0 04292763 0 04292763 0 04292763 0 04292763	-3,763 44	0 00 1 40 1 33 0 12 69 70	-3,592 01
INA 8H-26 SARVIN, OK 0 04292763		GAL	·		MKTG MPROC OKERRF OKEXCS OKPROD	-2,191 73 -10,795 00 -76 87 -73 03 -3,843 71			0 0000000 0 0000000 0 04292763 0 04292763 0 04292763		0 00 0 00 -3 30 -3 13 -165 00	
101754 TINA 8H-26 SARVIN, OK 04292763	08/18	N GAL	151,481	0 579	87,669 24 MKTG MPROC OKERRF OKEXCS	NFXMC MKT 2,191 73 10,795 00 76 87 73 03	70,944 76	RI2	0 04292763 0 00000000 0 00000000 0 04292763 0 04292763	3,763 44	0 00 0 00 3 30 3 13	3,592 01
101754 TINA 8H-26 SARVIN, OK	09/18	G MCF 1 0195	29,803	2 574	OKPROD 76,724 97 MCM	3,843 71 NFXMC MKT 10,992 56	46,513 89	RI2	0 04292763 0 04292763 0 00000000	3,293 62	165.00	3,126 68
04292763					MFL MGT MKTG MLTR3 MTT OKERRF OKEXCS OKMARG OKPROD	10,654,05 2,981,51 1,918,12 1,242,39 0,00 50,85 48,31 4,48 2,542,72			0 0000000 0 0000000 0 0000000 0 04292763 0 04292763 0 04292763 0 04292763 0 04292763		0 00 0 00 53 34 0 00 2 18 2 08 0 19 109 15	
101754 FINA 8H-26 SARVIN, OK 0 04292763	09/18	N GAL	236,427	0 643	151,924 47 MKTG MPROC OKERRF	NFXMC MKT 3,798 11 17,027 08 134 90	124,534 74	RI2	0 04292763 0 00000000 0 00000000 0 04292763	6,521 75	0 00 0 00 5 79	6,220 92
101754 FINA 8H-26 SARVIN, OK 0 04292763	09/18	Ó BBLS	1,402	70 017	OKEXCS OKPROD 98,146 99 TAX	128 15 6,744 87 5,103 64	93,043 35	RI2	0 04292763 0 04292763 0 04292763 0 04292763 0 04292763	4,213 22	5 50 289 54 219 09	3,994 13
101835 EERGUSON 7H-14X SARVIN, OK 0 01007463	08/18	G MCF 1 0684	-34,302	2 574	-88,307 80 MCM MFL	NFXMC MKT -13,009 32 -12,459 68	-55,262 33	RI2	0 01007463 0 00000000 0 00000000	-889 66	0 00	-857 98
101835	08/18	G	34 302	2 574	MGT MKTG MLTR3 MTT OKERRF OKERCS OKMARG OKPROD 88 307 80	-3,508 19 -2,207 69 1,077 64 0 00 -60 41 -57 39 -51 5 -3,020 41 NFXMC MKT	53,219 02	RI2	0 00000000 0 00000000 0 00000000 0 000000	889 66	0 00 0 00 0 00 -0 61 -0 59 -0 04 -30 44	859 11
101835 ERGUSON 7H-14X 3ARVIN, OK 0 01007463	00/18	G MCF 1 0684	34,302	2314	MCM MFL MGT MKTG MLTR3 MTT OKERRF	13,009 32 12,459 68 3,508 19 2,207 69 1,077 64 0 00 58 25	<b>33,213 UZ</b>	Fuz	0 0000000 0 0000000 0 0000000 0 0000000 0 000000		0 00 0 00 0 00 0 00 0 00 0 00 0 00 0 0	
401835 FERGUSON 7H-14X GARVIN, OK 0 01007463	08/18	N GAL	-284,070	0 583	OKEXCS OKMARG OKPROD -165,473 22 MKTG MPROC OKERRF	55 34 5 15 2,912 65 NFXMC MKT -4,136 83 -19,780 34 -145 69	-134,371 69	RI2	0 01007463 0 01007463 0 01007463 0 01007463 0 01007463 0 00000000 0 00000000 0 00000000 0 01007463	-1,667 08	0 057 0 04 29 34 0 00 0 00 -1 47	-1,590 85

4 Waterway Squa The Woodlands Owner Relations	re Place Texas 7	Suite 100 7380			~		Ov	/ne	r Numb	er		340 - 1	
281-210-3348 866-415-4470 toll					D		and the second se		Numb			935374	
owner-relations@ Call Center Hours					$\boldsymbol{\lambda}$				Numbe	ər		125044	
M-Th 8 00AM CS F 8 00AM CST - 1	T - 3 30P	M CST CST					Da	te				1/30/18	
											Pag	je 14 of 15	
ease Number	Prod	Product	MKT Volume	Price	MKT Gross	Deducts	MKT Net	Туре	Payment	Owner Gross	Owner Deduct	Owner Net	
ease Name ounty, State	Date mm/yy	U O M Factor			Ded Code				Decimal				
ntitled Interest 01835	08/18	N	284,070	0 583	165,473 22	NFXMC MKT	134,371 69	RI2	0 01007463	1,667 08		1,590 85	
ERGUSON 7H-14X ARVIN, OK 01007463		GAL			MKTG MPROC	4,136 83 19,780 34			0 00000000		0 00 0 00		
01007463					OKERRF	145 69			0 01007463 0 01007463		1 47		
01835	09/18	G	30,868	2 582	OKPROD 79,690 80	7,284 65 NFXMC MKT	47,962 64	RI2	0 01007463	802 85	73 38	775 33	
ERGUSON 7H-14X ARVIN, OK	03/10	MCF 1 0684	50,000	2 302	MCM	11.562.54	41,002.04		0 00000000		0 00		
01007463					MFL	11,203 45 3,136 11			0 00000000		0 00		
					MKTG MLTR3	1,992 27 1,286 80			0 00000000 0 00000000000000000000000000		0 00		
					OKERRF	0 00 52 50			0 00000000 0 01007463		0 00 0 54		
			-		OKEXCS OKMARG	49 88 4 63			0 01007463		051		
01835	09/18	N	252,300	0 659	OKPROD 166,176 38	2,625 10 NFXMC MKT	136,795 59	RI2	0 01007463	1,674 16	26 43	1,596 55	
ERGUSON 7H-14X ARVIN, OK		GAL			MKTG	4,154 41			0 00000000		0 00		
01007463					MPROC OKERRF	17,909 96 148 27			0 00000000 0 01007463		0 00 1 50		
					OKEXCS OKPROD	140 86 7,413 32			0 01007463 0 01007463		· 1 42 74 69		
01835 ERGUSON 7H-14X	09/18	OBBLS	7,524	69 067	519,674 39		492,650 97	RI2	0 01007464	5,235 54	070.00	4,963 28	
ARVIN, OK 01007464					TAX	27,023 42			0 01007464		272 26		
01837	08/18	G	-26,437	2 574	-68,059 66	NFXMC MKT	-42,589 35	RI2	0 00985004	-670 38		-646 56	
ERGUSON 8H-14X		MCF 1 0684			MCM	-10,026 40 -9,602 79			0 0000000000000000000000000000000000000		0 00 0 00		
00985004					MFL MGT MKTG	-2,703 80 -1,701 49			0 0000000000000000000000000000000000000		0 00		
					MLTR3 MTT	830 55			0 00000000		0 00	1	
					OKERRF OKEXCS	-46 56 -44 23			0 00985004 0 00985004		-0 44 -0 42		
					OKMARG OKPROD	-3 97 -2,327 86			0 00985004 0 00985004		-0 03 -22 93		
01837 ERGUSON 8H-14X	08/18	G MCF	26,437	2 574	68,059 66	NFXMC MKT	41,014 54	RI2	0 00985004	670 38		647 41	
ARVIN, OK 00985004		1 0684			MCM MFL	10,026 40 9,602 79			0 00000000 0 00000000000000000000000000		0 00		
					MGT MKTG	2,703 80 1,701 49			0 00000000		0 00 0 00		
					MLTR3 MTT	830 55 0 00			0 0000000 0 0000000 0 00985004		0 00 0 00 0 42		
					OKERRF OKEXCS OKMARG	44 90 42 65 3 97			0 00985004 0 00985004 0 00985004		0 42 0 41 0 03		
04997	00000	N	040.005	0.500	OKPROD	2,244 81 NFXMC MKT	-103,558 05	RI2	0 00985004	-1,256 18	22 11	-1,198 74	
01837 ERGUSON 8H-14X SARVIN, OK	08/18	GAL	-218,935	0 583	127,531 77 MKTG	-3,188 30	- 103,000 05	1812	0 000000000	-1,200 18	0.00	-1,19674	
00985004					MPROC	-15,244 90 -112 29			0 0000000000000000000000000000000000000		0 00		
					OKEXCS	-106 67			0 00985004 0 00985004		-1 05 -55 29		
01837 ERGUSON 8H-14X	08/18	N GAL	218,935	0 583	127,531 77	NFXMC MKT	103,558 05	RI2	0 00985004	1,256 18		1,198 74	
ARVIN, OK 00985004					MKTG MPROC	3,188 30 15,244 90			0 00000000		0 00 0 00		
					OKERRF	112 29 106 67			0 00985004		1 10 1 05		
01837	09/18	G	24,142	2 582	OKPROD 62,326 54	5,614 34 NFXMC MKT	37,510 11	RI2	0 00985004	613 93	55 29	592 92	
ERGUSON 8H-14X GARVIN, OK		MCF 1 0684			мсм	9,043 11			0 00000000		0 00		
00985004					MFL	8,762 27 2,452 76			0 00000000 0 00000000000000000000000000		0 00		
					MKTG MLTR3	1,558 16 1,006 41			0 00000000		0 00 00 0 00		
					MTT OKERRF OKEXCS	0 00 41 06 39 01			0 0000000 0 00985004 0 00985004		0 39		
					OKMARG	3 62			0 00985004 0 00985004		0 03		
					0101100	2,000 10		·					

Owner Relations. 281-210-3348 866-415-4470 toll fro owner-relations@ne Call Center Hours	xas 77						Ow Ch	/ne eck	& JAME r Numb Numb	er	118 19	DATION 340 - 1 935374 125044
M-Th 8:00AM CST - 12	3 30Pl	M CST CST					Da	te				1/30/18 je 15 of 15
Lease Number Lease Name County, State Entrtled Interest	Prod Date mm/yy	Product U O M Factor	MKT Volume	Price	MKT Gross Ded Code	Deducts	MKT Net	Туре	Payment Decimal	Owner Gross	Owner Deduct	Owner Net
401837 EFRGUSON 8H-14X SARVIN, OK 0 00885004 401837 FERGUSON 8H-14X SARVIN, OK 0 00885003	09/18	N GAL O BBLS	197,325 5,457	0 659 69 067	129,967 30 MkTG MPROC OKERRF OKEXCS OKPROD 376,879 81 TAX	NFXMC MKT 3,249 18 14,007 46 115 96 110 16 5,797 99 19,598 00	106,984 91 357,281 81	RI2 RI2	0 00985004 0 00000000 0 00000000 0 00985004 0 00985004 0 00985004 0 00985003 0 00985003	1,280 20 3,712 27	0 00 0 00 1 13 1 08 57 12 193 04	1,220 87 3,519 23
										151,155 78	7,244 58	143,911 20
The calculation of ro the oil, gas or other column titled "Dedu the production that i by other oil and gas shown in this staten have been deducted	produ cts" fo was so produ nent is	cts to non or a propor old Where icer(s) wh based up	-affiliated purc tionate share o Newfield is the phave remitted	hasers of costs ie Ope d their	or processors s paid by Newfie rator of the well, rovalty share of	The payment Id to non-affi this stateme proceeds to	t reflected in liated third j int may also Newfield fo	n the partie o dep r dist	check ma es who pro pict informa ribution A	y show certain s ovide certain s ation with resp is to those pro	n deductions ervices with i bect to produc bceeds, the in	under the respect to ction sold formation
Legend												
Product Codes <sup>.</sup> Volume	Ň		Dil = O, NGL = keted Volume	N)								
RI Royal MPROC MID C MTT MID C TAX PROL MFL MID C OKEXCS OKLA OKPROD OKLA MCM MID C	ONT ON - OUCTI ON - HOM/ HOM/	PAYOR R TREATIN ON TAXE FUEL / SE A EXCISE A PRODU COMPRE	EMITTED PRO G/SEPARATIC S HRINKAGE OF TAX CTION TAX SSION DEDU	TION	LOSS DEDUCT							
RI Royali MPROC MID C MTT MID C TAX PROL MFL MID C OKEXCS OKLA OKPROD OKLA MCM MID C MGT3 MID C OKMARG OKLA	CONT CON - DUCTI CON - HOM/ HOM/ CON - CON - HOM/ CON -	PAYOR R TREATIN ON TAXE FUEL / SE A EXCISE A PRODU COMPRE GATHERI G FEE CH	EMITTED PR G/SEPARATIC S HRINKAGE OF TAX CTION TAX SSION DEDU NG - 3RD PAI NAL WELL FEI JARGED TO M	CTION	DUCTION	RGE	ERS - 2 5%					
RI Royal MPROC MID C MTT MID C TAX PROC MFL MID C OKEXCS OKLA MCM MID C MGT3 MID C OKMARG OKLA MKTG MARH MLTR3 MAIN MGT MID C	CONT CON - DUCTI CON - CON - C	PAYOR R TREATIN ON TAXE FUEL / SI A EXCISE A PRODU COMPRE GATHERI A MARGIN G FEE CH TRANSPC GATHERI	EMITTED PRO G/SEPARATIC S HRINKAGE OF TAX CTION TAX SSION DEDU NG - 3RD PAF VAL WELL FEI HARGED TO M DRTATION NG DEDUCTI	CTION CTION RTY G	LOSS DEDUCT	NRGE REST OWN	ERS - 2 5%					
RI Royal MPROC MID C MTT MID C TAX PROC OKEXCS OKLA OKPROD OKLA OKPROD OKLA MCM MID C OKMARG OKLA MKTG MARH MLTR3 MAIN	CONT CON - DUCTI CON - CON - C	PAYOR R TREATIN ON TAXE FUEL / SI A EXCISE A PRODU COMPRE GATHERI A MARGIN G FEE CH TRANSPC GATHERI	EMITTED PRO G/SEPARATIC S HRINKAGE OF TAX CTION TAX SSION DEDU NG - 3RD PAF VAL WELL FEI HARGED TO M DRTATION NG DEDUCTI	CTION CTION RTY G	DUCTION LOSS DEDUCT ATHERING CHA	NRGE REST OWN	ERS - 2 5%					

Front Image

The Woodlan Owner Relation 281-210-3346 866-415-4470 owner-relation Call Center H M-Th 8:00AM	iquare Place Suite 100 ds Texas 77380 ons: ) toll free ns@newfield.com	ORDEN AND BACKGROUND PLUS A KNI	GHT & FINGERPRINT WATE 2107781 Date 10/31/18	Owner Number 118340 - 1 Check Number 1926385	Hold At AN         At AN
PAY One H	undred Forty-Six Thousand Nine I	Hundred Sixty-Four Dollars and 74/1	00 Cents		
TO THE ORDER OF	MARY & JAMES HAR C/O BOKF NA AGENT PO BOX 1588 TULSA OK 74101-1588	RRISON FOUNDATION			
			Voic	devisation days of	issue
	₩01926385₩	:041203824: 9	6000 <b>88745</b> #		

#### REORDER 90181 · U S PATENT NO 5538290, 5575508, 5641183, 5785353, 5984364, 6030000 Newfield Mid-Continent MARY & JAMES HARRISON FOUNDATION 4 Waterway Square Place Suite 100 The Woodlands Texas 77380 Owner Number 118340 - 1 **Owner Relations** Check Number 1926385 281-210-3348 2107781 866-415-4470 toll free Remit Number owner-relations@newfield.com Date 10/31/18 Call Center Hours M-Th 8 00AM CST - 3 30PM CST Page 1 of 8 F 8 00AM CST - 12 00PM CST If you would like to be paid by Direct Deposit, please contact Owner Relations որունիներովերընդներիներըներըներիներիներին PCE 003919 MARY & JAMES HARRISON FOUNDATION C/O BOKF NA AGENT DETACH AND RETAIN THIS STATEMENT FOR TAX PURPOSES COPIES WILL NOT BE PO BOX 1588 TULSA OK 74101-1588 PROVIDED MAKING INQUIRIES. WHEN PLEASE HAVE OWNER NUMBER AND REMIT NUMBER READILY AVAILABLE Newfield Exploration is actively acquiring additional interests in its properties If you are interested in selling your Working, Overriding Royalty or Royalty (Mineral) interest please contact our Owner Relations department at 866-415-4470 or email owner-relations@newfield.com MKT Volume MKT Gross MKT Not Lease Number Price Deducts Owner Gross Owner Deduct Owner Net Гур Product Payment Prod Lease Name Date UOM Decimal County, State Ded Code Factor mm/vy Entitled Interest 08/18 1,155 73 72750 453 2 5 5 2 NEXMC MKT 716 83 RI 0 00195313 2 26 2 15 G SUE 1-11 GRADY, OK MCF 0 00000000 1 0182 MCM 114 78 0.00 0 00000000 0 00 0 00195313 MFL 122 57 MGT 114 78 28 89 0 00 MKTG 0 00000000 TAX 0 00195313 0 11 72750 08/18 N 3,089 0 657 2.028 87 NFXMC MKT 1.619 14 RI 0 00195313 3 96 371 SUE 1-11 GRADY, OK GAL MKTG 0 00000000 0.00 50 72 0 00195313 MPROC 229 57 0 00000000 0 00195313 0 00 0 25 TAX 129 46 325532 01/17 G -2,864 4 174 -11.955 70 NFXMC MKT -8.825 55 RI2 0 00148521 -17 75 -17 48 DESKINS 1H-7X MCE GRADY, OK 0 00148521 1 0580 0 00000000 MCM -818 22 0 00 MF -948 76 -727 26 0 00000000 0 00 MGT MGT -137 41 0.00000000 MKTG -298 89 0 00000000 OKERRF -9 32 0 00148521 0 00148521 0 00 OKEXCS 0 00 -8 86 0 00148521 0 00148521 OKMARG -0 43 0 00 -186 48 OKPROD -0 27 325532 01/17 G 2,859 4 182 11,957 75 NFXMC MKT 8,810 38 RI2 0 00148521 17 75 17 48 DESKINS 1H-7X MCF GRADY, OK 1 0580 MCN 818 22 0 00000000 0.00 MFL 968 33 727 26 0 00 0 00148521 MGT3 135 35 0 00000000 0 00 MKTG 298 94 0 00000000 0 00 OKERRF 9 31 0 00148521 0 00 0 00148521 OKEXCS 8 84 0.00 0 43 OKMARG 0 00148521 0 00 0 00148521 OKPROD 186 17 0 27

4 Waterway Squa The Woodlands	Texas 7	Surte 100 7380							r Numb		ON FOUNE	340 - 1	
Owner Relations 281-210-3348									Numbe			26385	
866-415-4470 tol owner-relations@	newfield	com							Numbe			07781	
Call Center Hour M-Th 8 00AM CS	s T - 3 30P	MCST					Da		Turnbe	·1		/31/18	
F 8 00AM CST -	12 00PM	CST						10				age 2 of 8	
ease Number	Prod	Product	MKT Volume	Price	MKT Gross	Deducts	MKT Net	Туре	Payment	Owner Gross	Owner Deduct	Owner Net	
ease Name County, State	Date mm/yy	U O M Factor			Ded Code				Decimal				
Entitled Interest 325532	01/17	N	-4,307	0 488	-2,102 48	NFXMC MKT	-903 14	RI2	0 00148521	-3 11		-3 09	
DESKINS 1H-7X GRADY, OK 0 00148521		GAL			MKTG MPROC OKERRF OKEXCS OKPROD	-52 56 -1,126 31 -0 98 -0 93 -19 52			0 00000000 0 00000000 0 00148521 0 00148521 0 00148521		0 00 0 00 0 00 0 00 -0 02		
325532 DESKINS 1H-7X GRADY, OK 0 00148521	01/17	GAL	4,299	0 488	2,098 57 MKTG MPROC	NFXMC MKT 52 46 1,124 33	901 36	RI2	0 00148521 0 00000000 0 00000000	3 11	0 00 0 00	3 09	
325532	08/18	G MCF	6,099	2 722	OKERRF OKEXCS OKPROD 16,602 98	0 97 0 93 19 48 NFXMC MKT	8,796 42	RI2	0 00148521 0 00148521 0 00148521 0 00148517	24 65	0 00 0 00 0 02	23 93	
DËSKINS 1H-7X GRADY, OK 0 00148517		MCF 1 0233			MCM MFL MGT MKTG MKTG MKTRS OKERRF OKEXCS	2,487 38 1,861 91 2,210 86 333 13 415 08 0 00 9 71 9 22			0 00000000 0 00000000 0 00000000 0 000000		0 00 0 00 0 00 0 00 0 00 0 00 0 01 0 01		
325532 DESKINS 1H-7X	08/18	N GAL	44,222	0 629	OKMARG OKPROD 27,832 90 MKTG	0 92 485 48 NFXMC MKT 695 83	22,471 73	RI2	0 00148517 0 00148517 0 00148517 0 00148517	41 35	0 00 0 70	39 52	
GRADY, OK 0 00148517 325532 DESKINS 1H-7X	08/18	O BBLS	3,431	69 065	MPROC OKERRF OKEXCS OKPROD 236,926 52	3,408 45 24 42 23 20 1,221 22	224,606 18	RI2	0 00000000 0 00148517 0 00148517 0 00148517 0 00148521	351 88	0 00 0 02 0 02 1 79	333 56	
GRADY, OK 0 00148521					TAX	12,320 34					16.52		
334591 FERGUSON 1H-14X GARVIN, OK 0 01044737	08/18	G MCF 1 0542	2,884	2 605	7,514 99 MCM MFL	NFXMC MKT 1,221 58 1,167 40	4,364 13	RI2	0 01044737 0 00000000 0 00000000	78 52	0 00	74 85	
334591	08/18		30,631	0 603	MGT MKTG MLTR3 MTT OKERRF OKEXCS OKMARG OKPROD 18,481 49	329 22 187 87 -90 61 0 00 4 89 4 64 0 43 342 12 NFXMC MKT	15,051 23	RI2	0 00000000 0 00000000 0 00000000 0 000000	193 08	0 00 0 00 0 00 0 05 0 05 0 05 0 00 3 57	180 57	
334591 FERGUSON 1H-14X GARVIN, OK 0 01044737	08/18	GAL	30,631	0 603	MKTG MPROC OKERRF	462 04 1,809 72 16 67 15 84	15,051 23	RIZ	0 00000000 0 00000000 0 01044737 0 01044737	193 08	0 00 0 00 0 17 0 15	160.57	
334591	08/18	0	891	69 065	OKEXCS OKPROD 61,505 58	1,167 02	57,077 14	RI2	0 01044737 0 01044737 0 01044737	642 59	12 19	596 32	
FERGUSON 1H-14X GARVIN, OK 0 01044737		BBLS			ТАХ	4,428 44			0 01044737		46 27		
334591 FERGUSON 1H-14X GARVIN, OK 0 01044737	08/18	O BBLS	2	68 967	146 21 TAX	10 53	135 68	RI2	0 01044737 0 01044737	1 54	0 10	1 44	
335081 TINA 1H-26X	08/18	G MCF	14,359	2 558	36,728 72	NFXMC MKT	22,795 26	RI2	0 02138135	785 31		755 71	
IINA 1H-20A GARVIN, OK 0 02138135		1 0189			MCM MFL MGT MKTG MLTR3 MTT OKERRF OKEXCS	5,247 61 5,028 20 1,414 94 918 22 -451 11 0 00 25 49 24 21			0 00000000 0 00000000 0 00000000 0 02138135 0 0000000 0 02138135 0 02138135		0 00 0 00 0 00 -9 65 0 00 0 54 0 51		
335081	08/18	N	108,805	0 575	OKMARG OKPROD 62,551 24	2 16 1,784 24 NFXMC MKT	49,221 38	RI2	0 02138135 0 02138135 0 02138135	1,337 43	0 05 38 15	1,253 42	
GARVIN, OK 0 02138135	30,18	GAL	100,005	0.070	MKTG MPROC OKERRF OKEXCS OKPROD	1,563 78 7,939 82 54 61 51 88 3,822 80	-10,221 00		0 00000000 0 00000000 0 02138135 0 02138135 0 02138135	.,007 40	0 00 0 00 1 17 1 11 81 73	.,200 42	

DETACH AND RETAIN THIS STATEMENT FOR TAX PURPOSES COPIES WILL NOT BE PROVIDED WHEN MAKING INQUIRIES, PLEASE HAVE OWNER NUMBER AND REMIT NUMBER READILY AVAILABLE

The Woodlands Owner Relations	exas /	, 300					Ov	vne	r Numb	er	118	340 - 1
281-210-3348 866-415-4470 toli							Ch	ecl	Numb	er	19	926385
owner-relations@ Call Center Hours	5						Re	mit	Numbe	ər	21	107781
M-Th 8 00AM CS F 8 00AM CST -							Da	te			10	0/31/18
											Р	age 3 of 8
ease Number	Prod	Product	MKT Volume	Price	MKT Gross	Deducts	MKT Net	Туре	Payment	Owner Gross	Owner Deduct	Owner Net
Lease Name County, State Entitled Interest	Date mm/yy	UOM Factor			Ded Code				Decimal			
335081 FINA 1H-26X GARVIN, OK 0 02138135	08/18	O BBLS	901	68 965	62,135 14 TAX	4,473 78	57,661 36	RI2	0 02138135 0 02138135	1,328 54	95 66	1,232 88
398091 FERGUSON 2H-14X	08/18	G MCF	17,299	2 585	44,717 77	NFXMC MKT	27,635 90	RI2	0 00655653	293 19		282 88
ARVIN. OK 00055653		1 0684			MCM MFL MGT MKTG MLTR3 MTT OKERRF OKEXCS OKMARG	6,743 79 6,456 21 1,818 58 1,117 94 -543 47 0 00 30 24 2 873 2 60			0 00000000 0 00000000 0 00000000 0 000000		0 00 0 00 0 00 0 00 0 00 0 00 0 18 0 18	
398091 ERGUSON 2H-14X SARVIN, OK	08/18	N GAL	153,522	0 577	0KPR0D 88,653 35 MKTG	1,512 13 NFXMC MKT	72,278 67	RI2	0 00655653 0 00655653	581 26	9 92	554 58
000655653	08/18	0	2	68 968	MPROC OKERRF OKEXCS OKPROD 131 04	10,253 77 78 40 74 48 3,919 98	124 23		0 0000000 0 00655653 0 00655653 0 00655653 0 00655653	0.83	0 00 0 50 0 47 25 71	0.79
ERGUSON 2H-14X SARVIN, OK 0 00655653	08/18	BBLS	2	00 900	TAX	6 81	124 23	RI2	0 00655653	0.83	0 04	0.18
398091 FERGUSON 2H-14X 3ARVIN, OK ) 00655653	08/18	O BBLS	4,072	67 965	276,731 27 TAX	14,390 44	262,340 83	RI2	0 00655653 0 00655653	1,814 39	94 35	1,720 04
398093	08/18	G	21.420	2 5 9 5	FE 200 87		24 000 44	DID.	0.0005 4050			250.04
FERGUSON 3H-14X SARVIN, OK 0 00654956	08/18	MCF 1 0684	21,429	2 585	55,392 87 MCM MFL MKTG MLTR3 MLTR3 MTT OKERRF OKERRF OKERRF OKERRF OKERCO	NFXMC MKT 8,353 68 7,997 44 2,252 72 1,384 82 -673 21 000 37 46 35 59 322 1,873 11	34,233 14	RI2	0 00654956 0 0000000 0 0000000 0 0000000 0 0000000	362 81	0 000 0 000 0 000 0 000 0 24 0 23 0 022 12 28	350 04
198093 FERGUSON 3H-14X GARVIN, OK 0 00654956	08/18	N GAL	190,171	0 577	109,816 81 MKTG MPROC OKERRF OKEXCS	NFXMC MKT 2,745 42 12,701 56 97 11 92 26	89,533 06	RI2	0 00654956 0 00000000 0 00000000 0 00654956 0 00654956	719 25	0 00 0 00 0 63 0 60	686 20
398093	08/18	0	4,274	67 965	OKPROD 290,460 82	4,855 76	275,356 42	RI2	0 00654956 0 00654955	1,902 39	31 82	1,803 46
ERGUSON 3H-14X SARVIN, OK 00654955		BBLS			TAX	15,104 40			0 00654955		98 93	
398095 FERGUSON 4H-14X 3ARVIN, OK 0 00692560	08/18	G MCF 1 0684	19,545	2 582	50,471 21 MCM MFL MGT MKTG MLTR3	NFXMC MKT 7,499 86 7,181 72 2,022 47 1,261 78 -614 04	31,428 42	RI2	0 00692560 0 00000000 0 00000000 0 00000000 0 000000	349 56	- 0 00 0 00 0 00 0 00 0 00	337 18
198095 ERGUSON 4H-14X	08/18	NGAL	166,392	0 580	MLT OKERRF OKEXCS OKMARG OKPROD 96,540 37	0 00 34 38 32 66 2 93 1,719 06 NFXMC MKT	78,488 18	RI2	0 00000000 0 00692560 0 00692560 0 00692560 0 00692560 0 00692560 0 00692560	668 59	0 00 0 23 0 22 0 02 11 91	637 96
3ARVIN, OK 0 00692560					MKTG MPROC OKERRF OKEXCS OKPROD	2,413 51 11,403 35 85 14 80 88 4,256 85			0 0000000 0 0000000 0 00692560 0 00692560 0 00692560		0 00 0 00 0 58 0 56 29 49	
898095 FERGUSON 4H-14X SARVIN, OK 0 00692557	08/18	O BBLS	3	68 964	192 41 TAX	10 01	182 40	RI2	0 00692557 0 00692557	1 34	0.06	1 28

ease rushes ease rushes unity Statest friends ERGUSON 4H-14X ERGUSON 5H-14X ARVIN, OK 000592557 98007 ERGUSON 5H-14X ARVIN, OK 00709645 98007 ERGUSON 5H-14X 100709645 980097 ERGUSON 5H-14X 00709645 980090 ERGUSON 5H-14X	Mield C 3 30PH 00PM C Date mm/yy 08/18 08/18	ACST	MKT Volume 4,872 28,936 246,334	2 582	MKT Gross Ded Code 331,107 81 TAX 74,719 73 MCM MFL MGT MKTG MLTR3 OKEXCS OKMARG	Deducts 17,218 10 NFXMC MKT 11,103 11 10,632 13 2,994 15 1,867 99 -909 05 0 00	Ch	eck mit te	Payment Decimal 0 00692557 0 00709645	ər ər	19 21 10	340 - 1 26385 07781 /31/18 /31/18 /31/18 /31/18 0wmer Net 2,17384	
owmer-relations@new           Call Center Hours           M-Th 8 00AM CST - 5           F 8 00AM CST - 12 0           ease Number           eB0097           ERGUSON 5H-14X           eRGUSON 5H-14X           eROUR 050 5H-14X           eROUR 050 5H-14X           eROUSON 5H-14X           eROUSON 5H-14X	Mield C 3 30PH 00PM C Date mm/yy 08/18 08/18	A CST ST Product U O M Factor O BBLS G MCF 1 0664	4,872 28,936	67 965 2 582	Ded Code 331,107 81 TAX 74,719 73 MCM MFL MGT MLTR3 MLTR3 MLTR3 MCKERRF OKERK	17,218 10 NFXMC MKT 11,103 11 10,632 13 2,994 15 1,867 99 -909 05 0 00	MKT Net 313,889 71	Type RI2	Payment Decimal 0 00692557 0 00692557 0 00709645	Owner Gross 2,293 09	21 10 Pa	07781 /31/18 ige 4 of 8 Owrner Net 2,173 84	
M-Th 8 00AM CST - 3 F 8 00AM CST - 12 0 ease Number ease Name ounty, State ritide lintereast 98095 RRVIN, 0X 00692557 98007 ERGUSON 5H-14X JARVIN, 0X 00709645 98097 ERGUSON 5H-14X JARVIN, 0X 00709645 98097 ERGUSON 5H-14X JARVIN, 0X 00709645 98097 ERGUSON 5H-14X JARVIN, 0X 00709645	00PM 0 Prod Date mm/yy 08/18 08/18	Product U O M Factor O BBLS G MCF 1 0684	4,872 28,936	67 965 2 582	Ded Code 331,107 81 TAX 74,719 73 MCM MFL MGT MLTR3 MLTR3 MLTR3 MCKERRF OKERK	17,218 10 NFXMC MKT 11,103 11 10,632 13 2,994 15 1,867 99 -909 05 0 00	MKT Net 313,889 71	Type RI2	Decimal 0 00692557 0 00692557 0 00709645	2,293 09	Pa Owner Deduct	Owner Net 2,173 84	
ease Number ease Name Sourty, State fritted interest 98095 ERCUJ ON 4H-14X OR692557 98007 ERCUSON 5H-14X JARVIN, OK 00709645 98097 ERCUSON 5H-14X JARVIN, OK 00709645 JARVIN, OK 00709645 JARVIN, OK 00709645 JARVIN, OK 00709645 JARVIN JARVIN, OK 00709645 JARVIN JARVIN JARVIN JARVIN JARVIN JARVIN JARVIN JARVIN JARVIN JARVIN JARVIN JARVIN JARVIN JARVIN JARVIN JARVIN JARVIN JARVIN JARVIN JARVIN JARVIN JARVIN JARVIN JARVIN JARVIN JARVIN JARVIN JARVIN JARVIN JARVIN JARVIN JARVIN JARVIN JARVIN JARVIN JARVIN JARVIN JARVIN JARVIN JARVIN JARVIN JARVIN JARVIN JARVIN JARVIN JARVIN JARVIN JARVIN JARVIN JARVIN JARVIN JARVIN JARVIN JARVIN JARVIN JARVIN JARVIN JARVIN	Prod Date mm/yy 08/18 08/18	Product U O M Factor O BBLS G MCF 1 0684	4,872 28,936	67 965 2 582	Ded Code 331,107 81 TAX 74,719 73 MCM MFL MGT MLTR3 MLTR3 MLTR3 MCKERRF OKERK	17,218 10 NFXMC MKT 11,103 11 10,632 13 2,994 15 1,867 99 -909 05 0 00	313,889 71	RI2	Decimal 0 00692557 0 00692557 0 00709645	2,293 09	Owner Deduct	Owner Net 2,173 84	
ease Name journy, State rtatied Interest ERGUSON 4H-14X ARVIN, OK 00692557 98097 ERGUSON 5H-14X ARVIN, OK 00709645 98097 ERGUSON 5H-14X ARVIN, OK 00709645 98097 ERGUSON 5H-14X ARVIN, OK 00709645 98097 ERGUSON 5H-14X ARVIN, OK	Date mm/yy 08/18 08/18	U O M Factor O BBLS G MCF 1 0684	4,872 28,936	67 965 2 582	Ded Code 331,107 81 TAX 74,719 73 MCM MFL MGT MLTR3 MLTR3 MLTR3 MCKERRF OKERK	17,218 10 NFXMC MKT 11,103 11 10,632 13 2,994 15 1,867 99 -909 05 0 00	313,889 71	RI2	Decimal 0 00692557 0 00692557 0 00709645	2,293 09		2,173 84	
ease rushes ease rushes unity Statest friends ERGUSON 4H-14X ERGUSON 5H-14X ARVIN, OK 000592557 98007 ERGUSON 5H-14X ARVIN, OK 00709645 98007 ERGUSON 5H-14X 100709645 980097 ERGUSON 5H-14X 00709645 980090 ERGUSON 5H-14X	Date mm/yy 08/18 08/18	U O M Factor O BBLS G MCF 1 0684	28,836	2 582	331,107 B1 TAX 74,719 73 MCM MFL MGT MKTG MLTR3 MTT OKERRF OKERCS	NFXMC MKT 11,103 11 10,632 13 2,994 15 1,867 99 -909 05 0 00			Decimal 0 00692557 0 00692557 0 00709645		119 25		
98095 ERGUSON 4H-14X JARVIN, OK 00692557 98007 ERGUSON 5H-14X MRVIN, OK 00709645 98097 ERGUSON 5H-14X JARVIN, OK 00709645 98097 ERGUSON 5H-14X JARVIN, OK 00709645 98099 ERGUSON 5H-14X	08/18	BBLS G MCF 1 0684	28,836	2 582	TAX 74,719 73 MCM MFL MKTG MLTR3 MTT OKERRF OKEXCS	NFXMC MKT 11,103 11 10,632 13 2,994 15 1,867 99 -909 05 0 00			0 00692557 0 00709645		119 25		
ARVIN, OK 00592557 98097 ERGUSON 5H-14X ARVIN, OK 00709645 98097 ERGUSON 5H-14X 100709645 98097 ERGUSON 5H-14X 00709645 98098 ERGUSON 5H-14X	08/18	G MCF 1 0684			74,719 73 MCM MGT MKTG MLTR3 MTT OKERRF OKEXCS	NFXMC MKT 11,103 11 10,632 13 2,994 15 1,867 99 -909 05 0 00	46,529 51	RI2	0 00709645	530 25	119 25	511 48	
ERGUSON 6H-14X ARVIN, OK 00709645 98097 ERGUSON 5H-14X 00709645 98097 ERGUSON 5H-14X ARVIN, OK 00709645 98099 ERGUSON 6H-14X	08/18	MCF 1 0684			MCM MFL MGT MKTG MLTR3 MTT OKERRF OKERCS	11,103 11 10,632 13 2,994 15 1,867 99 -909 05 0 00	46,529 51	RI2		530 25	1	511 48	
98097 (0709645 98097 (0709645) 98007 (0709645) 98007 (0709645) 98007 (0709645) 98098 (0709645) 98099 (0709645) 98099 (0709645)		1 0684	246,334		MFL MGT MKTG MLTR3 MTT OKERRF OKERRF	2,994 15 1,867 99 -909 05 0 00					I		
98097 (FRGUSON 5H-14X) 547VIN, OK 100709845 98097 ERGUSON 5H-14X 547VIN, OK 00709645 98098 100709645 98098 100709645 100709645 100709645 100709645 100709645 100709645 100709645 100709645 100709645 100709645 100709645 100709645 100709645 100709645 100709645 100709645 100709645 100709645 100709645 100709645 100709645 100709645 100709645 100709645 100709645 100709645 100709645 100709645 100709645 100709645 100709645 100709645 100709645 100709645 100709645 100709645 100709645 100709645 100709645 100709645 100709645 100709645 100709645 100709645 100709645 100709645 100709645 100709645 100709645 100709645 100709645 100709645 100709645 100709645 100709645 100709645 100709645 100709645 100709645 100709645 100709645 100709645 100709645 100709645 100709645 100709645 100709645 100709645 100709645 100709645 100709645 100709645 100709645 100709645 100709645 100709645 100709645 100709645 100709645 100709645 100709645 100709645 100709645 100709645 100709645 100709645 100709645 100709645 100709645 100709645 100709645 100709645 100709645 100709645 100709645 100709645 100709645 100709645 100709645 100709645 100709645 100709645 100709645 100709645 100709645 100709645 100709645 100709645 100709645 100709645 100709645 100709645 100709645 100709645 100709645 100709645 100709645 100709645 100709645 100709645 100709645 1007096 1007096 1007096 1007096 1007096 1007096 1007096 1007096 1007096 1007096 1007096 1007096 1007096 1007096 1007096 1007096 1007096 1007096 1007096 1007096 1007096 1007096 1007096 1007096 1007096 1007096 1007096 1007096 1007096 1007096 1007096 1007096 1007096 1007096 1007096 1007096 1007096 1007096 1007096 1007096 1007096 1007096 1007096 1007096 1007096 1007096 1007096 1007096 1007096 1007096 1007096 1007096 1007096 1007096 1007096 1007096 1007096 1007096 1007096 1007096 1007096 1007096 1007096 1007096 1007096 1007096 1007			246,334		MGT MKTG MLTR3 MTT OKERRF OKEXCS	2,994 15 1,867 99 -909 05 0 00			0 00000000		0 00		
ERGUSON 6H-14X ARVIN, 0X 00709645 98007 ERGUSON 5H-14X 00709645 98098 ERGUSON 6H-14X			246,334		MLTR3 MTT OKERRF OKEXCS	-909 05 0 00			0 00000000		0 00		
ERGUSON 6H-14X ARVIN, 0X 00709645 98007 ERGUSON 5H-14X 00709645 98098 ERGUSON 6H-14X			246,334	-	OKERRF OKEXCS				0 00000000		0 00		
ERGUSON 6H-14X ARVIN, 0X 00709645 98007 ERGUSON 5H-14X 00709645 98098 ERGUSON 6H-14X			246,334			50 90			0 00000000 0 00709645		0 00 0 35		
ERGUSON 6H-14X ARVIN, 0X 00709645 98007 ERGUSON 5H-14X 00709645 98098 ERGUSON 6H-14X			246,334		UNMARG	48 35			0 00709645 0 00709645		0 32		
ERGUSON 6H-14X ARVIN, 0X 00709645 98007 ERGUSON 5H-14X 00709645 98098 ERGUSON 6H-14X			246,334		- OKPROD 142,922 47	- 2,544 97 NFXMC MKT	116,200 17	RI2	0 00709645	1,014 24	18 07	967 77	
00709845 98097 ERGUSON 5H-14X SARVIN, OK 00709645 98099 ERGUSON 6H-14X	08/18			0 580			10,200 17	Riz		1,014 24	0.00	90/ //	
98097 ( ERGUSON 5H-14X 3ARVIN, OK 00709645 98099 ( ERGUSON 6H-14X	08/18				MKTG MPROC	3,573 06 16,882 01			0 00000000 0 00000000000000000000000000		0 00		
ERGUSON 5H-14X SARVIN, OK 00709645 98099 ERGUSON 6H-14X	08/18	1			OKERRF	126 04 119 74			0 00709645 0 00709645	1	0 90 0 85		
ERGUSON 5H-14X SARVIN, OK 00709645 98099 ERGUSON 6H-14X	00/10	。	6,409	67 965	OKPROD 435,563 46	6,302 02	412,913 51	RI2	0 00709645	3,090 96	44 72	2,930 23	
98099 ERGUSON 6H-14X		BBLS	6,409	07 903		20,840,05	412,013 51	102	0 00709645	5,050 90	160 73	2,000 20	
ERGUSON 6H-14X					TAX	22,649 95			00709045		100 / 3		
	08/18	G	20,958	2 582	54,119 65	NFXMC MKT	33,699 93	RI2	0 00686951	371 78		358 62	
SARVIN, OK		MCF 1 0684			мсм	8,042 01			0 00000000		0 00		
00686951					MFL	7,700 87			0 00000000		0 00		
					MKTG MLTR3	1,352 99			0 00000000		0 00		
					MTT	0 00			0 00000000		0 00		
				1	OKERRF	36 87 35 02			0 00686951 0 00686951 0 00686951	1	0 25 0 23 0 02		
					OKMARG OKPROD	3 15 1,843 33			0 00686951		0 02		
98099 ERGUSON 6H-14X	08/18	N GAL	178,420	0 580	103,519 04	NFXMC MKT	84,161 20	RI2	0 00686951	711 12	1	678 57	
GARVIN, OK 00686951		UAL			MKTG MPROC	2,587 97 12,227 67			0 00000000		0 00		
00686951					OKERRF	91 29			0 00686951		0.61		
		1			OKEXCS	86 73 4,564 57			0 00686951		0 59 31 35		
98099 ERGUSON 6H-14X	08/18	O BBLS	4,822	67 965	327,744 91		310,701 68	RI2	0 00686951	2,251 46		2,134 38	
SARVIN, OK 00686951					TAX	17,043 23			0 00686951		117 08		
98101	08/18	G MCF	32,170	2 551	82,065 66	NFXMC MKT	52,282 00	RI2	0 03580117	2,938 04		2,831 80	
ARVIN, OK 03580117		1 0165			MCM	11,694 87 11,208 13			0 00000000		0 00	-	
00000111					MGT MKTG	3,153 73 2,051 64			0 00000000 0 00000000000000000000000000		0 00		
					MLTR3	-1,010 65			0 00000000		0 00		
		1			OKERRE	0 00 57 02			0 03580117		2.06		
					OKEXCS OKMARG	54 17 4 83			0 03580117 0 03580117		1 94 0 17		
98101	08/18	м	241,855	0 571	OKPROD 138,109 04	2,850 98 NFXMC MKT	111,096 55	RI2	0 03580117	4,944 45	102 07	4,720 66	
INA 2H-23X GARVIN, OK		GAL	2		MKTG	3,452 73			0 00000000		0.00		
03580117					MPROC	17,781 77 120 33			0 000000000 0 03580117		0 00 4 30		
					OKEXCS	114 31			0 03580117		4 09		
98101	08/18	o .	2,529	68 915	OKPROD 174,271 54	6,016 36	165,209 28	RI2	0 03580117 0 03580117	6,239 14	215 40	5,914 69	105
INA 2H-23X SARVIN, OK		BBLS	2,020		TAX	9,062 26	,		0 03580117		324 45		8
03580117				·		5,002 20					524 45		
98101	08/18	0	1	68 963	55 86		52 96	RI2	0 03580117	2 00		1 90	
INA 2H-23X SARVIN, OK 03580117		BBLS			TAX	2 90			0 03580117		0 10		

DETACH AND RETAIN THIS STATEMENT FOR TAX PURPOSES COPIES WILL NOT BE PROVIDED WHEN MAKING INQUIRIES, PLEASE HAVE OWNER NUMBER AND REMIT NUMBER READILY AVAILABLE

The Woodland Owner Relation 281-210-3348	ns								r Numb			340 - 1
866-415-4470	toll free							_	(Numb			926385
owner-relations Call Center Ho	urs							_	Numbe	er		107781
M-Th 8 00AM CST	CST - 3 30P - 12 00PM	CST					Da	ite				0/31/18
											Р	age 5 of 8
Lease Number Lease Name County, State Entitled Interest	Prod Date mm/yy	Product U O M Factor	MKT Volume	Price	MKT Gross Ded Code	Deducts	MKT Net	Туре	Payment Decimal	Owner Gross	Owner Deduct	Owner Net
398103 TINA 3H-23X	08/18	G MCF	37,118	2 565	95,224 34	NFXMC MKT	60,264 51	RI2	0 03628326	3,455 06		3,330 91
GARVIN, OK 0 03628326		1 0202			MCM MFL MGT MKTG MLTR3 MTT OKERRF OKERCS OKMARG OKPROD	13,757 00 13,180 43 3,709 82 2,380 61 -1,166 09 0 00 65 74 62 46 5 57 3,287 16			0 00000000 0 00000000 0 00000000 0 000000		0 00 0 00 0 00 0 00 0 00 2 40 2 28 0 20 119 27	
398103 TINA 3H-23X GARVIN, OK 0 03628326	08/18	N GAL	291,539	0 573	167,144 41 MKTG MPROC OKERRF	NFXMC MKT 4,178 61 20,917 18 146 23	135,018 83	RI2	0 03628326 0 00000000 0 00000000 0 03628326	6,064 54	0 00 0 00 5 30	5,788 94
398103 TINA 3H-23X	08/18	OBBLS	2,752	68 915	OKEXCS OKPROD 189,642 28	138 92 7,311 36	179,780 73	RI2	0 03628326 0 03628326 0 03628326	6,880 85	5 03 265 27	6,523 0
GARVIN, OK 0 03628326					TAX	9,861 55			0 03628326		357 80	
398103	08/18	0	1	68 968	43 45	1	41 19	RI2	0 03628326	1 56		1 48
FINA 3H-23X GARVIN, OK 0 03628326		BBLS			TAX	2 26			0 03628326		0 08	
398105 TINA 4H-23X GARVIN, OK D 03565360	08/18	G MCF 1 0200	45,677	2 564	117,095 16 MCM MFL MGT MKTG MLTR3 MTT	NFXMC MKT 16,856 69 16,151 29 4,545 70 2,927 38 -1,434 98 0 00	74,237 78	RI2	0 03565360 0 00000000 0 00000000 0 00000000 0 000000	4,174 87	0 00 0 00 0 00 0 00 0 00 0 00	4,024 64
398105 TINA 4H-23X	08/18	N	354,742	0 574	OKERRF OKEXCS OKMARG OKPROD 203,715 15	80 98 76 93 6 86 4,048 82 NFXMC MKT	164,440 43	RI2	0 03565360 0 03565360 0 03565360 0 03565360 0 03565360	7,263 19	2 89 2 75 0 24 144 35	6,933 31
GARVIN, OK 0 03565360		GAL			MKTG MPROC OKERRF OKEXCS OKPROD	5,092 88 25,630 17 178 08 169 18 8,904 25			0 00000000 0 00000000 0 03565360 0 03565360 0 03565360		0 00 0 00 6 36 6 04 317 48	
398105 TINA 4H-23X GARVIN, OK 0 03565360	08/18	O BBLS	2,709	68 915	186,716 86 TAX	9,709 42	177,007 44	RI2	0 03565360 0 03565360	6,657 15	346 17	6,310 98
398105 TINA 4H-23X	08/18	O BBLS	1	68 954	44 82		42 49	RI2	0 03565360	1 59		151
GARVIN, OK 0 03565360					TAX	2 33			0 03565360		0 08	
398107 TINA 5H-23X GARVIN, OK 0 03607346	08/18	G MCF 1 0192	46,722	2 573	120,202 48 MCM MFL MKTG	NFXMC MKT 17,772 07 17,020 44 4,792 55 3,005 06	75,218 18	RI2	0 03607346 0 0000000 0 0000000 0 0000000 0 0000000	4,336 11	0 00 0 00 0 00 0 00	4,182 03
398107	08/18	2	387,233	0 598	MLTR3 MTT OKERRF OKEXCS OKMARG OKPROD 231,736 66	-1,467 82 0 00 82 09 77 98 7 02 4,104 26 NFXMC MKT	189,075 52	RI2	0 0000000 0 0000000 0 03607346 0 03607346 0 03607346 0 03607346 0 03607346	8,359 55	0 00 0 00 2 96 2 81 0 25 148 06	7,975 92
TINA 5H-23X GARVIN, OK 0 03607346		GAL			MKTG MPROC OKERRF OKEXCS	5,793 42 27,021 99 204 71 194 48			0 00000000 0 00000000 0 03607346 0 03607346		0 00 0 00 7 37 7 02	
398107 TINA 5H-23X GARVIN, OK D 03607346	08/18	O BBLS	4,210	68 915	OKPROD 290,129 59 TAX	10,235 73 15,086 97	275,042 62	RI2	0 03607346 0 03607346 0 03607346	10,465 99	369 24 544 24	9,921 75

DATION											nent	Newfield Mid-Contr
		HARRIS								Suite 100 380	Place \$	4 Waterway Square The Woodlands Te:
340 - 1			Numbe									Owner Relations 281-210-3348
926385			Numbe								e	866-415-4470 toll fre
107781		er	Numbe									owner-relations@ne Call Center Hours
0/31/18	10			te	Da					N CST	3 30PM	M-Th 8 00AM CST - F 8 00AM CST - 12
age 6 of 8	P									551		1 0 00 AM COT - 12
Owner Net	Owner Deduct	Owner Gross	Payment	Туре	MKT Net	Deducts	MKT Gross	Price	MKT Volume	Product	Prod	Lease Number
			Decimal	~		1	Ded Code			UOM	Date	Lease Name County, State
1 61		1 69	0 03607346	812	44.48		46 90	68 971		Factor	mm/yy	Entitled Interest
101	0 08	1 69	0 03607346	RIZ	44 46	2 44	45 90 TAX	68 971	1	o BBLS	08/18	398107 TINA 5H-23X GARVIN, OK 0 03607346
3,509 92		3,639 92	0 03570944	RI2	64,110 08	NFXMC MKT	101,931 39	2 569	39,677	G	08/18	398109
	0 00		0 00000000		1	14,917 54	MCM			MCF 1 0195		TINA 6H-23X GARVIN, OK
	0 00 0 00		0 00000000 0 00000000000000000000000000			14,289 17 4,022 78	MFL MGT					0 03570944
	0 00		0 00000000			2,548 28	MKTG MLTR3					
	0 00 2 51		0 00000000 0 03570944			0 00	OKERRE					
	2 38 0 21		0 03570944 0 03570944			66 45 5 96	OKEXCS					
6,416 14	124 90	6,723 32	0 03570944	RI2	152,933 23	3,497 42 NFXMC MKT	OKPROD	0 586	204 000			
0,410 14		6,723 32		RI2	152,933 23		188,278 66	0 586	321,392	GAL	08/18	398109 TINA 6H-23X
	0 00		0 00000000 0 00000000000000000000000000			4,706 97 22,681 75	MKTG MPROC					GARVIN, OK 0 03570944
	5 90 5 61		0 03570944 0 03570944			165 60 157 32	OKERRF					
6,919 97	295 67	7,299 55	0 03570944	RI2	193,785 11	8,279 85	OKPROD 204,414 84	68 915	2,966	0	08/18	398109
	379 58		0 03570944			10,629 73	ТАХ		2,000	BBLS	00/10	GARVIN, OK 0 03570944
1 81		1 90	0 03570944	RI2	50 34	-	53 10	68 961	1	0	08/18	398109
	0 09		0 03570944			2 76	TAX			BBLS		TINA 6H-23X GARVIN, OK
				- 1								0 03570944
23 97	1	34 31	0 00025690	RI	90,480 39	NFXMC MKT	133,589 55	2 553	52,322	G MCF	08/18	398229 SPIES 1H-11X
	3 37 3 60		0 00025690 0 00025690			13,110 65 14,000 27	MCM MFL			1 0203		GRADY, OK 0 00025690
	3 37		0 00025690			13,110 65	MGT					0 00023890
46 78	0.00	56 08	0 00025690	RI	177,330 40	3,339 74 NFXMC MKT	218,244 77	0 622	350,813	N	08/18	398229
	0 00		0 00000000			5,456 12	MKTG			GAL		SPIES 1H-11X GRADY, OK
	6 74 0 05		0 00025690 0 00025690			26,221 31 192 03	MPROC OKERRF					0 00025690
	0 04		0 00025690 0 00025690			182 42 9,601 17	OKEXCS OKPROD					
60 75		64 06	0 00025690	RI	236,397 56		249,364 71	68 965	3,616	O BBLS	08/18	398229 SPIES 1H-11X
	3 31		0 00025690			12,967 15	TAX			BBLS		GRADY, OK
												0 00025690
3,323 98		3,447 28	0 03576013	RI2	60,727 12	NFXMC MKT	96,400 17	2 568	37,538	G MCF	08/18	401752 TINA 7H-23X
	0 00		0 00000000 0 00000000			14,062 33 13,470 74	MCM			1 0196		CARVIN, OK 0 03576013
	0 00		0 00000000			3,792 16 2,410 00	MGT MKTG					
	0 00		0 000000000 0 0000000000000000000000000			-1,179 28 0 00	MLTR3					
	2 38 2 26		0 03576013 0 03576013			66 25 62 94	OKERRF OKEXCS					
	0 20		0 03576013			5 64 3,312 71	OKMARG OKPROD					
5,950 03	110.40	6,234 17	0 03576013	RI2	141,245 02	NFXMC MKT	174,333 03	0 576	302,831	N	08/18	401752
	0 00		0 00000000			4,358 33	MKTG			GAL		TINA 7H-23X GARVIN, OK
	0 00 5 47		0 00000000 0 03576013			21,381 43 152 95	MPROC OKERRF					0 03576013
	5 18 273 49		0 03576013 0 03576013			145 30 7,647 58	OKEXCS OKPROD					
 7,788 73		8,215 96	0 03576013	RI2	217,804 09		229,751 34	68 915	3,334	O BBLS	08/18	401752 TINA 7H-23X
	427 23		0 03576013			11,947 25	TAX			BBLS		GARVIN, OK
									1			0 03576013
2 16		2 28	0 03576013	RI2	60 15		63 45	68 967	1	O BBLS	08/18	401752 TINA 7H-23X
	0 12		0 03576013			3 30	TAX					GARVIN, OK

DETACH AND RETAIN THIS STATEMENT FOR TAX PURPOSES COPIES WILL NOT BE PROVIDED WHEN MAKING INQUIRIES, PLEASE HAVE OWNER NUMBER AND REMIT NUMBER READILY AVAILABLE

The Woodlands 1 Owner Relations	exas 7	/380					Ov	vne	r Numb	er	118	340 - 1
281-210-3348 866-415-4470 toll	free						Ch	necl	< Numb	er	19	926385
owner-relations@ Call Center Hours	newfield	com					Re	mit	Numb	er	2	107781
M-Th 8 00AM CST	- 3 30P	MCST					Da	ate				0/31/18
F 8 00AM CST - 1	2 00PM	CST										age 7 of 8
ease Number ease Name County, State	Prod Date mm/yy	Product U O M Factor	MKT Volume	Price	MKT Gross Ded Code	Deducts	MKT Net	Туре	Payment Decimal	Owner Gross	Owner Deduct	Owner Net
Entitled Interest 401754	08/18	G	19.071	2 563	48,885 02	NFXMC MKT	30,836 75	RI2	0 04292763	2,098 51		2,049 0
TINĂ 5H-26 SARVIN, OK 0 04292763		MCF 1 0184			MCM MGT MKTG MLTR3 MTT OKERRF OKERCS OKMARG OKPROD	7,099 74 6,801 72 1,914 57 1,222 13 -599 14 0 00 33 67 31 98 2 86 1,663 41			0 00000000 0 00000000 0 00000000 0 04292763 0 04292763 0 04292763 0 04292763	2,000 51	0 00 0 00 0 00 -25 72 0 00 1 45 1 38 0 12 72 27	2,049 0
401754 TINA 8H-26 GARVIN, OK 0 04292763	08/18	GAL	151,461	0 579	87,669 24 MKTG MPROC OKERRF	NFXMC MKT 2,191 73 10,795 00 76 87	70,944 76	RI2	0 04292763 0 00000000 0 00000000 0 04292763	3,763 44	0 00 0 00 3 30	3,592 01
401754 FINA 8H-26	08/18	O BBLS	1,669	68 915	OKEXCS OKPROD 114,990 41	73 03 3,843 71	109,010 82	RI2	0 04292763 0 04292763 0 04292763	4,936 27	3 13 165 00	4,679 58
GARVIN, OK 0 04292763					TAX	5,979 59			0 04292763		256 69	
101754 FINA 8H-26 GARVIN, OK 0 04292763	08/18	O BBLS	o	68 974	26 90 TAX	1 40	25 50	RI2	0 04292763 0 04292763	1 15	0.06	1 09
401835	08/18	G	34,302	2 574	88,307 80	NFXMC MKT	55,262 33	RI2	0 01007463	889 66		857 98
FERGUSON 7H-14X SARVIN, 00 0 01007463	08/18	MCF 1 0684	284,070	0 583	MCM MFL MGT MKTG MKTR3 MTT OKERRF OKEXCSS OKMARG OKPROD 165,473 22	13,009 32 12,459 68 3,508 19 2,207 69 -1,077 64 0 00 60 41 57 39 5 15 3,020 41 NFXMC MKT	134,371 69	RI2	0 00000000 0 0000000 0 0000000 0 0000000	1,667 08	0 00 0 00 0 00 0 00 0 00 0 61 0 59 0 04 30 44	1,590 85
ERGUSON 7H-14X 3ARVIN, OK 9 01007463		GAL			MKTG MPROC OKERRF OKEXCS OKPROD	4,136 83 19,780 34 145 69 138 41 7,284 65			0 00000000 0 00000000 0 01007463 0 01007463 0 01007463		0 00 0 00 1 47 1 38 73 38	
101835 FERGUSON 7H-14X 3ARVIN, OK ) 01007464	08/18	O BBLS	3	68 965	179 31 TAX	9 32	169 99	RI2	0 01007464 0 01007484	1 81	0 09	1 72
01835 ERGUSON 7H-14X SARVIN, OK 0 01007464	08/18	Ó BBLS	8,269	67 965	562,002 31 TAX	29,224 96	532,777 35	RI2	0 01007464 0 01007464	5,661 98	294 43	5,367 55
101837 ERGUSON 8H-14X SARVIN, OK 00985004	08/18	G MCF 1 0684	26,437	2 574	68,059 66 MFL MGT MKTG MLTR3 MTT OKERRF OKMARG OKMARG	NFXMC MKT 10,028 40 9,602 79 2,703 80 1,701 49 -830 55 0 00 46 56 44 23 3 97 2,327 86	42,589 35	R12	0 00985004 0 00000000 0 00000000 0 00000000 0 000000	670 38	0 00 0 00 0 00 0 00 0 00 0 00 0 44 0 42 0 03 22 93	646 56
101837 ERGUSON 8H-14X SARVIN, OK 0 00985004	08/18	N GAL	218,935	0 583	127,531 77 MKTG MPROC OKERRF OKEXCS	NFXMC MKT 3,188 30 15,244 90 112 29 106 67	103,558 05	RI2	0 00985004 0 00000000 0 00000000 0 00985004 0 00985004	1,256 18	0 00 0 00 1 10 1 05	1,198 74
101837 EERGUSON 8H-14X SARVIN, OK 0 00985003	08/18	O BBLS	6,055	67 965	OKPROD 411,538 61 TAX	5,614 34	390,137 99	RI2	0 00985004 0 00985003 0 00985003	4,053 68	55 29 210 81	3,842 87

4 Waterway	Aid-Continent y Square Place Suite 100	MARY & JAMES HARRIS	ON FOUNDATION
The Woodl Owner Rela	lands Texas 77380 ations	Owner Number	118340 - 1
281-210-33 866-415-44	348 470 toll free	Check Number	1926385
Call Center	tions@newfield.com r Hours	Remit Number	2107781
M-Th 8 004 F 8 00AM 0	AM CST - 3 30PM CST CST - 12 00PM CST	Date	10/31/18
			Page 8 of 8
owner relation owner-relation The calculat the oil, gas of column titled the production by other oil a shown in this	uries that address changes/corrections be submitted in writing Yi ons website <https: login.asp="" newfield="" secure.pds-austin.com=""> I ons@newfield.com <mailto owner-relations@newfield.com=""> or cal tion of royalty and revenue payments for Newfield's share of produ or other products to non-affiliated purchasers or processors. The p d "Deducts" for a proportionate share of costs paid by Newfield to on that was sold. Where Newfield is the Operator of the well, this s and gas producer(s) who have remitted their royalty share of proce s statement is based upon the information Newfield received from feducted as required.</mailto></https:>	f you prefer to have the form mailed to you, plea il 281-210-3348 or toll free 866-415-4470 with you iction is based upon the revenues received by N ayment reflected in the check may show certain non-affiliated third parties who provide certain so statement may also depict information with resp seds to Newfield for distribution. As to those pro-	ise email bour request lewfield for the sale of n deductions under the ervices with respect to ect to production sold ceeds, the information
Legend		angalina ana kun k	••
Product Code Volume	es (Gas = G, Oil = O, NGL = N) MKT = Marketed Volume		
RI2	ROYALTY INTEREST		
RI	Royalty Interest		
4			
MPROC MTT	MID CONT PAYOR REMITTED PROCESSING CHARGE MID CON - TREATING/SEPARATION DEDUCTION		
TAX	PRODUCTION TAXES		
MFL OKEXCS	MID CON - FUEL / SHRINKAGE OR LINE LOSS DEDUCTION OKLAHOMA EXCISE TAX		
OKPROD MCM	OKLAHOMA PRODUCTION TAX MID CON - COMPRESSION DEDUCTION		
MGT3	MID CON - GATHERING - 3RD PARTY GATHERING CHARGE		
OKMARG MKTG	OKLAHOMA MARGINAL WELL FEE MARKETING FEE CHARGED TO MID C WORKING INTEREST	OWNERS - 25%	
MLTR3 MGT	MAINLINE TRANSPORTATION MID CON - GATHERING DEDUCTION		
OKERRF	OKLAHOMA ENERGY RESOURCES REVOLVING FUND		
			2
DETACH AND R	RETAIN THIS STATEMENT FOR TAX PURPOSES COPIES WILL NOT BE P	ROVIDED WHEN MAKING INQUIRIES, PLEASE HAV	E OWNER NUMBER AND
REMIT NUMBER	R READILY AVAILABLE		

	Fro	nt Image
4 1 2 8 0 0 0	ewfield Mid-Continent Waterway Square Place Suite 100 he Woodlands Texas 77380 Xmer Relations: 81-210-3348 66-415-4470 Ioll free wner-relations@newfield.com all Center Hours: h-Th 80.0AM CST - 32.0PM CST 8:00AM CST - 12:00PM CST	Distant         Operation         Operation
PAY TO THE ORDI OF	One Hundred Fifty-Five Thousand Five Hundred Ninety-Eight Dollars MARY & JAMES HARRISON FOUNDAT C/O BOKF NA AGENT PO BOX 1588 TULSA OK 74101-1588	
· · · ·		Void 20 days anter date of issue
	#01917940# <b>#0412038</b> 24	E 9600088745⊪

	id-Continent										IT NO. 5538290, 557550	
4 Waterway	Square Place										SON FOUN	
The Woodl Owner Rela	ands Texas 7 ations:	7380							r Number		1^	18340 - 1
281-210-33 866-415-44									Number			1917940
	ions@newfield.	com	:						Number			2091616
Call Center M-Th 8-004	Hours: M CST - 3:30F	MCST			· · · ·	<	· _ Da	ate				09/28/18
	CST - 12:00PM										Pa	age 1 of 14
								lf ve		d like to be	e paid by [	Direct
											Owner R	
					1. I.		(Le	sho:	sit, pieas		Owner N	
11.1111			իկկերություն	l, l, l, l, l	իրո							
	PCE: 0036 MARY & JA		RISON FOUNDA	TION				TAC			S STATEM	
	C/O BOKF PO BOX 15										S WILL I	
Clark.		74101-158	8									QUIRIES.
											UMBER AN	
							NU	IMB	ER READ	LY AVAILA	BLE.	
Newfield Ex	ploration is a	ctively aco	uiring addition	al inter	ests in its prope	rties If you	are interes	sted	in sellina v	our Working	Overriding R	ovalty or
					er Relations de							
ase Number			MKT Volume	Price	MKI Gross	Deducts	MKT Net	Туре	· ·	Owner Gross	Owner Deduct	Owner Net
ease Name	Prod	Product U.O.M.	WITT VOIDTHE	The	MICI GIUSS	Deducts	WINT INCL	iype	Payment	Owner Gluss	Owner Leduci	Owner wet
									Decimal			
	mm/yy	Factor			Ded Code				Decimal			
titled Interest 750		Factor	889	2.442	Ded Code 2,170.89	NFXMC MKT	1,328.18	B RI	Decimal 0.00195313	4.24		4.03
titled Interest 750 JE 1-11 RADY, OK	mm/yy	Factor	889	2.442	2,170.89 MCM	225.53	1,328.18	RI	0.00195313	4.24	0.00	4.03
titled Interest 750 JE 1-11 RADY, OK	mm/yy	Factor G MCF	889	2.442	2,170.89		1,328.18	RI	0.00195313	4.24	0.00	4.03
ntitled Interest 2750 UE 1-11 RADY, OK	mm/yy	Factor G MCF	889	2.442	2,170.89 MCM MFL MGT MKTG	225.53 230.08 225.53 54.27	1,328.18	RI	0.00195313 0.0000000 0.0000000 0.0000000 0.0000000	4.24	0.00 0.00 0.00	4.03
titiled Interest 2750 JE 1-11 RADY, OK 00195313 2750	mm/yy	Factor G MCF 1.0203	6,062	2.442 0.640	2,170.89 MCM MFL MGT	225.53 230.08 225.53	1,328.18		0.00195313 0.0000000 0.0000000 0.0000000	4.24	0.00 0.00	4.03
ounty, State ntitled Interest 2750 UE 1-11 IRADY, OK 00195313 2750 UE 1-11 IRADY, OK	mm/yy 07/18	Factor G MCF 1.0203			2,170.89 MCM MFL MGT TAX 3,879.36	225.53 230.08 225.53 54.27 107.32 NFXMC MKT			0.00195313 0.0000000 0.0000000 0.0000000 0.0000000		0.00 0.00 0.00 0.21	
ntitled Interest 2750 UE 1-11 RADY, OK 00195313 2750 UE 1-11 RADY, OK	mm/yy 07/18	Factor G MCF 1.0203			2,170.89 MCM MGT MKTG TAX 3,879.36 MKTG MPROC	225.53 230.08 225.53 54.27 107.32 NFXMC MKT 96.98 451.06			0.00195313 0.0000000 0.0000000 0.0000000 0.0000000		0.00 0.00 0.21 0.00 0.21	
ntitled Interest 2750 UE 1-11 RADY, OK 00195313 2750 UE 1-11 IRADY, OK 00195313 25532	mm/yy 07/18	Factor G MCF 1.0203 N GAL G			2,170.89 MCM MFL MKTG TAX 3,879.36 MKTG	225.53 230.08 225.53 54.27 107.32 NFXMC MKT 96.98		3 RI	0.00195313 0.0000000 0.0000000 0.0000000 0.0000000		0.00 0.00 0.21 0.00	
titled Interest 2750 JE 1-11 RADY, OK 00195313 2750 JE 1-11 RADY, OK 00195313 25532 ESKINS 1H-7X	07/18 07/18	Factor G MCF 1.0203 N GAL	6,062	0.640	2,170.89 MCM MFL MGT TAX 3,879.36 MKTG MPROC TAX	225.53 230.08 225.53 54.27 NFXMC MKT 96.98 451.06 246.67 NFXMC MKT	3,084.68	3 RI	0.00195313 0.0000000 0.0000000 0.0000000 0.0000000	7.58	0.00 0.00 0.21 0.00 0.21	7.10
titled Interest 1750 12 1-11 RADY, OK 00195313 1750 12 1-11 RADY, OK 00195313 15532 25532 25545 25545 25545 25545 25545 25545 25545 25545 25545 25545 25545 25545 25545 25545 25545 25545 25545 25545 25545 25545 25545 25545 25545 25545 25545 25545 25545 25545 25545 25545 25545 25545 25545 25545 25545 25545 25545 25545 25545 25545 25545 25545 25545 25545 25545 25545 25545 25545 25545 25545 25545 25545 25545 25545 25545 25545 25545 25545 25545 25545 25545 25545 25545 25545 25545 25545 25555 25555 25555 25555 25555 25555 25555 25555 25555 25555 25555 25555 25555 25555 25555 25555 25555 25555 25555 25555 25555 25555 25555 25555 25555 25555 25555 25555 25555 25555 25555 25555 25555 25555 25555 25555 25555 25555 25555 25555 25555 25555 25555 25555 25555 25555 25555 25555 25555 25555 25555 25555 25555 25555 25555 25555 25555 25555 25555 25555 25555 25555 25555 25555 25555 25555 25555 25555 25555 25555 25555 25555 25555 25555 25555 25555 25555 25555 25555 25555 25555 25555 25555 25555 25555 25555 25555 25555 25555 25555 25555 25555 25555 25555 25555 25555 25555 25555 25555 25555 25555 25555 25555 25555 25555 25555 25555 25555 25555 25555 25555 25555 25555 25555 25555 25555 25555 25555 25555 25555 25555 25555 25555 25555 25555 25555 25555 25555 25555 25555 25555 25555 25555 25555 25555 25555 25555 25555 25555 25555 25555 25555 25555 25555 25555 25555 25555 25555 25555 25555 25555 25555 25555 25555 25555 25555 25555 25555 25555 25555 25555 25555 25555 25555 25555 25555 25555 25555 25555 25555 25555 25555 25555 25555 25555 25555 25555 25555 25555 25555 25555 25555 25555 25555 25555 25555 25555 25555 25555 25555 25555 25555 25555 25555 25555 25555 25555 25555 25555 25555 25555 25555 25555 25555 255555 255555 255555 255555 255555 255555 255555	07/18 07/18	Factor G MCF 1.0203 N GAL G MCF	6,062	0.640	2,170.89 MCM MFL MGT TAX 3,879.36 MKTG MPROC TAX -47,993.96 MCM MFL	225.53 230.08 225.53 54.27 107.32 NFXMC MKT 96.98 451.06 246.67 NFXMC MKT -6,743.93 -5,394.99	3,084.68	3 RI	0.00195313 0.0000000 0.0000000 0.0000000 0.0000000	7.58	0.00 0.00 0.21 0.00 0.21 0.00 0.48 0.00 0.00	7.10
titled Interest 750 12 1-11 RADY, OK 10195313 750 JE 1-11 RADY, OK 00195313 5532 ESKINS 1H-7X RADY, OK	07/18 07/18	Factor G MCF 1.0203 N GAL G MCF	6,062	0.640	2,170.89 MCM MFL MGT TAX 3,879.36 MKTG MPROC TAX -47,993.96 MCM MFL MGT MGT	225.53 230.08 225.53 54.27 107.32 NFXMC MKT 96.98 451.06 246.67 NFXMC MKT -6,743.93 -5,394.91 -795.02	3,084.68	3 RI	0.00195313 0.0000000 0.0000000 0.0000000 0.0000000	7.58	0.00 0.00 0.21 0.00 0.00 0.48 0.00	7.10
ntitled Interest 2750 UE 1-11 RADY, OK 00195313 2750 UE 1-11 RADY, OK 25532 ESKINS 1H-7X RADY, OK	07/18 07/18	Factor G MCF 1.0203 N GAL G MCF	6,062	0.640	2,170.89 MCM MGT MKTG TAX 3,879.36 MKTG MPROC TAX -47,993.96 MCM MFL MGT MGT3 MKTG	225.53 230.08 225.53 54.27 107.32 NFXMC MKT 96.98 451.06 246.67 NFXMC MKT -6,743.93 -5,394.99 -5,994.21 -795.02 -1,199.85	3,084.68	3 RI	0.00195313 0.0000000 0.0000000 0.0000000 0.0000000	7.58	0.00 0.00 0.21 0.00 0.21 0.00 0.48 0.00 0.00 0.00 0.00 0.00 0.00	7.10
titled Interest 750 12 1-11 RADY, OK 10195313 750 JE 1-11 RADY, OK 00195313 5532 ESKINS 1H-7X RADY, OK	07/18 07/18	Factor G MCF 1.0203 N GAL G MCF	6,062	0.640	2,170.89 MCM MFL MGT TAX 3,879.36 MKTG MPROC TAX -47,993.96 MCM MFL MGT MGT MGT MGT MGT OKERRF OKEXCS	225.53 230.08 225.53 54.27 107.32 NFXMC MKT 96.98 451.06 246.67 NFXMC MKT -6,743.93 -5,394.99 -5,994.21 -795.02 -1,199.85 -29.07 -27.61	3,084.68	3 RI	0.00195313 0.0000000 0.0000000 0.0000000 0.0000000	7.58	0.00 0.00 0.21 0.00 0.00 0.00 0.48 0.00 0.00 0.00 0.00	7.10
titled Interest 1750 12 1-11 RADY, OK 00195313 1750 12 1-11 RADY, OK 00195313 15532 25532 25545 25545 25545 25545 25545 25545 25545 25545 25545 25545 25545 25545 25545 25545 25545 25545 25545 25545 25545 25545 25545 25545 25545 25545 25545 25545 25545 25545 25545 25545 25545 25545 25545 25545 25545 25545 25545 25545 25545 25545 25545 25545 25545 25545 25545 25545 25545 25545 25545 25545 25545 25545 25545 25545 25545 25545 25545 25545 25545 25545 25545 25545 25545 25545 25545 25545 25545 25555 25555 25555 25555 25555 25555 25555 25555 25555 25555 25555 25555 25555 25555 25555 25555 25555 25555 25555 25555 25555 25555 25555 25555 25555 25555 25555 25555 25555 25555 25555 25555 25555 25555 25555 25555 25555 25555 25555 25555 25555 25555 25555 25555 25555 25555 25555 25555 25555 25555 25555 25555 25555 25555 25555 25555 25555 25555 25555 25555 25555 25555 25555 25555 25555 25555 25555 25555 25555 25555 25555 25555 25555 25555 25555 25555 25555 25555 25555 25555 25555 25555 25555 25555 25555 25555 25555 25555 25555 25555 25555 25555 25555 25555 25555 25555 25555 25555 25555 25555 25555 25555 25555 25555 25555 25555 25555 25555 25555 25555 25555 25555 25555 25555 25555 25555 25555 25555 25555 25555 25555 25555 25555 25555 25555 25555 25555 25555 25555 25555 25555 25555 25555 25555 25555 25555 25555 25555 25555 25555 25555 25555 25555 25555 25555 25555 25555 25555 25555 25555 25555 25555 25555 25555 25555 25555 25555 25555 25555 25555 25555 25555 25555 25555 25555 25555 25555 25555 25555 25555 25555 25555 25555 25555 25555 25555 25555 25555 25555 25555 25555 25555 25555 25555 25555 25555 25555 25555 25555 25555 25555 25555 25555 25555 25555 25555 25555 25555 25555 25555 25555 25555 25555 255555 255555 255555 255555 255555 255555 255555	07/18 07/18	Factor G MCF 1.0203 N GAL G MCF	6,062	0.640	2,170.89 MCM MGT MKTG TAX 3,879.36 MKTG MPROC TAX -47,993.96 MCM MFL MGT MGT3 MKTG OKERRF OKEXCS OKEXCS	225.53 230.08 225.53 54.27 107.32 NFXMC MKT 96.98 451.06 246.67 NFXMC MKT -6,743.93 -5,394.99 -5,994.21 -795.02 -1,199.85 -29.07 -27.61 -2.36	3,084.68	3 RI	0.00195313 0.0000000 0.0000000 0.0000000 0.0000000	7.58	0.00 0.00 0.21 0.00 0.21 0.00 0.48 0.00 0.00 0.00 0.00 0.00 0.00	7.10
titled Interest 750 750 12 1-11 RADY, OK 10195313 750 JE 1-11 RADY, OK 100195313 5532 5532	07/18 07/18	Factor G MCF 1.0203 N GAL G MCF 1.0549 G	6,062	0.640	2,170.89 MCM MFL MGT TAX 3,879.36 MKTG MPROC TAX -47,993.96 MCM MFL MGT MGT MGT MGT MGT OKERRF OKEXCS	225.53 230.08 225.53 54.27 107.32 NFXMC MKT 96.98 451.06 246.67 NFXMC MKT -6,743.93 -5,394.99 -5,994.21 -795.02 -1,199.85 -29.07 -27.61	3,084.68	8 RI 2 RI2	0.00195313 0.0000000 0.0000000 0.0000000 0.00195313 0.00195313 0.00195313 0.00195313 0.00195313 0.00195313 0.00195313 0.00195313 0.00195313 0.0000000 0.0000000 0.0000000 0.0000000	7.58	0.00 0.00 0.21 0.00 0.00 0.00 0.48 0.00 0.00 0.00 0.00	7.10
titled Interest 2750 UE 1-11 RADY, OK 00195313 2750 UE 1-11 RADY, OK 00195313 25532 ESKINS 1H-7X RADY, OK 00148521 25532 ESKINS 1H-7X	07/18 07/18 07/18 09/17	Factor G MCF 1.0203 N GAL G MCF 1.0549	6,062 -15,691	0.640	2,170.89 MCM MFL MGT TAX 3,879.36 MKTG MPROC TAX -47,993.96 MCM MFL MGT MGT3 MKTG OKERRF OKEXCS OKMARG OKPROD	225.53 230.08 225.53 54.27 107.32 NFXMC MKT 96.98 451.06 246.67 NFXMC MKT -6,743.93 -5,394.99 -5,594.21 -795.02 -1,199.85 -29.07 -27.61 -23.65 -531.32	3,084.68	8 RI 2 RI2	0.00195313 0.0000000 0.0000000 0.0000000 0.00195313 0.00195313 0.00195313 0.00195313 0.00195313 0.00195313 0.00195313 0.00195313 0.00195313 0.0000000 0.0000000 0.0000000 0.0000000	-71.26	0.00 0.00 0.21 0.00 0.21 0.00 0.48 0.00 0.00 0.00 0.00 0.00 0.00	-70.34
titled Interest 1750 1750 1750 1750 1750 1750 1750 1750 1750 1750 1750 1750 1750 1750 1750 1750 1750 1750 1750 1750 1750 1750 1750 1750 1750 1750 1750 1750 1750 1750 1750 1750 1750 1750 1750 1750 1750 1750 1750 1750 1750 1750 1750 1750 1750 1750 1750 1750 1750 1750 1750 1750 1750 1750 1750 1750 1750 1750 1750 1750 1750 1750 1750 1750 1750 1750 1750 1750 1750 1750 1750 1750 1750 1750 1750 1750 1750 1750 1750 1750 1750 1750 1750 1750 1750 1750 1750 1750 1750 1750 1750 1750 1750 1750 1750 1750 1750 1750 1757 1750 1757 1757 1757 1757 1757 1757 1757 1757 1757 1757 1757 1757 1757 1757 1757 1757 1757 1757 1757 1757 1757 1757 1757 1757 1757 1757 1757 1757 1757 1757 1757 1757 1757 1757 1757 1757 1757 1757 1757 1757 1757 1757 1757 1757 1757 1757 1757 1757 1757 1757 1757 1757 1757 1757 1757 1757 1757 1757 1757 1757 1757 1757 1757 1757 1757 1757 1757 1757 1757 1757 1757 1757 1757 1757 1757 1757 1757 1757 1757 1757 1757 1757 1757 1757 1757 1757 1757 1757 1757 1757 1757 1757 1757 1757 1757 1757 1757 1757 1757 1757 1757 1757 1757 1757 1757 1757 1757 1757 1757 1757 1757 1757 1757 1757 1757 1757 1757 1757 1757 1757 1757 1757 1757 1757 1757 1757 1757 1757 1757 1757 1757 1757 1757 1757 1757 1757 1757 1757 1757 1757 1757 1757 1757 1757 1757 1757 1757 1757 1757 1757 1757 1757 1757 1757 1757 1757 1757 1757 1757 1757 1757 1757 1757 1757 1757 1757 1757 1757 1757 1757 1757 1757 1757 1757 1757 1757 1757 1757 1757 1757 1757 1757 1757 1757 1757 1757 1757 1757 1757 1757 1757 1757 1757 1757 1757 1757 1757 1757 1757 1757 1757 1757 1757 1757 1757 1757 1757 1757 1757 1757 1757 1757 1757 1757 1757 1757 1757 1757 1757 1757 1757 1757 1757 1757 1757 1757 1757 1757 1757 1757 1757 1757 1757 1757 1757 1757 1757 1757 1	07/18 07/18 07/18 09/17	Factor G MCF 1.0203 N GAL G MCF 1.0549 G MCF	6,062 -15,691	0.640	2,170.89 MCM MFL MGT TAX 3,879.36 MKTG MPROC TAX -47,993.96 MCM MFL MGT3 MKTG OKERRF OKERRF OKEXCS OKMARG OKPROD 47,760.26 MCM	225.53 230.08 225.53 54.27 107.32 NFXMC MKT 96.98 451.06 246.67 NFXMC MKT -6,743.93 -5,394.99 -5,994.21 -795.02 -1,199.85 -29.07 -27.61 -23.66 -581.32 NFXMC MKT 6,743.93 5,368.72	3,084.68	8 RI 2 RI2	0.00195313 0.0000000 0.0000000 0.0000000 0.00195313 0.00195313 0.00195313 0.00195313 0.00195313 0.00195313 0.00148521 0.0000000 0.0000000 0.0000000 0.0000000	-71.26	0.00 0.00 0.21 0.00 0.00 0.00 0.48 0.00 0.00 0.00 0.00	-70.34
titled Interest 2750 UE 1-11 RADY, OK 00195313 2750 UE 1-11 RADY, OK 00195313 25532 ESKINS 1H-7X RADY, OK 00148521 25532 ESKINS 1H-7X RADY, OK	07/18 07/18 07/18 09/17	Factor G MCF 1.0203 N GAL G MCF 1.0549 G MCF	6,062 -15,691	0.640	2,170.89 MCM MFL MGT TAX 3,879.36 MKTG MPROC TAX -47,993.96 MCM MFL MGT MGT3 MKTG OKERRF OKEXCS OKMARG OKERRF OKEXCS OKMARG OKERRD 0KERRD	225.53 230.08 225.53 54.27 107.32 NFXMC MKT 96.98 451.06 246.67 NFXMC MKT -6,743.93 -5,394.99 -5,594.21 -795.02 -1,199.85 -29.07 -27.61 -23.66 -531.32 NFXMC MKT 6,743.93	3,084.68	8 RI 2 RI2	0.00195313 0.0000000 0.0000000 0.0000000 0.00195313 0.00195313 0.00195313 0.00195313 0.00195313 0.00195313 0.00195313 0.00195313 0.0000000 0.0000000 0.0000000 0.0000000	-71.26	0.00 0.00 0.21 0.00 0.00 0.00 0.00 0.00	-70.34
ntitled Interest 2750 UE 1-11 RADY, OK .00195313 2750	07/18 07/18 07/18 09/17	Factor G MCF 1.0203 N GAL G MCF 1.0549 G MCF	6,062 -15,691	0.640	2,170.89 MCM MFL MGT TAX 3,879.36 MKTG MPROCC TAX -47,993.96 MCM MFL MGT3 MKTG OKERRF OKEXCS OKMARG OKERCS OKMARG OKEXCS OKMARG OKEXCS OKMARG OKEXCS OKMARG OKEXCS OKMARG OKEXCS OKMARG OKEXCS OKMARG OKEXCS OKMARG OKEXCS OKMARG OKEXCS OKMARG OKEXCS OKMARG OKEXCS OKMARG OKEXCS OKMARG OKEXCS OKMARG OKEXCS OKMARG OKEXCS OKMARG OKEXCS OKMARG OKEXCS OKMARG OKEXCS OKMARG OKEXCS OKMARG OKEXCS OKMARG OKEXCS OKMARG OKEXCS OKMARG OKEXCS OKMARG OKEXCS OKMARG OKEXCS OKMARG OKEXCS OKMARG OKEXCS OKMARG OKEXCS OKMARG OKEXCS OKEXCS OKACS OKEXCS OKEXCS OKEXCS OKEXCS OKEXCS OKEXCS OKEXCS OKEXCS OKEXCS OKEXCS OKEXCS OKEXCS OKEXCS OKEXCS OKEXCS OKEXCS OKEXCS OKEXCS OKEXCS OKEXCS OKEXCS OKEXCS OKEXCS OKEXCS OKEXCS OKEXCS OKEXCS OKEXCS OKEXCS OKEXCS OKEXCS OKEXCS OKEXCS OKEXCS OKEXCS OKEXCS OKEXCS OKEXCS OKEXCS OKEXCS OKEXCS OKEXCS OKEXCS OKEXCS OKEXCS OKEXCS OKEXCS OKEXCS OKEXCS OKEXCS OKEXCS OKEXCS OKEXCS OKEXCS OKEXCS OKEXCS OKEXCS OKEXCS OKEXCS OKEXCS OKEXCS OKEXCS OKEXCS OKEXCS OKEXCS OKEXCS OKEXCS OKEXCS OKEXCS OKEXCS OKEXCS OKEXCS OKEXCS OKEXCS OKEXCS OKEXCS OKEXCS OKEXCS OKEXCS OKEXCS OKEXCS OKEXCS OKEXCS OKEXCS OKEXCS OKEXCS OKEXCS OKEXCS OKEXCS OKEXCS OKEXCS OKEXCS OKEXCS OKEXCS OKEXCS OKEXCS OKEXCS OKEXCS OKEXCS OKEXCS OKEXCS OKEXCS OKEXCS OKEXCS OKEXCS OKEXCS OKEXCS OKEXCS OKEXCS OKEXCS OKEXCS OKEXCS OKEXCS OKEXCS OKEXCS OKEXCS OKEXCS OKEXCS OKEXCS OKEXCS OKEXCS OKEXCS OKEXCS OKEXCS OKEXCS OKEXCS OKEXCS OKEXCS OKEXCS OKEXCS OKEXCS OKEXCS OKEXCS OKEXCS OKEXCS OKEXCS OKEXCS OKEXCS OKEXCS OKEXCS OKEXCS OKEXCS OKEXCS OKEXCS OXEXCS OXEXCS OXEXCS OXEXCS OXEXCS OXEXCS OXEXCS OXEXCS OXEXCS OXEXCS OXEXCS OXEXCS OXEXCS OXEXCS OXEXCS OXEXCS OXEXCS OXEXCS OXEXCS OXEXCS OXEXCS OXEXCS OXEXCS OXEXCS OXEXCS OXEXCS OXEXCS OXEXCS OXEXCS OXEXCS OXEXCS OXEXCS OXEXCS OXEXCS OXEXCS OXEXCS OXEXCS OXEXCS OXEXCS OXEXCS OXEXCS OXEXCS OXEXCS OXEXCS OXEXCS OXEXCS OXEXCS OXEXCS OXEXCS OXEXCS OXEXCS OXEXCS OXEXCS OXEXCS OXEXCS OXEXCS OXEXCS OXEXCS OXEXCS OXEXCS OXEXCS OXEXCS OXEXCS OXEXCS OXEXCS OXEXCS OXEXCS OXEXCS OXEXCS OXEXCS OXEXCS OXEXCS OXEXCS O	225.53 220.08 225.53 54.27 107.32 NFXMC MKT 96.98 451.06 246.67 NFXMC MKT -6,743.93 -5,594.21 -795.02 -1,199.85 -29.07 -27.61 -23.66 531.32 NFXMC MKT 6,743.93 5,368.72 5,994.21 795.02 1,194.01	3,084.68	8 RI 2 RI2	0.00195313 0.0000000 0.0000000 0.0000000 0.00195313 0.00195313 0.00195313 0.00195313 0.00195313 0.00195313 0.00148521 0.0000000 0.0000000 0.0000000 0.0000000	-71.26	0.00 0.00 0.21 0.00 0.00 0.00 0.48 0.00 0.00 0.00 0.00	-70.34
ntitled Interest 2750 UE 1-11 IRADY, OK 00195313 2750 UE 1-11 IRADY, OK 00195313 25532 25532 IESKINS 1H-7X IRADY, OK 00148521	07/18 07/18 07/18 09/17	Factor G MCF 1.0203 N GAL G MCF 1.0549 G MCF	6,062 -15,691	0.640	2,170.89 MCM MFL MGT TAX 3,879.36 MKTG MPROC TAX -47,993.96 MCM MFL MGT3 MKTG OKERRF OKEXCS OKMARG OKERRF OKEXCS OKMARG OKERRF OKEXCS OKMARG OKERRF OKEXCS OKMARG OKERRF	225.53 230.08 225.53 54.27 107.32 NFXMC MKT 96.98 451.06 246.67 NFXMC MKT -6,743.93 -5,394.99 -5,994.21 -795.02 -1,199.85 -29.07 -27.61 -2.36 -581.32 NFXMC MKT 6,743.93 5,368.72 5,994.21 795.02	3,084.68	8 RI 2 RI2	0.00195313 0.0000000 0.0000000 0.0000000 0.00195313 0.00195313 0.00195313 0.00195313 0.00195313 0.00195313 0.00195313 0.00195313 0.00195313 0.0000000 0.0000000 0.0000000 0.0000000	-71.26	0.00 0.00 0.21 0.00 0.48 0.00 0.48 0.00 0.00 0.00 0.00	-70.34
ntitled Interest 2750 UE 1-11 IRADY, OK 00195313 2750 UE 1-11 IRADY, OK 00195313 25532 25532 IESKINS 1H-7X IRADY, OK 00148521	07/18 07/18 07/18 09/17	Factor G MCF 1.0203 N GAL G MCF 1.0549 G MCF	6,062 -15,691	0.640	2,170.89 MCM MFL MGT MKTG TAX 3,879.36 MKTG MPROC TAX -47,993.96 MCM MFL MGT MGT3 MKTG OKERRF OKEXCS OKMARG OKERRF OKEXCS OKMARG OKPROD 47,760.26 MCM	225.53 230.08 225.53 54.27 107.32 NFXMC MKT 96.98 451.06 246.67 NFXMC MKT -6,743.93 -5,394.99 -5,994.21 -795.02 -1,199.85 -29.07 -27.61 -2.36 -581.32 NFXMC MKT 6,743.93 5,368.72 5,994.21 795.02 1,194.01 28.86	3,084.68	8 RI 2 RI2	0.00195313 0.0000000 0.0000000 0.0000000 0.00195313 0.00195313 0.00195313 0.00195313 0.00195313 0.00195313 0.00148521 0.0000000 0.0000000 0.0000000 0.0000000	-71.26	0.00 0.00 0.21 0.00 0.00 0.00 0.48 0.00 0.00 0.00 0.00	-70.34

Newfield Mid- 4 Waterway Sq The Woodland	uare Place s Texas 7	Suite 100 7380							r Numb	S HARRIS		340 - 1	
Owner Relation 281-210-3348									(Numb			917940	
866-415-4470 t owner-relations	oll free @newfield	com							Numbe			091616	
Call Center Ho M-Th 8 00AM 0	urs						Da		Numbe	71		9/28/18	
F 8 00AM CST	- 12 00PM	CST						e				ge 2 of 14	
ease Number		-	MKT Volume	Price	MKT Gross	Deducts	MKT Net	Туре		Owner Gross	Owner Deduct	Owner Net	
Lease Name County, State	Prod Date mm/yy	Product U O M Factor			Ded Code				Payment Decimal				
Entitled Interest 325532 DESKINS 1H-7X	09/17	N GAL	-129,223	0 538	-69,509 39	NFXMC MKT	-57,220 39	RI2	0 00148521	-103 22		-101 28	
GRADY, OK 00148521					MKTG MPROC OKERRF OKEXCS OKPROD	-1,737 73 -9,260 69 -60 25 -57 24 -1,204 97	67 000 00		0 0000000 0 0000000 0 00148521 0 00148521 0 00148521	103 22	0 00 0 00 -0 08 -0 08 -1 78	101 28	
325532 DESKINS 1H-7X GRADY, OK 0 00148521	09/17	GAL	129,223	0 538	69,509 39 MKTG MPROC OKERRF OKEXCS	NFXMC MKT 1,737 73 9,260 69 60 25 57 24	57,220 39	RI2	0 00148521 0 00000000 0 00000000 0 00148521 0 00148521	103 22	0 00 0 00 0 08 0 08	101 28	
325532	11/17	G	-14,461	2 968	OKPROD -42,915 26	1,204 97 NFXMC MKT	-26,189 08	RI2	0 00148521 0 00132297	-56 77	1 78	-55 97	
DESKINS 1H-7X GRADY, OK 0 00132297 325532 DESKINS 1H-7X	11/17	MCF 1 0642 G MCF	14,461	2 968	MCM MFL MGT3 MKTG OKERRF OKERCS OKMARG OKMARG OKPROD 42,915 26	-5,212 57 -4,192 42 -4,633 21 -608 90 -1,072 88 -28 27 -26 85 -2 17 -565 37 NFXMC MKT	26,227 90	RI2	0 0000000 0 0000000 0 0000000 0 0000000 0 000000	63 76	0 00 0 00 0 00 0 00 - 0 03 - 0 03 0 00 - 0 74	62 86	
GRADY, OK 0 00148521 325532 DESKINS 1H-7X	11/17	1 0642 N GAL	-72,150	0 758	MCM MFL MGT3 MKTG OKERRF OKERCS OKMARG OKPROD -54,697 25	5,344 70 4,298 69 4,750 66 624 33 1,072 88 27 90 26 51 2 17 557 93 NFXMC MKT	-44,879 94	RI2	0 00000000 0 00000000 0 00000000 0 000000	-72 37	0 00 0 00 0 00 0 00 0 04 0 03 0 04 0 03 0 03	-71 02	
GRADY, OK 0 00132297 325532	11/17	N	72,150	0 758	MKTG MPROC OKERRF OKEXCS OKPROD 54,697 25	-1,367 43 -7,209 14 -47 49 -45 12 -949 76 NFXMC MKT	44,923 05	RI2	0 00000000 0 0000000 0 00132297 0 00132297 0 00132297 0 00132297 0 00148521	81 23	0 00 0 00 -0 06 -0 06 -1 23	79 70	
DESKINS 1H-7X GRADY, OK 0 00148521 325532	12/17	GAL	-14,310	3 194	MKTG MPROC OKERRF OKEXCS OKPROD -45,703 41	1,367 43 7,391 88 47 30 44 94 946 11 NFXMC MKT	-28,444 64	RI2	0 0000000 0 0000000 0 00148521 0 00148521 0 00148521 0 00148521 0 00132297	-60 46	0 00 0 00 0 07 0 07 1 39	- -59 60	
DESKINS 1H-7X GRADY, OK 0 00132297 325532 DESKINS 1H-7X	12/17	MCF 1 0722 G MCF	14,310	3 194	MCM MFL MGT3 MKTG OKERRF OKERCS OKMARG OKPROD 45,703 41	-5,103 96 -4,529 06 -4,536 68 -876 94 -1,142 58 -30 66 -29 12 -2 15 -613 14 NFXMC MKT	28,485 68	RI2	0 0000000 0 0000000 0 0000000 0 0000000 0 00132297 0 00132297 0 00132297 0 00132297 0 00132297	67 89	0 00 0 00 0 00 0 00 -0 03 -0 03 0 00 -0 80	66 92	
GRADY, OK 0 00148521 325532 DESKINS 1H-7X	12/17	1 0722 N Gal	66,323	0 718	MCM MFL MGT3 MKTG OKERRF OKEXCS OKMARG OKPROD -47,597 26	5,233 34 4,643 86 4,651 68 899 17 1,142 59 30 28 28 76 2 15 605 50 NFXMC MKT	-38,329 92	RI2	0 0000000 0 0000000 0 0000000 0 0000000 0 000000	-62 95	0 00 0 00 0 00 0 00 0 04 0 04 0 05 0 89	-61 79	Kaint
GRADY, OK 0 00132297 325532	12/17	N	66,323	0 718	MKTG MPROC OKERRF OKEXCS OKPROD 47,597 26	-1,189 93 -6,995 27 -40 60 -38 57 -812 04 NFXMC MKT	38,367 85	RI2	0 0000000 0 0000000 0 00132297 0 00132297 0 00132297 0 00132297 0 00148521	70 71	0 00 0 00 -0 05 -0 05 -1 06	69 39	
DESKINS 1H-7X GRADY, OK 0 00148521		GAL	00,023	2713	MKTG MPROC OKERRF OKEXCS OKPROD	1,189 93 7,172 59 40 42 38 40 808 49	00,007 00		0 00000000 0 00000000 0 00148521 0 00148521 0 00148521		0 00 0 00 0 06 0 06 1 20	00 00	

DETACH AND RETAIN THIS STATEMENT FOR TAX PURPOSES COPIES WILL NOT BE PROVIDED WHEN MAKING INQUIRIES, PLEASE HAVE OWNER NUMBER AND REMIT NUMBER READILY AVAILABLE

4 Waterway Sq The Woodlands	s Texas 7	Suite 100 7380							r Numb		ON FOUND	340 - 1
Owner Relation 281-210-3348									Numb			17940
866-415-4470 t owner-relations	@newfield	com						_	Numbe			91616
Call Center Ho M-Th 8 00AM C	CST - 3 30P	MCST					Da					/28/18
F 8 00AM CST	- 12 00PM	CST										e 3 of 14
ease Number	Prod	Product	MKT Volume	Price	MKT Gross	Deducts	MKT Net	Туре	Payment	Owner Gross	Owner Deduct	Owner Net
ease Name County, State	Date mm/yy	U O M Factor			Ded Code				Decimal			
attiled Interest	01/18	G	-14,214	3 102	-44,092 75	NFXMC MKT	-27,076 74	RI2	0 00132297	-58 33		-57 51
DESKINS 1H-7X GRADY, OK 0 00132297		MCF 1 0635			MCM MFL MGT MGT3 MKTG OKERRF OKERCS	-5,087 68 -4,396 29 -4,522 21 -874 38 -1,102 32 -29 21 -27 76	-		0 00000000 0 00000000 0 00000000 0 000000		0 00 0 00 0 00 0 00 -0 00 -0 03 -0 03	
325532 DESKINS 1H-7X GRADY, OK	01/18	G MCF 1 0635	14,214	3 102	OKMARG OKPROD 44,092 75 MCM	-2 14 -584 25 NFXMC MKT 5,216 65	27,116 54	RI2	0 00132297 0 00132297 0 00148521 0 00000000	65 48	0 00 -0 76 0 00	64 55
0 00148521					MFL MGT3 MKTG OKERRF OKEXCS OKMARG OKPROD	4,507 73 4,636 84 896 54 1,102 32 28 84 27 40 2 14 576 70			0 00000000 0 00000000 0 00000000 0 000000		0 00 0 00 0 00 0 04 0 04 0 04 0 085	
325532 DESKINS 1H-7X	01/18	N GAL	-67,590	0 736	-49,758 16	NFXMC MKT	-40,409 81	RI2	0 00132297	-65 85		-64 63
GRADY, OK 0 00132297 325532	01/18	N	67,590	0 736	MKTG MPROC OKERRF OKEXCS OKPROD 49,758 16	-1,243 95 -6,974 28 -42 78 -40 65 -855 67 NFXMC MKT	40,449 26	RI2	0 00000000 0 00000000 0 00132297 0 00132297 0 00132297 0 00132297	73.89	0 00 0 00 -0 05 -0 05 -1 12	72 52
DESKINS 1H-7X GRADY, OK		GAL	07,000	0,00	MKTG	1,243 95	40,010 20		0 00000000		0 00	
0 00148521 325532	02/18	G	-9,069	3 498	MPROC OKERRF OKEXCS OKPROD -31,725 21	7,151 07 42 61 40 48 852 14 NFXMC MKT	-20,358 36	RI2	0 00000000 0 00148521 0 00148521 0 00148521 0 00148521 0 00132297	-41 98	0 00 0 06 0 06 1 25	-41 39
DESKINS 1H-7X GRADY, OK 0 00132297 325532	02/18	MCF 1 0751	9.069	3 498	MCM MFL MGT MKTG OKERRF OKEXCS OKMARG OKPROD 31,725 21	-3,348 65 -3,056 13 -2,976 32 -452 41 -793 13 -21 89 -20 80 -1 36 -437 83	20,386 51	RI2	0 00000000 0 00000000 0 00000000 0 000000	47 13	0 00 0 00 0 00 0 00 -0 02 -0 02 0 00 -0 55	46 47
DESKINS 1H-7X GRADY, OK 0 00148521 325532	02/18	MCF 1 0751	-43,629	0 691	MCM MFL MGT3 MKTG OKERRF OKEXCS OKMARG OKPROD -30,137 14	3,433 53 3,133 60 3,051 76 463 88 793 13 21 64 20 56 1 36 432 84 NFXMC MKT	-24,102 74	RI2	0 00000000 0 00000000 0 00000000 0 000000	-39 88	0 00 0 00 0 00 0 00 0 00 0 02 0 02 0 00 0 62	-39 17
DESKINS 1H-7X GRADY, OK 0 00132297		GAL			MKTG MPROC OKERRF OKEXCS OKPROD	-753 43 -4,595 24 -25 54 -24 26 -510 84			0 0000000 0 0000000 0 00132297 0 00132297 0 00132297		0 00 0 00 -0 02 -0 02 -0 67	
325532 DESKINS 1H-7X	02/18	NGAL	43,629	0 691	30,137 14	NFXMC MKT	24,126 83	RI2		44 78		43 9
GRADY, OK 0 00148521 325532	03/18	G	-11,036	2 485	MKTG MPROC OKERRF OKEXCS OKPROD -27,425 62	753 42 4,711 72 25 43 24 16 508 51 NFXMC MKT	-15,751 96	RI2	0 00000000 0 00000000 0 00148521 0 00148521 0 00148521 0 00148521 0 00132297	-36 28	0 00 0 00 0 02 0 02 0 02 0 75	-35 84
DESKINS 1H-7X GRADY, OK 0 00132297		MCF 1 0419			MCM MFL MGT MKTG OKERRF OKEXCS OKMARG OKPROD	-17 09			0 00000000 0 00000000 0 00000000 0 000000		0 00 0 00 0 00 0 00 -0 02 -0 02 -0 02 -0 02 -0 02 -0 02	

4 Waterway Squ The Woodlands Owner Relation	Texas 7	Suite 100 7380					Ov	vne	r Numb	er		340 - 1	
281-210-3348 866-415-4470 to	oll free								Numb			917940	
owner-relations Call Center Hou	irs		÷.					_	Numbe	ər		091616	
M-Th 8 00AM C F 8 00AM CST	ST - 3 30P - 12 00PM	M CST CST					Da	te				9/28/18 ge 4 of 14	
Lease Number Lease Name County, State	Prod Date mm/yy	Product U O M Factor	MKT Volume	Price	MKT Gross Ded Code	Deducts	MKT Net	Туре	Payment Decimal	Owner Gross	Owner Deduct	Owner Net	
Entitled Interest 325532 DESKINS 1H-7X	03/18	G MCF	11,036	2 485	27,425 62	NFXMC MKT	15,777 32	RI2	0 00148521	40 74		40 22	
0 00148521	03/18	1 0419	-49,536	0 652	MCM MFL MGT3 MKTG OKERRF OKEXCS OKMARG OKPROD -32,273 52	3,983 51 2,570 86 3,540 59 508 57 685 64 16 83 1 598 1 66 336 44 NEXMC MKT	-25,385 43	BID	0 00000000 0 00000000 0 0000000 0 000000	-42 68	0 00 0 00 0 00 0 00 0 00 0 02 0 02 0 02	-41 92	
DESKINS 1H-7X GRADY, OK 0 00132297		GAL			MKTG MPROC OKERRF OKEXCS OKPROD	-806 84 -5,345 46 -26 93 -25 58 -538 56			0 0000000 0 0000000 0 00132297 0 00132297 0 00132297		0 00 0 00 -0 03 -0 02 -0 71		
325532 DESKINS 1H-7X GRADY, OK 0 00148521		GAL	49,536		32,273 52 MKTG MPROC OKERRF OKEXCS OKPROD	NFXMC MKT 806 84 5,480 96 26 80 25 45 535 85	25,411 48		0 00148521 0 00000000 0 00000000 0 00148521 0 00148521 0 00148521	47 93	0 00 0 00 0 04 0 02 0 78	47 09	
325532 DESKINS 1H-7X GRADY, OK 0 00132297	04/18	G MCF 1 0187	-7,264	2 423	-17,598 76 MCM MFL MGT3 MKTG	NFXMC MKT -2,910 60 -2,065 36 -2,586 98 -438 32 -439 97	-8,737 92	RI2	0 00132297 0 0000000 0 0000000 0 00000000 0 000000	-23 29	0 00 0 00 0 00 0 00 0 00 0 00	-23 03	
325532 DESKINS 1H-7X GRADY, OK 0 00148521	04/18	G MCF 1 0187	7,264	2 423	OKERRF OKEXCS OKMARG OKPROD 17,598 76 MCM MFL	-9 60 -9 11 -1 09 -191 95 NFXMC MKT 2,984 38 2,117 72	8,754 97	RI2	0 00132297 0 00132297 0 00132297 0 00132297 0 00132297 0 00148521 0 00000000 0 00000000	26 14	-0 01 -0 01 0 00 -0 24	25 84	
325532 DESKINS 1H-7X	04/18	NGAL	-53,682	0 509	MGT MGT3 MKTG OKERRF OKEXCS OKMARG OKPROD -27,343 46	2,652,55 449,43 439,97 9,40 8,93 1,10 187,89 NFXMC MKT	-22,066 28	RI2	0 00000000 0 00000000 0 0000000 0 00148521 0 00148521 0 00148521 0 00148521 0 00132297	-36 17	0 00 0 00 0 00 0 01 0 01 0 00 0 28	-35 53	
GRADY, OK 0 00132297 325532 DESKINS 1H-7X	04/18	NGAL	53,682	0 509	MKTG MPROC OKERRF OKEXCS OKPROD 27,343 46	-683 59 -3,972 09 -23 37 -22 20 -467 42 NFXMC MKT	22,088 04	RI2	0 0000000 0 0000000 0 00132297 0 00132297 0 00132297 0 00132297 0 00148521	40 62	0 00 0 00 -0 02 -0 02 -0 60	39 91	
GRADY, OK 0 00148521 325532	05/18	G	-11,134	2 482	MKTG MPROC OKERRF OKEXCS OKPROD -27,638 84	683 59 4,072 78 23 27 22 11 465 42 NFXMC MKT	-15,159 26	RI2	0 0000000 0 0000000 0 00148521 0 00148521 0 00148521 0 00132297	-36 56	0 00 0 00 0 02 0 02 0 67	-36 10	
DESKINS 1H-7X GRADY, OK 0 00132297		MCF 1 0083			MCM MFL MGT MGT3 MKTG OKERRF OKERRF OKEXCS OKMARG OKMARG	-3,847 22 -3,276 67 -3,419 45 -591 18 -690 97 -16 50 -15 68 -15 68 -16 7 -330 09			0 0000000 0 0000000 0 0000000 0 0000000 0 000000		0 00 0 00 0 00 0 00 -0 02 -0 02 -0 02 0 00 -0 42		
325532 DESKINS 1H-7X GRADY, OK 0 00148521	05/18	G MCF 1 0083	11,134	2 482	27,638 84 MCM MFL MGT3 MKTC OKERRF OKEXCS OKMARG OKPROD	NFXMC MKT 3,944 74 3,359 73 3,550 13 606 17 690 97 16 22 15 41 1 67 324 44	15,185 22	RI2	0 00148521 0 0000000 0 0000000 0 0000000 0 0000000	41 06	0 00 0 00 0 00 0 00 0 00 0 02 0 02 0 02	40 57	

4 Waterway Sq The Woodlands Owner Relation	s Texas 7								r Numb		ON FOUN	340 - 1
281-210-3348 866-415-4470 t									Numb			917940
owner-relations	@newfield	com							Numbe			091616
Call Center Ho M-Th 8 00AM C	CST - 3 30P						Da	te			09	9/28/18
F 8 00AM CST	- 12 00PM	CST									Pa	ge 5 of 14
ease Number	Prod	Product	MKT Volume	Price	MKT Gross	Deducts	MKT Net	Туре	Payment	Owner Gross	Owner Deduct	Owner Net
County, State Entitled Interest	Date mm/yy	U O M Factor			Ded Code				Decimal			
325532 DESKINS 1H-7X	05/18	N GAL	-49,515	0 778	-38,535 98	NFXMC MKT	-31,437 38	RI2	0 00132297	-50 97		-50 01
GRADY, OK 0 00132297 325532	05/18	N	49,515	0 778	MKTG MPROC OKERRF OKEXCS OKPROD 38,535 98	-963 40 -5,260 43 -33 27 -31 61 -665 51 NFXMC MKT	31,467 86	R12	0 00000000 0 00000000 0 00132297 0 00132297 0 00132297 0 00148521	57 25	0 00 0 00 -0 04 -0 04 -0 88	56 18
DESKINS 1H-7X GRADY, OK 0 00148521		GAL			MKTG MPROC OKERRF	963 40 5,393 78 33 14			0 00000000 0 00000000 0 00148521 0 00148521		0 00 0 00 0 05 0 04	
325532 DESKINS 1H-7X GRADY, OK	06/18	G MCF 1 0072	-10,315	2 842	OKEXCS OKPROD -29,319 06 MCM	31 49 662 84 NFXMC MKT -3,962 44	-15,791 24	RI2	0 00148521 0 00148521 0 00132297 0 00000000	-38 80	0 04 0 98 0 00	-37 17
0 00132297	06/18	G	10,315	2 842	MCM MGT MGT3 MKTG MLTR3 OKERRF OKEXCS OKMARG OKPROD 29,319 06	-3,962 44 -3,194 08 -3,521 94 -566 19 -732 98 -877 76 -17 20 -16 34 -1 55 -343 93 NFXMC MKT	15,818 46	RI2	0 00000000 0 0000000 0 00000000 0 000000	43 53	0 00 0 00 0 00 -1 14 -0 02 0 00 -0 45	41 71
DESKINS 1H-7X GRADY, OK 0 00148521 325532	06/18	MCF 1 0072	-70,131	0.565	MCM MFL MGT3 MKTG MLTR3 OKERRF OKEXCS OKMARG OKPROD -39,633.99	4,062 88 3,275 05 3,611 21 580 54 732 98 877 76 16 91 16 91 16 07 1 55 338 24 NFXMC MKT	-32,311 88		0 00000000 0 00000000 0 00000000 0 000000	-52 44	0 00 0 00 0 00 0 00 1 29 0 02 0 02 0 02 0 02 0 02 0 02 0 03	-51 46
DESKINS 1H-7X GRADY, OK 0 00132297 325532	06/18	GAL	70,131	0 565	MKTG MPROC OKERRF OKEXCS OKPROD 39,633 99	-990 85 -5,431 50 -34 20 -32 49 -884 05 NFXMC MKT	32,343 24		0 00000000 0 00000000 0 00132297 0 00132297 0 00132297 0 00132297	58 85	0 00 0 00 -0 04 -0 90	57 74
DESKINS 1H-7X GRADY, OK 0 00148521 325532	07/18	GAL	10,149	2 690	MKTG MPROC OKERRF OKEXCS OKPROD 27,296 98	990 85 5,569 19 34 07 32 36 681 29 NFXMC MKT	14,768 78		0 00000000 0 00000000 0 00148521 0 00148521 0 00148521 0 00148521	36 12	0 00 0 00 0 05 0 05 1 01	35 00
DESKINS 1H-7X GRADY, OK 0 00132297	07/18	MCF 1 0053	-10,149	2 690	MCM MFL MGT3 MKTG MLTR3 OKERRF OKMARG OKMARG OKMARG 0,27,296 98	3,892 71 2,907 76 3,459 96 442 66 682 42 0 00 16 59 15 77 1 53 829 70 NFXMC MKT	-14,768 78	RI2	0 0000000 0 0000000 0 0000000 0 0000000 0 00132297 0 00132297 0 00132297 0 00132297 0 00132297	-36 12	0 00 0 00 0 00 0 00 0 00 0 00 0 00 0 0	-35 00
DESKINS 1H-7X GRADY, OK 0 00132297		MCF 1 0053			MCM MFL MGT3 MKTG MLTR3 OKERRF OKEXCS OKMARG OKPROD	-3,892 71 -2,907 76 -3,459 96 -442 66 -682 42 0 00 -16 59 -15 77 -1 53 -829 70			0 00000000 0 0000000 0 0000000 0 0000000		0 00 0 00 0 00 0 00 0 00 -0 02 -0 02 -0 02 -1 08	

DETACH AND RETAIN THIS STATEMENT FOR TAX PURPOSES COPIES WILL NOT BE PROVIDED WHEN MAKING INQUIRIES, PLEASE HAVE OWNER NUMBER AND REMIT NUMBER READILY AVAILABLE

~

						-							
Newfield Mid-Co 4 Waterway Squa	are Place	Surte 100					MA	RY	& JAME	SHARRIS	ON FOUN	DATION	
The Woodlands Owner Relations	Texas 7	7380					Ōv	vne	r Numb	er	118	340 - 1	
281-210-3348, 866-415-4470 tol	Ifree						Ch	eck	Numb	er	19	917940	
owner-relations@	newfield	com				đ	Re	mit	Numbe	er	20	091616	
M-Th 8 00AM CS	T - 3 30P						Da	ite			09	9/28/18	
F 8 00AM CST -	12 00PM	CST									Pa	ge 6 of 14	
ease Number	Prod	Product	MKT Volume	Price	MKT Gross	Deducts	MKT Net	Туре	Payment	Owner Gross	Owner Deduct	Owner Net	
Lease Name County, State	Date	U O M Factor			Ded Code				Decimal				
Entitled Interest	07/18	G	10,149	2 690	27,296 98	NFXMC MKT	14,802 38	RI2	0 00148521	40 54		39 29	
DESKINS 1H-7X GRADY, OK 0 00148521		MCF 1 0053			MCM MFL MGT MGT3 MKTG MLTR3	3,991 39 2,981 47 3,547 67 453 88 682 42 0 00			0 0000000 0 0000000 0 0000000 0 0000000 0 000000		0 00 0 00 0 00 0 00 0 00 0 00		
325532	07/18	NGAL	68,867	0 621	OKERRF OKEXCS OKMARG OKPROD 42,795 58	16 32 15 51 1 53 816 13 NFXMC MKT	34,295 05	RI2	0 00148521 0 00148521 0 00148521 0 00148521 0 00148521 0 00132297	56 62	0 02 0 02 0 00 1 21	54 06	
DESKINS 1H-7X GRADY, OK 0 00132297				0.001	MKTG MPROC OKERRF OKEXCS OKPROD	1,069 89 5,337 15 37 46 35 58 1,872 92	-34,295 05	RI2	0 00000000 0 00000000 0 00132297 0 00132297 0 00132297 0 00132297	-56 62	0 00 0 00 0 05 0 04 2 47	-54 06	
325532 DESKINS 1H-7X GRADY, OK 0 00132297	07/18	GAL	-68,867	0 621	-42,795 58 MKTG MPROC OKERRF OKEXCS OKPROD	NFXMC MKT -1,069 89 -5,337 15 -37 46 -35 58 -1,872 92			0 0000000 0 0000000 0 00132297 0 00132297 0 00132297		0 00 0 00 -0 05 -0 04 -2 47		
325532 DESKINS 1H-7X GRADY, OK 0 00148521	07/18	N GAL	68,867	0 621	42,795 58 MKTG MPROC OKERRF OKEXCE OKEXCE	NFXMC MKT 1,069 89 5,472 44 37 32 35 46	34,332 67	RI2	0 00148521 0 00000000 0 00000000 0 00148521 0 00148521 0 00148521	63 53	0 00 0 00 0 05 0 05 2 77	60 66	
325532 DESKINS 1H-7X GRADY, OK 0 00148521	07/18	O BBLS	5,262	70 090	368,791 15 TAX	1,866 16	349,614 03	RI2	0 00148521 0 00148521 0 00148521	547 73	28 50	519 23	
334591 FERGUSON 1H-14X GARVIN, OK 0 01044737	07/18	G MCF 1 0542	2,068	2 680	5,542 28 MCM MFL MGT	NFXMC MKT 813 20 784 09 220 02	3,272 82	RI2	0 01044737 0 00000000 0 00000000 0 00000000	57 89	0 00 0 00 0 00	55 16	
334591 FERGUSON 1H-14X GARVIN, OK	07/18	N	16,745	0 687	MKTG MLTR3 MTT OKERRF OKEXCS OKMARG OKPROD 111,505 68 MKTG	138 56 62 04 0 00 3 66 3 48 0 31 256 41 NFXMC MKT 287 64	9,346 64	RI2	0 0000000 0 0000000 0 0000000 0 01044737 0 01044737 0 01044737 0 01044737 0 01044737 0 01044737	120 20	0 00 0 00 0 00 0 03 0 03 0 00 2 67	112 44	
0 01044737 334591 FERGUSON 1H-14X	07/18	O BBLS	2	69 991	MPROC OKERRF OKEXCS OKPROD 147 68	1,151 99 10 35 9 84 724 76	137 05	RI2	0 00000000 0 01044737 0 01044737 0 01044737 0 01044737 0 01044737	1 55	0 00 0 00 0 10 7 56 0 10	- 145	
GARVIN, OK 0 01044737					TAX	10 63			0 01044/3/		010		
334591 FERGUSON 1H-14X GARVIN, OK 0 01044737	07/18	O BBLS	894	70 090	62,661 51 TAX	4,511 62	58,149 89	RI2	0 01044737 0 01044737	654 65	47 14	607 51	
335081 TINA 1H-26X GARVIN, OK 0 02138135	07/18	G MCF 1 0606	14,536	2 621	38,096 77 MCM MFL	NFXMC MKT 5,034 14 4,877 14	23,594 93	RI2	0 02138135 0 00000000 0 00000000	814 56	0.00	764 60	
335081 TINA 1H-26X GARVIN, OK 0 02138135	07/18	N GAL	85,128	0 661	MGT MKTG MLTR3 MTT OKERRF OKEXCS OKMARG OKPROD 56,237 35 MKTG MPROC	1,364 17 952 42 436 12 0 00 26 39 25 07 2 18 1,846 96 NFXMC MKT 1,405 93 7,541 77	43,878 62	RI2	0 0000000 0 0000000 0 02138135 0 0000000 0 02138135 0 02138135 0 02138135 0 02138135 0 02138135 0 02138135 0 02138135 0 0000000 0 00000000	1,202 43	0 00 0 00 9 33 0 00 55 0 55 39 49 0 05 39 49 0 00 0 00	1,127 51	
					MPROC OKERRF OKEXCS OKPROD	48 70 46 26 3,408 69			0 0000000 0 02138135 0 02138135 0 02138135		1 04 0 99 72 89		

DETACH AND RETAIN THIS STATEMENT FOR TAX PURPOSES COPIES WILL NOT BE PROVIDED WHEN MAKING INQUIRIES, PLEASE HAVE OWNER NUMBER AND REMIT NUMBER READILY AVAILABLE

4 Waterway Squa The Woodlands	Texas 7	7380							r Numb		ON FOUND	340 - 1
Owner Relations 281-210-3348												17940
866-415-4470 toll owner-relations@		com			~				Numb			91616
Call Center Hours					· . `			-	Numbe	31		
M-Th 8 00AM CS F 8 00AM CST - 1	12 00PM	CST					Da	te				/28/18 e 7 of 14
											-	
ease Number ease Name	Prod	Product	MKT Volume	Price	MKT Gross	Deducts	MKT Net	Туре	Payment Decimal	Owner Gross	Owner Deduct	Owner Net
ounty, State	Date mm/yy	U O M Factor			Ded Code				Decimal			
35081 INA 1H-26X	07/18	O BBLS	903	69 990	63,226 53		58,674 22	RI2	0 02138135	1,351 86		1,254 52
ARVIN, OK 02138135		DDLO			TAX	4,552 31			0 02138135		97 34	
98091 ERGUSON 2H-14X	07/18	G	21,118	2 651	55,986 90	NFXMC MKT	34,893 39	RI2	0 00655653	367 09	1	354 09
ARVIN, OK 00655653		1 0684			MCM MFL	7,673 38 7,426 87			0 00000000		0 00	
					MGT	2,080 01			0 00000000		0 00	
					MLTR3	633 60 0 00			0 00000000		0 00	
				1	OKERRE	38 17			0 00655653		0 24	
					OKEXCS OKMARG	36 26 3 17			0 00655653		0 02	
98091	07/18	N	141,111	0 659	0KPROD 93,021 65	1,908 65 NFXMC MKT	75,025 41	RI2	0 00655653	. 609 91	12 51	582 19
ERGUSON 2H-14X SARVIN, OK		GAL			MKTG	2.325 54			0 00000000		0 00	
00655653					MPROC	11,618 39 81 40			0 00000000 0 00655653		0 00 0 53	
					OKEXCS OKPROD	77 33 4,070 16			0 00655653 0 00655653		0 49 26 70	
98091 ERGUSON 2H-14X	07/18	O BBLS	1	69 993	97 29		92 23	RI2	0 00655653	0 62	1	0 58
ARVIN, OK 00655653		BBLS			TAX	5 06			0 00655653		0 04	
98091	07/18	0	4,716	68 990	325,367 01		308,447 69	RI2	0 00655653	2,133 28		2,022 33
ERGUSON 2H-14X SARVIN, OK 000655653		BBLS			TAX	16,919 32			0 00655653		110 95	
98093 ERGUSON 3H-14X	07/18	G MCF	24,093	2 651	63,872 56	NFXMC MKT	39,808 01	RI2	0 00654956	418 34	1	403 51
SARVIN, OK		1 0684			MCM	8,754 17		}	0 00000000		0.00	
00654956					MFL MGT	8,472 93 2,372 97			0 00000000		0 00	
					MKTG MLTR3	1,596 82 722 84			0 00000000		0 00	
					OKERRF	0 00 43 55			0 00000000 0 00654956		0 00 0 27	
					OKEXCS OKMARG	41 37 3 62			0 00654956 0 00654956		0 26 0 02	
398093	07/18	N	160,986	0 659	OKPROD 106,123 59	2,177 48 NFXMC MKT	85,592 50	RI2	0 00654956	695 07	14 28	663 49
ERGUSON 3H-14X	0,,,,,,,,,,,,,,,,,,,,,,,,,,,,,,,,,,,,,,	GAL	100,000	0.000	MKTG	2,653 09	22,002.00		0 00000000		0.00	10
3ARVIN, OK 00654956					MPROC	13,254 82 92 87			0 00000000 0 00654956		0 00	
					OKEXCS	88 23		1	0 00654956		0 57	
398093	07/18	0	5,108	68 990	352,376 74	4,643,44	334,052 89	RI2	0 00654955	2,307 92	30 41	2,187 90
ERGUSON 3H-14X GARVIN, OK		BBLS			TAX	18,323 85			0 00654955		120 02	
00654955	07/18	G .	26,022	2 645	68,838 72	NFXMC MKT	43,118 37	RI2	0 00692560	476 75		459 80
ERGUSON 4H-14X GARVIN, OK		MCF 1 0684			MCM	9,332 75			0 00000000		0.00	
00692560		1			MFL MGT	9,035 99 2,529 81			0 0000000000000000000000000000000000000		0 00	
					MKTG MLTR3	1,720 97 780 72			0 0000000000000000000000000000000000000		0.00	
			ļ		OKERRF	0 00 47 16			0 00000000 0 00692560		0 00 0 31	
					OKEXCS OKMARG	44 80 3 91			0 00692560 0 00692560		0 30 0 02	
398095	07/18	N	167,443	0 662	OKPROD 110,824 17	2,357 97 NFXMC MKT	89,114 77	RI2	0 00692560 0 00692560	767 53	16 32	732 72
FERGUSON 4H-14X	0//18	GAL	167,443	0 002	110,824 17 MKTG	2,770,60	03,114 //	1	0 00000000	107 33	0.00	
GARVIN, OK 0 00692560					MPROC	14,130 86			0 00000000		0 00 0 68	
					OKERRF	96 69 91 86			0 00692560 0 00692560		0 64	
398095	07/18	0	3	69 988	OKPROD 177 77	4,834 67	168 53	RI2	0 00692560	1 21	33 49	
FERGUSON 4H-14X GARVIN, OK 0 00692557		BBLS			тах	9 24			0 00692557		0.06	

	10ATION 13340 - 1										7380	exas 7	4 Waterway Square The Woodlands Te
	917940			r Numb									Owner Relations 281-210-3348
				Numb							~~m	ree	866-415-4470 toll fr owner-relations@ni
	091616		er	Numbe									Call Center Hours
	9/28/18 age 8 of 14				te	Da					CST	- 3 30P 2 00PM	M-Th 8 00AM CST F 8 00AM CST - 12
	Owner Net	Owner Deduct	Owner Gross	Payment	Туре	MKT Net	Deducts	MKT Gross	Price	MKT Volume		T	Lease Number
				Decimal				Ded Code			Product U O M Factor	Prod Date mm/yy	Lease Name County, State Entitled Interest
	2,641 74	144 90	2,786 64	0 00692557 0 00692557	RI2	381,445 76	20,923 50	402,369 26 TAX	68 990	5,832	O BBLS	07/18	398095 FERGUSON 4H-14X GARVIN, OK 0 00692557
		0 00 0 00 0 00 0 00 0 00 0 00 0 41 0 38 0 03 21 26	620 12	0 00709845 0 0000000 0 0000000 0 0000000 0 0000000	RI2	54,736 02	NFXMC MKT 11,846 94 11,470 23 3,211 32 2,184 59 991 04 0 00 59 87 56 87 4 96 2 993 20	87,383 48 MCM MGT MKTG MLTR3 MLTR3 OKERRF OKEXCS OKMARG OKMARG	2 645	33,032	G MCF 1 0684	07/18	399097 FERGUSON 5H-14X GARVIN, OK 0 00709645
	953 07	0 00 0 00 0 87 0 84	998 33	0 00709645 0 0000000 0 0000000 0 00709645 0 00709645	RI2	113,124 68	NFXMC MKT 3,516 99 17,937 64 122 74 116 61	140,679 58 MKTG MPROC OKERRF OKERCS	0 662	212,551	N GAL	07/18	398097 FERGUSON 5H-14X GARVIN, OK 0 00709645
	3,414 24	43 55 187 28	3,601 52	0 00709645 0 00709645 0 00709645	RI2	481,117 74	6,137 10 26,390 82	OKPROD 507,508 56 TAX	68 990	7,356	O BBLS	07/18	398097 FERGUSON 5H-14X GARVIN, OK 0 00709645
		0 00 0 00 0 00 0 00 0 00 0 00 0 30 0 29 0 02 15 87	463 64	0 00686951 0 0000000 0 0000000 0 0000000 0 0000000	RI2	42,273 64	NFXMC MKT 9,150 01 8,859 06 2,480 27 1,687 27 765 44 0 00 46 24 3 82 3 83 2 311 80	67,490 83 MCM MFL MGT MKTG MLTR3 MTT OKERRF OKEXCS OKMARG OKPROD	2 645	25,513	G MCF 1 0684	07/18	398099 / FERCUSON 6H-14X GARVIN, OK 0 00668951
	712 56	0 00 0 00 0 66 0 61 32 57	746 40	0 00686951 0 00686951 0 0000000 0 00686951 0 00686951 0 00686951	RI2	87,369 14	NFXMC MKT 2,716 36 13,854 17 94 80 90 06	108,654 19 108,654 19 MKTG MPROC OKERRF OKERRF OKEXCB	0 662	164,164	N GAL	07/18	398099 FERGUSON 6H-14X GARVIN, OK 0 00686951
	2,453 15	134 55	2,587 70	0 00686951 0 00686951 0 00686951	RI2	357,106 76	4,740 00 j 19,588 42	376,695 18 TAX	68 990	5,460	O BBLS	07/18	398099 FERGUSON 6H-14X GARVIN, OK 0 00686951
		0 00 0 00 0 00 0 00 0 00 2 26 2 15 0 18 112 22	3,232 75	0 03580117 0 00000000 0 00000000 0 00000000 0 00000000	RI2	57,480 93	NFXMC MKT 11,860 22 11,496 12 3,214 92 2,257 44 1,035 19 0 00 62 69 59 56 5 18 3 134 55	90,297 54 MCM MFL MKTG MLTR3 MTT OKERRF OKEXCS OKMARG OKPROD	2 617	34,504	G MCF 1 0599	07/18	398101 TINA 2H-23X GARVIN, OK 0 03580117
	4,445 02	0 00 0 00 4 01 3 80 200 53	4,653 36	0 03580117 0 00000000 0 00000000 0 03580117 0 03580117 0 03580117	RI2	103,396 20	NFXMC MKT 3,249 44 17,957 74 112 02 106 42 5,601 00	129,977 66 MKTG MPROC OKERRF OKEXCS OKEXCS	0 655	198,376	N GAL	07/18	398101 TINA 2H-23X GARVIN, OK 0 03580117
	1 37	0 07	1 44	0 03580117 0 03580117 0 03580117	RI2	38 48	2 11 -	40 59 TAX	69 983	1	O BBLS	07/18	398101 TINA 2H-23X GARVIN, OK 0 03580117
	6,074 07	333 18	6,407 25	0 03580117 0 03580117	RI2	169,661 36	9,306 33	178,967 69 TAX	69 940	2,559	O BBLS	07/18	398101 TINA 2H-23X GARVIN, OK 0 03580117

4 Waterway Sq The Woodlands Owner Relation	s Texas 77	7380					Ow	ner	Numbe	ər	1183	340 - 1
281-210-3348					-				Numbe		19	17940
866-415-4470 t owner-relations	@newfield	com .							Numbe		20	91616
Call Center Ho M-Th 8 00AM 0	urs ST - 3 30P	MCST					Dat				09	/28/18
F 8 00AM CST	- 12 00PM	CST					Du					e 9 of 14
ase Number			MKT Volume	Price	MKT Gross	Deducts	MKT Net	Туре	Payment	Owner Gross	Owner Deduct	Owner Net
ease Name ounty, State	Prod Date	Product U O M Factor			Ded Code				Decimal			
ntitled Interest 98103	07/18	G	41,228	2 615	107,795 15	NFXMC MKT	68,768 44	RI2	0 03628326	3,911 15		3,769 55
INA 3H-23X SARVIN, OK 03628326		MCF 1 0597			MCM MFL MGT MKTG MLTR3	14,085 03 13,654 92 3,818 00 2,694 88 1,236 92			0 00000000 0 00000000 0 00000000 0 000000		0 00 0 00 0 00 0 00 0 00	
			233,423	0 648	MTT OKERRF OKEXCS OKMARG OKPROD 151,164 12	0 00 75 00 71 25 6 19 3,750 01 NFXMC MKT	119,826 09	RI2	0 00000000 0 03628326 0 03628326 0 03628326 0 03628326 0 03628326	5,484 73	0 00 2 73 2 59 0 22 136 06	5,240 01
98103 INA 3H-23X SARVIN, OK 0 03628326	07/18	GAL	-		MKTG MPROC OKERRF OKEXCS OKPROD	3,779 10 21,326 39 129 84 123 35 6,491 89	119,820 09	Riz	0 00000000 0 00000000 0 03628326 0 03628326 0 03628326	2	0 00 0 00 4 70 4 47 235 55	0,210 01
98103 TINA 3H-23X GARVIN, OK	07/18	O BBLS	0	70 000	32 90 TAX	1 71	31 19	RI2	0 03628326 0 03628326	1 18	0.06	1 12
03628326					218,525 98		207,162 62	RI2	0 03628326	7,928 82	-	7.516 52
398103 FINA 3H-23X GARVIN, OK 0 03628326	07/18	O BBLS	3,124	69 940	218,525 56 TAX	11,363 36	207,102.02		0 03628326		412 30	
398105 TINA 4H-23X 3ARVIN, OK	07/18	G MCF 1 0616	50,512	2 625	132,588 54 MCM	NFXMC MKT 17,594 40	84,032 65	RI2	0 03565360 0 00000000 0 00000000	4,727 25	0 00	4,557 21
03565360					MFL MGT MKTG MLTR3 MTT OKERRF OKEXCS OKMARG OKPROD	17,048 15 4,769 27 3,314 71 1,515 46 0 00 91 66 87 08 7 59 4,583 06			0 00000000 0 00000000 0 00000000 0 03565380 0 03565380 0 03565360 0 03565360		0 00 0 00 0 00 0 00 3 27 3 11 0 27 163 39	
398105 TINA 4H-23X GARVIN, OK 0 03565360	07/18	N GAL	300,666	0 662	198,938 27 MKTG MPROC OKERRF OKEXCS	NFXMC MKT 4,973 46 26,639 96 172 30 163 68	159,057 38	RI2	0 03565360 0 0000000 0 0000000 0 03565360 0 03565360	7,092 87	0 00 0 00 6 14 5 82 307 14	6,773 77
398105 TINA 4H-23X GARVIN, OK 0 03565360	07/18	O BBLS	· · ·	69 981	OKPROD 37 79 TAX	8,61 <u>4</u> 92 197	35 82	RI2	0 03565360 0 03565360 0 03565360	1 34	0 07	1 27
398105 TINA 4H-23X GARVIN, OK	07/18	O BBLS	2,942	69 940	205,794 03 TAX	10,701 30	195,092 73	RI2	0 03565360 0 03565360	7,337 29	381 54	6,955 75
0 03565360 398107	07/18	G	53,086	2 629	139,551 31	NFXMC MKT	88,220 91	R12	0 03607346	5,034 10	-	4,853 44
TINA 5H-23X GARVIN, OK 0 03807346		MCF 1 0623			MCM MFL MGT MKTG MLTR3 MTT OKERRF OKEXCS OKMARG	18,624 78 18,043 05 5,048 58 3,488 78 1,592 70 0 00 96 24 91 43 7 97			0 00000000 0 00000000 0 00000000 0 000000		0 00 0 00 0 00 0 00 0 00 0 00 3 47 3 31 0 28	
398107 TINA 5H-23X GARVIN, OK	07/18	N GAL	321,553	0 666	0KPR0D 214,269 28 MKTG	4,812 11	171,775 87	Ri2	0 03607346 0 03607346 0 00000000	7,729 43	0.00	7,380 71
GARVIN, OK 0 03607346					MPROC OKERRF OKEXCS OKPROD	28,200 08 186 07 176 77 9,303 46			0 0000000 0 03607346 0 03607346 0 03607346		0 00 6 72 6 38 335 62	
398107 TINA 5H-23X GARVIN, OK 0.03607346	07/18	BBLS	1	69 982	39 19 TAX	1	37 15	RI2	0 03607346 0 03607346	1 40	0 07	1 33

The Woodlands Owner Relations	5						Öv	vne	r Numb	er	118	340 - 1	
281-210-3348 866-415-4470 to							Ch	ecł	<b>Numb</b>	er	19	17940	
owner-relations( Call Center Hou	@newfield	com					Re	mit	Numbe	er	20	91616	
M-Th 8 00AM C	ST - 3 30P	MCST ·					Da	ite			09	9/28/18	.,
F 8 00AM CST	12 UUPM	CST									Pag	e 10 of 14	
ease Number	Prod		MKT Volume	Price	MKT Gross	Deducts	MKT Net	Туре		Owner Gross	Owner Deduct	Owner Net	
ease Name County, State	Date	U O M			Ded Code				Payment Decimal				
Entitled Interest	mm/yy 07/18	Factor	4,199	69 940	293,651 06		278,381 19	RI2	0 03607346	10,593 01		10,042 18	
TINA 5H-23X GARVIN, OK 0 03607346	0//18	BBLS	4,199	69 940	293,651 06 TAX	15,269 87	276,301 19	Riz	0 03607346	10,585 01	550 83	10,042 18	
398109	07/18	G	44,474	2 633	117,101 66	NFXMC MKT	73,885 22	RI2	0 03570944	4,181 62	1	4,031 86	
TINA 6H-23X GARVIN, OK 0 03570944		MCF 1 0633			MCM MFL MGT MKTG MLTR3 MTT OKERRF	15,699 73 15,206 87 4,255 69 2,927 54 1,334 32 0 00 80 61			0 00000000 0 00000000 0 00000000 0 000000		0 00 0 00 0 00 0 00 0 00 2 88 2 74		
398109 TINA 6H-23X SARVIN, OK	07/18	N GAL	274,441	0 664	OKEXCS OKMARG OKPROD 182,121 44 MKTG	76 57 6 68 4,030 25 NFXMC MKT 4,553 04	146,195 83	RI2	0 03570944 0 03570944 0 03570944 0 03570944 0 03570944	6,503 45	0 23 143 91 0 00	6,209 70	
0 03570944 398109 TINA 6H-23X	07/18	O BBLS	1	70 000	MPROC OKERRF OKEXCS OKPROD 35 70	23,771 22 158 35 150 43 7,917 51	33 84	RI2	0 0000000 0 03570944 0 03570944 0 03570944 0 03570944	1 27	0 00 5 65 5 37 282 73	1 20	
GARVIN, OK 0 03570944 398109	07/18	_	3,267	69 940	TAX 228,515 57	1 86	216,632 75	RI2	0 03570944	8,160 17	0 07	7,735 84	
500 100 TINA 6H-23X GARVIN, OK 0 03570944	0//18	O BBLS	3,207	69 940	228,515 57 TAX	11,882 82	210,03275	RIZ	0 03570944	8,160 17	424 33	7,735 84	
398229 SPIES 1H-11X GRADY, OK	01/18	G MCF 1 0000	0			-4 11	4 11	RI	1 00000000	0 00	-4 11	4 11	
1 00000000													
398229 SPIES 1H-11X GRADY, OK 0 00025690	01/18	G MCF 1 0147	13,867	2 712	37,600 30 MCM MFL	NFXMC MKT 3,724 54 5,239 67	24,113 48	RI	0 00025690 0 00025690 0 00025690 0 00025690	9 66	0 96 1 35	6 39	
398229 SPIES 1H-11X	01/18	N GAL	110,264	0 561	MGT MKTG 61,878 88	3,724 54 940 01 NFXMC MKT	53,116 41	RI	0 00000000 0 00025690	15 90	0 96 0 00	13 99	
GRADY, OK 0 00025690					MKTG	1,546 97 7,449 09			0 00000000 0 00025690		0 00 1 91		
398229 SPIES 1H-11X 3RADY, OK ) 00025690	01/18	O BBLS	2,452	62 534	153,350 25 TAX	3,374 62	149,975 63	RI	0 00025690	39 39	- 087	38 52	
398229 SPIES 1H-11X GRADY, OK	02/18	G MCF 1 0000	o		0.00 INTPMT	-11 41	11 41	RI	1 00000000	0 00	-11 41	11 41	
0000000	02/18	G	83,328	3 329	277,402 16	NFXMC MKT	193,406 26	RI	0 00025690	71 25	•	51 20	
SPIES 1H-11X SRADY, OK 0 00025690		MCF 1 0717			MCM MFL MGT MKTG	21,355 16 35,397 72 21,355 16 6,935 05			0 00025690 0 00025690 0 00025690 0 00025690 0 0000000		5 48 9 09 5 48 0 00		
898229 SPIES 1H-11X SRADY, OK 0 00025690	02/18	N GAL	533,260	0 517	275,763 57 MKTG MPROC	NFXMC MKT 6,894 09 42,710 31	227,200 18	RI	0 00025690 0 00000000 0 00025690	70 85	0 00 10 97	59 88	
98229 6PIES 1H-11X 6RADY, OK 1 00025690	02/18	o BBLS	5,039	61 193	308,372 83 TAX	6,786 42	301,586 41	RI	0 00025690 0 00025690	79 20	1 74	77 46	
98229 SPIES 1H-11X SRADY, OK	03/18	G MCF 1 0000	o		0 00 INTPMT	-7 85	7 85	RI	1 00000000	0 00	-7 85	7 85	

DETACH AND RETAIN THIS STATEMENT FOR TAX PURPOSES COPIES WILL NOT BE PROVIDED WHEN MAKING INQUIRIES, PLEASE HAVE OWNER NUMBER AND REMIT NUMBER READILY AVAILABLE

4 Waterway Se The Woodland Owner Relation	s Texas 7	7380							Numb	S HARRISC er		340 - 1
281-210-3348									Numb			17940
866-415-4470 owner-relation	s@newfield	com							Numbe			91616
Call Center Ho M-Th 8 00AM	ours						Da	_	Numbe			/28/18
F 8 00AM CST												= 11 of 14
ease Number ease Name	Prod	Product	MKT Volume	Price	MKT Gross	Deducts	MKT Net	Туре	Payment	Owner Gross	Owner Deduct	Owner Net
County, State Entitled Interest	Date mm/yy	U O M Factor			Ded Code				Decimal			
398229 SPIES 1H-11X	03/18	G	68,667	2 319	159,220 68	NFXMC MKT	98,515 63	RI	0 00025690	40 90		26 16
GRADY, OK 000025690		1 0177			MCM MFL MGT MKTG	17,886 57 21,552 45 17,886 57 3,980 52			0 00025690 0 00025690 0 00025690 0 00025690		4 60 5 54 4 60 0 00	
398229 SPIES 1H-11X	03/18	N GAL	507,095	0 494	250,315 34	NFXMC MKT	209,229 26	RI	0 00025690	64 31	1	55 12
GRADY, OK 00025690		GAL			MKTG MPROC	6,257 88 35,773 14			0 0000000 0 00025690		0 00 9 19	
98229 SPIES 1H-11X	03/18	OBBLS	4,804	61 936	297,544 33		290,996 42	RI	0 00025690	76 43	1	74 76
GRADY, OK 00025690		BBLS			TAX	6,547 91			0 00025690		1 67	
398229 SPIES 1H-11X	04/18	G MCF	0		0 00		5 50	RI	1 00000000	0 00		5 50
GRADY, OK 1 00000000		1 0000			INTPMT	-5 50			1 00000000		-5 50	
398229 SPIES 1H-11X	04/18	G MCF	58,192	2 189	127,365 67	NFXMC MKT	76,353 08	RI	0 00025690	32 73		20 33
GRADY, OK 0 00025690		1 0210			MCM MFL MGT MKTG MTT OKERRF	14,812 02 16,851 20 14,812 02 3,184 15 0 00 80 89			0 00025690 0 00025690 0 00025690 0 0000000 0 00025690 0 00025690 0 00025690		3 81 4 33 3 81 0 00 0 00 0 02	
398229 SPIES 1H-11X	04/18	NGAL	404,056	0 513	OKEXCS OKMARG OKPROD 207,381 13	76 85 8 74 1,617 81 NFXMC MKT	169,372 68	RI	0 00025690 0 00025690 0 00025690 0 00025690 0 00025690	53 27	0 01 0 00 0 42	44 68
GRADY, OK 0 00025690		GAL			MKTG MPROC OKERRF OKEXCS OKPROD	5,184 53 29,624 05 177 76 168 87 3,555 14			0 0000000 0 00025690 0 00025690 0 00025690 0 00025690		0 00 7 61 0 04 0 04 0 90	
398229 SPIES 1H-11X GRADY, OK 0 00025690	04/18	O BBLS	4,318	65 353	282,189 04 TAX	6,209 16	275,979 88	RI	0 00025690 0 00025690	72 49	1 59	70 90
398229	05/18	G	0	} }	0 00		4 33	RI	1 00000000	0 00		4 33
SPIES 1H-11X GRADY, OK 1 00000000		MCF 1 0000			INTPMT	-4 33			1 00000000		-4 33	
398229 SPIES 1H-11X	05/18	G MCF	57,568	2 223	127,981 50 MCM	NFXMC MKT	80,884 06	RI	0 00025690	32 88	3 73	21 4
GRADY, OK 0 00025690		1 0201			MCM MFL MGT MKTG OKERF OKEXCS OKMARG OKPROD	14,488 27 13,468 35 14,488 27 3,199 54 000 85 54 81 26 864 1,710 73			0 00025690 0 00025690 0 00025690 0 00025690 0 00025690 0 00025690 0 00025690 0 00025690		3 46 3 73 0 00 0 60 0 02 0 02 0 00 0 00 0 43	
398229 SPIES 1H-11X GRADY, OK	05/18	GAL	390,304	0 556	216,964 15 MKTG MPROC	NFXMC MKT 5,424 10	179,171 52	RI	0 00025690 0 00000000 0 00025690	55 74	0 00 7 45	47 2
0 00025690					OKERRF OKEXCS OKPROD	28,976 53 187 99 178 59 3,759 75	000 890 01		0 00025690 0 00025690 0 00025690	76 13	0 05 0 04 0 97	74 4
398229 SPIES 1H-11X GRADY, OK 0 00025690	05/18	O BBLS	4,295	68 994	296,359 46 TAX	6,520 12	289,839 34	RI	0 00025690 0 00025690	7613	1 66	744
398229 SPIES 1H-11X GRADY, OK 1 00000000	06/18	G MCF 1 0000	0		0 00 INTPMT	-2 69	2 69	RI	1 00000000	0 00	-2 69	26
398229 SPIES 1H-11X	06/18	MCF	54,077	2 409	130,270 42	NFXMC MKT	86,238 87	RI	0 00025690	33 47		22 8
GRADY, OK 0 00025690		1 0208			MCM MFL MGT MKTG	13,711 69 13,792 32 13,711 69 3,256 76			0 00025690 0 00025690 0 00025690 0 00025690 0 0000000		3 54 3 55 3 54 0 00	

Newfield Mid-Cont 4 Waterway Square The Woodlands Te	Place	Surte 100 7380							& JAME	S HARRIS er		DATION 340 - 1	
Owner Relations 281-210-3348									Numb			917940	
866-415-4470 toll fr owner-relations@net	ee ewfield	com							Numbe			091616	
Call Center Hours M-Th 8 00AM CST	- 3 30P	MCST					Da	<u> </u>	Tuanto	<u> </u>		9/28/18	
F 8 00AM CST - 12	00PM	CST										ge 12 of 14	
e Number e Name ty, State ed Interest	Prod Date mm/yy	Product U O M Factor	MKT Volume	Price	MKT Gross Ded Code	Deducts	MKT Net	Туре	Payment Decimal	Owner Gross	Owner Deduct	Owner Net	
29 S 1H-11X	06/18	N GAL	373,078	0 566	211,086 58	NFXMC MKT	175,069 08	RI	0 00025690	54 25		46 19	
DY, OK 025690 29 5 1H-11X DY, OK	06/18	O BBLS	3,771	66 359	MKTG MPROC OKERRF OKEXCS OKPROD 250,232 15 TAX	5,277 16 27,423 38 183 66 174 48 3,673 26 5,505 79	244,726 36	RI	0 0000000 0 00025690 0 00025690 0 00025690 0 00025690 0 00025690 0 00025690	64 27	0 00 7 04 0 04 0 94 1 40	62 87	
225690 29 5 1H-11X DY, OK	07/18	G MCF 1 0206	49,495	2 442	120,856 64 MCM	NFXMC MKT 12,497 84	80,498 52	RI	0 00025690	31 04	3 23 3 29	21 29	
 29 S 1H-11X	07/18	N GAL	- 338,085	0 609	MFL MGT MKTG 206,047 14	12,750 07 12,497 84 3,021 41 NFXMC MKT	167,192 05	RI	0 00025690 0 00025690 0 0000000 0 00025690	52 93	3 23 0 00	44 12	
DY, OK 025690 29 5 1H-11X DY, OK	07/18	O BBLS	3,718	69 990	MKTG MPROC OKERRF OKEXCS OKPROD 260,190 71 TAX	5,151 18 24,995 68 181 05 172 00 9,052 57 13,529 92	246,660 79	RI	0 0000000 0 00025690 0 00025690 0 00025690 0 00025690 0 00025690 0 00025690	66 87	0 00 6 42 0 04 2 31 3 47	63 40	
)25690 52	07/18	G	36,971	2 634	97,376 14	NFXMC MKT	61,394 40	RI2	0 03576013	3,482 19		3,357 55	
7H-23X VIN, OK 576013		MCF 1 0634			MCM MFL MGT MKTG MLTR3 MIT OKERRF OKERCS OKMARG OKPROD	13,076 63 12,665 46 3,544 65 2,434 40 1,109 21 0 00 66 98 63 63 5 55 3,349 01			0 00000000 0 0000000 0 00000000 0 000000		0 00 0 00 0 00 0 00 0 00 2 40 2 29 0 2 29 0 20 119 75		
52 7H-23X VIN, OK 576013	07/18	N GAL	229,801	0 661	151,910 87 MKTG MPROC OKERRF OKEXCS	NFXMC MKT 3,797 77 19,799 54 132 11 125 51	121,971 09	RI2	0 03576013 0 00000000 0 00000000 0 03576013 0 03576013	5,432 34	0 00 0 00 4 72 4 49	5,186 92	
52 7H-23X VIN, OK 576013	07/18	O BBLS	1	69 986	0KPROD 48 29 TAX	6,605 57	45 78	RI2	0 03576013 0 03576013 0 03576013	1 72	236 21	1 63	
52 7H-23X VIN, OK 576013	07/18	O BBLS	3,617	69 940	252,951 35 TAX	13,153 48	239,797 87	RI2	0 03576013 0 03576013	9,045 57	470 36	8,575 21	2000002800
54 8H-26 VIN, OK 292763	07/18	G MCF 1 0606	21,154	2 621	55,445 06 MCM MGT MKTG MLTR3 MTT OKERRF OKERCS	NFXMC MKT 7,326 92 7,100 52 1,986 09 1,386 13 634 65 0 00 38 40 36 48	35,174 67	RI2	0 04292763 0 0000000 0 0000000 0 0000000 0 0000000	2,380 12	0 00 0 00 0 00 27 25 0 00 1 65 1 57	2,267 10	00367
54 8H-26 VIN, OK 992763	07/18	N GAL	124,539	0 652	OKMARG OKPROD 81,184 41 MKTG MPROC OKERRF OKERRF	3 18 1,919 84 NFXMC MKT 2,029 61 11,093 82 70 09 66 59	64,656 70	RI2	0 04292763 0 04292763 0 04292763 0 00000000 0 00000000 0 04292763 0 04292763	3,485 05	0 14 82 41 0 00 0 00 3 01 2 85	3,328 74	
54 8H-26 VIN, OK X92763	07/18	O BBLS	o	70 000	OKPROD 23 10 TAX	3,504 53 1 20	21 90	RI2	0 04292763 0 04292763 0 04292763 0 04292763	0 99	150 44 0 05	0 94	

The Woodlands T Owner Relations	exas 77	7380					Ow	me	Numb	er	118	340 - 1
281-210-3348 866-415-4470 toll	free						Ch	eck	Numb	er	19	17940
owner-relations@i	newfield o	moc					Re	mit	Numbe	≥r	20	91616
Call Center Hours M-Th 8 00AM CST	- 3 30PI	MCST					Da	te			09	9/28/18
F 8 00AM CST - 1		51									Pag	e 13 of 14
ease Number	Prod	Product	MKT Volume	Price	MKT Gross	Deducts	MKT Net	Туре	Payment	Owner Gross	Owner Deduct	Owner Net
ease Name County, State Intitled Interest	Date mm/yy	U O M Factor			Ded Code				Decimal			
01754 INA 8H-26	07/18	O BBLS	1,803	69 940	126,108 14		119,550 51	RI2	0 04292763	5,413 52		5,132 01
SARVIN, OK 04292763		0020			TAX	6,557 63			0 04292763		281 51	
01835 ERGUSON 7H-14X	07/18	G MCF	41,445	2 638	109,311 96	NFXMC MKT	68,636 61	RI2	0 01007463	1,101 27	-	1,061 95
GARVIN, OK 01007463		1 0684			MCM MFL	14,757 88 14,291 31			0 00000000		0 00	
01007463					MGT	4,000 38			0 00000000		0 00	
					MLTR3	1,243 45			0 00000000		0 00	
					OKERRE	0 00 75 02			0 00000000 0 01007463		0 00 0 76	
					OKEXCS OKMARG	71 27 6 23			0 01007463		0 72	
					OKPROD	3,750 95			0 01007463		37 78	1,680 11
I01835 ERGUSON 7H-14X	07/18	N GAL	261,593	0 668	174,680 90	NFXMC MKT	140,460 65	RI2	0 01007463	1,759 84		1,660 11
SARVIN, OK 0 01007463					MKTG	4,367 02 22,345 15			0 00000000		0 00	
0100/405					OKERRF	152 33			0 01007463 0 01007463		1 53 1 46	
					OKPROD	7,616 79			0 01007463		76 74	
401835 FERGUSON 7H-14X	07/18	BBLS	2	69 987	158 87		150 61	RI2	0 01007464	1 61		1 53
GARVIN, OK 01007464					TAX	8 26			0 01007464		0 08	
401835 FERGUSON 7H-14X	07/18	OBBLS	8,934	68 990	616,367 82		584,316 24	RI2	0 01007464	6,209 68	-	5,886 76
GARVIN, OK 01007464					TAX	32,051 58			0 01007464		322 92	
101837 FERGUSON 8H-14X	07/18	G	29,659	2 638	78,226 42	NFXMC MKT	49,115 98	RI2	0 00985004	770 52		742 98
GARVIN, OK 00985004		1 0684			MCM MFL	10,561 11 10,227 22			0 00000000		0.00	
00965004					MGT	2,862 78			0 00000000		0.00	
					MKTG MLTR3	1,955 66 889 84			0 00000000		0 00	
					OKERRF	0 00			0 00000000		0 00	
		1			OKEXCS OKMARG	51 00 4 46			0 00985004		0 51	
					OKPROD	2,684 27		-	0 00985004		26 45	
401837 FERGUSON 8H-14X	07/18	N GAL	187,203	0 668	125,006 09	NFXMC MKT	100,513 81	RI2	0 00985004	1,231 31		1,175 53
GARVIN, OK 0 00985004					MKTG MPROC	3,125 15 15,990 75			0 00000000		0.00	
0.0000004					OKERRF	109 02 103 56			0 00985004		1 07	
					OKPROD	5,450 76		-	0 00985004	1.170.00	53 69	4 335 45
401837 FERGUSON 8H-14X	07/18	O BBLS	6,579	68 990	453,869 90		430,268 33	RI2	0 00985003	4,470 63		4,238 15
GARVIN, OK 0 00985003					TAX	23,601 57			0 00985003		232 48	

Newfield requires that address changes/corrections be submitted in writing. You can find the Notice of Change of Address form by logging into our owner relations website <a href="https://secure.pds-austin.com/newfield/login.asp">https://secure.pds-austin.com/newfield/login.asp</a> If you prefer to have the form mailed to you, please email owner-relations@newfield.com</a> or call 281-210-3348 or toll free 866-415-4470 with your request

The calculation of royalty and revenue payments for Newfield's share of production is based upon the revenues received by Newfield for the sale of the oil, gas or other products to non-affiliated purchasers or processors. The payment reflected in the check may show certain deductions under the column titled "Deducts" for a proportionate share of costs paid by Newfield to non-affiliated third parties who provide certain services with respect to the production that was sold. Where Newfield is the Operator of the well, this statement may also depict information with respect to production share of proceeds to Newfield for distribution. As to those proceeds, the information shown in this statement is based upon the information Newfield received from the other producer(s) or their purchaser(s). Federal and State taxes have been deducted as required

#### Legend

Product Codes Volume (Gas = G, Oil = O, NGL = N) MKT = Marketed Volume

4 Water	Mid-Continent ay Square Place Suite 100	MARY & JAMES HARRIS	SON FOUNDATION
The Woo	díands Texas 77380 elations	Owner Number	118340 - 1
281-210	3348 4470 toll free	Check Number	1917940
	ations@newfield.com	Remit Number	2091616
M-Th 8 0	DAM CST - 3 30PM CST	Date	09/28/18
F 8 00Ar	1 CST - 12 00PM CST		Page 14 of 14
	(continued)		
RI2	ROYALTY INTEREST		
RI	Royalty Interest		
MPROC	MID CONT PAYOR REMITTED PROCESSING CHARGE		
TAX	PRODUCTION TAXES		
MTT	MID CON - TREATING/SEPARATION DEDUCTION		
INTPMT	INTEREST ON SUSPENSE, MID CONTINENT	and the set of the set of the set	
MFL	MID CON - FUEL / SHRINKAGE OR LINE LOSS DEDUCTION		
OKEXCS	OKLAHOMA EXCISE TAX		
OKEXCS OKPROD	OKLAHOMA PRODUCTION TAX		
OKEXCS OKPROD MCM	OKLAHOMA PRODUCTION TAX MID CON - COMPRESSION DEDUCTION		
OKEXCS OKPROD MCM MGT3	OKLAHOMA PRODUCTION TAX MID CON - COMPRESSION DEDUCTION MID CON - GATHERING - 3RD PARTY GATHERING CHARGE		
OKEXCS OKPROD MCM MGT3 OKMARG	OKLAHOMA PRODUCTION TAX MID CON - COMPRESSION DEDUCTION MID CON - GATHERING - 3RD PARTY GATHERING CHARGE OKLAHOMA MARGINAL WELL FEE		
OKEXCS OKPROD MCM MGT3 OKMARG MKTG	OKLAHOMA PRODUCTION TAX MID CON - COMPRESSION DEDUCTION MID CON - GATHERING - 3RD PARTY GATHERING CHARGE OKLAHOMA MARGINAL WELL FEE MARKETING FEE CHARGED TO MID C WORKING INTEREST OWN	ERS - 2 5%	
OKEXCS OKPROD MCM MGT3 OKMARG MKTG MLTR3	OKLAHOMA PRODUCTION TAX MID CON - COMPRESSION DEDUCTION MID CON - GATHERING - 3RD PARTY GATHERING CHARGE OKLAHOMA MARGINAL WELL FEE MARKETING FEE CHARGED TO MID C WORKING INTEREST OWN MAINLINE TRANSPORTATION	ERS - 2 5%	
MITE OKEXCS OKPROD MCM MGT3 OKMARG MLTR3 MGT OKERRF	OKLAHOMA PRODUCTION TAX MID CON - COMPRESSION DEDUCTION MID CON - GATHERING - 3RD PARTY GATHERING CHARGE OKLAHOMA MARGINAL WELL FEE MARKETING FEE CHARGED TO MID C WORKING INTEREST OWN	ERS - 2 5%	

00367010008

DETACH AND RETAIN THIS STATEMENT FOR TAX PURPOSES COPIES WILL NOT BE PROVIDED WHEN MAKING INQUIRIES, PLEASE HAVE OWNER NUMBER AND REMIT NUMBER READILY AVAILABLE

		Front	Image		
The Woodlan Owner Relati 281-210-3348 866-415-4470 owner-relation Call Center H M-Th 8:00AM	Square Place Suite 100 ds Texas 77380 ons: ) toil free ns@newlield.com	7	2075469 08/31/18	118340 - 1 1909664	56-382 412 Wells Fargo Bank, N.A. 115 Hospital Drive Van Wert OH 45891 \$160,449.01
PAY One Ha TO THE ORDER OF	undred Sixty Thousand Four Hur MARY & JAMES HAR C/O BOKF NA AGENT PO BOX 1588 TULSA OK 74101	ndred Forty-Nine Dollars and 01/		d to days after date of	issue
	#01909664#	:041203824:	96000 <b>88</b> 745#		

									REORD	ER 901B1 - U S PATEN	T NO 5538290, 557550	8, 5641183, 5785353, 5984
Newfield Mid 4 Waterway S		Suite 100					M	ARY	& JAME	S HARRIS	ON FOUN	IDATION
The Woodland	ds Texas 7					$\overline{}$		_	Number			18340 - 1
Owner Relation 281-210-3348						/	Ch	eck	Number			1909664
866-415-4470	toll free					/	Re	mit	Number			2075469
owner-relation Call Center H		com					Da	te				08/31/18
M-Th 8 00AM F 8 00AM CS	CST - 3 30F										P	age 1 of 18
	1 - 12 OOP W	001								d like to be		
							De	pos	sit, pleas	e contact	Owner R	elations
		MES HARE NA AGENT	RISON FOUNDA'	TION			TAX PR PL	X F OVII EAS	PURPOSE DED V E HAVE	Retain thi Es copie Vhen M/ Owner Ni Ily Availar	S WILL AKING IN UMBER AN	NOT BE QUIRIES,
					ests in its prope er Relations de						-	
	Prod	Product	MKT Volume	Price	MKT Gross	Deducts	MKT Net	Туре	Payment	Owner Gross	Owner Deduct	Owner Net
Lease Name County, State	Date	UOM	MKT Volume	Price	MKT Gross Ded Code	Deducts	MKT Net	Туре	Payment Decimal	Owner Gross	Owner Deduct	Owner Net
Lease Name County, State Entitled Interest 72750		U O M Factor	MKT Volume	Price			MKT Net 1,936 27	Type Ri		Owner Grass 6 21	Owner Deduct	Owner Net
Lease Name County, State Entitled Interest 72750 SUE 1-11	Date mm/yy	U O M Factor			Ded Code				Decimal		Owner Deduct	
Lease Name County, State Entitled Interest 72750 SUE 1-11 GRADY, OK	Date mm/yy	U O M Factor G MCF			Ded Code 3,179 12 MCM MFL	NFXMC MKT 334 98 336 95			Decimal 0 00195313 0 00000000 0 00000000		0 00 0 00	
Lease Name County, State Entitled Interest 72750 SUE 1-11 GRADY, OK	Date mm/yy	U O M Factor G MCF			Ded Code 3,179 12 MCM MFL MGT MKTG	NFXMC MKT 334 98 336 95 334 98 79 48			Decimal 0 00195313 0 00000000 0 00000000 0 00000000 0 000000		0 00 0 00 0 00 0 00 0 00	
Lease Name County, State Entitled Interest 72750 SUE 1-11 GRADY, OK 0 00195313	Date mm/yy 06/18	U O M Factor G MCF 1 0202	1,320	2 408	Ded Code 3,179 12 MCM MFL MGT MKTG TAX	NFXMC MKT 334 98 336 95 334 98 79 48 156 49	1,936 27	RI	Decimal 0 00195313 0 00000000 0 00000000 0 00000000 0 000000	6 21	0 00 0 00 0 00	5 90
Lease Name County, State Entitled Interest 72750 SUE 1-11 GRADY, OK 0 00195313 72750 SUE 1-11	Date mm/yy	U O M Factor G MCF 1 0202			Ded Code 3,179 12 MCM MFL MGT MKTG TAX 5,366 97	NFXMC MKT 334 98 336 95 334 98 79 48 156 49 NFXMC MKT		RI	Decimal 0 00195313 0 00000000 0 00000000 0 00000000 0 000000		0 00 0 00 0 00 0 00 0 31	
Lease Name County, State Entitled Interest 2750 SUE 1-11 GRADY, OK 0 00195313 72750 SUE 1-11 GRADY, OK	Date mm/yy 06/18	U O M Factor G MCF 1 0202	1,320	2 408	Ded Code 3,179 12 MCM MFL MGT MKTG TAX 5,366 97 MKTG MPROC	NFXMC MKT 334 98 336 95 334 98 79 48 156 49 NFXMC MKT 134 17 689 96	1,936 27	RI	Decimal 0 00195313 0 00000000 0 00000000 0 00000000 0 00195313 0 00195313 0 00000000 0 00000000	6 21	0 00 0 00 0 00 0 31 0 00 0 00 0 00	5 90
Lease Name Courty, State Entitled Interest 72750 SUE 1-11 GRADY, OK 0 00195313 72750 SUE 1-11 GRADY, OK 0 00195313	Date mm/yy 06/18	U O M Factor G MCF 1 0202 N GAL	1,320	2 408	Ded Code 3,179 12 MCM MFL MGT TAX 5,366 97 MKTG	NFXMC MKT 334 98 336 95 334 98 79 48 156 49 NFXMC MKT 134 17	1,936 27	RI RI	Decimal 0 00195313 0 00000000 0 00000000 0 00000000 0 00195313 0 00195313 0 00000000	6 21	0 00 0 00 0 00 0 00 0 31 0 00	5 90
Lease Name County, State Entitled Interest 72750 SUE 1-11 GRADY, OK 0 00195313 72750 SUE 1-11 GRADY, OK 0 00195313 325532 DESKINS 1H-7X	Date mm/yy 06/18 06/18	U O M Factor G MCF 1 0202 N GAL G MCF	9,004	2 408 0 596	Ded Code 3,179 12 MCM MFL MGT TAX 5,366 97 MKTG MPROC TAX -11,955 70	NFXMC MKT 334 98 336 95 334 98 79 48 156 49 NFXMC MKT 134 17 669 96 337 95 NFXMC MKT	1,936 27 4,224 93	RI RI	Decimal 0 00195313 0 0000000 0 0000000 0 0000000 0 0000000	6 21 10 48	0 00 0 00 0 00 0 31 0 00 0 00 0 66	5 90 9 82
Lease Name Courty, State Entitled Interest 72750 SUE 1-11 GRADY, OK 0 00195313 72750 SUE 1-11 GRADY, OK 0 00195313 325532 DESKINS 1H-7X GRADY, OK	Date mm/yy 06/18 06/18	U O M Factor G MCF 1 0202 N GAL	9,004	2 408 0 596	Ded Code 3,179 12 MCM MFL MGT TAX 5,366 97 MKTG MPROC TAX -11,955 70 MCM MFL	NFXMC MKT 334 98 336 95 334 98 79 48 156 49 NFXMC MKT 134 17 669 96 337 95 NFXMC MKT -818 22 -948 76	1,936 27 4,224 93	RI RI	Decimal 0 00195313 0 0000000 0 0000000 0 0000000 0 0000000	6 21 10 48	0 00 0 00 0 00 0 31 0 00 0 66 0 00 0 00 0 00	5 90 9 82
Lease Name Courty, State Entitled Interest 72750 SUE 1-11 GRADY, OK 0 00195313 72750 SUE 1-11 GRADY, OK 0 00195313 325532 DESKINS 1H-7X GRADY, OK	Date mm/yy 06/18 06/18	U O M Factor G MCF 1 0202 N GAL G MCF	9,004	2 408 0 596	Ded Code 3,179 12 MCM MFL MGT TAX 5,366 97 MKTG MPROC TAX -11,955 70 MCM	NFXMC MKT 334 98 336 95 334 98 79 48 156 49 NFXMC MKT 134 17 669 96 337 95 NFXMC MKT -818 22	1,936 27 4,224 93	RI RI	Decimal 0 00195313 0 0000000 0 0000000 0 0000000 0 0000000	6 21 10 48	0 00 0 00 0 00 0 00 0 31 0 00 0 66 0 00	5 90 9 82
Lease Name County, State Entitled Interest 72750 SUE 1-11 GRADY, OK 0 00195313 72750 SUE 1-11 GRADY, OK 0 00195313 325532 DESKINS 1H-7X GRADY, OK	Date mm/yy 06/18 06/18	U O M Factor G MCF 1 0202 N GAL G MCF	9,004	2 408 0 596	Ded Code 3,179 12 MCM MFL MGT TAX 5,366 97 MKTG MPROC TAX -11,955 70 MCM MFL MGT MGT3 MKTG	NFXMC MKT 334 98 336 95 334 98 79 48 156 49 NFXMC MKT -134 17 669 96 337 95 NFXMC MKT -818 22 -948 76 -727 26 -137 41 -288 89	1,936 27 4,224 93	RI RI	Decimal 0 00195313 0 0000000 0 0000000 0 0000000 0 00195313 0 00195313 0 0000000 0 00195313 0 0000000 0 00195313 0 00148521 0 0000000 0 0000000 0 0000000 0 0000000	6 21 10 48	0 00 0 00 0 00 0 31 0 00 0 66 0 00 0 00 0 00 0 00 0 00 0 0	5 90 9 82
Lease Name Courty, State Entitled Interest 72750 SUE 1-11 GRADY, OK 0 00195313 72750 SUE 1-11 GRADY, OK 0 00195313 325532 DESKINS 1H-7X GRADY, OK	Date mm/yy 06/18 06/18	U O M Factor G MCF 1 0202 N GAL G MCF	9,004	2 408 0 596	Ded Code 3,179 12 MCM MFL MGT TAX 5,366 97 MKTG MPROC TAX -11,955 70 MCM MFL MGT MGT3 MKTG OKERRF OKERRF	NFXMC MKT 334 98 336 95 334 98 79 48 156 49 NFXMC MKT 134 17 669 96 337 95 NFXMC MKT -818 22 -948 76 -137 41 -298 89 -9 32 -8 86	1,936 27 4,224 93	RI RI	Decimal 0 00195313 0 0000000 0 0000000 0 0000000 0 00195313 0 00195313 0 00195313 0 00195313 0 00195313 0 00195313 0 00195313 0 00195313 0 00195313 0 00195313 0 00148521 0 0000000 0 0000000 0 0000000 0 0000000	6 21 10 48	0 00 0 00 0 00 0 00 0 31 0 00 0 66 0 00 0 00 0 00 0 00 0 00 0 0	5 90 9 82
Lease Name County, State Entitled Interest 72750 SUE 1-11 GRADY, OK 0 00195313 72750 SUE 1-11 GRADY, OK 0 00195313 325532 DESKINS 1H-7X GRADY, OK	Date mm/yy 06/18 06/18	U O M Factor G MCF 1 0202 N GAL G MCF	9,004	2 408 0 596	Ded Code 3,179 12 MCM MFL MGT TAX 5,366 97 MKTG MPROC TAX -11,955 70 MCM MFL MGT MGT MGT MKTG OKERRF OKEXCS OKMARG	NFXMC MKT 334 98 336 95 334 98 79 48 156 49 NFXMC MKT 134 17 669 96 337 95 NFXMC MKT -818 22 -948 76 -727 26 -137 41 -288 89 -9 32 -8 86 -0 43	1,936 27 4,224 93	RI RI	Decimal 0 00195313 0 0000000 0 0000000 0 0000000 0 0000000	6 21 10 48	0 00 0 00 0 00 0 00 0 31 0 00 0 66 0 00 0 00 0 00 0 00 0 00 0 0	5 90 9 82
Lease Name Courty, State Entitled Interest 72750 SUE 1-11 GRADY, OK 0 00195313 72750 SUE 1-11 GRADY, OK 0 00195313 325532 DESKINS 1H-7X GRADY, OK 0 00148521	Date mm/yy 06/18 06/18	U O M Factor G MCF 1 0202 N GAL G MCF 1 0580	9,004	2 408 0 596	Ded Code 3,179 12 MCM MFL MGT TAX 5,366 97 MKTG MPROC TAX -11,955 70 MCM MFL MGT MGT3 MKTG OKERRF OKERRF	NFXMC MKT 334 98 336 95 334 98 79 48 156 49 NFXMC MKT 134 17 669 96 337 95 NFXMC MKT -818 22 -948 76 -137 41 -298 89 -9 32 -8 86	1,936 27 4,224 93	RI RI	Decimal 0 00195313 0 0000000 0 0000000 0 0000000 0 00195313 0 00195313 0 00195313 0 00195313 0 00195313 0 00195313 0 00195313 0 00195313 0 00195313 0 00195313 0 00148521 0 0000000 0 0000000 0 0000000 0 0000000	6 21 10 48	0 00 0 00 0 00 0 00 0 31 0 00 0 66 0 00 0 00 0 00 0 00 0 00 0 0	5 90 9 82
Lease Name Courty, State Entitled Interest 72750 SUE 1-11 GRADY, OK 0 00195313 72750 SUE 1-11 GRADY, OK 0 00195313 325532 DESKINS 1H-7X GRADY, OK 0 00148521	Date mm/yy 06/18 06/18	U O M Factor G MCF 1 0202 N GAL G MCF 1 0580	9,004	2 408 0 596 4 174	Ded Code 3,179 12 MCM MFL MGT TAX 5,366 97 MKTG MPROC TAX -11,955 70 MCM MFL MGT MGT3 MKTG OKERRF OKEXCS OKMARG OKPROD	NFXMC MKT 334 98 336 95 334 98 79 48 156 49 NFXMC MKT 134 17 669 96 337 95 NFXMC MKT -818 22 -948 76 -727 26 -137 41 -298 89 -9 32 -8 86 -0 43 -186 48	1,936 27 4,224 93 -8,825 55	RI RI	Decimal 0 00195313 0 0000000 0 0000000 0 0000000 0 00195313 0 00195313 0 00195313 0 00195313 0 00195313 0 00195313 0 00148521 0 0000000 0 00000000 0 00000000 0 000000	6 21 10 48 -17 75	0 00 0 00 0 00 0 00 0 31 0 00 0 66 0 00 0 00 0 00 0 00 0 00 0 0	5 90 9 82 -17 48
Lease Name Courty, State Entitled Interest 72750 SUE 1-11 GRADY, OK 0 00195313 72750 SUE 1-11 GRADY, OK 0 00195313 325532 DESKINS 1H-7X GRADY, OK 0 00148521	Date mm/yy 06/18 06/18	U O M Factor G MCF 1 0202 N GAL G MCF 1 0580	9,004	2 408 0 596 4 174	Ded Code 3,179 12 MCM MFL MGT TAX 5,366 97 MKTG MPROC TAX -11,955 70 MCM MGT3 MKTG OKERRF OKERRF OKERRF OKERRF OKERRF OKERRF OKERRF OKERRF OKERRF OKERRF OKERRF OKERRF OKERRF OKERRF OKERRF OKERRF OKERRF OKERRF OKERRF OKERRF OKERRF OKERRF OKERRF OKERRF OKERRF OKERRF OKERRF OKERRF OKERRF OKERRF OKERRF OKERRF OKERRF OKERRF OKERRF OKERRF OKERRF OKERRF OKERRF OKERRF OKERRF OKERRF OKERRF OKERRF OKERRF OKERRF OKERRF OKERRF OKERRF OKERRF OKERRF OKERRF OKERRF OKERRF OKERRF OKERRF OKERF OKERF OKERF OKERF OKERF OKERF OKERF OKERF OKERF OKERF OKERF OKERF OKERF OKERF OKERF OKERF OKERF OKERF OKERF OKERF OKERF OKERF OKERF OKERF OKERF OKERF OKERF OKERF OKERF OKERF OKERF OKERF OKERF OKERF OKERF OKERF OKERF OKERF OKERF OKERF OKERF OKERF OKERF OKERF OKERF OKERF OKERF OKERF OKERF OKERF OKERF OKERF OKERF OKERF OKERF OKERF OKERF OKERF OKERF OKERF OKERF OKERF OKERF OKERF OKERF OKERF OKERF OKERF OKERF OKERF OKERF OKERF OKERF OKERF OKERF OKERF OKERF OKERF OKERF OKERF OKERF OKERF OKERF OKERF OKERF OKERF OKERF OKERF OKERF OKERF OKERF OKERF OKERF OKERF OKERF OKERF OKERF OKERF OKERF OKERF OKERF OKERF OKERF OKERF OKERF OKERF OKERF OKERF OKERF OKERF OKERF OKERF OKERF OKERF OKERF OKERF OKERF OKERF OKERF OKERF OKERF OKERF OKERF OKERF OKERF OKERF OKERF OKERF OKERF OKERF OKERF OKERF OKERF OKERF OKERF OKERF OKERF OKERF OKERF OKERF OKERF OKERF OKERF OKERF OKERF OKERF OKERF OKERF OKERF OKERF OKERF OKERF OKERF OKERF OKERF OKERF OKERF OKERF OKERF OKERF OKERF OKERF OKERF OKERF OKERF OKERF OKERF OKERF OKERF OKERF OKERF OKERF OKERF OKERF OKERF OKERF OKERF OKERF OKERF OKERF OKERF OKERF OKERF OKERF OKERF OKERF OKERF OKERF OKERF OKERF OKERF OKERF OKERF OKERF OKERF OKERF OKERF OKERF OKERF OKERF OKERF OKERF OKERF OKERF OKERF OKERF OKERF OKERF OKERF OKERF OKERF OKERF OKERF OKERF OKE	NFXMC MKT 334 98 336 95 334 98 79 48 156 49 NFXMC MKT 134 17 669 96 337 95 NFXMC MKT -818 22 -948 76 -137 41 -298 89 -9 32 -8 86 -0 43 -186 48 NFXMC MKT 818 22 948 76	1,936 27 4,224 93 -8,825 55	RI RI	Decimal Decimal 0 00195313 0 0000000 0 0000000 0 0000000 0 00195313 0 00195313 0 00195313 0 00195313 0 00195313 0 00195313 0 00148521 0 0000000 0 0000000 0 0000000 0 0000000	6 21 10 48 -17 75	0 00 0 00 0 00 0 00 0 31 0 00 0 66 0 00 0 00 0 00 0 00 0 00 0 0	5 90 9 82 -17 48
	Date mm/yy 06/18 06/18	U O M Factor G MCF 1 0202 N GAL G MCF 1 0580	9,004	2 408 0 596 4 174	Ded Code 3,179 12 MCM MFL MGT TAX 5,366 97 MKTG MPROC TAX -11,955 70 MCM MFL MGT OKERRF OKERRF OKERSS OKMARG OKERSF OKERSS OKMARG OKERSF OKERSS OKMARG MGT3 MKTG MCM MFL MGT	NFXMC MKT 334 98 336 95 334 98 79 48 156 49 NFXMC MKT 134 17 669 96 337 95 NFXMC MKT -818 22 -948 76 -727 26 -137 41 -288 89 -9 32 -8 86 -0 43 -0 43 -186 48 NFXMC MKT 818 22 948 76 727 26 137 41	1,936 27 4,224 93 -8,825 55	RI RI	Decimal Decimal 0 00195313 0 0000000 0 0000000 0 0000000 0 00195313 0 00195313 0 00195313 0 00195313 0 00195313 0 00195313 0 00148521 0 0000000 0 0000000 0 0000000 0 00148521 0 00148521 0 00148521 0 00148521 0 00148521 0 00148521 0 00148521 0 00148521 0 00148521 0 00148521 0 00148521 0 00148521 0 00148521 0 00148521 0 00148521 0 00148521 0 00148521 0 00148521 0 00148521 0 00148521 0 00148521 0 00148521 0 00148521 0 00148521 0 00148521 0 00148521 0 00148521 0 00148521 0 00148521 0 00148521 0 00148521 0 00148521 0 00148521 0 00148521 0 00148521 0 00148521 0 00148521 0 00148521 0 00148521 0 00148521 0 00148521 0 00148521 0 00148521 0 00148521 0 00148521 0 00148521 0 00148521 0 00148521 0 00148521 0 00148521 0 00148521 0 00148521 0 00148521 0 00148521 0 00148521 0 00148521 0 00148521 0 00148521 0 00148521 0 00148521 0 00148521 0 00148521 0 00148521 0 00148521 0 00148521 0 00148521 0 00148521 0 00148521 0 00148521 0 00148521 0 00148521 0 0000000 0 0000000 0 0000000 0 0000000	6 21 10 48 -17 75	0 00 0 00 0 00 0 01 0 00 0 00 0 00 0 00	5 90 9 82 -17 48
Lease Name Courty, State Entitled Interest 72750 SUE 1-11 GRADY, OK 0 00195313 72750 SUE 1-11 GRADY, OK 0 00195313 325532 DESKINS 1H-7X GRADY, OK 0 00148521	Date mm/yy 06/18 06/18	U O M Factor G MCF 1 0202 N GAL G MCF 1 0580	9,004	2 408 0 596 4 174	Ded Code 3,179 12 MCM MFL MGT TAX 5,366 97 MKTG MPROC TAX -11,955 70 MCM MFL MGT MKTG OKERRF OKEXCS OKMARG OKPROD 11,955 70 MCM MFL MGT MKTG	NFXMC MKT 334 98 336 95 334 98 79 48 156 49 NFXMC MKT 134 17 669 96 337 95 NFXMC MKT -818 22 -948 76 -727 26 -043 -186 48 NFXMC MKT 818 22 -8 86 0 43 -186 48 NFXMC MKT 818 22 -8 86 -0 43 -186 48 29 48 76 727 26 137 41 -298 89	1,936 27 4,224 93 -8,825 55	RI RI	Decimal Decimal 0 00195313 0 0000000 0 0000000 0 0000000 0 00195313 0 00195313 0 00195313 0 00195313 0 00195313 0 00195313 0 00148521 0 0000000 0 0000000 0 0000000 0 00148521 0 00148521 0 00148521 0 00148521 0 00148521 0 00148521 0 00148521 0 00148521 0 00148521 0 00148521 0 00148521 0 00148521 0 00148521 0 00148521 0 00148521 0 00148521 0 00148521 0 00148521 0 00148521 0 00148521 0 00148521 0 00148521 0 00148521 0 00148521 0 00148521 0 00148521 0 00148521 0 00148521 0 00148521 0 00100000 0 00000000 0 00000000 0 00000000	6 21 10 48 -17 75	0 00 0 00 0 00 0 00 0 31 0 00 0 66 0 00 0 00 0 00 0 00 0 00 0 0	5 90 9 82 -17 48
Lease Name Courty, State Entitled Interest 72750 SUE 1-11 GRADY, OK 0 00195313 72750 SUE 1-11 GRADY, OK 0 00195313 325532 DESKINS 1H-7X GRADY, OK 0 00148521	Date mm/yy 06/18 06/18	U O M Factor G MCF 1 0202 N GAL G MCF 1 0580	9,004	2 408 0 596 4 174	Ded Code 3,179 12 MCM MFL MGT TAX 5,366 97 MKTG MPROC TAX -11,955 70 MCM MFL MGT OKERRF OKERRF OKERSS OKMARG OKERSF OKERSS OKMARG OKERSF OKERSS OKMARG MGT3 MKTG MCM MFL MGT	NFXMC MKT 334 98 336 95 334 98 79 48 156 49 NFXMC MKT 134 17 669 96 337 95 NFXMC MKT -818 22 -948 76 -727 26 -137 41 -288 89 -9 32 -8 86 -0 43 -0 43 -186 48 NFXMC MKT 818 22 948 76 727 26 137 41	1,936 27 4,224 93 -8,825 55	RI RI	Decimal Decimal 0 00195313 0 0000000 0 0000000 0 0000000 0 00195313 0 00195313 0 00195313 0 00195313 0 00195313 0 00195313 0 00148521 0 0000000 0 0000000 0 0000000 0 00148521 0 00148521 0 00148521 0 00148521 0 00148521 0 00148521 0 00148521 0 00148521 0 00148521 0 00148521 0 00148521 0 00148521 0 00148521 0 00148521 0 00148521 0 00148521 0 00148521 0 00148521 0 00148521 0 00148521 0 00148521 0 00148521 0 00148521 0 00148521 0 00148521 0 00148521 0 00148521 0 00148521 0 00148521 0 00148521 0 00148521 0 00148521 0 00148521 0 00148521 0 00148521 0 00148521 0 00148521 0 00148521 0 00148521 0 00148521 0 00148521 0 00148521 0 00148521 0 00148521 0 00148521 0 00148521 0 00148521 0 00148521 0 00148521 0 00148521 0 00148521 0 00148521 0 00148521 0 00148521 0 00148521 0 00148521 0 00148521 0 00148521 0 00148521 0 00148521 0 00148521 0 00148521 0 00148521 0 00148521 0 00148521 0 00148521 0 00148521 0 00148521 0 00148521 0 00148521 0 00148521 0 0000000 0 0000000 0 0000000 0 0000000	6 21 10 48 -17 75	0 00 0 00 0 00 0 01 0 00 0 00 0 00 0 00	5 90 9 82 -17 48

Definition         Description         Description <thdescription< th=""> <thdescription< th=""></thdescription<></thdescription<>	The Woodl Owner Rela 281-210-33	tions 48		//360								r Num		SON FOUN	NDATIO	
Part Det def ang Production     Det def	owner-relati	ons@nev	e vfield	com												
Description       Date       Date       Description       Desc	M-Th 8 00A	Hours MCST - :	3 306	MCST								Numb	er			<u> </u>
Linese Name         Proof         Med7         Volume         Med7	F 8 00AM C	ST - 12 0	0PM	CST						Da	te					
County game         Date         U.S.M.         Date         Low Min         Page Provide         Down Gross         Owner Desize         Owner Desize           Desized and the PL7X         01/17         01/17         01/17         01/17         01/17         01/17         01/17         01/17         01/17         01/17         01/17         01/17         01/17         01/17         01/17         01/17         01/17         01/17         01/17         01/17         01/17         01/17         01/17         01/17         01/17         01/17         01/17         01/17         01/17         01/17         01/17         01/17         01/17         01/17         01/17         01/17         01/17         01/17         01/17         01/17         01/17         01/17         01/17         01/17         01/17         01/17         01/17         01/17         01/17         01/17         01/17         01/17         01/17         01/17         01/17         01/17         01/17         01/17         01/17         01/17         01/17         01/17         01/17         01/17         01/17         01/17         01/17         01/17         01/17         01/17         01/17         01/17         01/17         01/17         01/17         0	Lease Number		Prod	Product	MKT Volum	e Pr	ce MKT Gro		unte Adura					Pa	age 2 of 1	8
Distance (PARAY) Corr         Dir/T         Dir/T <thdir t<="" th="">         Dir/T         Dir/T<!--</th--><th>County, State</th><th>- 1</th><th>Date</th><th>UOM</th><th></th><th></th><th></th><th></th><th>UCTS MIKT</th><th>Net</th><th>Туре</th><th>Payment Decimal</th><th>Owner Gross</th><th>Owner Deduct</th><th>Owner Net</th><th></th></thdir>	County, State	- 1	Date	UOM					UCTS MIKT	Net	Туре	Payment Decimal	Owner Gross	Owner Deduct	Owner Net	
Outbacker         Outbacker         Marce Occasion Contractor Outbacker         Marce Outbacker         Marce Outbacker         Marce Outbacker         Outbacker         Outbacke	325532				-4,	307 0	188 -2,	02 48 NFXN		03 14	RI2					
335.532 DEBADY DEBADY DEBADY DEBADY DEBADY DEBADY DEBADY DEBADY DEBADY DEBADY DEBADY DEBADY DEBADY DEBADY DEBADY DEBADY DEBADY DEBADY DEBADY DEBADY DEBADY DEBADY DEBADY DEBADY DEBADY DEBADY DEBADY DEBADY DEBADY DEBADY DEBADY DEBADY DEBADY DEBADY DEBADY DEBADY DEBADY DEBADY DEBADY DEBADY DEBADY DEBADY DEBADY DEBADY DEBADY DEBADY DEBADY DEBADY DEBADY DEBADY DEBADY DEBADY DEBADY DEBADY DEBADY DEBADY DEBADY DEBADY DEBADY DEBADY DEBADY DEBADY DEBADY DEBADY DEBADY DEBADY DEBADY DEBADY DEBADY DEBADY DEBADY DEBADY DEBADY DEBADY DEBADY DEBADY DEBADY DEBADY DEBADY DEBADY DEBADY DEBADY DEBADY DEBADY DEBADY DEBADY DEBADY DEBADY DEBADY DEBADY DEBADY DEBADY DEBADY DEBADY DEBADY DEBADY DEBADY DEBADY DEBADY DEBADY DEBADY DEBADY DEBADY DEBADY DEBADY DEBADY DEBADY DEBADY DEBADY DEBADY DEBADY DEBADY DEBADY DEBADY DEBADY DEBADY DEBADY DEBADY DEBADY DEBADY DEBADY DEBADY DEBADY DEBADY DEBADY DEBADY DEBADY DEBADY DEBADY DEBADY DEBADY DEBADY DEBADY DEBADY DEBADY DEBADY DEBADY DEBADY DEBADY DEBADY DEBADY DEBADY DEBADY DEBADY DEBADY DEBADY DEBADY DEBADY DEBADY DEBADY DEBADY DEBADY DEBADY DEBADY DEBADY DEBADY DEBADY DEBADY DEBADY DEBADY DEBADY DEBADY DEBADY DEBADY DEBADY DEBADY DEBADY DEBADY DEBADY DEBADY DEBADY DEBADY DEBADY DEBADY DEBADY DEBADY DEBADY DEBADY DEBADY DEBADY DEBADY DEBADY DEBADY DEBADY DEBADY DEBADY DEBADY DEBADY DEBADY DEBADY DEBADY DEBADY DEBADY DEBADY DEBADY DEBADY DEBADY DEBADY DEBADY DEBADY DEBADY DEBADY DEBADY DEBADY DEBADY DEBADY DEBADY DEBADY DEBADY DEBADY DEBADY DEBADY DEBADY DEBADY DEBADY DEBADY DEBADY DEBADY DEBADY DEBADY DEBADY DEBADY DEBADY DEBADY DEBADY DEBADY DEBADY DEBADY DEBADY DEBADY DEBADY DEBADY DEBADY DEBADY DEBADY DEBADY DEBADY DEBADY DEBADY DEBADY DEBADY DEBADY DEBADY DEBADY DEBADY DEBADY DEBADY DEBADY DEBADY DEBADY DEBADY DEBADY DEBADY DEBADY DEBADY DEBADY DEBADY DEBADY DEBADY DEBADY DEBADY DEBADY DEBADY DEBADY DEBADY DEBADY DEBADY DEBADY DEBADY DEBADY DEBADY DEBADY DEBADY DEBADY DEBADY DEBADY DEBADY DEBADY DEBADY DEBADY DEBADY DEBADY DEBADY DEBADY DEBADY DEBADY DEBADY DEBADY	GRADY, OK 0 00148521	1		GAL			м	MKTG	-52 56			0 00000000	-311		-30	99
23552 (FACU OC 0 01 462)1         01/7 (C) (C) (C) (C) (C) (C) (C) (C) (C) (C)		1					OK	ERRF	-0 98			0 00148521		0 00		
GRACY OK DOI 14521         Data (M)         MCTG (M)         C258 (M)         MCTG (M)         C258 (M)         MCTG (M)         C300 (M)         C300 (M) <thc300 (M)        <thc300 (M)         <thc300 (M)</thc300 </thc300 </thc300 	DESKINS 1H-7X	0	1/17		4,3	307 04	OK	ROD	-19 52	13 14		0 00148521		0 00		
32532 DEBSNOM 11-7X SPADY OK S0148221         01/17 0 BBL5         01/1, 207 0, 205         0.1, 207 0, 205         0.007 0, 20	GRADY, OK	1		U.L.				IKTG	52 56	~			3 11		30	9
252532 (FRAOV 0.6L)         01/17 (CRAOV 0.6L)         01/17 (CRAOV 0.6L)         01/17 (CRAOV 0.6L)         01/17 (CRAOV 0.6L)         01/17 (CRAOV 0.6L)         01/17 (CRAOV 0.6L)         000148231 (CRAOV 0.6L)         0002 (CRAOV 0.6L)         00002 (CRAOV 0.6L)         00002 (CRAOV 0.6L)<							OK	RRF	0 98			0 00000000		0.00		1
GRADY, OK.         OLCU         TAX         1,337 26         OLCU B2/1         0.00 28	DESKINS 1H-7X	01	/17	OBBIS	-1,2	07 50 3	OKF	ROD	19 52	3 15		0 00148521		0 00		
32932 SPACE SPACE PACK SPACE SPACE SPACE SPACE SPACE SPACE SPACE SPACE SPACE SPACE SPACE SPACE SPACE SPACE SPACE SPACE SPACE SPACE SPACE SPACE SPACE SPACE SPACE SPACE SPACE SPACE SPACE SPACE SPACE SPACE SPACE SPACE SPACE SPACE SPACE SPACE SPACE SPACE SPACE SPACE SPACE SPACE SPACE SPACE SPACE SPACE SPACE SPACE SPACE SPACE SPACE SPACE SPACE SPACE SPACE SPACE SPACE SPACE SPACE SPACE SPACE SPACE SPACE SPACE SPACE SPACE SPACE SPACE SPACE SPACE SPACE SPACE SPACE SPACE SPACE SPACE SPACE SPACE SPACE SPACE SPACE SPACE SPACE SPACE SPACE SPACE SPACE SPACE SPACE SPACE SPACE SPACE SPACE SPACE SPACE SPACE SPACE SPACE SPACE SPACE SPACE SPACE SPACE SPACE SPACE SPACE SPACE SPACE SPACE SPACE SPACE SPACE SPACE SPACE SPACE SPACE SPACE SPACE SPACE SPACE SPACE SPACE SPACE SPACE SPACE SPACE SPACE SPACE SPACE SPACE SPACE SPACE SPACE SPACE SPACE SPACE SPACE SPACE SPACE SPACE SPACE SPACE SPACE SPACE SPACE SPACE SPACE SPACE SPACE SPACE SPACE SPACE SPACE SPACE SPACE SPACE SPACE SPACE SPACE SPACE SPACE SPACE SPACE SPACE SPACE SPACE SPACE SPACE SPACE SPACE SPACE SPACE SPACE SPACE SPACE SPACE SPACE SPACE SPACE SPACE SPACE SPACE SPACE SPACE SPACE SPACE SPACE SPACE SPACE SPACE SPACE SPACE SPACE SPACE SPACE SPACE SPACE SPACE SPACE SPACE SPACE SPACE SPACE SPACE SPACE SPACE SPACE SPACE SPACE SPACE SPACE SPACE SPACE SPACE SPACE SPACE SPACE SPACE SPACE SPACE SPACE SPACE SPACE SPACE SPACE SPACE SPACE SPACE SPACE SPACE SPACE SPACE SPACE SPACE SPACE SPACE SPACE SPACE SPACE SPACE SPACE SPACE SPACE SPACE SPACE SPACE SPACE SPACE SPACE SPACE SPACE SPACE SPACE SPACE SPACE SPACE SPACE SPACE SPACE SPACE SPACE SPACE SPACE SPACE SPACE SPACE SPACE SPACE SPACE SPACE SPACE SPACE SPACE SPACE SPACE SPACE SPACE SPACE SPACE SPACE SPACE SPACE SPACE SPACE SPACE SPACE SPACE SPACE SPACE SPACE SPACE SPACE SPACE SPACE SPACE SPACE SPACE SPACE SPACE SPACE SPACE SPACE SPACE SPACE SPACE SPACE SPACE SPACE SPACE SPACE SPACE SPACE SPACE SPACE SPACE SPACE SPACE SPACE SPACE SPACE SPACE SPACE SPACE SPACE SPACE SPACE SPACE SPACE SPACE SPACE SPACE SPACE SPACE SP	SRADY, OK			Saco									-90 25		-88 30	2
GRACY OL: NO         BBLS         China M         Display 18         Mit M         Display	25532	01		•	1.2	07 50 34	9 60.7							-1 95		1
DBSSND         DL/T         Qu/T         <	SRADY, OK			BBLS	1,2	1	60,73			3 15 1			90 23		88 28	
DEBINOVE 11-7X DOT 46521         MCF L 0 001 46521         MCF L 0 00000000         MCC 0 000000000         MCC 0 0000000000         MCC 0 0000000000	25532	02	17						1		6	00148521		1 95		1
22552 14472 NOPLOC         02/17 0         0 00/148521 10488         02/17 0         0 0         0 0         0 0 0         0 0 0 0         0 0 0         0 0         0 0 0         0 0 <th< td=""><td>ESKINS 1H-7X RADY, OK</td><td></td><td>11</td><td>MCF</td><td>-6,44</td><td>3 55</td><td>22,00</td><td></td><td></td><td>2 08 F</td><td></td><td></td><td>-34 06</td><td>t</td><td>-33 51</td><td> </td></th<>	ESKINS 1H-7X RADY, OK		11	MCF	-6,44	3 55	22,00			2 08 F			-34 06	t	-33 51	
25532         02/17         0         0.444         3.559         0.597 36         0.00000000         0.000         0.000           25532         0.0148521         0.00148521         0.00148521         0.00148521         0.001           EXEMPS INF.7X         0.017         0.449         9.5519         0.559         0.00148521         0.000         0.000           5532         0.0148521         0.00148521         0.000         0.000         0.000         0.000           5532         0.0148521         0.00148521         0.00148521         0.000         0.000         0.000         0.000           5532         0.0148521         0.00148521         0.00148521         0.00148521         0.000         0.000         0.000         0.000         0.000         0.000         0.000         0.000         0.000         0.000         0.000         0.000         0.000         0.000         0.000         0.000         0.000         0.000         0.000         0.000         0.000         0.000         0.000         0.000         0.000         0.000         0.000         0.000         0.000         0.000         0.000         0.000         0.000         0.000         0.000         0.000         0.000         0.000	00148521							MFL -1,6	03 73		0	00000000		0.00		
25532         Color         G         0.444         3 559         0.00000000         0.00000000         0.00000000         0.000           25532         MCF         1.0449         3 559         0.00000000         0.00000000         0.000         0.000           25532         MCF         1.0449         3 559         0.00000000         0.00000000         0.000         0.000           00148521         0.00000000         0.00000000         0.00000000         0.000         0.000         0.000         0.000         0.000         0.000         0.000         0.000         0.000         0.000         0.000         0.000         0.000         0.000         0.000         0.000         0.000         0.000         0.000         0.000         0.000         0.000         0.000         0.000         0.000         0.000         0.000         0.000         0.000         0.000         0.000         0.000         0.000         0.000         0.000         0.000         0.000         0.000         0.000         0.000         0.000         0.000         0.000         0.000         0.000         0.000         0.000         0.000         0.000         0.000         0.000         0.000         0.000         0.0000         0.000 <td></td> <td></td> <td></td> <td></td> <td></td> <td></td> <td>M</td> <td>GT3 -2 CTG -5</td> <td>51 35</td> <td></td> <td>0</td> <td>00000000</td> <td></td> <td>0 00</td> <td></td> <td> </td>							M	GT3 -2 CTG -5	51 35		0	00000000		0 00		
25532 ESSUND 1H-7X RADY, OK         02/17 0         0 0 0         0 0 0 0         0 0 0 0         0 0 0 0 0 0         0 0 0 0 0 0 0 0 0 0 0 0 0 0 0 0 0 0 0							OKE	KCS -	7 79 6 90		0	00148521	1	-0 02		
RADY, ok         MCCP 1 0448         MCCP 1 00000000         MCCP 0 000448521         MCCP 0 00148521         MCCP 0 00148521         MCCP 0 00148521         MCCP 0 00148521         MCCP 0 00148521         MCCP 0 000448521         MCCP 0 0000448521         MCCP 0 000448521	5532	02/1			6.44	4 3 55	OKPR	OD -38	5 73		0	00148521 00148521		0 00		
15532         02/17         N         -5,197         0 550         -2,457 12         0 500         0 00000000         0 000         0 000         0 000         0 000         0 000         0 000         0 000         0 000         0 000         0 000         0 000         0 000         0 000         0 000         0 000         0 000         0 000         0 000         0 000         0 000         0 000         0 000         0 000         0 000         0 000         0 000         0 000         0 000         0 000         0 000         0 000         0 000         0 000         0 000         0 000         0 000         0 000         0 000         0 000         0 000         0 000         0 000         0 000         0 000         0 000         0 000         0 000         0 000         0 000         0 000         0 000         0 000         0 000         0 000         0 000         0 000         0 000         0 000         0 000         0 000         0 000         0 000         0 000         0 000         0 000         0 000         0 000         0 000         0 000         0 000         0 000         0 000         0 000         0 000         0 000         0 000         0 000         0 000         0 000         0 000	RADY, OK		1	1CF 0448						08 R			34 05		33 50	
Bissing 1H-7X NDV, OK         02/17 NA         N         -5,197 GL         0.500 -5,197         MKRTG 0,500 OKERRE OKERRE COMMARG         0.000 0,935,73         0.0000000 0,00148521         0.000 0,00148521         0.000 0,00148521           5532				1			2	MFL 1.60 IGT 1.54	3 73 5 41	1	0	00000000	1	0 00		
25532 ESKINS 1H-7X MOV, OK         02/17         N GAL         0.50 -5.197         0.500 0.550 0.550         0.500 0.550 0.2,857.00         0.600 0.855.73 0.00148521         0.00148521 0.00148521         0.002 0.00148521         0.002 0.00148521           5332 5532 5532         0.2/17         N GAL         0.510 0.50         0.550 0.550         0.550 0.550         0.550 0.2,857.82         0.00148521 0.00148521         0.0000000 0.00148521         0.000 0.000           5532 5532         0.2/17         N GAL         5,197         0.550         2,857.82         NFXMC MKT         372.75         RI2         0.00148521         4.28           5532 5532         0.2/17         N GAL         5,197         0.550         2,857.82         NFXMC MKT         372.75         RI2         0.00148521         4.27           MDY, OK MOV, OK         0.410         0.00048521         4.27         4.27         4.27           SKINS 1H-7X MOV, OK         0.2/17         0.02/17         0.02/17         0.000         0.000         0.000         0.000           SKINS 1H-7X MOV, OK         0.0/148521         -4.638         51.424         2.48,763.21         -243,285.93         RI2         0.00148521         -369.50           SKINS 1H-7X MOV, OK         0.9/17         0.9/17         0.9/17 <t< td=""><td></td><td></td><td></td><td></td><td></td><td></td><td>/ MK</td><td>TG 57</td><td>3 39</td><td></td><td>00</td><td>00000000</td><td>-</td><td>0.00</td><td></td><td></td></t<>							/ MK	TG 57	3 39		00	00000000	-	0.00		
25532 RADY, OK         02/17 GAL         N         -5,197         0 550         OKROD -2,287 82         355 73 NFXMC MKT         -372 75 -372 75         RI2         0 00148521         0 000 0 00148521         0 000 0 00000000         0 000 0 0000000         0 000 0 000         0 000 0 0000000         0 000 0 00000000         0 000 0 00000000         0 000 0 0000000         0 000 0 00000000         0 000 0 00000000         0 000         0 000 0 0000000         0 000         0 000         0 000         0 000         0 000         0 000         0 000         0 000         0 000         0 000         0 000         0 000         0 000 </td <td></td> <td></td> <td></td> <td></td> <td></td> <td></td> <td>OKEX OKMA</td> <td>CS 1 RG</td> <td>5 90</td> <td></td> <td>00</td> <td>00148521</td> <td></td> <td>0 02</td> <td></td> <td></td>							OKEX OKMA	CS 1 RG	5 90		00	00148521		0 02		
RADY OK 00148521         O2/17         N         S1.97         O         MKTC MWROC         -71.45         O         O         O         O         O         O         O         O         O         O         O         O         O         O         O         O         O         O         O         O         O         O         O         O         O         O         O         O         O         O         O         O         O         O         O         O         O         O         O         O         O         O         O         O         O         O         O         O         O         O         O         O         O         O         O         O         O         O         O         O         O         O         O         O         O         O         O         O         O         O         O         O         O         O         O         O         O         O         O         O         O         O         O         O         O         O         O         O         O         O         O         O         O         O         O         O         O         O	SKINS 1H-7X	02/1	7 N		-5,197	0 550	OKPR	DD 35	5 73	75 01	00	00148521		0 00		
5532	ADY, OK 0148521						МК	rg -7	45		_	1	-4 26	0.00	-4 26	
15532         02/17         N         GAL         5,197         0 550         OKPROD 2,857 20         -506         000148521         000148521         4 27         0 000           SKINS 1H-7X RADY, OK         0017         GAL         5,197         0 550         2,857 20         NFXMC MKT         372 75         RI2         0 00148521         4 27         900         4 27           SKINS 1H-7X RADY, OK         0         0         0         0         0         0         0         0         0         0         0         0         0         0         0         0         0         0         0         0         0         0         0         0         0         0         0         0         0         0         0         0         0         0         0         0         0         0         0         0         0         0         0         0         0         0         0         0         0         0         0         0         0         0         0         0         0         0         0         0         0         0         0         0         0         0         0         0         0         0         0							OKER	RF -(	45		00	00000000		0 00		
ADV, OK 00148521         MKTG MPRCC 552         T1 45 2,405 00         MK CO 0,0000000         CO 0,0000000         0000000 0,0000000         0000 0,000         0000         0000         0000         0000         0000         0000         0000         0000         0000         0000         0000         0000         0000         0000         0000         0000         0000         0000         0000         0000         0000         0000         0000         0000         0000         0000         0000         0000         0000         0000         0000         0000         0000         0000         0000         0000         0000         0000         0000         0000         0000         0000         0000         0000         0000         0000         0000         0000         0000         0000         0000         0000         0000         0000         0000         0000         0000         0000         0000         0000         0000         0000         0000         0000         0000         0000         0000         0000         0000         0	SKINS 1H-7X	02/17		.	5,197	0 550	OKPRO		06	-	00	0148521	1	0 00		
5532 SSUNS 1H-7X ADY, OK         02/17         0 02/17         0 02/17         0 02/17         0 02/17         0 0 02/17         -4.838 0 BBLS         51 424         MPROC OKERRF 148521         2.405 00 0 45 0 001 -243,285 93         0 0 00148521 0 00148521         0 000 0 00148521 0 00148521         0 000 0 00148521 -369 50         0 000 0 000           532 SNINS 1H-7X ADY, OK         02/17         0 BBLS         4.838         51 424         248,763 21         -243,285 93         RI2         0 00148521         -369 50         -361 34           532 SNINS 1H-7X ADY, OK         02/17         0 BBLS         4.838         51 424         248,763 21         243,285 93         RI2         0 00148521         -369 50         -361 34           532 SNINS 1H-7X ADY, OK         0 BBLS         4.838         51 424         248,763 21         243,285 93         RI2         0 00148521         369 50         361 35           532 SNINS 1H-7X ADY, OK         0 BBLS         4.838         51 424         248,763 21         243,285 93         RI2         0 00148521         369 50         361 35           532 SNINS 1H-7X ADY, OK         0 SNINS 1H-7X ADY, OK         0 SNINS 1H-7X ADY, OK         0 SNINS 1H-7X ADY, OK         0 SNINS 1H-73         0 SNINS 1H-73         -39 87         -39 87         -39 87         -39 36	ADY, OK		GA				мкт	G 71	45	RIZ			4 27	1	4 27	
5532 (SKINS 1H-7X ADY, OK ADY, OK ADY, OK         02/17 (SKINS 1H-7X ADY, OK         02/17 (SKINS 1H-7X ADY, OK         02/17 (SKINS 1H-7X (SKINS 1H-7X ADY, OK         02/17 (SKINS 1H-7X (SKINS 1H-7X ADY, OK         02/17 (SKINS 1H-7X (SKINS 1H-7X (SKINS 1H-7X (SKINS 1H-7X (SKINS 1H-7X))         02/17 (SKINS 1H-7X) (SKINS 1H-7X)         03/17 (SKINS 1H-7X) (SKINS 1H-7X) (SKINS 1H-7X)         03/17 (SKINS 1H-7X) (SKINS 1H-7X) (SKIN							OKERF	2,405 RF 0	00	1	000	00000000		0 00		
ADV, OK         MAX         -243,285 93         RI2         0 00148521         -369 50         -361 34           0148521         0148521         0         0         0         0         0         1         -816         -816         -816         -816         -816         -816         -816         -816         -816         -816         -816         -816         -816         -816         -816         -816         -816         -816         -816         -816         -816         -816         -816         -816         -816         -816         -816         -816         -816         -816         -816         -816         -816         -816         -816         -816         -816         -816         -816         -816         -816         -816         -816         -816         -816         -816         -816         -816         -816         -816         -816         -816         -816         -816         -816         -816         -816         -816         -816         -816         -816         -816         -816         -816         -816         -816         -816         -816         -816         -816         -816         -816         -816         -816         -816         -816	532 SKINS 1H 7Y	02/17	0		-4,838	51 424	OKPRO	0 9	06		0.00	0148521		0 00 (		
532 SKINS 1H-7X ADY, OK         02/17         O BBLS         02/17         O BBLS         4,838         51 424         248,763 21         243,285 93         RI2         0 00148521         369 50         361 35           SXINS 1H-7X ADY, OK         03/17         G MCF         -9,737         2 756         -268,835 76         NFXMC MKT         -15,271 24         RI2         0 00148521         369 50         361 35           S32 SXINS 1H-7X ADY, OK         03/17         G MCF         -9,737         2 756         -268,835 76         NFXMC MKT         -15,271 24         RI2         0 00148521         -39 87         -39 36           S148521         MCM         -3,852 37         00000000         0 00000000         0 000         0 000         -39 36           MGT3         -480 84         0 00000000         0 000         0 000         0 000         0 000         0 000         0 000         0 000         0 000         0 000         0 000         0 000         0 000         0 000         0 000         0 000         0 000         0 000         0 000         0 000         0 000         0 000         0 000         0 000         0 000         0 000         0 000         0 000         0 000         0 000         0 000         0 000         0	ADY, OK		BB						í I	3 RI2			-369 50	1	-361 34	
SKINS 1H-7X ADY, OK         BBLS         4,000         S1 424         248,763 21         243,285 93         Ri2         0 00146521         369 50         361 35           532 SKINS 1H-7X ADY, OK         03/17         G         -9,737         2 756         -268,357 76         NFXMC MKT         -15,271 24         Ri2         0 00148521         -39 87         -39 36           532 SKINS 1H-7X ADY, OK         10517         -9,737         2 756         -268,357 76         NFXMC MKT         -15,271 24         Ri2         0 000148521         -39 87         -39 36           5148521         10517         MCM         -3,852 37         00000000         0 00000000         0 000         0000         0000         0000         0000         0000         0000         0000         0000         0000         0000         0000         0000         0000         0000         0000         0000         0000         0000         0000         0000         0000         0000         0000         0000         0000         0000         0000         0000         0000         0000         0000         0000         0000         0000         0000         0000         0000         0000         0000         0000         0000         0000         0000 </td <td>532</td> <td>02/17</td> <td>0</td> <td></td> <td>4 8 2 9</td> <td>E1 404</td> <td></td> <td></td> <td></td> <td></td> <td></td> <td>148521</td> <td></td> <td>-8 16</td> <td></td> <td></td>	532	02/17	0		4 8 2 9	E1 404						148521		-8 16		
532 SRUNS 1H-7X ADV. OK         03/17 MCF         G         -9,737         2 756         -25,835 76         NFMC MKT         -15,271 24         R/2         0 00148521         -39 87         -39 36           148521         .0517         .0517         .0517         .0517         .0517         .0000000         0 00         .39 36           .0407.0K         .0517         .0517         .0517         .0517         .0517         .0000000         0 00         .39 36           .04521         .0517         .0517         .0517         .0517         .0517         .0000000         0 00         .39 36           .04517         .0517         .0517         .0517         .0517         .0517         .0000000         0 000         .000         .39 36           .04517         .0517         .0517         .0517         .0517         .0000000         0 000         .000         .000         .39 36           .04517         .046184         .00000000         .0000         .000         .000         .000         .000         .000         .000         .000         .000         .000         .000         .000         .000         .000         .000         .000         .000         .000         .000 <td< td=""><td>DY. OK</td><td></td><td></td><td>s</td><td>4,038</td><td>51 424</td><td></td><td></td><td></td><td>RI2</td><td></td><td></td><td>369 50</td><td></td><td>361 35</td><td></td></td<>	DY. OK			s	4,038	51 424				RI2			369 50		361 35	
SKINS 1H-7X LOY, OK         MCF         -9,737         2 756         -26,835 76         NFXMC MKT         -15,271 24         Ri2         0 00148521         -39 87         -39 36           10517         10517         MCM         -3,852 37         0         0         00000000         0         000         -39 36           1148521         10517         MF         -2,789 54         0         0         00000000         0         000         000         000         000         000         000         000         000         000         000         000         000         000         000         000         000         000         000         000         000         000         000         000         000         000         000         000         000         000         000         000         000         000         000         000         000         000         000         000         000         000         000         000         000         000         000         000         000         000         000         000         000         000         000         000         000         000         000         000         000         000         000 <t< td=""><td></td><td>0000-</td><td></td><td></td><td></td><td></td><td>TA</td><td>5,477</td><td>28</td><td></td><td>0.00</td><td>148521</td><td></td><td>8 15</td><td></td><td></td></t<>		0000-					TA	5,477	28		0.00	148521		8 15		
MCM         -3,852 37         0 0000000         0 00           MFL         -2,786 54         0 0000000         0 00           MGT         -3,424 19         0 0000000         0 00           MGT         -450 84         0 0000000         0 00           MKTG         -670 89         0 0000000         0 00           OKERRF         -16 29         0 00148521         0 00           OKERCS         -15 47         0 00148521         -0 02	KINS 1H-7X DY, OK	03/17	MCF	=	-9,737	2 756			-15,271 24	RI2	0.00	148521	-39 87		-39 36	
MGT3         -3.490 B4         0 00000000         0 000         600         600           MKTG         450 B4         0 00000000         0 00         0 00         0 00         0 00         0 00         0 00         0 00         0 00         0 00         0 00         0 00         0 00         0 00         0 00         0 00         0 00         0 00         0 00         0 00         0 00         0 00         0 00         0 00         0 00         0 00         0 00         0 00         0 00         0 00         0 00         0 00         0 00         0 00         0 00         0 00         0 00         0 00         0 00         0 00         0 00         0 00         0 00         0 00         0 00         0 00         0 00         0 00         0 00         0 00         0 00         0 00         0 00         0 00         0 00         0 00         0 00         0 00         0 00         0 00         0 00         0 00         0 00         0 00         0 00         0 00         0 00         0 00         0 00         0 00         0 00         0 00         0 00         0 00         0 00         0 00         0 00         0 00         0 00         0 00         0 00         0 00         0 00 </td <td>48521</td> <td></td> <td>1.00</td> <td></td> <td></td> <td></td> <td>MFI</td> <td>-2,789</td> <td>54</td> <td></td> <td>0 000</td> <td>000000</td> <td></td> <td>0 00</td> <td></td> <td>F.c.mi</td>	48521		1.00				MFI	-2,789	54		0 000	000000		0 00		F.c.mi
OKERF         -16 29         0 0000000         0 00           OKEXCS         -15 47         0 00148521         -0 02							MGT	-480 8	14		0 000	000000		0 00		
							OKERRE	-16	9		0 000	000000 148521		0 00		
OKMARG -1 46 0 00148521 -0 02 OKPROD -325 78 0 00148521 0 00 -0 47							OKMARG	-14	6		0 001	48521		-0 02		

**Rear Image** 

4 Waterway Squ The Woodlands Owner Relations	Texas 77	380					Ow	ner	Numb	er		40 - 1
281-210-3348							Che	eck	Numbe	er	190	09664
866-415-4470 to owner-relations@	@newfield o	com					Rei	mit	Numbe	er	207	75469
Call Center Hour M-Th 8 00AM CS	rs ST - 3 30Pl	ACST					Dat	te			08/	31/18
F 8 00AM CST -	12 00PM 0	CST									Page	e 3 of 18
ase Number	Prod	Product	MKT Volume	Price	MKT Gross	Deducts	MKT Net	Туре	Payment	Owner Gross	Owner Deduct	Owner Net
ease Name ounty, State ntitled Interest	Date mm/yy	U O M Factor			Ded Code				Decimal			
25532	03/17	G	9,737	2 756	26,835 76	NFXMC MKT	15,271 24	RI2	0 00148521	39 87		39 35
ESKINS 1H-7X RADY, OK 00148521		MCF 1 0517			MCM MFL MGT MGT3 MKTG	3,852 37 2,789 54 3,424 19 480 84 670 89			0 00000000 0 00000000 0 00000000 0 000000		0 00 0 00 0 00 0 00 0 00	
					OKERRF OKEXCS OKMARG OKPROD	16 29 15 47 1 46 325 78	-25,097 92		0 00148521 0 00148521 0 00148521 0 00148521 0 00148521 0 00148521	-47 16	0 02 0 02 0 00 0 48	-48 37
25532 ESKINS 1H-7X RADY, OK 00148521	03/17	N GAL	-59,539	0 533	-31,755 55 MKTG MPROC OKERRF	-793 89 -5,297 55 -26 46	-25,097 92		0 00000000 0 00000000 0 00148521		0 00 0 00 -0 02 -0 02	
25532 ESKINS 1H-7X	03/17	N GAL	59,539	0 533	OKEXCS OKPROD 31,755 55	-25 14 -529 16 NFXMC MKT	25,097 92		0 00148521 0 00148521 0 00148521 0 00000000	47 16	-0 75	48 36
GRADY, OK 00148521					MKTG MPROC OKERRF OKEXCS OKPROD	793 89 5,297 55 26 46 25 14 529 16			0 00000000 0 00148521 0 00148521 0 00148521		0 00 0 02 0 02 0 76	
25532 DESKINS 1H-7X SRADY, OK 000148521	03/17	O BBLS	-8,974	48 018	-430,911 87 TAX	-9,489 92	-421,421 95	RI2	0 00148521 0 00148521	-640 01	-14 09	-625 92
025532 DESKINS 1H-7X GRADY, OK 00148521	03/17	O BBLS	8,974	48 018	430,911 87 TAX	9,489 92	421,421 95	RI2	0 00148521 0 00148521	640 00	14 09	625 91
325532	04/17	G	-15,086	3 187	-48,081 24	NFXMC MKT	-28,850 81	RI2	0 00148521	-71 42		-70 42
DESKINS 1H-7X GRADY, OK 0 00148521		MCF 1 0373		3 187	MCM MFL MGT3 MKTG OKERRF OKEXCS OKMARG OKPROD 48,081 24	-5,999 76 -5,181 62 -5,332 91 -859 88 -1,202 03 -30 71 -29 17 -2 27 -614 14 NFXMC MKT	28,850 81	RI2	0 00000000 0 00000000 0 00000000 0 000000	71.40	0 00 0 00 0 00 0 00 -0 05 -0 05 -0 04 0 00 -0 91	70 39
325532 DESKINS 1H-7X GRADY, OK 0 00148521	04/17	G MCF 1 0373	15,086	3 187	46,061 24 MCM MGT MGT3 MKTG OKERRF OKEXCS OKMARG OKPROD	5,999 76 5,181 62 5,332 91 859 88 1,202 03 30 71 29 17 227 614 14			0 00000000 0 0000000 0 0000000 0 0000000		0 00 0 00 0 00 0 00 0 05 0 04 0 00 0 92	-77 7
325532 DESKINS 1H-7X GRADY, OK 0 00148521	04/17	N GAL	-95,506	0 559	-53,355 13 MKTG MPROC OKERRF	NFXMC MKT -1,333 88 -8,238 29 -45 12		RI2	0 00148521 0 00000000 0 00000000 0 00148521 0 00148521		0 00 0 00 -0 07 -0 07	-777
325532 DESKINS 1H-7X GRADY, OK	04/17	N GAL	95,506	0 559	OKEXCS OKPROD 53,355 13 MKTG	-42 86 -902 34 NFXMC MKT 1,333 88	42,817 12	RI2	0 00148521 0 00148521 0 00000000		-1 34 0 00 0 00	77 7
0 00148521 325532	04/17	0	-14,850	49 446	MPROC OKERRF OKEXCS OKPROD -734,250 35	902 34		3 RI2	0 00000000 0 00148521 0 00148521 0 00148521 0 00148521		0 07 0 07 1 35	-1,066 5
DESKINS 1H-7X GRADY, OK 0 00148521		BBLS			ТАХ				0 00148521	ļ	-24 00	
325532 DESKINS 1H-7X GRADY, OK	04/17	0 BBLS	14,850	49 446	734,250 35 TAX		718,081 58	B RI2	0 0014852		24 01	1,066 5

The Woodl Owner Rela 281-210-33	ations 348		e Surte 100 77380						5	Ov	vne	er Num	ber	ISON FOL	NDATIO	
866-415-44 owner-relat	ions@ne	e wfield	i com									k Num			190966	
Call Center M-Th 8 004	Hours	2 20	DIAGOT									t Numb			207546	
F 8 00AM C	ST - 12.	OOPN	CST							Da	ite				08/31/1	_
Lease Number		_			_										Page 4 of 1	
Lease Name County, State	1	Prod Date	Product U O M	MKT Volu	me	Price	MKT Gross	Deduct	S MKT I	Vet	Туре	Payment	Owner Gros	is Owner Deduc	t Owner Ne	1
Entitled Interest 325532		mm/y	Factor				Ded Code	_				Decimal		1		
DESKINS 1H-7X GRADY, OK 0 00148521		03/17	MCF 1 0447	-18	3,873	3 192	-60,249 MK MG MG OKERE	CM -7,34 FL -6,33 ST -6,52 T3 -1,03 FG -1,50	3 12 8 92 5 79 3 17	70 16	RI2	0 0000000 0 0000000 0 0000000 0 0000000 0 000000	-89		0	21
325532 DESKINS 1H-7X GRADY, OK 0 00148521	c	95/17	G MCF 1 0447	18	873	3 192	OKEXC OKMAR OKPRC 60,249 ( MC	CS -33 CG -780 B1 NFXMC N M 7.343	7 06 2 83 0 16 1KT 36,67	0 15		0 00148521 0 00148521 0 00148521 0 00148521 0 00148521 0 00148521	89 4		5 7 88 2	0
325532 DESKINS 1H-7X	0	5/17	N	-110,	704	0 543	MG MGT MKT OKERR OKEXC OKMARG OKPROI -60,094 9	6,526           3         1,033           G         1,506           F         39           S         37           G         2           D         780	17 25 01 06 83 16	62		0 0000000 0 0000000 0 0000000 0 0000000 0 00148521 0 00148521 0 00148521 0 00148521 0 00148521	-89 2	0 00 0 00 0 00 0 00 0 00 0 00 0 00 0 0		
GRADY, OK 0 00148521 325532 DESKINS 1H-7X GRADY, OK	05		NGAL	110,7	704	0 543	MKTC MPROC OKERRI OKEXCS OKPROC 60,094 9	-50 -47 0 -1,000 8 NFXMC MH	76 01 51 28 CT 47,441			0 00000000 0 00000000 0 00148521 0 00148521 0 00148521 0 00148521	89 24	0 00 0 00 -0 07 -0 07 -1 45	-87 67	
0 00148521 925532 9ESKINS 1H-7X 9RADY, OK 00148521 25532	05	E	BLS	-14,3	98 4	7 024	MKTG MPROC OKERRF OKEXCS OKPROD -677,060 00 TAX	10,080 50 ( 47 5 1,000	76 01 51 28 -662,148	14 R	12 0	0 00000000 0 00000000 0 00148521 0 00148521 0 00148521 0 00148521 0 00148521	-1,005 58	0 00 0 00 0 07 1 46 -22 14	-983 44	
ESKINS 1H-7X RADY, OK 00148521	05/	17 6	BLS	14,39	98 47	024	677,060 00 TAX	14,911 8	662,148 1 6	4 R	- 1-	00148521 00148521	1,005 58	22 14	983 44	
25532 ESKINS 1H-7X RADY, OK 00148521	06/	M	CF 0446	-16,14	12 3	262	-52,654 81 MCM	NFXMC MKT	5		1	00148521	-78 18		-77 07	
5532 SKINS 1H-7X RADY, OK	06/1	M	CF 0446	16,14;	2 3	262	MFL MGT3 MKTG OKERRF OKEXCS OKMARG OKPROD 52,654 81	-5,502 57 -5,576 04 -852 54 -1,316 37 -34 45 -32 73 -2 42 -689 00 NFXMC MKT		RI2		00000000 00000000 00000000 00148521 00148521 00148521 00148521 00148521	78 19	0 00 0 00 0 00 0 00 -0 05 -0 05 0 00 -1 01	77 08	
8532 5532 560105 1H-7X	06/17			-94,399	04	93	MCM MFL MGT3 MKTG OKERRF OKEXCS OKMARG OKPROD -46,552 65	6,273 45 5,502 57 5,576 04 852 54 1,316 37 34 45 32 73 2 42 689 00 NFXMC MKT	-35,965 08	RI2		0000000 0000000 0000000 0000000 0148521 0148521 0148521 0148521 0148521	-69 11	0 00 0 00 0 00 0 00 0 00 0 00 0 05 0 05		
532 532 ADY, OK 532 532 ADY, OK	06/17			94,399	0 4	93	MKTG MPROC OKERRF OKEXCS OKPROD 46,552 65	-1,163 82 -8,612 33 -37 94 -36 04 -758 81 NFXMC MKT	35,965 07			0000000 0000000 0148521 0148521 0148521 0148521	69 11	0 00 0 00 -0 06 -0 05 -1 12	-67 88	
148521 32 KINS 1H-7X DY, OK 48521	06/17	O BBL	s	-11,419	43 77	6	MKTG MPROC OKERRF OKEXCS OKPROD -499,860 69 TAX	1,163 82 8,612 33 37 94 36 04 758 81	-488,848 78	RI2	0 00 0 00 0 00 0 00 0 00 0 00	000000 000000 148521 148521 148521 148521 148521	-742 42	0 00 0 00 0 06 1 13 -16 33	67 86 -726 09	

4 Waterway Sq The Woodlands Owner Relation	5 Texas 7	7380							Numb			340 - 1
281-210-3348 866-415-4470 te									Numb			09664
owner-relations Call Center Hou	Ins								Numbe	er		75469
M-Th 8 00AM C F 8 00AM CST	ST - 3 30P	M CST CST					Da	te				3/31/18
											Pa	ge 5 of 18
ease Number ease Name County, State	Prod Date mm/yy	Product U O M Factor	MKT Volume	Price	MKT Gross Ded Code	Deducts	MKT Net	Туре	Payment Decimal	Owner Gross	Owner Deduct	Owner Net
Entitled Interest 325532 DESKINS 1H-7X	06/17	O BBLS	11,419	43 776	499,860 69 TAX	11.011 91	488,848 78	RI2	0 00148521	742 41	16 34	726 07
GRADY, OK 0 00148521				3 1 10	-47,327 40	NEXMC MKT	-28,517 27	RI2	0 00148521	-70 30		-69 34
125532 DESKINS 1H-7X 3RADY, OK 0 00148521	07/17	G MCF 1 0500	-15,217	3110	-47,327 40 MCM MGT MGT3 MKTG OKERRF OKERCS	-5,702 39 -5,376 83 -5,068 45 -832 58 -1,183 19 -30 35	-20,517 27	RIZ	0 00000000 0 00000000 0 00000000 0 000000		0 00 0 00 0 00 0 00 0 00 -0 05 -0 02	
325532 DESKINS 1H-7X	07/17	G MCF	15,217	3 110	OKMARG OKPROD 47,327 40	-28 83 -2 29 -606 94 NFXMC MKT	28,517 27	RI2	0 00148521 0 00148521 0 00148521 0 00148521	70 30	0 00 -0 89 0 00	69 32
3RADY, OK 0 00148521		1 0500			MCM MFL MGT3 MKTG OKERRF OKEXCS OKMARG OKPROD	5,702 39 5,376 83 5,068 45 832 58 1,183 19 30 35 28 83 2 29 606 94			0 0000000 0 0000000 0 00000000 0 0000000		0 00 0 00 0 00 0 00 0 05 0 04 0 00 0 89	
325532 DESKINS 1H-7X GRADY, OK 0.00148521	07/17	N GAL	-79,621	0 532	-42,366 87 MKTG MPROC	NFXMC MKT -1,059 17 -7,826 91	-32,742 08	RI2	0 00148521	-62 94	0 00 0 00	-61 83
325532 DESKINS 1H-7X	07/17	N GAL	79,621	0 532	OKERRF OKEXCS OKPROD 42,366 87	-34 54 -32 81 -690 80 NFXMC MKT	32,742 08	ŔI2	0 00148521 0 00148521 0 00148521 0 00148521 0 00148521	62 93	-0 05 -0 05 -1 01	61 82
GRADY, OK 0 00148521		GAL			MKTG MPROC OKERRF OKEXCS	1,059 17 7,826 91 34 54 32 81 690 80			0 00000000 0 00000000 0 00148521 0 00148521 0 00148521		0 00 0 00 0 05 0 05 1 01	
325532 DESKINS 1H-7X GRADY, OK 0 00148521	07/17	OBBLS	-10,220	45 399	OKPROD -463,983 12 TAX	-10,220 20	-453,762 92	RI2	0 00148521	-689 12	-15 17	-673 95
325532 DESKINS 1H-7X GRADY, OK 0 00148521	07/17	O BBLS	10,220	45 399	463,983 12 TAX	10,220 20	453,762 92	RI2	0 00148521 0 00148521	689 12	15 16	673 96
325532 DESKINS 1H-7X GRADY, OK 0 00148521	08/17	G MCF 1 0565	-14,689	3 042	-44,680 87 MCM MFL MGT3	NFXMC MKT -5,561 37 -4,503 89 -4,943 11 -725 47	-27,212 91	RI2	0 00148521 0 00000000 0 00000000 0 00000000 0 000000	-66 36	0 00 0 00 0 00 0 00	-65 4€
325532	08/17	G	14,689	3 042	MKTG OKERRF OKEXCS OKMARG OKPROD 44,680 87	-1,117 02 -28 95 -27 50 -2 21 -578 94 NFXMC MKT	27,212 91	RI2	0 00000000 0 00148521 0 00148521 0 00148521 0 00148521 0 00148521	66 36	0 00 -0 04 -0 02 0 00 -0 84	65 4
GESKINS 1H-7X GRADY, OK 0 00148521		MCF 1 0565			MCM MFL MGT3 MKTG OKERRF OKEXCS OKMARG OKPROD	5,561 37 4,503 89 4,943 11 725 47 1,117 02 28 95 27 50 2 21 578 94			0 00000000 0 00000000 0 00000000 0 000000		0 00 0 00 0 00 0 00 0 00 0 00 0 04 0 02 0 00 0 00	
325532 DESKINS 1H-7X GRADY, OK 0 00148521	08/17	GAL	-78,249	0 609	-47,685 99 MKTG MPROC	-7,634 64	-38,001 95	RI2	0 00148521	-70 80	0 00	-69 5
325532	08/17	7 N	78,249	0 609	OKERRF OKEXCS OKPROE 47,685 95	-40 05 -38 05 -801 03	38,001 95	RI2	0 00148521 0 00148521 0 00148521	70 B	-0 06 -0 06 -1 18	
DESKINS 1H-7X GRADY, OK 0 00148521		GAL	10,248		MKTG MPROC OKERRF OKEXCS OKPROL	1,192 15 7,634 64 40 05 38 05			0 0000000 0 0000000 0 00148521 0 00148521 0 00148521	3	0 00 0 00 0 06 0 06 1 18	

The Woodi Owner Rela 281-210-33 866-415-44	ations 148									0	wne	er Numb	ber	SON FOUN	3340 -	
owner-relati Call Center	IONS@nev	e vfield	com									k Numb			90966	
M-Th 8 00A F 8 00AM C	MCST -:	3 30	PMCST								_	it Numb	er	2	07546	9
	51 - 12 0		CST							Da	ate				<u>B/31/1</u>	
Lease Number Lease Name		Prod	Product	MKT Volun	ne	Price	MKT Gross	Deduct	MKT						ige 6 of 1	8
County, State Entitled Interest 325532		Date m/yy	UOM Factor				Ded Code			Net	Туре	Payment Decimal	Owner Gross	Owner Deduct	Owner Ne	7
DESKINS 1H-7X GRADY, OK 0 00148521	ľ	8/17	O BBLS	-9	,959	46 812	-466,215	AX -10,266	-455,9	47 26	RI2	0 00148521	-692 43	-15 24	-677	19
325532 DESKINS 1H-7X GRADY, OK 0 00148521	°	8/17	O BBLS	9,	959	46 812	466,215 ד	55 AX 10,268	455,94	47 26	RI2	0 00148521	692 41		677 1	7
325532 DESKINS 1H-7X	0	9/17	G MCF	-15,	691	3 059	-47,993			7 62	RI2			15 24		
DESKINS 1H-7X GRADY, OK 0 00148521			1 0549				MG MG MG OKERI OKERI OKEXO	CM -6,743 FL -5,394 3T -5,994 T3 -795 FG -1,199 RF -29 CS -27 CG -2	93 99 21 02 85 07 61	., 03	RIZ	0 00000000 0 00000000 0 00000000 0 000000	-71 28	0 00 0 00 0 00 0 00 0 00 -0 04 -0 02	-70 3	7
325532 DESKINS 1H-7X GRADY, OK 0 00148521	09		G MCF 1 0549	15,6	191	3 059	OKPRC 47,993 ( MC	6,743	CT 27,247	7 62		0 00148521 0 00148521 0 00000000	71 26	0 00	70 34	
925532 DESKINS 1H-7X BRADY, OK	09/	17	SAL	-129,22	23	0 538	MF MG MGT MKT OKERR OKEXC OKMAR OKPRO -69,509 3	11         5,994           13         795 (           G         1,199 (           F         29 (           S         27 (           G         5,81 3           9         NFXMC MK	21 22 35 37 37 37 37 37 37 37 37 37 37	41	RI2	0 00000000 0 00000000 0 00000000 0 000000	-103 21	0 00 0 00 0 00 0 00 0 04 0 02 0 00 0 86	-101 27	
25532 ESKINS 1H-7X RADY, OK 00148521	09/1		AL	129,22	3 0	538	MKTC MPROG OKERRI OKEXCS OKPROL 69,509 38 MKTC	-9,260 6 -60 2 -57 2 -1,204 9 NFXMC MK	9 5 4 7 57,220	39 F	812 0	0 0000000 0 0000000 0 00148521 0 00148521 0 00148521 0 00148521	103 22	0 00 0 00 -0 08 -0 08 -1 78	101 28	
25532 ESKINS 1H-7X RADY, OK D0148521	09/1		BLS	-9,308	8 48	678	MPROC OKERRE OKEXCS OKPROD -453,091 29 TAX	9,260 60 60 25 57 24 1,204 97	-443,113 :	36 R	12 0	00000000 00000000 00148521 00148521 00148521 00148521 00148521	-672 93	0 00 0 00 0 08 0 08 1 78	-658 13	
5532 SKINS 1H-7X ADY, OK 10148521	09/1		us .	9,308	48	678	453,091 29 TAX	9,977 93	443,113 3	16 RI	2 0	00148521	672 95	-14 80	658 14	
5532 SKINS 1H-7X ADY, OK 0148521	10/17	M	2F 1642	-15,434	3	095	-47,771 67 MCM	NFXMC MKT -6,444 85	-27,562 2	7 RI	2 0	00148521	-70 95	14 81	-70 04	
532 ЖИХ 1н₋7Х АDY. ОК	10/17	G MC		15,434	30	95	MFL MGT MGT3 MKTG OKERRF OKEXCS OKMARG OKPROD 47,771 67	-5,347 48 -5,728 54 -868 91 -1,194 29 -29 38 -27 91 -2 32 -587 64 NFXMC MKT	27,562 26	RI2		00000000 0000000 0000000 0000000 000000	70 95	0 00 0 00 0 00 0 00 -0 04 -0 02 0 00 -0 85	70 03	
532 532 KINS 1H-7X DY, OK	10/17	N GAL	542	-117,345	0 54	11	MCM MGT MGT3 MKTG OKERRF OKEXCS OKMARG OKPROD -63,429 07	6,444 85 5,347 48 5,728 54 868 91 1,194 29 29 38 27 91 2 32 587 64 NFXMC MKT	-51,839 79	RI2		0000000 0000000 0000000 0000000 0148521 0148521 0148521 0148521	-94 19	0 00 0 00 0 00 0 00 0 00 0 00 0 04 0 02 0 02	-92 42	
148521							MKTG MPROC OKERRF OKEXCS OKPROD	-1,585 73 -8,834 30 -54 59 -51 87 -1,091 90			0 00	000000 000000 148521 148521 148521		0 00 0 00 -0 08 -0 08 -1 61		

**Rear Image** 

The Woodlands Owner Relations		380							Numb			340 - 1
281-210-3348 866-415-4470 to	oll free								Numbe			09664
owner-relations( Call Center Hou	@newfield c	mox					Re	mit	Numbe	r		75469
M-Th 8 00AM C	ST - 3 30P	M CST					Da	te				/31/18
F 8 00AM CST	- 12 00PM 0	.51									Pag	ge 7 of 18
ease Number		Product	MKT Volume	Price	MKT Gross	Deducts	MKT Net	Туре	Payment	Owner Gross	Owner Deduct	Owner Net
ease Name county, State intitled Interest	Prod Date mm/yy	Product U O M Factor			Ded Code				Decimal	94 18		92.41
25532 ESKINS 1H-7X	10/17	N GAL	117,345	0 541	63,429 07	NFXMC MKT	51,839 78	RI2	0 00148521	94 18	0.00	92 41
RADY, OK 00148521					MKTG MPROC OKERRF OKEXCS OKPROD	1,585 73 8,834 30 54 59 51 87 1,091 90	105 005 00	nia	0 0000000 0 0000000 0 00148521 0 00148521 0 00148521 0 00148521	-646 45	0 00 0 08 0 08 1 61	-632 24
25532 DESKINS 1H-7X BRADY, OK	10/17	O BBLS	-8,703	50 009	-435,250 18 TAX	-9,584 20	-425,665 98	RI2	0 00148521	-040 40	-14 22	
00148521			8,703	50 009	435,250 18		425,665 98	812	0 00148521	646 46		632 24
25532 DESKINS 1H-7X GRADY, OK 000148521	10/17	O BBLS	8,703	50 009	435,250 TO TAX	9,584 20	420,000 00		0 00148521		14 22	
25532	11/17	G MCF	-14,461	2 968	-42,915 26	NFXMC MKT	-26,227 91	RI2	0 00148521	-63 75	1	-62 85
DESKINS 1H-7X SRADY, OK 000148521		MCF 1 0642			MCM MFL MGT3 MKTG OKERRF OKEXCS OKMARG	-5,344 70 -4,298 69 -4,750 66 -624 33 -1,072 88 -27 89 -26 51 -2 17			0 00000000 0 0000000 0 00000000 0 000000		0 00 0 00 0 00 0 00 -0 04 -0 03 0 00	
325532 DESKINS 1H-7X	11/17	G MCF	14,461	2 968	OKPROD 42,915 26		26,189 08	RI2	0 00148521 0 00132297	56 77	-0.83	55 97
GRADY, OK 0 00132297		1 0842			MCM MFL MGT3 MKTG OKERRF OKERRF OKEXCS OKMARG OKPROD	5,212 57 4,192 42 4,633 21 608 90 1,072 88 28 27 26 85 2 17 565 37			0 0000000 0 0000000 0 0000000 0 0000000 0 000000		0 00 0 00 0 00 0 03 0 03 0 03 0 03 0 074	
325532 DESKINS 1H-7X GRADY, OK 0 00148521	11/17	GAL	-72,150	0 758	-54,697 25 MKTG MPROC		-44,923 05	RI2	0 00148521	-81 24	0.00	-1972
0 00148521 325532 DESKINS 1H-7X	11/17	NGAL	72,150	0 758	OKERRF OKEXCS OKPROD 54,697 25	-47 31 -44 94 -946 11 NFXMC MKT	44,879 94	RI2	0 00148521 0 00148521 0 00148521 0 00148521 0 00132297	72 3	-0 07 -0 07 -1 38	71 02
GRADY, OK 0 00132297			-7 827	55 322	MKTG MPROC OKERRF OKEXCS OKPROE -433,031 50	7,209 14 47 49 45 45 12 949 76		RI2	0 00000000 0 00000000 0 00132297 0 00132297 0 00132297 0 00132297	-643 1	0 00 0 00 0 06 1 23	-629 00
325532 DESKINS 1H-7X GRADY, OK 0 00148521	11/17	O BBLS	-7,827	55 322	TA)				0 00148521		-14 13	
325532 DESKINS 1H-7X GRADY, OK 0 00148521	11/17	O BBLS	7,827	55 322	433,031 50 TAX	1	423,499 04	5 R12	0 00148521 0 00148521	643 1	2 14 14	628 98
325532	12/17	G	-14,310	3 194	-45,703 4		-28,485 6	9 R12	0 00148521	-67 8	8	-66 91
DESKINS 1H-7X GRADY, OK 0 00148521		MCF 1 0722			MCN MFI MGT MGT	-4,643 86 T -4,651 68 3 -899 17	3				0 00 0 00 0 00 0 00 0 00	
325532	12/1	7 G	14,310	3 194	OKERRI OKEXC OKMARO OKPROI 45,703 4	F -30 20 S -28 70 G -2 15 D -605 5	3	4 RI	0 00148521 0 00148521 0 00148521 0 00148521 2 0 0013229		-0 04 -0 04 0 00 -0 89	
DESKINS 1H-7X GRADY, OK 0 00132297		MCF 1 0722			MCI MF MG MGT MKTI OKERR OKERR OKENC OKMAR	L 4,529 0 T 4,536 6 3 876 9 G 1,142 5 F 30 6 S 29 1	6 8 4 8 6		0 0000000 0 0000000 0 0000000 0 0000000 0 000000			

The Woodland Owner Relatio 281-210-3348 866-415-4470 owner-relations Call Center Ho	toll free s@newf							)wr She	ner Num	ber Der		3340 - 90966	1
M-Th 8 00AM ( F 8 00AM CST	CST - 3	30PM CST						len ate	nit Numb	er		07546	
							<u> </u>	ale				8/31/1	
Number Name	P	rod Produc	t MKT Volum	e Pric	e MKT Gross	Deducts	MKT Net	17	ype Payment	Owner Gross		age 8 of 1	
d Interest	m	ate UOM √yy Factor	1		Ded Code			1	Payment Decimal	Owner Gross	Owner Deduct	Owner Ne	t
2 NS 1H-7X Y, OK	12	17 N GAL	-66,3	323 07	18 -47,597	26 NFXMC MK	T -38,367 8	35 R	0 00148521	-70 70			
2 NS 1H-7X	12/		66,3	23 0 71	MKT MPRO OKERR OKEXC OKPRO 8 47,597 2	C -7,172 59 F -40 43 S -38 40 D -808 49	9 3 0 9		0 00000000 0 00000000 0 00148521 0 00148521 0 00148521		0 00 0 00 -0 06 -0 06 -1 19	-69 :	39
2297		GAL			MKT MPRO OKERR OKEXC	G 1,189 93 C 6,995 27 F 40 60 S 38 57	3	2 RI	0 00000000 0 00000000 0 00132297	62 95	0 00 0 00 0 05	61 7	79
NS 1H-7X 7, OK 3521	12/	O BBLS	-7,60	56 72	OKPROI	812 04	-421,728 8	RI	0 00132297 0 00132297 2 0 00148521 0 00148521	-640 50	0 05 1 06 -14 09	-626 4	1
IS 1H-7X , OK 521	12/1	7 O BBLS	7,60	3 56 72	431,220 78 TAX		421,728 87	RI2	2 0 00148521 0 00148521	640 51	14 09	626 42	2
S 1H-7X OK	01/1	MCF	-14,21	4 3 102	-44,092 75	NFXMC MKT	-27,116 54	RI2	0 00148521	-65 48	1	-64 54	
521 521 6 1H-7X OK 97	01/18	G MCF 1 0635	14,214	3 102	MCM MFL MGT MKTG OKERF OKEXCS OKMARG OKPROD 44,092 75 MCM	-5,216 65 -4,507 73 -4,638 84 -896 54 -1,102 32 -28 84 -27 39 -2 14 -576 70 NFXMC MKT 5,087 68	27,076 74	RI2		58 33	0 00 0 00 0 00 0 00 -0 00 -0 04 -0 04 -0 04 -0 86	57 51	
1H-7X 0K 21	01/18	N GAL	-67,590	0 736	MFL MGT3 MKTG OKERRF OKKXCS OKMARG OKPROD -49,758 16 MKTG	4,396 29 4,522 21 874 38 1,102 32 29 21 27 76 2 14 584 25 NFXMC MKT	-40,449 26	RI2	0 00000000 0 0000000 0 0000000 0 0000000	-73 90	0 00 0 00 0 00 0 00 0 00 0 03 0 03 0 03	-72 53	
1H-7X % 7	01/18	N GAL	67,590	0 736	MPROC OKERRF OKERCS OKPROD 49,758 16 MKTG	-1,243 96 -7,151 07 -42 61 -40 48 -852 14 NFXMC MKT	40,409 81	RI2	0 00000000 0 00000000 0 00148521 0 00148521 0 00148521 0 00132297	65 85	0 00 0 00 -0 06 -0 06 -1 25	64 63	
/ IH-7X K	01/18	O BBLS	-7,465	62 634	MR1G MPROC OKERRF OKEXCS OKPROD -467,552 16 TAX	1	-457,263 26	12	0 00000000 0 00000000 0 00132297 0 00132297 0 00132297 0 00132297 0 00148521	-694 42	0 00 0 00 0 05 0 05 1 12	-679 14	
H-7X	01/18	。				-10,288 90		1	0 00148521		-15 28		
H-7X <		BBLS	7,465	62 634	467,552 16 TAX	10,288 90	457,263 26 F		0 00148521 0 00148521	694 43	15 26	679 17	
H-7X	1 14	G MCF 1 0751	9,069	3 498	31,725 21 MCM MFL	NFXMC MKT 3,433 53 3 133 60	20,386 51 R	0	0 00148521	47 13	0.00	46 48	
					MGT MGT3 MKTG OKERRF OKEXCS OKMARG OKPROD	3,133 60 3,051 76 463 88 793 13 21 64 20 56 1 36 432 85		000000	00000000 00000000 00000000 00000000 000148521 00148521 00148521 00148521		0 00 0 00 0 00 0 02 0 02 0 02 0 02		

**Rear Image** 

4 Waterway Squa The Woodlands Owner Relations	Texas 77	380							Numbe	HARRISC		340 - 1
281-210-3348							Che	eck	Numbe	r	19	09664
866-415-4470 tol owner-relations@	newfield o	om							Number		20	75469
Call Center Hour M-Th 8 00AM CS	s						Dat	_			08	/31/18
F 8 00AM CST -	12 00PM	CST									Pag	e 9 of 18
ease Number	Prod	Product	MKT Volume	Price	MKT Gross	Deducts	MKT Net	Туре	Payment	Owner Gross	Owner Deduct	Owner Net
ease Name ounty, State intitled Interest	Date	U O M Factor			Ded Code				Decimal			
25532	02/18	G MCF	-9,069	3 498	-31,725 21	NFXMC MKT	-20,386 51	R12	0 00148521	-47 13		-46 48
DESKINS 1H-7X SRADY, OK 00148521		1 0751			MCM MFL MGT MGT3 MKTG OKERRF OKERCS OKMARG	-3,433 53 -3,133 60 -3,051 76 -463 88 -793 13 -21 64 -20 56 -1 36 -432 85			0 00000000 0 0000000 0 0000000 0 0000000		0 00 0 00 0 00 0 00 -0 00 -0 02 -0 02 -0 02 -0 02 -0 61	
325532 DESKINS 1H-7X GRADY, OK 0 00132297	02/18	G MCF 1 0751	9,069	3 498	OKPROD 31,725 21 MCM MFL	NFXMC MKT 3,348 65 3,056 13	20,358 36	RI2	0 00132297 0 00000000 0 00000000	41 95	0 00	41 39
	02/18	G	-9,119	3 472	MGT MGT3 MKTG OKERRF OKEXCS OKMARG OKPROD -31,659 74	2,976 32 452 41 793 13 21 89 20 80 1 36 437 83 NFXMC MKT	-20,547 90	RI2	0 0000000 0 0000000 0 0000000 0 00132297 0 00132297 0 00132297 0 00132297 0 00132297	-47 02	0 00 0 00 0 02 0 02 0 02 0 02 0 02	-46 35
DESKINS 1H-7X GRADY, OK 0 00148521		MCF 1 0751			MCM MFL MGT MGT3 MKTG OKERRF OKEXCS	-3,433 53 -2,906 74 -3,051 76 -461 88 -791 50 -21 81 -20 71			0 00000000 0 0000000 0 0000000 0 0000000		0 00 0 00 0 00 0 00 0 00 -0 02 -0 02	
325532 DESKINS 1H-7X	02/18	N GAL	-43,867	0 691	OKMARG OKPROD -30,301 47 MKTG	-1 37 -436 12 NFXMC MKT -757 54	-24,258 12	RI2	0 00148521 0 00148521 0 00148521 0 00148521	-45 02	0 00 -0 63 0 00	-44 23
GRADY, OK 0 00148521 325532	02/18	2	43,629	0 691	MPROC OKERRF OKEXCS OKPROD 30,137 14	-4,737 69 -25 56 -24 29 -511 27 NFXMC MKT	24,126 83	RI2	0 0000000 0 00148521 0 00148521 0 00148521 0 00148521	44 78	0 00 -0 03 -0 02 -0 74	44 00
DESKINS 1H-7X GRADY, OK 0 00148521	0210	GAL			MKTG MPROC OKERRF OKEXCS OKPROD	753 43 4,711 72 25 43 24 16 508 51			0 00000000 0 00000000 0 00148521 0 00148521 0 00148521		0 00 0 00 0 02 0 02 0 74	
325532	02/18	N	-43,629	0 691	-30,137 14	NFXMC MKT	-24,126 83	RI2	0 00148521	-44 78		-44 00
DESKINS 1H-7X GRADY, OK 0 00148521 325532	02/18	GAL	43,629	0 691	MKTG MPROC OKERRF OKEXCS OKPROD 30,137 14	-753 43 -4,711 72 -25 43 -24 16 -508 51 NFXMC MKT	24,102 74	RI2	0 00000000 0 00000000 0 00148521 0 00148521 0 00148521 0 00132297	39 88	0 00 0 00 -0 02 -0 02 -0 74	39 17
DESKINS 1H-7X GRADY, OK 0 00132297		GAL			MKTG MPROC OKERRF OKEXCS OKPROD	753 43 4,595 24 25 54 24 26 510 84	-284,182 30	RI2	0 00000000 0 00000000 0 00132297 0 00132297 0 00132297 0 00148521	-431 56	0 00 0 00 0 02 0 02 0 02 0 67	-422 06
325532 DESKINS 1H-7X GRADY, OK 0 00148521	02/18	BBLS	-4,741	61 293	-290,577 06 TAX	-6,394 76			0 00148521		-9 50	
325532 DESKINS 1H-7X GRADY, OK 0 00148521	02/18	BBLS	4,741	61 293	290,577 06 TAX	1	284,182 30	RI2	0 00148521	431 57	9 50	422 07
325532 DESKINS 1H-7X GRADY, OK 0 00148521	03/14	G MCF 1 0419	-11,035	2 486	-27,429 25 MCM MFL MGT MGT3 MKTG OKERR	-3,983 51 -2,575 15 -3,540 59 -508 63 -685 73	-15,776 52	2 R12	0 00000000 0 00000000 0 00000000 0 000000	-40 75	0 00 0 00 0 00 0 00 -0 02	
					OKERRI OKEXCS OKMARG OKPROL	-15 98			0 00148521 0 00148521 0 00148521		-0 02 0 00 -0 48	

The Woodlan Owner Relate 281-210-3348 866-415-4470	one	5 /	, 560						<u>Ow</u>	ne	r Numb	ber	SON FOUL	8340 -	
owner-relation	ns@nowf	ield d	om								< Numb		1	90966	4
Call Center H M-Th 8 00AM	CST-3	30PI	MCST								Numb	er	2	207546	9
F 8 00AM CS	T - 12 00	PM	CST						Dat	e				8/31/18	
Lease Number Lease Name	P	Tod	Product	MKT Volum	e Pri	ce MKT Gross	Deducts	MKT N	t [7	Гуре		Owner Gross		ge 10 of 1	
County, State Entitled Interest	m	ate n∕yy	U O M Factor			Ded Code					Payment Decimal	officer offices	Owner Deduct	Owner Net	
325532 DESKINS 1H-7X GRADY, OK	03		G MCF 1 0419	11,0	036 24			1	32	RI2	0 00148521	40 74		40 2	22
0 00148521				1		1	ICM 3,983 MFL 2,570	86	1		0 00000000		0 00		
	1	1				M	AGT 3,540 3T3 508 CTG 685	57		- 1	0 00000000		0 00		
		1			1		RF 16	83		- 1	0 00000000 0 00148521		0 00		
				Í		OKMA	RG 1	66		- 1	0 00148521 0 00148521		0 02		1
325532 DESKINS 1H-7X	03/	18 0	3 MCF	-11,0	36 24	85 -27,425			32 F	- 1	0 00148521 0 00148521	-40 74	0 48		
GRADY, OK 0 00148521			0419				CM -3.983	51		1	0 00000000	-40 /4	0 00	-40 2	-
						M	IFL -2,570 GT -3,540	86 59	1	- 13	0 00000000		0 00 00 0 00		
						MG	T3 -508 TG -685	64			0 00000000		0 00		
						OKER OKEX OKMAI	CS	98		- 18	0 00148521		-0 02		1
325532	03/1	18 G		11.0	36 2 48	OKPRO	-336 -	14		10	0 00148521		0 00		1
DESKINS 1H-7X GRADY, OK		N	CF 0419	11,0	240				96 R	12 0	0 00132297	36 28	-040	35 80	2
00132297		1				M	CM 3,885 0 FL 2,507 3	31					8.00		
					1	MG	T3 495 9	9		0	000000000		0 00 00 0 00 00 00 00 00 00 00 00 00 00		1
			1			OKER	RE 17.0	9		10	000000000000000000000000000000000000000		0 00		1
						OKEX	(GI 16	3		0	00132297		0 02		1
25532 ESKINS 1H-7X	03/1		AL	-49,52	8 0 65	2 -32,268	36 NFXMC MK	8 T -25,406 8	9 RI	2 0	00132297	17.0.1	0 44		1
RADY, OK 00148521		G				мкт	6 806 7	1			000000000	-47 94		-47 10	1
00110021						MPRC OKERF	-5.480 6	2		10	000000000		0 00 0 00 -0 04		1
25532						OKEXC	RF -267 S -254 D -5357	5		0	00148521 00148521		-0 02		1
ESKINS 1H-7X RADY, OK	03/18	B N G/	NL	49,53	6 0 65:	32,273 5		25,411 4	B RI	2 0	00148521	47 94	-0 78	47 10	
00148521					1	MKT	G 806 84 C 5,480 96	1	1	0	00000000	1	0.00		1
		1	1			MPRO OKERR OKEXC	F 2679 S 2545			0	00000000 00148521		0 00		1
25532 ESKINS 1H-7X	03/18	N	-	-49,536	0 652	OKPRO	D 535 85	5		101	00148521 00148521	1	0 02		l i
RADY, OK		GA	L I		1			1	RI2		00148521	-47 94	1	-47 10	1
00148521						MKTO MPROO OKERRI	-5,480 96 -26 79			80	00000000 00000000 00148521		0 00		
						OKEXC	-25 45			00	00148521		-0 04 -0 02		
5532 SKINS 1H-7X	03/18	GA	L	49,536	0 652	32,273 5		25,385 43	RI2		00148521	42 68	-0 78	44.00	
RADY, OK 00132297			-			мкто				00	0000000		0.00	41 92	
	1					OKERRE	5,345 46			00	000000000000000000000000000000000000000		000		
5532	03/18	0	-		0.00	OKEXCE	5 25 58 538 56			00	0132297	1	0 03 0 02 0 71	1	
SKINS 1H-7X ADY, OK	100010	BBL	.s	-7,158	62 036	-444,043 53		-434,271 72	RI2		0148521	-659 49	0/1	-644 97	
0148521						TAX	-9,771 81		1	00	0148521		-14 52		
532 SKINS 1H-7X	03/18	OBBL		7,158	62 036	444,043 53		434,271 72	RI2	100	0148521	050.50		1	
ADY, OK 0148521		BBL				TAX	9,771 81		1312	1	0148521	659 50		644 99	
532	0.000									0	0,40521		14 51	1	
SKINS 1H-7X ADY, OK	04/18	G MCF	-	-7,264	2 423	-17,598 76	NFXMC MKT	-8,754 97	RI2	0 00	0148521	-26 14	1	-25 84	
148521		1 01	87			MCM MFL	-2,984 38			0 00	0000000		0 00		
			1	ĺ		MGT MGT3	-2,117 72 -2,652 55 -449 43			0.00	0000000	[	0 00		
						MKTG	-449 43 -439 97 -9 40		1	0 00	0000000		0 00		
						OKEXCS	-8 92			0 00	0148521	1	-0 01		
		_				OKPROD	-1 10 -187 89			0.00	0148521		0 00		
													-5 20		

**Rear Image** 

The Woodlands Owner Relation		/ 380							Numb			340 - 1
281-210-3348 866-415-4470 to								_	Numbe			09664
owner-relations Call Center Hou	@newfield						Re	mit	Numbe	er	20	75469
M-Th 8 00AM C F 8 00AM CST	ST - 3 30P	MCST					Da	te			08	/31/18
F 8 ODAM CST	- 12 00-101	031									Page	e 11 of 18
ease Number	Prod	Product	MKT Volume	Price	MKT Gross	Deducts	MKT Net	Туре	Payment	Owner Gross	Owner Deduct	Owner Net
ease Name County, State Entitled Interest	Date	U O M Factor			Ded Code				Decimal			
325532 DESKINS 1H-7X	04/18	G MCF	7,264	2 423	17,598 76	NFXMC MKT	8,737 92	RI2	0 00132297	23 29		23 03
GRADY, OK 0 00132297		1 0187			MCM MFL MGT3 MKTG OKERRF OKERRF OKEACS OKMARG	2,910 60 2,065 36 2,586 98 438 32 439 97 9 60 9 11 1 09			0 0000000 0 0000000 0 0000000 0 0000000 0 000000		0 00 0 00 0 00 0 00 0 00 0 01 0 01 0 00	
325532 DESKINS 1H-7X	04/18	N GAL	-53,682	0 509	OKPROD -27,343 46	191 95 NFXMC MKT	-22,088 04	RI2	0 00132297 0 00148521	-40 62	0 24	-39 92
GRADY, OK 0 00148521					MKTG MPROC OKERRF OKEXCS OKPROD	-683 58 -4,072 78 -23 27 -22 11 -465 41			0 0000000 0 0000000 0 00148521 0 00148521 0 00148521		0 00 0 00 -0 02 -0 02 -0 66	
325532 DESKINS 1H-7X	04/18	GAL	53,682	0 509	27,343 46	NFXMC MKT	22,066 28	RI2	0 00132297	36 17		35 53
GRADY, OK 0 00132297					MKTG MPROC OKERRF OKEXCS OKPROD	683 59 3,972 09 23 37 22 20 467 42			0 0000000 0 0000000 0 00132297 0 00132297 0 00132297		0 00 0 00 0 02 0 02 0 60	
325532 DESKINS 1H-7X GRADY, OK 0 00148521	04/18	BBLS	-5,832	65 453	-381,697 24 TAX	-8,398 67	-373,298 57	RI2	0 00148521 0 00148521	-566 89	-12 46	-554 43
325532 DESKINS 1H-7X GRADY, OK 0 00148521	04/18	O BBLS	5,832	65 453	381,697 24 TAX	8,398 67	373,298 57	RI2	0 00148521 0 00148521	566 89	12 46	554 43
325532	05/18	G	-11,134	2 482	-27,638 84	NFXMC MKT	-15,185 22	RI2	0 00148521	-41 06		-40 57
DËSKINS 1H-7X GRADY, OK 0 00148521 325532	05/18	MCF 1 0083	11,134	2 482	MCM MFL MGT3 MKTG OKERRF OKERRF OKMARG OKPROD 27,638 84	-3,944 74 -3,359 73 -3,506 13 -690 97 -16 23 -15 41 -1 67 -324 44 NFXMC MKT	15,159 26	RI2	0 00000000 0 00000000 0 00000000 0 000000	36 56	0 00 0 00 0 00 0 00 -0 02 -0 02 0 00 -0 45	36 10
325532 DESKINS 1H-7X GRADY, OK 0 00132297	05/18	MCF 1 0083	-49,515		27,558 64 MCM MFL MGT3 MKTG OKERRF OKEXCSS OKMARG OKPROD -38,535 98	3,847 22 3,276 67 3,419 45 591 18 690 97 16 50 15 68 1 67 330 09 NFXMC MKT	-31,467 87		0 00000000 0 00000000 0 00000000 0 000000	-57 25	0 00 0 00 0 00 0 00 0 00 0 02 0 02 0 02	-56 18
325532 DESKINS 1H-7X GRADY, OK 0 00148521	00/18	GAL	-40,010	0,73	MKTG MPROC OKERRF OKEXCS	-963 40 -5,393 78 -33 14 -31 49			0 00000000 0 00000000 0 00148521 0 00148521 0 00148521		0 00 0 00 -0 05 -0 04 -0 98	
325532 DESKINS 1H-7X GRADY, OK 0 00132297	05/18	N GAL	49,515	0 778	OKPROD 38,535 98 MKTG MPROC	-662 85 NFXMC MKT 963 40 5,260 43	31,437 38	RI2	0 00132297	50 97	-0 98 0 00 0 00 0 04	50 0
325532 DESKINS 1H-7X GRADY, OK	05/18	O BBLS	-5,792	69 094	OKERRF OKEXCS OKPROD -400,177 99 TAX	33 27 31 61 665 51 -8,804 18	-391,373 81	RI2	0 00132297 0 00132297 0 00132297 0 00132297 0 00148521 0 00148521	-594 34	-13 10	-581 2
0 00148521 325532	05/18	0	5,792	69 094	400,177 99		391,373 81	R12	0 00148521	594 35		581 2
DESKINS 1H-7X GRADY, OK	1	BBLS			TAX	8,804 18		1	0 00148521		13 09	

4 Waterway Squa The Woodlands Owner Relations	Texas 77	380					Ōw	ner	Numb	er		340 - 1	
281-210-3348 866-415-4470 toli	free						_	_	Numb			909664	
owner-relations@ Call Center Hours						-			Numbe	er		075469	
M-Th 8 00AM CS F 8 00AM CST - 1	T - 3 30PM	N CST					Da	te				3/31/18 e 12 of 18	
ease Number ease Name	Prod	Product U O M	MKT Votume	Price	MKT Gross	Deducts	MKT Net	Туре	Payment Decimal	Owner Gross	Owner Deduct	Owner Net	
ounty, State ntitled Interest	mm/yy	Factor			Ded Code				0 00148521	43 54		41 73	
25532 ESKINS 1H-7X	06/18	G MCF	10,315	2 842	29,319 06 MCM	4 062 88	15,818 47	RI2	0 00148521	43 54	0.00	4173	
RADY, OK 00148521		1 0072			MFL	3 275 05		- 1	0 00000000		0 00 0 00 0 00		
					MGT3 MKTG	3,611 21 580 54 732 97			0 00000000		0 00		
					MLTR3 OKERRF	877 76 16 91			0 00148521 0 00148521		1 28		
					OKEXCS	16 07			0 00148521 0 00148521		0 02		
25532	06/18	G	-10,315	2 842	OKPROD -29,319 06	338 24 NFXMC MKT	-15,818 47	RI2	0 00148521	-43 54	0 49	-41 73	
ESKINS 1H-7X RADY, OK	00/18	MCF 1 0072	10,010		MCM	-4,062 88			0 00000000		0 00		
00148521			1		MFL	-3,275 05 -3,611 21 -580 54			0 0000000000000000000000000000000000000		0 00 0 00		
					MGT3 MKTG	-580 54 -732 97 -877 76			0 00000000 0 00000000 0 00148521		0 00 0 00 -1 28		
					MLTR3 OKERRF	-16 91			0 00148521		-1 28 -0 02 -0 02		
					OKEXCS	-16 07 -1 55			0 00148521 0 00148521		0 00		
25532	06/18	G MCF	10,315	2 842	OKPROD 29,319 06	-338 24 NFXMC MKT	15,791 24	RI2	0 00148521 0 00132297	38 80	-045	37 17	
BESKINS 1H-7X BRADY, OK		MCF 1 0072			MCM	3,962 44			0 00000000		0 00 0 00		
00132297					MFL	3,194 08 3,521 94			0 00000000		0 00		
					MGT3 MKTG MLTR3	566 19 732 98 877 76			0 00000000 0 00000000 0 00132297		0.00		
					OKERRF	17 20 16 34			0 00132297 0 00132297		1 14 0 02 0 02	1	
					OKMARG	1 55			0 00132297		0 00 0 45		
25532	06/18	N	70,131	0 565	39,633 99	NFXMC MKT	32,343 24	RI2	0 00148521	58 86		57 77	
DESKINS 1H-7X GRADY, OK		GAL			MKTG	990 85 5,569 19			0 00000000		0.00		
00148521					OKERRF	34 07 32 36			0 00148521 0 00148521	1	0 00 0 05 0 04		
			-70,131	0 565	OKPROD -39,633 99	681 30 NFXMC MKT	-32,343 24	RI2	0 00148521	-58 86	1 00	-57 77	
325532 DESKINS 1H-7X	06/18	GAL	-70,131	0.565	MKTG	-990 85	-52,545 24	1.12	0 00000000		0.00		
GRADY, OK 00148521					MPROC	-5,569 19 -34 07			0 00000000 0 00148521		0 00		
		1		. I	OKEXCS OKPROD	-32 36 -681 30			0 00148521 0 00148521		-0 04 -1 00	]	
325532 DESKINS 1H-7X	06/18	NGAL	70,131	0 565	39,633 99	NFXMC MKT	32,311 88	RI2	0 00132297	52 44		51 46	
GRADY, OK 00132297					MKTG MPROC	990 85 5,431 50			0 0000000000000000000000000000000000000	1	0 00 0 00 0 04		
		1			OKERRF OKEXCS	34 20 32 49			0 00132297		0.04		
325532	06/18	0	5,110	66 459	OKPROD 339,601 50	684 05	332,129 36	RI2	0 00132297	504 36	0.90	493 26	
DESKINS 1H-7X SRADY, OK		BBLS	5,110		TAX	7,472 14			0 00148521		11 10		
0 00148521													
325532 DESKINS 1H-7X	06/18	OBBLS	-5,110	66 459	-339,601 50		-332,129 36	RI2	0 00148521	-504 36		-493 26	
GRADY, OK 0 00148521					TAX	-7,472 14			0 00148521		-11 10		
325532	06/18	0	5,110	66 459	339,601 50		332,129 36	RI2	0 00148521	504 36	1	493 25	
DESKINS 1H-7X GRADY, OK		OBBLS			ТАХ	7,472 14			0 00148521		11 11		
0 00148521				l									
334591 FERGUSON 1H-14X	06/18	G MCF	325	2 990	972 29	NFXMC MKT	586 82	RI2	0 01044737	10 16	0.00	9 69	
GARVIN, OK 0 01044737		1 0542			MCM MFL	120 11 132 45			0 00000000		0.00		
					MGT MKTG	32 48 24 31 31 01			0 00000000 0 00000000 0 00000000		0 00 0 00 0 00		
		1			MLTR3 MTT OKERRE	31 01 0 00 0 66			0 0000000000000000000000000000000000000		0 00		
					OKERRF OKEXCS OKMARG	0 66 0 62 0 05			0 01044737		0 00		
					OKMARG	45 94		1	0 01044737	1	0 47	1	i i

4 Waterway Sq The Woodlands Owner Relation	5 Texas	77380								SHARRIS		
281-210-3348 866-415-4470 te	oll free								er Numl			3340 - 1
owner-relations Call Center Hou	@newfie							_	nit Numb			909664
M-Th 8 00AM C F 8 00AM CST	ST - 3 3	OPM CST						ate				075469
	- 12 OOF	VI C3 I						ale	·			8/31/18
Lease Number	Pro	d Product	MKT Volume	Price	MKT Gross	Deducts	MKT Net	12				ge 13 of 18
Lease Name County, State Entitled interest 334591	Date mm/	B UOM Factor			Ded Code			Ту	Payment Decimal	Owner Gross	Owner Deduct	Owner Net
FERGUSON 1H-14X GARVIN, OK	06/1	GAL	2,27	9 0 587	1,338 6			28 RI	2 0 01044737	13 99		13 11
0 01044737 334591 FERGUSON 1H-14X GARVIN, OK	06/1	BBLS		1 66 359	MKTC MPROC OKERR OKEXCS OKPROE 68 35	2 148 44 1 19 5 1 10 83 3	5 9 3	3 Ri	0 00000000 0 00000000 0 01044737 0 01044737 0 01044737 2 0 01044737	0 70	0 00 0 00 0 01 0 01 0 86	0 65
0 01044737					TAX	4 92			0 01044737		0 05	
334591 FERGUSON 1H-14X GARVIN, OK 0 01044737	06/18	O BBLS	17	9 66 459	11,913 48 TAX	1	11,055 6	8 RI:	2 0 01044737 0 01044737	124 47	8 95	115 52
335081 TINA 1H-26X	06/18	MCF	13,912	2 2 957	41,144 97	NFXMC MKT	25,163 8		0 02138135	879 74		808 03
GARVIN, OK 0 02138135		1 0609			MCM MFL MGT MKTG MLTR3 MTT OKERRF OKERCS OKMARG OKPROD	4,894 43 5,439 66 1,331 58 1,028 62 1,326 97 0 00 28 15 26 74 2 09			0 00000000 0 0000000 0 0000000 0 02138135 0 0000000 0 02138135 0 02138135 0 02138135		0 00 0 00 0 00 28 37 0 00 0 60 0 60 0 60 0 04	
335081 FINA 1H-26X SARVIN, OK 0 02138135	06/18	N GAL	85,335	0 637	54,323 30 MKTG MPROC OKERRF OKEXCS	1,970 66 NFXMC MKT 1,358 08 7,394 27 46 93 44 58	42,283 88	RI2	0 02138135 0 02138135 0 00000000 0 00000000 0 02138135 0 02138135	1,161 50	42 13 0 00 0 00 1 00	1,089 31
335081 FINA 1H-26X SARVIN, OK 02138135	06/18	O BBLS	911	66 359	OKPROD 60,471 20 TAX	3,285 03	56,117 11	RI2	0 02138135	1,292 96	0 95 70 24 93 10	1,199 86
98091 ERGUSON 2H-14X	06/18	G	. 20,810	2 988	62,182 54	NFXMC MKT	39,805 22	RI2	0.00655653	407.74		
98091 ERGUSON 2H-14X	06/18	MCF 1 0684	140,524	0 608	MCM MFL MKTG MLTR3 MTT OKERRF OKEXCS OKMARG OKPROD 85,373 76	7,567 40 8,400 43 2,059 33 1,554 56 1,984 86 0 00 42 17 40 06 3 12 843 41 NFXMC MKT	70,256 10	RI2	0 00055653 0 0000000 0 0000000 0 0000000 0 0000000	407 71	0 00 0 00 0 00 0 00 0 00 0 27 0 25 0 02 5 53	401 64 549 15
ARVIN, OK 00655653	00000				MKTG MPROC OKERRF OKEXCS OKPROD	2,134 35 11,524 37 73 85 70 16 1,476 99			0 00000000 0 00000000 0 00655653 0 00655653 0 00655653		0 00 0 00 0 47 0 44 9 69	
6091 ERGUSON 2H-14X ARVIN, OK 00655653	06/18	O BBLS	1	66 361	80 96 TAX	1 78	79 18	RI2	0 00655653 0 00655653	0 52	0 01	0 51
98091 ERGUSON 2H-14X ARVIN, OK 00655653	06/18	O BBLS	4,961	65 359	324,261 67 TAX	7,134 91	317,126 76	RI2	0 00655653 0 00655653	2,126 04	46 77	2,079 27
8093 RGUSON 3H-14X RVIN, OK 20654956		G MCF 1 0684	22,754	2 988	67,993 49 MCM	NFXMC MKT 8,274 57	43,524 95		0 00654956	445 31	0.00	438 70
					MFL MGT MLTR3 MLTR3 OKERRF OKEXCS OKMARG OKPROD	9,185 45 2,251 78 1,699 84 2,170 34 0 00 46 11 43 81 3 42 922 23			0 00000000 0 00000000 0 00000000 0 000000		0 00 0 00 0 00 0 00 0 00 0 00 0 29 0 27 0 02 6 03	

The Woodlands Owner Relations	re Place S Texas 77	380						-	Numb			340 - 1	
281-210-3348 866-415-4470 toll	free								Numb			09664	
owner-relations@ Call Center Hours									Numbe	er		075469	
M-Th 8 00AM CS F 8 00AM CST - 1	T - 3 30PM	NICST CST					Dat	e				3/31/18 e 14 of 18	
ease Number ease Name	Prod Date	Product U O M	MKT Volume	Price	MKT Gross Ded Code	Deducts	MKT Net	Туре	Payment Decimal	Owner Gross	Öwner Deduct	Owner Net	
ounty, State ntitled Interest	mm/yy	Factor			93,351 94	NFXMC MKT	76,821 48	RI2	0 00654956	611 42		599 82	
98093 ERGUSON 3H-14X :ARVIN, OK 00654956	06/18	N GAL	153,656	0 608	93,351 94 MKTG MPROC OKERRF OKERCS OKPROD	2,333 80 12,601 32 80 75 76 72 1,615 01	76,62146	RIZ	0 00000000 0 00000000 0 00654956 0 00654956 0 00654956		0 00 0 00 0 51 0 49 10 60		
98093 ERGUSON 3H-14X SARVIN, OK 00654955	06/18	O BBLS	5,146	65 359	336,332 21 TAX	7,400 50	328,931 71	RI2	0 00654955 0 00654955	2,202 84	48 47	2,154 37	
98095 ERGUSON 4H-14X SARVIN, OK 00692560	06/18	G MCF 1 0684	31,767	2 981	94,710 54 MCM MFL MGT MLTR3 MLTR3 MITT OKERRF OKEXCS OKMARG	NFXMC MKT 11,351 20 12,610 26 3,089 03 2,367 77 3,029 96 0 00 64 63 61 40 4 77	61,022 91	RI2	0 00692560 0 0000000 0 0000000 0 0000000 0 000000	655 93	0 00 0 00 0 00 0 00 0 00 0 00 0 40 0 43 0 43	646 12	
198095 ERGUSON 4H-14X SARVIN, OK 9 00692560	06/18	N GAL	204,068	0 607	OKPROD 123,928 57 MKTG MPROC OKERRF OKERCS OKPROD	1,292 60 NFXMC MKT 3,098 21 17,286 72 106 64 101 31 2,132 84	101,443 58	RI2	0 00692560 0 00692560 0 00000000 0 00000000 0 00692560 0 00692560 0 00692560	858 27	8 95 0 00 0 75 0 71 14 77	842 04	
998095 ERGUSON 4H-14X SARVIN, OK 00692557	06/18	O BBLS	2	66 363	120 78 TAX	2,132 84	118 12	RI2	0 00692557	0 82	0 02	0 80	
998095 FERGUSON 4H-14X SARVIN, OK 0 00692557	06/18	O BBLS	6,484	65 359	423,796 63 TAX	9,325 03	414,471 60	RI2	0 00692557	2,935 04	64 58	2,870 46	
998097 FERGUSON 5H-14X SARVIN, OK 9 00709645	06/18	G MCF 1 0684	34,293	2 981	102,242 22 MCM MFL MGT MKTG MLTR3 MTT OKERRF OKEXCS OKMARG OKPACD	NFXMC MKT 12,253 88 13,613 07 3,334 67 2,556 05 3,270 91 0 00 69 77 66 28 5 15 1,395 39	65,877 76	RI2	0 00709645 0 00000000 0 0000000 0 0000000 0 000000	725 54	0 00 0 00 0 00 0 00 0 00 0 00 0 47 0 45 0 03 9 91	714 68	
398097 FERGUSON 5H-14X GARVIN, OK D 00709645	06/18	GAL	220,296		133,783 75 MKTG MPROC OKERRF OKEXCS OKPROD	NFXMC MKT 3,344 59 18,661 41 115 12 109 37 2,302 45	109,513 44	RI2	0 00709645 0 00000000 0 00000000 0 00709645 0 00709645 0 00709645	3.355 41	0 00 0 00 0 82 0 78 16 33		
398097 FERGUSON 5H-14X GARVIN, OK 0 00709645	06/18	O BBLS	7,234	65 359	472,830 45 TAX	10,403 95	462,426 50	RI2	0 00709645	-	73 83		
398099 FERGUSON 6H-14X GARVIN, OK 0 00688951	06/18	G MCF 1 0684	27,615	2 981	82,330 70 MCM MFL MGT MKTG MLTR3 MTT OKERRF	NFXMC MKT 9,867 45 10,961 95 2,685 25 2,685 27 2,633 90 0 00 56 18 53 37	53,045 92	RI2	0 00686951 0 00000000 0 00000000 0 00000000 0 000000		0 00 0 00 0 00 0 00 0 00 0 00 0 00 0 0		
398099 FERGUSON 6H-14X GARVIN, OK 0 00686951	06/18	N GAL	177,394	0 607	OKEXCS OKMARG OKPROD 107,729 57 MKTG MPROC OKERRF OKERRF OKERCS	53 37 4 15 1,123 64 NFXMC MKT 2,693 24 15,027 13 92 70 88 07 1,854 05	88,182 93	RI2	0 00686951 0 00686951 0 00686951 0 00686951 0 00686951 0 00686951 0 00686951		0 03	726 07	

The Woodlands Owner Relation	s lexas Is	//380							er Num	ES HARRIS		B340 - 1
281-210-3348 866-415-4470 t	oll free								ck Numt			909664
owner-relations Call Center Hou	ins							_	it Numb			075469
M-Th 8 00AM C F 8 00AM CST	ST - 3 30 - 12 00Pl	DPM CST M CST						ate				8/31/18
												ge 15 of 18
Lease Number Lease Name	Pro		MKT Volume	Price	MKT Gross	Deducts	MKT Net	Ту	pe Devent	Owner Gross	Owner Deduct	Owner Net
County, State Entitled Interest	Date mm/y		1		Ded Code				Payment Decimal			Conner Iver
398099 FERGUSON 6H-14X	06/1	BBLS	5,69	5 65 359	372,234 0	6	364,043 5	9 RI	2 0 00686951	2,557 07	[	2,500 8
GARVIN, OK 0 00686951					TA	X 8,190 47			0 00686951		56 27	
398101 TINA 2H-23X	06/18	G MCF	35,28	5 2947	103,981 5	0 NFXMC MKT	67,939 3	6 RI	2 0 03580117	3,722 68		
GARVIN, OK 0 03580117	1	1 0604			MCA	12,097 12		-	0 00000000	3,722 08	0.00	3,666 06
					MFI MGT MKTC	3.292.01			0 00000000		0 00	
					MLTR	3 3,365 53			0 00000000 0 00000000000000000000000000		0 00	
					OKERRE	71 76			0 00000000 0 03580117 0 03580117		0 00 2 58	
398101	06/18	N			OKMARC	5 30 1,435 27			0 03580117		2 45 0 19 51 40	
TINA 2H-23X SARVIN OK	06/18	GAL	203,52	4 0 602	122,602 56		99,247 98	RI2		4,389 31	5140	4,307 47
03580117					MKTG MPROC OKERRE	18,422 66			0 00000000		0 00	
					OKEXCS	98 97			0 03580117 0 03580117		3 72	
998101 INA 2H-23X	06/18	O BBLS	- 0	66 372	28 54	2,083 60	27 91	RI2	0 03580117 0 03580117	. 100	74 58	0 98
GARVIN, OK 03580117					TAX	0 63			0 03580117		0 02	
98101 TNA 2H-23X	06/18	O BBLS	2,567	66 309	170,234 43		166,488 80	RI2	0 03580117	6.094 53		
INA 2H-23X ARVIN, OK 03580117		BBLS			TAX	3,745 63			0 03580117	0,094 551	134 10	5,960 48
98103	06/18	G	43,030	2 940	100 544 40						154 10	
INA 3H-23X ARVIN, OK		MCF 1 0596	43,030	2 940	126,511 18 MCM	NFXMC MKT 14,559.99	83,005 76	RI2	0 03628326	4,590 25	. 1	4,520 20
03628326					MFL	16,214 29 3,962 24			0 00000000 0 00000000000000000000000000		0 00	
					MKTG MLTR3	3,162 78 4,104 24			0 00000000 0 00000000 0 00000000		0 00	
					OKERRI	0 00 87 67			0 00000000 0 03628326		0 00 0 00 3 18	
					OKEXCS OKMARG OKPROD	83 29 6 46			0 03628326		3 02 0 23	
98103 NA 3H-23X	06/18	N GAL	239,669	0 593	142,048 88	1,753 41 NFXMC MKT	114,174 65	RI2	0 03628326 0 03628326	5,154 00	63 62	5,058 53
ARVIN, OK 03628326					MKTG MPROC	3,551 22 22,173 37			0 00000000		0 00	0,000 00
	1 1				OKERRF OKEXCS	119 88 113 88	1		0 00000000 0 03628326	[	0 00 4 34	
98103 NA 3H-23X	06/18		0	66 333	OKPROD 21 89	2,397 51	21 41	RI2	0 03628326 0 03628326 0 03628326	0.70	4 13 87 00	
ARVIN, OK 03628326		BBLS			TAX	0 48	2.4.	102	0 03628326	0 78	0.01	0 77
8103	06/18		3.337	66 309		]					001	
NA 3H-23X ARVIN, OK	0000	BBLS	3,337	66 309	221,288 59 TAX		216,419 63	RI2	0 03628326	8,029 08		7,852 42
03628326					1	4,868 96			0 03628326		176 66	
8105 NA 4H-23X NRVIN, OK		G MCF	50,369	2 949	148,555 40	NFXMC MKT	96,748 62	RI2	0 03565360	5,296 56		5,216 32
3565360	1 1	1 0601			MCM . MFL	17,423 19 19,383 48			0 00000000		0 00	
	1 1				MGT MKTG	4,741 41 3,713 89			0 00000000		0 00	
	1 1				MLTR3 MTT OKERRF	4,804 25			0 000000000		0 00	
					OKEXCS OKMARG	102 20 97 09 7 56		- 1	0 03565360 0 03565360 0 03565360		3 64 3 45	
3105 IA 4H-23X	06/18		296,835	0 617	OKPROD 183,187 38	2,044 06 NFXMC MKT	149,264 73	1	0 03565360 0 03565360 0 03565360		0 27 72 88	
IA 4H-23X RVIN, OK 3565360	1	GAL			MKTG	4,579 68	. 40,204 / 3		0 00000000	6,531 28		6,408 68
					MPROC OKERRF	26,533 74 156 65			0 00000000 0 0 0 0 0 0 0 0 0 0 0 0 0 0 0	1	0 00 0 00 5 58	
					OKEXCS OKPROD	148 82 3,133 07		- 1	0 03565360		5 31	1

The Woodlands Owner Relation	Texas 77	Suite 100 '380					Ow	ne	r Numb	er		340 - 1	
281-210-3348 866-415-4470 to	oll free							_	Numb			09664	
owner-relations Call Center Hou	@newfield o urs							_	Numbe	er		075469	
M-Th 8 00AM C F 8 00AM CST	ST - 3 30PM	NCST					Dat	e				3/31/18	
											Pag	e 16 of 18	
ease Number ease Name County, State	Prod Date mm/yy	Product U O M Factor	MKT Volume	Price	MKT Gross Ded Code	Deducts	MKT Net	Туре	Payment Decimal	Öwner Gross	Owner Deduct	Owner Net	
Entitled Interest 198105		0	0	66 333	21 89		21 41	RI2	0 03565360	0 77		0 76	
INA 4H-23X SARVIN, OK 03565360		BBLS			TAX	O 48			0 03565360	7 95 4 99	0 01	7,192 27	
398105 TINA 4H-23X GARVIN, OK 0 03565360	06/18	O BBLS	3,111	66 309	206,264 90 TAX	4,538 40	201,726 50	RI2	0 03565360 0 03565360	7,354 08	161 81	1,102.27	
398107 FINA 5H-23X	06/18	G MCF	54,016	2 935	158,543 53	NFXMC MKT	102,642 16	RI2	0 03607346	5,719 22	0.00	5,633 04	
3ARVIN, OK ) 03607346		1 0502			MCM MFL MGT MKTG MLTR3 MTT OKERRF OKEXCS	18,569 00 21,314 70 5,053 22 3,963 59 5,152 11 0 00 108 45 103 03			0 0000000 0 0000000 0 0000000 0 0000000 0 000000		0 00 0 00 0 00 0 00 0 00 3 91 3 71		
398107 TINA 5H-23X	06/18	N GAL	318,119	0 598	OKMARG OKPROD 190,372 72	8 11 2,169 09 NFXMC MKT	154,425 08	RI2	0 03607346 0 03607346 0 03607346	6,867 42	0 29 78 27	6,739 08	
GARVIN, OK 0 03607346					MKTG MPROC OKERRF OKEXCS OKPROD	4,759 32 28,278 68 162 09 153 99 3,241 88			0 0000000 0 0000000 0 03607346 0 03607346	0.00	0 00 0 00 5 84 5 56 116 94	0 80	
398107 TINA 5H-23X GARVIN, OK 0 03607346	06/18	O BBLS	0	66 371	23 23 TAX	0 51	22 72	RI2	0 03607346	0 82	0 02	0.00	
398107 TINA 5H-23X GARVIN, OK 0 03607346	06/18	O BBLS	4,557	66 309	302,178 59 TAX	6,648 77	295,529 82	RI2	0 03607346 0 03607346	10,900 62	239 85	10,660 77	
398109 TINA 6H-23X GARVIN, OK	06/18	G MCF 1 0617	50,840	2 956	150,273 59 MCM MFL	NFXMC MKT 17,712 10 19,698 62	97,679 77	RI2	0 03570944	5,366 19	0.00	5,285 06	
0 03570944			206 653	0.607	MGT MKTG MLTR3 MTT OKERRF OKEXCS OKMARG OKPROD 186,282 70	4,820 03 3,756 84 4,849 15 0 00 103 19 98 03 7 64 2,063 87 NFXMC MKT	151,794 29	RI2	0 0000000 0 0000000 0 0000000 0 0000000 0 03570944 0 03570944 0 03570944	6,652 05	0 00 0 00 0 00 3 68 3 50 0 27 73 68	6,527 19	
398109 TINA 6H-23X GARVIN, OK 0 03570944	06/18	GAL	306,653	0 607	MKTG MPROC OKERRF OKEXCS	4,657 07 26,973 72 159 31 151 34	101,704 20	1.12	0 00000000 0 00000000 0 03570944 0 03570944	0,002.00	0 00 0 00 5 68 5 41		
398109 TINA 6H-23X GARVIN, OK 0 03570944	06/18	O BBLS	o	66 359	OKPROD 25 88 TAX	3,186 18 0 57	25 31	RI2	0 03570944 0 03570944 0 03570944	1	113 77	0 89	
398109 TINA 6H-23X GARVIN, OK 0 03570944	06/18	O BBLS	3,826	66 309	253,696 58 TAX	5,582 03	248,114 55	RI2	0 03570944		199 34	8,860 01	
401752 TINA 7H-23X GARVIN, OK	06/18	G MCF 1 0624	36,320	2 957	107,391 17 MCM	NFXMC MKT 12,625 55	69,880 07	RI2	0 00000000		0 00	3,782 16	
0 03576013					MFL MGT MKTG MLTR3 MTT OKERRF OKEXCS	14,042 96 3,435 82 2,684 78 3,464 26 0 00 73 82 70 13			0 0000000 0 0000000 0 0000000 0 0000000 0 000000		0 00 0 00 0 00 0 00 0 00 2 65 2 52		
					OKMARG OKPROD	5 45 1,476 45			0 03576013	8	0 19 52 80		

**Rear Image** 

The Woodland Owner Relation 281-210-3348	ns	, 1380					C	Dwr	ner Num			8340 - 1
866-415-4470 to owner-relations	Qnewfiel	d com							ck Num			1909664
Call Center Ho M-Th 8 00AM 0	CST - 3 30	PMCST					_F	Ren	nit Num	ber		2075469
F 8 00AM CST	- 12 00PM	ACST						)ate	Э			08/31/18
Less N											P	age 17 of 18
Lease Number Lease Name County, State Entitled Interest	Prod Date mm/y	UOM	MKT Volume	Price	MKT Gross Ded Code	Deducts	MKT Net	Т	/pe Payment Decimal	Owner Gross	S Owner Deduc	t Owner Net
401752 TINA 7H-23X	06/18	GAL	218,32	24 0 59	7 130,375 6	2 NFXMC MK	T 105,896 0	01 R	12 0 0357601	3 4,662 2		
GARVIN, OK 0 03576013 401752					MKTO MPROO OKERRO OKEXCO	C 19,227 4 F 111 1 5 105 5	2		0 0000000 0 0000000 0 0357601 0 0357601	0	0 0 0 0 3 9 3 7	0 8 7
401752 TINA 7H-23X GARVIN, OK 0 03576013	06/18	BBLS		0 66 36	4 29 2 TAU		28 5	56 R	0 0357601	3 10	2 . 795	1 00
101752 TINA 7H-23X GARVIN, OK	06/18	O BBLS	3,83	6 66 30	254,353 04		248,756 5	7 RI			1	8,895 59
03576013	-		}			5,596 47			0 0357601	3	200 13	3
101754 TINA 8H-26 SARVIN, OK	06/18	G MCF 1 0614	21,82	6 2 951	64,400 15 MCM		42,005 1	4 RI			•	2,633 19
04292763					MFL MGT MKTG MLTR3 MTT	0 00			0 0000000 0 0000000 0 0000000 0 0000000 0 04292763 0 0000000		0 00 0 00 0 00 89 37 0 00	
01754 INA 8H-26 ARVIN OK	06/18	N GAL	127,896	0 589	OKERRF OKEXCS OKMARG OKPROD 75,382 64	44 41 42 18 3 28 888 10 NFXMC MKT	60,875 91	RI2	0 04292763 0 04292763 0 04292763 0 04292763 0 04292763		1 91 1 81 0 14 38 12	
04292763 01754 INA 8H-26	06/18	0	o	66 350	MKTG MPROC OKERRF OKEXCS OKPROD 13 27	1,884 57 11,438 60 63 94 60 75 1,278 88	12 98	RI2	0 0000000 0 0000000 0 04292763 0 04292763 0 04292763 0 04292763		0 00 0 00 2 74 2 61 54 90	
ARVIN, OK 04292763		BBLS			ТАХ	0 29	12 30	RIZ	0 04292763	0 57	0 01	0 56
01754 INA 8H-26 ARVIN, OK 04292763	06/18	O BBLS	1,648	66 309	109,287 61 TAX	2,404 63	106,882 98	RI2	0 04292763	4,691 46		4,588 23
RGUSON 7H-14X		G MCF	42,860	2 981	127,780 20	NFXMC MKT	82,387 33	RI2		1,287 35	103 23	1,268 01
ARVIN, OK 01007463		1 0684			MCM MFL MGT MKTG MLTR3 MTT	15,310 75 17,009 22 4,166 55 3,194 50 4,088 06 0 00			0 00000000 0 00000000 0 00000000 0 000000	.,	0 00 0 00 0 00 0 00 0 00	1,266 01
1835 RGUSON 7H-14X RVIN, OK		N SAL	273,815	0 617	OKERRF OKEXCS OKMARG OKPROD 169,067 46	87 21 82 85 6 44 1,744 11 NFXMC MKT	138,717 58	RI2	0 0000000 0 01007463 0 01007463 0 01007463 0 01007463 0 01007463	1,703 29	0 00 0 88 0 83 0 06 17 57	1,671 07
11007463 1835 RGUSON 7H-14X	06/18	BBLS	2	66 359	MKTG MPROC OKERRF OKEXCS OKPROD 110 82	4,226 68 23,316 70 145 75 138 47 2,915 02	108 38	RI2	0 00000000 0 00000000 0 01007463 0 01007463 0 01007463 0 01007464	1 13	0 00 0 00 1 47 1 38 29 37	
RVIN, OK 1007464					TAX	2 44			0 01007464		0 02	1 11
835 RGUSON 7H-14X RVIN, OK 1007464	06/18 C	BLS	9,868	65 359	644,952 75 TAX	14,191 25	630,761 50	RI2	0 01007464 0 01007464	6,497 67	142 97	6,354 70

4 Waterway Squa	ntinent re Place	Suite 100					MA	RY	& JAMES	HARRIS	ON FOUN	DATION	
The Woodlands 1 Owner Relations	Texas 7	7380					Ov	vne	r Numb	er	118	340 - 1	
281-210-3348 866-415-4470 toll	free						Ch	neck	Numb	ər	19	909664	7
owner-relations@ Call Center Hours	newfield	com			-		Re	mit	Numbe	er	20	075469	
M-Th 8 00AM CST F 8 00AM CST - 1	T - 3 30P	MCST					Da	ite			08	3/31/18	
F 8 00AW C31 - 1		031									Pag	e 18 of 18	
ase Number	Dred	Draduat	MKT Volume	Price	MKT Gross	Deducts	MKT Net	Туре	Poursant	Owner Gross	Owner Deduct	Owner Net	
ase Name ounty, State	Prod Date	Product U O M			Ded Code				Payment Decimal				
titled interest 1837	mm/yy 06/18	Factor	31,156	2 981	92,886 12	NFXMC MKT	59,886 57	BI2	0 00985004	914 95		901 19	
RGUSON 8H-14X RVIN, OK	00/18	MCF 1 0684	31,150	2 901	92,000 12 MCM	11,129 70	39,000 37	RIZ	0 00000000	314 33	0 00	301 13	
00985004		1 0004			MFL	12,364 36			0 00000000		0 00		
					MGT MKTG	3,028 75 2,322 15			0 00000000 0 00000000 0 000000000000000	i	0 00		
					MLTR3 MTT	2,971 70 0 00			0 000000000 0 00000000 0 00000000000000		0 00		
					OKERRF	63 39 60 22			0 00985004 0 00985004		0 63 0 60		
					OKMARG	4 68			0 00985004	1	0 04		
1837	06/18	N	199,042	0 617	OKPROD 122,898 69	1,267 83 NFXMC MKT	100,833 37	RI2	0 00985004	1,210 56	12 49	1,187 66	
RGUSON 8H-14X RVIN, OK		GAL			MKTG	3,072 47	-		0 00000000		0.00		
0985004					MPROC	16,949 40			0 00000000		0.00		
					OKERRF	105 95 100 65			0 00985004 0 00985004		1 04 0 99		
1837	06/18	0	7,110	65 359	OKPROD 464,714 14	2,118 98	454,488 78	RI2	0 00985004	4,577 42	20 87	4,476 70	
RGUSON 8H-14X		BBLS			TAX	10,225 36			0 00985003		100 72		
00985003													
	_	·							, (	163,923 44	3,474 43	160,449 01	
the oil, gas or othe column titled "Ded the production that by other oil and ga	royalty or produ ucts" fo t was so is produ	and revent cts to non- r a proport old Where icer(s) who	ue payments for affiliated purch ionate share of Newfield is th have remitted	or Newf nasers of of costs e Opera d their re	or processors paid by Newfiel ator of the well, oyalty share of	or call 281-2 production is The payment Id to non-affi this stateme proceeds to	ID-3348 or based upo reflected in liated third nt may also Newfield fo	toll fr n the n the partie o dep r dist	revenues i check may es who prov oct informat ribution As	eceived by N show certain ide certain se ion with response to those proc	our request ewfield for th deductions ervices with n ect to produc ceeds, the in	under the espect to tion sold formation	
the oil, gas or othe column titled "Ded the production that by other oil and ga shown in this state	royalty ucts" fo t was so s produ	and reven cts to non- r a proport old Where cer(s) who based up	ue payments for affiliated purch ionate share of Newfield is th have remitted	or Newf nasers of of costs e Opera d their re	ield's share of p or processors paid by Newfiel ator of the well, oyalty share of	or call 281-2 production is The payment Id to non-affi this stateme proceeds to	ID-3348 or based upo reflected in liated third nt may also Newfield fo	toll fr n the n the partie o dep r dist	revenues i check may es who prov oct informat ribution As	-4470 with yo eceived by N show certain ide certain se ion with resp to those prod	our request ewfield for th deductions ervices with n ect to produc ceeds, the in	under the espect to tion sold formation	
the oil, gas or othe column titled "Ded the production that by other oil and ga shown in this state have been deducto	royalty ucts" fo t was so s produ	and reven cts to non- r a proport old Where cer(s) who based up	ue payments for affiliated purch ionate share of Newfield is th have remitted	or Newf nasers of of costs e Opera d their re	ield's share of p or processors paid by Newfiel ator of the well, oyalty share of	or call 281-2 production is The payment Id to non-affi this stateme proceeds to	ID-3348 or based upo reflected in liated third nt may also Newfield fo	toll fr n the n the partie o dep r dist	revenues i check may es who prov oct informat ribution As	-4470 with yo eceived by N show certain ide certain se ion with resp to those prod	our request ewfield for th deductions ervices with n ect to produc ceeds, the in	under the espect to tion sold formation	
the oil, gas or othe column trilled "Ded the production that by other oil and ga shown in this state have been deducte egend roduct Codes	royalty er produ ucts" fo t was so is produ ment is ed as re	and revenu cts to non- r a proport bld Where iccer(s) who based up quired Gas = G, C	ue payments for affiliated purch ionate share of Newfield is th o have remitted on the informa	or Newf nasers o of costs e Opera d their r tion Ne	ield's share of p or processors paid by Newfiel ator of the well, oyalty share of	or call 281-2 production is The payment Id to non-affi this stateme proceeds to	ID-3348 or based upo reflected in liated third nt may also Newfield fo	toll fr n the n the partie o dep r dist	revenues i check may es who prov oct informat ribution As	-4470 with yo eceived by N show certain ide certain se ion with resp to those prod	our request ewfield for th deductions ervices with n ect to produc ceeds, the in	under the espect to tion sold formation	
the oil, gas or othe column titled "Ded the production that by other oil and ga shown in this state have been deducte .egend roduct Codes olume	royalty er produ ucts" fo t was so is produ ment is ed as re (C M	and revenu cts to non- r a proport bld Where iccer(s) who based up quired Gas = G, C KT = Mark	ue payments for affiliated purcl ionate share o Newfield is th b have remitted on the informa	or Newf nasers o of costs e Opera d their r tion Ne	ield's share of p or processors paid by Newfiel ator of the well, oyalty share of	or call 281-2 production is The payment Id to non-affi this stateme proceeds to	ID-3348 or based upo reflected in liated third nt may also Newfield fo	toll fr n the n the partie o dep r dist	revenues i check may es who prov oct informat ribution As	-4470 with yo eceived by N show certain ide certain se ion with resp to those prod	our request ewfield for th deductions ervices with n ect to produc ceeds, the in	under the espect to tion sold formation	
the oil, gas or othe column titled "Ded the production thai by other oil and ga shown in this state have been deducte egend roduct Codes olume 2 ROY	royalty er produ ucts" fot t was so s produ ment is ed as re (C M ALTY II	and revenu cts to non- r a proport old Where based up quired Gas = G, C KT = Mark	ue payments for affiliated purch ionate share of Newfield is th o have remitted on the informa	or Newf nasers o of costs e Opera d their r tion Ne	ield's share of p or processors paid by Newfiel ator of the well, oyalty share of	or call 281-2 production is The payment Id to non-affi this stateme proceeds to	ID-3348 or based upo reflected in liated third nt may also Newfield fo	toll fr n the n the partie o dep r dist	revenues i check may es who prov oct informat ribution As	-4470 with yo eceived by N show certain ide certain se ion with resp to those prod	our request ewfield for th deductions ervices with n ect to produc ceeds, the in	under the espect to tion sold formation	
the oil, gas or othe column titled "Ded the production thai by other oil and ga shown in this state have been deducte exegend roduct Codes olume	royalty er produ ucts" fo t was so is produ ment is ed as re (C M	and revenu cts to non- r a proport old Where based up quired Gas = G, C KT = Mark	ue payments for affiliated purch ionate share of Newfield is th o have remitted on the informa	or Newf nasers o of costs e Opera d their r tion Ne	ield's share of p or processors paid by Newfiel ator of the well, oyalty share of	or call 281-2 production is The payment Id to non-affi this stateme proceeds to	ID-3348 or based upo reflected in liated third nt may also Newfield fo	toll fr n the n the partie o dep r dist	revenues i check may es who prov oct informat ribution As	-4470 with yo eceived by N show certain ide certain se ion with resp to those prod	our request ewfield for th deductions ervices with n ect to produc ceeds, the in	under the espect to tion sold formation	
the oil, gas or othe column titled "Ded the production thai by other oil and ga shown in this state have been deducte <b>.egend</b> roduct Codes olume 12 ROY Roya	royalty er produ ucts" fo t was so s produ ment is ed as re (C M ALTY II ilty Inter	and revent cts to non- r a proport lod Where loer(s) who based up quired Gas = G, C KT = Mark NTEREST est	ue payments for affiliated purcl ionate share o Newfield is th b have remitted on the informa on the informa on the informa	or Newf nasers o of costs e Opera d their r tion Ne	ield's share of p or processors paid by Newfiel ator of the well, oyalty share of	or call 281-2 production is The payment Id to non-affi this stateme proceeds to	ID-3348 or based upo reflected in liated third nt may also Newfield fo	toll fr n the n the partie o dep r dist	revenues i check may es who prov oct informat ribution As	-4470 with yo eceived by N show certain ide certain se ion with resp to those prod	our request ewfield for th deductions ervices with n ect to produc ceeds, the in	under the espect to tion sold formation	
the oil, gas or othe column titled "Ded the production that by other oil and ga shown in this state have been deducte eggend coduct Codes olume 2 ROY Roya	royalty or produ ucts" fo t was so s produ- ment is ed as re (C M ALTY II ilty Inter DUCTIO	and revent cts to non- r a proport lod Where cer(s) who based up quired cas = G, C KT = Mark VTEREST rest	ue payments for affiliated purch ionate share of Newfield is th o have remitted on the informa pil = O, NGL = teted Volume	nasers of costs of costs e Opera d their in tion Ne	ield's share of p or processors - paid by Newfie dor of the well, byaity share of wfield received	or call 281-2 production is The payment Id to non-affi this stateme proceeds to	ID-3348 or based upo reflected in liated third nt may also Newfield fo	toll fr n the n the partie o dep r dist	revenues i check may es who prov oct informat ribution As	-4470 with yo eceived by N show certain ide certain se ion with resp to those prod	our request ewfield for th deductions ervices with n ect to produc ceeds, the in	under the espect to tion sold formation	
the oil, gas or othe column titled "Ded the production that by other oil and ga shown in this state have been deducte .egend roduct Codes olume 12 ROY 1 ROY 1 MID	royalty rr produ ucts" fo t was so s produ ment is ed as re (C M ALTY II ity Inter DUCTIC CON -	and revent cts to non- r a proport old Where locer(s) who based up quired Cass = G, C KT = Mark NTEREST rest	ue payments for affiliated purcl ionate share o Newfield is th b have remitted on the informa on the informa on the informa	N)	ield's share of p or processors paid by Newfie ator of the well, oyalty share of wfield received	or call 281-2 production is The payment Id to non-affi this stateme proceeds to	ID-3348 or based upo reflected in liated third nt may also Newfield fo	toll fr n the n the partie o dep r dist	revenues i check may es who prov oct informat ribution As	-4470 with yo eceived by N show certain ide certain se ion with resp to those prod	our request ewfield for th deductions ervices with n ect to produc ceeds, the in	under the espect to tion sold formation	
the oil, gas or othe column titled "Ded the production that by other oil and ga shown in this state have been deducte .egend roduct Codes olume 12 ROY 1 Roya AX PRO TT MID PROC MID FL MID	royalty or produ- ucts" for t was sc s produ- ment is ed as re- (C M ALTY II ilty Inter DUCTIO CON - T CONT F	and revent cts to non- r a proport old Where icer(s) who based up quired cas = G, C KT = Mark VTEREST est CN TAXES FREATING PAYOR RE ON TAXES	ue payments for affiliated purch ionate share or Newfield is th b have remitter on the informa off = 0, NGL = eteted Volume SEPARATIO MITTED PRO MITTED PRO MINKAGE OR	N)	ield's share of p or processors paid by Newfie ator of the well, oyalty share of wfield received	or call 281-2 production is The payment d to non-affi this stateme proceeds to from the oth	ID-3348 or based upo reflected in liated third nt may also Newfield fo	toll fr n the n the partie o dep r dist	revenues i check may es who prov oct informat ribution As	-4470 with yo eceived by N show certain ide certain se ion with resp to those prod	our request ewfield for th deductions ervices with n ect to produc ceeds, the in	under the espect to tion sold formation	
the oil, gas or othe column titled "Ded the production thai by other oil and ga shown in this state have been deducte .egend .egend .egend .egend .egend .egend .egend .egend .egend .egend .egend .egend .egend .egend .egend .egend .egend .egend .egend .egend .egend .egend .egend .egend .egend .egend .egend .egend .egend .egend .egend .egend .egend .egend .egend .egend .egend .egend .egend .egend .egend .egend .egend .egend .egend .egend .egend .egend .egend .egend .egend .egend .egend .egend .egend .egend .egend .egend .egend .egend .egend .egend .egend .egend .egend .egend .egend .egend .egend .egend .egend .egend .egend .egend .egend .egend .egend .egend .egend .egend .egend .egend .egend .egend .egend .egend .egend .egend .egend .egend .egend .egend .egend .egend .egend .egend .egend .egend .egend .egend .egend .egend .egend .egend .egend .egend .egend .egend .egend .egend .egend .egend .egend .egend .egend .egend .egend .egend .egend .egend .egend .egend .egend .egend .egend .egend .egend .egend .egend .egend .egend .egend .egend .egend .egend .egend .egend .egend .egend .egend .egend .egend .egend .egend .egend .egend .egend .egend .egend .egend .egend .egend .egend .egend .egend .egend .egend .egend .egend .egend .egend .egend .egend .egend .egend .egend .egend .egend .egend .egend .egend .egend .egend .egend .egend .egend .egend .egend .egend .egend .egend .egend .egend .egend .egend .egend .egend .egend .egend .egend .egend .egend .egend .egend .egend .egend .egend .egend .egend .egend .egend .egend .egend .egend .egend .egend .egend .egend .egend .egend .egend .egend .egend .egend .egend .egend .egend .egend .egend .egend .egend .egend .egend .egend .egend .egend .egend .egend .egend .egend .egend .egend .egend .egend .egend .egend .egend .egend .egend .egend .egend .egend .egend .egend .egend .egend .egend .egend .egend .egend .egend .egend .egend .egend .egend .egend .egend .egend .egend .egend .egend .egend .egend .egend .egend .egend .egend .egend .egend .egend .egend .egend .egend .egend .egend .eg	royalty or produ- ucts" fo t was sc is produ- ment is ed as re- d as re- (C M ALTY II ity inter DUCTIO CON - F CON - F AHOMA	and revent cts to non- r a proport load Where loar(s) who based up quired Gas = G, C KT = Mark NTEREST est DN TAXES PAYOR RE CAYOR RE	ue payments for affiliated purch ionate share of Newfield is th b have remitted on the informa bil = O, NGL = ceted Volume ceted Volume Sigseparatio CASEPARATIO EMITTED PRC RINKAGE OR TAX	N)	ield's share of p or processors paid by Newfie dtor of the well, oyalty share of wfield received	or call 281-2 production is The payment d to non-affi this stateme proceeds to from the oth	ID-3348 or based upo reflected in liated third nt may also Newfield fo	toll fr n the n the partie o dep r dist	revenues i check may es who prov oct informat ribution As	-4470 with yo eceived by N show certain ide certain se ion with resp to those prod	our request ewfield for th deductions ervices with n ect to produc ceeds, the in	under the espect to tion sold formation	
the oil, gas or othe column trilde "Ded the production that by other oil and ga shown in this state have been deducte eggend roduct Codes olume 2 ROY 2 ROY 2 ROY 2 ROY 2 ROY 2 ROY 3 ROY	royalty or produ- ucts" for t was sc is produ- ment is ed as re- (C M ALTY III ity Inter DUCTIC CONT - CONT - CONT - AHOMA	and revent cts to non- r a proport old Where icer(s) where based up quired ass = G, C KT = Mark VTEREST est DN TAXES TREATING PAYOR RE UEL / SH EXCISE	ue payments for affiliated purch ionate share co Newfield is th b have remitted on the information of the in	N)	ield's share of p or processors paid by Newfie dtor of the well, oyalty share of wfield received	or call 281-2 production is The payment d to non-affi this stateme proceeds to from the oth	ID-3348 or based upo reflected in liated third nt may also Newfield fo	toll fr n the n the partie o dep r dist	revenues i check may es who prov oct informat ribution As	-4470 with yo eceived by N show certain ide certain se ion with resp to those prod	our request ewfield for th deductions ervices with n ect to produc ceeds, the in	under the espect to tion sold formation	
the oil, gas or othe column titled "Ded the production that by other oil and ga shown in this state have been deducte eggend coduct Codes olume 2 ROY Roya AX PRO TT MID PROC MID FL MID FL MID KEXCS OKLL KPROD OKLL CM MID GT3 MID	royalty rr produ ucts" fot t was sc is produ- ment is ed as re- (C M ALTY II ity inter DUCTIC CON - T CON - T AHOMA AHOMA CON - C CON - C	and revent cts to non- r a proport lod Where loer(s) who based up quired bass = G, C KT = Mark VTEREST est DN TAXES FREATING 2AYOR RE FUEL / SH EXCISE DN TAXES COMPRES COMPRES	ue payments for affiliated purch ionate share of Newfield is th b have remitted on the informa will = O, NGL = ceted Volume ceted Volum	N) NDED CESSI LINE L CTION	ield's share of p or processors paid by Newfie dtor of the well, oyalty share of wfield received	or call 281-2 production is The payment of to non-affi this stateme proceeds to from the oth	ID-3348 or based upo reflected in liated third nt may also Newfield fo	toll fr n the n the partie o dep r dist	revenues i check may es who prov oct informat ribution As	-4470 with yo eceived by N show certain ide certain se ion with resp to those prod	our request ewfield for th deductions ervices with n ect to produc ceeds, the in	under the espect to tion sold formation	
the oil, gas or othe column titled "Ded the production that by other oil and ga shown in this state have been deducte .egend roduct Codes olume 12 ROY 1 Roya 1 Roy	royalty or produ- ucts" for t was sc is produ- ment is ad as re- (C M ALTY II ulty Inter CON - 1 CON - 1 AHOMA CON - 0 CON - 1 AHOMA	and revent cts to non- r a proport lod Where icer(s) whice based up quired cas = G, C KT = Mark VTEREST est DN TAXES FREATING PAYOR RE PAYOR RE PAYOR RE PAYOR RE PAYOR RE SATHERIN PRODUC COMPRES SATHERIN	ue payments for affiliated purch ionate share or Newfield is th b have remitted on the informa of the informa of the informa of the informa of the informa of the informa of the information of the informa	N) NDED DCESSI LINE L CTION	ield's share of p or processors paid by Newfiel ator of the well, oyalty share of wfield received UCTION NG CHARGE OSS DEDUCT	or call 281-2" production is The payment of to non-affi this stateme proceeds to from the oth	I 0-3348 or based upo reflected in iated third nt may also Newfield fo er produce	toll fr n the n the o dep r dist r (s) o	revenues i check may es who prov oct informat ribution As	-4470 with yo eceived by N show certain ide certain se ion with resp to those prod	our request ewfield for th deductions ervices with n ect to produc ceeds, the in	under the espect to tion sold formation	
the oil, gas or othe column titled "Ded the production that by other oil and ga shown in this state have been deducte .egend 	royalty or produ- ucts" fot t was sc s produ- sment is ad as re- ( M ALTY II itty Inter CON - 1 CON -	and revent cts to non- r a proport lod Where icer(s) who based up quired ass = G, C KT = Mark VTEREST est DN TAXES FREATING PAYOR RE FUEL / SH EXCISE UEL / SH EXCISE ATHERIN ARGIN, S FEE CH, MARGIN, S FEE CH,	ue payments for affiliated purch ionate share co Newfield is th b have remitted on the informa will = 0, NGL = teted Volume will = 0, NGL = teted Volume is contraction is	N) NDED CESSI LINE L TTON	ield's share of p or processors paid by Newfie ator of the well, oyalty share of wfield received UCTION NG CHARGE OSS DEDUCT	or call 281-2" production is The payment of to non-affi this stateme proceeds to from the oth	I 0-3348 or based upo reflected in iated third nt may also Newfield fo er produce	toll fr n the n the o dep r dist r (s) o	revenues i check may es who prov oct informat ribution As	-4470 with yo eceived by N show certain ide certain se ion with resp to those prod	our request ewfield for th deductions ervices with n ect to produc ceeds, the in	under the espect to tion sold formation	
I Roya AX PRO TT MID PROC MID FL MID KEXCS OKLI KPROD OKLI CM MID GT3 MID KTG MAR LTR3 MAIN GT MID	(C MALTY II INTERNATIONAL CON - C ALTY II INTERNATIONAL CON - C ALTY II INTERNATIONAL CON - C ALTY II INTERNATIONAL CON - C ALTY II ALTY II INTERNATIONAL CON - C ALTY II ALTY II INTERNATIONAL CON - C ALTY II INTERNATIONAL CON - C CON - C CON - C ALTY II INTERNATIONAL CON - C CON - C CON - C CON - C C CON - C C CON - C C CON - C C CON - C C C C C C C C C C C C C C C C C C C	and revent cts to non- r a proport bd Where cer(s) who based up quired Cass = G, C KT = Mark NTEREST TREATING PAYOR RE EXCISE COMPRES SATHERIN S FEE CH/ RANSPOI SATHERIN	ue payments for affiliated purch ionate share of Newfield is th a have remitted on the informa mile 0, NGL = ceted Volume ison the informa ison the informa ison the informa ison the informa ison the information ison the information ison the information ison the ison tax trilon tax ison the part ison the part	N) NDED DCESSI LINE L TTON	ield's share of p or processors paid by Newfie ator of the well, oyalty share of wfield received UCTION NG CHARGE OSS DEDUCT THERING CHA	or call 281-2" production is The payment of to non-affi this stateme proceeds to from the oth	I 0-3348 or based upo reflected in iated third nt may also Newfield fo er produce	toll fr n the n the o dep r dist r (s) o	revenues i check may es who prov oct informat ribution As	-4470 with yo eceived by N show certain ide certain se ion with resp to those prod	our request ewfield for th deductions ervices with n ect to produc ceeds, the in	under the espect to tion sold formation	
the oil, gas or othe column titled "Ded the production that by other oil and ga shown in this state have been deducte acceled roduct Codes olume iz Roya i Roya i Roya AX PRO TT MID PROC MID FL MID KEXCS OKLI KPROD OKLI CM MID GT3 MID KMARG OKLI KTG MAR	(C MALTY II INTERNATIONAL CON - C ALTY II INTERNATIONAL CON - C ALTY II INTERNATIONAL CON - C ALTY II INTERNATIONAL CON - C ALTY II ALTY II INTERNATIONAL CON - C ALTY II ALTY II INTERNATIONAL CON - C ALTY II INTERNATIONAL CON - C CON - C CON - C ALTY II INTERNATIONAL CON - C CON - C CON - C CON - C C CON - C C CON - C C CON - C C CON - C C C C C C C C C C C C C C C C C C C	and revent cts to non- r a proport bd Where cer(s) who based up quired Cass = G, C KT = Mark NTEREST TREATING PAYOR RE EXCISE COMPRES SATHERIN S FEE CH/ RANSPOI SATHERIN	ue payments for affiliated purch ionate share of Newfield is th a have remitted on the informa mile 0, NGL = ceted Volume ison the informa ison the informa ison the informa ison the informa ison the information ison the information ison the information ison the ison tax trilon tax ison the part ison the part	N) NDED DCESSI LINE L TTON	ield's share of p or processors paid by Newfiel ator of the well, oyalty share of wfield received UCTION NG CHARGE OSS DEDUCT	or call 281-2" production is The payment of to non-affi this stateme proceeds to from the oth	I 0-3348 or based upo reflected in iated third nt may also Newfield fo er produce	toll fr n the n the o dep r dist r (s) o	revenues i check may es who prov oct informat ribution As	-4470 with yo eceived by N show certain ide certain se ion with resp to those prod	our request ewfield for th deductions ervices with n ect to produc ceeds, the in	under the espect to tion sold formation	
the oil, gas or othe column titled "Ded the production that by other oil and ga shown in this state have been deducted eggend roduct Codes olume 2 ROY Roya 2 ROY Roya AX PRO TT MID PROC MID FL MID KEXCS OKLI KPROD OKLI CM MID GT3 MID KTG MAR	(C MALTY II INTERNATIONAL CON - C ALTY II INTERNATIONAL CON - C ALTY II INTERNATIONAL CON - C ALTY II INTERNATIONAL CON - C ALTY II ALTY II INTERNATIONAL CON - C ALTY II ALTY II INTERNATIONAL CON - C ALTY II INTERNATIONAL CON - C CON - C CON - C ALTY II INTERNATIONAL CON - C CON - C CON - C CON - C C CON - C C CON - C C CON - C C CON - C C C C C C C C C C C C C C C C C C C	and revent cts to non- r a proport bd Where cer(s) who based up quired Cass = G, C KT = Mark NTEREST TREATING PAYOR RE EXCISE COMPRES SATHERIN S FEE CH/ RANSPOI SATHERIN	ue payments for affiliated purch ionate share of Newfield is th a have remitted on the informa mile 0, NGL = ceted Volume ison the informa ison the informa ison the informa ison the informa ison the information ison the information ison the information ison the ison tax trilon tax ison the part ison the part	N) NDED DCESSI LINE L TTON	ield's share of p or processors paid by Newfie ator of the well, oyalty share of wfield received UCTION NG CHARGE OSS DEDUCT THERING CHA	or call 281-2" production is The payment of to non-affi this stateme proceeds to from the oth	I 0-3348 or based upo reflected in iated third nt may also Newfield fo er produce	toll fr n the n the o dep r dist r (s) o	revenues i check may es who prov oct informat ribution As	-4470 with yo eceived by N show certain ide certain se ion with resp to those prod	our request ewfield for th deductions ervices with n ect to produc ceeds, the in	under the espect to tion sold formation	
the oil, gas or othe column titled "Ded the production that by other oil and ga shown in this state have been deducte acceled to the state noduct Codes olume iz ROY i R	(C MALTY II INTERNATIONAL CON - C ALTY II INTERNATIONAL CON - C ALTY II INTERNATIONAL CON - C ALTY II INTERNATIONAL CON - C ALTY II ALTY II INTERNATIONAL CON - C ALTY II ALTY II INTERNATIONAL CON - C ALTY II INTERNATIONAL CON - C CON - C CON - C ALTY II INTERNATIONAL CON - C CON - C CON - C CON - C C CON - C C CON - C C CON - C C CON - C C C C C C C C C C C C C C C C C C C	and revent cts to non- r a proport bd Where cer(s) who based up quired Cass = G, C KT = Mark NTEREST TREATING PAYOR RE EXCISE COMPRES SATHERIN S FEE CH/ RANSPOI SATHERIN	ue payments for affiliated purch ionate share of Newfield is th a have remitted on the information of the in	N) NDED DCESSI LINE L TTON	ield's share of p or processors paid by Newfie ator of the well, oyalty share of wfield received UCTION NG CHARGE OSS DEDUCT THERING CHA	or call 281-2" production is The payment of to non-affi this stateme proceeds to from the oth	I 0-3348 or based upo reflected in iated third nt may also Newfield fo er produce	toll fr n the n the o dep r dist r (s) o	revenues i check may es who prov oct informat ribution As	-4470 with yo eceived by N show certain ide certain se ion with resp to those prod	our request ewfield for th deductions ervices with n ect to produc ceeds, the in	under the espect to tion sold formation	
the oil, gas or othe column titled "Ded the production that by other oil and ga shown in this state have been deducted eggend roduct Codes olume 2 ROY Roya 2 ROY Roya AX PRO TT MID PROC MID FL MID KEXCS OKLI KPROD OKLI CM MID GT3 MID KTG MAR	(C MALTY II INTERNATIONAL CON - C ALTY II INTERNATIONAL CON - C ALTY II INTERNATIONAL CON - C ALTY II INTERNATIONAL CON - C ALTY II ALTY II INTERNATIONAL CON - C ALTY II ALTY II INTERNATIONAL CON - C ALTY II INTERNATIONAL CON - C CON - C CON - C ALTY II INTERNATIONAL CON - C CON - C CON - C CON - C C CON - C C CON - C C CON - C C CON - C C C C C C C C C C C C C C C C C C C	and revent cts to non- r a proport bd Where cer(s) who based up quired Cass = G, C KT = Mark NTEREST TREATING PAYOR RE EXCISE COMPRES SATHERIN S FEE CH/ RANSPOI SATHERIN	ue payments for affiliated purch ionate share of Newfield is th a have remitted on the information of the in	N) NDED DCESSI LINE L TTON	ield's share of p or processors paid by Newfie ator of the well, oyalty share of wfield received UCTION NG CHARGE OSS DEDUCT THERING CHA	or call 281-2" production is The payment of to non-affi this stateme proceeds to from the oth	I 0-3348 or based upo reflected in iated third nt may also Newfield fo er produce	toll fr n the n the o dep r dist r (s) o	revenues i check may es who prov oct informat ribution As	-4470 with yo eceived by N show certain ide certain se ion with resp to those prod	our request ewfield for th deductions ervices with n ect to produc ceeds, the in	under the espect to tion sold formation	
the oil, gas or othe column titled "Ded the production that by other oil and ga shown in this state have been deducted eggend roduct Codes olume 2 ROY Roya 2 ROY Roya AX PRO TT MID PROC MID FL MID KEXCS OKLI KPROD OKLI CM MID GT3 MID KTG MAR	(C MALTY II INTERNATIONAL CON - C ALTY II INTERNATIONAL CON - C ALTY II INTERNATIONAL CON - C ALTY II INTERNATIONAL CON - C ALTY II ALTY II INTERNATIONAL CON - C ALTY II ALTY II INTERNATIONAL CON - C ALTY II INTERNATIONAL CON - C CON - C CON - C ALTY II INTERNATIONAL CON - C CON - C CON - C CON - C C CON - C C CON - C C CON - C C CON - C C C C C C C C C C C C C C C C C C C	and revent cts to non- r a proport bd Where cer(s) who based up quired Cass = G, C KT = Mark NTEREST TREATING PAYOR RE EXCISE COMPRES SATHERIN S FEE CH/ RANSPOI SATHERIN	ue payments for affiliated purch ionate share of Newfield is th a have remitted on the information of the in	N) NDED DCESSI LINE L TTON	ield's share of p or processors paid by Newfie ator of the well, oyalty share of wfield received UCTION NG CHARGE OSS DEDUCT THERING CHA	or call 281-2" production is The payment of to non-affi this stateme proceeds to from the oth	I 0-3348 or based upo reflected in iated third nt may also Newfield fo er produce	toll fr n the n the o dep r dist r (s) o	revenues i check may es who prov oct informat ribution As	-4470 with yo eceived by N show certain ide certain se ion with resp to those prod	our request ewfield for th deductions ervices with n ect to produc ceeds, the in	under the espect to tion sold formation	
he oil, gas or othe column titled "Ded he production that ay other oil and ga shown in this state have been deducte egend roduct Codes olume 2 ROY Roya 2 ROY Roya AX PRO TT MID PROC MID FL MID KEXCS OKLI KPROD OKLI CM MID GT3 MID KTG MAR	(C MALTY II INTERNATIONAL CON - C ALTY II INTERNATIONAL CON - C ALTY II INTERNATIONAL CON - C ALTY II INTERNATIONAL CON - C ALTY II ALTY II INTERNATIONAL CON - C ALTY II ALTY II INTERNATIONAL CON - C ALTY II INTERNATIONAL CON - C CON - C CON - C	and revent cts to non- r a proport bd Where cer(s) who based up quired Cass = G, C KT = Mark NTEREST TREATING PAYOR RE EXCISE COMPRES SATHERIN S FEE CH/ RANSPOI SATHERIN	ue payments for affiliated purch ionate share of Newfield is th a have remitted on the information of the in	N) NDED DCESSI LINE L TTON	ield's share of p or processors paid by Newfie ator of the well, oyalty share of wfield received UCTION NG CHARGE OSS DEDUCT THERING CHA	or call 281-2" production is The payment of to non-affi this stateme proceeds to from the oth	I 0-3348 or based upo reflected in iated third nt may also Newfield fo er produce	toll fr n the n the o dep r dist r (s) o	revenues i check may es who prov oct informat ribution As	-4470 with yo eceived by N show certain ide certain se ion with resp to those prod	our request ewfield for th deductions ervices with n ect to produc ceeds, the in	under the espect to tion sold formation	
he oil, gas or othe column titled "Ded he production that ay other oil and ga shown in this state have been deducte egend roduct Codes olume 2 ROY Roya 2 ROY Roya AX PRO TT MID PROC MID FL MID KEXCS OKLI KPROD OKLI CM MID GT3 MID KTG MAR	(C MALTY II INTERNATIONAL CON - C ALTY II INTERNATIONAL CON - C ALTY II INTERNATIONAL CON - C ALTY II INTERNATIONAL CON - C ALTY II ALTY II INTERNATIONAL CON - C ALTY II ALTY II INTERNATIONAL CON - C ALTY II INTERNATIONAL CON - C CON - C CON - C	and revent cts to non- r a proport bd Where cer(s) who based up quired Cass = G, C KT = Mark NTEREST TREATING PAYOR RE EXCISE COMPRES SATHERIN S FEE CH/ RANSPOI SATHERIN	ue payments for affiliated purch ionate share of Newfield is th a have remitted on the information of the in	N) NDED CESSI LINE L TTON	ield's share of p or processors paid by Newfie ator of the well, oyalty share of wfield received UCTION NG CHARGE OSS DEDUCT THERING CHA	or call 281-2" production is The payment of to non-affi this stateme proceeds to from the oth	I 0-3348 or based upo reflected in iated third nt may also Newfield fo er produce	toll fr n the n the o dep r dist r (s) o	revenues i check may es who prov oct informat ribution As	-4470 with yo eceived by N show certain ide certain se ion with resp to those prod	our request ewfield for th deductions ervices with n ect to produc ceeds, the in	under the espect to tion sold formation	

		Front I	mage			
The Woodlas Owner Retat 281-210-334 866-415-447 owner-relatio Call Center H M-Th 8:00AM	Square Place Suite 100 nds Texas 77380 ions: 8 10 toll free ns@newfield.com	21	2062157 07/31/18	118340 - 1 1902661	56-382 412 Wells Fargo Bank, N.A. 115 Hospital Drive Van Wett OH 45891 \$179,486.63	0034950050
PAY One H	lundred Seventy-Nine Thousand	Four Hundred Eighty-Six Dollars ar	nd 63/100 Cents			
to The Order Of	MARY & JAMES HA C/O BOKF NA AGENT PO BOX 1588 TULSA OK 74101-1588	RRISON FOUNDATIO	N			
			Void	sed days after date of	issue	
	#01902661#	:041203824: ·	9600088745#			

Rear Image

Newfield Mid-							M			ES HARRIS		
4 Waterway So The Woodland					$\cap$			_	r Number			18340 -
Owner Relation 281-210-3348	IS				) \	\ \			Number		•	190266
866-415-4470					$\sim$	,			Number			206215
owner-relations Call Center Ho		com						ate				07/31/1
M-Th 8 00AM 0 F 8 00AM CST	CST - 3 30P											Page 1 of
							(·	lf v	ou woul	d like to b	e paid by	Direct
							De	pog	sit pleas	se contact	Owner R	elations
հեհեհ	difficient	հետևե	իլիսիվելի	հետ	ltull		C	τ.		·	······································	1. 1. 1. 1. 1. 1. 1. 1. 1. 1. 1. 1. 1. 1
	PCE 00349						[					
rzowe	MARY & JA	MES HARF	RISON FOUNDA	TION			DE	TAC	H AND F	RETAIN THI	S STATEM	ENT FOR
1.22	PO BOX 15	88					TA	XF	PURPOSE	ES COPIE	S WILL	NOT BE
	TULSA OK	74101-158	8				1					QUIRIES
										OWNER N		ID REMIT
							NU	MB	EK KEAD	ILY AVAILAI	BLE	
			12									
Newfield Explor	ation is ac	tively acq	uinng addition	al inter	ests in its prope	erties If you	are interes	sted	ın selling y	our Working,	Overriding R	Royalty or
Newfield Explor Royalty (	ation is ac Mineral) ir	tively acq	uinng addition ease contact o	al inter ur Owr	ests in its prope ner Relations de	erties If you partment at	are interes 866-415-44	sted 170 o	ın şélling y premaıl ov	vour Working, wner-relations	Overriding R @newfield co	Royalty or om
Royaltý ( ease Number	Mineral) in	Product	uiring addition ease contact o	al inter ur Owr	ests in its prope ner Relations de	erties If you partment at Deducts	866-415-44 MKT Net	sted 170 o	or email ov	our Working, wner-relations	Overriding R mewfield co	Royalty or om Owner Net
Royalty ( ease Number ease Name County, State	Mineral) in Prod Date	Product U O M	ase contact o	ur Owr	er Relations de	partment at	866-415-44	470 o	oremail ov	wner-relations	@newfield co	om
Royaltý ( ease Number ease Name county, State intitled Interest 25532	Mineral) in	Product	ase contact o	Price	MKT Gross Ded Code	partment at	866-415-44 MKT Net	Туре	Payment Decimal	Winer-relations	@newfield co	Owner Net
Royaltý ( ease Number ease Name County, State intited Interest 125532 ESKINS 1H-7X	Mineral) in Prod Date mm/yy	Product U O M Factor G MCF	MKT Volume	Price	MKT Gross Ded Code 45,703 41	Deducts NFXMC MKT	866-415-44	Туре	Payment Decimal 0 00148521	wner-relations	Owner Deduct	om
Royalty ( ease Number ease Name county, State intitled Interest 25532 DESKINS 1H-7X IRADY, OK	Mineral) in Prod Date mm/yy	Product U O M Factor	MKT Volume	Price	MKT Gross Ded Code 45,703 41 MCM MFL	Deducts NFXMC MKT 5,233 34 4,643 86	866-415-44 MKT Net	Туре	Payment Decimal 0 00148521 0 0000000 0 00000000	Winer-relations	Ønewfield co Owner Deduct 0 00 0 00	Owner Net
Royalty ( ease Number ease Name county, State intitled Interest 25532 DESKINS 1H-7X IRADY, OK	Mineral) in Prod Date mm/yy	Product U O M Factor G MCF	MKT Volume	Price	MKT Gross Ded Code 45,703 41 MCM MFL MGT3	Deducts NFXMC MKT 5,233 34 4,643 86 4,651 68 899 17	866-415-44 MKT Net	Туре	Payment Decimal 0 00148521 0 00000000	Winer-relations	Owner Deduct	Owner Net
Royalty ( ease Number ease Name County, State Entitled Interest 125532 DESKINS 1H-7X BRADY, OK	Mineral) in Prod Date mm/yy	Product U O M Factor G MCF	MKT Volume	Price	MKT Gross Ded Code 45,703 41 MCM MFL MGT MGT3 MKTG	Deducts NFXMC MKT 5,233 34 4,643 86 4,651 68 899 17 1,142 59	866-415-44 MKT Net	Туре	Payment Decimal         Overlag           0 00148521         0 0000000           0 0000000         0 0000000           0 0000000         0 0000000           0 0000000         0 0000000           0 0000000         0 0000000	Winer-relations	©newfield co Owner Deduct 0 00 0 00 0 00 0 00 0 00 0 00 0 00	Owner Net
Royaltý ( ease Number ease Name County, State Entitled Interest 125532	Mineral) in Prod Date mm/yy	Product U O M Factor G MCF	MKT Volume	Price	MKT Gross Ded Code 45,703 41 MCM MFL MGT MGT3 MKTG OKERRF OKERCS	Deducts NFXMC MKT 5,233 34 4,643 86 4,651 68 899 17 1,142 59 30 28 28 76	866-415-44 MKT Net	Туре	Payment Decimal         Payment Decimal           0 00148521         0 0000000           0 00000000         0 00000000           0 00000000         0 00000000           0 00000000         0 00000000           0 00000000         0 00000000           0 00000000         0 00000000           0 00000000         0 00000000           0 00000000         0 00000000           0 00148521         0 00148521	Winer-relations	0 00 0 00 0 00 0 00 0 00 0 00 0 00 0 0	Owner Net
Royaltý ( ease Name county, State Entitled Interest 25532 DESKINS 1H-7X BRADY, OK 000148521	Mineral) ir Prod Date mm/yy 12/17	Product U O M Factor G MCF 1 0722	MKT Volume 14,310	Price 3 194	MKT Gross Ded Code 45,703 41 MCT MGT MGT MKTG OKERRF	Deducts NFXMC MKT 5,233 34 4,643 86 4,651 68 899 17 1,142 59 30 28	866-415-44 MKT Net	Туре	Payment Decimal         Ov           0 00148521         0 00000000           0 00000000         0 00000000           0 00000000         0 00000000           0 00000000         0 00000000           0 00000000         0 00000000           0 00000000         0 00000000           0 00000000         0 00000000	Winer-relations	©newfield cc Owner Deduct 0 00 0 00 0 00 0 00 0 00 0 00 0 00 0	Owner Net
Royalty ( ease Number ease Name County, State Entitled Interest 125532 DESKINS 1H-7X BRADY, OK	Mineral) in Prod Date mm/yy	Product U O M Factor G MCF 1 0722	MKT Volume	Price	MKT Gross Ded Code 45,703 41 MCM MFL MGT3 MKTG OKERRF OKEXCS OKMARG	Deducts NFXMC MKT 5,233 34 4,643 86 4,651 68 899 17 1,142 59 30 28 28 76 2 15	866-415-44 MKT Net	Type RI2	Payment Decimal         Payment Decimal           0 00148521         0 0000000           0 0000000         0 0000000           0 0000000         0 0000000           0 0000000         0 0000000           0 0000000         0 0000000           0 00148521         0 00148521           0 00148521         0 00148521	Winer-relations	Ønewfield cc           Owner Deduct           0 00           0 00           0 00           0 00           0 00           0 00           0 00           0 00           0 00           0 00           0 00           0 00           0 00           0 00           0 00           0 04           0 00	Owner Net
Royaltý ( ease Name county, State intíted Interest 25532 DESKINS 1H-7X RADY, OK 00148521	Mineral) ir Prod Date mm/yy 12/17	Product U O M Factor G MCF 1 0722	MKT Volume 14,310	Price 3 194	MKT Gross Ded Code 45,703 41 MCM MFL MGT MGT3 MKTG OKERKF OKEXCS OKMARG OKPROD -45,669 04 MCM	Deducts NFXMC MKT 5,233 34 4,643 86 4,651 68 899 17 1,142 59 30 28 28 76 215 605 51 NFXMC MKT -5,182 42	866-415-44 MKT Net 28,485 69	Type RI2	Payment Decimal         Payment Decimal           0 00148521         0 0000000           0 0000000         0 0000000           0 0000000         0 0000000           0 0000000         0 0000000           0 00148521         0 00148521           0 00148521         0 00148521           0 00148521         0 00148521           0 00148521         0 00148521           0 00148521         0 00148521	Owner Gross	Owner Deduct           Owner Deduct           0 00           0 00           0 00           0 00           0 00           0 00           0 00           0 00           0 00           0 00           0 00           0 00           0 00           0 00           0 00           0 00           0 04           0 08           0 00           0 00	Owner Net
Royaltý ( ease Name county, State intíted Interest 25532 DESKINS 1H-7X RADY, OK 00148521	Mineral) ir Prod Date mm/yy 12/17	Product U O M Factor G MCF 1 0722	MKT Volume 14,310	Price 3 194	MKT Gross Ded Code 45,703 41 MCM MGT MGT3 MKTG OKERRF OKEXCS OKMARG OKPROD -45,669 04 MCM MFL MGT	Deducts Deducts NFXMC MKT 5,233 34 4,643 86 4,651 68 899 17 1,142 59 30 28 28 76 605 51 NFXMC MKT -5,182 42 -4,483 01 -4,606 42	866-415-44 MKT Net 28,485 69	Type RI2	Payment Decimal         Payment Decimal           0 00148521         0 0000000           0 0000000         0 0000000           0 0000000         0 0000000           0 00148521         0 00148521           0 00148521         0 00148521           0 00148521         0 00148521           0 00148521         0 00148521           0 00148521         0 00148521           0 0000000         0 0000000           0 0000000         0 0000000	Owner Gross	Owner Deduct           Owner Deduct           0 00           0 00           0 00           0 00           0 00           0 00           0 00           0 00           0 00           0 00           0 00           0 00           0 00           0 00           0 00           0 00           0 00           0 00           0 00           0 00           0 00           0 00	Owner Net
Royaltý ( ease Number ease Name County, State Trittled Interest 125532 JESKINS 1H-7X SRADY, OK 00148521	Mineral) ir Prod Date mm/yy 12/17	Product U O M Factor G MCF 1 0722	MKT Volume 14,310	Price 3 194	MKT Gross Ded Code 45,703 41 MCM MGT MKTG OKERRF OKEXCS OKMARG OKPROD -45,669 04 MCM	Deducts NFXMC MKT 5,233 34 4,643 86 4,651 68 8,899 17 1,142 59 30 28 28 76 2 15 605 51 NFXMC MKT -5,182 42 -4,483 01	866-415-44 MKT Net 28,485 69	Type RI2	Payment Decimal         Over Decimal           0 00148521         0 0000000           0 0000000         0 0000000           0 0000000         0 0000000           0 00148521         0 00148521           0 00148521         0 00148521           0 00148521         0 00148521           0 00148521         0 0000000           0 0000000         0 0000000           0 0000000         0 0000000           0 0000000         0 0000000           0 0000000         0 0000000	Owner Gross	Owner Deduct           Owner Deduct           0 00           0 00           0 00           0 00           0 00           0 00           0 00           0 00           0 00           0 00           0 00           0 00           0 00           0 04           0 04           0 08           0 00           0 00           0 00           0 00           0 00           0 00           0 00	Owner Net
Royaltý ( ease Name county, State intited Interest 25532 DESKINS 1H-7X RADY, OK 00148521	Mineral) ir Prod Date mm/yy 12/17	Product U O M Factor G MCF 1 0722	MKT Volume 14,310	Price 3 194	MKT Gross Ded Code 45,703 41 MCM MGT MGT3 MKTG OKERRF OKERF OKERF OKERF OKERF OKERF OKERF MGT MGT MGT MGT MKTG OKERRF	Deducts Deducts NFXMC MKT 5,233 34 4,643 86 4,651 68 899 17 1,142 59 30 28 28 76 05 51 NFXMC MKT -5,182 42 -4,483 00 13 -1,141 73 -30 49	866-415-44 MKT Net 28,485 69	Type RI2	Payment Decimal         Payment Decimal           0 00148521         0 0000000           0 0000000         0 0000000           0 0000000         0 0000000           0 00148521         0 00148521           0 00148521         0 00148521           0 00148521         0 00148521           0 0000000         0 0000000           0 0000000         0 0000000           0 0000000         0 0000000           0 0000000         0 0000000           0 0000000         0 0000000           0 0000000         0 0000000	Owner Gross	Owner Deduct           Owner Deduct           0 00           0 00           0 00           0 00           0 00           0 00           0 00           0 00           0 00           0 00           0 00           0 00           0 00           0 00           0 00           0 00           0 00           0 00           0 00           0 00           0 00           0 00           0 00           0 00           0 00           0 00           0 00           0 00           0 00	Owner Net
Royaltý ( ease Number ease Name ounty, State nttited Interest 25532 ESKINS 1H-7X RADY, OK 00148521	Mineral) ir Prod Date mm/yy 12/17	Product U O M Factor G MCF 1 0722	MKT Volume 14,310	Price 3 194	MKT Gross Ded Code 45,703 41 MGT MGT MGT3 MKTG OKERRF OKEXCS OKMARG OKPROD -45,669 04 MCM MGT MGT3 MKTG MGT3 MKTG OKERRF OKEXCS OKMARG	Deducts Deducts NFXMC MKT 5,233 34 4,643 86 4,651 68 899 17 1,142 59 30 28 28 76 2 15 605 51 NFXMC MKT -5,182 42 -4,483 01 -4,606 42 -906 13 -1,141 73 -30 49 -28 97 -2 16	866-415-44 MKT Net 28,485 69	Type RI2	Payment Decimal         Payment Decimal           0 00148521         0 0000000           0 0000000         0 0000000           0 0000000         0 0000000           0 00148521         0 00148521           0 00148521         0 00148521           0 00148521         0 00148521           0 0000000         0 0000000           0 0000000         0 0000000           0 0000000         0 0000000           0 00148521         0 00148521           0 0000000         0 0000000           0 00148521         0 00148521           0 00148521         0 00148521	Owner Gross	Owner Deduct           Owner Deduct           0 00           0 00           0 00           0 00           0 00           0 00           0 00           0 00           0 00           0 00           0 00           0 00           0 00           0 04           0 00           0 00           0 00           0 00           0 00           0 00           0 00           0 00           0 00           0 00           0 00	Owner Net
Royaltý ( ease Number ease Name ounty, State nttled Interest 25532 ESKINS 1H-7X RADY, OK 00148521	Mineral) ir Prod mm/yy 12/17 12/17	G G MCF 1 0722	MKT Volume 14,310	Price 3 194 3 185	MKT Gross Ded Code 45,703 41 45,703 41 45,703 41 MCM MFL MGT MKTG OKERRF OKEXCS OKMARG OKPROD -45,669 04 MCM MFL MGT MKTG OKERRF OKEXCS OKMARG OKPROD	Deducts Deducts 5,233 34 4,643 86 4,651 68 899 17 1,142 59 30 28 28 76 215 605 51 NFXMC MKT -5,182 42 -4,483 01 -4,606 42 -906 13 -1,141 73 -30 49 -28 97 -2 16 -609 82	866-415-44 MKT Net 28,485 69 -28,697 50	Type RI2	Payment Decimal         Payment Decimal           0 00148521         0 0000000           0 0000000         0 0000000           0 0000000         0 0000000           0 0000000         0 0000000           0 00148521         0 00148521           0 00148521         0 00148521           0 00148521         0 00148521           0 0000000         0 0000000           0 0000000         0 0000000           0 00148521         0 00148521           0 00148521         0 00148521           0 00148521         0 00148521           0 00148521         0 00148521           0 00148521         0 00148521	Owner Gross 67 88 -67 85	Owner Deduct           Owner Deduct           0 00           0 00           0 00           0 00           0 00           0 00           0 00           0 00           0 00           0 00           0 00           0 00           0 00           0 04           0 04           0 00           0 00           0 00           0 00           0 00           0 00           0 00           0 00           0 00           0 00           0 00           0 00           0 00           0 00           0 00           0 00           0 00           0 00           0 04           0 04           0 04	Owner Net 66 91
Royaltý ( ease Number ease Name ounty, State rittled Interest 25532 ESKINS 1H-7X RADY, OK 00148521 25532 ESKINS 1H-7X RADY, OK 00148521	Mineral) in Prod Date mm/yy 12/17 12/17	Product U O M Factor G MCF 1 0722	MKT Volume 14,310	Price 3 194	MKT Gross Ded Code 45,703 41 MCM MGT MGT3 MKTG OKERRF OKEXCS OKMARG OKPROD -45,669 04 MCM MGT MGT3 MKTG OKERRF OKEXCS OKMARG OKERRF OKEXCS OKMARG OKPROD 47,597 26	Deducts Deducts NFXMC MKT 5,233 34 4,643 86 4,651 68 899 17 1,142 59 30 28 28 76 2 15 605 51 NFXMC MKT -5,182 42 -4,483 01 -4,606 42 -906 13 -1,141 73 -30 49 -28 97 -2 16 -609 82 NFXMC MKT	866-415-44 MKT Net 28,485 69	Type RI2	Payment Decimal         Payment Decimal           0 00148521         0 0000000           0 0000000         0 0000000           0 0000000         0 0000000           0 00148521         0 00148521           0 00148521         0 00148521           0 00148521         0 00148521           0 00148521         0 00148521           0 0000000         0 0000000           0 0000000         0 0000000           0 00148521         0 00148521           0 00148521         0 00148521           0 00148521         0 00148521           0 00148521         0 00148521	Owner Gross	Owner Deduct           Owner Deduct           0 00           0 00           0 00           0 00           0 00           0 00           0 00           0 00           0 00           0 00           0 00           0 00           0 00           0 00           0 00           0 00           0 00           0 00           0 00           0 00           0 00           0 00           0 00           0 00           0 00           0 00           0 00           0 00           0 00           0 00           0 00           0 00           0 00           0 00           0 00           0 00           0 00           0 00           0 00           0 00           0 00           0 00           0 00           0 00           0 00	Owner Net 66 91
Royaltý ( ease Number ease Name ounty, State ntitled Interest 25532 ESKINS 1H-7X RADY, OK 00148521 25532 ESKINS 1H-7X RADY, OK 25532 ESKINS 1H-7X RADY, OK	Mineral) in Prod Date mm/yy 12/17 12/17	Product U O M Factor G MCF 1 0722	MKT Volume 14,310	Price 3 194 3 185	MKT Gross Ded Code 45,703 41 MCM MGT MGT MKTG OKERRF OKEXCS OKMARG OKPROD 45,689 04 MCM MGT MGT MKTG OKERRF OKEXCS OKMARG OKPROD 47,597 26 MRTG MRTG	Deducts           Deducts           NFXMC MKT           5,233 34           4,643 86           4,643 86           4,643 86           4,651 68           899 17           1,142 59           30 28           28 76           2 15           605 51           NFXMC MKT           -5,182 42           -4,606 42           -4,606 43           -906 13           -906 13           -906 13           -906 13           -906 13           -906 13           -906 13           -216           -609 82           NFXMC MKT           1,189 93           7,172 59	866-415-44 MKT Net 28,485 69 -28,697 50	Type RI2	Payment Decimal         Overlap           0 00148521         0 0000000           0 0000000         0 0000000           0 0000000         0 0000000           0 00148521         0 00148521           0 00148521         0 00148521           0 00148521         0 00148521           0 00148521         0 00148521           0 0000000         0 0000000           0 0000000         0 0000000           0 0000000         0 0000000           0 00148521         0 00148521           0 00148521         0 00148521           0 00148521         0 00148521           0 00148521         0 00148521           0 00148521         0 00148521           0 00148521         0 00148521           0 00148521         0 00148521           0 00148521         0 00148521           0 00148521         0 00148521           0 00148521         0 00148521           0 0000000         0 0000000	Owner Gross 67 88 -67 85	Owner Deduct           Owner Deduct           0 000           0 000           0 000           0 000           0 000           0 000           0 000           0 000           0 000           0 000           0 000           0 000           0 000           0 001           0 002           0 003           0 004           0 000           0 000           0 000           0 000           0 000           0 000           0 000           0 000           0 000           0 000           0 000           0 000           0 000           0 000           0 000           0 000           0 000           0 000           0 000           0 000	Owner Net
Royaltý ( ease Number ease Name ounty, State rittled Interest 25532 ESKINS 1H-7X RADY, OK 00148521	Mineral) in Prod Date mm/yy 12/17 12/17	Product U O M Factor G MCF 1 0722	MKT Volume 14,310	Price 3 194 3 185	MKT Gross Ded Code 45,703 41 45,703 41 MCM MFL MGT MGT3 MKTG OKERRF OKEXCS OKMARG OKPROD -45,669 04 MCM MGT MGT3 MKTG OKERRF OKEXCS OKMARG OKPROD 47,597 26 MKTG	Deducts Deducts NFXMC MKT 5,233 34 4,643 86 4,651 68 899 17 1,142 59 30 28 28 76 215 605 51 NFXMC MKT -5,182 42 -4,483 01 -4,606 42 -906 13 -1,141 73 -30 49 -28 97 -2 16 -609 82 NFXMC MKT 1,189 93	866-415-44 MKT Net 28,485 69 -28,697 50	Type RI2	Payment Decimal         Payment Decimal           0 00148521         0 0000000           0 0000000         0 0000000           0 0000000         0 0000000           0 00148521         0 00148521           0 00148521         0 00148521           0 00148521         0 00148521           0 0000000         0 0000000           0 0000000         0 0000000           0 0000000         0 0000000           0 00148521         0 00148521           0 00148521         0 00148521           0 00148521         0 00148521           0 00148521         0 00148521           0 00148521         0 00148521           0 00148521         0 00148521           0 00148521         0 00148521           0 00148521         0 00148521	Owner Gross 67 88 -67 85	Owner Deduct           Owner Deduct           0 00           0 00           0 00           0 00           0 00           0 00           0 00           0 00           0 00           0 00           0 00           0 00           0 00           0 00           0 00           0 00           0 00           0 00           0 00           0 00           0 00           0 00           0 00           0 00           0 00           0 00           0 04           0 04           0 04           0 04           0 04           0 04           0 04           0 08           0 08           0 00	Owner Net 66 91

-	340 - 1			& JAME r Numb							7380	Texas	4 Waterway So The Woodland Owner Relation
-	902661			Numb									281-210-3348 866-415-4470 t
-	062157			Numb							com	Dnewfield	owner-relations Call Center Ho
-	7/31/18					Da					MCST	ST - 3 30	M-Th 8 00AM C F 8 00AM CST
-	age 2 of 8										031	- 12 00 - 10	1 0 00/41 001
ı	Owner Net	Owner Deduct	Owner Gross	Payment	Туре	MKT Net	Deducts	MKT Gross	Price	MKT Volume	Product	Prod	ease Number ease Name
l				Decimat				Ded Code			U O M Factor	Date	County, State Entitled Interest
ł	-69 54		-70 85	0 00148521	RI2	-38,448 40	NFXMC MKT	-47,697 18	0 718	-66,462	N GAL	12/17	325532
	64 54	0 00 0 00 -0 06 -0 06 -1 19	65 48	0 00000000 0 00000000 0 00148521 0 00148521 0 00148521 0 00148521	RI2	27,116 54	-1,192 43 -7,187 64 -40 51 -38 48 -810 19 NFXMC MKT	MKTG MPROC OKERRF OKEXCS OKPROD 44,092 75	3 102	14,214	GAL G MCF	01/18	ESKINS 1H-7X RADY, OK 00148521 25532 ESKINS 1H-7X
	-64 48	0 00 0 00 0 00 0 00 0 00 0 04 0 04 0 04	-65 42	0 00000000 0 00000000 0 00000000 0 000000		-27,209 25	5,216 65 4,507 73 4,636 84 896 54 1,102 32 28 84 27 39 2 14 576 70 NFXMC MKT	MCM MFL MGT3 MKTG OKERRF OKEXCS OKMARG OKFROD -44,055 08	3 092	-14,246	G MCF	01/18	DESKINS 1H-7X SRADY, OK 000148521 25532 DESKINS 1H-7X
	72 53	0 00 0 00 0 00 0 00 -0 04 -0 04 -0 86	73 90	0 00000000 0 0000000 0 0000000 0 0000000		40,449 26	-5,216 65 -4,377 50 -4,636 84 -895 24 -1,101 37 -28 93 -27 49 -2 14 -578 58 NFXMC MKT	MCM MFL MGT3 MKTG OKERRF OKERCS OKMARG OKPROD 49,758 16	0 736	67,590	1 0635 N	01/18	25532
	-72 70	0 00 0 00 0 06 0 06 1 25	-74 07	0 00000000 0 00000000 0 00148521 0 00148521 0 00148521 0 00148521		-40,542 62	1,243 96 7,151 07 42 61 40 48 852 14 NFXMC MKT	MKTG MPROC OKERRF OKEXCS OKPROD -49,872 89	0 736	-67,745	GAL N GAL	01/18	ESKINS 1H-7X BRADY, OK 00148521 25532 ESKINS 1H-7X
	40 23	0 00 0 00 -0 06 -0 06 -1 25	40 75	0 00000000 0 0000000 0 00148521 0 00148521 0 00148521 0 00148521 0 00148521	RI2	15,776 52	-1,246 83 -7,167 46 -42 70 -40 57 -854 11 NFXMC MKT 3,983 51	MKTG MPROC OKERRF OKEXCS OKPROD 27,429 25 MCM	2 486	11,035	G MCF 1 0419	03/18	RADY, OK 00148521 25532 ESKINS 1H-7X RADY, OK
	-40 23	0 00 0 00 0 00 0 00 0 02 0 02 0 02 0 02	-40 75	0 00000000 0 0000000 0 0000000 0 0000000	RI2	-15,776 72	2,575 15 3,540 59 508 63 685 73 16 83 15 98 1 66 336 43 NFXMC MKT	MFL MGT3 MGT3 MKTG OKERRF OKEXCS OKMARG OKPROD -27,429 56 -27,429 56	2 486	-11,035	G MCF 1 0419	03/18	00148521 25532 ESKINS 1H-7X RADY, OK
	47 10	0 00 0 00 0 00 0 00 -0 02 -0 02 -0 02 -0 02 0 00 -0 48	47 94	0 0000000 0 0000000 0 0000000 0 0000000 0 000000		25,406 89	-3,983 51 -2,575 18 -3,540 66 -508 63 -685 74 -16 83 -15 98 -1 66 -336 43 NFXMC MKT	MCM MFL MGT3 MKTG OKERRF OKEXCS OKMARG OKPROD 32,268 36	0 652	49,528	N	03/18	25532 ESKINS 1H-7X
	-47 10	0 00 0 00 0 04 0 02 0 78	-47 94	0 00000000 0 00000000 0 00148521 0 00148521 0 00148521 0 00148521		-25,406 84	806 71 5,480 62 26 79 25 45 535 76 NFXMC MKT	MKTG MPROC OKERRF OKEXCS OKPROD -32,268 36	0 652	-49,528	N	03/18	RADY, OK 00148521
		0 00 0 00 -0 04 -0 02 -0 78		0 00000000 0 00000000 0 00148521 0 00148521 0 00148521			-806 71 -5,480 67 -26 79 -25 45 -535 76	MKTG MPROC OKERRF OKEXCS OKPROD					RADY, OK 00148521

**Rear Image** 

The Woodlands Owner Relations	Texas 7	7380					Ov	vne	r Numb	ber	118	340 - 1
281-210-3348 866-415-4470 to									k Numb	-		902661
owner-relations( Call Center Hou	newfield	com						_	t Numb		20	062157
M-Th 8 00AM C: F 8 00AM CST -	ST - 3 30F						Da	ate	·			7/31/18
1 8 00 AW C31 -		031										age 3 of 8
Lease Number	Prod	Product	MKT Volume	Price	MKT Gross	Deducts	MKT Net	Туре	Payment	Owner Gross	Owner Deduct	Owner Net
Lease Name County, State	Date	U O M Factor			Ded Code				Decimal			
Entitled Interest 325532	04/18	G	-7,264	2 423	-17,598 56	NFXMC MKT	-8,754 74	RI2	0 00148521	-26 14		-25 84
DESKINS 1H-7X GRADY, OK 0 00148521		MCF 1 0187			MCM MFL MGT3 MKTG OKERRF OKEXCS OKMARG	-2,984 38 -2,117 70 -2,652 61 -449 43 -439 97 -9 40 -8 92 -1 10			0 00000000 0 0000000 0 0000000 0 0000000		0 00 0 00 0 00 0 00 0 00 -0 01 -0 01 0 00	
325532 DESKINS 1H-7X GRADY OK	04/18	G MCF 1 0187	7,264	2 423	0KPROD 17,598 76 MCM	-187 89 NFXMC MKT 2,984 38	8,754 97	RI2	0 00148521 0 00148521 0 00148521	26 14	-0 28	25 84
0 00148521					MFL MGT MGT3 MKTG OKERRF OKEXCS OKMARG OKPROD	2,117 72 2,652 55 449 43 439 97 9 40 8 92 1 10 187 89	<i>\</i> '		0 0000000 0 0000000 0 0000000 0 0000000 0 00148521 0 00148521 0 00148521		0 00 0 00 0 00 0 00 0 01 0 01 0 01 0 01	
325532 DESKINS 1H-7X GRADY, OK 0 00148521	04/18	N GAL	-53,682	0 509	-27,343 46 MKTG MPROC	NFXMC MKT -683 58 -4,072 82	-22,088 00	RI2	0 00148521 0 00000000 0 00000000	-40 62	0 00	-39 92
325532 DESKINS 1H-7X	04/18	NGAL	53,682	0 509	OKERRF OKEXCS OKPROD 27,343 46	-23 27 -22 11 -465 41 NFXMC MKT	22,088 04	RI2	0 00148521 0 00148521 0 00148521 0 00148521	40 62	-0 02 -0 02 -0 66	39 92
GRADY, OK 0 00148521		GAL			MKTG MPROC OKERRF OKEXCS	683 58 4,072 78 23 27 22 11			0 0000000 0 0000000 0 00148521 0 00148521		0 00 0 00 0 02 0 02	
325532 DESKINS 1H-7X GRADY, OK	05/18	G MCF 1 0083	11,134	2 482	OKPROD 27,638 84 MCM	465 41 NFXMC MKT 3,944 74	15,185 22	RI2	0 00148521 0 00148521 0 00000000	41 06	0 66	40 57
0 00148521 325532 DESKINS 1H-7X	05/18	N GAL	49,515	0 778	MFL MGT MGT3 MKTG OKERRF OKEXCS OKMARG OKPROD 38,535 98	3,359 73 3,506 13 606 17 690 97 16 23 15 41 1 67 324 44 NFXMC MKT	31,467 87	RI2	0 00000000 0 00000000 0 00000000 0 000000	57 25	0 00 0 00 0 00 0 02 0 02 0 00 0 45	56 18
DESKINS 1H-7X GRADY, OK 0 00148521 325532 DESKINS 1H-7X	05/18	O BBLS	5,792	69 094	MKTG MPROC OKERRF OKEXCS OKPROD 400,177 99	963 40 5,393 78 33 14 31 49 662 85	391,373 81	RI2	0 00000000 0 00000000 0 00148521 0 00148521 0 00148521 0 00148521	594 34	0 00 0 00 0 05 0 04 0 98	581 24
GRADY, OK 0 00148521		BBLS			TAX	8,804 18			0 00148521		13 10	
334591 FERGUSON 1H-14X 3ARVIN, OK 0 01044737	05/18	O BBLS	174	69 094	12,047 86 TAX	867 45	11,180 41	RI2	0 01044737 0 01044737	125 87	9 04	116 83
335081 TINA 1H-26X GARVIN, OK	05/18	G MCF 1 0607	13,536	2 312	31,296 14 MCM	NFXMC MKT 4.738 45	19,043 81	RI2	0 02138135	669 15		636 33
02138135	05/18	N	81,865	0 643	MFL MGT MKTG MTT OKERRF OKEXCS OKMARG OKPROD 52,656 68	4,738 43 3,959 54 1,288 20 782 40 0 00 21 31 20 24 2 03 1,491 70 NFXMC MKT	40,974 75	RI2	0 00000000 0 00000000 0 00000000 0 000000		0 00 0 00 0 00 0 00 0 45 0 43 0 04 31 90	
GARVIN, OK 0 02138135	03/18	GAL	01,085	0 043	MKTG MPROC OKERRF OKEXCS	1,316 42 7,180 21 45 48 43 20	40,974 /5	RI2	0 00000000 0 00000000 0 02138135 0 02138135	1,125 86	0 00 0 00 0 97 0 92	1,055 90
335081 FINA 1H-26X GARVIN, OK 0 02138135	05/18	O BBLS	915	68 994	OKPROD 63,123 67 TAX	3,183 35	58,578 72	RI2	0 02138135 0 02138135 0 02138135	1,349 68	68 07 97 17	1,252 51

4 Waterway Squ The Woodlands Owner Relations	Texas 7	7380							er Numb		ON FOUN	340 - 1
281-210-3348 866-415-4470 to									k Numb			902661
owner-relations@ Call Center Hou	newfield	com							t Numb			062157
M-Th 8 00AM CS	ST - 3 30F	MCST						ate				7/31/18
F 8 00AM CST -	12 00PM	CST										Page 4 of 8
ease Number ease Name ounty, State	Prod Date	Product U O M	MKT Volume	Price	MKT Gross	Deducts	MKT Net	Туре	Payment Decimal	Owner Gross	Owner Deduct	Owner Net
Entitled Interest	05/18	Factor	50	2 340	117 53	NFXMC MKT	74 40		0 00655653			
ÉRĞÜSON 2H-14X ARVIN, OK 00655653	03/18	MCF 1 0684		2 340	MCM MFL MGT MKTG MKTG OKERRF OKEXCS OKMARG OKPROD	18 35 15 33 4 99 2 94 0 00 0 08 0 07 0 01 1 58	74 40	RI2	0 00655653 0 0000000 0 0000000 0 0000000 0 0000000	0 79	0 00 0 00 0 00 0 00 0 00 0 00 0 00 0 0	0 78
398091 EERGUSON 2H-14X SARVIN, OK 0 00655653	05/18	GAL	342	0 621	212 40 MKTG MPROC OKERRF OKEXCS OKPROD	NFXMC MKT 5 31 28 00 0 18 0 17 3 69	175 44	RI2	0 00655653 0 00000000 0 00000000 0 00655653 0 00655653 0 00655653	1 39	0 00 0 00 0 00 0 00 0 02	1 37
198093 ERGUSON 3H-14X 3ARVIN, OK 9 00654956	05/18	G MCF 1 0684	23,673	2 339	55,382 81 MCM MGL MKTG MKTG OKERRF OKEXCS	NFXMC MKT 8,645 76 7,226 21 2,350 98 1,384 57 0 00 37 16 35 30	35,061 15	RI2	0 00654956 0 00000000 0 00000000 0 00000000 0 000000	362 75	0 00 0 00 0 00 0 00 0 00 0 00 0 24 0 22	357 41
98093 ERGUSON 3H-14X SARVIN, OK 900654956	05/18	N GAL	161,169	0 621	OKMARG OKPROD 100,088 71 MKTG MPROC OKERRF OKEXCS	3 55 743 20 NFXMC MKT 2,502 22 13,194 62 86 89 82 55	82,674 46	RI2	0 00654956 0 00654956 0 00654956 0 0000000 0 00000000 0 00054956 0 00654956	655 55	0 02 4 86 0 00 0 00 0 57 0 53	643 08
98093 ERGUSON 3H-14X SARVIN, OK 00654955	05/18	O BBLS	6,497	67 994	OKPROD 441,739 11 TAX	1,737 88 9,718 91	432,020 20	RI2	0 00654956 0 00654955 0 00654955	2,893 18	11 37 63 64	2,829 54
98095 ERGUSON 4H-14X ARVIN, OK 00592560	05/18	G MCF 1 0684	40,985	2 333	95,603 57 MCM MKTG MKTG MKTG OKERRF OKEXCS OKMARG OKPROD	NFXMC MKT 14,635 24 12,232 27 3,979 65 2,390 09 0 00 64 76 61 52 6 16 1,295 13	61,124 47	RI2	0 00692560 0 0000000 0 0000000 0 0000000 0 000000	662 12	0 00 0 00 0 00 0 00 0 40 0 40 0 03 8 98	652 28
98095 ERGUSON 4H-14X ARVIN, OK 00692560	05/18	N GAL	262,062	0 618	161,838 92 MKTG MPROC OKERRF OKEXCS OKPROD	NFXMC MKT 4,045 97 22,335 41 139 50 132 53 2,790 07	132,709 82	RI2	0 00692560 0 0000000 0 0000000 0 00692560 0 00692560 0 00692560	1,120 84	0 00 0 00 0 97 0 92 19 31	1,099 64
98095 ERGUSON 4H-14X ARVIN, OK 00692557	05/18	O BBLS	8,562	67 994	582,153 47 TAX	12,808 24	569,345 23	RI2	0 00692557	4,031 76	88 71	3,943 05
98097 ERGUSON 5H-14X ARVIN, OK 00709645	05/18	G MCF 1 0684	43,813	2 333	102,200 60 MCM MFL MKTG MKTG OKERRF OKEXCS OKMARG	NFXMC MKT 15,645 13 13,076 35 4,254 27 2,555 02 0 00 69 23 65 76 6 58	65,344 41	RI2	0 00709645 0 0000000 0 0000000 0 0000000 0 0000000	725 25	0 00 0 00 0 00 0 00 0 00 0 46 0 45 0 45 0 05	714 45
98097 ERGUSON 5H-14X ARVIN, OK 00709645	05/18	N GAL	280,146	0 618	OKPROD 173,006 45 MKTG MPROC OKERRF OKEXCS OKPROD	1,384 49 NFXMC MKT 4,325 16 23,876 64 149 13 141 67 2,982 60	141,870 88	RI2	0 00709645 0 00709645 0 00000000 0 00000000 0 00709645 0 00709645 0 00709645	1,227 72	9 84 0 00 0 00 1 06 1 02 21 17	1,204 47
98097 ERGUSON 5H-14X ARVIN, OK 00709645	05/18	O BBLS	9,895	67 994	672,793 09 TAX	14,802 44	657,990 65	RI2	0 00709645 0 00709645 0 00709645	4,774 44	21 17 105 04	4,669 40

4 Waterway Squ The Woodlands Owner Relations 281-210-3348									er Numb			340 - 1
866-415-4470 to owner-relations@	ll free	com							k Numb			902661
Call Center Hou M-Th 8 00AM CS	s								t Numb	er		062157
F 8 00AM CST -	12 00PM	CST					Da	ate				7/31/18
											P	age 5 of 8
Lease Number Lease Name County, State Entitled Interest	Prod Date mm/yy	Product U O M Factor	MKT Volume	Price	MKT Gross Ded Code	Deducts	MKT Net	Туре	Payment Decimal	Owner Gross	Owner Deduct	Owner Net
398099 FERGUSON 6H-14X	05/18	G MCF	35,338	2 333	82,431 29	NFXMC MKT	52,702 17	RI2	0 00686951	566 25		557 84
GARVIN, OK 0 00686951		1 0684			MCM MFL MGT MKTG MTT OKERRF OKEXCS OKMARG OKPROD	12,618 80 10,546 91 3,431 34 2,060 78 0 00 55 83 53 04 5 31 1,116 68			0 00000000 0 00000000 0 00000000 0 000000		0 00 0 00 0 00 0 00 0 00 0 37 0 35 0 03 7 65	
398099 FERGUSON 6H-14X GARVIN, OK 0 00686951	05/18	N GAL	225,955	0 618	139,540 72 MKTG MPROC OKERRF	NFXMC MKT 3,488 52 19,258 03	114,424 10	RI2	0 00686951	958 57	0 00 0 00	940 41
398099 FERGUSON 6H-14X	05/18	OBBLS	7,152	67 994	OKERRF OKEXCS OKPROD 486,296 71	120 28 114 27 2,405 66	475,597 46	RI2	0 00686951 0 00686951 0 00686951 0 00686951	3,340 63	0 83 0 80 16 53	3,267 13
GARVIN, OK 0 00686951					TAX	10,699 25			0 00686951		73 50	
398101	05/18	G	39,948	2 299	91,850 09	NFXMC MKT	59,881 35	RI2	0 03580117	3,288 34	-	3,238 41
TINA 2H-23X GARVIN, OK 0 03580117		MCF 1 0585			MCM MFL MGT MKTG MTT OKERRF OKERCF OKMARG	13,565 56 11,338 22 3,688 78 2,296 25 0 00 63 26 60 09 6 00			0 00000000 0 0000000 0 0000000 0 0000000		0 00 0 00 0 00 0 00 2 27 2 17 0 21	
398101 TINA 2H-23X GARVIN, OK	05/18	N GAL	224,824	0 602	OKPROD 135,322 62 MKTG	1,265 15 NFXMC MKT 3,383 07	109,184 20	RI2	0 03580117 0 03580117 0 00000000	4,844 69	45 28	4,754 63
0 03580117 398101	05/18				MPROC OKERRF OKEXCS OKPROD	20,702 92 114 62 108 89 2,292 39			0 00000000 0 03580117 0 03580117 0 03580117		0 00 4 10 3 89 82 07	
596101 TINA 2H-23X GARVIN, OK 0 03580117	05/18	O BBLS	2,937	68 944	202,454 41 TAX	4,454 15	198,000 26	RI2	0 03580117 0 03580117	7,248 10	159 47	7,088 63
398103 TINA 3H-23X GARVIN, OK 0 03628326	05/18	G MCF 1 0609	45,151	2 307	104,178 01 MCM MFL MGT MKTG MTT OKERRF OKERCS	NFXMC MKT 15,518 57 12,970 56 4,219 85 2,604 45 0 00 71 47 67 90	67,642 28	RI2	0 03628326 0 00000000 0 00000000 0 00000000 0 000000	3,779 91	0 00 0 00 0 00 0 00 0 00 2 60	3,722 71
398103 TINA 3H-23X GARVIN, OK	05/18	N GAL	262,181	0 606	OKEXCS OKMARG OKPROD 158,775 97 MKTG	67 90 6 78 1,429 38 NFXMC MKT 3,969 40	128,696 17	RI2	0 03628326 0 03628326 0 03628326	5,760 91	2 48 0 24 51 88	5,653 35
398103	05/18		9 007		MPROC OKERRF OKEXCS OKPROD	3,969 40 23,683 47 135 09 128 34 2,701 85			0 0000000 0 0000000 0 03628326 0 03628326 0 03628326		0 00 0 00 4 89 4 64 98 03	
598103 FINA 3H-23X GARVIN, OK 0 03628326	03/18	O BBLS	3,827	68 944	263,821 84 TAX	5,804 28	258,017 56	RI2	0 03628326 0 03628326	9,572 33	210 59	9,361 74
398105 FINA 4H-23X SARVIN, OK 0 03565360	05/18	G MCF 1 0599	55,864	2 305	128,756 41 MCM	NFXMC MKT 19,159 16	83,649 26	RI2	0 03565360	4,590 63	0 00	4,521 19
98105 INA 4H-23X	05/18	N GAL	321,962	0 613	MFL MGT MKTG MKTG OKERRF OKEXCS OKMARG OKPROD 197,335 65	16,013 40 5,209 81 3,218 91 0 00 88 37 8 396 8 39 1,767 48 NFXMC MKT	160,150 94	RI2	0 00000000 0 0000000 0 0000000 0 03565360 0 03565360 0 03565360 0 03565360 0 03565360 0 03565360	7,035 74	0 00 0 00 0 00 3 15 2 99 0 29 63 01	6,904 19
3ARVIN, OK 0 03565360					MKTG MPROC OKERRF OKEXCS OKPROD	4,933 39 29,239 53 168 10 159 69 3,361 92			0 0000000 0 0000000 0 03565360 0 03565360 0 03565360		0 00 0 00 6 00 5 68 119 87	

4 Waterway So The Woodland Owner Relation	s Texas 7 Is	7380							r Numb		ON FOUN 118	340 - 1
281-210-3348 866-415-4470 1	oll free						Ch	ecl	< Numb	er	19	902661
owner-relations Call Center Ho	@newfield	com					Re	mit	Numbe	er	20	062157
M-Th 8 00AM C	CST - 3 30F	MCST					Da	te				7/31/18
F 8 UDAIN CS I	- 12 00PM	CST										age 6 of 8
case Number	Prod	Product	MKT Volume	Price	MKT Gross	Deducts	MKT Net	Туре	Payment	Owner Gross	Owner Deduct	Owner Net
ease Name ounty, State	Date	UO M Factor			Ded Code				Decimal			
ntitled Interest 98105	05/18	0	3,654	68 944	251,919 40		246,376 98	RI2	0 03565360	8,981 83		8,784 23
NA 4H-23X ARVIN, OK 03565360		BBLS			TAX	5,542 42			0 03565360		197 60	
98107 INA 5H-23X ARVIN, OK	05/18	G MCF 1 0636	57,717	2 322	134,001 62	NFXMC MKT	85,939 80	RI2		4,833 89		4,761 65
03607346		1 0636			MCM MFL MGT	20,479 65 17,117 08 5,568 88			0 00000000		0 00	
					MKTG	3,350 04 0 00			0 00000000 0 00000000 0 00000000		0 00	
					OKERRF	90 84 86 29			0 03607346		3 27	
					OKMARG OKPROD	8 67 1.816 72			0 03607346 0 03607346		0 31 65 55	
98107 INA 5H-23X ARVIN, OK	05/18	N GAL	363,507	0 630	229,137 22	NFXMC MKT	188,590 82	RI2	0 03607346	8,265 76		8,109 08
ARVIN, OK 03607346					MKTG	5,728 43 31,254 78 197 88			0 00000000		0 00 0 00 7 13	
					OKERRF OKEXCS OKPROD	197 88 187 99 3,957 65			0 03607346 0 03607346 0 03607346		6 7 9	
98107 INA 5H-23X	05/18	O BBLS	5,453	68 944	375,936 62	3,957 65	367,665 73	RI2	0 03607346	13,561 32	142 76	13,262 95
ARVIN, OK 03607346		bbco			TAX	8,270 89			0 03607346		298 37	
98109 NA 6H-23X	05/18	G MCF	52,609	2 316	121,839 60	NFXMC MKT	78,449 59	RI2	0 03570944	4,350 84		4,285 58
ARVIN, OK 03570944		1 0622			MCM	18,472 19 15,439 23 5,023 01			0 00000000		0 00	
					MGT	3,045 99			0 00000000		0 00	
					OKERRF	0 00 82 91			0 00000000 0 03570944		0 00 2 96	
					OKEXCS OKMARG OKPROD	78 76 7 90 1,658 10			0 03570944 0 03570944		2 81 0 28	
3109 A 6H-23X	05/18	N GAL	322,272	0 629	202,563 61	NFXMC MKT	166,176 01	RI2	0 03570944 0 03570944	7,233 45	59 21	7,096 78
ARVIN, OK 03570944		GAL			MKTG MPROC	5,064 09 28,191 12			0 00000000		0 00 0 00	
					OKERRF OKEXCS	174 37			0 03570944		6 23 5 90	
98109	05/18	0	4,741	68 944	OKPROD 326,845 30	3,487 45	319,654 45	RI2	0 03570944	11,671 48	124 54	11,414 71
NA 6H-23X ARVIN, OK 03570944		BBLS			TAX	7,190 85			0 03570944		256 77	
01752	05/18	G	45,457	2 317	105,339 01	NFXMC MKT	67,842 84	RI2	0 03576013	3,766 93		3,710 38
NA 7H-23X ARVIN, OK		MCF 1 0629			мсм	15,961 81			0 00000000		0 00	
03576013					MFL MGT MKTG	13,341 03 4,340 38 2,633 48			0 00000000 0 00000000 0 00000000		0 00	
					OKERRE	2,633 48 0 00 71 70			0 00000000		0 00 0 00 2 57	
					OKEXCS	68 11 6 83			0 03576013 0 03576013 0 03576013		2 45 0 24	
01752	05/18	N	279,785	0 614	OKPROD 171,734 89	1,433 92 NFXMC MKT	140,435 38	RI2	0 03576013	6,141 27	51 29	6,025 59
NA 7H-23X ARVIN, OK		GAL			MKTG	4,293 37 24,359 93			0 00000000		0 00	-,
03576013					MPROC	147 37			0 00000000 0 03576013		0 00 5 27	
1752	05/18	0	4,621	68 944	OKEXCS OKPROD 318,582 40	140 01 2,947 50		DIA	0 03576013 0 03576013		5 00 105 41	
NA 7H-23X ARVIN, OK 03576013	05/18	BBLS	4,621	00 944	318,582 40 TAX	7,009 06	311,573 34	RI2	0 03576013 0 03576013	11,392 58	250 63	11,141 95
1754	05/18	G	25,743	2 307	59,392 44	NFXMC MKT	38,550 96	RI2	0 04292763	2,549 58	-	2,510 99
NA 8H-26 ARVIN, OK 04292763		MCF 1 0610			мсм	8,839 56		_	0 00000000		0 00	_,
J4282103					MEL	7,388 19 2,403 68			0 00000000 0 00000000000000000000000000		0 00 00 000	
					MKTG MTT OKERRF	1,484 81 0 00 40 76			0 00000000 0 00000000 0 04292763		0 00	
					OKEXCS	40 76 38 72 3 87			0 04292763 0 04292763 0 04292763		1 75 1 67 0 17	
					OKPROD	815 22			0 04292763		35 00	

4 Waterway Squ The Woodlands Owner Relations	Texas										ON FOUN	
281-210-3348												340 - 1
866-415-4470 to owner-relations@		com							k Numb			902661
Call Center Hour M-Th 8 00AM CS	S								t Numbe	er		062157
F 8 00AM CST -	12 00PM	CST					Da	ate				7/31/18
						-			_		F	age 7 of 8
ase Number ase Name	Prod	Product U O M	MKT Volume	Price	MKT Gross	Deducts	MKT Net	Type	Payment	Owner Gross	Owner Deduct	Owner Net
unty, State titled Interest	mm/yy	Factor			Ded Code			1	Decimal			
1754 NA 8H-26	05/18	GAL	149,797	0 593	88,890 87	NFXMC MKT	71,782 59	RI2	0 04292763	3,815 87		3,744 83
RVIN, OK 04292763					MKTG MPROC	2,222 27 13,490 39			0 00000000		0.00	
					OKERRF	75 40			0 04292763		0 00	
				1 1	OKEXCS OKPROD	71 63		1	0 04292763 0 04292763		3 07	
1754 NA 8H-26	05/18	io	2,291	68 944	157,929 91	1,000 01	154,455 33	RI2	0 04292763	6,779 55	. 64 74	6,630 40
RVIN, OK 04292763		BBLS			TAX	3,474 58			0 04292763		149 15	
1835	05/18	G	47,267	2 334	110,312 63	NFXMC MKT	70,452 14	RI2	0 01007463	1,111 36		1,094 78
RGUSON 7H-14X RVIN, OK		MCF 1 0684			MCM	16,944 46			0 00000000		0.00	1,00470
1007463					MFL	14,162 34			0 00000000		0 00	
		1			MGT	4,607 58 2,757 82			0 00000000		0.00	
		[			MTT	0.00			0 00000000		0 00	
					OKERRF	74 60 70 87			0 01007463		0 76	
					OKMARG	7 10			0 01007463		0 07	
1835 RGUSON 7H-14X	05/18		304,148	0 630	OKPROD 191,495 99	1,491 96 NFXMC MKT	157,658 10	ŔI2	0 01007463 0 01007463	1,929 24	. 15 03	1,892 62
RVIN, OK 1007463					MKTG	4,787 40			0 000000000		0 00	
1007400					OKERRF	25,859 60 165 64			0 00000000		0 00	
					OKEXCS OKPROD	157 35 3,312 73			0 01007463		1 59	
835	05/18	0	11,229	67 994	763,509 54	3,31273	746,711 20	RI2	0 01007463	7,692 12	33 36	7,522 88
RGUSON 7H-14X RVIN. OK		BBLS			TAX	16,798 34			0 01007464			1,022 00
1007464					1.20	16,796 34			0 01007464		169 24	
RGUSON 8H-14X	05/18	G MCF	35,796	2 334	83,543 18	NFXMC MKT	53,353 32	RI2	0 00985004	822 90	^ ·	810 63
RVIN, OK 0985004		1 0684			MCM MFL	12,832 57 10,725 58			0 00000000		0 00	
000004					MGT	3,489 48			0 00000000		0.00	
					MKTG	2,088 58			0 00000000		0 00	
					OKERRF	56 50			0 00000000 0 00985004		0 00 0 56	
					OKEXCS OKMARG	53 67 5 38			0 00985004		0 54	
					OKPROD	1,129 91			0 00985004		11 13	
837 RGUSON 8H-14X	05/18	N GAL	230,341	0 630	145,025 85	NFXMC MKT	119,395 43	RI2	0 00985004	1,428 49	1	1,401 39
RVIN, OK 0985004					MKTG	3,625 65			0 00000000		0 00	
3055004	1				MPROC OKERRF	19,584 27			0 00000000 0 00985004		0 00	
					OKEXCS	119 17			0 00985004		1 16	
837	05/18	0	8,275	67 994	OKPROD 562,652 21	2,508 83	550.273 03	RI2	0 00985004	5,542 11	24 71	5,420 18
RGUSON 8H-14X RVIN, OK		BBLS			TAX	12,379 18			0 00985003	0,042	121 93	3,420 18
0985003	1										121 55	

Newfield requires that address changes/corrections be submitted in writing. You can find the Notice of Change of Address form by logging into our owner relations website <a href="https://secure.pds-austin.com/newfield/login.asp">https://secure.pds-austin.com/newfield/login.asp</a> If you prefer to have the form mailed to you, please email owner-relations@newfield.com> or call 281-210-3348 or toll free 866-415-4470 with your request

The calculation of royalty and revenue payments for Newfield's share of production is based upon the revenues received by Newfield for the sale of the oil, gas or other products to non-affiliated purchasers or processors. The payment reflected in the check may show certain deductions under the column titled "Deducts" for a proportionate share of costs paid by Newfield to non-affiliated third parties who provide certain services with respect to the production that was sold. Where Newfield is the Operator of the well, this statement may also depict information with respect to production sold by other oil and gas producer(s) who have remitted their royalty share of proceeds to Newfield for distribution. As to those proceeds, the information shown in this statement is based upon the information Newfield received from the other producer(s) or their purchaser(s). Federal and State taxes have been deducted as required.

Legend

Product Codes Volume (Gas = G, Oil = O, NGL = N) MKT = Marketed Volume

4 Water	d Mid-Continent way Square Place Surte 100 Jollands Texas 77380	MARY & JAMES HARRISON FOUNDATIO						
Owner R 281-210	telations	Owner Number	118340 - 1					
866-415	4470 toll free lations@newfield.com	Check Number	1902661					
Call Cen	ter Hours 0AM CST - 3 30PM CST	Remit Number	2062157					
F 8.00AM	A CST - 12 00PM CST	Date	07/31/18					
			Page 8 of 8					
Legend	(continued)							
RI2	ROYALTY INTEREST							
TAX MTT MPROC MFL OKEXCS OKPROD MCM MGT3 DKMARG MKTG MGT DKERRF	PRODUCTION TAXES MID CON - TREATING/SEPARATION DEDUCTION MID CONT PAYOR REMITTED PROCESSING CHARGE MID CON - FUEL / SHRINKAGE OR LINE LOSS DEDUCTION OKLAHOMA EXCISE TAX OKLAHOMA PRODUCTION TAX MID CON - COMPRESSION DEDUCTION MID CON - GATHERING - 3RD PARTY GATHERING CHARGE OKLAHOMA MARGINAL WELL FEE MARKETING FEE CHARGED TO MID C WORKING INTEREST OWNER MID CON - GATHERING DEDUCTION	S - 2 5%						
KERRE	OKLAHOMA ENERGY RESOURCES REVOLVING FUND							

DETACH AND RETAIN THIS STATEMENT FOR TAX PURPOSES COPIES WILL NOT BE PROVIDED WHEN MAKING INQUIRIES, PLEASE HAVE OWNER NUMBER AND REMIT NUMBER READILY AVAILABLE

**Rear Image** 

00349510505

Newfield Mid-Continent 4 Waterway Square Place Suite 100 The Woodlands Texas 77380 Owner Relations 281-210-3348 865-415-4470 toll free owner-relations@newfield com Call Center Hours M-Th 8 00AM CST - 3 30PM CST F 8 00AM CST - 12 00PM CST

N.

PCE 000746 MARY & JAMES HARRISON FOUNDATION C/O BOKF NA AGENT PO BOX 1588 TULSA OK 74101



REORDER 901B1 · U S PATENT NO 5538290, 5575508, 5641183, 5785353, 5984364, 6030000

MARY & JAMES HARRISON	N FOUNDATION
Owner Number	118340 - 1
Check Number	1892075
Remit Number	2042666
Date	06/29/18
	Page 1 of 86

If you would like to be paid by Direct Deposit, please contact Owner Relations.

DETACH AND RETAIN THIS STATEMENT FOR TAX PURPOSES COPIES WILL NOT BE PROVIDED WHEN MAKING INQUIRIES, PLEASE HAVE OWNER NUMBER AND REMIT NUMBER READILY AVAILABLE

Newfield Exploration is actively acquiring additional interests in its properties if you are interested in selling your Working, Overnding Royalty or Relations Repartment at 866-415-4470 or email owner-relations@newfield.com

Lease Number	Prod	Product	MKT Votume	Price	MKT Gross	Deducts	MKT Net	Туре	Payment	Owner Gross	Owner Deduct	Owner Net
Lease Name	Date	UOM							Decimal			
County, State	mm/yy	Factor			Ded Code				Geoimai			
Entitled Interest												
325532	11/17		-14,498	2 957	-42,871 94	NFXMC MKT	-26,319 19	RI2	0 00148521	-63 70	Ì	-62 79
DESKINS 1H-7X		MCF										
GRADY, OK		1 0642			MCM	-5,344 70			0 00000000		0.00	
0 001 48521					MEL	-4,158 36			0 000000000		0.00	
	1				MGT	-4,750 66			0 000000000		0 00	
					MGT3	-629 09			0.00000000		0.00	
	}				MKTG	-1,071 80			0 00000000		0.00	
					OKERRF	-27 99			0 00148521		-0 04	
	1				OKEXCS	-26 59			0 00148521		-0.04	
					OKMARG	-2.18			0 00148521		0.00	
					OKPROD	-559 78			0 00148521		-0 83	
325532 DESKINS 1H-7X	11/17	G MCF	14,461	2 968	42,915 26	NFXMC MKT	26,227 91	RI2	0 00148521	63 75		62 85
GRADY, OK		1 0642			MCM	5,344 70			0 00000000		0.00	
0 00148521		1 0042			MFL	4,298,69			0 00000000		000	
		1			MGT	4,750 66			0 000000000		0.00	
				1	MGT3	624 33			0 00000000		0.00	
			i		MKTG	1,072 88			0 000000000		0 00 j	
					OKERRF	27 89			0 00148521		0 04	
					OKEXCS	26 51			0 00148521		0 03	
					OKMARG	2 17			0 00148521		0 00	
					OKPROD	557 93			0 00148521		0 83	
325532	11/17	N	-72,339	0 758	-54.840 37	NFXMC MKT	-45,040 87	RI2	0 00148521	-81 45		-79 92
DESKINS 1H-7X	1	GAL	-12,000	0750	-04,040.07		-40,040 07	Ruz	0 00 146521	-0140		-79.92
GRADY, OK	J	5AL		1	MKTG	-1,371 01			0 00000000		0 00	
0 00148521					MPROC	-7,410 94	1		0 00000000		0.00	
					OKERRF	-47 43	:		0 00148521		-0.07	
					OKEXCS	-45 05	-		0 00148521		-0 07	
					OKPROD	-948 59			0 00148521		-1 39	
					- OKFROD	-340.78			0 00 1400ZTT		-1.38	

Newfield Mid-Continent 4 Waterway Square Place Suite 100 The Woodlands Texas 77380 Owner Relations 281-210-3348 866-415-4470 toll free owner-relations@newfield com Call Center Hours M-Th 8 0CAM CST - 3 30PM CST F 8 0CAM CST - 12 00PM CST

	Page 2 of 86					
Date	06/29/18					
Remit Number	2042666					
Check Number	1892075					
Owner Number	118340 - 1					
MARY & JAMES HARRISON FOUNDATION						

Lease Number Lease Name	Prod	Product	MKT Volume	Price	MKT Gross	Deducts	MKT Net	Туре	Payment	Owner Gross	Owner Deduct	Owner Net
County, State Entitled Interest	Date mm/yy	U O M Factor			Decí Code				Decimal		-	
325532 DESKINS 1H-7X GRADY, OK 0 00148521	11/17	GAL	72,150	0 758	54,697 25 MKTG MPROC OKERRF OKEXCS OKPROD	NFXMC MKT 1,367 43 7,391 88 47 31 44 94 946 11	44,923 05		0 00148521 0 00000000 0 00000000 0 00148521 0 00148521 0 00148521	81 24	0 00 0 00 0 07 0 07 1 38	79 72
325532 DESKINS 1H-7X GRADY, OK 0 00148521	04/18	G MCF 1 0187	7,264	2 423	17,598 56 MCM MFL MGT MKTG OKERRF OKERCS	NFXMC MKT 2,984 38 2,117 70 2,652 61 449 43 439 97 9 40 8 92	8,754 74	RI2	C 00148521 C 00000000 C 00000000 D 00000000 D 00000000 D 00000000	26 14	0 00 0 00 0 00 0 00 0 00 0 00 0 01 0 01	25 84
325532 DESKINS 1H-7X GRADY, OK 0 00148521	04/18	N GAL	53,682	0 509	OKMARG OKPROD 27,343 45 MKTG MPROC	1 10 187 89 NFXMC MKT 683 58 4,072 82	22,088 00	RI2	0 00148521 0 00148521 0 00148521 0 00000000 0 00000000	40.62	0 00 0 28 0 00 0 00	39 92
325532 DESKINS 1H-7X GRADY, OK	04/18	O BBLS	5,832	65 453	OKERRF OKEXCS OKPROD 381,697 24 TAX	23 27 22 11 465 41 8,398 67	373,298 57	R12	0 00148521 0 00148521 0 00148521 0 00148521 0 00148521 0 00148521	566 89	0 02 0 02 0 66 12 46	554 43
0 00148521 334591 FERGUSON 1H-14X	01/15	G MCF	-54,174	3 450	-186,916 81	NFXMC MKT	-129,548 18	RI	0 01044737	-1,952 78		-1,935 76
GARVIN, OK 0 01044737 334591 FERGUSON 1H-14X	01/15	G MCF	· o		MCM MFL MGT MKTG OKERRF OKEXCS OKMARG OKPROD 0 00	-19,298 49 -26,027 28 -5,076 55 -4,872 92 -1,081 67 -135 43 -128 66 -814 -1,354 31 NFXMC MKT	-399 27	RI	0 00000000 0 00000000 0 00000000 0 000000	0.00	0 00 0 00 0 00 0 00 -1 43 -1 36 -9 08 -14 15	0 04
GARVIN, OK 0 01044737 334591	01/15	1 0222 G	54,174	3 450	MCM MFL MGT MKTG MKTG OKERRF OKEXCS OKMARG OKMARG OKPROD 186,916 81	0 00 0 00 0 00 0 00 404 09 -0 40 -0 38 0 00 -4 04 NFXMC MKT	129,546 30	RI2	0 00000000 0 00000000 0 00000000 0 000000	1,952 78	0 00 0 00 0 00 0 00 0 00 0 00 0 00 0 0	1,935 76
FERQUSON 1H-14X GARVIN, OK 0 01044737		MCF 1 0222			MCM MFL MKTG MKTG OKERFF OKEXCS OKEXCS OKMARG OKPROD	19,298 49 26,027 28 5,078 55 4,672 92 1,081 67 135 43 128 66 8 14 1,354 31			0 00000000 0 00000000 0 00000000 0 000000		0 00 0 00 0 00 0 00 1 43 1 36 0 08 14 15	
334591 FERGUSON 1H-14X GARVIN, OK 0 01044737	01/15	G MCF 1 0222	0		0 00 MCM MFL MGT MKTG MTT OKERRF	NFXMC MKT 0 00 0 00 0 00 - 0 00 - 404 09 0 40 0 38	399 27	R12	0 01044737 0 00000000 0 00000000 0 00000000 0 00000000	0.00	0 00 0 00 0 00 0 00 0 00 0 00 0 00 0 0	-0 04
334591 FERGUSON 1H-14X	01/15	NGAL	-423,257	0 329	OKEXCS OKMARG OKPROD -139,354 53	0 00 4 04 NFXMC MKT	-109,968 84	RI	0 01044737 0 01044737 0 01044737		0.00 0.04	-1,441 55
GARVIN, OK 0 01044737		- - -			MKTG MPROC OKERRF OKEXCS OKPROD	-3,483 86 -24,823 95 -114 53 -108 80 -1,145 31			0 0000000 0 00000000 0 01044737 0 01044737 0 01044737		0 00 0 00 -1 20 -1 14 -11 98	

.

Newfield Mid-Continent 4 Waterway Square Place Suite 100 The Woodlands Texas 77380 Owner Relations 281-210-3348 866-415-4470 toll free owner-relations@newfield com Call Center Hours M-Th 8 00AM CST - 3 30PM CST F 8 00AM CST - 12 00PM CST

MARY & JAMES HARRISON FOUNDATION							
Owner Number	118340 - 1						
Check Number	1892075						
Remit Number	2042666						
Date	06/29/18						
	Page 3 of 86						

Lease Number Lease Name County, State Entitled Interest	Prod Date mm/y)	Product U O M Factor	MKT Volume	Price	MKT Gross Ded Cade	Deducts	MKT Net	Тур	Payment Decimal	Owner Gross	Owner Deduct	Ówner Net
334591 FERGUSON 1H-14X	01/15	N GAL	423,257	7 0 329	139,354 53	NFXMC MKT	109,987 43	   Ri2	0 01044737	1,455 87		1,441 5
GARVIN, OK 0 01044737 334591 FERGUSON 1H-14X 6 GARVIN, OK 0 01044737	01/15		-18,944	42 715	MKTG MPROC OKERRF OKEXCS OKFROD -809,200 32 TAX	3,483 86 24,823 95 114 53 108 80 1,145 31 -9,736 25	-799,464 07	RI	0 00000000 0 000000000 0 01044737 0 01044737 0 01044737 0 01044737 0 01044737	-8,454 02	0 00 0 00 1 20 1 14 . 11 98 -101 72	-8,352 3
334591 FERGUSON 1H-14X GARVIN, OK 0 01044737	01/15	o Bels	18,944	42 715	809,200 32 TAX	9,736 25	799,464 07	R12	0 01044737 0 01044737	8,454 02	101 72	8,352 30
334591 FERGUSON 1H-14X GARVIN, OK 9 01044737	02/15	G MCF 1 0361	-75,925	2 999	-227,701 46 MCM	NFXMC MKT -26,061 73	-155,782 91	Ŕ	0 01044737	-2,378 89	0.00	-2,358 44
334591 ERGUSON 1H-14X GARVIN, OK	02/15	G MCF 1 0361	0		MFL MGT MKTG OKERRF OKERCF OKERCS OKMARG OKPAD 0 00	-30,349 77 -6,858 35 -5,692 54 -1,505 57 -162.93 -154 78 -11 40 -1,629 26 NFXMC MKT	·1,169 54	Ri	0 0000000 0 0000000 0 0000000 0 0000000 0 000000	0 00	0 00 0 00 0 00 0 00 -1 71 -1 61 -0 12 -17 01	0 14
0 01044737 334591 FERGUSON 1H-14X	02/15	G MCF	75,925	2 999	MCM MFL MGT MKTG MKTG OKERRF OKERCS OKMARG OKPROD 227,701 48	0 00 0 00 0 00 1,183 68 -1 18 -1 12 0 00 -11 84 NFXMC MKT	155,780 61	ŘI2	0 00000000 0 00000000 0 00000000 0 000000	2,378 89	0 00 0 000 0 00 0 00 0 00 0 01 0 01 0 0	2,358 44
GARVIN, OK 0 01044737 334591 FERGUSON 1H-14X	02/15	1 0361 G MCF	o		MCM MGT MKTG MKTG OKERRF OKEXCS OKMARG OKPROD 0 00	26,061 73 30,349 77 6,858 35 5,692 54 1,505 57 162 93 154 78 11 40 1,629 26 NFXMC MKT	1,169 54	RI2	0 00000000 0 00000000 0 00000000 0 000000	0 00	0 00 0 00 0 00 0 00 1 71 1 61 0 12 17 01	-0 14
GARVIN, OK ) 01044737 334591	02/15	N 0361	-532,246	0 379	MCM MFL MKTG MKTG OKERF OKERF OKEXCS OKMARG OKPROD -201,588 27	0 00 0 00 0 00 1,183 68 1 18 1 12 0 00 11 84 NFXMC MKT		2	0 00000000 0 00000000 0 00000000 0 000000		0 00 0 00 0 00 0 00 0 01 0 01 0 01 0 00 0 12	
ERGUSON 1H-14X 3ARVIN, OK 0 01044737	02/15	GAL	532,246	0 379	MKTG MPROC OKERRF OKEXCS OKPROD 201,588 27	-5,039 71 -33,523 61 -168 06, -159 66 -1,680 65 NFXMC MKT	-161,466 12		0 01044737 0 00000000 0 00000000 0 01044737 0 01044737 0 01044737 0 01044737	-2,106 06	0 00 0 00 -1 76 -1 66 -17 57	-2,085 07 2,085 08
FERGUSON 1H-14X SARVIN, OK 0 01044737		GAL			MKTG MPROC OKERRF OKEXCS OKPROD	5,039 71 33,523 61 168 06 159 66 1,680 65			0 00000000 0 00000000 0 01044737 0 01044737	_,	0 00 0 00 1 76 1 66	2,000 00
34591 ERGUSON 1H-14X ARVIN, OK 101044737		o BBLS	-18,812	45 259	-851,408 18 TAX	-10,240 17	-841,168 01	RI	0 01044737 0 01044737 0 01044737	-8,894 98	17 57 -106 99	-8,787 99
34591 ERGUSON 1H-14X ARVIN, OK 01044737		o BBLS	-6	45 609	-285 97 TAX	-3 44	-282 53		0 01044737 0 01044737	-2 97	-0 03	-2 94

Newfleid Mid-Continent 4 Waterway Square Place Suite 100 The Woodlands Texas 77380 Owner Relations 281-210-3348 866-415-4470 toll free owner-relations@newfield com Call Center Hours M-Th 8 00AM CST - 3 30PM CST F 8 00AM CST - 12 00PM CST

MARY & JAMES HARRISON FOUNDATION							
Owner Number	118340 - 1						
Check Number	1892075						
Remit Number	2042666						
Date	06/29/18						
	Page 4 of 86						

Lease Number Lease Name	Prod	Product	MKT Volume	Price	MKT Gross	Deducts	MKT Net	Туре	Payment	Owner Gross	Owner Deduct	Owner Net
County, State Entitled Interest	Date mm/yy	UOM Factor			Ded Code				Decimal			
334591 FERGUSON 1H-14X GARVIN, OK 0 01044737	02/15	O BBLS	18,812	45 259	851,408 18 TAX	10,240 17	841,168.01	RI2	0 01044737 0 01044737	8,894 98	106 99	8,787 99
334591 FERGUSON 1H-14X GARVIN, OK 0 01044737	02/15	O BBLS	6	45 609	285 97 TAX	3 44	282 53	RI2	0 01044737	2 97	0 03	2 94
334591	03/15		-63,506	3 011	-191,216 53	NFXMC MKT	-130,870 45	RI	0 01044737	-1,997 71		-1,980 51
FERGUSON 1H-14X GARVIN, OK 0 01044737		MCF 1 0371			MCM MFL MKTG MKTG OKERRF OKEXCS OKMARG OKPACD	-21,836 13 -25,503 48 -5,746 35 -4,780 41 -1,260 98 -136 87 -130 03 -9 54 -1,368 70	222.5.4		0 00000000 0 00000000 0 00000000 0 000000	0 00	0 00 0 00 0 00 0 00 -1 44 -1 37 -0 10 -14 29	
334591 FERGUSON 1H-14X GARVIN, OK 0 01044737	03/15	G MCF 1 0371	o L		0 00 MCM MGL MKTG MKTG OKERRF OKERRF OKERRG OKMARG OKPROD	NFXMC MKT 0 00 0 00 0 00 0 00 833 49 -0 83 -0 79 0 00 -8 33	-823 54	RI	0 01044737 0 00000000 0 00000000 0 00000000 0 000000		0 00 0 00 0 00 0 00 0 00 0 00 0 00 0 0	0.08
334591 FERGUSON 1H-14X GARVIN, OK 0 01044737	03/15	G MCF 1 0371	83,506	3 011	191,216 53 MCM MFL MGT MKTG MKTG OKERRF OKEXCS OKEXCS	NFXMC MKT 21,836 13 25,503 48 5,746 35 4,780 41 1,260 96 136 87 130 03 9 54	130,868 52	RI2	0 01044737 0 00000000 0 00000000 0 00000000 0 000000	1,897 71	0 00 0 00 0 00 0 00 0 00 1 44 1 37 0 10	1,980 51
334591 FERGUSON 1H-14X GARVIN, OK 0 01044737	03/15	G MCF 1 0371	0		OKERCO OKO MCM MGT MKTG MKTG OKERRF OKEXCS OKMARG	1,365 70 NFXMC MKT 0 00 0 00 0 00 0 00 0 00 -833 49 0 83 0 75 0 00	823 54	RI2	0 01044737 0 01044737 0 00000000 0 00000000 0 00000000 0 000000	۵ ۵۵	0 00 14 29 0 00 0 00 0 00 0 00 0 00 0 00 0 00 0	-0 06
334591 FERGUSON 1H-14X	03/15	N GAL	-446,771	0 363	OKPROD -162,161 67	8 33 ) NEXMC MKT	-128,778 91	RI	0 01044737 0 01044737	-1,694 16	0 08	-1,677 41
GARVIN, OK 0 01044737 334591 FERGUSON 1H-14X	03/15	N GAL	446,771	0 363	MKTG MPROC OKERRF OKEXCS OKPROD 162,161 67	-4,054 04 -28,088 16 -134 07 -127 37 -1,340 74 NFXMC MKT	128,777 27	RI2	0 00000000 0 00000000 0 01044737 0 01044737 0 01044737 0 01044737	1,694 16	0 00 0 00 -1 41 -1 34 -14 00	1,677 41
GARVIN, OK 0 01044737 334591 FERGUSON 1H-14X	03/15		-17,058	41 634	MKTG MPROC OKERRF OKEXCS OKPROD -710,183 83	4,054 04 28,088 16 134 07 127 37 1,340 74	-701,637 43	RI	0 00000000 0 00000000 0 01044737 0 01044737 0 01044737 0 01044737	-7,419 56		-7,330 28
GARVIN, OK 0 01044737 334591	03/15			41 983	TAX -398 00	-8,546 40	-393 21	וס	0 01044737		-89 28	4 00
FERGUSON 1H-14X GARVIN, OK 0 01044737	00/10	O BBLS	.9	41 903	-398 00 TAX	-4 79	-090 21	RI	0 01044737	-4 14	-0 05	-4 09
334591 FERGUSON 1H-14X GARVIN, OK 0 01044737	03/15	O BBLS	17,058	41 634	710, 183 83 TAX	8,546 40	701,637 43	RI2	0 01044737 0 01044737	7,419 55	89 28	7,330 27

68

/

Newfield Mid-Continent 4 Waterway Square Place Suite 100 The Woodlands Texas 77380 Owner Relations 281-210-3348 866-415-4470 toll free owner-relations@newfield.com Call Center Hours M-Th 8 00AM CST - 3 30PM CST F 8 00AM CST - 12 00PM CST

MARY & JAMES HARRISON FOUNDATION							
Owner Number	118340 - 1						
Check Number	1892075						
Remit Number	2042666						
Date	06/29/18						
	Page 5 of 86						

Lease Number Lease Name County, State	Prod Date mm/yy		MKT Volume	Price	MKT Gross Ded Code	Deducts.	MKT Net	Тур	e Payment Decimal	Owner Gross	Owner Deduct	Owner Net
Entitled Interest 334591	03/15	0	9	41 983	398 00	L	393 21	RI2	0 01044737	4 14	L	
FERGUSON 1H-14X GARVIN, OK 0 01044737		BBLS			TAX	4 79			0 01044737	4 [4	0.05	4 09
334591 FERGUSON 1H-14X GARVIN, OK	04/15	MCF	-81,619	2 675	-218,337 55	NFXMC MKT	-146,860 59	RI	0 01044737	-2,281 05	- <u>-</u>	-2,261 73
334591	04/15	1 0376 G	D		MCM MFL MKTG MKTG OKERRF OKERRF OKERCS OKMARG OKPROD 000	-27,367 60 -28,480 23 -7,202 00 -5,458 44 -1,606 83 -153 68 -146 00 -12 26 -1,536 81			0 0000000 0 0000000 0 0000000 0 0000000 0 000000	-	0 00 0 00 0 00 - 1 61 - 1 52 - 0 12 - 16 07	
FERGUSON 1H-14X GARVIN, OK 0 01044737		MCF 1 0376			MCM MFL MKTG MKTG OKERRF OKEXCS OKEXCS	NFXMC MKT 0 00 0 00 0 00 167 24 -0 17 -0 16 0 00	-165 24	RI	0 01044737 0 00000000 0 00000000 0 00000000 0 000000	0.00	0 00 0 00 0 00 0 00 0 00 0 00 0 00	0 01
334591 FERGUSON 1H-14X GARVIN, OK	04/15	G MCF 1 0376	81,619	2 675	OKPROD 218,337 55	-1.67 NFXMC MKT	146,858 39	Ri2	0 01044737	2 281 05	0.00	2,261 73
0 01044737	04/15		o		MCM MFL MGT MKTG MKTG OKERRF OKEXCS OKMARG OKMARG OKPROD 0 00	27,367 60 28,480 23 7,202 00 5,458 44 1,606 83 153 68 146 00 12 26 1,536 81 NFXMC MKT	165 24	¢IQ	0 0000000 0 0000000 0 0000000 0 0000000 0 000000	9 00 0	0 00 0 00 0 00 1 61 1 52 0 12 16 07	-0 01
FERGUSON 1H-14X GARVIN, 001044737		MCF 1 0376			MCM MFL MGT MKTG MTT OKERRF OKERRS OKMARG OKPROD	6 00 6 00 0 00 -167 24 0 17 0 16 6 00 1 67			0 00000000 0 00000000 0 00000000 0 000000		0 00 0 00 0 00 0 00 0 00 0 00 0 00 0 0	
334591 FERGUSON 1H-14X GARVIN, OK 0 01044737	04/15	N GAL	-540,292	0 353	-190,809 31 MKTG MPROC OKERRF	NFXMC MKT -4,770 23 -35,203 38 -155 61	-149,401 70	RI	0 01044737 0 00000000 0 00000000 0 01044737	-1,993 46	000	-1,974 02
334591 FERGUSON 1H-14X GARVIN, OK	04/15	N GAL	540,292	0 353	OKEXCS OKPROD 190,809 31 MKTG	-147 83 -1,556 06 NFXMC MKT	149,399 78	RI2	0 01044737 0 01044737 0 01044737	1,993 46	-1 63 -1 55 -16 26	1,974 02.
0 01044737 334591 FERGUSON 1H-14X		O BBLS	-17,111	46 904	MPROC OKERRF OKEXCS OKPROD -802,563 09	4,770 23 35,203 38 155 61 147 83 1,556 06	-792,912 57	R	0 0000000 0 0000000 0 01044737 0 01044737 0 01044737 0 01044737	-8,384 66	0 00 0 00 1 63 1 55 16 26	-8,283 84
GARVIN, OK 0 01044737 334591	0.005				TAX	-9,650 52			0 01044737		-100 82	
334091 FERGUSON 1H-14X GARVIN, OK 0 01044737		O BBLS	-5	47 254	-223 51 TAX	-2 69	-220 82	RI	0 01044737 0 01044737	-2 33	-0 03	-2 30
334591 FERGUSON 1H-14X GARVIN, OK 0 01044737		O BBLS	17,111	46 904	802,563 09 TAX	9,650 52	792,912 57		0 01044737 0 01044737	8,384 65	100 82	8,283 83 (
334591 FERGUSON 1H-14X GARVIN, OK 0 01044737		O BBLS	5	47 254	223 51 TAX	2 69	220 82		0 01044737 0 01044737	2 33	0 03	2 30

Newfield Mid-Continent 4 Waterway Square Piace Suite 100 The Woodlands Texas 77380 Owner Relations 281-210-3348 866-415-4470 toll free owner-relations@newfield com Call Center Hours M-Th 8 00AM CST - 13 30PM CST F 8 00AM CST - 12 00PM CST

MARY & JAMES HARRISON	FOUNDATION
Owner Number	118340 - 1
Check Number	1892075
Remit Number	2042666
Date	06/29/18
· · · · · ·	Page 6 of 86

Lease Number	P-~	Drowlawst	MKT Volume	Price	MKT Gross	Deducts	MKT Net	Туре	Payment	Owner Gross	Owner Deduct	Owner Net
Lease Name	Prod Date	Product U O M	{					l	Decimal			
County, State	mm/yy	Factor	ļ		Ded Code				Decinal			
Entitled Interest		L	<u>}</u>				<u> </u>					
334591	05/15	G	-80,092	2 648	-212,107 19	NEXMC MKT	142,422 81	RI	0 01044737	-2,215 96		-2,197 22
FERGUSON 1H-14X GARVIN, OK		MCF 1 0346			мсм	-26,775 75			0 000000000		0.00	
0 01044737		10340			MFL	27,667 49			0 000000000		0.00	
001011101				:	MGT	-7,046 25			0 00000000	· .	0.00	
				· ·	MKTG	5,302 68			0 00000000		0.00	
				·	MTT	-1,572 08			0.00000000		0.00	
					OKERRF	-149 05			0 01044737		-1 56	
		ĺ	Í	: I	OKEXCS	-141 59			0 01044737		-1 49	
					OKMARG	-12 03 ;			0 01044737		-0 12	
		-		{ }	OKPROD	-1,490.46		-	0 01044737		-15 57	
334591 FERGUSON 1H-14X	05/15	G	0		0.00	NFXMC MKT	-183 32	R	0 01044737	0 00		0 02
GARVIN, OK		1 0346			MCM	0 00			0 000000000		0.00	
0 01044737		10040			MEL	0 00			0 000000000		0.00	
					MGT	0 00			0.000000000		0.00	
					MKTG	0.00			0.000000000		0.00	
					MTT	185 55			0.00000000		0.00	
					OKERRF	-0 19			0 01044737		0.00	
					OKEXCS	-0 18			0 01044737		0 00	
				1	OKMARG	0 00			0 01044737		0.00	
					OKPROD	-1 86			0 01044737		-0.02	
334591	05/15	G	80,092	2 6 4 8	212,107 19	NEXMC MKT	142,420 67	RI2	0 01044737	2,215 96		2,197 22
FERGUSON 1H-14X		MCF		'	MCM	00 775 75			00000000		0.00	
GARVIN, OK 0 01044737		1 0346			MFL	26,775 75 27,667 49,			0 00000000		0 00 0 00	
0.01044137					MGT	7,046 25			0 00000000		0 00	
					MKTG	5,302 68			0 00000000	:	000	
				i	MTT	1,572 08			0 00000000		0 00	
					OKERRF	149 05			0 01044737	Í	1 56	
					OKEXCS	141 59			0.01044737		1 49	
					OKMARG	12 03			0 01044737		0 12	
		l			OKPROD	1,490.46			0.01044737		15 57	
334591	05/15	G	0		0.00	NFXMC MKT	183 32	RI2	0.01044737	0.00		-0 02
FERGUSON 1H-14X		MCF		!								
GARVIN, OK		1 0346			MCM	0.00			0.00000000		0.00	
0 01044737					MFL	0.00			0.00000000		0.00	
					MGT MKTG	0 00		i	0 000000000		0 00	
					MTT	-185 55		i	0 00000000		0 00	
				i	OKERRE	0 19			0 01044737		0 00	
				·	OKEXCS	0 18			0 01044737		0.00	
					OKMARG	0.00			0 01044737		0 00	
					OKPROD	1.86		i	0 01044737		0 02	
334591	05/15	N	-528,605	0 321	-169,615 76	NEXMC MKT	-129,696 21	RI	0 01044737	-1,772 03		-1,755 13
FERGUSON 1H-14X		GAL									1	
GARVIN, OK					MKTG	-4,240 39			0.000000000		0 00 j	
0 01044737			•		MPROC	-34,442.07			0 00000000		0.00	
			i		OKERRF OKEXCS	-135 17 -128 42			0 01044737		-1 42 -1 36	
					OKPROD	-1,351 74			0 01044737		-14 12	
334591	05/15	N	528,605	0 321	169,615 76	NEXIC MKT	129,694 50	010	0 01044737	1,772.03	- 14 12	1,755 13
FERGUSON 1H-14X	00/15	GAL	020,000	0.321	199/010 10	DISCOME INST.	129,094 00	1442	001044737	1,112.03		1,700-13
GARVIN, OK				i	MKTG	4,240 39			0 000000000		0.00	
0 01044737			1		MPROC	34,442 07			0 00000000		0 00	
			1	I I	OKERRF	135 17			0 01044737		1 42	
			t i i i i i i i i i i i i i i i i i i i									
					OKEXCS	128 42			0 01044737		1 36	
					OKEXCS OKPROD				0 01044737 0 01044737			
334591	05/15	o	-15,008	52 525	OKEXCS	128 42	-830,706 44	RI	0 01044737	-8,784 26	1 36	-8,678 69
FERGUSON 1H-14X	05/15	O BBLS	-15,008	52 525	OKEXCS OKPROD -840,810 15	128 42 1,351 74	-830,706 44	RI	0 01044737 0 01044737 0 01044737	-8,784 26	1 36 14 12	-8,678 69
FERGUSON 1H-14X GARVIN, OK	05/15		-15,008	52 525	OKEXCS OKPROD	128 42	-830,706 44	RI	0 01044737 0 01044737	-8,784 26	1 36	-8,678 69
FERGUSON 1H-14X	05/15		-15,008	52 525	OKEXCS OKPROD -840,810 15	128 42 1,351 74	-830,706 44	RI	0 01044737 0 01044737 0 01044737	-8,784 26	1 36 14 12	-8,678 69
FERGUSON 1H-14X GARVIN, OK 0 01044737		BBLS	ļ		OKEXCS OKPROD -840,810 15 TAX	128 42 1,351 74			0 01044737 0 01044737 0 01044737 0 01044737 0 01044737		1 36 14 12	
FERGUSON 1H-14X GARVIN, OK 0 01044737 334591		BBLS	-16,008		OKEXCS OKPROD -840,810 15	128 42 1,351 74	-830,706 44	RI RI	0 01044737 0 01044737 0 01044737	-8,784 26 -1 28	1 36 14 12	-8,678 69 -1 27
FERGUSON 1H-14X GARVIN, OK 0 01044737 334591 FERGUSON 1H-14X		BBLS	ļ		OKEXCS OKPROD -840,810 15 TAX -123 20	128 42 1,351 74 -10,103 71			0 01044737 0 01044737 0 01044737 0 01044737 0 01044737		1 36 14 12 -105 57	
FERGUSON 1H-14X GARVIN, OK 0 01044737 334591		BBLS	ļ		OKEXCS OKPROD -840,810 15 TAX	128 42 1,351 74			0 01044737 0 01044737 0 01044737 0 01044737 0 01044737		1 36 14 12	
FERGUSON 1H-14X GARVIN, OK 0 01044737 334591 FERGUSON 1H-14X GARVIN, OK		BBLS	ļ		OKEXCS OKPROD -840,810 15 TAX -123 20	128 42 1,351 74 -10,103 71			0 01044737 0 01044737 0 01044737 0 01044737 0 01044737		1 36 14 12 -105 57	
FERGUSON 1H-14X GARVIN, OK 0 01044737 334591 FERGUSON 1H-14X GARVIN, OK		BBLS	-2	52 876	OKEXCS OKPROD -840,810 15 TAX -123 20 TAX	128 42 1,351 74 -10,103 71	-121 72	RI	0 01044737 0 01044737 0 01044737 0 01044737 0 01044737 0 01044737 0 01044737	-1 28	1 36 14 12 -105 57	-1 27
FERGUSON 1H-14X GARVIN, OK 0 01044737 334591 FERGUSON 1H-14X GARVIN, OK 0 01044737	05/15	BBLS O BBLS	-2		OKEXCS OKPROD -840,810 15 TAX -123 20	128 42 1,351 74 -10,103 71		RI	0 01044737 0 01044737 0 01044737 0 01044737 0 01044737		1 36 14 12 -105 57	
FERGUSON 1H-14X GARVIN, OK 0 01044737 334591 FERGUSON 1H-14X GARVIN, OK 0 01044737 334591 FERGUSON 1H-14X GARVIN, OK	05/15	O BBLS O	-2	52 876	OKEXCS OKPROD -840,810 15 TAX -123 20 TAX	128 42 1,351 74 -10,103 71	-121 72	RI	0 01044737 0 01044737 0 01044737 0 01044737 0 01044737 0 01044737 0 01044737	-1 28	1 36 14 12 -105 57	-1 27
FERGUSON 1H-14X GARVIN, OK 0 01044737 334591 FERGUSON 1H-14X GARVIN, OK 0 01044737 334591 FERGUSON 1H-14X GARVIN, OK	05/15	O BBLS O	-2	52 876	OKEXCS OKPROD -840,810 15 TAX -123 20 TAX 840,810 15	128 42 1,351 74 -10,103 71	-121 72	RI	0 01044737 0 01044737 0 01044737 0 01044737 0 01044737 0 01044737 0 01044737	-1 28	1 38 14 12 -105 57 -0 01	-1 27
FERGUSON 1H-14X GARVIN, OK 0 01044737 334591 FERGUSON 1H-14X GARVIN, OK 0 01044737 334591 FERGUSON 1H-14X GARVIN, OK 0 01044737	05/15 05/15	O BBLS O BBLS	-2 16,008	52 876 52 525	OKEXCS OKPROD -840,810 15 TAX -123 20 TAX 840,810 15 TAX	128 42 1,351 74 -10,103 71	-121 72 830,706 44	RI RI2	0 01044737 0 01044737 0 01044737 0 01044737 0 01044737 0 01044737 0 01044737 0 01044737	-1 28 8,784 25	1 38 14 12 -105 57 -0 01	-1 27 8,678 68
FERGUSON 1H-14X GARVIN, OK 0 01044737 334591 FERGUSON 1H-14X GARVIN, OK-14X 0 01044737 334591 FERGUSON 1H-14X GARVIN, OK-14X 0 01044737 334591	05/15	BBLS O BBLS EBLS	-2	52 876 52 525	OKEXCS OKPROD -840,810 15 TAX -123 20 TAX 840,810 15	128 42 1,351 74 -10,103 71	-121 72	RI RI2	0 01044737 0 01044737 0 01044737 0 01044737 0 01044737 0 01044737 0 01044737	-1 28	1 38 14 12 -105 57 -0 01	-1 27
FERGUSON 1H-14X GARVIN, OK 0 01044737 334591 FERGUSON 1H-14X GARVIN, OK 0 01044737 334591 FERGUSON 1H-14X GARVIN, OK 0 01044737 334591 FERGUSON 1H-14X	05/15 05/15	O BBLS O BBLS	-2 16,008	52 876 52 525	OKEXCS OKPROD -840,810 15 TAX -123 20 TAX 840,810 15 TAX 123 20	128 42 1,351 74 -10,103 71 -1 48 10,103 71	-121 72 830,706 44	RI RI2	0 01044737 0 01044737 0 01044737 0 01044737 0 01044737 0 01044737 0 01044737 0 01044737 0 01044737	-1 28 8,784 25	1 38 14 12 -105 57 -0 01 105 57	-1 27 8,678 68
FERGUSON 1H-14X GARVIN, OK 0 01044737 334591 FERGUSON 1H-14X GARVIN, OK-14X 0 01044737 334591 FERGUSON 1H-14X GARVIN, OK-14X 0 01044737 334591	05/15 05/15	BBLS O BBLS EBLS	-2 16,008	52 876 52 525	OKEXCS OKPROD -840,810 15 TAX -123 20 TAX 840,810 15 TAX	128 42 1,351 74 -10,103 71	-121 72 830,706 44	RI RI2	0 01044737 0 01044737 0 01044737 0 01044737 0 01044737 0 01044737 0 01044737 0 01044737	-1 28 8,784 25	1 38 14 12 -105 57 -0 01	-1 27 8,678 68

Newfield Mid-Continent 4 Waterway Square Place Surle 100 The Woodlands Texas 77380 Owner Relations 281-210-3348 866-415-4470 toll free owner-relations@newfield.com Call Center Hours M-Th 8 00AM CST - 3 30PM CST F 8 00AM CST - 12 00PM CST

.

MARY & JAMES HARRIS	ON FOUNDATION
Owner Number	118340 - 1
Check Number	1892075
Remit Number	2042666
Date	06/29/18
	Page 7 of 86

Lease Number Lease Name County, State Entriled Interest	Prod Date mm/y		MKT Volume	Ртке	MKT Gross Ded Code	Deducts	MKT Net	Туре	Payment Decimal	Owner Gross	Owner Deduct	Owner Net
334591	06/15		-50,247	3 092	-155,348 85	NFXMC MKT	-107,340 87	RI	0 01044737	-1,622.97		-1,608 88
FERGUSON 1H-14X GARVIN, 0K 0 01044737 334591 FERGUSON 1H-14X	06/15	MCF 1 0650 G MCF	50,247	3 092	MCM MFL MGT MKTG OKERRF OKERCS OKMARG OKPROD 155,348 85	-17,292 28 -20,263 86 -4,550 60 -3,883 72 -1,015 28 -112 23 -106 62 -7 55 -1,122 27 NFXMC MKT		RI2	0 00000000 0 00000000 0 00000000 0 000000	1,622 97	0 00 0 00 0 00 0 00 - 1 00 - 1 18 - 1 13 - 0 07 - 13 71	1,608 88
GARVIN, OK 0 01044737 334591	06/15	1 0650	-341,383	0 268	MCM MFL MGT MKTG OKERRF OKEXCS OKMARG OKPROD -91,517 98	17,292,28 20,263,86 4,550,60 3,883,72 1,015,28 112,23 106,62 7,55 1,122,27			0 00000000 0 00000000 0 00000000 0 000000		0 00 0 00 0 00 1 00 1 18 1 13 0 07 11 71	
FERGUSON 1H-14X GARVIN, OK 0 01044737		GAL	-041,000	0.200	MKTG MPROC OKERRF OKEXCS	NFXMC MKT -2,287 95 -22,243 33 -69 27	-66,382.96	RI	0 01044737 0 00000000 0 00000000 0 01044737	-956 13	0 00 0 00 -0 71	-947 52
334591 FERGUSON 1H-14X GARVIN, OK	06/15	N GAL	341,383	0 268	OKPROD 91,517 98 MKTG	-65 81 -692 75 NFXMC MKT 2,287 95	66,362 03	RI2	0 01044737 0 01044737 0 01044737 0 01044737	956 13	-0 67 -7 23 0 00	947 52
0 01044737 334591 FERGUSON 1H-14X GARVIN, OK 0 01044737	06/15	O BBLS	-10,217	53 574	MPROC OKERRF OKEXCS OKPROD -547,392 25 TAX	22,243 33 69 27 65 81 692 75 -6,577 10	-540,815 15	RI	0 00000000 0 01044737 0 01044737 0 01044737 0 01044737 0 01044737	-5,718 80	0 00 0 71 0 67 7 23 -68 70	-5,650 10
334591 FERGUSON 1H-14X GARVIN, OK 0 01044737	06/15	o BBLS	-3	53 923	-168 78 TAX	-2 03	- 166 75	RI	0 01044737 0 01044737	-1 76	-0 02	-1 74
334591 FERGUSON 1H-14X GARVIN, OK 0 01044737	08/15	o BBLS	10,217	53 574	547,392 25 TAX	6,577 10	<b>5</b> 40,815 15	RI2	0 01044737 0 01044737	5,718 81	68 70	5,650 11
334591 FERGUSON 1H-14X GARVIN, OK 0 01044737	06/15	O BBLS	3	53 923	168 78 TAX	2 03	166 75	RI2	0 01044737 0 01044737	1 76	0.02	1 74
334591 FERGUSON 1H-14X GARVIN, OK 0 01044737	07/15	G MCF 1 0310	-68,434	2 978	-203,779 52 MCM MFL MKTG MKTG MKTRF OKERRF OKEXCS OKMARG	NFXMC NKT -22,799 24 -26,581 18 -5,999 80 -5,094 49 -1,336 60 -147 06 -139 71 -10 28	-140,652 98	RI	0 01044737 0 00000000 0 00000000 0 00000000 0 000000	-2,128 98	0 00 0 00 0 00 0 00 -1 54 -1 47	-2,110 49
334591 FERGUSON 1H-14X GARVIN, OK 0 01044737		G MCF 3 0310	68,434	2 978	OKPROD 203,779 52 MCM MFL MGT MKTG MTT OKERRF	1,470 61 NFXMC MKT 22,799 24 26,581 18 5,999 80 5,094 49 1,336 60 147 06	140,650 93	RI2	0 01044737 0 01044737 0 01044737 0 00000000 0 00000000 0 00000000 0 000000	2,128 98	-0 10 -15 38 0 00 0 00 0 00 0 00 0 00	2,110 49
334591 FERGUSON 1H-14X GARVIN, OK 0 01044737	07/15	N GAL	-450,100	0 252	OKEXCS OKMARG OKPROD -113,597 11 MKTG MPROC	139 71 10 28 1,470 61 NFXMC MKT -2,839 93 -29,327 02	-80,676 45	RI	0 01044737 0 01044737 0 01044737 0 01044737 0 01044737 0 00000000 0 00000000	-1,186 80	1 54 1 47 0 10 15 38 0 00 0 00	-1,176 33
					OKERRF OKEXCS OKPROD	-84 27 -80 06 -842 70			0 01044737 0 01044737 0 01044737		-0 87 -0 82 -8 78	

Newfield Mid-Continent 4 Waterway Square Place Suite 100 The Woodlands Texas 77380 Owner Relations 281-210-3348 866-415-4470 toll free owner-relations@newfield com Call Center Hours M-Th 8 00AM CST - 13 00PM CST F 8 00AM CST - 12 00PM CST

MARY & JAMES HARRISON FOUNDATION									
Owner Number	118340 - 1								
Check Number	1892075								
Remit Number	2042666								
Date	06/29/18								
	Page 8 of 86								

Lease Number Lease Name	Prod Date	Product U O M	MKT Volume	Price	MKT Gross	Deducts	MKT Net	Туре	Payment Decimal	Owner Gross	Owner Deduct	Owner Net
County, State Entitled Interest	mm/yy	Factor			Ded Code				Decanda			
334591 FERGUSON 1H-14X	07/15	N GAL	450,100	0 252	113,597 11	NEXMC MKT	80,675 31	RI2	0 01044737	1,186 80		1,176 33
GARVIN, OK 0 01044737 334591 FERGUSON 1H-14X GARVIN, OK	07/15	O BBLS	-12,855	46 002	MKTG MPROC OKERRF OKEXCS OKPROD -591,345 60 TAX	2,839 93 29,327 02 84 27 80 06 842 70 -7,111 57	-584,234 03	RI	0 00000000 0 00000000 0 01044737 0 01044737 0 01044737 0 01044737 0 01044737	-6,177 99	0 00 0 00 0 87 0 82 8 78 -74 29	-6,103 70
0 01044737						4,01101					1	
334591 FERGUSON 1H-14X GARVIN, OK 0 01044737	07/15	O BBLS	-6	46 352	-275 33 TAX	-3 31	-272 02	RI	0 01044737 0 01044737	-2 85	-0.03	-2 82
334591 FERGUSON 1H-14X GARVIN, OK 0 01044737	07/15	O BBLS	12,855	46 002	591,345 60 TAX	7,111 57	584,234 03	RI2	0 01044737 0 01044737	6,178 00	74 29	6,103 71
334591 FERGUSON 1H-14X	07/15	O BBLS	6	46 352	275 33	2.24	272 02	Ri2		2 85	1	2 82
GARVIN, OK 0 01044737			1		TAX	3 31			0 01044737		0.03	
334591 FERGUSON 1H-14X	08/15	G MCF	-73,793	3 064	-226,081 72	NFXMC MKT	-154,916 38	RI	0 01044737	-2,361 96		-2,341 64
GARVIN, OK 0 01044737	08/15	1 0422	D		MCM MFL MKTG MKTG OKERRF OKEXCS OKMARG OKPROD 0 00	-25,598 89 -30,257 39 -6,736 55 -5,652 04 -1,477 52 -162 01 -153 91 -11 08 -1,620 11 NFXMC MKT	-969 19	RI	0 00000000 0 00000000 0 00000000 0 000000	0.00	0 00 0 00 0 00 0 00 -1 69 -1 61 -0 10 -16 92	0 12
GARVIN, OK 0 01044737	our is	МСF 1 0422			MCM MFL MKTG MKTG OKERRF OKERCS OKEXCS	0 00 0 80 0 00 980 91 -0 98 -0 93 0 00	-555 13	151	0 00000000 0 00000000 0 00000000 0 000000		0 00 0 00 0 00 0 00 0 00 0 00 0 00 -0 01 0 01	0.12
334591 FERGUSON 1H-14X GARVIN, OK 0 01044737	08/15	G MCF 1 0422	73,793	3 064	OKPROD 226,081 72 MCM MFL	-9 81 NFXMC MKT 25,598 89 30,257 39	154,914 10	RI2	0 01044737 0 01044737 0 00000000 0 00000000	2,361 96	-0 10 0 00 0 00	2,341 64
334591	08/15		. 0		MGT MKTG MTT OKERRF OKEXCS OKMARG OKPROD 0 00	6,736 55 5,652 04 1,477 52 162 01 153 91 11 08 1,620 11 NFXMC MKT	969 19	RI2	0 0000000 0 0000000 0 0000000 0 01044737 0 01044737 0 01044737 0 01044737 0 01044737	0.00	0 00 0 00 1 69 1 61 0 10 16 92	-0 12
FERGUSON 1H-14X GARVIN, OK 0 01044737		MCF 1 0422			MCM MFL MKTG MKTG MKTG OKERRF OKEXCS OKMARG OKPROD	0 00 0 00 0 00 -980 91 0 98 0 93 0 00 9 81			0 00000000 0 00000000 0 00000000 0 000000		0 00 0 00 0 00 0 00 0 00 0 01 0 01 0 01	
334591 FERGUSON 1H-14X GARVIN, OK 0 01044737		N GAL	-542,284	0 199	-107,832 58 MKTG MPROC OKERRF OKEXCS OKPROD	NFXMC MKT -2,695 81 -32,928 26 -74 90 -71 16 -749 04	-71,553 87	RI	0 01044737 0 00000000 0 00000000 0 01044737 0 01044737 0 01044737		0 00 0 00 -0 77 -0 73 -7 83	-1,117 22
334591 FERGUSON 1H-14X GARVIN, OK 0 01044737	08/15	N GAL	542,284	0 199	107,832 58 MKTG MPROC OKERRF OKEXCS OKPROD	NFXMC MKT 2,695 81 32,928 26 74 90 71 16 749 04	71,552 78	RI2	0 01044737 0 00000000 0 00000000 0 01044737 0 01044737 0 01044737	1	0 00 0 00 0 77 0 73 7 83	1,117 22

١.

Newfield Mid-Continent 4 Waterway Square Place Suite 100 The Woodlands Texas 77380 Owner Relations 856-415-4470 toll free owner-relations@newfield.com Call Center Hours M-Th & COAM CST - 3 30PM CST F & 00AM CST - 12 COPM CST

MARY & JAMES HARRISON FOUNDATION								
Owner Number	118340 - 1							
Check Number	1892075							
Remit Number	2042666							
Date	06/29/18							
	Page 9 of 86							

Lease Number			MKT Volume	Price	MKT Gross	Deducts		17				
Lease Name County, State Entitled Interest	Prod Date mm/yy	Product UOM Factor	NINT TOLATE	1 that	Ded Code	Decucis	i MKT Net	Туре	Payment Decimal	Owner Gross	Owner Deduct	Owner Net
334591 FERGUSON 1H-14X GARVIN, OK 0 01044737	08/15	O BBLS	-11,549	37 713	-435,552 81 TAX	-5,245 28	-430,307 53	RI	0 01044737	-4,550 37	-54 80	-4,495 57
1 334591 FERGUSON 1H-14X GARVIN, OK 0 01044737	08/15	O BBLS	-6	38 063	-218 10 TAX	-2 63	-215 47	RI	0 01044737	-2 28	-0.03	-2 25
334591 FERGUSON 1H-14X GARVIN, OK 0 01044737	08/15	O BBLS	11,549	37 713	435,552 81 TAX	5,245 28	430,307 53	ŘI2	0 01044737	4,550 38	54 80	4,495 58
334591 FERGUSON 1H-14X GARVIN, OK 0 01044737	08/15	O BBLS	6	38 063	218 10 TAX	2 63	215 47	RI2	0 01044737 0 01044737	2 28	0.03	2 25
334591 FERGUSON 1H-14X GARVIN, OK	09/15	G MCF 1 0417	-68,483	2 787	-190,871 56 MCM	NFXMC MKT -23,180 76	-129,246 85	RI	0 01044737	-1,994 11	0.00	-1,977 10
334591 FERGUSON 1H-14X	09/15	G MCF	O		MFL MGT MKTG OKERRF OKEXCS OKMARG OKMARG OKMARG OKMARG	-25,017 08 -6,100 20 -4,771 79 -1,354 79 -135 22 -128 46 -10 28 -1,352 19 NFXMC MKT	-838 59	RI	0 0000000 0 0000000 0 0000000 0 0000000 0 01044737 0 01044737 0 01044737 0 01044737 0 01044737	0.00	0 000 0 000 0 000 -1 42 -1 36 -0 10 -14 13	0 08
GARVIN, OK 0 01044737 334591 FERGUSON 1H-14X	09/15	G MCF	68,483	2 787	MCM MGT MKTG MKTG OKERRF OKERRF OKERCS OKMARG OKPROD 190,871 56	0 00 0 00 0 00 848 74 -0 85 -0 81 0 00 -8 49 NFXMC MKT	129,244 93	RI2	0 00000000 0 00000000 0 00000000 0 000000	1,994 11	0 00 0 00 0 00 0 00 0 00 0 00 0 00 0 0	1,977 10
GARVIN, OK 0 01044737 334591 FERGUSON 1H-14X		G MCF	o		MCM MFL MKTG MKTG OKERRF OKEXCS OKMARG OKPROD 0 000	23,180 76 25,017 08 6,100 20 4,771 79 1,354 37 135 22 128 46 10 28 1,352 19 NFXMC MKT	838 59	RI2	0 00000000 0 00000000 0 00000000 0 000000	0.00	0 00 0 00 0 00 0 00 1 42 1 36 0 10 14 13	-0 08
GARVIN, OK D 01044737 334591	09/15	1 0417	-457,405	0 290	MCM MFL MKTG MKTG OKERRF OKERCS OKMARG OKPROD	0 00 0 00 0 00 .848 74 0 85 0 81 0 00 8 49		D	0 00000000 0 00000000 0 00000000 0 000000		0 00 0 00 0 00 0 00 0 00 0 00 0 00 0 0	_
FERGUSON 1H-14X GARVIN, OK 0 01044737		GAL	-407,400	0.290	-132,849 83 MKTG MPROC OKERRF OKEXCS	NFXMC NIKT -3,321 25 -29,817 78 -103 03 -97 88	-98,775 83		0 01044737 0 00000000 0 00000000 0 01044737 0 01044737	-1,387 93	0 00 0 00 -1 10 -1 04	-1,375 02
334591 FERGUSON 1H-14X GARVIN, OK 0 01044737	09/15	N GAL	457,405	0 290	OKPROD 132,849 83 MKTG	-1,030 32 NFXMC MKT 3,321 25	98,774 49	RIŻ	0 01044737 0 01044737 0 00000000	1,387 93	-10 77	1,375 02
334591 FERGUSON 1H-14X GARVIN, OK 0 01044737	09/15	o BBLS	-10,327	40 525	MPROC OKERRF OKEXCS OKPROD -418,516 94 TAX	29,817 78 100,03 97 88 1,030 32 -5,037 42	-413,479 52	RI	0 0000000 0 01044737 0 01044737 0 01044737 0 01044737 0 01044737	-4,372 36	0 00 1 10 1 04 10 77 -52 64	-4,319 72

Newfield Mid-Continent 4 Waterway Square Place Suite 100 The Woodlands Texas 77380 Owner Relations 281-210-3348 866-415-4470 toll free owner-relations@newfield com Call Center Hours M-Th 8 00AM CST - 3 30PM CST F 8 00AM CST - 12 00PM CST

MARY & JAMES HARRISO	ON FOUNDATION
Owner Number	118340 - 1
Check Number	1892075
Remit Number	2042666
Date	06/29/18
	Page 10 of 86

Lease Number	Prod	Product	MKT Volume	Price	MKT Gross	Deducts	MKT Net	Туре	Payment	Owner Gross	Owner Deduct	Owner Net
Lease Name County, State	Date	UOM			Ded Code				Decimal			
Entitled Interest	mm/yy	Factor		10.100	150.00		450.00		0.04044707			
334591 FERGUSON 1H-14X GARVIN, OK 0 01044737	09/15	O BBLS	-4	40 126	-158 90 TAX	-1 91	-156 99	R	0 01044737	-1 66	-0 02	-1 64
334591 FERGUSON 1H-14X GARVIN, OK 0 01044737	09/15	O BBLS	10,327	40 525	418,516 94 TAX	5,037 42	413,479 52	RI2	0 01044737 0 01044737	4,372 37	52 64	4,319 73
							1					
334591 FERGUSON 1H-14X GARVIN, OK 0 01044737	09/15	O BBLS	4	40 126	158 90 TAX	1 91	156 99	RI2	0 01044737 0 01044737	1 66	0 02	1 64
334591 FERGUSON 1H-14X	10/15	G MCF	-64,383	2 707	-174,277 42	NFXMC MKT	-118,423 35	ŔI	0 01044737	-1,820 74		-1,805 16
GARVIN, OK 0 01044737 334591 FERGUSON 1H-14X	10/15	1 0427 G MCF	o		MCM MGT MKTG MKTG OKERRF OKERCS OKERCD OKPROD OKPROD	-21,813 33 -22,842 03 -5,740 35 -4,356 94 0 00 -123 88 -117 69 -9 67 -1,238 82 NFXMC MKT	175 11	RI	6 0000000 6 0000000 6 0000000 6 0000000 6 0000000 0 0000000 8 01044737 6 01044737 9 01044737 0 01044737 0 01044737	0.00	0 00 0 00 0 00 0 00 -1 29 -1 24 -0 10 -12 95	-0 01
PERCOSON IN 4A GARVIN, OK 0 D1044737		1 0427			MCM MFL MGT MKTG OKERRF OKERCS OKMARG OKPROD	0 00 0 00 0 00 -177 23 0 18 0 17 0 00 1 77			6 0000000 6 0000000 6 0000000 6 0000000 6 0000000 0 01044737 6 01044737 6 01044737		0 00 0 00 0 00 0 00 0 00 0 00 0 00 0 0	
334591 FERGUSON 1H-14X GARVIN, OK 0 01044737	10/15	G MCF 1 0427	64,383	2 707	174,277 42 MCM MFL MGT	NFXMC MKT 21,813 33 22,842 03 5,740 35	118,421,60	RI2	0 01044737 0 00000000 0 00000000 0 00000000	1,820 74	0.00 0.00 0.00 0.00	1,805 16
334591 FERGUSON 1H-14X	10/15	G MCF	0		MKTG MTT OKERRF OKEXCS OKMARG OKPROD 0 00	4,356 94 0 00 123 88 117 69 9 67 1,238 82 NEXMC MKT	- <b>17</b> 5 11	RI2	0 00000000 0 00000000 0 01044737 0 01044737 0 01044737 0 01044737 0 01044737	0.00	0 00 0 00 1 29 1 24 0 10 12 95	0 01
GARVIN, OK 0 01044737		1 0427			MCM MFL MGT MKTG MTT OKERRF OKERRF	0 00 0 00 0 00 177 23 -0 18 -0 17			0 00000000 0 00000000 0 00000000 0 000000		0 00 0 00 0 00 0 00 0 00 0 00 0 00 0 0	
334591 FERGUSON 1H-14X	10/15	N GAL	-430,419	0 303	OKMARG OKPROD -130,582 64	0 00 -1 77 NFXMC MKT	-98,325 28	RI	0 01044737 0 01044737 0 01044737	-1,364 25	0 00 -0 01	-1,351 42
GARVIN, OK 0 01044737 334591	10/15		430,419	0 303	MKTG MPROC OKERRF OKEXCS OKPROD 130,582 64	-3,264 57 -28,058 83 -102 52 -97 40 -1,025 24 NFXMC MKT	98,323 97	RI2	0 00000000 0 00000000 0 01044737 0 01044737 0 01044737 0 01044737	1,364 25	0 00 0 00 -1 08 -1 03 -10 72	1,351 42
FERGUSON 1H-14X GARVIN, OK 0 01044737		GAL			MKTG MPROC OKERRF OKEXCS OKPROD	3,264 57 28,058 83 102 52 97 40 1,025 24			0 00000000 0 00000000 0 01044737 0 01044737 0 01044737		0 00 0 00 1 08 1 03 10 72	
334591 FERGUSON 1H-14X GARVIN, OK 0 01044737	10/15	O BBLS	-9,653	41 460	-400,222 13	-4,816 44	-395,405 69	RI	0 01044737	-4,181 25		-4,130 93
334591 FERGUSON 1H-14X GARVIN, OK 0 01044737	10/15	O BBLS	-2	41 058	-85 40 TAX	-1 03	-84 37	RI	0 01044737 0 01044737	-0 88	-0 01	-0 87

櫾

Newfield Mid-Continent 4 Waterway Square Place Suite 100 The Woodlands Texas 77380 Owner Relations 281-210-3348 866-415-4470 toll free owner-relations@newfield.com Call Center Hours M-Th 8 00AM CST - 3 30PM CST F 8 00AM CST - 12 00PM CST

MARY & JAMES HARRISON FOUNDATION							
Owner Number	118340 - 1						
Check Number	1892075						
Remit Number	2042666						
Date	06/29/18						
	Page 11 of 86						

Lease Number Lease Name County, State Entitled interest	Prod Date mm/yy	Product UOM Factor	MKT Volume	Price	MKT Gross Ded Code	Deducts	MKT Net	Тур	Payment Decimal	Owner Gross	Owner Deduct	Owner Net
334591 FERGUSON 1H-14X GARVIN, OK 0 01044737	10/15	O BBLS	9,653	41 460	400,222 13 TAX	4,816 44	395,405 69	RI2	0 01044737	4,181 25	50 32	4,130 93
334591 FERGUSON 1H-14X GARVIN, OK 0 01044737	10/15	O BBLS	2	41 058	85 40 TAX	1 03	84 37	RI2	0 01044737 0 01044737	0 88	0.01	0 87
334591 FERGUSON 1H-14X GARVIN, OK 0 01044737	11/15	G MCF 1 0565	-55,150	2 226	-122,749 86 MCM MFL	NFXMC MKT -18,917 73 -16,077 13	-78,984 17	RI	0 01044737	-1,282 42	0.00	-1,272 06
334591	11/15		0		MGT MKTG MTT OKERRF OKEXCS OKMARG OKPROD 000	-4,978 35 -3,068 75 0 00 -82 78 -78 64 -8 28 -827 77 NFXMC MKT	154 35	RI	0 0000000 0 0000000 0 0000000 0 0000000 0 01044737 0 01044737 0 01044737 0 01044737 0 01044737	0.00	0 00 0 00 0 00 0 00 -0 88 -0 80 -0 08 -8 62	-0 01
FERGUSON 1H-14X GARVIN, OK 0 01044737		MCF 1 0565			MCM MFL MGT MKTG OKERRF OKERRF OKEXCS OKMARG	8 00 0 00 0 00 -156 22 0 16 0 15 0 00			0 00000000 0 00000000 0 00000000 0 000000		0 00 0 00 0 00 0 00 0 00 0 00 0 00 0 0	
334591 FERGUSON 1H-14X GARVIN, OK 0 01044737	11/15	G MCF 1 0565	55,150	2 226	OKPROD 122,749 86 MCM MFL	1 56 NFXMC MKT 18,917 73 16,077 13	78,982 93	Ri2	0 01044737 0 01044737 0 00000000 0 00000000	1,282 42	0.01 0.00 0.00	1,272 06
334591 FERGUSON 1H-14X GARVIN, OK	11/15	G MCF	٥		MGT MKTG MTT OKERRF OKEXCS OKMARG OKPROD 0 00	4,978 35 3,063 75 0 00 82 78 73 64 3 28 827 77 NFXMC MKT	- 154 35	Ri2	0 0000000 0 0000000 0 0000000 0 01044737 0 01044737 0 01044737 0 01044737 0 01044737	0 00	0 00 0 00 0 00 0 86 0 80 0 08 8 62 8 62	0.01
0 01044737 334591	11/15		-371,919	0 292	MCM MFL MGT MKTG MTT OKERRF OKEXCS OKMARG OKPROD -108,519 45	0 00 0 00 0 00 156 22 -0 16 -0 15 0 00 -1 56 NFXMC MKT	-80,708 27		0 COOCOOO 0 DOOCOOO 0 00000000 0 00000000 0 00000000 0 000000	-1,133 74	0 00 0 00 0 00 0 00 0 00 0 00 0 00 0 0	-1,123 28
FERGUSON 1H-14X GARVIN, OK 0 01044737 334591	11/15		371,919	0 292	MKTG MPROC OKERRF OKEXCS OKPROD 108,519 45	-2,712 99 -24,334 17 -84 19 -79 98 -841 85 NFXMC MKT	80,707 18	RI2	0 00000000 0 00000000 0 01044737 0 01044737 0 01044737 0 01044737 0 01044737	1,133 74	0 00 0 00 -0 87 -0 82 -8 77	1,123 28
FERGUSON 1H-14X SARVIN, OK D 01044737		GAL			MKTG MPROC OKERRF OKEXCS OKPROD	2,712 99 24,334 17 84 19 79 98 841 85			0 00000000 0 00000000 0 01044737 0 01044737 0 01044737	.,10074	0 00 0 00 0 87 0 82 8 77	4, 129 28
334591 FERGUSON 1H-14X GARVIN, OK 9 01044737	11/15	O BBLS	-8,601	37 815	-325,241 52 TAX	-3,916 74	-321,324 78	RI	0 01044737 0 01044737 0 01044737	-3,397 91	8 77 -40 91	-3,357 00
334591 FERGUSON 1H-14X GARVIN, OK ) 01044737	11/15	O BBLS	-1	37 414	-47 89 TAX	-0 58	-47 31	RI	0 01044737 0 01044737	-0 48	0 00	-0 48
134591 ERGUSON 1H-14X SARVIN, OK 101044737		O BBLS	8,601	37 815	325,241 52 TAX	3,916 74	321,324 78	RI2	0 01044737	3,397 91	40 91	3,357 00

Newfield Mid-Continent 4 Waterway Square Place Suite 100 The Woodlands Texas 77380 Owner Relations 281-210-3348 866-415-4470 toll free owner-relations@newfield com Call Center Hours M-Th 8 00AM CST - 3 30PM CST F 8 00AM CST - 12 00PM CST

MARY & JAMES HARRISO	N FOUNDATION
Owner Number	118340 - 1
Check Number	1892075
Remit Number	2042666
Date	06/29/18
	Page 12 of 86

Lease Number	Prod	Product	MKT Volume	Price	MKT Gross	Deducts	MKT Net	Туре	Payment	Owner Gross	Owner Deduct	Owner Net
Lease Name County, State	Date mm/yy	U O M Factor			Ded Code				Decimal			
Entitled Interest 334591	11/15	0	1	37 414	47 89		47 31	RI2	0 01044737	0.48		0 48
FERGUSON 1H-14X GARVIN, OK 0 01044737		BBLŠ			ТАХ	0 58			0 01044737		0.00	
334591 FERGUSON 1H-14X	12/15	G MCF	-40,713	2 295	-93,424 45	NFXMC MKT	-59,569 90	RI	0 01044737	-976 02		-968 20
GARVIN, OK 0 01044737		1 0505			MCM MFL MGT MKTG MTT OKERRF OKERCS	-14,477 62 -12,687 36 -3,809 90 -2,335 61 0 00 -62 45 -59 33			0 00000000 0 00000000 0 00000000 0 000000		0 00 0 00 0 00 0 00 0 00 -0 63 -0 60	
334591	12/15	G	0		OKMARG OKPROD 0 00	-59 35 -6 11 -624 50 NFXMC MKT	111 35	RI	0 01044737 0 01044737 0 01044737	0.00	-0 07 -6 52	-0 01
FERGUSON 1H-14X GARVIN, OK 0 01044737		MCF 1 0505			MCM MFL MGT MKTG MTT	0 00 0 00 0 00 0 00 -112 70			0 00000000 0 00000000 0 00000000 0 000000		0 00 0 00 0 00 0 00 0 00 0 00	
334591 FERGUSON 1H-14X	12/15	G MCF	40,713	2 295	OKERRF OKEXCS OKMARG OKPROD 93,424 45	0 11 0 13 0 00 1 13 NFXMC MKT	59,568.96	RI2	0 01044737 0 01044737 0 01044737 0 01044737 0 01044737 0 01044737	976 02	0:00 0:00 0:00 0:01	968 20
GARVIN, OK 0 01044737		1 0505			MCM MFL MGT MKTG MTT OKERRF OKERRF OKEXCS OKMARG	14.477 62 12,687 36 3,809 90 2,335 61 0 00 62 45 59 33 6 11			0 00600000 0 00000000 0 00000000 0 00000000		0 00 0 00 0 00 0 00 0 00 0 63 0 63 0 07	
334591	12/15		o		OKPROD 0 00	624 50 NFXMC MKT	-111 35	RI2	0 01044737	0.00	6 52	0 01
FERGUSON 1H-14X GARVIN, OK 0 01044737		MCF 1 0505			MCM MFL MGT MKTG MTT	0 00 0 00 0 00 0 00 112 70			0 00000000 0 00000000 0 00000000 0 000000		0.00 0.00 0.00 0.00 0.00	
334591 FERGUSON 1H-14X	12/15	N GAL	.304,106	0 253	OKERRF OKEXCS OKMARG OKPROD -77,029 49	-0 11 -0 11 0 00 -1 13 NFXMC MKT	-55,954 77	RI	0 01044737 0 01044737 0 01044737 0 01044737 0 01044737 0 01044737	-804 77	0:00 0:00 0:00 -0:01	-797 53
GARVIN, OK 0 01044737 334591	12/15		304,106	0 253	MKTG MPROC OKERRF OKEXCS OKPROD 77,029 49	-1,925 74 -18,622 79 -56 41 -55 49 -584 07	55,953 99	RI2	0 00000000 0 00000000 0 01044737 0 01044737 0 01044737 0 01044737	804 77	0 00 0 00 -0 56 -6 08	797 53
534391 FERGUSON 1H-14X GARVIN, OK 0 01044737	1215	N GAL	304,106	0233	MKTG MPROC OKERRF OKEXCS OKPROD	NFXMC MKT 1,925 74 18,622 79 58 41 55 49 584 07	23,923 89	RIZ	0 00000000 0 00000000 0 01044737 0 01044737 0 01044737	50477	0.00 0.00 0.60 0.56 6.08	197 33
334591 FERGUSON 1H-14X GARVIN, OK 0 01044737	12/15	o BBLS	-6,393	31 562	-201,787 46 TAX	-2,433 74	-199,353 72	RI	0 01044737	-2,108 16	-25 42	-2,082 74
334591 FERGUSON 1H-14X GARVIN, OK 0 01044737	12/15	O BBLS		31 150	-12 46 TAX	-0 15	-12 31	RI	0 01044737 0 01044737	-0 12	0 00	-0 12
334591 FERGUSON 1H-14X GARVIN, OK 0 01044737	12/15	o BBLS	6,393	31 562	201,787 48 TAX	2,433 74	199,353 72	RI2	0 01044737 0 01044737	2,108 15	25 42	2,082 73
334591 FERGUSON 1H-14X GARVIN, OK 0 01044737	12/15	O 8BLS	0	31 150	12 46 TAX	0 15	12 31	RI2	0 01044737 0 01044737	0 12	0.00	0 12

訞

Newfield Mid-Continent 4 Waterway Square Place Suite 100 The Woodlands Texas 77380 Owner Relations 281-210-3348 865-415-4470 toll free owner-relations@newfield.com Call Center Hours M-Th 8 00AM CST - 3 30PM CST F 8 00AM CST - 12 00PM CST

1

MARY & JAMES HARRISON FOUNDATION								
Owner Number	118340 - 1							
Check Number	1892075							
Remit Number	2042666							
Date	06/29/18							
	Page 13 of 86							

4

Lease Number Lease Name	Prod		MKT Volume	Price	MKT Gross	Deducts	MKT Net	Туре	Payment	Owner Gross	Owner Deduct	Owner Net
County, State Entitled Interest	Date mm/y		}	ĺ.	Ded Code				Decmai	Í		
334591 FERGUSON 1H-14X	01/16	G MCF	-53,325	2 488	-132,558 02	NFXMC MKT	-84,405 84	RI	0 01044737	-1,384 85		-1,373 7
GARVIN, OK 0 01044737 334591 FERGUSON 1H-14X	01/16	MCF	53,325	2 486	MCM MFL MKTG OKERRF OKEXCS OKMARG OXPROD 132,556 02	-20,250 25 -18,487 15 -5,329 01 -3,313 90 0 00 -88 49 -84 07 -884 90 NFXMC MKT		Ri2	0 00000000 0 00000000 0 00000000 0 00000000	1,384 85	0 00 0 00 0 00 0 00 0 00 0 00 -0 93 -0 87 -0 87 -0 08 -9 24	
GARVIN, OK 0 D1044737		1 0560			MCM MFL MGT MKTG OKERRF OKEXCS OKEXCS OKMARG OKPROD	20,250 25 18,487 15 5,329 01 3,313 90 0 00 88 49 84 07 8 01 8 01 884 90			6 00000000 0 00000000 0 00000000 0 000000		0 00 0 00 0 00 0 00 0 93 0 87 0 08 9 24	
334591 FERGUSON 1H-14X	01/16	N GAL	-432,975	0 196	-85,030 27	NFXMC MKT	-56,341.08	Ri	0 01044737	-688 34	9 24	-881 03
GARVIN, OK 0 01044737 334591 FERGUSON 1H-14X	01/16	N	432,975	0 196	MKTG MPROC OKERRF OKEXCS OKPROD 85,030 27	-2,125 76 -26,048 22 -58 98 -56 03 -589 82 NFXMC MKT	56,340 22	RI2	0 00000000 0 00000000 0 01044737 0 01044737 0 01044737 0 01044737	886 34	0 00 0 00 -0 60 -0 57 -6 14	881 03
GARVIN, OK 0 01044737 334591 FERGUSON 1H-14X	01/16	O BBLS	-839	25 017	MKTG MPROC OKERRF OKEXCS OKPROD -20,992 04	2,125,76 26,048 22 58 98 56 03 589 82	-20,738 25	RI	0 00000000 0 00000000 0 01044737 0 01044737 0 01044737 0 01044737	-219 32	0 00 0 00 0 60 0 57 6 14	-216 66
GARVIN, OK 0 01044737					TAX	-253 79			0 01044737		-2 66	
334591 FERGUSON 1H-14X GARVIN, OK 0 01044737	01/16	o BBLS	-7,056	26 387	-186,178 24 TAX	-2,249 52	-183,928 72	RI	0 01044737 0 01044737	-1,945 08	-23 50	-1,921 58
334591 FERGUSON 1H-14X GARVIN, OK 0 01044737	01/16	o BBLS	-4	25 986	-95 11 TAX	-1 15	-93 96	Ri	0 01044737 0 01044737	-1 00	-0 01	-0 99
334591 FERGUSON 1H-14X GARVIN, OK 0 01044737	01/16	O BBLS	839	25 017	20,992 04 TAX	253 79	20,738 25	RI2	0 01044737 0 01044737	219 32	2 65	216 67
334591 FERGUSON 1H-14X GARVIN, OK 0 01044737	01/16	o BBLS	7,056	26 387	186,178 24 ⊺AX	2,249 52	183,928 72	RI2	0 01044737 0 01044737	1,945 09	23 50	1,921 59
334591 FERGUSON 1H-14X BARVIN, OK D 01044737	01/16	O BBLS	4	25 986	95 11 TAX	1 15	93 96		0 01044737 0 01044737	1 00	0 01	0 99
334591 FERGUSON 1H-14X GARVIN, OK D 01044737	02/16	G MCF 1 0482	-57,855	2 258	-130,636 29 MCM MFL MGT MKTG MKTG OKERRF OKEXCS OKMARG OKPROD	NFXMC M/KT -19,620 50 -16,772 75 -5,215 92 -3,265 91 0 00 -88 83 -84 39 -84 39 -86 82	-84,782 35		0 01044737 0 00000000 0 00000000 0 00000000 0 000000	-1,364 80	0 00 0 00 0 00 0 00 -0 93 -0 87 -0 08 -9 29	-1,353 63

Newfield Mid-Continent 4 Waterway Square Place Suite 100 The Woodlands Texas 77380 Owner Relations 281-210-3348 866-415-4470 toll free owner-relations@newfield.com Call Center Hours M-Th 8 00AM CST - 3 30PM CST F 8 00AM CST - 12 00PM CST

	Page 14 of 86								
Date	06/29/18								
Remit Number	2042666								
Check Number	1892075								
Owner Number	118340 - 1								
MARY & JAMES HARRISON FOUNDATION									

Lease Number	Dred	Product	MKT Volume	Price	MKT Gross	Deducts	MKT Net	Type	Payment	Owner Gross	Owner Deduct	Owner Net
Lease Name	Prod Date	UOM			Designation				Decimal			
County, State Entitled Interest	mm/yy	Factor			Ded Code							
334591	02/16	G	57,855	2 258	130,636 29	NEXMC MKT	84,781.03	RI2	0 01044737	1,364 80		1,353 63
FERGUSON 1H-14X GARVIN, OK		MCF 1 0482	:		мсм	19,820 50			0 000000000		0.00	:
0 01044737					MFL	16,772 75			0 00000000		0.00	
					MGT	5,215 92			0 00000000		0 00 0 00	
					MKTG MTT	3,265 91 0 00			0 000000000		000	
					OKERRF	88 83			0 01044737		0 93	
					OKEXCS OKMARG	84 39 8 69		-	0 01044737		0 87 0 08	
					OKPROD	888 27			0 01044737		9 29	
334591	02/16	N	-366,105	0 200	-73,254 05	NEXINC MIKT	-45,519 91	RI	0 01044737	-765 30		-759 37
FERGUSON 1H-14X GARVIN, OK		GAL		İ	мкта	-1,831 35			0 00000000		0.00	
0 01044737					MPROC	25,495 42			0.00000000		0.00	
					OKERRF OKEXCS	-47 76 -45 37			0 01044737		-0 48 -0 46	i
					OKPROD	477 59			0 01044737		-4 99	
334591	02/16	N	366,105	0 200	73,254 05	NEXMC MKT	45,519 18	RI2	0 01044737	765 29		759 36
FERGUSON 1H-14X		GAL			мкта	1,831 35			0 00000000		0.00	
GARVIN, OK 0 01044737					MPROC	25,495 42			0 000000000		0.00	
					OKERRF	47 76	ì		0 01044737		0.48	
					OKEXCS OKPROD	45 37 477 59	:		0 01044737		0 46 4 99	
334591	02/16	0	-7,548	24 985	-188,585 52		-186,305 50	RI	0 01044737	-1,970 23		-1,946 42
FERGUSON 1H-14X GARVIN, OK		BBLS			TAV	-2,280 02	1		0 01044737		-23 81	
0 01044737				1	TAX	-2,280 02			0.01044757		-23 61	
334591 FERGUSON 1H-14X	02/16	O BBLS	-3	24 585	-72 28		-71 41	RI	0 01044737	-0 73		-0 72
GARVIN, OK		CDLO			TAX	-0 87			0 01044737		-0 01	
0 01044737												
334591	02/16	0	7.548	24 985	188,585 52		186,305 50	R12	0 01044737	1,970 23		1,946 42
FERGUSON 1H-14X	0210	BBLS	,,,,,,,,,,,,,,,,,,,,,,,,,,,,,,,,,,,,,,,	24 000			,,			.,		.,
GARVIN, OK	1				TAX	2,280 02			0 01044737		23 81	
0 01044737												
334591	02/16	io 🛛	3	24 585	72 28		71 41	RI2	0 01044737	073	1	0.72
FERGUSON 1H-14X GARVIN, OK		BBLS			TAX	0 87			0 01044737		0.01	
0 01044737					100	0.07			001044737		001	
334591 FERGUSON 1H-14X	03/16	G MCF	-50,001	1 696	-84,782 26	NEXMC MKT	-49,198.06	RI	0 01044737	-885 74		-879 26
GARVIN, OK		1 0557			MCM	-17,445 68	Ì		0 00000000		0.00	
0 01044737					MFL MGT	-10,991 08 -4,590 97			0 00000000		0.00	
			ļ		MKTG	-2,119 56			0 00000000		0.00	
			ĺ		MTT	0.00			000000000		000	
					OKERRF OKEXCS	-51 75 -49 17			0 01044737		-0 52 -0 50	
			j -		OKMARG	-7 51			0 01044737		-0.07	
					OKPROD	-517 55		_	0 01044737		-5 39	
334591 FERGUSON 1H-14X	03/16	G MCF	50,001	1 696	84,782 26	NEXMC MKT	49,197 20	812	0 01044737	885 75		879 27
GARVIN, OK		1 0557			MCM	17,445 68			0 000000000		0.00	
0 01044737					MFL MGT	10,991 08 4,590 97			0.00000000		0.00	
					MKTG	2,119 56		-	0 000000000		0 00	
					MTT	0.00			0 00000000		0.00	
					OKERRF OKEXCS	51 75 49 17			0 01044737		0 52 0 50	
					OKMARG	7 51			0 01044737		0.07	
					OKPROD.	517 55		_	0 01044737		5 39	
334591 FERGUSON 1H-14X	03/16	N GAL	-329,272	0 258	-85,100 91	NFXMC MKT	-59,973 72	RI	0 01044737	-889 07		-881 30
GARVIN, OK					MKTG	-2,127 52			0.00000000		0.00	
0 01044737					MPROC OKERRF	-22,440 65 -62 66			0 00000000		0.00	
					OKEXCS	-59 53			0 01044737		-0 60	
					OKPROD			_	0 01044737		-6 54	
334591 FERGUSON 1H-14X	03/16	N GAL	329,272	0 258	85,100 91	NFXMC MKT	59,972 86	R12	0 01044737	889 07		881 30
GARVIN, OK	1			:	MKTG	2,127 52			0 000000000		0 00	
0 01044737	1				MPROC	22,440 65			0 00000000 0		0.00	
	1				OKERRF OKEXCS	62 66 59 53			0 01044737		0 63 0 60	
	1		[		OKPROD	626 60			0 01044737		6 54	
334591	03/16	0	-7,254	33 303	-241,585 25		238,672,92	RI	0 01044737	-2,523 94	1	-2,493 51
FERGUSON 1H-14X GARVIN, OK		BBLS			TAX	-2,912 33			0 01044737		-30 43	
0 01044737	1				100	2,0,2,00					<b>CF C</b>	
	1		I		· · · · · · · · · · · · · · · · · · ·						l	

颷

Newfield Mid-Continent 4 Waterway Square Place Suite 100 The Woodlands Texas 77380 Owner Relations 281-210-3348 866-415-4470 toll free owner-relations@newfield com Call Center Hours M-Th 8 00AM CST - 3 30PM CST F 8 00AM CST - 12 00PM CST

MARY & JAMES HARRISON FOUNDATION								
Owner Number	118340 - 1							
Check Number	1892075							
Remit Number	2042666							
Date	06/29/18							
	Page 15 of 86							

Lease Number Lease Name County, State Entitled Interest	Prod Date mm/yy	Product U O M Factor	MKT Volume	Price	MKT Gross Ded Code	Deducts	MKT Net	Туре	Payment Decimal	Owner Gross	Owner Deduct	Owner Net
334591 FERGUSON 1H-14X GARVIN, OK 0 01044737	03/16	BBLS	-1	31 101	-30 79 TAX	-0 37	-30 42	RI	0 01044737	-0 31	000 G	-0 31
334591 FERGUSON 1H-14X GARVIN, OK 0 01044737	03/16	O BBLS	7,254	33 303	241,585 25 TAX	2,912 33	238,672 92	RI2	0 01044737 0 01044737	2,523 93	30 43	2,493 50
334591 FERGUSON 1H-14X GARVIN, OK 0 01044737	03/16	O BBLS	1	31 101	30.79 TAX	0 37	30 42	RI2	0 01044737 0 01044737	0 31	0.00	0 31
334591 FERGUSON 1H-14X GARVIN, OK	04/16	G MCF 1 0340	-44,844	1 854	-83,145 47 MCM	NFXMC MKT	-49,349 30	RI	0 01044737	-868 67		-862 16
0 01044737 334591 FERGUSON 1H-14X GARVIN, OK	04/16	G MCF 1 0340	44,844	1 854	MFL MKTG MKTG OKERRF OKEXCS OKMARG OKPROD 83,145 47	-15,933 31 -11,150 09 -4,192 98 -2,078 64 0 00 -51 87 -49 28 -6 73 -518 69 NFXMC MKT	49,348 46	RI2	0 00000000 0 0000000 0 0000000 0 0000000	868 67	0 00) 0 00 0 00 0 00 0 00 0 00 0 52 -0 50 -0 07 -5 42	<b>862 16</b> 7
0 01044737		1 0340			MCM MFL MGT MKTG OKERRF OKERCS OKMARG OKPROD	15,933 31 11,150 09 4,192 98 2,078 64 0 00 51 87 49 28 6 73 518 69			0 0000000 0 0000000 0 0000000 0 0000000 0 000000		0 00 0 00 0 00 0 00 0 52 0 50 0 07 5 42	
334591 FERGUSON 1H-14X GARVIN, OK 0 01044737	04/16	N GAL	-317,619	0 294	-93,274 89 MKTG MPROC OKERRF	NFXMC MKT -2,331 87 -20,495 26 -72 78	-69,786 04	R	0 01044737 0 00000000 0 00000000 0 01044737	-974 47	0 00 0 00 -0 75	-965 41
334591 FERGUSON 1H-14X GARVIN, OK 0 01044737	04/16	N GAL	317,619	0 294	OKEXCS OKPROD 93,274 89 MKTG MPROC	-69 14 -727 80 NFXMC MKT 2,331 87 20,495 26	69,785 10	RI2	0 01044737 0 01044737 0 01044737 0 00000000 0 00000000	974 47	-0 71 -7 60 0 00 0 00	965 41
334591 FERGUSON 1H-14X GARVIN, OK 0 01044737	04/16	o BBLS	-6,799	36 832	OKERRF OKEXCS OKPROD -250,406 15 TAX	72 78 69 14 727 80 -3,016 15	-247,390 00	RI	0 01044737 0 01044737 0 01044737 0 01044737 0 01044737 0 01044737	-2,616 08	0 75 0 71 7 60 -31 53	-2,584 55
334591 FERGUSON 1H-14X GARVIN, OK	04/16	O BBLS	-2	34 387	-62 24 TAX	-0 75	-61 49	RI	0 01044737 0 01044737	-0 64	0 60	-0 64
0 01044737 334591 FERGUSON 1H-14X GARVIN, OK 0 01044737	04/16	O BBL\$	6,799	36 632	250,406 15 TAX	3,016 15	247,390.00	RI2	0 01044737 0 01044737	2,616 08	31 53	2,584 55
334591 FERGUSON 1H-14X GARVIN, OK 0 01044737	04/16	o BBLS	2	34 387	62 24 TAX	0 75	61 49	Rł2	0 01044737 0 01044737	0 64	0 00	0 64
334591 FERGUSON 1H-14X GARVIN, OK 0 01044737		G MCF 1 0591	-61,382	1 995	-122,479 88 MCM MFL MGT MKTG MTT OKERRF OKEXCS OKMARG OKPROD	NFXMC MKT -21,487 27 -16,214 59 -5,654 55 -3,062 00 0 00 -79 12 -75 17 -9 22 -791 23	-75,379 86	ļ	0 01044737 0 00000000 0 00000000 0 00000000 0 00000000	-1,279 59	0 00 0 00 0 00 0 00 - 0 81 -0 77 -0 09 -8 26	-1,269 55

Newfield Mid-Continent 4 Waterway Square Place Suite 100 The Woodlands Texas 77380 Owner Relations 281-210-3348 866-415-4470 toll free owner-relations@newfield.com Call:Center Hours M-Th 8 00AM CST - 3 30PM CST F 8 00AM CST - 12 00PM CST

0 01044737

MARY & JAMES HARRISO	IN FOUNDATION
Owner Number	118340 - 1
Check Number	1892075
Remit Number	2042666
Date	06/29/18
	Page 16 of 86

Lease Number		-	MKT Volume	Price	MKT Gross	Deducts	MKT Net	Type	r.	Owner Gross	Owner Deduct	Owner Net
Lease Name	Prod Date	Product UOM	MICL VOIDINE	FILE		Devotis	141121 1462	1990	Payment Decimal		Office Device	Control (Net
County, State Entitled Interest	mm/yy	Factor			Ded Code				Cecumar			
334591	05/16	G	61,382	1 995	122,479 88	NFXMC MKT	75,378 63	RI2	0 01044737	1,279 59		1,269 56
FERGUSON 1H-14X GARVIN, OK 0 01044737		MCF 1 0591			MCM MFL MGT MKTG MTT OKERRF OKEXCS OKMARG OKPROD	21,487 27 16,214 59 5,654 55 3,062 00 79 12 75 17 9 22 791 23			0 00000000 0 00000000 0 00000000 0 000000		0 00 0 00 0 00 0 00 0 00 0 81 0 77 0 09 8 26	
334591 FERGUSON 1H-14X GARVIN, OK 0 01044737	05/16	N GAL	-414,514	0 357	-147,940 98 MKT G MPROC OKERRF OKEXCS OKPROD	NFXMC MKT -3,698 52 -27,639 42 -120 30 -114 29 -1,203 02	-115,495 33	RI	0 01044737 0 00000000 0 00000000 0 01044737 0 01044737 0 01044737	-1,545 61	0 00 0 00 -1 26 -1 20 -12 56	-1,530 59
334591 FERGUSON 1H-14X GARVIN, OK 0 01044737	05/16	N GAL	414,514	0 357	147,940 98 MKTG MPROC OKERRF OKEXCS	NFXMC MXT 3,698 52 27,639 42 120 30 114 29		RI2	0 01044737 0 00000000 0 00000000 0 01044737 0 01044737	1,545 61	0:00 0:00 1:26 1:20	1,530 59
334591 FERGUSON 1H-14X GARVIN, OK 0 01044737	05/16	O BBLS	-6,834	42 998	ОКРВОД -293,838 20 ТАХ	1,203 02 -3,535 28	-290,302 92	R	0 01044737 0 01044737 0 01044737	-3,069 85	12 56 -36 93	-3,032 92
334591 FERGUSON 1H-14X GARVIN, OK 0 01044737	05/16	O BBLS	-4	40 770	-154 52 TAX	-1 86	-152 66	RI	0 01044737 0 01044737	-1 61	-0 02	-1 59
334591 FERGUSON 1H-14X GARVIN, OK 0 01044737	05/16	O BBLS	6,834	42 998	293,636 20 TAX	3,535 28	290,302 92	RI2	0 01044737 0 01044737	3,069 85	36 93	3,032 92
334591 FERGUSON 1H-14X GARVIN, OK 0 01044737	05/16	O BBLS	4	40 770	164 52 TAX	1 86	152 66	RI2	0 01044737 0 01044737	1 61	0 02	1 59
334591 FERGUSON 1H-14X GARVIN, OK 0 01044737	06/16	G MCF 1 0493	-46,D41	2 213	-101,890 38 MCM MGT MKTG MTT OKERRF OKEXCS OKEXCS	NFXMC MKT -16,546 24 -13,624 95 -4,354 27 -2,547 26 0 00 -67 36 -64 00 -6 91	-64,232 96	RI	0 01044737 0 00000000 0 00000000 0 00000000 0 000000	-1,064 49	0 00 0 00 0 00 0 00 0 00 -0 70 -0 70 5 -0 65 -0 07	-1,056 03
334591 FERGUSON 1H-14X GARVIN, OK 0 01044737	06/16	G MCF 1 0493	46,041	2 213	OKPROD 101,890 38 MCM MFL MGT MTT OKERRF	-673 65 NFXMC M/T 16,546 24 13,624 95 4,354 27 2,547 26 0 00 67 36	64,231 93	RI2	0 01044737 0 01044737 0 00000000 0 00000000 0 00000000 0 000000	1,064 49	-7.04 0.00 0.00 0.00 0.00 0.00 0.00 0.00	1,056 03
334591 FERGUSON 1H-14X GARVIN, OK	06/16	N GAL	-325,694	0 357	OKEXCS OKMARG OKPROD -116,314 99 MKTG	64 00 6 91 673 65 NFXMC MKT -2,907 87	-91,247 19	RI	0 01044737 0 01044737 0 01044737 0 01044737 0 01044737	i	0 65 0 07 7 04 0 00	-1,203 29
0 01044737 334591	06/16	N	325,694	0 357	MRTO MPROC OKERRF OKEXCS OKPROD 116,314 99	-21,283 69 -95 03 -90 28 -950 31 NFXMC MKT	91,246 01	RI2	0 00000000 0 01044737 0 01044737 0 01044737 0 01044737	- - - -	0 00 -1 01 -0 95 -9 93	1,203 29
FERGUSON 1H-14X GARVIN, OK 0 01044737 334591	06/16	GAL		45 740	MKTG MPROC OKERRF OKEXCS OKPROD -252,563 78	2,907 87 21,283 69 95 03 90 28 950 31		R	0 00000000 0 00000000 0 01044737 0 01044737 0 01044737 0 01044737	-2,638 62	0 00 0 00 1 01 0 95 9 93	-2,606 88
FERGUSON 1H-14X GARVIN, OK		BBLS	-3,322		-232,303 78 TAX	-3,037 46	-243,520 32		0 01044737	-2,000 02	-31 74	-2,000 00

00074600609

DETACH AND RETAIN THIS STATEMENT FOR TAX PURPOSES COPIES WILL NOT BE PROVIDED WHEN MAKING INQUIRIES, PLEASE HAVE OWNER NUMBER AND REMIT NUMBER READILY AVAILABLE

1

Newfield Mid-Continent 4 Waterway Square Place Suite 100 The Woodlands Texas 77380 Owner Relations 281-210-3348 866-415-4470 toll free owner-relations@newfield.com Call Center Hours M-Th 8 00AM CST - 3.30PM CST F 8 00AM CST - 12 C0PM CST

MARY & JAMES HARRISON FOUNDATIO								
Owner Number	118340 - 1							
Check Number	1892075							
Remit Number	2042666							
Date	06/29/18							
	Page 17 of 86							

Lease Number Lease Name County, State	Prod Date mm/yy	Product UOM Factor	MKT Volume	Price	MKT Gross Ded Code	Deducts	MKT Net	Туре	Payment Decimal	Owner Gross	Öwner Deduct	Owner Net
Entitled Interest 334591 FERGUSON 1H-14X GARVIN, OK	06/16		a	43 182	-9 50 TAX	-011	-9 39	Ri	0 01044737	-0 08	0.00	-0 08
0 01044737 334591 FERGUSON 1H-14X GARVIN, OK 0 01044737	06/16	O BBLS	5,522	45 740	252,563 78 TAX	3,037 46	249,526 32	RI2	0 01044737	2,638 62	31 74	2,605 88
334591 FERGUSON 1H-14X GARVIN, OK 0 01044737	06/16	o BBLS	o	43 182	9 50 TAX	0 11	9 39	RI2	0 01044737	• 0.08	0 00	80 0
334591 FERGUSON 1H-14X	07/16	MCF	-44,353	3 067	-136,032 44	NEXMC MICT	-92,311 93	RÏ	0 01044737	-1,421 18	-	-1,409 02
GARVIN, OK 0 01044737 334591 FERGUSON 1H-14X	07/16	1 0515 G MCF	44,353	3 067	MCM MFL MGT MKTG MKTG OKERRF OKERRF OKERARG OKPROD 136,032 44	-16,460 72 -18,669 89 -4,331 77 -3,400 81 0 00 -96 57 -91 74 -8 66 -965 70 NFXMC MKT	92,310 56	RI2	0 0000000 0 0000000 0 0000000 0 0000000 0 000000	1,421 18	0 00 0 00 0 00 0 00 -1 03 -0 96 -0 07 -10 10	1,409 02
GARVIN, OK 0 01044737		1 0515			MCM MFL MGT MKTG MTT OKERRF OKEXCS OKMARG	16,450 72 18,669 89 4,331 77 3,400 81 0 00 96 57 91 74 6 66			0 00000000 0 0000000 0 0000000 0 0000000		0 00 0 00 0 00 0 00 1 03 0 96 0 07	
334591 FERGUSON 1H-14X GARVIN, OK 0 01044737	07/16	N GAL	-336,047	0 340	OKPROD -114,182 19 MKTG MPROC OKERRF	965 70 NFXMC MKT -2,854 55 -21,173 68 -22 01	-89,297 12	RI	0 01044737 0 01044737 0 00000000 0 00000000 0 00000000	-1,192 90	10 10 0 00 0 00	-1,181 27
334591 FERGUSON 1H-14X GARVIN, OK	07/16	N GAL	336,047	0 340	OKEXCS OKPROD 114,182 19 MKTG	-93 01 -88 36 -930 09 NFXMC MKT 2,854 55	89,295 97	RI2	0 01044737 0 01044737 0 01044737 0 01044737 0 01044737	1,192 90	-0 99 -0 92 -9 72 0 00	1,181 27
0 01044737 334591 FERGUSON 1H-14X	07/16	O BBLS	-6,292	41 762	MPROC OKERRF OKEXCS OKPROD -262,754 57	21,173 68 93 01 88 36 930 09	-259,592 63	Ri	0 00000000 0 01044737 0 01044737 0 01044737 0 01044737	-2,745 07	0 00 0 99 0 92 9 72	-2,712 03
GARVIN, OK 0 01044737					TAX	-3,161 94			0 01044737		-33 04	
334591 FERGUSON 1H-14X GARVIN, OK 0 01044737	07/16	o BBLS	-3	39 710	-130 25 TAX	-1 57	-128 68	RI	0 01044737 0 01044737	-1 35	-0 01	-1 34
334591 FERGUSON 1H-14X GARVIN, OK 0 01044737	07/16	o BBLS	6,292	41 762	262,754 57 TAX	3,161 94	259,592 63	RI2	0 01044737 0 01044737	2,745 07	33 04	2,712 03
334591 FERGUSON 1H-14X GARVIN, OK 0 01044737	07/16	o BBLS	3	39 710	і 30 25 ТАХ	1 57	128 66	1	0 01044737 0 01044737	1 35	0 01 j	- 134
334591 FERGUSON 1H-14X GARVIN, OK 0 01044737		G MCF 1 0513	-57,543	2 955	-170,058 81 MCM MFL MGT MKTG MTT OKERF OKEXCS OKMARG OKPAOD	NFXMC MKT -21,734 44 -23,699 72 -5,719 59 -4,251 47 -0,00 -118 91 -112 96 -8 64 -1,189,05	-113,603 26		0 01044737 0 00000000 0 00000000 0 00000000 0 000000	-1,776 66	0 00 0 00 0 00 0 00 - 1 25 -1 18 - 0 08 - 12 42	-1,761 73

Newfield Mid-Continent 4 Waterway Square Place Suite 100 The Woodlands Texas 77380 Owner Relations 281-210-3348 866-415-4470 toll free owner-relations@newfield.com Call Center Hours M-Th 8 00AM CST - 3 30PM CST F 8 00AM CST - 12 00PM CST

MARY & JAMES HARRISON FOUNDATION									
Owner Number	118340 - 1								
Check Number	1892075								
Remit Number	2042666								
Date	06/29/18								
	Page 18 of 86								

Lease Number	Prod	Product	MKT Volume	Рпсе	MKT Gross	Deducts	MKT Net	Туре	Payment	Owner Gross	Owner Deduct	Owner Net
Lease Name County, State	Date	UOM			Ded Code				Decimal			
Entitled Interest	mm/yy	Factor			470.050.01		440.004.00		0.01044707	4 770 00		4 704 7
334591 FERGUSON 1H-14X GARVIN, OK 0 01044737	08/16	G MCF 1 0513	57,543	2 955	170,058 81 MCM MFL	NFXMC MKT 21,734 44 23,699 72	113,601 55	R12	0 000000000	1,776 66	0.00	1,761 73
					MGT MKTG MTT OKERRF	5,719 59 4,251 47 0 00 118 91			0 00000000 0 00000000 0 00000000 0 01044737		0 00 0 00 0 00 1 25	
					OKEXCS OKMARG OKPROD	112 96 8 64 1,189 05	100 004 50		0 01044737 0 01044737 0 01044737	4 686 78	1 18 0 08 12 42	1 870 00
334591 FERGUSON 1H-14X GARVIN, OK 0 01044737	08/16	N GAL	-451,437	0 358	-161,453 46 MKTG MPROC	NFXMC MKT -4,036 34 -27,957 36	-128,224 52	RI	0 01044737 0 00000000 0 00000000	-1,686 78	0.00	1,670 09
334591	06/16	N	451,437	0 358	OKERRF OKEXCS OKPROD 161,453 46	-133 50 -126 82 -1,334 96 NFXMC MKT	128,222 90	RI2	0 01044737 0 01044737 0 01044737 0 01044737	1,686 78	-1 41 -1 33 -13 95	1,670.05
FERGUSON 1H-14X GARVIN, OK 0 01044737		GAL			MKTG MPROC OKERRF	4,036 34 27,957 36 133 50			0 00000000 0 00000000 0 01044737 0 01044737		0 00 0 00 1 41 1 33	
334591 FERGUSON 1H-14X GARVIN, OK	08/16	O BBLS	-5,556	41 596	OKEXCS OKPROD -231,121 24 TAX	126 82 1,334 96 -2,781 35	-228,339 89	RI	0 01044737 0 01044737 0 01044737	-2,414 60	13 95	-2,385 54
0 01044737 334591	08/16	ō	-2	39 445	-93 09	-2,701.00	-91 97	RI	0 01044737	-0.97	-20 00	-0 96
FERGUSON 1H-14X GARVIN, OX 0 01044737		BBLS			TAX	-1 12			0 01044737		-0 01	
334591 FERGUSON 1H-14X GARVIN, OK	08/16	O BBLS	5,556	41 596	231,121 24 TAX	2,781 35	228,339 89	RI2	0 01044737	2,414 60	29.06	2,385 54
0 01044737 334591	08/16	0	3	39 445	93 09		91 97	RI2	0 01044737	0 97		096
FERGUSON 1H-14X GARVIN, OK 0 01044737		BBLS			TAX	1 12	0107		0 01044737		0.01	
334591 FERGUSON 1H-14X	09/16	G MCF	-53,608	3 045	-163,250 73	NFXMC MKT	-110,060 62	RI	0 01044737			-1,691 08
GARVIN, OK 0 01044737 334591 FERGUSON 1H-14X	09/16	1 0518 G MCF	53,608	3 045	MCM MFL MGT MKTG MKTG OKERRF OKERCS OKMARG OKPROD 153,250 73	-20,145 16 -22,642 14 -5,301 36 -4,081 27 0 00 -115 16 -109 40 -8 05 -1,151 62 NFXMC MKT	110,058 97	RI2	0 00000000 0 0000000 0 0000000 0 0000000	1,705 53	0 00 0 00 0 00 0 00 -1 21 -1 14 -0 08 -12 03	1,691 07
GARVIN, OK 0 01044737		1 0518			MCM MFL MKTG MKTG OKERRF OKEXCS OKMARG OKPROD	20,145 16 22,642 14 5,301 36 4,081 27 0 00 115 16 109 40 8 05 1,151 62			0 00000000 0 00000000 0 00000000 0 000000		0 00 0 00 0 00 0 00 1 21 1 14 0 08 12 03	
334591 FERGUSON 1H-14X GARVIN, OK 0 01044737	09/16	N GAL	-421,331	0 359	-151,261 36 MKTG MPROC OKERRF	-3,781 53 -25,913 04 -125 35	-120,406 19	RI	0 01044737 0 00000000 0 00000000 0 01044737	-1,580 28	0 00 0 00 -1 31	-1,564 62
334591 FERGUSON 1H-14X	D9/16	N GAL	421,331	0 359	OKEXCS OKPROD 151,261 36	-119 08 -1,253 48 NFXMC MKT	120,404 66	RI2	0 01044737 0 01044737 0 01044737	1,580 28	-1 25 -13 10	1,564 62
GARVIN, OK 0 01044737					MKTG MPROC OKERRF OKEXCS OKPROD	3,781 53 25,913 04 125 35 119 08 1,253 48			0 00000000 0 00000000 0 01044737 0 01044737 0 01044737		0 00 0 00 1 31 1 25 13 10	
334591 FERGUSON 1H-14X GARVIN, OK 0 01044737	D9/16	O BBLS	-5,246	42 000	-220,315 88 TAX	-2,651 13	-217,664 75	R	0 01044737 0 01044737	-2,301 75	-27 69	-2,274 06

×.

Newfield Mid-Continent 4 Waterway Square Place Suite 100 The Woodlands Texas 77380 Owner Relations 281-210-3348 865-415-4470 toll free owner-relations@newfield.com Call Center Hours M-Th 8 00AM CST - 3 30PM CST F, 8 00AM CST - 12 00PM CST

ı

i

MARY & JAMES HARRISON FOUNDATION								
Owner Number	118340 - 1							
Check Number	1892075							
Remit Number	2042666							
Date	06/29/18							
	Page 19 of 86							

Lease Number			MKT Volume	Price	MKT Gross	Deducts	MICTAL	T	<u> </u>			
Lease Name County, State Entitled Interest	Prod Date mm/yy	Product U O M Factor	and youne	7160	Ded Code		MKT Net	Туре	Payment Decimal	Owner Gross	Owner Deduct	Owner Net
334591 FERGUSON 1H-14X	09/16	O BBLS	-3	39 473	-131 05		-129 47	RI	0 01044737	-1 36		-1 35
GARVIN, OK 0 01044737		BBLS			ТАХ	-1 58			0 01044737		-0 01	
334591 FERGUSON 1H-14X	09/16		5,246	42 000	220,315 88	··· -	217,664 75	RI2	0 01044737	2,301 74		2,274 05
GARVIN, OK / 0 01044737		BBLS			TAX	2,651 13			0 01044737		27 69	
334591 FERGUSON 1H-14X	09/16		3	39 473	131.05		129 47	RI2	0 01044737	1 36		1 35
GARVIN, OK 0 01044737		BBLS			TAX	1 58			0 01044737		0 01	
334591 FERGUSON 1H-14X GARVIN, OK	10/16	G MCF 1 0536	-54,148	3 177	-172,028 06	NFXMC MKT	-118,492 40	ิสเ	0 01044737	-1,797 24		-1,781 68
334591 FERGUSON 1H-14X	10/16	G	54,148	3 177	MCM MFL MKTG MKTG OKERRF OKERRF OKERRF OKMARG OKMARG OKMARG 172,028 06	-19,734 98 -23,201 48 -5,193 41 -4,300 70 0 00 -123 90 -117 70 -3 13 -1,233 98 NFXMC MKT	118,490 67	RI2	0 00000000 0 00000000 0 00000000 0 000000	1,797 24	0 00 0 00 0 00 0 00 -1 29 -1 24 -0 08 -12 95	1,781 66
D1044737		MCF 1 0536			MCM MFL MGT MKTG MTT OKERRF OKEXCS OKMARG	19,734 98 23,201 48 5,193 41 4,300 70 000 123 90 117 70 8 13			0 00000000 0 00000000 0 00000000 0 000000		0 00 0 00 0 00 0 00 1 29 1 24 0 08	
334591 FERGUSON 1H-14X	10/16	N GAL	-392,803	0 439	OKPROD -172,261 17	1,238 98 NFXMC MKT	-141,198 20	ิณ	0 01044737 0 01044737	-1,799 67	12 95	-1,781 30
GARVIN, OK 0 01044737 334591 FERGUSON 1H-14X	10/16	N	392,803	0 439	MKTG MPROC OKERRF OKEXCS OKPROD 172,261 17	-4,306 53 -25,385 41 -146 88 -139 53 -1,468 78 NFXMC MKT	141,196 47	RI2	0 00000000 0 00000000 0 01044737 0 01044737 0 01044737 0 01044737	1,799 67	0 00 0 00 -1 54 -1 47 -15 36	1,781 30
GARVIN, OK 0 01044737	10/16		-5,547	46 905	MKTG MPROC OKERRF OKEXCS OKPROD	4,306 53 25,385 41 146 88 139 53 1,468 76			0 00000000 0 00000000 0 01044737 0 01044737 0 01044737		0 00 0 00 1 54 1 47 15 36	:
FERGUSON 1H-14X GARVIN, OK 0 01044737		BBLS	-3,347	40 903	-260,185 36 TAX	-3,128 63	-257,056 73	RI	0 01044737 0 01044737	-2,718 26	-32 69	-2,685 57
334591 FERGUSON 1H-14X		o BBLS	-1	44 430	-50 65		-50 04	RÌ .	0 01044737	-0 51		-0 51
GARVIN, OK 0 01044737					TAX	-0.61			0 01044737		0.00	
334591 FERGUSON 1H-14X GARVIN, OK		o BBLS	5,547	46 905	260, 185 36 TAX	3,128 63	257,056 73		0 01044737	2,718 26		2,685 57
0 01044737					100	5,120 03		[	0 01044737		32 69	
334591 FERGUSON 1H-14X GARVIN, OK	10/16	o BBL\$	1	14 430	50.65 TAX	0.61	50 04		0 01044737 0 01044737	D 51	0 00	D 51
0 01044737 334591 FERGUSON 1H-14X		G MCF	-51,523	2 962	-152,624 42	NFXMC MKT	-103,840 88		0 01044737	-1,594 54		-1,580 87
EENOUSUN 1H-144 GARVIN, OK 0 01044737		MCF 1 0556			MCM MFL MGT MKTG MTT OKERRF OKERCS OKMARG OKPROD	-18,655 86 -20,435 95 -4,909 70 -3,815 61 -0 00 -108 62 -103 19 -7 74 -1,086 22			0 00000000 0 0000000 0 0000000 0 0000000		0 00 0 00 0 00 0 00 -0 00 -1 14 -1 10 -0 07	

Newfield Mid-Continent 4 Waterway Square Place Suite 100 The Woodlands Texas 77380 Owner Relations 281-210-3348 866-415-4470 toll free owner-relations@newfield com Call Center Hours M-Th 8 00AM CST - 3 30PM CST F 8 00AM CST - 12 00PM CST

i I

MARY & JAMES HARRIS	ON FOUNDATION
Owner Number	118340 - 1
Check Number	1892075
Remit Number	2042666
Date	06/29/18
	Page 20 of 86

Lease Number Lease Name	Prod Date	Product U O M	MKT Volume	Рпсе	MKT Gross Ded Code	Deducts	MKT Net	⊺уре	Payment Decimal	Owner Gross	Owner Deduct	Owner Net
County, State Entitled Interest	mmvyy	Factor			Dec Code							
334591 FERGUSON 1H-14X	11/16	G MCF	51,523	2 962	152,624 42	NFXMC MKT	103,839 34	RI2	0 01044737	1,594 54		1,580 87
GARVIN, OK 0 01044737		1 0556	007.777		MCM MFL MGT MKTG MKTG OKERRF OKERRF OKEXCS OKMARG OKFROD	18,656 86 20,435 95 4,909 70 3,815 61 0 00 108 62 103 19 7 74 1,086 22	-111,049 83	DI	0 00000000 0 00000000 0 00000000 0 000000		0 00 0 00 0 00 0 00 1 14 1 10 0 07 11 36	
334591 FERGUSON 1H-14X GARVIN, OK 0 01044737	11/16	N GAL	-367,757	0 380	-139,608 89 MKTG MPROC OKERRF OKEXCS OKPROD	NFXMC MKT -3,490 22 -23,998 62 -115 61 -109 83 -1,156 10	-111,049 83	RI	0 01044737 0 00000000 0 00000000 0 01044737 0 01044737 0 01044737	-1,458 54	0 00 0 00 -1 21 -1 15 -12 09	-1,444 09
334591	11/16	N	367,757	0 380	139,608 89	NEXIC MICT	111,048 43	RI2	0 01044737	1,458 53	1200	1,444 08
FERGUSON 1H-14X GARVIN, OK 0 01044737 334591	11/16	GAL	-6,210	42 837	MKTG MPROC OKERRF OKEXCS OKPROD -223,160 11	3,490 22 23,998 62 115 61 109 83 1,156 10	-220,475 11	RI	0 00000000 0 00000000 0 01044737 0 01044737 0 01044737 0 01044737	-2,331 42	0 00 0 00 1 21 1 15 12 09	-2,303 38
FERGUSON 1H-14X GARVIN, OK 0 01044737		BBLS			TAX	-2,685 00			0 01044737		-28 04	
334591 FERGUSON 1H-14X GARVIN, OK	11/16	O BBLS	5,210	42 837	223,160 11 TAX	2,685 00	220,475 11	RI2	0 01044737 0 01044737	2,331 41	28 04	2,303 37
0 01044737 334591	12/16	G	-51,613	3 624	-187,024 37	NEXMC MKT	-132,880 63	RI	0 01044737	-1,953 91		-1,936 49
FERGUSON 1H-14X GARVIN, OK 0 01044737 334591	12/16	MCF 1 0557 G	51,613	3 624	MCM MFL MKTG MKTG OKERRF OKERRF OKEXCS OKMARG OKKPROD 187,024 37	-18,512 63 -24,834 32 -4,871 75 -4,675 61 0 00 -138 81 -131 87 -7 75 -1,388 06 NFXMC MKT	132,878 75	RI2	0 0000000 0 0000000 0 0000000 0 0000000 0 000000	1,953 91	0 00 0 00 0 00 - 0 00 - 1 45 - 1 39 - 0 07 - 14 51	1,936 49
FERGUSON 1H-14X GARVIN, OK 0 01044737 334591	12/16	MCF 1 0557	-361,009	0 480	MCM MFL MKTG MKTG OKERRF OKERRF OKMARG OKMARG OKMARG OKPROD -173,157 52	18,512 63 24,834 32 4,871 75 4,675 61 0 00 138 81 131 87 7 75 1,388 08 NFXMC MKT	-143,616 97	RI	0 00000000 0 00000000 0 00000000 0 000000	-1,809-04	0 00 0 00 0 00 0 00 0 00 1 45 1 39 0 07 14 51	-1,790 38
FERGUSON 1H-14X GARVIN, OK 0 01044737 334591	12/16	GAL N	361,009	0 480	MKTG MPROC OKERRF OKEXCS OKPROD 173,157 52	4,328 94 -23,813 09 -149 34 -141 88 -1,493 44 NFXMC MKT	143,615 23	RI2	0 00000000 0 00000000 0 01044737 0 01044737 0 01044737 0 01044737	1,809.04	0 00 0 00 -1 56 -1 49 -15 61	1,790 36
FERGUSON 1H-14X GARVIN, OK 0 01044737 334591	12/16	GAL	, , ,	50 246	MKTG MPROC OKERRF OKEXCS OKPROD -246,514 96	4,328 94 23,813 09 149 34 141 88 1,493 44		RI	0 00000000 0 00000000 0 01044737 0 01044737 0 01044737 0 01044737	-2.575 44	0 00 0 00 1 56 1 49 15 61	-2,544 48
FERGUSON 1H-14X GARVIN, OK 0 01044737	.213	BBLS		JU 24U	-240,314 98 TAX	-2,963 03	-2-0,001 80		0 01044737		-30 96	- <b>F</b> 'Ann HO
334591 FERGUSON 1H-14X GARVIN, OK 0 01044737	12/16	o BBLS	-3	50 151	-135 91 TAX	-1 63	-134 28	RI	0 01044737 0 01044737	-1 44	-0 01	-1 43
334591 FERGUSON 1H-14X GARVIN, OK 0 01044737	12/16	O BBLS	4,906	50 246	246,514 96 TAX	2,963 03	243,551 93	RI2	0 01044737 0 01044737	2,575 44	30 96	2,544 48

Newfield Mid-Continent 4 Waterway Square Place Suite 100 The Woodlands Texas 77380 Owner Relations 281-210-3348 866-415-4470 toll free 866-415-4470 toll free owner-relations@newfield com Call Center Hours M-Th 8 00AM CST - 3 30PM CST F 8 00AM CST - 12 00PM CST

MARY & JAMES HARRIS	ON FOUNDATION
Owner Number	118340 - 1
Check Number	1892075
Remit Number	2042666
Date	06/29/18
	Page 21 of 86

Lease Number Lease Name County, State Entitled Interest	Prod Date mm/yy	Product U O M Factor	MKT Volume	Price	MKT Gross Ded Code	Deducts	MKT Net	Туре	Payment Decimal	Owner Gross	Owner Deduct	Owner Net
334591 FERGUSON 1H-14X GARVIN, OK 0 01044737	12/16	O BBLS	3	50 151	136 91 TAX	1 63	134 28	RI2	0 01044737 0 01044737	1 44	0 01	1 43
334591 FERGUSON 1H-14X GARVIN, OK 0 01044737	01/17	G MCF 1 0623	-49,766	4 273	-212,637 69 MCM MFL MGT	NFXMC MKT -18,551 18 -28,303 60 -4,681 89		RI	0 01044737 0 00000000 0 00000000 0 00000000	-2,221 51	0 00 0 00 0 00	2,201 35
334591 FERGUSON 1H-14X GARVIN, OK 0 01044737	01/17	G MCF 1 0623	49,766	4 273	MKTG MTT OKERRF OKEXCS OKMARG OKPROD 212,637 69 MCR MGT MGT	-5,315,94 0,00 -160,90 -152,85 -7,47 -1,609,01 NFXMC MKT 18,551,18 28,303,60 4,881,89 5,315,94	154,126 88	R12	0 0000000 0 0000000 0 01044737 0 01044737 0 01044737 0 01044737 0 01044737 0 01044737 0 01044737 0 00000000 0 00000000 0 00000000 0 000000	2,221 51	0 00 0 00 -1 68 -1 59 -0 07 -16 82 0 00 0 00 0 00 0 00 0 00	<b>2</b> ,201 35
334591 FERGUSON 1H-14X	01/17	N GAL	-354,099	0 484	MTT OKERRF OKEXCS OKMARG OKPROD -171,525 95	0 00 160 90 152 86 7 47 1,609 01 NFXMC MKT	-141,993 05	Ri	0 00000000 0 01044737 0 01044737 0 01044737 0 01044737 0 01044737 0 01044737	-1,792 00	0 00 1 68 1 59 0 07 16 82	-1,773 54
GARVIN, OK 0 01044737 334591 FERGUSON 1H-14X	01/17	N GAL	354,099	0 484	MKTG MPROC OKERRF OKEXCS OKPROD 171,525 95	-4,288 15 -23,862 68 -147 66 -140 28 -1,476 83 NFXMC MKT	141,991 32	RI2	0 00000000 0 00000000 0 01044737 0 01044737 0 01044737 0 01044737	1,792 00	0 00 0 00 -1 55 -1 48 -15 43	1,773 54
GARVIN, OK 0 01044737 334591 FERGUSON 1H-14X GARVIN, OK	01/17	O BBLS	-5,240	50 309	MKTG MPROC OKERRF OKEXCS OKPROD -263,596 42 TAX	4,288 15 23,862 68 147 56 140 28 1,476 53	-260,428 10	RI	0 00000000 0 00000000 0 01044737 0 01044737 0 01044737 0 01044737 0 01044737	-2,753 89	0 00 0 00 1 55 1 48 15 43	-2,720 78
0 01044737 334591 FERGUSON 1H-14X GARVIN, OK 0 01044737	01/17	o BBL\$	-3	50 208	128 03 TAX	-1 54	-126 49	RI	0 01044737 0 01044737 0 01044737	-1 33	-33 11	-1 32
334591 FERGUSON 1H-14X GARVIN, OK 0 01044737		O BBLS	5,240	50 309	263,596 42 TAX	3,165 32	260,428 10	RI2	0 01044737 0 01044737	2,753 87	33 11	2,720 76
334591 FERGUSON 1H-14X GARVIN, OK 0 01044737		O BBLS	3	50 208	128 03 TAX	1 54	126 49	RI2	0 01044737 0 01044737	1 33	0 01	1 32
334591 FERGUSON 1H-14X GARVIN, OK 0 01044737		G MCF 1 0457	-44,241	3 687	-163,106 73 MCM	NFXMC MKT	-115,483 26		0 01044737 0 00000000	-1,704 03	0 00	-1,688 89
334591 FERGUSON 1H-14X		G MCF	44,241	3 687	MFL MKTG MITT OKERRF OKEXCS OKMARG OKPROD 163,106 73	-21,627 60 -4,238 66 -4,077 67 0 00 -120 65 -114 61 -6 64 -1,206 46 NFXMC MKT	115,481 62		0 00000000 0 00000000 0 00000000 0 000000	1,704 02	0 00 0 00 0 00 -1 26 -1 20 -0 07 -12 61	1,688 88
GARVIN, OK 0 01044737		1 0457			MCM MFL MKTG MTT OKERRF OKEXCS OKMARG OKPROD	16,334 91 21,827 60 4,298 56 4,077 67 0 00 120 65 114 61 6 64 1,206 46	-		0 00000000 0 0000000 0 0000000 0 0000000		0 00 0 00 0 00 0 00 1 26 1 20 0 07 12 61	

Newfield Mid-Continent 4 Waterway Square Place Suite 100 The Woodlands Texas 77380 Owner Relations 281-210-3348 866-415-4470 toll free owner-relations@newfield com Call Center Hours M-Th 8 00AM CST - 3 30PM CST F 8 00AM CST - 12 00PM CST

MARY & JAMES HARRISC	N FOUNDATION
Owner Number	118340 - 1
Check Number	1892075
Remit Number	2042666
Date	06/29/18
	Page 22 of 86

Lease Number	Prod	Product	MKT Volume	Price	MKT Gross	Deducts	MKT Net	Туре	Payment	Owner Gross	Owner Deduct	Owner Net
Lease Name County, State	Date mm/yy	U O M Factor			Ded Code				Decimal		)	
Entitled Interest 334591	02/17		-313,779	0 552	-173,252 31	NEXMC MKT	-146,476 23	RI	0 01044737	-1,810.03		-1,791 02
FERGUSON 1H-14X GARVIN, OK 0 01044737		GAL			MKTG MPROC OKERRF OKEXCS	-4,331 31 -21,011 85 -152 24 -144 63			0 00000000 0 00000000 0 01044737 0 01044737		0 00 0 00 -1 59 -1 52	
334591 FERGUSON 1H-14X GARVIN, OK	02/17	GAL	313,779	0 552	OKPROD 173,252 31 MKTG	-1,522 40 NFXMC MKT 4,331 31	146,474 49	RI2	0 01044737 0 01044737 0 00000000	1,810 03	-15 90	1,791 02
0 01044737	0207		4.075	64.404	MPROC OKERRF OKEXCS OKPROD	21,011 85 152 24 144 63 1,522 40			0 0000000 0 01044737 0 01044737 0 01044737 0 01044737	2 480 64	0 00 1 59 1 52 15 90	0.459.40
334591 FERGUSON 1H-14X GARVIN, OK 0 01044737	02/17	BBLS	-4,075	51 424	-209,575 33 TAX	-2,518 69	-207,056 64	RI	0 01044737	-2,189 51	-26 32	-2,163 19
334591 FERGUSON 1H-14X GARVIN, DK 0 01044737	02/17	BBLS	-2	51 323	-111 37 TAX	-1 34	-110 03	RI	0 01044737 0 01044737	-1 16	-0 01	-1 15
334591 FERGUSON 1H-14X	02/17	O BBLS	4,075	51 424	209,675 33		207,056 64	RI2	0 01044737	2,189 51		2,163 19
GARVIN, OK 0 01044737		1			TAX	2,518 69			0 01044737	I	26 32	
334591 FERGUSON 1H-14X	02/17	O BBLS	2	51 323	111 37		110 03	<b>R</b> I2	0 01044737	1 16		1 15
GARVIN, OK 0 01044737					TAX	1 34			0 01044737		0.01	
334591 FERGUSON 1H-14X GARVIN, OK	03/17	G MCF 1 0535	-43,385	2 806	-121,727 46 MCM	NFXMC MKT	-81,666 56	RI	0 01044737	-1,271 72	0.00	-1,261 01
0 01044737 334591 FERGUSON 1H-14X	03/17	G MCF	43,385	2 806	MFL MKTG MKTT OKERRF OKEXCS OKMARG OKPROD 121,727 46	-16,120 19 -4,196 07 -3,043 19 0 00 -85 47 -81 19 -6 52 -854 66 NFXMC MKT	81,665 33	RI2	0 00000000 0 00000000 0 00000000 0 000000	1,271 73	0 00 0 00 0 00 -0 88 -0 84 -0 07 -8 92	1,261 02
GARVIN, OK 0 01044737 334591 FERGUSON 1H-14X	03/17		-301,250	0 416	MCM MFL MKTG MKTG OKERRF OKEXCS OKMARG OKPROD -125,359 61	15,945 07 16,120 19 4,196 07 3,043 19 0 00 85 47 81 19 6 52 854 66 NFXMC MKT	-100,741 82	RI	0 00000000 0 00000000 0 00000000 0 000000	-1,309 67	0 00 0 00 0 00 0 00 0 08 0 84 0 07 8 92	-1,296 53
334591 FERGUSON 1H-14X	03/17	GAL N GAL	301,250	0 416	MKTG MPROC OKERRF OKEXCS OKPROD 125,359 61	-3,133 99 -20,510 40 -104 85 -99 61 -1,648 49 NFXMC MKT	100,740 56	R12	0 00000000 0 00000000 0 01044737 0 01044737 0 01044737 0 01044737	1,309 67	0 00 0 00 -1 11 -1 06 -10 97	1,296 53
GARVIN, OK 0 01044737 334591	03/17		-4,078	48 018	MKTG MPROC OKERRF OKEXCS OKPROD -195,794 17	3,133 99 20,510 40 104 85 99 61 1,048 49	-193,440 16	RI	0 00000000 0 00000000 0 01044737 0 01044737 0 01044737 0 01044737	-2,045 54	0 00 0 00 1 11 1 06 10 97	-2,020 95
FERGUSON 1H-14X GARVIN, OK 0 01044737		BBLS			TAX	-2,354 01			0 01044737		-24 59	
334591 FERGUSON 1H-14X GARVIN, OK 0 01044737	03/17	o BBLS	-1	47 924	-31 63 TAX	-0 38	-31 25	RI	0 01044737 0 01044737	-0 31	0 00	-0 31
334591 FERGUSON 1H-14X GARVIN, OK 0 01044737	03/17	o BBLS	4,078	48 018	195,794 17 TAX	2,354 01	193,440 16	RI2	0 01044737 0 01044737	2,045 53	24 59	2,020 94

00074600612

Newfield Mid-Continent 4 Waterway Square Place Suite 100 The Woodlands Texas 77380 Owner Relations 281-210-3348 865-415-4470 toll free owner-relations@newfield.com Call Center Hours M-Th 8 00AM CST - 3 30PM CST F 8.00AM CST - 12 00PM CST

MARY & JAMES HARRISON FOUNDATION								
Owner Number	118340 - 1							
Check Number	1892075							
Remit Number	2042666							
Date	06/29/18							
· ·	Page 23 of 86							

Lease Number Lease Name County, State	Prod Date	Product U O M	MKT Volume	Price	MKT Gross	Deducts	MKT Net	Туре	Payment Decimal	Owner Gross	Owner Deduct	Owner Net
Entitled Interest	mm/yy	Factor		1	Ded Code				Contra			
334591 FERGUSON 1H-14X GARVIN, OK	03/17	O BBLS	1	47 924	31 63 TAX	038	31 25	RI2	0 01044737	0 31	0.00	0 31
0 01044737 334591 FERGUSON 1H-14X	04/17	G MCF	-2,318	3 242	-7,514 05	NFXMC MKT	-5,170 83	RI	0 01044737	-78 51		-77 86
GARVIN, OK 0 01044737		1 0592			MCM MFL MGT MKTG MTT OKERRF OKERCS	-869 77 -1,003 50 -223 89 -187 85 0 00 -5 41 -5 14			0 00000000 0 00000000 0 00000000 0 000000		0 00 0 00 0 00 0 00 0 00 -0 05	
334591 FERGUSON 1H-14X	04/17	MCF	2,318	3 242	OKMARG OKPROD 7,514 05	-0 35 -54 07 NFXMC MKT	5,170 75	RI2	0 01044737 0 01044737 0 01044737	. 78 51	-000 000 -055	77 86
GARVIN, OK 0 01044737		1 0592			MCM MFL MGT MKTG OKERRF OKEXCS OKMARG OKMARG OKPROD	869 77 1,008 50 228 89 187 85 0 00 5 41 5 14 0 35 5 40		:	0 00000000 0 00000000 0 00000000 0 000000		0 00 0 00 0 00 0 00 0 05 0 05 0 05	
334591 FERGUSON 1H-14X GARVIN, OK 0 01044737	04/17	N GAL	-16,816	0 445	-7,502 88 MKTG	NFXMC MKT	-6,136 96	Ri	0 01044737	-78 38	0.55	-77 59
334591 FERGUSON 1H-14X	04/17	N GAL	16,816	0 446	MPROC OKERRF OKEXCS OKPROD 7,502 88	-1,118 80 -6 38 -6 06 -63 84 NFXMC MKT	6,136 88	RI2	0 00000000 0 01044737 0 01044737 0 01044737 0 01044737 0 01044737	78 38	0 00 -0 07 -0 07 -0 65	77 59
GARVIN, OK 0 01044737 334591 FERGUSON 1H-14X	04/17	O BBLS	-338	49 446	MKTG MPROC OKERRF OKEXCS OKPROD -16,688 48	187 57 1,118 80 6 38 6 06 63 84	-16,487 87	RI	0 00000000 0 00000000 0 01044737 0 01044737 0 01044737 0 01044737	-174 37	0 00 0 00 0 07 0 07 0 65	-172 26
GARVIN, OK 0 01044737					TAX	-200 61			0 01044737		-2 11	
334591 FERGUSON 1H-14X GARVIN, OK 0 01044737	04/17	0 BBLS	-1	49 352	-35 04 TAX	-0 42	-34 62	RI	0 01044737 0 01044737	-0 35	0 00	-0 35
334591 FERGUSON 1H-14X GARVIN, OK	04/17	O BBLS	338	49 446	16,688 48 TAX	200 61	16,487 87	RI2	0 01044737	174 37	2 11	172 26
0 01044737 334591 FERGUSON 1H-14X GARVIN, OK 0 01044737	04/17	O BBLS	1	49 352	35 04 TAX	0 42	34 62	RI2	0 01044737 0 01044737	0 35	0.00	0 35
334591 FERGUSON 1H-14X GARVIN, OK 0 01044737		O BBLS	-14	46 924	-657 41 TAX	-7 91	-649 50	ŔI	0 01044737 0 01044737	-6 87	-0 08	-6 79
334591 FERGUSON 1H-14X GARVIN, OK 0 01044737	05/17	O BBLS	14	46 924	657 41 TAX	7 91	649 50	Ri2	0 01044737 0 01044737	6 87	0.08	6 79
334591 FERGUSON 1H-14X GARVIN, OK 0 01044737		O BBLS	-14	43 676	-627 63 TAX	-7 55	-620 08	Ri	0 01044737 0 01044737	-6 56	-0 07	-6 49
334591 FERGUSON 1H-14X GARVIN, OK 0 01044737		O BBLS	14	43 676	627 63 TAX	7 55	620 08	RI2	0 01044737 0 01044737	6 56	0 07	Б <b>49</b>

Newfield Mid-Continent 4 Waterway Square Place Suite 100 The Woodlands Texas 77380 Owner Relations 281-210-3348 866-415-4470 toll free owner-relations@newfield.com Call Center Hours M-Th 8 00AM CST - 3 30PM CST F 8 00AM CST - 12 00PM CST

MARY & JAMES HARRISON FOUNDATIO							
Owner Number	118340 - 1						
Check Number	1892075						
Remit Number	2042666						
Date	06/29/18						
	Page 24 of 86						

Lease Number	Prod	Product	MKT Volume	Price	MKT Gross	Deducts	MKT Net	Туре	Payment	Owner Gross	Owner Deduct	Owner Net
Lease Name	Date	UOM			Ded Code				Decimal		İ	
County, State Entitled Interest	mm/yy	Factor			Ded Code							
334591	07/17	6	-1,511	3 110	-4,700 46	NFXMC MKT	-3,191 27	RI	0 01044737	-49 09		-47 58
FERGUSON 1H-14X GARVIN, OK 0 01044737		MCF 1 0577		0,10	MCM MFL MGT	-509 10 -606 08 -142 32	0,1012		0 00000000 0 00000000 0 00000000		0 00 0 00 0 00	
					MKTG MTT OKERRF OKEXCS OKMARG OKPROD	-117 51 0 00 -3 44 -3 27 -0 23 -137 72			0 00000000 0 00000000 0 01044737 0 01044737 0 01044737 0 01044737		0 00 0 00 -0 03 -0 03 0 00 -1 45	
334591 FERGUSON 1H-14X GARVIN, OK	07/17	G MCF 1 0577	1,511	3 110	4,700 46 MCM MFL	NFXMC MKT 509 10 606 08	3,191 22	RI2	0 01044737 0 00000000 0 00000000	49 09	0.00	47 58
0 01044737					MGT MKTG MTT OKERRF OKEXCS OKMARG	142 32 117 51 0 00 3 44 3 27 0 23			0 00000000 0 00000000 0 00000000 0 01044737 0 01044737 0 01044737		0 00 0 00 0 00 0 03 0 03 0 03 0 00	
334591 FERGUSON 1H-14X	07/17	N GAL	-9,796	0 415	OKPROD -4,068 39	137 72 NFXMC MKT	-3,805 08	RI	0 01044737 0 01044737	-42 50	1 45	-40 71
GARVIN, OK 0 01044737					MKTG MPROC OKERRF OKEXCS OKPROD	-101 71 0 00 -4 07 -3 86 -162 74			0 0000000 0 00000000 0 01044737 0 01044737 0 01044737		0 00 0 00 -0 04 -0 04 -1 71	
334591 FERGUSON 1H-14X GARVIN, OK 0 01044737	07/17	N GAL	9,796	0 415	4,068 39 MKTG MPROC	NFXMC MKT 101 71 0 00	3,805.04	RI2	0 01044737 0 00000000 0 00000000	42 50	0 00 0 00	40 71
334591 FERGUSON 1H-14X	07/17	O BBLS	-530	45 399	OKERRF OKEXCS OKPROD -24,056 22	4 07 3 86 162 74	-23,045 21	RI	0 01044737 0 01044737 0 01044737 0 01044737 0 01044737	-251 33	0 04 0 04 1 71	-240 76
GARVIN, OK 0 01044737		0020			TAX	-1,011 01			0 01044737		-10 57	
334591 FERGUSON 1H-14X GARVIN, OK 0 01D44737	07/17	O BBLS	-7	45 299	-296 71 TAX	-12 47	-284 24	RI	0 01044737	-3 09	-0 12	-2 97
334591 FERGUSON 1H-14X GARVIN, OK 0 01044737	07/17	o BBLS	530	45 399	24,056 22 TAX	1,011 01	23,045 21	RI2	0 01044737 0 01044737	251 33	10 57	240 76
334591 FERGUSON 1H-14X GARVIN, OK 0 01044737	07/17	O BBLS	7	45 299	296 71 TAX	12 47	284 24	RI2	0 01044737 0 01044737	309	0 12	2 97
334591 FERGUSON 1H-14X	08/17	G MCF	-6,045	2 847	-17,213 76	NFXMC MKT	-11,112 23	RI	0 01044737	-179 85		-174 57
GARVIN, OK 0 01044737		1 0183			MCM MFL MGT MKTG OKERRF OKEXCS OKMARG OKPROD	-2,199 07 -2,404 63 -601 19 -430 34 0 00 -12 01 -11 41 -0 91 -480 35			0 00000000 0 00000000 0 00000000 0 000000		0 00 0 00 0 00 0 00 0 12 -0 12 -0 12 -0 12 -0 3	
334591 FERGUSON 1H-14X GARVIN, OK	08/17	G MCF 1 0183	6,045	2 847	17,213 76 MCM	NFXMC MKT	11,112.06	RI2	0 01044737	179 85	000	174 57
0.01044737					MFL MGT MKTG MTT OKERRF OKEXCS OKMARG OKPROD	2,404 63 601 19 430 34 0 00 12 01 11 41 0 91 480 35			0 0000000 0 0000000 0 0000000 0 0000000 0 01044737 0 01044737 0 01044737 0 01044737		0 00 0 00 0 00 0 12 0 12 0 12 0 12 0 3	
334591 FERGUSON 1H-14X GARVIN, OK 0 01044737	08/17	N GAL	-50,580	0 406	-20,517 88 MKTG MPROC OKERRF OKEXCS OKPROD	NFXMC MKT -512 95 -2,698 03 -17 82 -16 93 -712 79	-16,605 12	RI	0 01044737 0 00000000 0 00000000 0 01044737 0 01044737 0 01044737	-214 37	0 00 0 00 -0 17 -0 17 -7 43	-206 60

Newfield Mid-Continent 4 Waterway Square Place Suite 100 The Woodlands Texas 77380 Owner Relations 281-210-3348 866-415-4470 toll free owner-relations@newfield.com Call Center Hours M-Th 8 00AM CST - 3 30PM CST F 8 00AM CST - 12 00PM CST

MARY & JAMES HARRISON FOUNDATION							
Owner Number	118340 - 1						
Check Number	1892075						
Remit Number	2042666						
Date	06/29/18						
	Page 25 of 86						

Lease Number Lease Name County, State Entitled Interest	Prod Date mm/yy	Product U O M Factor	MKT Volume	Price	MKT Gross Ded Code	Deducts	MKT Net	Туре	Payment Decunal	Owner Gross	Owner Deduct	Owner Net
334591 FERGUSON 1H-14X	08/17	N GAL	50,580	0 406	20,517 88	NFXMC MKT	16,604 91	RI2		214 37		206 60
GARVIN, OK 0 01044737 334591 FERGUSON 1H-14X GARVIN, DK 0 01044737	08/17	O BBLS	-1,013	45 812	MKTG MPROC. OKERRF OKEXCS OKPROD -47,400 97 TAX	512 95 2,693 03 17 82 16 93 712 79 -1,992 01	-45,408 96	RI	0 0000000 0 0000000 0 01044737 0 01044737 0 01044737 0 01044737 0 01044737	-495 22	0 00 0 00 0 17 0 17 7 43 -20 82	-474 40
334591 FERGUSON 1H-14X GARVIN, OK 0 01044737	08/17	0 BBLS	-2	46 712	-72 87 TAX	-3 06	-69 81	RI	0 01044737 0 01044737	-0 75	-0 03	-0 72
334591 FERGUSON 1H-14X GARVIN, OK 0 01044737	08/17	O BELS	1,013	46 812	47,400 97 TAX	1,992 01	45,408 96	RI2	0 01044737 0 01044737	495 22	20 82	474 40
334591 FERGUSON 1H-14X GARVIN, OK 0 01044737	08/17	O BBLS	2	46 712	72 87 TAX	3 06	69 81	RI2	0 01044737 0 01044737	0 75	0 03	0 72
334591 FERGUSON 1H-14X	09/17	G MCF	-7,258	3 021	-21,925 01	NFXMC MKT	-14,208 01	RI	0 01044737	-229 05		-222 34
0 01044737		1 0145			MCM. MFL MGT MKTG MTT OKERRF OKEXCS	-2,675 38 -3,166 18 -731 10 -548 13 0 00 -15 35 -14 58			0 00000000 0 00000000 0 00000000 0 000000		0 00 0 00 0 00 0 00 0 00 -0 15 -0 14	
334591 FERGUSON 1H-14X GARVIN, OK 0 01044737	09/17	G MCF 1 0145	7,258	3 021	OKMARG OKPROD 21,925 01 MCM MFL MGT MKTG	-1 09 -614 09 NFXMC MKT 2,675 38 3,166 18 73, 10 548 13	14,207 79	RI2	0 01044737 0 01044737 0 01044737 0 00000000 0 00000000 0 00000000 0 000000	229 05	-0 01 -6 41 0 00 0 00 0 00 0 00	222 34
334591 FERGUSON 1H-14X	09/17	NGAL	-62,711	0 467	MTT OKERRF OKEXCS OKMARG OKPROD -29,310 72	0 00 15 35 14 58 1 09 614 09 NFXMC MKT	-23,607 30	RI	0 00000000 0 01044737 0 01044737 0 01044737 0 01044737 0 01044737 0 01044737	-306 22	0 00 0 15 0 14 0 01 6 41	-295 11
GARVIN, OK 0 01044737 334591	09/17	N	62,711	0 467	MKTG MPROC OKERRF OKEXCS OKPROD 29,310 72	-732 77 -3,973 09 -25 34 -24 07 -1,013 51 NFXMC MKT	23,607 01	RI2	0 00000000 0 00000000 0 01044737 0 01044737 0 01044737 0 01044737	306 22	0 00 0 00 -0 26 -0 25 -10 60	
FERGUSON 1H-14X GARVIN, OK 0 01044737		GAL			MKTG MPROC OKERRF OKEXCS OKPROD	732 77 3.973 09 25 34 24 07 1.013 51	20,007 01	Riz	0 00000000 0 00000000 0 01044737 0 01044737 0 01044737	306 22	0 00 0 00 0 26 0 25	295 11
334591 FERGUSON 1H-14X GARVIN, OK 0 01044737	09/17	o BBLS	-1,214	43 678	-59,104 70 \ TAX	-2,483 69	-56,621 01	RI	0 01044737 0 01044737 0 01044737	-617 50	10 60 -25 94	-591 56
334591 FERGUSON 1H-14X GARVIN, OK 0 01044737		o BBLS	-1	48 579	-68 01 TAX	-2 86	-65 15	ŔĬ	0 01044737 0 01044737	-0 70	-0 03	-0 67
334591 FERGUSON 1H-14X GARVIN, OK 0 01044737		o BBLS	1,214	48 678	59,104 70 TAX	2,483 69	56,621 01	RI2	0 01044737 0 01044737	617 61	25 94	691 57
334591 FERGUSON 1H-14X GARVIN, OK 0 01044737		O BBLS	1	48 579	68 01 TAX	2 86	65 15	RI2	0 01044737 0 01044737	0 70	0 03	0 67

Newfield Mid-Continent 4 Waterway Square Place Suite 100 The Woodlands Texas 77380 Owner Relations 281-210-3348 866-415-4470 toll free owner-relations@newfield com Call Center Hours M-Th 8 00AM CST - 3 30PM CST F 8 00AM CST - 12 00PM CST

MARY & JAMES HARRISON FOUNDATION								
Owner Number	118340 - 1							
Check Number	1892075							
Remit Number	2042666							
Date	06/29/18							
	Page 26 of 86							

Lease Number Lease Name County, State	Prod Date mm/yy	Product U O M Factor	MKT Volume	Price	MKT Gross Ded Code	Deducts	MKT Net	Туре	Payment Decimal	Owner Gross	Owner Deduct	Owner Net
Entitled Interest 334591	10/17	G	-8,490	2 898	-24,607.08	NFXMC MKT	-15,958 57	Rí	0 01044737	-257 08		-249
FERGUSON 1H-14X GARVIN, OK 0 01044737 334591	10/17	MCF 1 0145	8,490	2 898	MCM MFL MGT MKTG OKERRF OKEXCS OKMARG OKPROD 24,607 08	-3,092 00 -3,430 42 -841 15 -615 18 0 00 -17 24 -16 38 -1 28 -689 74 NFXMC MKT	15 <b>,958</b> 32	RI2	0 00000000 0 00000000 0 00000000 0 000000	257 08	0 00 0 00 0 00 0 00 -0 17 -0 18 -0 01 -7 20	249 :
FERGUSON 1H-14X GARVIN, OK 0 01044737	-	MCF 1 0145			MCM MFL MGT MKTG OKERRF OKEXCS OKMARG OKPROD	3,092 00 3,430 42 841 15 615 18 0 00 17 24 16 38 1 28 689 74			C 00000000 0 00000000 0 00000000 0 000000		0 00 0 00 0 00 0 00 0 00 0 17 0 16 0 01 7 20	
334591	10/17	N	-71,329	0 467	-33,338 31	NEXMC MKT	-26,668 44	RI	0 01044737	-348 30	1	-335
FERGUSON 1H-14X GARVIN, OK 0 01044737 334591 FERGUSON 1H-14X	. 10/17	GAL N GAL	71,329	0 467	MKTG MPROC OKERRF OKEXCS OKPROD 33,338 31	833 46 -4,709 79 -28 63 -27 20 -1,145 14 NFXMC MKT	26,668 10	RI2	0 00000000 0 00000000 0 01044737 0 01044737 0 01044737 0 01044737	348 30	0 00 0 00 -0 30 -0 29 -11 97	335
GARVIN, OK 0 01044737 334591	10/17	īo.	-1,228	50 009	MKTG MPROC OKERRF OKEXCS OKPROD -61,436 17	833 46 4,709 79 28 63 27 20 1,145 14	-58,854 62	RI	0 00000000 0 00000000 0 01044737 0 01044737 0 01044737 0 01044737	-641 86	0 00 0 00 0 30 0 29 11 97	-614
FERGUSON 1H-14X GARVIN, OK 0 01044737		BBLS			TAX	-2,581 55			0 01044737		-26 96	
334591 FERGUSON 1H-14X GARVIN, OK 0 01044737	10/17	O BBLS	1,228	50 009	61,436 17 TAX	2,581 55	58,854 62	RI2	0 01044737 0 01044737	841 85	26 96	614
334591 FERGUSON 1H-14X GARVIN, OK 0 01044737	11/17	G MCF 1 0642	-6,215	3 010	-18,710 41 MCM MFL MGT MKTG OKERRF OKERCS OKMARG OKMARG	NFXMC MKT -2,201 24 -2,436 71 -596 63 -467 76 0 00 -13 48 -12 80 -0 93 -539 03	-12,483 55	RI	0 01044737 0 00000000 0 00000000 0 00000000 0 000000	-195 47	0 00 0 00 0 00 0 00 -0 14 -0 13 -0 15 -5 61	-189
334591 FERGUSON 1H-14X GARVIN, OK 0 01044737	11/17	G MCF 1 0642	6,215	3 010	18,710 41 MCM MFL MGT MKTG MTT OKERRF OKERCS OKMARG OKMARG	NFXMC MKT 2,201 24 2,436 71 596 63 467 76 0 00 13 48 12 80 0 93 539 03	12,483 37	RI2	0 01044737 0 00000000 0 00000000 0 00000000 0 000000	195 47	0.00 0.00 0.00 0.00 0.00 0.14 0.13 0.01 5.61	189
334591 FERGUSON 1H-14X GARVIN, OK 0 01044737	11/17	N GAL	-41,979	0 597	-25,068 18 MKTG MPROG	NFXMC MKT -626 70 -3,368 58	-20,218 51	RI	0 01044737 0 00000000 0 00000000	-261 90	0.00	-252
334591 FERGUSON 1H-14X	11/17	N GAL	41,979	0 597	OKERRF OKEXCS OKPROD 25,068 18		20,218 25	RIZ	0 01044737 0 01044737 0 01044737 0 01044737	261 90		252
GARVIN, OK 0 01044737 334591	11/17		-1,358	55 322	MKTG MPROC OKERRF OKEXCS OKPROD -75,13563	626 70 3,368 58 21 70 20 61 867 98	-71,978 94	RI	0 0000000 0 0000000 0 01044737 0 01044737 0 01044737 0 01044737	-784 99	0 00 0 00 0 23 0 22 9 05	-752
FERGUSON 1H-14X GARVIN, OK 0 01044737		BBLS			TAX	-3,156 69			0 01044737		-32 99	

DETACH AND RETAIN THIS STATEMENT FOR TAX PURPOSES COPIES WILL NOT BE PROVIDED WHEN MAKING INQUIRIES, PLEASE HAVE OWNER NUMBER AND REMIT NUMBER READILY AVAILABLE

题

Newfield Mud-Continent 4 Waterway Square Place Suite 100 The Woodlands Texas 77380 Owner Relations 281-210-3348 866-415-4470 Ioll free owner-relations@newfield.com Call Center Hours M-Th 8 00AM CST - 3 30PM CST F 8 00AM CST - 12 00PM CST

.

MARY & JAMES HARRIS	SON FOUNDATION
Owner Number	118340 - 1
Check Number	1892075
Remit Number	2042666
Date	06/29/18
	Page 27 of 86

Lease Number			MKT Volume	Price	MKT Gross	Deducts	MKT Net	17				
Lease Name County, State Entitled Interest	Prod Date mm/y)	<u> </u>			Ded Code	Devices	DUINE DIEC	Туре	Payment Decimal	Owner Gross	Owner Deduct	Owner Net
334591 FERGUSON 1H-14X GARVIN, OK 0 01044737	11/17	O BBLS	1,358	55 322	75,135.63 TAX	3,156 69	71,978 94	RI2	0 01044737 0 01044737	784 98	32 99	751 99
334591 FERGUSON 1H-14X GARVIN, OK 0 01044737	01/18	O BBLS	8	62 534	-489 64 TAX	-35 26	-454 38	RI	0 01044737	-5 13	-0 36	-4 77
334591 FERGUSON 1H-14X GARVIN, OK 0 01044737	01/18	O 8BLS	8	62 534	489 64 TAX	35 26	454 38	RI2	0 01044737 0 01044737	5 13	0 36	4 77
334591 FERGUSON 1H-14X GARVIN, OK 0 01044737	02/18	o BBLS	-173	61 293	-10,631 92 TAX	-765 57	-9,866 35	Rİ	0 01044737	-111 05	-7 98	-103 07
334591 FERGUSON 1H-14X GARVIN, OK 0 01044737	02/18	O BBLS	.7	61 193	-437 53 TAX	-31 51	-406 02	RI	0 01044737	4 56	-0 32	-4 24
334591 FERGUSON 1H-14X GARVIN, OK	02/18	O BBLS	173	61 293	10,631 92 TAX	765 57	9,866 35	RI2	0 01044737 0 01044737	111 05		103 07
0 01044737 334591 FERGUSON 1H-14X GARVIN, OK 0 01044737	02/18	O BBLS	7	61 193	437 53 TAX	31 51	406 02	RI2	0 01044737 0 01044737	4 56	0 32	4 24
334591 FERGUSON 1H-14X GARVIN, OK	03/18	o BBLS	-2	ô1 937	-146 79 ⊺AX	-10 57	-136 22	RI	0 01044737 0 01044737	-1 52	-0 10	-1 42
0 01044737 334591 FERGUSON 1H-14X GARVIN, OK 0 01044737	03/18	o BBLS	2	61 937	145 79 TAX	10 57	136 22	RI2	0 01044737 0 01044737	1 52	0 10	1 42
334591 FERGUSON 1H-14X GARVIN, OK	04/18	G MCF 1 0174	t, <b>16</b> 6	2 015	2,390 58 MCM	NFXMC MKT 439 96	1,339 79	RI	0 01044737	24 96		23 83
0 01044737 334591 FERGUSON 1H-14X	04/18	G MCF	-1,186	2 015	MFL MGT MKTG MTT OKERRF OKEXCS OKMARG OKPROD -2,390 58	439 96 328 84 119 27 59 76 0 00 1 50 1 43 0 18 105 18 NFXMC MKT	-1,339 79		0 00000000 0 00000000 0 00000000 0 000000	-24 96	0 00 0 00 0 00 0 00 0 00 0 01 0 01 0 01	-23 83
GARVIN, OK 0 01044737		1 0174			MCM MFL MGT MKTG MTT OKERRF OKERCS OKMARG OKPROD	-439 96 -328 84 -119 27 -59 76 0 00 -1 50 -1 43 -0 18 -105 18			0 00000000 0 00000000 0 0000000 0 000000		0 00 0 00 0 00 0 00 - 0 01 - 0 01 0 00 - 1 11	
334591 FERGUSON 1H-14X GARVIN, OK 0 01044737		G MCF 1 0174	1,186	2015	2,390 58 MCM MFL MGT MKTG MTT OKERRF	NFXMC MKT 439 96 328 64 119 27 59 76 0 00 1 50	1,339 76	Ř12	0 01044737 0 00000000 0 00000000 0 00000000 0 000000	24 96	0 00 0 00 0 00 0 00 0 00 0 01	23 83
334591 FERGUSON 1H-14X GARVIN, OK 0 01044737	04/18	N GAL	9,655	0 429	OKEXCS OKMARG OKPROD 4,138 01 MKTG	1 43 0 18 105 18 NFXMC MKT 103 45	3,159 69	ส่	0 01044737 0 01044737 0 01044737 0 01044737 0 01044737	43 22	0 01 0 00 1 11 0 00	40 60
					MPROC OKERRF OKEXCS OKPROD	631 83 3 51 3 33 245 43		1	0 00000000 0 01044737 0 01044737 0 01044737		0 00 0 03 0 03 2 56	

Newfield Mid-Continent 4 Waterway Square Place Suite 100 The Woodlands Texas 77380 Owner Relations 281-210-3348 866-415-4470 toll free owner-relations@newfield.com Call Center Hours M-Th 8 00AM CST - 3 30PM CST F 8 00AM CST - 12 00PM CST

MARY & JAMES HARRIS	SON FOUNDATION
Owner Number	118340 - 1
Check Number	1892075
Remit Number	2042666
Date	06/29/18
	Page 28 of 86

Lease Number	Prod	Product	MKT Volume	Price	MKT Gross	Deducts	MKT Net	Туре	Payment	Owner Gross	Owner Deduct	Owner Net
Lease Name	Date	UOM			Dist Costs				Decimal			
County, State Entitled Interest	mm/yy	Factor			Ded Code							
334591	04/18	N	-9,655	0 429	-4,138 01	NEXMC MKT	-3,159 69	RI	0 01044737	-43 22		-40 60
FERGUSON 1H-14X GARVIN, OK 0 01044737		GAL			MKTG MPROC OKERRE	-103 45 -631 83 -3 51			0 00000000 0 00000000 0 01044737		: 0 00 <sup>-</sup> 0 00 -0 03	
					OKEXCS ;	-3 33			0 01044737		-0 03	
334591	04/18	N	9,655	0 429	0KPROD 4,138.01	-245 43 NFXMC MKT	3 150 65	212	0 01044737	43 22	-2 56	40 60
FERGUSON 1H-14X	04110	GAL	:	0423			ų, ios da	. CIL				
GARVIN, OK 0 01044737					MKTG MPROC OKERRF OKEXCS OKPROD	103 45 631 83 3 51 3 33 245 43			0 0000000 0 0000000 0 01044737 0 01044737 0 01044737		0 00 0 00 0 03 0 03 2 56	
334591	04/18	0	899	65 453	58,828 24	140 40	54,592 40	RI	0 01044737	614 60		570 34
FERGUSON 1H-14X GARVIN, OK 0 01044737		BBLS			XAT	4,235 84			0 01044737		44 26	
334591	04/18	0	5	65 352	318 92		295 96	RI	0 01044737	3 32		3 09
FERGUSON 1H-14X GARVIN, OK 0 01044737		BELS			TAX	22 96			0 01044737		0 23	
334591	04/18	0	-899	65 453	-56,828 24		-54,592 40	RI	0 01044737	-614 60		-570 34
FERGUSON 1H-14X GARVIN, OK 0 01044737		BBLS			TAX	-4,235 84			0 01044737		-44 26	
334591	04/18	0	-5	65 352	-318 92		-295 96	RI	0 01044737	-3 32		-3 09
FERGUSON 1H-14X GARVIN, OK	1	BBLS	_		TAX	-22 96			0 01044737		-0 23	
0 01044737					144	-22 50			0 01094707		-0 20	
334591	04/18	0	899	65 453	58,828 24		54,592 40	RI2	0 01044737	614 60	1	570 34
FERGUSON 1H-14X GARVIN, OK 0 01044737		BBLS			TAX	4,235 84			0 01044737		44 26	
334591	04/18	0	5	65 352	318 92		295 96	RI2	0 01044737	3 32		3 09
FERGUSON 1H-14X GARVIN, OK 0 01044737		BBLS			TAX	22 96			0 01044737		0 23	
335081	04/18	G	12,971	2 014	26,118 74	NFXMC MKT	14,776 94	RI2	0 02138135	558 46	1	532 92
TINA 1H-26X GARVIN, OK		MCF 1 0194			MCM	4,721 08			0 00000000		0.00	
0 02138135					MFL MGT	3,534 02 1,281 74			0 000000000		0 00	
					MKTG	652 97			0 000000000		0.00	
					OKERRF	0 00 16 58			0 00000000 0 02138135		0 00 0 35	
					OKEXCS	15 75		ŀ	0 02138135		0 33 0 04	
					OKMARG OKPROD	1 95 1,160 73			0 02138135		24 82	
335081 TINA 1H-26X	04/18	N GAL	98,735	0 472	46,562 58	NEXMC MKT	35,508 65	RI2	0 02138135	995 57		934 91
GARVIN, OK		GAL			MKTG	1,164.06			0 000000000		0.00	
0 02138135					MPROC OKERRF	7,129 34 39 43			0 000000000		0 00 0 84	
					OKEXCS OKPROD	37 46 2,760 33			0 02138135		0 80 59 02	
335081	04/18		1,102	65 353	72,031 75	2,700 00	66,845 21	RI2	0 02138135	1,540 13		1,429.24
TINA 1H-26X GARVIN, OK 0 02138135		BBLS			TAX	5,186 54			0 02138135	 	110 89	
398091	01/18		43,457	3 170	137,752 92	NEXMC MKT	91,716 52	RI2	0 00655653	903 19		889 25
FERGUSON 2H-14X GARVIN, OK		MCF 1 0741			мсм	17,183 23			0 00000000	1	0.00	
0 00655653					MFL MGT	18,998 50 4,644 41			0 00000000 0 0000000 0 0000000000000000		0.00	
					MKTG	3,443 82			0 00000000		0.00	
					MTT OKERRF	0.00 96.93			0 000000000 0 0 00655653	1	0 00 0 62	
		1			OKEXCS OKMARG	92 D8 6 53			0 00655653 0 00655653		0 58 0 04	
			l		OKPROD	1,938 54		Í	0 00655653		12 70	
398091 FERGUSON 2H-14X	01/18	N GAL	350,452	0 605	212,188 86	NFXMC MKT	177,385 00	RI2	0 00655653	1,391 22		1,364 42
GARVIN, OK		GAL	-		MKTG	5,304 72			0 00000000		0.00	
0 00655653			ŀ		MPROC OKERRF	25,978 10 186 21		-	0 00000000 0 0 00655653		0 00 1 22	
		1			OKEXCS	176 90			0 00655653		1 15	
		1	1		OKPROD	3,724.22	l	1	0 00655653	1	24 43	<u> </u>

00074600615

Newfield Mtd-Continent 4 Waterway Square Place Suite 100 The Woodlands Texas 77380 Owner Relations 281-210-3348 866-415-4470 toll free owner-relations@newfield.com Call Center Hours M-Th 8 00AM CST - 3 30PM CST F 8 00AM CST - 12 00PM CST

1

MARY & JAMES HARRISON FOUNDATION						
Owner Number	118340 - 1					
Check Number	1892075					
Remit Number	2042666					
Date	06/29/18					
	Page 29 of 86					

Lease Number			MKT Volume	Price	MKT Gross	Deducts	1 10/1 11 1	*	·			
Lease Name County, State Entitled Interest	Prod Date mm/yy	Product UOM Factor		1 me	Ded Code	Debucts	MKT Net	Туре	Payment Decimal	Owner Gross	Owner Deduct	Owner Net
398091	01/18		11,182	61 534	688,055 35		672,913 40	RI2	0 00655653	4,511 24		4,411.9
FERGUSON 2H-14X GARVIN, OK 0 00655653		BBLS			TAX	15,141 95			0 00655653	-101724	99 27	4,4113.
398091	01/18		115	62 534	7,187 04		7,028 88	 RI2	0.00655653	. 47 11		40.0
FERGUSON 2H-14X GARVIN, OK 0 00655653		BBLS			TAX	158 16	1,020 00	1312	0 00655653	47 1)	1 02	45 09
398091 FERGUSON 2H-14X	02/18	MCF	32,948	3 042	100,238 54	NFXMC MKT	68,026 52	RI2	0 00655653	657 21		646 87
GARVIN, OK 0 00655653		1 0642			MCM MFL MGT MKTG MTT OKERRF	12,018 63 13,038 69 3,255 28 2,505 96 0 00 71 93	5 		0 00000000 0 00000000 0 00000000 0 000000		0 00 0 00 0 00 0 00 0 00	
398091	02/18	N	222,110	0 544	OKEXCS OKMARG OKPROD 120,898.08	63 33 4 95 1,433 52 NFXMC MKT	95,709 72	R!2	0 00655653 0 00655653 0 00655653		0 44 0 43 0 03 9 44	
FERGUSON 2H-14X GARVIN, OK 0 00655653		GAL		0 0 4 4	MKTG MPROC	3,022 45 20,184 74	85,10912	HC2	0 00655653 0 00000000 0 00000000	792 66	0 00 0 00	778 16
		-			OKERRF OKEXCS OKPROD	100 71 95 68 2,014 26			0 00655653 0 00655653 0 00655653		0 66 0 63 13 21	
398091 FERGUSON 2H-14X	02/18	O BBLS	9,419	60 193	586,935 26		554,458 07	RI2	0 00655653	3,717 16		3,635 35
GARVIN, OK 0 00655653					ŤAX	12,477 19			0 00655653		81 81	
398091 FERGUSON 2H-14X	02/18	O BBLS	26	61 193	1,599 59	1	1,564 39	RI2	0 00655653	10 48		10 25
GARVIN, OK 0 00655653		bbl3			TAX	35 20			0 00655653		0 23	
398091 FERGUSON 2H-14X GARVIN, OK 0 00655653	02/18	O BBLS	200	60 193	12,065 13 TAX	265 53	11,799 60	RI2	0 00655653 0 00655653	79 10	1 74	77 36
396091 FERGUSON 2H-14X	03/18	G MCF	17,848	2 284	40,758 67	NFXMC MKT	25,738 32	RI2	0 00655653	267 24		263 32
GARVIN, OK 0 00655653		1 0642			MCM MFL MGT MKTG MTT OKERRF OKEXCS OKMARG	6,452 29 5,275 58 1,749 37 1,018 97 0 00 27 28 25 92 2 68			0 0000000 0 0000000 0 0000000 0 0000000 0 000000		0 00 0 00 0 00 0 00 0 00 0 10 0 16 0 02	
398091	03/18	N	118,245	0 518	OKPROD 61,244 77	545 63 NFXMC MKT	49,532 69		0 00655653	401 55	. 357	394 10
FERGUSON 2H-14X GARVIN, OK 0 00655653		GAL			MXTG MPROC OKERRF OKEXCS OKPROD	1,531 12 9,153 82 52 09 49 49 1,041 82	- 1		0 00000000 0 00000000 0 0065653 0 00655653 0 00655653	-0133	0 00 0 00 0 33 0 30	394 10
398091 FERGUSON 2H-14X		O BBLS	5,757	60 936	350,792 58	1,041 02	343,072 53		0 00655653	2,299.98	6 82	2,249 35
GARVIN, OK 0 00655653					TAX	7,720 05			0 00655653		50 63	
398091 FERGUSON 2H-14X SARVIN, OK 0 00655653	03/18	o BBLS	24	61 937	1,514 35 TAX	35 33	1,481 02		0 00655653 0 00655653	9 92	0 22	9 70
398091		G	11,985	2 119	25,398 74	NFXMC MKT	14,713 93		0 00655653	166 51		164 24
EERGUSON 2H-14X SARVIN, OK ) 00655653		MCF 1 0642			MCM MFL MGT	4,827 31 3,614 56 1,310 95			000000000000000000000000000000000000000		0 00	104 24
					MGT MKTG OKERRF OKEXCS OKMARG OKPROD	1,310 95 634 97 0 00 15 65 14 85 1 80 312 92			0 00000000 0 00000000 0 00000000 0 00655653 0 00655653 0 00655653 0 00655653		0 00 0 00 0 11 0 09 0 01	

Newfield Mid-Continent	
4 Waterway Square Place Suite 100	MARY
The Woodlands Texas 77380 Owner Relations	Own
281-210-3348 866-415-4470 Ioli free	Chec
owner-relations@newfield.com Call Center Hours	Rem
M-Th 8 00AM CST - 3 30PM CST	Date
M-Th 8 00AM CST - 3 30PM CST F 8 00AM CST - 12 00PM CST	Dat

MARY & JAMES HARRISON FOUNDATION						
Owner Number	118340 - 1					
Check Number	1892075					
Remit Number	2042666					
Date	06/29/18					
	Page 30 of 86					

Lease Number			MKT Volume	Price	MKT Gross	Deducts	MKT Net	Туре		Owner Gross	Owner Deduct	Owner Net
Lease Name County, State Entitled Interest	Prod Date mm/yy	Product U O M Factor			Ded Code				Payment Decimal			
398091 FERGUSON 2H-14X	04/18	N GAL	110,488	0 465	51,380 45	NFXMC MKT	41,869 91	Ří2	0 00655653	336 90		330 58
GARVIN, OK 0 00655653 398091 FERGUSON 2H-14X GARVIN, OK 0 00655663	04/18	O BBLS	4,631	64 353	MKTG MPROC OKERRF OKEXCS OKPROD 296,034 73 TAX	1,284 51 7,357 26 44 02 41 82 880 46 6,558 07	291,476 66	RI2	0 00000000 0 0000000 0 00655653 0 00655653 0 00655653 0 00655653		0 00 0 00 0 28 0 27 5 77 42 99	1,911 07
398091	04/18	a	4	65 354	269 91		263 97	RI2	0 00655653	1 77		1 73
FERGUSON 2H-14X GARVIN, OK 0 00655653		BBLS			XAT	5 94			0 00655653		0.04	
396093 FERGUSON 3H-14X GARVIN, OK 0 00654955	01/18	G MCF 1 0741	37,745	3 170	119,648 05 MCM MGT MKTG MKTG OKERRF OKERRF	NFXMC MKT 14,924 84 16,501 53 4,034 00 2,991 20 0 00 84 19 79 98	79,662 10	RI2	0 00654955 0 00000000 0 00000000 0 00000000 0 000000	783 65	0 00 0 00 0 00 0 00 0 05 0 55 0 51	771 53
398093 FERGUSON 3H-14X	01/18	N GAL	304,392	0 605	OKMARG OKPROD 184,300 86	5 67 1,683 75 NFXMC MKT	154,071 11	RI2	0 00654955 0 00654955 0 00654955	1,207 09	0 04 11 02	1,183 87
GARVIN, OK 0 00654955					MKTG MPROC OKERRF OKEXCS OKPROD	4,607 52 22,563 80 161 74 153 65 3,234 74			0 00000000 0 00000000 0 00654955 0 00654955 0 00654955		0 00 0 00 1 04 0 99 21 19	
398093 FERGUSON 3H-14X GARVIN, OK 0 00654955	01/18	BBLS	12,424	61 534	764,507 65 TAX	16,824 43	747,683 22	RI2	0 00654955	5,007 19	110 20	4,896 99
398093 FERGUSON 3H-14X GARVIN, OK	02/18	G MCF 1 0642	38,247	3 042	116,358 98 MCM	NFXMC MKT 13,951 48	78,966 51	RI2	0 00654956	762 10	000	750 10
0 00654956 398093	02/18	N	257,830	0 544	MFL MGT MKTG MTT OKERRF OKEXCS OKMARG OKPROD 140,341 02	15,135 58 3,778 80 2,908 97 0 00 83 49 79 32 5 75 1,669 86 NFXMC MKT	111,101 75	RI2	0 00000000 0 00000000 0 00000000 0 000000	919 18	0 00 0 00 0 00 0 53 0 50 0 03 10 94	902 38
FERGUSON 3H-14X GARVIN, OK 0 00654956		GAL			MKTG MPROC OKERRF OKEXCS OKPROD	3,508 53 23,430 86 116 91 111 06 2,338 20			0 00000000 0 00000000 0 00654956 0 00654956 0 00654956		0 00 0 00 0 77 0 72 15 31	
398093 FERGUSON 3H-14X GARVIN, OK 0 00654955	02/18	O BBLS	16,028	60 193	964,763 69 TAX	21,232.66	943,531 03	RI2	0 00654955 0 00654955	6,318 77	139 05	6,179 72
398093 FERGUSON 3H-14X GARVIN, OK	03/18	G MCF 1 0642	38,264	2 284	87,379 32 MCM	NFXMC MKT 13,832 57	55,178 29	RI2	0 00654956	572 29	0.00	563 86
0 00654956					MFL MGT MKTG MTT OKERRF OKEXCS OKMARG OKPROD	11,309 90 3,750 34 2,184 48 0 00 58 49 55 56 5 75 1,169 73			0 0000000 0 0000000 0 0000000 0 0000000 0 00654956 0 00654956 0 00654956 0 00654956		0 00 0 00 0 00 0 37 0 36 0 03 7 67	
398093 FERGUSON 3H-14X GARVIN, OK 0 00654956	03/18	N GAL	253,496	0 518	131,297 87 MKTG MPROC OKERRF OKEXCS OKPROD	NFXMC MKT 3,282 45 19,624 16 111 67 106 09 2 233 47	106,189 16	R12	0 00654956 0 00000000 0 00000000 0 00654956 0 00654956	859 95	0 00 0 00 0 73 0 69	843 91
398093 FERGUSON 3H-14X GARVIN, OK 0 00654955	03/18	o BBLS	10,817	60 936	659,150 86 TAX	2,233 47	644,6 <b>44</b> 64	RI2	0 00654956 0 00654955 0 00654955	4,317 15	14 62 ] 95 00	4,222 15

Newfield Mid-Continent 4 Waterway Square Place Suite 100 The Woodhands Texas 77380 Owner Relations 281-210-3348 865-415-4470 toll free owner-relations@newfield com Call Center Hours M-Th 8 00AM CST - 3 30PM CST F 8 00AM CST - 12 00PM CST

MARY & JAMES HARRISON FOUNDATION						
Owner Number	118340 - 1					
Check Number	1892075					
Remit Number	2042666					
Date	06/29/18					
	Page 31 of 86					

Lease Number	Prod	Product	MKT Volume	Price	MKT Gross	Deducts	MKT Net	Туре	.T	Owner Gross	Outbox Deduct	Charles Mak
Lease Name County, State	Date	UOM			Ded Code			1.1	Payment Decimal	Civiner Gross	Owner Deduct	Owner Net
Entitled Interest 398093	04/18	G	26,745	2 1 19	56,678 64	NFXMC MKT	32,834 89	RI2	0 00654956	371 22	[	366 20
FERGUSON 3H-14X GARVIN, OK 0 00654956		MCF 1 0642			MCM MFL MGT MKTG MTT OKERRF	10,772 39 8,065 09 2,925 46 1,416 96 0 60 34 91			0 00000000 0 00000000 0 00000000 0 000000		0 00 0 00 0 00 0 00 0 00 0 22	000 20
398093 FERGUSON 3H-14X GARVIN, OK	04/18	N GAL	246,559	0 465	OKEXCS OKMARG OKPROD 114,658 19 MKTG	33 17 4 02 698 29 NFXMC MKT 2,856 46	93,434 82	RI2	0 00654956 0 00654956 0 00654956 0 00654956 0 00654956	750 95	0 22 0 02 4 56 0 00	736 84
0 00654956	04/18	0	7.913	64 353	MPROC OKERRF OKEXCS OKPROD 509,218 41	16,418 10 98 24 93 33 1,964 80		RJ2	0 0000000 0 00654956 0 00654956 0 00654956 0 00654955	3,335 14	0 00 0 64 0 60 12 87	<b>6 6 6 7 7</b>
FERGUSON 3H-14X GARVIN, OK 0 00654955		BBLS	·		TAX	11,205 04			0 00654955	3,330 14	73 39	3,261 75
398095 FERGUSON 4H-14X GARVIN, OK	01/18	MCF	49,258	3 163	155,783 02	NFXMC MKT	103,874 47	RI2	0 00692557	1,078 88		1,082 17
0 00892557		1 0741			MCM MFL MGT MKTG OKERRF OKERCS OKMARG OKPROD	19,369 43 21,415 65 5,235 31 3,894 58 0 00 109 76 104 27 7 40 2,195 25			0 0000000 0 0000000 0 0000000 0 0000000 0 000000		0 00 0 00 0 00 0 00 0 75 0 71 0 05 15 20	
398095 FERGUSON 4H-14X GARVIN, OK 0 00692557	01/18	N GAL	391,270	0 613	239,961 19 MKTG MPROC OKERRF OKEXCS	5,999 03 29,283 25 210 68 200 14	200,706 25	RI2	0 00692557 0 00000000 0 00000000 0 00692557 0 00692557	1,661 89	0 00 0 00 1 46 1 39	1,629 86
398095 FERGUSON 4H-14X GARVIN, OK 0 00692557	01/18	o BBLS	15,628	61 534	OKPROD 961,681 66 TAX	4,213 56	940,518 05	RI2	0 00692557 0 00692557 0 00692557	5,560 21	29 18 146 56	6,513 65
398095 FERGUSON 4H-14X GARVIN, OK 0 00692557	01/18	O BBLS	97	62 534	6,071 42 TAX	133 61	5,937 81	RI2	0 00692557 0 00692557	42 04	0 90	41 14
398095 FERCUSON 4H-14X GARVIN, OK 0 00692560	02/18	G MCF 1 0741	49,356	3 059	150,980 26 MCM MFL MGT MKTG MTJ OKERRF OKERCS OKMARG	NFXMC MKT 18,299 92 19,853 05 4,956 59 3,774 51 0 00 107 87 102 48 7 41	102,014 27	RI2	0 00692560 0 0000000 0 0000000 0 0000000 0 000000	1,045 63	0 00 0 00 0 00 0 00 0 00 0 75 0 71 0 05	1,029 19
398095 FERGUSON 4H-14X GARVIN, OK 0 00692560		N GAL	345,705	0 546	OKPROD 188,643 19 MKTG	2,157 42 NFXMC MKT 4,716 08	150,093 58	RI2	0 00692560 0 00692560 0 00000000	1,306 47	14 93 0 00	1,282 47
398095 FERGUSON 4H-14X GARVIN, OK 0 00692557	02/18	O BBLS	20,051	60 193	MPROC OKERRF OKEXCS OKPROD 1,206,916 19 TAX	30,733 87 157 91 150 01 3,158 19 26,561 99	1,180,354 20	RI2	0 0000000 0 00692560 0 00692560 0 00692560 0 00692557 0 00692557	8,358 57	0 00 1 10 1 04 21 86 183 96	8,174 61
398095 FERGUSON 4H-14X GARVIN, OK 0 00692557		0 8BLS	558	59 193	33,014 42 TAX	726 62	32,287 80	RI2	0 00692557 0 00692557	228 62	5 03	223 59
398095 FERGUSON 4H-14X GARVIN, OK 0 00692557		o BBLS	71	61 193	4,359 40 TAX	95 94	4,263 46	1	0 00692557 0 00692557	30 19	0 64	29 55 :

Newfield Mid-Continent 4 Waterway Square Place Surle 100	MARY & JAMES H
The Woodlands Texas 77380 Owner Relations	Owner Number
281-210-3348 866-415-4470 toll free	Check Number
owner-relations@newfield.com Call Center Hours	Remit Number
M-Th 8 00AM CST - 3 30PM CST F 8 00AM CST - 12 00PM CST	Date

MARY & JAMES HARRISON FOUNDATION							
Owner Number	118340 - 1						
Check Number	1892075						
Remit Number	2042666						
Date	06/29/18						
	Page 32 of 86						

Lease Number Lease Name	Prod	Product	MKT Volume	Price	MKT Gross	Deducts	MKT Net	Туре	Payment	Owner Gross	Owner Deduct	Owner Net
County, State Entitled Interest	Date mm/yy	U O M Factor			Ded Code				Decimal			
398095 FERGUSON 4H-14X GARVIN, OK 0 00692557	02/18	o BBLS	213	60 193	12,828 38 TAX	282 33	12,546 05	RI2	0 00692557	88 85	196	86 89
398095 FERGUSON 4H-14X	03/18	G MCF	59,403	2 282	135,536 75	NFXMC MKT	85,848 43	RI2	0 00692560	938 67		924 80
GARVIN, OK 0 00892560		1 0642	1		MCM MFL MKTG OKERRF OKERRF OKEXCS OKMARG OKPROD	21,332 00 17,441 65 5,783 62 3,388 42 0 00 90 98 86 43 8 92 1,819 59			0 00000000 0 0000000 0 0000000 0 0000000		0 00 0 00 0 00 0 00 0 00 0 62 0 59 0 05 12 61	
398095 FERGUSON 4H-14X GARVIN, OK 0 00692560	03/18	N GAL	336,745	0.514	198,721 11 MKTG MPROC OXERRF OKEXCS OXPROD	NFXMC MKT 4,968 03 30,263 55 168 46 160 04 3,369 15	160,177 92	RI2		1,376 26	0 00 0 00 1 17 1 12 23 35	1,350 62
398095 FERGUSON 4H-14X GARVIN, OK 0 00692557	03/18	O BBLS	17,209	60 936	1,048,683 14 TAX	23,078 83	1,025,604 31	RI2	0 00692557	7,262 72	159 83	7,102 89
398095 FERGUSON 4H-14X GARVIN, OK 0 00692557	03/18	O BBLS	49	61 936	3,039 22 TAX	66 88	2,972 34	RI2	0 00692557 0 00692557	21 05	0 46	20 59
398095 FERGUSON 4H-14X	04/18	G MCF	46,611	2 1 1 1	98,418 77 MCM	NFXMC MKT	57,835 95	RI2	0 00692560	681 59	0.00	672 22
GARVIN, OK 0 00692560		1 0642	:		MFL MGT MKTG OKERRF OKEXCS OKEXCS OKMARG OKPROD	18,292,65 13,697,07 4,967,74 2,460,47 0,00 61,46 58,39 7,00 1,229,22		510	0 0000000 0 0000000 0 0000000 0 0000000 0 000000	4 700 00	0 00 0 00 0 00 0 00 0 40 0 39 0 05 8 53	4 474 00
398095 FERGUSON 4H-14X GARVIN, OK 0 00692560	04/18	n Gal	403,842	0 463	187,138 00 MKTG MPROC OKERRF OKEXCS OKPROD	NFXMC MKT 4,678 45 27,879 67 159 26 151 29 3,185 17	151,447 68	RIZ	0 00692560 0 00000000 0 00000000 0 00692560 0 00692560 0 00692560	1,296 03	0 00 0 00 1 11 1 06 22 06	1,271 80
398095 FERGUSON 4H-14X GARVIN, OK 0 00692557	04/18	o BBLS	11,577	64 353	745,015 07 TAX	16,393 60	728,621 47	R12	0 00692557 0 00692557	5,159 66	113 54	5,046 12
398095 FERGUSON 4H-14X GARVIN, OK 0 00692557	04/18	o BBLS	. 8	65 353	531 97 TAX	11 71	520.26	RI2	0 00692557 0 00692557	3 68	0 07	3 61
398097 FERGUSON 5H-14X GARVIN, OK 0 00709645	01/18	G MCF 1 0741	50,270	3 163	158,982 84 MCM MFL MKTG MTT OKERRF OKERRF OKERCS OKMARG OKPROD	NFXMC MKT 19,767 28 21,855 53 5,342 85 3,974 57 0 00 112 02 106 42 7 55 2,240 34		RI2	0 00709645 0 0000000 0 0000000 0 0000000 0 0000000 0 00709645 0 00709645 0 00709645 0 00709645	1,128 22	0 00 0 00 0 00 0 00 0 00 0 78 0 75 0 05 15 91	1,110 73
398097 FERGUSON 5H-14X GARVIN, OK 0 00709645	01/18	N GAL	399,307	0 613	244,890 05 MKTG MPROC OKERRF OKEXCS OKPROD	0,122 00 04 NFXMC MKT 6,122 25 29,884 73 215 01 204 26 4,300 11		RI2	0 00709645 0 00000000 0 00000000 0 00709645 0 00709645 0 00709645	1,737 85	0 00 0 00 1 52 1 46 30 52	1,704 35
398097 FERGUSON 5H-14X GARVIN, OK 0 00709645	01/18	o BBLS	14,497	61 534	892,086 70 TAX	19,632 04	872,454 66	RI2	0 00709645	6,330 66	139 32	6,191 34

X

.

Newfield Mid-Continent 4 Waterway Square Place Suite 100 The Woodlands Texas 77380 Owner Relations 281-210-3348 865-415-4470 toll free owner-relations@newfield.com Call Center Hours M-Th 8 00AM CST - 3 30PM CST F 8 00AM CST - 12 00PM CST

1

MARY & JAMES HARRISON FOUNDATION					
Owner Number	118340 - 1				
Check Number	1892075				
Remit Number	2042666				
Date	06/29/18				
	Page 33 of 86				

Lease Number Lease Name County, State Entitled Interest	Prod Date mm/y)	UOM	MKT Volume	Price	MKT Gross	Deducts	MKT Net	Туре	Payment Decimal	Owner Gross	Owner Deduct	Owner Net
398097	02/18		47,191	3 059	144,355 74	NFXMC MKT	97,541 18	RI2	0 00709645	1,024 42		1,006 30
FERGUSON 5H-14X GARVIN, OK 0 00709645		MCF 1 0741			MCM MFL MGT MKTG OKERRF OKERRF OKEXCS OKMARG	17,496 98 16,982 00 4,739 11 3,608 89 0 00 103 14 97 98 7 09			0 0000000 0 0000000 0 0000000 0 0000000 0 0000000 0 00709645 0 00709645		0 00 0 00 0 00 0 00 0 00 0 74 0 75	1,000 00
398097 FERGUSON 5H-14X GARVIN, OK	02/18	N GAL	330,537	0 546	OKPROD 180,366 15 MKTG	2,062 75 NFXMC MKT 4,509 16	143,511 68	RI2	0 00709645 0 00709645 0 00000000	1,279 95	14 63 0 00	1,256 42
0 00709645 398097	02/18		20,250	60 193	MPROC OKERRF OKEXCS OKPROD 1,218,892 24	29,385 37 150 98 143 43 3,019 62			0 00000000 0 00709645 0 00709645 0 00709645		0 00 1 08 1 02 21 43	
FERGUSON 5H-14X GARVIN, OK 0 00709645		BBLS	20,200	~ 135	TAX	26,825 56	1,192,066 68	RI2	0 00709645 0 00709645	8,649 82	190 35	8,459 47
398097 FERGUSON 5H-14X GARVIN, OK 0 00709645	02/18	O BBLS	549	59 193	32,483 46 TAX	714 93	31,768 53	RI2	0 00709645 0 00709645	230 50	5.07	225 43
398097 FERGUSON 5H-14X	03/18	MCF	59,157	2 282	134,975 15	NFXMC MKT	65,495 50	R12	0 00709645	957 85		943 68
GARVIN, OK 0 00709645		1 0642			MCM MFL MGT MKTG MTT OKERRF OKEXCS OKMARG	21,243 61 17,369 38 5,759 65 3,374 38 0 00 90 60 86 07 8 89			0 0000000 0 00000000 0 00000000 0 000000		0 00 0 00 0 00 0 00 0 05 0 65 0 65	
398097 FERGUSON 5H-14X GARVIN, OK 0 00709645	03/18	N GAL	385,142	0 514	OKPROD 197,897 70 MKTG MPROC	1,812 05 NFXMC MKT 4,947 44 30,138 15	159,518 28	RI2	0 00709645 0 00709645 0 00000000 0 00000000	1,404 38	12 87 0 00 0 00	1,378 24
398097 FERGUSON 5H-14X GARVIN, OK	03/18	O BBLS	19,062	60 936	OKERRF OKEXCS OKPROD 1,161,592 21	167 76 159 37 3,355 19	1,136,028 54	RI2	0 00709645 0 00709645 0 00709645 0 00709645	8,243 17	1 19 1 14 23 81	8,061 75
0 00709645				ĺ	TAX	25,563 67			0 00709645		181 42	
398097 FERGUSON 5H-14X GARVIN, OK 0 00709645	D4/18	G MCF 1 0642	48,634	2 111	102,690 21 MCM MFL	NFXMC MKT 19,086 57 14,291 53	60,348 18	RI2	0 00709645 0 00000000 0 00000000	728 73	0.00	718 73
					MGT MKTG OKERRF OKEXCS OKMARG OKPROD	5,183 34 2,567 26 0 00 54 13 60 92 7 30 1,282 57			0 00000000 0 00000000 0 00000000 0 00709645 0 00709645 0 00709645 0 00709645		0 00 0 00 0 43 0 41 0 05 9 11	
398097 FERGUSON 5H-14X GARVIN, OK 0 00709845	04/18	N GAL	421,369	0 463		NFXMC MKT 4,681 50 29,089 67 166 17	158,024 64	RI2	0 00709645 0 00000000 0 00000000	1,365 65	0 00	1,359 77 {
398097 FERGUSON 5H-14X GARVIN, OK 0 00709645	04/18	O BBLS	12,632	64 353	OKERCS OKPROD 812,932 91 TAX	157 86 3,323 40 17,888 09	795,044 82	RI2	0 00709645 0 00709645 0 00709645 0 00709645 0 00709645	5,768 97	1 17 1 12 23 59 126 93	5,642 04
398099 FERGUSON 6H-14X		G MCF	45,080	3 163	, i l	NFXMC MKT	95,062 84	RI2	0 00686951	979 40		964 25
GARVIN, OK 0 00686951		1 0741			MCM MFL MKTG MKTG OKERRF OKEXCS OKMARG OKRAD	17,726 52 19,599 18 4,791 25 3,584 24 0 00 100:45 95 43 6 77 2,009 05			0 00000300 0 00000000 0 00000000 0 00000000 0 00000000		0 00 0 00 0 00 0 00 0 00 0 00 0 64 0 64	ļ

Newfield Mid-Continent
4 Waterway Square Place Suite 100
The Woodlands Texas 77380
Owner Relations
281-210-3348
866-415-4470 toll free
owner-relations@newfield.com
Call Center Hours
M-Th 8 COAM CST - 3 30PM CST
F 8 00AM CST - 12 00PM CST

MARY & JAMES HARRISON FOUNDATION					
Owner Number	118340 - 1				
Check Number	1892075				
Remit Number	2042666				
Date	06/29/18				
	Page 34 of 86				

Lease Number	T	<b>-</b>	MKT Volume	Price	MKT Gross	Deducts	MKT Net	Туре	_	Owner Gross	Owner Deduct	Owner Net
Lease Name	Prod Date	Product UOM	MECT TOUCHO	1.000	Ded Code	0.000		,,,,~	Payment Decimat	0.000		
County, State Entitled Interest	mm/yy	Factor			Ded Code							
398099 FERGUSON 6H-14X	01/18	N GAL	358,083	0 613	219,607 73	NFXMC MKT	183,680 81	RI2	0 00686951	1,508.61		1,479 56
GARVIN, OK 0 00686951					MKTG MPROC OKERRF OKEXCS OKPROD	5,490 19 26,799 45 192 81 183 17 3,856 17			0 00000000 0 00000000 0 00686951 0 00686951 0 00686951		0 00 0 00 1 33 1 24 26 48	
398099 FERGUSON 6H-14X GARVIN, OK 0 00686951	01/18	O BBLS	12,217	61 534	751,758 42 TAX	16,543 86	735,214 56	R12	0 00686951	5,164 21	113 65	5,050 56
398099 FERGUSON 6H-14X	02/18	G MCF	41,516	3 059	126,995 49	NFXMC MKT	85,808 08	RI2	0 00686951	872 40		858 72
GARVIN, OK 0 00686951		1 0741			MCM MFL MKTG MKTG OKERRF OKERCS OKMARG OKPROD	15,392 91 16,699 35 4,169 21 3,174 91 0 00 90 74 86 20 6 24 1,814 70			0 0000000 0 0000000 0 0000000 0 0000000 0 0000000 0 0000000 0 00086951 0 00686951 0 00686951		0 00 0 00 0 00 0 00 0 61 0 58 0 03 12 45	
398099 FERGUSON 6H-14X GARVIN, OK 0 00686951	02/18	N GAL	290,789	0 546	158,676 53 MKTG MPROC	3,966 92 25,851 68	126,249 61	R12	0 00000000 0 00000000 0 00000000	1,090 04	0.00	1,070 01
398099	02/18	0	15 684	60 193	OKERRF OKEXCS OKPROD 944,314 85	132 83 126 18 2,656 50	923,532 23	RI2	0 00686951 0 00686951 0 00686951 0 00686951	6,487 00	0 92 0 88 18 23	6,344 23
FERGUSON 6H-14X GARVIN, OK 0 00686951	0210	BBLS	10,000		TAX	20,782 62	010,001 10	1412	0 00686951	0,407 00	142 77	0,000 20
398099 FERGUSON 6H-14X	02/18	BBLS	156	69 193	9,227 04		9,023 96	RI2	0 00686951	63 38		61 98
GARVIN, OK 0 00686951		BBLO			TAX	203 08			0 00686951		1 40 <sup> </sup>	
398099 FERGUSON 6H-14X	03/18	MCF	51,606	2 282	117,750 40	NFXMC MKT	74,581 83	RI2	0 00686951	808 86		796 92
GARVIN, OK 0 00688951		1 0642			MCM MFL MKTG MKTG OKERRF OKEXCS OKMARG OKPROD	18,532 62 15,152 80 5,024 64 2,943 76 0 00 79 04 75 09 7 75 1,580 81			0 00000000 0 0000000 0 0000000 0 0000000		0 00 0 00 0 00 0 00 0 54 0 51 0 05 10 86	
398099 FERGUSON 6H-14X GARVIN, OK 0 00686951	03/18	N GAL	335,993	0.514	172,643 14 MKTG MPROC OKERRF OKEXCS OKPROD	NFXMC MKT 4,316 08 26,292 09 146 35 139 03 2,927 02	139,156 78	RI2	0 00686951 0 00000000 0 00000000 0 00686951 0 00686951 0 00686951	1,185 99	0 00 0 00 1 00 0 96 20 12	1,163 91
398099 FERGUSON 6H-14X GARVIN, OK 0 00686951	03/18	O BBLS	13,957	60 936	850,497 26 TAX	18,717 26	831,780 00	RI2	0 00686951	5,842 52	128 57	5,713 95
398099 FERGUSON 6H-14X	04/18	G MCF	38,895	2 111	82,126 13	NFXMC MKT	48,261 00	RI2	0 00686951	564 15		556 43
GARVIN, OK 0 00686951	-	1 0642			MCM MFL MKTG MKTG OKERRF OKERCS OKMARG OKPROD	15,264 41 11,429 60 4,145 36 2,053 15 0 00 51 29 48 72 5 64 1,025 73			0 00000000 0 00000000 0 00000000 0 000000		0 00 0 00 0 00 0 00 0 00 0 34 0 31 0 03 7 04	
396099 FERGUSON 6H-14X GARVIN, OK 0 00686951	04/18	N GAL	336,988	0 463	156,158 43 MKTG MPROC	NFXMC MKT 3,903 96 23,264 36	126,375 38	RI2	0 00686951 0 00000000 0 06000000	1,072 74	0 00 0 00	1,052 69
398099	04/18	0	9,406	64 353	OKERRF OKEXCS OKPROD 605,332 39	132 90 126 25 2,657 88	592,012 42	R12	0 00686951 0 00686951 0 00686951 0 00686951	4,158 35	0 92 0 88 18 25	4,066 85
FERGUSON 6H-14X GARVIN, OK 0 00686951		BBLS			TAX	13,319 97			0 00686951		91 50	

00074600618

18

Newfield Mid-Continent 4 Waterway Square Place Suite 100 The Woodlands Texas 77380 Owner Relations 281-210-3348 866-415-4470 toll free owner-relations@newfield.com Call Center Hours M-Th 8 00AM CST - 3 30PM CST F 8 00AM CST - 12 00PM CST

MARY & JAMES HARRISON FOUNDATION						
Owner Number	118340 - 1					
Check Number	1892075					
Remit Number	2042666					
Date	06/29/18					
	Page 35 of 86					

Lease Number	Pred	Product	MKT Volume	Price	MKT Gross	Deducts	MKT Net	Туре	T	Owner Gross	Owner Deduct	Owner Net
Lease Name County, State	Date	UOM						1.1	Payment Decimat	Owner Gross	Owner Deduct	
Entitled Interest	тпті/уу	Factor			Ded Code				Decimar		1	
398101	05/17	G	-20,365	3 200	-65,174 32	NFXMC MKT	-44,238 35	RI2	0 03580117	-2,333 32	L	-2,296 57
TINA 2H-23X GARVIN, OK		MCF 1 0561			1014			1		2,000 01		-2,250 51
0 03580117		10301			MCM MFL	-7,677 44 -8,804 59			0 00000000		000	
					MGT	-2,020 38			0.00000000		000	
					MKTG. MTT	-1,629 36 0 00		1	0 00000000		0.00	
					OKERRF	-46 67	1		0 03580117		-168	
					OKEXCS OKMARG	-44 34 -3 06		]	0 03580117		-1 58	
					OKPROD	-93,3 44			0.03580117		-0 10 -33 41	
398101 TINA 2H-23X	05/17	G MCF	20,365	3 200	65,174 32	NEXMC MKT	44,238 26	ŘI2	0 03580117	2,333 32		2,296 57
GARVIN, OK	ĺ	1 0561			MCM	7,677 44			0 00000000		0 00	
0 03580117					MFL MGT	8,804 59 2,020 38			0 000000000		0.00	
					MKTG	1,629 36			0 00000000	i	0.00	
					MTT OKERRF	0 00 46 87		i	0.0000000000000000000000000000000000000		0.00	
		1			OKEXC\$	44 34	1		0 03580117		1 66 1 58	
					OKMARG OKPROD	3 06 933 44			0 03580117 0 03580117		0 10	
398101	05/17		-147,632	0 461	-68,017 47	NEXMC MKT	-55,398 27	RI2	0 03580117	-2,435 10	33 41	-2,389 41
TINA 2H-23X GARVIN, OK		GAL		[ ]	MILTO					_,		2,000 41
0 03580117		İ			MKTG MPROC	-1,700 44 -9,875 61			0.0000000000000000000000000000000000000		0.00	
					OKERRF OKEXCS	-58 14			0 03580117		-2 10	
					OKPROD	-55 23 -1,162 84			0 03580117		-1 98 -41 61	
398101 TINA 2H-23X	05/17	N GAL	147,632	0 461	68,017 47	NFXMC MKT	55,398 16	RI2	0 03580117	2,435 10		2,389 41
GARVIN, OK	Í	GAL			мкта	1,700 44			0 000000000		0.00	
0 03580117					MPROC	9,875 61			0.000000000		0.00	
					OKERRF OKEXCS	58 14 55 23			0 03580117 0 03580117		2 10 1 1 98	
398101	0547				OKPROD	1,162 84			0 03580117	ļ	. 4161	
TINA 2H-23X	05/17	O BBLS	-2	46 928	-91 51		-89 49	RI2	0 03580117	-3 28		-3 21
GARVIN, OK					TAX	-2.02			0 03580117		-0 07	
0 03580117												
398101	05/17	0	-3,806	46 874	-178,425.00		-174,495 25	RI2	0 03580117	6,387 82	1	-6,247 13
TINA 2H-23X GARVIN, OK		BBLS		i i	TAX	-3,929 75			0 03580117		1 10 00	
0 03580117						-0,020 15			0.02200111		-140 69	
398101	05/17	0	2	46 928	91 51		89 49	RI2	0.00500447			
TINA 2H-23X		BBLS	~		0101		0949	RIZ	0 03580117	3 28		3 21
GARVIN, OK 0 03580117					TAX	2 02			0 03580117		0 07	
		[				ļ						
398101 TINA 2H-23X	05/17	o BBLS	3,806	46 874	178,425 00		174,495 25	RI2	0 03580117	6,387 82	1	6,247 13
GARVIN, OK					TAX	3,929 75			0 03580117	1	140 69	
0 03580117												
398101	06/17	G	-106,303	3 267	-347,255 04	NFXMC MKT	-240,338 83	RI2	0 03580117	-12,432 14	-	-12,232 46
TINA 2H-23X GARVIN, OK		MCF 1 0514										12,202 40
0 03580117		10314			MCM MFL	-38,382 34 -45,365 46			0 0000000000000000000000000000000000000		0 00 ( 0 00 j	Í
					MGT	-10,100 62			0 000000000		0.00	
					MKTG MTT	-8,681 38 0 00			0 00000000		0 00 0 00	
					OKERRF OKEXCS	-253 41			0 03580117	i	-9 07	
					OKEACS	-240 74 -15 96			0 03580117 0 03580117		-8 60 -0 56	
100101	00007				OKPROD	-5,068 13			0 03580117		-181 45	
398101 FINA 2H-23X	06/17	G MCF	106,303	3 267	347,255 04	NEXMC MKT	240,336 31	RI2	0 03560117	12,432 14	1	12,232.46
GARVIN, OK 0 03580117		1 0514			MCM	38,362 34			0 000000000		0.00	
/0300011/	l i	1			MFL MGT	45,365 46 10,100 62			0 000000000		0.00	
					MKTG	8,681 38			0 000000000		0.00	
					MTT OKERRF	0 00 253 41			0 000000000	1	0.00	
	1				OKEXCS	240 74			0 03580117		9 07 8 60	
					OKMARG OKPROD	15 96 5,068 13			0 03580117		0.56	
98101	06/17		-701,378	0 398	-279,003,92	NFXMC MKT	-218,572 56		0 03580117	-9,988 65	181 45	-9,808 21
(INA 2H-23X SARVIN, OK		GAL			- 1				i			(2,000 £)
03580117			ľ		MKTG MPROC	-6,975 10 -49,371 81			0 00000000	1	0.00	
		ĺ		[	OKERRF	229 63			0 03580117		-8 21	
					OKEXCS	-218 15			0 03580117		-7 81	

Newfield Mid-Continent 4 Waterway Square Place Suite 100 The Woodlands Texas 77380 Owner Relations 281-210-3348 866-415-4470 toll free owner-relations@newfield oom Call Center Hours M-Th 8 00AM CST - 3 30PM CST F 8 00AM CST - 12 00PM CST

MARY & JAMES HARRISON FOUNDATION					
Owner Number	118340 - 1				
Check Number	1892075				
Remit Number	2042666				
Date	06/29/18				
	Page 36 of 86				

Lease Number Lease Name	Prod	Product	MKT Volume	Price	MKT Gross	Deducts	MKT Net	Туре	Payment	Owner Gross	Owner Deduct	Owner Net
Lease Name County, State Entitled Interest	Date mm/yy	U O M Factor			Ded Code				Decimal			
398101 TINA 2H-23X GARVIN, OK 0 03580117	06/17	N GAL	701,378	0 398	279,003 92 MKTG MPROC OKERRF OKEXCS OKPROD	NFXMC MKT 6,975 10 49,371 81 229 63 218 15 4,592 64	218,572 15	RI2	0 03580117 0 00000000 0 00000000 0 03580117 0 03580117 0 03580117	9,988 66	0 00 0 00 8 21 7 81 164 42	9,808 22
398101 TINA 2H-23X GARVIN, OK 0 03580117	06/17	O BBLS	-14,525	43 626	-633,693 24 TAX	-13,960 41	-619,732 83	RI2	0 03580117 0 03580117	-22,686 95	-499 81	-22,187 14
398101 TINA 2H-23X GARVIN, OK 0 03580117	06/17	O BBLS	-19	43 676	-848 63 TAX	-18 70	-829 93	RI2	0 03580117 0 03580117	-30 39	-0 66	-29 73
398101 TINA 2H-23X GARVIN, OK 0 03580117	06/17	o BBLS	14,525	43 626	633,693 24 TAX	13,960 41	619,732 83	RI2	0 03580117 0 03580117	22,686 94	499 81	22,187 13
398101 TINA 2H-23X GARVIN, OK 0 03580117	06/17	O BBLS	19	43 676	848 63 TAX	18 70	829 93	RI2	0 03580117	30 39	0 66	29 73
398101 TINA 2H-23X GARVIN, OK 0 03580117	07/17	G MCF 1 0577	-89,493	3 107	-278,023 30 MCM MFL	NFXMC MKT -30,572 52 -35,589 15	-193,026 11	RI2	0 03580117	-9,953 56	0.00 0.00	-9,793 17
398101 TINA 2H-23X GARVIN, OK 0 03580117	07/17	G MCF 1 0577	89,493	3 107	MGT MKTG MTT OKERRF OKEXCS OKMARG OKPROD 278,023 30 278,023 30 MCM MFL MGT	-8,357 19 -6,950 58 0 00 -203 50 -193 33 -13 44 -4,070 09 NFXMC MKT 30,572 52 35,589 15 8,357 19	193,025 69	RI2	0 00000000 0 00000000 0 03580117 0 03580117 0 03580117 0 03580117 0 03580117 0 03580117 0 03580117 0 03580117 0 00000000 0 000000000	9,953 55	0 00 0 00 -7 28 -6 92 -0 47 -145 72 0 00 0 00 0 00 0 00	9,793 16
398101 TINA 2H-23X	07/17	NGAL	-559,346	0 432	MKTG MTT OKERRF OKEXCS OKMARG OKPROD -241,910 18	6,950 58 0 00 203 50 193 33 13 44 4,070 09 NFXMC MKT	-191,428 09	RI2	0 00000800 0 00000000 0 03580117 0 03580117 0 03580117 0 03580117 0 03580117	-8,660 66	0 00 0 00 7 28 6 92 0 47 145 72	-8,502 67
GARVIN, OK 0 03580117					MKTG MPROC OKERRF OKEXCS OKPROD	-6,047 75 -40,849 93 -201 06 -191 01 -4,021 21			0 00000000 0 00000000 0 03580117 0 03580117 0 03580117		0 00 0 00 -7 19 -6 84 -143 96	
398101 TINA 2H-23X GARVIN, OK 0 03580117	07/17	N GAL	559,346	0 432	241,910 18 MKTG MPROC OKERFF OKEXCS OKPROD	NFXMC MKT 6,047 75 40,849 93 201 06 191 01 4,021 21	191,427 73	RI2	0 03580117 0 00000000 0 00000000 0 03580117 0 03580117 0 03580117	8,660 67	0 00 0 00 7 19 6 84 143 96	8,502 68
398101 TINA 2H-23X GARVIN, OK 0 03580117	07/17	O BBLS	-8,843	45 248	-400,135 20 TAX	-8,813 92	-391,321 28	RI2	0 03580117	-14,325 31	-315 55	-14,009 76
398101 TINA 2H-23X GARVIN, OK 0 03580117	07/17	O BBLS	-10	45 299	-443 93 TAX	-9 78	-434 15	R12	0 03580117	-15 91	-0 35	-15 58
398101 TINA 2H-23X GARVIN, OK 0 03580117	07/17	O BBLS	8,843	45 248	400,135 20 TAX	8,813 92	391,321 28	RI2	0 03580117 0 03580117	14,325 31	315 55	14,009 76
398101 TINA 2H-23X GARVIN, OK 0 03580117	07/17	o BBLS	10	45 299	443 93 TAX	9 78	434 15	R12	0 03580117 0 03580117	15 91	0 35	15 56

¢٢

Newfield Mid-Continent 4 Waterway Square Place Suite 100 The Woodlands Texas 77380 Owner Relations 281-210-3348 866-415-4470 toll free owner-relations@newfield.com Call Center Hours M-Th 8 00AM CST - 3 30PM CST F 8 00AM CST - 12 00PM CST

MARY & JAMES HARRISON FOUNDATION						
Owner Number	118340 - 1					
Check Number	1892075					
Remit Number	2042666					
Date	06/29/18					
	Page 37 of 86					

Lease Number Lease Name County, State Entitled Interest	Prod Date mm/yy	Product U D M Factor	MKT Volume	Price	MKT Gross Ded Code	Deducts	MKT Net	Туре	Payment Decumal	Owner Gross	Owner Deduct	Owner Net
398101	08/17	G	-72,960	2 846	-207,620 07	NFXMC MKT	137,965.67	   RI2	0 03580117	-7,433 04		-7,318 21
TINA 2H-23X GARVIN, OK 0 03580117 398101	08/17	MCF 1 0197 G	72,960	2 846	MCM MFL MGT MKTG OKERRF OKEXCS OKMARG OKPROD 207,620 07	-26, 153 97 -28, 650 29 -7, 162 98 -5, 190 50 0 00 -145 65 -138 37 -10 96 -2, 913 06 NFXMC MKT	137,965 36		0 00000000 0 0000000 0 0000000 0 0000000	7,433 05	0 00 0 00 0 00 0 00 -5 20 -4 95 -0 38 -104 30	7.318 22
TINA 2H-23X GARVIN, OK 0 03580117		MCF 1 0197			Micm MFL MGT MKTG MTT OKERRF OKEXCS OKMARG OKPROD	26,153,97 28,650,29 7,162,98 5,190,50 0,00 145,65 138,37 10,96 2,913,06			0 00000000 0 00000000 0 00000000 0 000000		0 00 0 00 0 00 0 00 5 20 4 95 0 38 104 30	
398101 TINA 2H-23X GARVIN, OK 0 03580117	08/17	N GAL	-582,719	0 423	-246,357 63 MKTG MPROC	-6,158 94 -33,635 03	-202,738 51	RI2	0 03580117 0 03580117 0 00000000 0 00000000	-8,819 90	0.00	-8,652 75
398101 TINA 2H-23X	08/17	N GAL	582,719	D 423	OKERRF OKEXCS OKPROD 246,357 63	-212 72 -202 09 -4,254 45 NFXMC MKT	202,738 14	RI2	0 03580117 0 03580117 0 03580117 0 03580117	8,819 90	-7 62 -7 22 -152 31	8,652 75
GARVIN, OK 0 03580117 398101 TINA 2H-23X GARVIN, OK	08/17	O BBLS	-7,364	46 662	MKTG MPROC OKERRF OKEXCS OKPROD -343,599 76 TAX	6,158 94 33,635 03 212 72 202 09 4,254 45 -7,567 79	-336,031 97	RI2	0 00000000 0 00000000 0 03580117 0 03580117 0 03580117 0 03580117 0 03580117	-12,301 28	0 00 0 00 7 62 7 22 152 31	-12,030 36
0 03580117 398101 TINA 2H-23X GARVIN, OK 0 03580117	08/17	o BBLS	-3	46 709	-117 24 TAX	-2 58	-114 66	RI2	0 03560117 0 03580117	-4 20	-0 09	-4 11
398101 TINA 2H-23X GARVIN, OK 0 03580117	08/17	o BBLS	7,364	46 662	343,599 76 TAX	7,567 79	336,031 97	RI2	0 03580117 0 03580117	12,301 28	270 92	12,030 36
398101 TINA 2H-23X GARVIN, OK 0 03580117	08/17	o BBLS	3	46 709	117 24. TAX	2 58	114 66	RI2	0 03580117 0 03580117	4 20	0.09	4 11
398101 TINA 2H-23X GARVIN, OK 0 03580117	09/17	G MCF 3 0145	-69,907	3 006	-210,119 85 MCM MET MKTG MKTG OKERRF OKERCS OKEXCS	NFXMC MKT -24,683 54 -29,275 77 -6,752 91 -5,253 00 0 00 -149 41 -141 94 -10 50	-141,584 58		0 03580117 0 00000000 0 00000000 0 00000000 0 000000	-7,522 52	0 00 0 00 0 00 0 00 -5 35 -5 06 -0 37	-7,404 75
398101 TINA 2H-23X GARVIN, OK 0 03580117		G MCF 1 0145	69,907	3 006	OKPROD 210,119 85 MCM MFL MGT MKTG MKTG OKERRF OKERKS OKMARG	-2,988 15 NFXMC MKT 24,683 54 29,275 77 6,752 91 5,253 00 0 00 149 41 141 94 10 50	141,584 27	RI2	0 03580117 0 03580117 0 00000000 0 00000000 0 00000000 0 000000	7,522 52	-106 99 0 00 0 00 0 00 0 00 0 00 5 35 5 06	7,404 75
398101 FINA 2H-23X 3ARVIN, OK 0 03580117	09/17	N GAL	-538,954	0 475	OKPROD	2,988 15 NFXMC MKT -6,404 68 -37,778 45 -218 41 -207 49 -4,368 17	-208,087 66	ŘI2	0 03580117 0 03580117 0 03580117 0 00000000 0 00000000 0 03580117 0 03580117 0 03580117	-9,171 79	0 37 106 99 0 00 -7 82 -7 44 -158 38	-9,000 15

Newfield Mid-Continent 4 Waterway Square Place Suite 100 The Woodlands Texas 77380 Owner Relations 281-210-3348 866-415-4470 toll free owner-relations@newfield.com Call Center Hours M-Th 8 00AM CST - 3 30PM CST F 8 00AM CST - 12 00PM CST

MARY & JAMES HARRISON FOUNDATION							
Owner Number	118340 - 1						
Check Number	1892075						
Remit Number	2042666						
Date	06/29/18						
	Page 38 of 86						

Lease Number			MKT Volume	Price	MKT Gross	Deducts	MKT Net	Туре		Owner Gross	Owner Deduct	Owner Net
Lease Name County, State Entitled Interest	Prod Date mm/yy	Product U O M Factor	-		Ded Code			.,,,-	Payment Decunal			
398101 TINA 2H-23X GARVIN, OK 0 03580117	09/17	N GAL	538,954	0 475	256,187 07 MKTG MPROC OKERRF OKEXCS OKPROD	NFXMC_MKT 6,404 68 37,778 45 218 41 207 49 4,368 17	206,087 28	RI2	0 03580117 0 00000000 0 00000000 0 03580117 0 03580117 0 03580117 0 03580117	9,171 79	0 00 0 00 7 82 7 44 156 38	9,000 15
398101 TINA 2H-23X GARVIN, OK 0 03580117	09/17	o BBLS	-0,313	48 528	-306,378 57 TAX	-6,747 11	-299,031 45	RI2	0.03560117	10,900 71	-241 55	410,727 10
398101 TINA 2H-23X GARVIN, OK 0 03580117	09/17	O BBLS	-4	48 580	-176 83 TAX	-3 89	-172 94	RI2	0 03580117	-6 33	-0 14	-6 19
398101 TINA 2H-23X GARVIN, OK 0 03580117	09/17	O BBLS	6,313	48 528	306,378 57 TAX	6,747 11	299,631 46	RI2	0 03580117 0 03580117	10,968 70	241 55	10,727 15
398101 TINA 2H-23X GARVIN, OK 0 03580117	09/17	o BBLS	4	48 580	176 83 TAX	3 89	172 94	RI2	0 03580117	6 33	0 14	6 19
398101 TINA 2H-23X	10/17	G MCF 1 0244	-56,148	2 922	-164,073 37 MCM	NFXMC MKT -20,969 96	-108,053 67	RI2	0 03580117	-5,874 04	0.00	-5,784 08
GARVIN, OK 0 03580117					MFL MGT MKTG MTT OKERRF OKEXCS OKMARG OKPROD	-23,286 97 -5,710 04 -4,101 83 0 00 -114 11 -108 40 -8 43 -2,282 13			0 0000000 0 0000000 0 00000000 0 0000000		000 000 000 -408 -388 -030 -8170	
398101 TINA 2H-23X GARVIN, OK 0 03580117	10/17	G MCF 1 0244	56,148	2 922	164,073 37 MCM MFL MKTG MKTG OKERRF OKEXCS OKMARG OKPROD	NFXMC MKT 20,969 96 23,286 97 5,710 04 4,101 83 0 000 114 11 108 40 8 43 2,282 13	108,053 43	RI2	0 03580117 0 00000000 0 00000000 0 00000000 0 000000	5,874 04	0 00 0 00 0 00 0 00 0 00 4 08 3 86 0 30 81 70	5,784 08
398101 TINA 2H-23X GARVIN, OK 0.03580117	10/17	N GAL	-484,533	0 516	-249,844 38 MKTG MPROC OKERRF OKEXCS	-6,246 11 -6,246 11 -32,862 60 -216 98 -206 13	-206,828 98	RI2	0 03580117 0 00000000 0 00000000 0 03580117 0 03580117	-8,944 72	0 00 0 00 -7 77 -7 38	-8,774 21
398101 TINA 2H-23X GARVIN, OK	10/17	N GAL	484,533	D 516	OKPROD 249,844 38 MKTG MPROC	-4,339 84 NFXMC MKT 6,246 11 32,862 60	206,828 61	<b>R</b> 12	0 03580117 0 03580117 0 03580117 0 00000000 0 00000000	8,944 73	-155 36 0 00 0 00	8,774 22
0 03580117 398101 TINA 2H-23X	10/17	O BBLS	-5,277	49 859	OKERRF OKEXCS OKPROD -263,116 D6	216 98 206 13 4,339 64 -5,793 87	-257,322 19	RI2	0 03580117 0 03580117 0 03580117 0 03580117 0 03580117	-9,419 86	777 738 15536	-9,212 44
GARVIN, OK 0 03580117 398101 TINA 2H-23X	10/17	o BBLS	l	49 900	-9 98		-9 76	RI2	0 03580117	-0 36		-0 35
GARVIN, OK 0 03580117 398101	10/17		5,277	49 859	TAX 263,116.06	-0 22	257,322 19	RI2	0 03580117	9,419 86	-0 01	9,212 44
TINA 2H-23X GARVIN, OK 0 03580117		BBLS			TAX	5,793 87			0 03580117		207 42	
398101 TINA 2H-23X GARVIN, OK D 03580117	10/17	O BBLS	0	49 900	9 98 TAX	0 22	9 76	RI2	0 03580117 0 03580117	0 36	0.01	0 35

Newfield Mid-Continent 4 Waterway Square Place Suite 100 The Woodlands Texas 77380 Owner Relations 281-210-3348 866-415-4470 toll free owner-relations@newfield.com Call Center Hours M-Th 8 00AM CST - 3 30PM CST F 8 00AM CST - 12 00PM CST

MARY & JAMES HARRISON FOUNDATION						
Owner Number	118340 - 1					
Check Number	1892075					
Remit Number	2042666					
Date	06/29/18					
	Page 39 of 86					

Lease Number	1		MKT Volume	Price	MKT Gross	Deducts		7				
Lease Name County, State Entitled Interest	Prod Date mm/y	UOM	inter volume		Ded Code	Lieducts	MKT Net	Тур	Payment Decimal	Owner Gross	Owner Deduct	Owner Net
398101 TINA 2H-23X	11/17	G MCF	-46,146	3 2 977	-137,368 96	NFXMC MKT	-95,272 20	   RI2	0 03580117	-4,917 99	ļ	4,838 81
GARVIN, OK 0 03580117 398101 TINA 2H-23X	11/17	G MCF	46,146	2 977	MCM MFL MGT MKTG OKERRF OKERCS OKMARG OKPROD 137,368 96	-15,520 91 -17,191 25 -4,209 28 -3,434 22 0 00 -100 45 -95 43 -8 93 -2,008 95 NFXMC MKT		RI2	0 00000000 0 00000000 0 00000000 0 000000		0 00 0 00 0 00 - 3 59 - 3 42 - 0 24 -71 93	4,838 81
GARVIN, OK 0 03580117		1 0642			MCM MFL MKTG MKTG OKERRF OKEXCS OKMARG OKPROD	15,520 91 17,191 25 4,209 29 3,434 22 0 00 100 45 95 43 6 93 2,008 95			0 00000000 0 00000000 0 00000000 0 000000		0 00 0 00 0 00 0 00 3 59 3 42 0 24 71 93	
398101 TINA 2H-23X	11/17	N GAL	-270,357	0 600	-162,108 18	NFXMC MKT	-131,355 11	RI2	0 03580117	-5,803 66	/195	-5,695 33
GARVIN, OK 0 03580117 398101 TiNA 2H-23X	11/17		270,357	0 600	MKTG MPROC OKERRF OKEXCS OKPROD 162,108 18	-4,052 70 -24,229 37 -137 88 -130 98 -2,757 58 NFXMC MKT	131,354 87	RI2	0 00000000 0 00000000 0 03580117 0 03580117 0 03580117 0 03580117	5,803 56	0 00 0 00 -4 92 -4 68 -98 73	5,695 33
GARVIN, OK 0 03580117 398101 TINA 2H-23X	11/17	O BBLS	-4,382	55 172	MKTG MPROC OKERRF OKEXCS OKPROD -241,781 12	4,052 70 24,229 37 137 88 130 98 2,757 58	-236,458 69	Riz	0 00000000 0 00000000 0 03580117 0 03580117 0 03580117 0 03580117	-8,656 09	0 00 0 00 4 92 4 68 98 73	-8,465 54
GARVIN, OK 0 03580117					TAX	-5,322.43			0 03580117	·	-190 55	
398101 T{NA 2H-23X GARVIN, OK 0 03580117	11/17	O BBLS	-18	55 222	-1,017 75 TAX	-22 40	-995 35	RI2	0 03580117 0 03580117	-36 42	-0 79	-35 63
398101 TINA 2H-23X GARVIN, OK 0 03580117	11/17	o BBLS	4,382	55 172	241,761 12 TAX	5,322 43	236,458 69	RI2	0 03580117 0 03580117	8,656 09	190 55	8,465 54
398101 TINA 2H-23X GARVIN, OK 0 03580117	11/17	o BBLS	18	55 222	1,017 75 TAX	22 40	995 35	RI2	0 03580117	36 42	 0 79	35 63
398101 TINA 2H-23X GARVIN, OK 0 03580117		O BBLS	-181	62 484	-11,325 85 TAX	-249 24	-11,076 61	RI2	0 03580117 0 03580117	-405 47	-8 92	-396 55
398101 TINA 2H-23X GARVIN, OK 0 03580117		0 BBLS	-3	62 533	-196 98 TAX	-4 33	-192 65	RI2	0 03580117 0 03580117	-7 05	-0 15	-6 90
398101 TINA 2H-23X GARVIN, OK 0 03580117		O BBLS	181	62 484	11,325 85 TAX	249 24	11,076 61	1	0 03580117 0 03580117	405 47	8 92	396 55
396101 TINA 2H-23X GARVIN, OK 0 03580117		O BBLS	3	62 533	196 98 TAX	4 33	192 65		0 03580117 0 03580117	7 05	0 15	6 90

Newfield Mid-Continent 4 Waterway Square Place Suite 100 The Woodlands Texas 77380 Owner Relations 281-210-3348 866-415-4470 toll free owner-relations@newfield.com Call Center Hours M-Th 8 00AM CST - 3 30PM CST F 8 00AM CST - 12 00PM CST

MARY & JAMES HARRISON FOUNDATION						
Owner Number	118340 - 1					
Check Number	1892075					
Remit Number	2042666					
Date	06/29/18					
	Page 40 of 86					

Lease Number Lease Name	Prod	Product	MKT Volume	Price	MKT Gross	Oeducts	MKT Net	Туре	Payment	Owner Gross	Owner Deduct	Owner Net
County, State	Date mm/yy	U O M Factor			Ded Code				Decimal			
Entitled Interest 398101	02/18	G	-12,942	2 993	-38,731 08	NFXMC MKT	-26,880 36	RI2	0 03580117	-1,386 63		-1,364 31
TINA 2H-23X GARVIN, OK 0 03580117 398101	02/18	MCF 1 0542	12,942	2 993	MCM MFL MGT MKTG OKERRF OKEXCS OKMARG OKPROD 38,731 08	-4,411 46 -4,785 04 -1,194 65 -968 26 0 00 -28 34 -26 92 -1 94 -566 80 NFXMC MKT	26,880 30		0 00000000 0 00000000 0 00000000 0 000000	1,386 63	0 00 0 00 0 00 0 00 - 1 00 - 0 94 - 0 94 - 20 31	1,364 31
TINA 2H-23X GARVIN, OK 0 03580117		MCF 1 0542			MCM MFL MKTG MKTG OKERRF OKERCS OKMARG OKPROD	4,411 46 4,785 04 1,194 65 968 28 0 00 28 34 26 92 1 94 566 80			0 00000000 0 00000000 0 00000000 0 000000		0 00 0 00 0 00 0 00 1 00 0 94 0 07 20 31	
398101 TINA 2H-23X	02/18	N GAL	-73,104	0 526	-38,479 50	NFXMC MKT	-29,603 07	RI2	0 03580117	-1,377 60		-1,353 16
GARVIN, OK 0 03580117 398101	02/18	N	73,104	0 526	MKTG MPROC OKERRF OKEXCS OKPROD 38,479 50	-961 99 -7,363 29 -31 12 -29 56 -622 32 NFXMC MKT	29,603 01	RI2	0 00000000 0 00000000 0 03580117 0 03580117 0 03580117 0 03580117		0 00 0 00 -1 10 -1 04 -22 30	1,353 16
TINA 2H-23X GARVIN, OK 0 03580117 398101	02/18	GAL	-1 132	61 143	MKTG MPROC OKERRF OKEXCS OKPROD -69,223 90	961 99 7,363 29 31 12 29 56 622 32	-67,700 47	R12	0 00000000 0 00000000 0 03580117 0 03580117 0 03580117 0 03580117		0 00 0 00 1 10 1 04 22 30	-2,423 74
TINA 2H-23X GARVIN, OK 0 03580117		BBLS			TAX	-1,523 43			0 03580117		-54 54	·
398101 TINA 2H-23X GARVIN, OK 0 03580117	02/18	O BBLS	-11	61 194	-670 07 . TAX	-14 75	-655 32	RI2	0 03580117 0 03580117	-24 00	-0 52	-23 48
398101 TINA 2H-23X GARVIN, OK 0 03580117	02/18	O BBLS	1,132	61 143	69,223 90 TAX	1,523 43	67,7 <b>00 4</b> 7	RI2	0 03580117 0 03580117	2,478 28	54 54	2,423 74
398101 TINA 2H-23X GARVIN, OK 0 03580117	02/18	O BBLS	11	61 194	670 07 TAX	14 75	655 32	RI2	0 03580117 0 03580117	24 00	0 52	23 48
398101	03/18	G	-33,950	2 268	-77,011 63	NFXMC MKT	-49,267 43	RI2	0.03580117	-2,757 10		-2,715 99
TINA 2H-23X GARVIN, OK 0 03580117		MCF 1 0642		2 769	MCM MFL MKTG OKERRF OKEXCS OKMARG OKPROD 77 011 63	-11,937 55 -9,760 48 -3,236 56 -1,925 29 0 00 -52 08 -49 47 -5 10 -1,041 54			C 00000000 0 00000000 0 00000000 0 000000	2 757 10	0 00 0 00 0 00 - 0 00 - 1 87 - 1 78 - 0 17 - 37 29	
398101 TINA 2H-23X GARVIN, OK 0 03580117	03/18	MCF 1 0642	33,950		77,011 63 MCM MFL MKTG MKTT OKERRF OKEXCS OKEXCS OKPROD	NFXMC MKT 11,937 55 9,760 48 3,236 56 1,925 29 0 00 52 08 49 47 5 10 1,041 54	49.267 31		0 03580117 0 00000000 0 00000000 0 00000000 0 000000	2,757 10	0 00 0 00 0 00 0 00 1 87 1 78 0 17 37 29	2,715 99
398101 TINA 2H-23X GARVIN, OK 0 03580117	03/18	N GAL	-206,034	0 527	-109,637 54 MKTG MPROC OKERRF OKEXCS OKPROD	NFXMC MKT -2,740 94 -16,935 71 -92 70 -88 07 -1,854 04	-88,301 74	RI2	0 03580117 0 00000000 0 00000000 0 03580117 0 03580117 0 03580117	-3,925 15	0 00 0 00 -3 32 -3 14 -66 37	-3,852 32

00074600621

.

Newfield Mid-Continent 4 Waterway Square Place Surle 100 The Woodlands Texas 77380 Owner Relations 281-210-3348 866-415-4470 toll free owner-relations@newfield.com Call Center Hours M-Th & 00AM CST - 3 30PM CST F & 00AM CST - 12 00PM CST

1

MARY & JAMES HARRISON FOUNDATION						
Owner Number	118340 - 1					
Check Number	1892075					
Remit Number	2042666					
Date	06/29/18					
	Page 41 of 86					

Lease Number	1-		MKT Valume	Price	MKT Gross	Deducts	ARCT SHA	T				
Lease Name County, State Entitled Interest	Prod Date mm/yy	Product U O M Factor		FILCE	Ded Code	. Declucits	MKT Net	Туре	Payment Decimal	Owner Gross	Owner Deduct	Owner Net
398101 TINA 2H-23X	03/18	N GAL	208,034	0 527	109,637 54	NFXMC MKT	88,301 58	RI2	0 03580117	3,925 15		3,852 32
GARVIN, OK 0 03580117 398101 TINA 2H-23X GARVIN, OK 0 03580117	03/18	O BBLS	- 3,362	61 886	MKTG MPROC OKERRF OKEXCS OKPROD -208,080 03 TAX	2,740 94 16,935 71 92 70 88 07 1,854 04 -4,579 12	-203,500 91	RI2	0 00000000 0 00000000 0 03580117 0 03580117 0 03580117 0 03580117 0 03580117	-7,449 52	0 00 0 00 3 32 3 14 66 37 -163 95	-7,285 57
396101 TINA 2H-23X GARVIN, OK D 03580117	03/18	O BBLS	-11	61 936	-670 77 TAX	-14 76	-656 01	RI2	0 03580117 0 03580117	-24 01	-0 52	-23 49
398101 TINA 2H-23X GARVIN, OK 0 03580117	03/18	O BBLS	3,362	61 886	208,080 03 TAX	4,579 12	203,500 91	RI2	0 03580117 0 03580117	7,449 52	163 95	7,285 57
398101 TINA 2H-23X GARVIN, OK 0 03580117	03/18́	o BBLS	11	61 936	670 77 TAX	14 76	656 01	RI2	0 03580117 0 03580117	24 01	0 52	23 49
398101 TINA 2H-23X	04/18	G MCF	36,832	2 016	74,240 60	NEXMC MRT	44,365 78	Rİ2	0 03580117	2,657 91		2,620 80
GARVIN, OK 0 03580117 398101	04/18	1 0196			MCM MFL MKTG MTT OKERRF OKEXCS OKMARG OKPROD	13,480 77 10,094 05 3,660 97 1,856 02 0 00 47 00 47 00 44 65 5 53 940 10			6 C0000000 0 C0000000 0 00000000 0 00000000		0 00 0 00 0 00 0 00 1 68 1 59 0 20 33 64	
TINA 2H-23X GARVIN, OK 0 03580117	04110	MCF 1 0196	36,832	2016	74,240.60 MCM MGT MKTG MKTG MKTG OKERRF OKEXCS OKMARG OKEXCS	NFXMC MKT 13,480 77 10,094 05 3,660 97 1,856 07 0 00 47 00 44 65 5 53 940 10	44,365 78	RI2	0 03580117 0 00000000 0 00000000 0 00000000 0 000000	2,657 91	0 00 0 00 0 00 0 00 1 68 1 59 0 20	2,620 80
398101 Tina 2H-23X GARVin, OK 0 03580117		G MCF 1 0196	-36,832	2 016	-74,240 60 MCM MFL MKTG MKTG OKERRF OKEXCS OKMARG	NFXMC MKT -13,480 77 -10,094 05 -3,680 97 -1,858 02 0 00 -47 00 -44 65 -5 53	-44,365.78	RI2	0 03580117 0 03580117 0 00000000 0 00000000 0 00000000 0 000000	-2,657 91	33.64 0.00 0.00 0.00 0.00 -1.68 -1.59 -0.20	-2,620 80
398101 TINA 2H-23X GARVIN, OK 0 03580117	04/18	N GAL	285,134 	0 466	OKPROD 132,742 22 MKTG MPROC	-940 10 NFXMC MKT 3,318 56 20,545 91	106,869 86	RI2	0 03580117 0 03580117 0 00000000 0 00000000	4,752 32	-33 64 0 00 0 00	4,664 16
398101 TINA 2H-23X GARVIN, OK	04/18	N GAL	-285,134	0 466	OKERRF OKEXCS OKPROD -132,742 22	112 20 106 59 2,243 93 NFXMC MKT	106,869 86	RI2	0 03580117 0 03580117 0 03580117 0 03580117	-4,752 32	4 01 3 81 80 34	-4,664 16
0 03580117 398101 TINA 2H-23X	04/18	N GAL	285,134	0 466	MKTG MPROC OKERRF OKEXCS OKPROD 132,742 22	3,318 56 -20,545 91 -112 20 -106 59 -2,243 93 NFXMC MKT	106,869 66		0 0000000 0 0000000 0 03580117 0 03580117 0 03580117 0 03580117	4,752 32	0 00 0 00 -4 01 -3 81 -80 34	4,664 16
GARVIN, OK 0 03580117 398101 TINA 2H-23X	04/18	o B8LS	2,776	65 303	MKTG MPROC OKERRF OKEXCS OKPROD 181,284 87	3,318 56 20,545 91 112 20 106 59 2,243 93	177,295 95		0 00000000 0 00000000 0 03580117 0 03580117 0 03580117 0 03580117	6,490 20	0 00 0 00 4 01 3 81 80 34	6,347 38

Newfield Mid-Continent 4 Waterway Square Place Sute 100 The Woodlands Texas 77380 Owner Relations 281-210-3348 866-415-4470 toll free owner-relations@newfield com Call Center Hours M-Th 8 00AM CST - 3 30PM CST F 8 00AM CST - 12 00PM CST

MARY & JAMES HARRISON FOUNDATION						
Owner Number	118340 - 1					
Check Number	1892075					
Remit Number	2042666					
Date	06/29/18					
	Page 42 of 86					

Lease Number			MKT Volume	Price	MKT Gross	Deducts	MKT Net	Туре	Davis 1	Owner Gross	Owner Deduct	Owner Net
Lease Name County, State Entitled Interest	Prod Date mm/yy	Product U O M Factor			Ded Code				Payment Decimal			
398101 TINA 2H-23X GARVIN, OK 0 03580117	04/18	o BBL\$	2	65 356	135 94 TAX	2 99	132 95	RI2	0 03580117	4 85	0 10	4 75
398101 TINA 2H-23X GARVIN, OK 0 03560117	04/18	O BBLS	-2,776	65 303	-181,284 87 TAX	-3,988 92	-177,295 95	RI2	0 03580117	-6,490 20	-142 82	-6,347 38
398101 TINA 2H-23X GARVIN, OK 0 03580117	04/18	O BBL\$	-2	65 356	-135 94 TAX	-2 99	-132 95	RI2	0 03580117 0 03580117	-4 85	-0 10	-4 75
398101 TINA 2H-23X GARVIN, OK 0 03550117	04/18	o BBLS	2,776	65 303	181,284 87 TAX	3,968 92	177,295 95	RI2	0 03580117 0 03580117	6,490 19	142 82	6,347 37
398101 TINA 2H-23X GARVIN, OK 0 03580117	04/18	O BBLS	2	65 356	135 94 TAX	2 99	132 95	RI2	0 03580117 0 03580117	4 85	0 10	4 75
398103	05/17	G MCF	-25,602	3 197	-81,847 77	NEXMC MKT	-55,707 39	RI2	0 03628327	-2,969 71		-2,922 77
TINA 3H-23X GARVIN, OK 0 03628327 398103	05/17	1 0561 G	25,602	3 197	MCM MFL MGT MKTG OKERRF OKERRF OKEXCS OKMARG OKPROD 81,847 77	-9,576 03 -10,981 93 -2,520 01 -2,046 19 -2,046 19 0 00 -58 77 -55 83 -3 84 -1,175 40 NFXMC MKT	55,707 28	RI2	0 0000000 0 0000000 0 0000000 0 0000000 0 03000000 0 03628327 0 03628327 0 03628327 0 03628327 0 03628327	2,969 71	0 00 0 00 0 00 0 00 -2 13 -2 02 -0 14 -42 65	2,922 77
TINA 31-23X GARVIN, OK 0 03628328		MCF 1 0561			MCM MFL MGT MKTG OKERRF OKEXCS OKMARG OKPROD	9,576 03 10,981 93 2,520 01 2,046 19 0 00 56 77 55 83 3 84 1,175 40			0 0000000 0 0000000 0 0000000 0 0000000 0 000000		0 00 0 00 0 00 0 00 2 13 2 02 0 14 42 65	
398103 TINA 3H-23X GARVIN, OK 0 03628327	05/17	N GAL	-182,392	0 455	-83,070 19 MKTG MPROC OKERRF OKEXCS OKPROD	NFXMC MKT -2,076 75 -12,317 80 -70 75 -67 21 -1,415 05	-67,404 40		0 03628327 0 00000000 0 00000000 0 03628327 0 03628327 0 03628327	-3,014 05	0 00 0 00 -2 58 -2 46 -51 35	-2,957 66
398103 TINA 3H-23X GARVIN, OK 0 03628326	05/17	N GAL	182,392	0 455	83,070 19 MKTG MPROC OKERRF OKEXCS OKPROD	NFXMC MKT 2,076 75 12,317 80 70 75 67 21 1,415 05	67,404 28	RI2	0 03628326 0 00000000 0 00000000 0 03628326 0 03628326 0 03628326	3,014 05	0 00 0 00 2 58 2 46 51 35	2,957 66
398103 TINA 3H-23X GARVIN, OK 0 03628327	05/17	O BBLS	0	46 933	-21 12 TAX	-0 47	-20 65	RI2	0 03628327	-0 75	-0.01	-0 74
398103 TINA 3H-23X GARVIN, OK 0 03628327	05/17	BBLS	-5,514	46 874	-258,443 10 TAX	-5,692 12	-252,750 98	R12	0 03628327 0 03628327	-9,377 17	-206 53	-9,170 64
398103 TINA 3H-23X GARVIN, OK 0 03628326	05/17	O BBLS	0	46 933	21 12 TAX	0 47	20 65	RI2	0 03628326 0 03628326	0 75	0 01	0 74
398103 TINA 3H-23X GARVIN, OK 0 03628326	05/17	O BBLS	5,514	46 874	258,443 10 TAX	5,692 12	252,750 98	RI2	0 03628326	9,377 17	206 53	9,170 64

Newfield Mid-Continent 4 Waterway Square Place Suite 100 The Woodlands Texas 77380 Owner Relations 281-210-3348 865-415-4470 totl free owner-relations@newfield.com Call Center Hours M-Th 8 00AM CST - 3 30PM CST F 8 00AM CST - 12 00PM CST

MARY & JAMES HARRISON FOUNDATION						
Owner Number	118340 - 1					
Check Number	1892075					
Remit Number	2042666					
Date	06/29/18					
	Page 43 of 86					

Lease Number Lease Name County, State	Prod Date mm/yy	Product U O M Factor	MKT Volume	Price	MKT Gross Ded Code	Deducts	MKT Net	Туре	Payment Decimal	Owner Gross	Owner Deduct	Ówner Net
Entitled interest 398103	06/17		-115,992	3 277	-380,092 13	NFXMC MKT	-260,966 70	EI2	0 03628327	-13,790 98		42.574.45
TINA 3H-23X GARVIN, OK 0 03628327 398103 TINA 3H-23X	08/17	MCF 1 0514 G MCF	115,992		MCM MFL MGT MKTG MTT OKERRF OKERRF OKERRF OKERRF OKERRF OKERRF OKERRF OKERRF OKERRF OKERRF OKERRF OKERRF OKERRF OKERRF OKERF OKERF OKERF OKERF OKERF OKERF OKERF OKERF OKERF OKERF OKERF OKERF OKERF OKERF OKERF OKERF OKERF OKERF OKERF OKERF OKERF OKERF OKERF OKERF OKERF OKERF OKERF OKERF OKERF OKERF OKERF OKERF OKERF OKERF OKERF OKERF OKERF OKERF OKERF OKERF OKERF OKERF OKERF OKERF OKERF OKERF OKERF OKERF OKERF OKERF OKERF OKERF OKERF OKERF OKERF OKERF OKERF OKERF OKERF OKERF OKERF OKERF OKERF OKERF OKERF OKERF OKERF OKERF OKERF OKERF OKERF OKERF OKERF OKERF OKERF OKERF OKERF OKERF OKERF OKERF OKERF OKERF OKERF OKERF OKERF OKERF OKERF OKERF OKERF OKERF OKERF OKERF OKERF OKERF OKERF OKERF OKERF OKERF OKERF OKERF OKERF OKERF OKERF OKERF OKERF OKERF OKERF OKERF OKERF OKERF OKERF OKERF OKERF OKERF OKERF OKERF OKERF OKERF OKERF OKERF OKERF OKERF OKERF OKERF OKERF OKERF OKERF OKERF OKERF OKERF OKERF OKERF OKERF OKERF OKERF OKERF OKERF OKERF OKERF OKERF OKERF OKERF OKERF OKERF OKERF OKERF OKERF OKERF OKERF OKERF OKERF OKERF OKERF OKERF OKERF OKERF OKERF OKERF OKERF OKERF OKERF OKERF OKERF OKERF OKERF OKERF OKERF OKERF OKERF OKERF OKERF OKERF OKERF OKERF OKERF OKERF OKERF OKERF OKERF OKERF OKERF OKERF OKERF OKERF OKERF OKERF OKERF OKERF OKERF OKERF OKERF OKERF OKERF OKERF OKERF OKERF OKERF OKERF OKERF OKERF OKERF OKERF OKERF OKERF OKERF OKERF OKERF OKERF OKERF OKERF OKERF OKERF OKERF OKERF OKERF OKERF OKERF OKERF OKERF OKERF OKERF OKERF OKERF OKERF OKERF OKERF OKERF OKERF OKERF OKERF OKERF OKERF OKERF OKERF OKERF OKERF OKERF OKERF OKERF OKERF OKERF OKERF OKERF OKERF OKERF OKERF OKERF OKERF OKERF OKERF OKERF OKERF OKERF OKERF OKERF OKERF OKERF OKERF OKERF OKERF OKERF OKERF OKERF OKERF OKERF OKERF OKERF OKERF OKERF OKERF OKERF OKERF OKERF OKERF OKERF OKERF OKERF OKERF OKERF OKERF OKERF OKERF OKERF OKERF OKERF OKERF OKERF OKERF OKERF OKERF OKERF OKERF OKERF OKERF OKERF OKERF OKERF OKERF OKERF OKERF OKERF OKERF OKERF OKERF OKERF OKERF OKERF OKERF OKERF OKERF OKERF OKERF OKERF OKERF OKERF OKERF OKERF OKERF OKERF OKERF OKERF O	-42,883 22 -50,685 21 -11,285 06 -9,502 30 0 00 -275 24 -261 48 -17 42 -5,504 77 NFXMC MKT			0 03628327 0 00000000 0 00000000 0 00000000 0 00000000	-13,790 98	0 00 0 00 0 00 0 00 -9 97 -9 47 -0 62 -199 74	-13,571 18 13,571 18
GARVIN, OK 0 03628326 398103	06/17	1 0514	-813,685	0 403	MCM MFL MGT MKTG OKERRF OKEXCS OKMARG OKPROD -327,592 20	42,883 22 50,685 21 11,285 06 9,502 30 0 00 275 24 261 48 17 42 5,504 77 NFXMC MKT	-259,372 36	RI2	0 00000000 0 00000000 0 00000000 0 000000		0 00 0 00 0 00 0 00 0 00 9 97 9 47 0 62 199 74	
TINA 3H-23X GARVIN, OK 0 03628327		GAL	010,005		-527,592 20 MKTG MPROC OKERRF OKEXCS OKPROD	-8,189 81 -55,161 37 -272 43 -256 81 -5,448 62	-239,372 30	RIZ	0 03628327 0 00000000 0 00000000 0 03628327 0 03628327 0 03628327	-11,686 10	0 00 0 00 -9 87 -9 38 -197 69	-11,669 16
398103 TINA 3H-23X GARVIN, OK 0 03628326	06/17	N GAL	813,685	0 403	327,592 20 MKTG MPROC OKERRF OKEXCS	NFXMC MKT 8,189 81 55,161 37 272 43 258 81	259,371 91	ŘI2	0 03628326 0 00000000 0 00000000 0 03628326 0 03628326	11,866 10	0 00 0 00 9 87 9 36	11,669 16
398103 TINA 3H-23X GARVIN, OK 0 03628327	06/17	O BBLS	-19,696	43 626	OXPROD -859,285 97 TAX	5,446 62	-840,355 71	RI2	0 03628326 0 03628327 0 03628327	-31,177 69	197 <u>69</u> -686 85	-30,490 84
398103 TINA 3H-23X GARVIN, OK 0 03628327	06/17	o BBLS	-23	43 676	-989 70. TAX	-21 80	-967 90	RI2	0 03628327 0 03628327	-35 91	-0 78	-35 13
398103 TINA 3H-23X GARVIN, OK 0 03628326	06/17	O BBLS	19,696	43 626	859,285 97 TAX	18,930 26	840,355 71	RI2	0 03628326 0 03628326	31,177 69	686 85	30,490 84
398103 TINA 3H-23X GARVIN, OK 0 03628326	06/17	O BBLS	23	43 676	989 70 TAX	21 80	967 90	RI2	0 03628326 0 03628326	35 91	0 78	35 13
398103 Tina 34-23X Garvin, OK 0 03628327	07/17	G MCF 1 0577	-108,629	3 105	-337,286 99 MCM MFL MGT MKTG MKTG OKERCF OKERCF OKMARG	NFXMC MKT -36,950 00 -43,013 11 -10,100 51 -6,432 17 0 00 -247 22 -234 86 -16 31	-234,492 41	RI2	0 03626327 0 00000000 0 00000000 0 00000000 0 00000000	-12,237 88	0 00 0 00 0 00 0 00 - 8 96 - 8 53 - 0 58	-12,040 42
398103 TINA 3H-23X GARVIN, OK 0 03628326	07/17	G MCF 1 0577	108,629	3 105	OKPROD 337,288 99 MCM MFL MGT MKTG MTT OKERRF OKEXCS OKMARG	-4,944 47 NFXMC MKT 36,950 00 43,013 11 10,100 51 8,432 17 0 00 247 22 234 86 16 31	234,491 95	RI2	0 03626327 0 03628326 0 00000000 0 00000000 0 00000000 0 000000	12,237 87	-179 39 0 00 0 00 0 00 0 00 0 00 8 96 8 53 0 58	12,040 41
398103 TINA 3H-23X GARVIN, OK 0 03628327		N GAL	-672,652	0 428	OKPROD -287,738 74 MKTG MPROC OKERRF OKEXCS OKPROD	4,944 47 NFXMC MKT -7,193 47 -49,371 30 -238 37 -226 45 -4,767 35	-226,917 81		0 03628326 0 03628327 0 00000000 0 00000000 0 03628327 0 03628327 0 03628327	-10,440 10	0 00 0 00 0 00 -8 65 -8 22 -172 97	-10,250 26

Newfield Mid-Continent 4 Waterway Square Place Suite 100 The Woodlands Texas 77380 Owner Relations 281-210-3348 : 866-415-4470 toll free owner-relations@newfield.com Call Center Hours M-Th 8 00AM CST - 3 30PM CST F 8 00AM CST - 12 00PM CST

MARY & JAMES HARRISON FOUNDATION						
Owner Number	118340 - 1					
Check Number	1892075					
Remit Number	2042666					
Date	06/29/18					
	Page 44 of 86					

Lease Number			MKT Volume	Price	MKT Gross	Deducts	MKT Net	Туре		Owner Gross	Owner Deduct	Owner Net
Lease Name	Prod Date	Product UOM							Payment Decimal			
County, State Entitled Interest	mm/yy	Factor			Ded Code							
398103	07/17	N	672,652	0 428	287,738 74	NFXMC MKT	226,917 41	RI2	0 03628326	10,440 11	1	10,250 27
TINA 3H-23X GARVIN, OK 0 03628326	07/17	ĞAL	-13,700		MKTG MPROC OKERRF OKEXCS OKPROD -619,908 97	7,193 47 49,371 30 238 37 226 45 4,767 35	-606,254 02	-	0 00000000 0 00000000 0 03628326 0 03628326 0 03628326 0 03628327	-22,492 31	0 00 0 00 8 65 8 22 172 97	-21,996 86
398103 TINA 3H-23X GARVIN, OK 0 03628327	0////	BBLS	-13,700	40 246	TAX .	-13,654 95	-000,234 02	rtiz.	0 03628327	, , , , , , , , , , , , , , , , , , , ,	-495 45	-21,880.00
398103 TINA 3H-23X GARVIN, OK 0 03628327	07/17	O BBLS	-9	45 299	-419 92 TAX	-9 25	-410 67	RI2	0 03628327 0 03628327	-15 26	-0 33	-14 93
398103 TINA 3H-23X GARVIN, OK	07/17	O BBLS	13,700	45 248	619,908 97 TAX	13,654 95	606,254 02	RIZ	0 03628326 0 03628326	22,492 30	495 45	21,996 85
0 03628326 398103	07/17	o	9	45 299	419 92		410 67	RI2	0 03628326	. 15 26		14 93
TINA 3H-23X GARVIN, OK 0 03628326	0,717	BBLS	. •	40 200	TAX	9 25	410 01		0 03628326		0 33	
398103 TINA 3H-23X	08/17	G MCF	-92,550	2 845	-263,312 29	NFXMC MKT	-175,255 58	R12	0 03628327	-9,553 82		-9,406 00
GARVIN, OK 0 03628327		1 0201			MCM MFL MKTG MKTG OKERRF OKERCS OKMARG OKPROD	-33,044 00 -36,197 95 -9,050 01 -6,582 81 0 00 -185 02 -185 02 -13 90 -3,700 41			0 00000000 0 00000000 0 00000000 0 000000		0 00 0 08 0 00 0 00 -6 71 -6 36 -0 49 -134 26	
398103 TINA 3H-23X GARVIN, OK 0.03628326	08/17	G MCF 1 0201	92,550	2 845	263,312 29 MCM MFL MKTG MKTG OKERRF OKEXCS OKMARG OKMARG	NFXMC MKT 33,D44 00 36,197 95 9,050 01 8,582 81 0 00 185 02 175 77 13 90	175,255 21	RI2	0 03628326 0 00000000 0 00000000 0 00000000 0 000000	9,553 83	0 00 0 00 0 00 0 00 0 00 6 71 6 36 0 49	9,406 01
398103 TINA 3H-23X GARVIN, OK 0 03628327	08/17	N GAL	-736,005	0 414	OKPROD -304,704 98 MKTG MPROC OKERRF OKEXCS	3,700 41 NFXMC MKT -7,617 62 -42,495 87 -262 21 -249 10	-249,869 56	RI2	0 03628326 0 03628327 0 00000000 0 00000000 0 03628327 0 03628327	-11,055 70	134 26 0 00 0 00 -9 50 -9 03	-10,846 89
398103	08/17	N	736,005	0 414	OKPROD 304,704 98	-5,244 18 NFXMC MKT	249,869 13	R12	0 03628327 0 03628326	11,055 70	-190 28	10,846 89
TINA 3H-23X GARVIN, OK 0 03626326 396103	08/17	GAL	-11,184	46 662	MKTG MPROC OKERRF OKEXCS OKPROD -521,848 05	7,617 62 42,495 87 262 21 249 10 5,244 18	-510,354 34	R 2	0 00000000 0 00000000 0 03628326 0 03628326 0 03628326 0 03628327	-18,934 35	0 00 0 00 9 50 9 03 190 28	-18,517 32
590103 TINA 3H-23X GARVIN, OK 0 03628327	00/17	BBLS	- 11,104	40 002	-321,048.05 TAX	-11,493 71	-310,334 34	NIZ.	0 03628327		-417 03	*10,017 02
398103 TINA 3H-23X GARVIN, OK 0 03628327	08/17	O BBLS	-2	46 712	-113 51 TAX	-2 50	-111 01	R 2	0 03628327 0 03628327	-4 12	×0 09	-4 03
398103 TINA 3H-23X GARVIN, OK 0 03628326	08/17	O BBLS	11,184	46 662	521,848 05 TAX	11,493 71	510,354 34	RI2	0 03628326 0 03628326	18,934 35	417 03	18,517 32
398103 TINA 3H-23X GARVIN, OK 0 03628326	08/17	O BBLS	2	46 712	113 51 TAX	2 50	111 01	RI2	0 03628326	4 12	0.09	4 03

00074600623

28

Newfield Mid-Continent 4 Waterway Square Place Suite 100 The Woodlands Texas 77380 Owner Relations 281-210-3348 866-415-4470 toll free owner-relations@newfield.com Call Center Hours M-Th & 00AM CST - 3 30PM CST F 8 00AM CST - 12 00PM CST

	Page 45 of 86
Date	06/29/18
Remit Number	2042666
Check Number	1892075
Owner Number	118340 - 1
MARY & JAMES HARRIS	SON FOUNDATION

Lease Number Lease Name County, State Entitled Interest	Prod Date mm/y)	UOM	MKT Volume	Рпсе	MKT Gross Ded Code	Oeducts	MKT Net	Туре	Payment Decimal	Owner Gross	Owner Deduct	Owner Net
398103	09/17	G	-93,299	3 022	-281,977 04	NFXMC MKT	-158,924 68	RI2	0 03628327	-10,231.06	<u> </u>	-10,071 74
TINA 3H-23X GARVIN, OK 0 03828327 398103 TINA 3H-23X	09/17	MCF	93,299	3 022	MCM MFL MGT MKTG MTT OKERRF OKERRS OKMARG OKPROD 281,977 04	-33,575 85 -39,806 85 -9,185 67 -7,049 43 0 00 -199 41 -189 44 -14 01 -3,983 17 NFXMC MKT			0 00000000 0 00000000 0 00000000 0 000000	10,231 05	0 00 0 00 0 00 0 00 -7 24 -6 88 -0 49 -144 71	10,071 73
GARVIN, OK 0 03628326 398103	09/17	1 0244			MCM MFL MKTG MKTG OKERRF OKEXCS OKMARG OKPROD	33,575 85 39,803 85 9,185 87 7,049 43 0) 00 199 41 189 44 14 01 3,988 17			0 00000000 0 00000000 0 00000000 0 000000		0 00 0 00 0 00 0 00 0 00 7 24 6 88 0 49 144 71	
TINA 3H-23X GARVIN, OK 0 03628327	09/17	GAL	-757,439	D 486	-353,176 71 MKTG MPROC ;	-8,829 42 -51,388 23	-267,532 78	RI2	0 03628327 0 00000000 0 00000000	-12,814 40	0.00	-12,574 07
398103 TINA 3H-23X	09/17	N GAL	757,439	0 466	OKERRF OKEXCS OKPROD 353, 176 71	-301 79 -286 70 -6,035 77 NFXMC MKT	287,532 29	ŘI2	0 03628327 0 03628327 0 03628327 0 03628327 0 03628326	12,814 39	-10 94 -10 39 -219 00	12,574 06
GARVIN, OX 0 03628326 398103 TINA 3H-23X	09/17	O BBLS	-9,070	48 528	MKTG MPROC OKERRF OKEXCS OKPROD -440,158 96	8,829 42 51,388 23 301 79 286 70 6,035 77	-430,465 73	RI2	0 00000000 0 00000000 0 03628326 0 03628326 0 03628326 0 03628327	-15,970 42	0 00 0 00 10 94 10 39 219 00	-15,618 71
GARVIN, OK 0 03628327		5520			TAX	-9,693 23			0 03628327		-351 71	
398103 TINA 3H-23X GARVIN, OK 0 03628327	09/17	O BBLS	-4	48 579	-172 94 TAX	-3 81	-169 13	RI2	0 03628327 0 03628327	-6 27	-0 14	-6 13
398103 TINA 3H-23X GARVIN, OK 0 03628326	09/17	o BBLS	9,070	48 528	440,158 96 ⊺AX	9,693 23	430,465 73	RI2	0 03628326 0 03628326	15,970 41	351 71	15,618 70
396103 TINA 3H-23X GARVIN, OK 0 03628326	09/17	o BBLS	4	48 579	172 94 TAX	3 81	169 13	RI2	0 03628326 0 03628326	6 27	0 14	6 13
398103 TINA 3H-23X GARVIN, OK	10/17	G MCF 1 0244	-80,082	2 899	-232,134 72 MCM	NEXMC MKT	-155,421 76	[		-8,422 59		-8,291 52
0 03628327 396103	10/17		80,082	2 899	MGT MFL MGT MKTG MTT OKERRF OKEXCS OKMARG OKPROD 232,134 72	-28,573 27 -31,730 38 -7,760 40 -5,803 37 0 000 -164 05 -155 85 -12 03 -3,281 01	100 00-		0 00000000 0 00000000 0 00000000 0 00000000		0 00 0 00 0 00 0 00 -5 95 -5 65 -0 42 -119 05	:
TINA 3H-23X GARVIN, OK 0 03628326		MCF 1 0244	60,082	2 039	232,134 72 MCM MFL MKTG MTT OKERRF OKEXCS OKMARG	NFXMC MKT 28,573 27 31,730 38 7,780 40 5,803 37 0 00 164 05 155 85 12 03	155,421 44		0 03628326 0 0000000 0 0000000 0 0000000 0 0000000 0 0000000 0 03628326 0 03628326	8.422 59	0 00 0 00 0 00 0 00 5 95 5 65 0 42	8,291 52
398103 TINA 3H-23X GARVIN, OK 0 03628327	10/17	N GAL	-627,527	0 490	OKPROD -307,494.00 MKTG	3,281 01 NFXMC MKT -7,687 35	-250,305 10	ŘI2	0 03628326 0 03628327 0 00000000	-11,156 90	1 19 05 0 00	-10,947 71
					MPROC OKERRF OKEXCS OKPROD	-44,777 95 -262 72 -249 58 -5,254 32			0 0000000 0 03628327 0 03628327 0 03628327		0 00 -9 51 -9 04 -190 64	

Newfield Mid-Continent 4 Waterway Square Place Suite 100 The Woodlands Texas 77380 Owner Relations 865-415-4470 toll free owner-relations@newfield.com Call Center Hours M-Th 8 00AM CST - 3 30PM CST F 8 00AM CST - 12 00PM CST

MARY & JAMES HARRIS	ON FOUNDATION
Owner Number	118340 - 1
Check Number	1892075
Remit Number	2042666
Date	06/29/18
	Page 46 of 86

Lease Number	Prod	Product	MKT Volume	Price	MKT Gross	Deducts	MKT Net	Туре	Payment	Owner Gross	Owner Deduct	Owner Net
Lease Name County, State	Date	UOM			Ded Code				Decimal			
Entitled Interest	mm/yy	Factor						L				
398103 TINA 3H-23X GARVIN, OK 0 03628326	10/17	N GAL	627,527	0 490	307,494 00 MKTG MPROC OKERRF OKEXCS OKPROD	NFXMC MKT 7,687 35 44,777 95 262 72 249 58 5,254 32	250,304 68	; RI2	0 03628326 0 0000000 0 00000000 0 03628326 0 03628326 0 03628326	11,156 89	0 00 0 00 9 51 9 04 190 64	10,947 70
398103 TINA 3H-23X GARVIN, OK D 03628327	10/17	0 BBLS	-7,103	49 859	-354,162.00 TAX	-7,798 72	-346,363 28	RI2	0 03628327	-12,850 13	-282 97	-12,567 16
398103 TINA 3H-23X GARVIN, OK 0 03628327	10/17	O 8BLS	0	49 909	-10 98 TAX	-0 24	-10 74	RI2	0 03628327 0 03628327	-0 39	-0 01	-0 38
398103 TINA 3H-23X GARVIN, OK 0 03628326	10/17	O BBLS	7,103	49 859	354,162.00 TAX	7,798 72	346,363 28	RI2	0 03628326 0 03628326	12,850 12	282 97	12,567 15
398103 TINA 3H-23X GARVIN, OK 0 03628326	10/17	o BBLS	0	49 909	10 98 TAX	0 24	10 74	RI2	0 03628326 0 03628326	0 39	0 01	0 38
398103 TINA 3H-23X GARVIN, OK 0 03628327	11/17	G MCF 1 0642	-58,070	2 978	-172,926 92 MCM MFL	NFXMC MKT -19,539 38 -21,642 17	-119,925 45	RI2	0 03628327	-6,274 35	0.00	-6,173 35
					MGT MKTG MTT OKERRF OKERRS OKERCS OKMARG OKPROD	-5,299 10 -4,323 17 0 00 -126 45 -120 12 -8 72 -2,528 93			0 00000000 0 00000000 0 00000000 0 03628327 0 03628327 0 03628327 0 03628327		0 000 0 000 -4 57 -4 36 -0 31 -91 76	
398103 TINA 3H-23X GARVIN, OK 0 03628326	11/17	G MCF 1 0642	58,070	2 978	172,926 92 MCM MFL MKTG MKTG OKERRF OKEXCS OKMARG	19,539 38 21,642 17 5,299 10 4,323 17 0 00 126 45 120 12 8 72	119,925 21	RIZ	0 03628326 0 00000000 0 00000000 0 0000000 0 000000	6,274 35	0 00 0 00 0 00 0 00 4 57 4 36 0 31	6,173 35
398103 TINA 3H-23X GARVIN, OK 0 03626327	11/17	N GAL	-340,606	0 598	OKPROD -203,629 46 MKTG MPROC	2,528 93 NFXMC MKT 5,090 74 -30,502 49	-164,926 81	RI2	0 03628326 0 03628327 0 00000000 0 00000000	-7,388 34	91 76 0 00 0 00	-7,250 48
398103 TINA 3H-23X	11/17	N GAL	340,606	0 598	OKERRF OKEXCS OKPROD 203,629 46	-173 13 -164 47 -3,462 54 NFXMC MKT	164,926 52	Ri2	0 03628327 0 03628327 0 03628327 0 03628326	7,388 34	-6 27 -5 96 -125 63	7,250 48
GARVIN, OK 0 03626326					MKTG MPROC OKERRF OKEXCS OKPROD	5,090 74 30,502 49 173 13 164 47 3,462 54			0 00000000 0 00000000 0 03628326 0 03628326 0 03628326		0 00 0 00 6 27 5 96 125 63	
398103 TINA 3H-23X GARVIN, OK 0 03628327	11/17	O BBLS	-5,662	55 172	-312,377 03 TAX	-6,876 49	-305,500 54	RI2	0 03628327	-11,334 07	-249 49	-11,084 58
398103 TINA 3H-23X GARVIN, OK 0 03628327	11/17	O BBLS	-16	55 222	-906 20 TAX	-19 95	-886 25	RI2	0 03628327 0 03628327	-32 89	-0 71	-32 18
398103 TINA 3H-23X GARVIN, OK 0 03628326	11/17	o BBLS	5,662	55 172	312,377 03 TAX	6,876 49	305,500 54	RI2	0 03628326	11,334 07	249 49	11,084 58
398103 TINA 3H-23X GARVIN, OK 0 03626326	11/17	O BBLS	16	55 222	906 20 TAX	19 95	886 25	RI2	0 03628326 0 03628326	32 89	Q 71	32 18

00074600624

.....

Newfield Mid-Continent 4 Waterway Square Place Suite 100 The Woodlands Texas 77380 Owner Relations 281-210-3348 865-415-4470 toll free owner-relations@newfield.com Call Center Hours M-Th 8 00AM CST - 3 30PM CST F 8 00AM CST - 12 00PM CST

MARY & JAMES HARRISON FOUNDATIC							
Owner Number	118340 - 1						
Check Number	1892075						
Remit Number	2042666						
Date	06/29/18						
	Page 47 of 86						

Lease Number Lease Name County, State	Prod Date mm/y		MKT Volume	Price	MKT Gross Ded Code	Deducts	MKT N	et	Туре	Payment Decimal	Owner Gross	Owner Deduct	Owner Net
Entitled Interest 398103	01/18	G	-11,498	3 081	-35,421.00	NFXMC MKT	-24,49	7 23	RID	0 03628327	-1,285 19		100153
TINA 3H-23X GARVIN, OK 0 03628327 398103 TINA 3H-23X	01/18	MCF 1 0642 G MCF	11,498		MCM MFL MGT MKTG OKERRF OKEXCS: OKMARG OKPROD 35,421 00	-4,036 17 -4,462 56 -1,090 93 -885 53 0 00 -25 83 -24 54 -1 73 -516 83 NFXMC MKT	24,49			0 0000000 0 0000000 0 0000000 0 0000000 0 000000	1,285 19	0 00 0 00 0 00 0 00 - 0 00 - 0 92 - 0 87 - 0 06 - 18 75	-1,264 59 1,264 59
GARVIN, OK 0 03628326		1 0642			MCM MFL MKTG MKTG OKERRF OKERCS OKMARG OKPROD	4,036 17 4,462 56 1,090 93 885 53 0 00 25 83 24 54 1 73 516 63				0 0000000 0 0000000 0 0000000 0 0000000 0 000000	,	0 00 0 00 0 00 0 00 0 92 0 87 0 06 18 75	
398103 TINA 3H-23X GARVIN, OK 0 03628327	01/18	N GAL	-69,335	0 580	-40,232 36 MKTG	NFXMC MKT -1,005 81	-32,511	86	RI2	0 03628327	-1,459 76	0.00	-1,432 59
398103 TINA 3H-23X	01/18	N GAL	69,335	0 580	MPROC OKERRF OKEXCS OKPROD 40,232 36	-6,102 00 -34 13 -32 42 -682 61 NFXMC MKT	32,511	80	RI2	0 00000000 0 03628327 0 03628327 0 03628327 0 03628326	1,459 76	0 00 -1 23 -1 17 -24 77	1,432 59
GARVIN, OK 0 03628326 398103 TINA 3H-23X GARVIN, OK	01/18		-1,159	62 484	MKTG MPROC OKERRF OKEXCS OKPROD -72,406 48 TAX	1,005 81 6,102 00 34 13 32 42 682 61	-70,813	08	Ri2	0 00000000 0 00000000 0 03628326 0 03628326 0 03628326 0 03628327 0 03628327	-2,627 18	0 00 0 00 1 23 1 17 24 77 -57 80	-2,569 38
0 03628327 398103 TINA 3H-23X GARVIN, OK 0 03628327	01/18	O BBLS	-3	62 534	-202 б1 ТАХ	1 46	-198	15	RI2	0 03628327 0 03628327	-7 35	-0 16	-7 19
398103 TINA 3H-23X GARVIN, OK 0 D3628326	01/18	O BBLS	1,159	62 484	72,406 46 TAX	1,593 38	70,813	08	RI2	0 03628326 0 03628326	2,627 18	57 80	2,569 38
398103 TINA 3H-23X GARVIN, OK 0 03628326	01/18	o BBLS	3	62 534	202 61 TAX	4 48	198	15	RI2	0 03626326 0 03626326	7 35	0 16	7 19
398103 TINA 3H-23X GARVIN, OK 0 03628327	02/18	G MCF 1 0741	-31,826	3 057	-97,303 37 MCM MGT MKTG MKTG OKERRF OKEXCS OKMARG	NFXMC MKT -11,535 57 -12,514 63 -3,124 44 -2,432 58 0 00 -70 13 -66 62 -4 78	-66,482	.10		0 03628327 0 00000000 0 00000000 0 00000000 0 00000000	-3,530 48	0 00 0 00 0 00 0 00 -2 56 -2 43 -0 17	-3,474 43
398103 TINA 3H-23X GARVIN, OK 0 03628326		G MCF 1 0741	31,826	3 057	OKPROD 97,303 37 MCM MFL MKTG MKTG OKERRF OKERCS OKEXCS	-1,402 57 NFXMC MKT 11,535 57 12,514 63 3,124 44 2,432 58 0 00 70 13 66 82 4 78	66, <sup>4</sup> 81	96	RI2	0 03628327 0 03628326 0 00000000 0 00000000 0 00000000 0 000000	3,530 48	-50 89 0 00 0 00 0 00 2 56 2 43 0 17	3,474 43
398103 TINA 3H-23X GARVIN, OK 0 03628327	02/18	N GAL	-211,612	0 513	OKPROD -108,519 38 MKTG MPROC OKERRF OKERRF OKEXCS OKPROD	1,402 57 NFXMC MKT -2,712 98 -19,373 46 -89 15 -84 69 -1,782 92	-84,844	27 1	R12	0 03628326 0 03628327 0 00000000 0 00000000 0 03628327 0 03628327 0 03628327	-3,937 44	0 00 0 00 -3 24 -3 07 -64 70	-3,866 43

Newfield Mid-Continent 4 Waterway Square Place Suite 100 The Woodlands Texas 77380 Owner Relations 281-210-3348 866-415-4470 toll free owner-relations@newfield.com Call Center Hours M-Th 8 00AM CST - 3 30PM CST F 8 00AM CST - 12 00PM CST

MARY & JAMES HARRISON FOUNDATION								
Owner Number	118340 - 1							
Check Number	1892075							
Remit Number	2042666							
Date	06/29/18							
	Page 48 of 86							

Lease Number	Prod	Product	MKT Volume	Price	MKT Gross	Deducts	MKT Net	Туре	Payment	Owner Gross	Owner Deduct	Owner Net
Lease Name County, State Exiting Interest	Date mm/yy	U O M Factor			Ded Code				Decimal			
Entitled Interest 398103 TINA 3H-23X	02/18	N GAL	211,612	0 513	108,519 38	NFXMC MKT	84,844 12	RI2	0 03628326	3,937 44		3,866 43
GARVIN, OK 0 03628326 398103 TINA 3H-23X GARVIN, OK 0 03628327	02/18		-3,572	61 143	MKTG MPROC OKERRF OKEXCS OKPROD -218,395 02 TAX	2,712 98 19,373 46 89 15 84 69 1,782 92 -4,806 27	-213,588 75	RI2	0 00000000 0 00000000 0 03628326 0 03628326 0 03628327 0 03628327	-7,924 08	0 00 0 00 3 24 3 07 64 70 -174 39	-7,749 69
398103 TINA 3H-23X GARVIN, OK 0 03626327	02/18	O BBLS	.7	61 194	-444 27 TAX	-9 78	-434 49	RI2	0 03628327 0 03628327	-16 12	-0 34	-15 78
398103 TINA 3H-23X GARVIN, OK 0 03628326	02/18	O BBLS	3,572	61 143	218,395 02 TAX	4,806 27	213,588 75	RI2	0 03628326 0 03628326	7,924 08	174 39	7,749 69
398103 TINA 3H-23X GARVIN, OK 0 03628326	02/18	OBBLS	7	61 194	444 27 TAX	9 78	434 49	RI2	0 03628326	16 12	0 34	15 78
396103	03/18	G MCF	48,319	2 267	-109,556 69	NEXMC MKT	-70,396 09	RI2	0 03628327	-3,975 07		-3,915 53
TINA 3H-23X GARVIN, OK 0 03628327		1 0642	1		MCM MFL MGT MKTG MTT OKERRF	-16,829 61 -13,760 36 -4,562 91 -2,738 92 0 00 -74 40			0 00000000 0 00000000 0 00000000 0 000000		0 00 0 00 0 00 0 00 0 00 -2 71	
398103 TINA 3H-23X	03/18	G MCF	48,319	2 267	OKEXCS OKMARG OKPROD 109,556 69	-70 68 -7 26 -1,488 08 NFXMC MKT 16,829 61	70,395 94	RI2	0 03628327 0 03628327 0 03628327 0 03628326 0 03628326	3,975 07	-2 57 -0 26 -54 00 0 00	3,915 53
GARVIN, OK 0 03628328	03/18	1 0642	-288,262	0 520	MCM MFL MGT MKTG OKERRF OKEXCS OKMARG OKPROD -149,820 49	10,629 51 13,760 36 4,562 91 2,738 92 0 00 74 40 70 68 7 26 1,488 08 NFXMC MKT	-119,942 63		0 06000000 0 06000000 0 06000000 0 06000000 0 03628326 0 03628326 0 03628326 0 03628326	-5,435 97	0 000 0 000 0 000 2 711 2 57 0 26 54 00	-5,335 70
398103 TINA 3H-23X GARVIN, OK 0 03628327	0,5/16	GAL	-200,202	0.520	MKTG MPROC OKERRF OKEXCS OKPROD	-3,745 51 -23,876 08 -125 94 -119 65 -2,518 89	113,342.00	142	0 00000000 0 00000000 0 03628327 0 03628327 0 03628327	-5,403 51	0 00 0 00 -4 56 -4 33 -91 38	-0,000 10
398103 TINA 3H-23X GARVIN, OK D 03628326	03/18	N GAL	288,262	0 520	149,820 49 MKTG MPROC OKERRF OKEXCS		119,942 42	RI2	0 03628326 0 00000000 0 00000000 0 03628326 0 03628326	5,435 97	0 00 0 00 4 58 4 33	5,335 70
398103 TINA 3H-23X GARVIN, OK 0 03628327	03/18	O BBLS	-4,402	61 886	OKPROD -272,423 32 TAX	2,518 89 -5,995 10	-266,428 22	RI2	0 03628326	-9,884 40	91 38 -217 52	-9,666 88
398103 TINA 3H-23X GARVIN, OK 0 03628327	03/18	O BBLS	-8	61 936	-473 19 TAX	-10 41	-462 78	RI2	0 03628327 0 03628327	-17 17	-0 37	-16 80
398103 TINA 3H-23X GARVIN, OK 0 03628326	03/18	o BBLS	4,402	61 886	272,423 32 TAX	5,995 10	266,428 22	812	0 03628326 0 03628326	9,884 39	217 52	9,666 87
398103 TINA 3H-23X GARVIN, OK 0 03628326	03/18	O BBLS	8	61 936	473 19 TAX	10 41	462 78	R12	0 03628326 0 03628326	17 17	0 37	16 80

00074600625

\_

Newfield Mid-Continent 4 Waterway Square Place Surle 100 The Woodlands Texas 77380 Owner Relations 281-210-3348 866-415-4470 toll free owner-relations@newfield.com Call Center Hours M-Th 8 00AM CST - 3 30PM CST F 8 00AM CST - 12 00PM CST

MARY & JAMES HARRIS	ON FOUNDATION
Owner Number	118340 - 1
Check Number	1892075
Remit Number	2042666
Date	06/29/18
	Page 49 of 86

Lease Number			MKT Volume	Price	MKT Gross	Deducts	MKT Net	17.44				
Lease Name County, State Entitled Interest	Prod Date mm/y	U O M Factor			Ded Code	Dedacts	MIKLINE	Туре	Payment Decimal	Owner Gross	Owner Deduct	) Owner Net
398103 TINA 3H-23X	04/18	G MCF	43,544	2 012	87,628 38	NFXMC MKT	52,595 45	RI2	0 03628326	3,179 43		3,134 84
GARVIN, OK 0 03628326 398103 TINA 3H-23X	04/18	1 0192	43,544	2 012	MCM MFL MGT MKTG OKERRF OKEXCS OKMARG OKFROD 87,628 38	15,794 22 11,826 31 4,289 24 2,190 71 0 00 55 72 52 93 6 54 1,114 37 NFXMC MKT		RI2	0 00000000 0 00000000 0 00000000 0 000000	3,179 43	0 00 0 00 0 00 0 00 0 00 2 02 1 92 0 23 40 42	
GARVIN, OK 0 03628326		1 0192			MCM MFL MGT MKTG OKERRF OKERRF OKEXCS OKMARG	15,794 22 11,826 31 4,289 24 2,190 71 0 00 55 72 52 93 6 54	:		0 00000000 0 00000000 0 00000000 0 000000		0 00 0 00 0 00 0 00 0 00 2 02 1 92 0 23	
398103 TINA 3H-23X GARVIN, OK	04/18	G MCF 1 0192	-43,644	2 012	OKPROD -87,628 38 MCM :	1,114 37 NFXMC MKT -15,794 22	-52,595 45	RI2	0 03628326 0 03628326	-3,179 43	40 42	-3,134 84
0 03628326	04/18	N	330,016	0 463	MFL MFL MKTG MKTG OKERRF OKEXCS OKMARG OKPROD 152,811 32	-15,794 22 -11,826 31 -4,289 24 -2,190 71 0 00 -65 72 -52 93 -6 54 -1,114 37 NFXMC MKT	122,611 70	RI2	0 0000000 0 0000000 0 0000000 0 0000000 0 000000	5,544 49	0 00 0 00 0 00 0 00 -2 02 -1 92 -0 23 -40 42	E MILON
TINA 3H-23X GARVIN, OK 0 03628327		GAL			MKTG MPROC OKERRF OKEXCS	3,820 28 24,071 84 128 74 122 30	,,,,,,,,,,,,,,,,,,,,,,,,,,,,,,,,,,,,,,,	INIZ.	0 00000000 0 00000000 0 03628327 0 03628327	3,344 49	0 00 0 00 4 66 4 44	5,441 96
398103 TINA 3H-23X GARVIN, OK	04/18	N GAL	-330,016	0 463	OKPROD -152,811 32 MKTG	2,574 79 NFXMC MKT -3,820 28	-122,611 70	Ri2	0 03628327 0 03628327 0 00000000	-5,544 49	93 43 0 00	-5,441 96
0 03628327 398103 TINA 3H-23X GARVIN, OK 0 03628326	04/18	N GAL	330,016	O 463	MPROC OKERRF OKEXCS OKPROD 152,811 32 MKTG MPROC	-24,071 84 -128 74 -122 30 -2,574 79 NFXMC MKT 3,820 28 24,071 84	122,611 49	RI2	0 00000000 0 03628327 0 03628327 0 03628327 0 03628326 0 00000000	5,544 49	0 00 -4 66 -4 44 -93 43 0 00	5,443 96
398103 TINA 3H-23X GARVIN, OK 0 03628327	04/18	o BBLS	3,700	65 303	OKERRF OKEXCS OKPROD 241,627 83 TAX	24,071 64 128 74 122 30 2,574 79 5,316 68	236,311 15	RI2	0 0000000 0 03628326 0 03628326 0 03628326 0 03628327 0 03628327	8,767 05	0 00 4 56 4 44 93 43 192 90	8,574 15
398103 TINA 3H-23X GARVIN, OK 0 03628327	04/18	O BBLS	2	65 355	112 41 TAX	2 47	109 94	R12	0 03628327 0 03628327	4 07	e0 0	3 98
398103 TINA 3H-23X GARVIN, OK 0 03628327	04/18	O BBLS	-3,700	65 303	-241,627 83 TAX	-5,316 68	-236,311 15	RI2	0 03628327 0 03628327	-8,767 05	-192 90	-8,574 15
398103 TINA 3H-23X GARVIN, OK 0 03628327	04/18	0 8BLS	-2	65 355	-112 41 TAX	-2 47	-109 94		0 03628327 0 03628327	-4 07	-0.09	-3 98
398103 TINA 3H-23X GARVIN, OK 0 03628326	04/18	O 8BLS	3,700	65 303	241,627 83 TAX	6,316 68	236,311 15	- 1	0 03628326 0 03628326	8,767 06	192 90	8,574 16
398103 TINA 3H-23X GARVIN, OK 0 03628326	04/18	O BBLS	2	65 355	112 41 TAX	2 47	109 94		0 03628326 0 03628326	4 07	0.09	3 98

Newfield Mid-Continent 4 Waterway Square Place Suite 100 The Woodlands Texas 77380 Owner Relations 281-210-3348 866-415-4470 toll free owner-relations@newfield com Call Center Hours M-Th 8 00AM CST - 3 30PM CST F 8 00AM CST - 12 00PM CST

MARY & JAMES HARRISON FOUNDATION									
Owner Number	118340 - 1								
Check Number	1892075								
Remit Number	2042666								
Date	06/29/18								
	Page 50 of 86								

Lease Number	Prod	Product	MKT Volume	Price	MKT Gross	Deducts	MKT Net	Туре	Payment	Owner Gross	Owner Deduct	Owner Net
Lease Name	Date	UOM			Ded Code				Decimal			
County, State Entitled Interest	mm/yy	Factor			Del cole							
398105	05/17	G	-20,095	3 195	-64,211 45	NFXMC MKT	-43,762 34	RI2	0 03565360	-2,289 37		-2,253 16
TINA 4H-23X GARVIN, OK 0 03565360		MCF 1 0561			MCM MFL MGT MKTG MTT OKERRF	-7,488 97 -8,588 45 -1,970 78 -1,605 29 -0 00 -46 16			0 0000000 0 0000000 0 0000000 0 0000000 0 000000		0 00 0 00 0 00 0 00 0 00 -1 65	
398105 TINA 4H-23X	05/17	G MCF	20,095	3 195	OKEXCS OKMARG OKPROD 64,211 45	-43 86 -43 86 -3 02 -923 27 NFXMC MKT	43,762 24	RI2	0 03565360 0 03565360 0 03565360 0 03565360	2,289 36	-1 56 -0 10 -32 90	2,253 15
GARVIN, OK 0 03565360		1 0561			MCM MFL MGT MKTG MTT OKERRF OKERRF OKEXCS OKMARG	7,488 97 8,588 45 1,970 78 1,605 29 0 00 46 16 43 86 3 02			C 0000000 C 0000000 C 0000000 C 0000000 C 0000000 C 03565380 C 03565380 C 03565380		0 00 0 00 0 00 0 00 1 65 1 56 0 10	
398105 TINA 4H-23X	05/17	N GAL	-141,972	0 453	OKPROD -64,366 83	923 27 NFXMC MKT	-52,144 30	RI2	0 03565360 0 03565360	-2,294 90	32.90	-2,252 07
GARVIN, OK 0 03565360 398105	05/17	N	141,972	0 453	MKTG MPROC OKERRF OKEXCS OKPROD 64,366 83	-1,609 17 -9,633 18 -54 73 -52 00 -1,094 67 NFXMC MKT	52,144 20	RI2	0 0000000 0 0000000 0 03565360 0 03565360 0 03565360 0 03565360	2,294 90	0 00 0 00 -1 95 -1 85 -39 03	2,252 07
TINA 4H-23X GARVIN, OK 0 03565360		GAL			MKTG MPROC OKERRF OKEXCS OKPROD	1,609 17 9,633 18 54 73 52 00 1,094 67			0 00000000 0 00000000 0 03565360 0 03565360 0 03565360		0 00 0 00 1 95 1 85 39 03	
398105 TINA 4H-23X GARVIN, OK 0 03565360	05/17	O 8BLS	. <b>.</b> 1	46 920	-52 56 TAX	-1 16	-51 39	RI2	0 03565360 0 03565360	-1 88	-0 04	-1 84
398105 TINA 4H-23X GARVIN, OK 0 03565360	05/17	O BBLS	-4,441	46 874	-208,180 31 TAX	-4,585 10	-203,595 21	RI2	0 03565360 0 03565360	-7,422 37	-163 46	-7,258 91
398105 TINA 4H-23X GARVIN, OK 0 03565360	05/17	O 8BLS	1	46 920	52 56 TAX	1 16	51 39	RI2	0 03565360 0 03565360	1 88	0 04	1 84
398105 TINA 4H-23X GARVIN, OK 0 03565360	05/17	O BBLS	4,441	46 874	208,180 31 TAX	4,585 10	203,595 21	RI2	0 03565360 0 03565360	7,422 38	153 45	7,258 92
398105 TINA 4H-23X GARVIN, OK D 03565360	06/17	G MCF 1 0514	-116,193	3 275	-380,564 73 MCM MFL	NFXMC MKT -42,799 37 -50,586 10	-261,636 29	RI2	0 03565360 0 00000000 0 00000000	-13,568 51	0.00 0.00	-13,351 97
					MGT MKTG MTT OKERRF OKEXCS OKMARG OKPROD	-11,262 99 -9,514 12 0 00 -275 92 -262 12 -17 45 -5,518 33	204 005 74		0 0000000 0 0000000 0 0000000 0 03565360 0 03565360 0 03565360 0 03565360	40 500 54	0 00 0 00 -9 83 -9 34 -0 61 -196 76	40.054.07
398105 TINA 4H-23X GARVIN, OK 0 03565360	06/17	G MCF 1 0514	116,193	3 275	380,564 73 MCM MFL MGT	42,799 37 50,586 10 11,262 99		RI2	0 03565360 0 03009000 0 00000000 0 03000000	13,568 51	0 00 0 00 0 00	13,351 97
398105 TINA 4H-23X	06/17	N GAL	-811,891	0 394	MKTG MTT OKERRF OKEXCS OKMARG OKPROD -319,907 33	9,514 12 0 00 275 92 262 12 17 45 5,518 33 NFXMC MKT	-252,142 09	RI2	0 00000000 0 00000000 0 03565360 0 03565360 0 03565360 0 03565360	-11,405 84	0 000 0 000 9 83 9 34 0 61 196 76	-11,198 60
GARVIN, OK 0 03565360					MKTG MPROC OKERRF OKEXCS OKPROD	-7,997 68 -55,053 50 -264 85 -251 61 -5 <u>,297 08</u>			0 00000000 0 00000000 0 03565360 0 03565360 0 03565360	-	0 00 0 00 -9 43 -6 96 -188 85	

Newfield Mid-Continent 4 Waterway Square Place Suite 100 The Woodlands Texas 77380 Owner Relations 281-210-3348 856-415-4470 toll free owner-relations@newfield.com Call Center Hours M-Th & 00AM CST - 3 30PM CST F & 00AM CST - 12 00PM CST

MARY & JAMES HARRISON FOUNDATION								
Owner Number	118340 - 1							
Check Number	1892075							
Remit Number	2042666							
Date	06/29/18							
	Page 51 of 86							

Lease Number	1		MICT VIAL					-				
Lease Name County, State Entitled Interest	Prod Date mm/y)	UOM	MIKT Volume	Price	MKT Gross Ded Code	Deducts	MKT Net	Туре	Payment Decimal	Owner Gross	Owner Deduct	Owner Net
398105 TINA 4H-23X	06/17		811,891	0 394	319,907 33	NFXMC MKT	252,141 61	RI2	0 03565360	11,405 84		11,198.60
398105 TINA 4H-23X GARVIN, OK 398105 TINA 4H-23X GARVIN, OK 0 03565360	06/17	GAL O BBLS	-22,349	43 626	MKTG MPROC OKERRF OKEXCS OKPROD -975,022 31 TAX	7,997 68 55,053 50 264 85 251 61 5,297 08 -21,479 96	-953,542 35	RI2	0 00000000 0 00000000 0 03565360 0 03565360 0 03565360 0 03565360 0 03565360	-34,763 07	0 00 0 00 9 43 8 96 188 85	-33,997 24
398105 TINA 4H-23X GARVIN, OK 0 03565360	06/17	o BBLS	-23	43 676	-1,013 29 TAX	-22 32	-990 97	RI2	0 03565360 0 03565360	-36 13	-0,78	-35 35
398105 TINA 4H-23X GARVIN, OK 0 03565360	06/17	o BBLS	22,349	43 626	975,022 31 TAX	21,479 96	953,542 35	RI2	0 03565360	34,763 07	765 83	33,997 24
398105 TINA 4H-23X GARVIN, OK 0 03565360	06/17	o BBLS	23	43 676	1,013 29 TAX	22 32	990 97	RI2	0 03565360 0 03565360	36 13	0 78	35 35
398105 TINA 4H-23X	07/17	G	-107,713	3 107	-334,661 41	NEXMC MKT	-232,288 71	RI2	0 03565360	-11,931 87		-11,739 69
GARVIN OK 0 03565360	-	1 0577			MCM MFL MGT MKTG MTT OKERRF OKEXCS OKMARG	-36,827 36 -42,870 35 -10,066 99 -8,366 54 0 00 -244 90 -232 65 -16 18			0 00000000 0 00000000 0 00000000 0 000000		0 00 0 00 0 00 0 00 -8 71 -8 28 -0 57	
398105 TINA 4H-23X GARVIN, OK 0 03565360	07/17	G MCF 1 0577	107,713	3 107	OKPROD 334,661 41 MCH MFL MGT MKTG OKERRF OKERRF OKEXCS OKMARG	-4,897 93 NFXMC MKT 36,827 36 42,870 35 10,066 99 8,366 54 0 00 244 90 232 65 16 18	232,288 20	RI2	0 03565360 0 03565360 0 0000000 0 0000000 0 0000000 0 000000	11,931 89	-174 62 0 00 0 00 0 00 0 00 8 71 8 28 0 57	11,739 71
398105 TINA 4H-23X GARVIN, OK 0 03565360	07/17	N GAL	-678,757	0 424	OKPROD -288,017 41 MKTG MPROC	4,897 93 NFXMC MKT -7,200 44	-227,357 55	Ri2	0 03565360 0 03565360 0 00000000	-10,268 86	174 62	-10,082.00
398105 TINA 4H-23X	07/17	N GAL	678,757	0 424	OKERRF OKEXCS OKPROD 288,017 41	-49,207 43 -238 81 -226 87 -4,776 20 NFXMC MKT	227,357 11	RJ2	0 00000000 0 03565360 0 03565360 0 03565360 0 03565360	10,268 87	0 00 -8 50 -8 08 -170 28	10,082 01
GARVIN, OK 0 03565360 398105 TINA 4H-23X GARVIN, OK	07/17	o BBLS	-14,537	45 248	MKTG MPROC OKERRF OKEXCS OKPROD -657,770,20	7,200 44 49,207 43 238 81 226 87 4,776 20	-643,281 27	RI2	0 00000000 0 00000000 0 03565360 0 03565360 0 03565360 0 03565360	-23,451 88	0 00 0 00 8 50 8 08 170 28	-22,935 29
0 03565360 398105 TINA 4H-23X GARVIN, OK		O BBLS	-9	45 299	TAX -426 72 TAX	-14,488 93	-417 32	RI2	0 03565360	-15 22	-516 59 -0 33	-14 89
0 03565360 398105 TINA 4H-23X GARVIN, OK 0 03565360		O BBLS	14,537	45 248	657,770 20 TAX	14,488 93	643,281 27		0 03565360	23,451 88	516 59	22,935 29
398105 TINA 4H-23X GARVIN, OK 0 03565360		o BBLS	9	45 299	426 72 TAX	9 40	417 32		0 03565360	15 22	0 33	14 89

Newfield Mid-Continent 4 Waterway Square Place Suite 100 The Woodlands Texas 77380 Owner Relations 281-210-3348 866-415-4470 toll free owner-relations@newfield com Call Center Hours M-Th 8 00AM CST - 3 30PM CST F 8 00AM CST - 12 00PM CST

MARY & JAMES HARRISON FOUNDATION								
Owner Number	118340 - 1							
Check Number	1892075							
Remit Number	2042666							
Date	06/29/18							
	Page 52 of 86							

Lease Number Lease Name County, State	Prod Date	Product U O M	MKT Volume	Price	MKT Gross Ded Code	Deducts	MKT Net	Туре	Payment Decimal	Owner Gross	Owner Deduct	Owner Net
Entitled Interest	mm/yy	Factor					-		0.00505000			0.000.00
398105 TINA 4H-23X GARVIN, CK 0 03565360 398105	08/17	G MCF 1 0194	-90,196 90,196	2 843	-256,399 18 MCM MFL MKTG MKTG OKERRF OKEXCS OKMARG OKPROD 256,399 18	NFXMC MKT -32,144 53 -35,212 64 -8,803 67 -6,409 98 -0 00 -180 24 -171 23 -13 5 -3,604 77 NFXMC MKT			0 03565360 0 00000000 0 00000000 0 00000000 0 000000	9,141 56	0 00 0 00 0 00 0 00 -6 43 -6 43 -6 11 -0 48 -128 51	-9,000 03 9,000 03
TINA 4H-23X GARVIN, OK 0 03565360		MCF 1 0194			MCM MFL MKTG MKTG OKERRF OKERCS OKMARG OKPROD	32,144 53 35,212 64 8,803 67 6,409 98 0 00 180 24 171 23 13 55 3,604 77			0 00000000 0 00000000 0 00000000 0 000000		0 00 0 00 0 00 6 43 6 11 0 48 128 51	
398105 TINA 4H-23X GARVIN, OK 0 03565360	08/17	N GAL	-716,400	0 410	-294,026 45 MKTG MPROC OKERRF	-7,350 66 -41,339 15 -252 69	-240,800 68	RI2	0 03565360 0 00000000 0 00000000 0 03565360	-10,483 09	0 00 0 00 -9 00	-10,285 37
398105 TINA 4H-23X GARVIN, DK	08/17	N GAL	716,400	0 410	OKEXCS OKEROD 294,026 45 MKTG	-240 05 -5,053 75 NFXMC MKT 7,350 66	240,800 24	RI2	0 03565360 0 03565360 0 03565360 0 03565360	10,483 10	-8 54 -180 18	10,285 38
0 03565360 398105 TINA 4H-23X GARVIN, OK 0 03565380	08/17	O BBLS	-11,152	46 662	MRIG MPROC OKERRF OKEXCS OKPROD -520,356 74	41,339 15 252 69 240 05 5,053 75 -11,460 86	-508,895 88	RI2	0 00000000 0 03565360 0 03565360 0 03565360 0 03565360 0 03565360	-16,552 59	000 900 354 18018 -40862	-18,143 97
398105 TINA 4H-23X GARVIN, OK 0 03565360	08/17	O BBLS	-2	46 713	-115 38 TAX	-2 54	-112 84	RI2	0 03565360	-4 11	-0:09	-4 02
398105 TINA 4H-23X GARVIN, OK D 03565360	08/17	O BBLS	11,152	46 662	520,356 74 TAX	11,460 86	508,895 88	<b>R</b> I2	0 03565360 0 03565360	18,552 58	408 62	18,143 96
398105 TINA 4H-23X GARVIN, OK 0 03565360	08/17	O BBLS	2	46 713	115 38 TAX	2 54	112.84	RI2	0 03565360 0 03565360	4 11	0 09	4 02
398105 TINA 4H-23X GARVIN, OK 0 03565360	09/17	G MCF 1 0145	-91,585	3 002	-274,915 51 MCM MGT MKTG MKTG OKERRF OKEXCS OKMARG	NFXMC MKT -31,82578 -37,763 01 -8,706 88 -6,872 89 0 00 -196 62 -186 79 -13 75 -3 932 40	-186,362 24	RI2	0 00000000 0 00000000 0 00000000 0 000000	-9,801 73	0 000 0 000 0 000 0 000 - 0 00 - 5 66 - 0 48	-9,647 37
398105 TINA 4H-23X GARVIN, OK 0 03565360	09/17	'G MCF 1 0145	91,585	3 002	OKPROD 274,915 51 MCM MFL MKTG MKTG OKERRF	-3,932 40 NFXMC MKT 31,825 78 37,763 01 8,706 88 6,872 89 0 00 196 62	186,361 83	RI2	0 03565360 0 03565360 0 00000000 0 00000000 0 00000000 0 000000	9,801 73	-140 22 0 00 0 00 0 00 0 00 7 00	9,647 37
398105 TINA 4H-23X GARVIN, OK 0 03565360	09/17	N GAL	-686,266	0 454	OKEXCS OKMARG OKPROD -311,297 71 MKTG MPROC OKERRF OKEXCS OKEXCS	186 79 13 75 3,932 40 NFXMC MKT -7,782 44 -48,709 72 -262 59 -249 46 -5,251 76	-250,111 63	RI2	0 03565360 0 03565360 0 03565360 0 03565360 0 00000000 0 00000000 0 03565360 0 03565360 0 03565360	-11,098 90	666 048 14022 000 -935 -889 -18723	-10,893 43

Newfield Mid-Continent 4 Waterway Square Place Suite 100 The Woodlands Texas 77380 Owner Relations 281-210-3348 866-415-4470 toll free owner-relations@newfield.com Call Center Hours M-Th 8 00AM CST - 3 30PM CST F 8 00AM CST - 12 00PM CST

İ

MARY & JAMES HARRISON FOUNDATION								
Owner Number	118340 - 1							
Check Number	1892075							
Remit Number	2042666							
Date	06/29/18							
	Page 53 of 86							

Lease Number	-	T	MKT Volume	I Dran I	Later David							_
Lease Name County, State Entried Interest	Prod Date mm/y	UOM I		Price	MKT Gross Ded Code	Deducts	MKT Net	Туре	Payment Decumal	Owner Gross	Owner Deduct	Owner Net
398105 TINA 4H-23X GARVIN, OK	09/17	GAL	686,266	0 454	311,297 71 MKTG	NFXMC MKT		RI2		11,098 90		10,893 43
0 03565360 398105 TINA 4H-23X GARVIN, OK 0 03565360	09/17	O BBLS	-9,051	48 528	MPROC OKERRF OKEXCS OKPROD -439,220 42 TAX	7,782 44 48,709 72 262 59 249 46 5,251 76 -9,672 57		RI2	0 0000000 0 0000000 0 03565360 0 03565360 0 03565360 0 03565360 0 03565360	-15,659 81	0 00 0 00 9 35 8 89 187 23 -344 88	-15,314 95
398105 TINA 4H-23X GARVIN, OK 0 03565360	09/17	o BBLS	4	48 578	-170 51 TAX	-3 75	-166 76	RI2	0 03565360 0 03565360	-6 09	-0 13	-5 96
398105 TINA 4H-23X GARVIN, OK 0 03565360	09/17	O BBLS	9,051	48 528	439,220 42 TAX	9,672 57	429,547 85	RI2	0 03565360 0 03565360	15,659 82	 344 86	15,314 96
(398105) TINA 4H-23X GARVIN, OK 0 03585380	09/17	O BBLS	4	48 578	170 51 TAX	3 75	166 76	RI2	0 03565360 0 03565360	6 09	0 13	5 96
398105 TINA 4H-23X	10/17	G	-76,849	2 893	-222,316 20	NFXMC MKT	-149,341 02	RJ2	0 03565360	-7,926 37		-7,802 63
GARVIN, OK 0 03565360		1 0244			MCM MFL MGT MKTG MTT OKERRF OKEXCS OKMARG	-27,157 41 -30,158 08 -7,394 86 -5,557 91 0 00 -157 61 -149 73 -11 54			0 00000000 0 00000000 0 00000000 0 000000		0 00 0 00 0 00 0 00 -5 81 -5 34 -5 34	
398105 TINA 4H-23X GARVIN, OK 0 03585360	10/17	G MCF 1 0244	76,849	2 893	OKPROD 222,316 20 MCM MGL MGT MKTG MKTG OKERRF OKEXCS	-3,152,12 NFXMC MKT 27,157 41 30,158 08 7,394 86 5,557 91 800 157 61 149 73	149,340 68	Ri2	0 03565360 0 03565360 0 00000000 0 00000000 0 00000000 0 000000	7,926 38	-11238 0 00 0 00 0 00 0 00 0 00 5 61 5 34	7,802 64
398105 TINA 4H-23X GARVIN, OK	10/17	N GAL	- <b>5</b> 90,535	0 483	OKMARG OKPROD -285,178 95	11 54 3,152 12 NFXMC MKT	-231,144 97	R12	0 03565360 0 03565360 0 03565360	-10, 167 67	0 41 112 38	-9,977 83
0 03565360 398105 TINA 4H-23X	10/17	N GAL	590,535	0 483	MKTG MPROC OKERRF OKEXCS OKPROD 285,178 95	-7,129 47 -42,559 12 -242 52 -230 49 -4,852 40 NFXMC MKT	231,144 54		0 0000000 0 0000000 0 03565360 0 03565360 0 03565360 0 03565360	10,167 <del>6</del> 6	0 00 0 00 -8 63 -8 21 -173 00	9,977 81
GARVIN, OK 0 03565360 398105 TINA 4H-23X	10/17	O BBLS	-7,253	49 860	MKTG MPROC OKERRF OKEXCS OKPROD -361,640 93	7,129 47 42,559 12 242 62 230 49 4,852 40	-353,677 53		0 00000000 0 00000000 0 03565360 0 03565360 0 03565360 0 03565360	-12,893 79	0 00 0 00 8 53 8 21 173 01	-12,609 88
GARVIN, OK 0 03565360					TAX	-7,963 40			0 03565360		-283 91	
398105 TINA 4H-23X GARVIN, OK 0 03565360	10/17	O BBLS	D	49 903	-15 47 TAX	-0 34	-15 13		0 03565360 0 03565360	-0 54	-0 01	-0 53
398105 TINA 4H-23X GARVIN, OK 0 03565360		O BBLS	7,253	49 860	361,640 93 TAX	7,963 40	353,677 53		0 03565360	12,893 79	283 91	12,609 88
398105 TINA 4H-23X GARVIN, OK 0 03565360		O BBLS	0	19 903	15 47 TAX	0 34	<b>1</b> 5 13		0 03565360 D 03565360	0 54	0.01	0 53

Newfield Mid-Continent 4 Waterway Square Place Surle 100	MARY & JAMES HARRIS	ON FOUNDATION
The Woodlands Texas 77380 Owner Relations	Owner Number	118340 - 1
281-210-3348 866-415-4470 toll free	Check Number	1892075
owner-relations@newfield.com Call Center Hours	Remit Number	2042666
M-Th 8 00AM CST - 3 30PM CST F 8 00AM CST - 12 00PM CST	Date	06/29/18

06/29/1	18
Page 54 of	86

Lease Number Lease Name	Prod	Product	MKT Volume	Price	MKT Gross	Deducts	MKT Net	Type	Payment	Owner Gross	Owner Deduct	Owner Net
County, State Entitled Interest	Date mm/yy				Ded Code				Decimal			
398105 TINA 4H-23X	11/17	G MCF	-61,530	2 986	-183,718 21	NFXMC MKT	-126,600 49	RI2	0 03565360	-6,550 22		-6,445 43
GARVIN, OK 0 03565380 398105	11/17		61,530	2 986	MCM MFL MGT MKTG OKERRF OKERCS OKMARG OKMARG 0183,718 21	-21,109 93 -23,381 64 -5,725 01 -4,592 96 0 00 -133 50 -126 83 -9 24 -2,670 03 NFXMC MKT	126,600 21	RI2	0 00000000 0 0000000 0 0000000 0 0000000	6,550 22	0 00 0 00 0 00 0 00 0 00 -4 75 -4 52 -0 33 -95 19	6,445 43
TINA 4H-23X GARVIN, OK 0 03565360		MCF 10642			MCM MFL MKTG MKTG OKERRF OKEXCS OKMARG OKPROD	21,109 93 23,381 64 5,725 01 4,592 96 0 00 133 50 126 83 9 24 2,670 03			0 00000000 0 00000000 0 00000000 0 000000		0 00 0 00 0 00 0 00 4 75 4 52 0 33 95 19	
398105 TINA 4H-23X GARVIN, OK	11/17	N GAL	-379,970	0.612	-232,421 16	NFXMC MKT	-190,081 37	RI2	0 03565360	-8,286 65		-8,130 55
0 03565360 398105 TINA 4H-23X	11/17	N GAL	379,970	0 612	MKTG MPROC OKERRF OKEXCS OKPROD 232,421 16	-5,810 53 -32,949 67 -199 47 -189 50 -3,989 43 NFXMC MKT	190,081 01	RI2	0 02000000 0 00000000 0 03565360 0 03565360 0 03565360 0 03565360	8,286 65	0 00 0 00 -7 10 -6 76 -142 24	8,130 55
GARVIN, OK 0 03585360	11/17	0	5 299	55 172	MKTG MPROC OKERRF OKEXCS OKPROD -291,746 95	5,810 53 32,949 67 199 47 189 50 3,989 43	-285,324 60		0 00000000 0 00000000 0 03565360 0 03565360 0 03565360	10 101 84	0 00 0 00 7 10 6 76 142 24	40 470 05
TINA 4H-23X GARVIN, OK 0 03565380		BBLS	-3,200	33 112	-281,740 93	-6,422 35	-203,324 00		0 03565360 0 03565360	-10,401 84	-228 99	-10,172 85
398105 TINA 4H-23X GARVIN, OK 0 03565360	11/17	o BBLS	-18	55 222	-1,002 84 TAX	-22 08	-980 76	RI2	0 03565360 0 03565360	-35 74	-0 77	-34 97
398105 TINA 4H-23X GARVIN, OK 0 03565360	11/17	O BBLS	5,288	55 172	291,746 95 TAX	6,422 35	285,324 60	RI2	0 03565360 0 03565360	10,401 83	228 99	10,172 84
398105 TINA 4H-23X GARVIN, OK D 03565360	11/17	o BBLS	18	55 222	1,002 84 TAX	22 08	980 76	RI2	0 03565360 0 03565360	35 74	0 77	34 97
398105 TINA 4H-23X	12/17	G MCF	-11,528	3 069	-35,378 99	NFXMC MKT	-24,704 08	RI2	0 03565360	-1,261 39		-1,240 99
GARVIN, OK 0 03565380		1 0642			MCM MFL MKTG MKTG OKERRF OKEXCS OKMARG OKPROD	-3,856 65 -4,429 06 -1,053 00 -884 47 0 00 -26 04 -24 74 1 73 -520 81		i i	0 0000000 0 0000000 0 0000000 0 0000000 0 03565360 0 03565360 0 03565360 0 03565360		0 00 0 00 0 00 0 00 0 00 -0 91 -0 86 -0 06 -18 57	
398105 TINA 4H-23X GARVIN, OK 0 03565360	12/17	G MCF 1 0642	11,528	3 069	35,378 99 MCM MFL MGT MKTG MTT	NFXMC MKT 3,856 65 4,429 06 1,053 00 884 47 0 00	24,704 03	RI2	0 03565360 0 00000000 0 00000000 0 00000000 0 000000	1,261 39	0 00 0 00 0 00 0 00	1,240 99
398105 TINA 4H-23X	12/17	N GAL	-68,003	0 566	MII OKERRF OKEXCS OKMARG OKPROD -38,498 33	26 04 24 74 1 73 520 81 NFXMC MKT	-30,824 02		0 00000000 0 03565360 0 03565360 0 03565360 0 03565360 0 03565360	-1,372 60	0 00 0 91 0 86 0 06 18 57	×1,347 30
GARVIN, OK 0 03565360					MKTG MPROC OKERRF OKEXCS OKPROD	-962 46 -6,133 77 -32 36 -30 75 -647 29			0 00060000 0 00030000 0 03565360 0 03565360 0 03565360		0 00 0 00 -1 14 -1 08 -23 08	

讈

Newfield Mid-Continent 4 Waterway Square Place Suite 100 The Woodlands Texas 77380 Owner Relations 281-210-3348 886-415-4470 toll free owner-relations@newfield.com Call Center Hours M-Th 8 00AM CST - 3 30PM CST F 8 00AM CST - 12 00PM CST

MARY & JAMES HARRIS	118340 - 1
Check Number	1892075
Remit Number	2042666
Date	06/29/18
	Page 55 of 86

Lease Number	Prod	Product	MKT Volume	Price	MKT Gross	Deducts	MKT Net	Туре		Owner Gross	Owner Deduct	Owner Net
Lease Name County, State Entitled Interest	Date mm/y;	U O M Factor			Ded Code			.,,,,,,,,,,,,,,,,,,,,,,,,,,,,,,,,,,,,,,	Payment Decimal		Come Dealer	O'MILLE MEL
398105 TINA 4H-23X GARVIN, OK	12/17	N GAL	68,003	0 566	36,498 33 MKTG	NFXMC MKT 962 46	30,823 96	RI2	0 03565360	1,372 61	0.00	1,347 31
0 03565360 398105 TINA 4H-23X GARVIN, OK 0 03565360	12/17	O BBLS	-903	56 570	MPROC OKERRF OKEXCS OKPROD -51,069 82 TAX	6,133 77 32 36 30 75 647 29	49,945 68	RI2	0 00000000 0 03565360 0 03565360 0 03565360 0 03565360 0 03565360	-1,820 81	-40 06	-1,780 75
398105 TINA 4H-23X GARVIN, OK 0 03565360	12/17	o B8LS	903	56 570	51,069 82 TAX	1,124 14	49,945 68	RI2	0 03565360	1,820 81	40.06	1,780 75
398105 TINA 4H-23X GARVIN, OK	01/18	G MCF 1 0642	-45,574	3 074	-140,103 95	NFXMC MKT	-97,136 80	RI2	0 03565360	-4,995 20	-	-4,914 83
398105 TINA 4H-23X GARVIN, OK O 03565360	01/18		45,574	3 074	MCM MFL MGT MKTG MTT OKERRF OKEXCS OKMARG OKPROD 140,103 95 MCM	-15,863 94 -17,539 58 -4,287 76 -3,502 60 -102 41 -97 29 -6 84 -2,048 25 NFXMC MKT 15,863 94	97,136 59	RI2	0 0000000 0 0000000 0 0000000 0 0000000 0 03565360 0 03565360 0 03565360 0 03565380 0 03565380 0 03565380	4,995 21	0 00: 0 00 0 00 0 00 - 3 64 - 3 47 - 0 24 - 73 02 0 00	4,914 84
398105 TINA 4H-23X	01/18	N GAL	-268,845 :	0 578	MFL MGT MKTG OKERRF OKEXCS OKMARG OKPARD -155,36306	17,539 58 4,287 76 3,502 60 0 00 102 41 97 29 6 84 2,048 25 NFXMC MKT	-125,158 44	RI2	0 0000000 0 00000000 0 00000000 0 03565360 0 03565360 0 03565360 0 03565360 0 03565360	-5,539 25	0 00 0 00 0 00 0 00 3 64 3 47 0 24 73 02	-5,436 43
GARVIN, OK 0 03565360 398105 TINA 4H-23X	01/18	N GAL	268,845	0 578	MKTG MPROC OKERRF OKEXCS OKPROD 155,363 06	-3,884 08 -23,970 45 -131 39 -124 82 -2,627 85 NEXMC MKT	125,158 20	RI2	0 00000000 0 00000000 0 03565360 0 03565360 0 03565360 0 03565360	5,539 25	0 00 0 00 -4 67 -4 45 -93 70	5,436 43
GARVIN, OK 0 03565360 398105 TINA 4H-23X GARVIN, OK 0 03565360	01/18	O BBLS	-4,750	62 484	MKTG MPROC OKERRF OKEXCS OKPROD 296,818 37 TAX	3,884.08 23,970 45 131 39 124 82 2,627 85 -6,531 79	-290,286 58	RI2	0 00000000 0 00000000 0 03565360 0 03565360 0 03565360 0 03565360	-10,582 65	0 00 0 00 4 67 4 45 93 70 -232 89	·10,349 76
398105 TINA 4H-23X GARVIN, OK 0 03565360	01/18	o BBLS	-5	62 534	-320 80 TAX	-7 06	-313 74	RI2	0 03565360 0 03565360	-11 44	-0 24	-11 20
398105 TINA 4H-23X GARVIN, OK 0 03565360	01/18	O BBLS	4,750	62 484	296,818 37 TAX	6,531 79	290,286 58	Ř12	0 03565360	10,582 65		10,349 76
398105 TINA 4H-23X GARVIN, OK 0 03565360	01/18	O BBLS	5	62 534	320.80 TAX	7 08	313 74	RI2	0 03565360 0 03565360	11 44	0 24	11 20
398105 TINA 4H-23X GARVIN, OK 0 03565360	02/18	G MCF 1 0642	-42,820	3 005	-128,690 46 MCM MFL MGT MKTG MTT OKERRF OKEXCS OKMARG OKPROO	NFXMC MKT -14,759 58 -16,012 27 -3,997 67 -3,217 26 0 00 -93 92 -89 22 -69 22 -64 3 -1,876 42	-89,077 98		0 03565360 0 0000000 0 0000000 0 0000000 0 0000000 0 0000000 0 00565380 0 03565380 0 03565380	-4,588 27	0 00 0 00 0 00 - 3 35 - 3 19 - 0 22 - 86 96	-4,514 55

Newfield Mid-Continent 4 Waterway Square Place Suite 100	MARY & JAMES HARRIS	
The Woodlands Texas 77380 Owner Relations	Owner Number	1183
281-210-3348 866-415-4470 toll free	Check Number	18
owner-relations@newfield.com Call Center Hours	Remit Number	20
M-Th 8 00AM CST - 3 30PM CST F 8 00AM CST - 12 00PM CST	Date	06
		·

MARY & JAMES HARRIS	SON FOUNDATION
Owner Number	118340 - 1
Check Number	1892075
Remit Number	2042666
Date	06/29/18
	Page 56 of 86

Lease Number Lease Name	Prod Date	Product U O M	MKT Volume	Price	MKT Gross	Deducts	MKî Net	Туре	Раутелt Decimal	Owner Gross	Owner Deduct	Owner Net
County, State Entitled Interest	mm/yy	Factor	-		Ded Code							
398105 TINA 4H-23X	02/18	G MCF	42,820	3 005	128,690 46	NFXMC MKT	89,077 79	RI2	0 03565360	4,588 28		4,514,56
GARVIN, OK 0 03565360		1 0642			MCM MFL MGT MKTG MTT OKERRF OKEXCS	14,759 58 16,012 27 3,997 67 3,217 26 0 00 93 92 89 22			0 00000000 0 00000000 0 00000000 0 000000		0 00 0 00 0 00 0 00 3 35 3 19 0 00	
398105 TINA 4H-23X	02/18	N GAL	-248,607	0 529	OKMARG OKPROD -131,499 24	6 43 1,878 42 NFXMC MKT	-101,533 38	RI2	0 03565360 0 03565360 0 03565360	-4,688 42	0.22 66.96	-4,604 91
GARVIN, OK 0 03565360 398105	02/18	N	248,607	0 529	MKTG MPROC OKERRF OKEXCS OKPROD 131,499 24	-3,287 48 -24,788 02 -106 71 -101 38 -2,134 22 NEXMC MKT	101,533 18	RI2	0 0000000 0 0000000 0 03565360 0 03565360 0 03565360 0 03565360	4.686 42	0 00 0 00 -3 80 -3 61 -76 10	4,604 91
TINA 4H-23X GARVIN, OK 0 03565360		GAL			MKTG MPROC OKERRF OKEXCS OKPROD	3,287 48 24,788 02 106 71 101 38 2,134 22			0 00000000 0 00000000 0 03565360 0 03565360 0 03565360		0 00 0 00 3 80 3 61 76 10	4,004 07
398105 TINA 4H-23X GARVIN, OK 0 03565360	02/18	o BBLS	-3,945	61 143	-241,233 85 TAX	-5,308 89	-235,924 96	RI2	0 03565360	-8,600 84	-169 28	-8,411 56
398105 TINA 4H-23X GARVIN, OK	02/18	O BBLS	-6	61 192	-337 17 TAX	-7 42	-329 75	RI2	0 03565360	-12 00	-0 26	-11 74
0 03565360								ļ				
398105 TINA 4H-23X GARVIN, OK 0 03565360	02/18	O BBLS	3,945	61 143	241,233 85 : TAX	5,308 89	235,924 96	RI2	0 03565360 0 03565360	8,600 84	189 28	8,411 56
398105 TINA 4H-23X GARVIN, OK 0 03565360	02/18	O BBLS	6	61 192	337 17 TAX	7 42	3 <b>29</b> 75	RI2	0 03565360 0 03565360	12 00	0 26	11 74
398105 TINA 4H-23X GARVIN, OK 0 03565360	03/18	G MCF 1 0642	-48,121	2 275	-109,475 84 MCM MFL MKTG MKTG OKERRF	NFXMC MKT -17,040 22 -13,932 56 -4,620 01 -2,736 90 0 00 -73 88	-69,893 45	RI2	0 03565360 0 00000000 0 00000000 0 00000000 0 000000	-3,903 22	0 00 0 08 0 00 0 00 0 00 -2 64	-3,845 14
398105 TINA 4H-23X GARVIN, OK 0 03565360	03/18	G MCF 1 0642	48,121	2 275	OKEXCS OKMARG OKPROD 109,475 84 MCM MFL	-70 19 -7 23 -1.477 66 NFXMC MKT 17,040 22 13,932 56	69,893 28	RI2	0 03565360 0 03565360 0 03565360 0 03565360 0 03565360 0 00000000 0 00000000	3,903 21	-2 51 -0 26 -52 67 0 00 0 00	3,845 13
					MGT MKTG MTT OKERRF OKERCS OKARG OKPROD	4,620 01 2,736 90 0 00 73 88 70 19 7 23 1,477 66	-		0 00000000 0 00000000 0 03565360 0 03565360 0 03565360 0 03565360 0 03565360		0 00 0 00 2 64 2 51 0 26 52 67	
398105 TINA 4H-23X GARVIN, OK 0 03565360	03/18	GAL	-299,552	0 529	-158,337 51 MKTG MPROC OKERRE	NFXMC MKT -3,958 44 -24,174 80 -134 16	-127,803 60	RI2	0 03565360 0 00000000 0 00000000 0 03565360	-5,645 31	0 00 0 00 -4 78	-5,540 34
398105 TINA 4H-23X GARVIN, QK	03/18	N GAL	299,552	0 529	OKEKKI OKEXCS OKPROD 158,337 51 MKTG	-134 10 -127 45 -2,683 25 NFXMC MKT 3,958 44	127,803 36	RI2	0 03565360 0 03565360 0 03565360 0 03565360	5,645 30	-4 54 -95 65	5,540 33
398105 TINA 4H-23X GARVIN, OK 0.03565360	03/18	o BBLS	-4,614	61 886	MPROC MPROC OKERRF OKEXCS OKPROD -285,556 23 TAX	24,174 80 134 16 127 45 2,683 25	-279,272 12	RI2	6 00000000 0 03565360 0 03565360 0 03565360 0 03565360 0 03565360	-10,181 09	0 00 0 00 4 78 4 54 95 65 -224 05	-9,957 04

.

Newfield Mid-Continent 4 Waterway Square Place Suite 100 The Woodlands Texas 77380 Owner Relations 281-210-3348 865-415-4470 toll free owner-relations@inewfield.com Call Center Hours M-Th &00AM CST - 3 30PM CST F & 00AM CST - 12 00PM CST

İ

MARY & JAMES HARRISON FOUNDATION							
Owner Number	118340 - 1						
Check Number	1892075						
Remit Number	2042666						
Date	06/29/18						
	Page 57 of 86						

Lease Number	Prod	Product	MKT Volume	Price	MKT Gross	Deducts	MKTNet	Туре		Owner Gross	Owner Deduct	Owner Net
Lease Name County, State Entitled Interest	Date mm/yy	NOU			Ded Code				Payment Decimat			OTHER THE
398105 TINA 4H-23X GARVIN, OK	03/18	O 8BLS	-6	61 936	-349 32 TAX	-7 69	-341 63	RI2	0 03565360	-12 44	-0 27	-12 17
0 03565360 398105 TINA 4H-23X GARVIN, OK 0 03565360	03/18	O BBLS	4,614	61 886	285,556 23 TAX	6,284 11	279,272 12	RI2	0 03565360 0 03565360	10,181 09	224.05	9,957 04
398105 TINA 4H-23X GARVIN, OK 0 03565360	03/18	O BBLS	. 6	61 936	349 32 TAX	7 69	341 63	RI2	0 03565360 0 03565360	12 44	0 27	12 17
398105 TINA 4H-23X	04/18	G MCF	46,494	2 008	93,365 49	NFXMC MKT	56,341 98	RI2	0 03565360	3,328 82		3,281 84
GARVIN, OK 0 03565360 396105 TINA 4H-23X	04/18	G MCF	46,494	2 008	MCM MGT MKTG MKTG OKERRF OKEXCS OKMARG OKPROD 93,385 49	16,677 03 12,487 33 4,528 98 2,334 14 0 00 59 67 56 69 6 98 1,193 44 NFXMC MKT	56,341 98	RI2	0 0000000 0 0000000 0 0000000 0 0000000 0 000000	3,328 82	0 00 0 00 0 00 0 00 2 14 2 04 0 24 42 56	3,281 84
GARVIN, OK 0 03565380 398105	04/18	1 0184 G	-46,494	2 008	MCM MFL MGT MKTG MKTG OKERRF OKEXCS OKMARG OKPROD -93,365.49	16,677 03 12,487 33 4,528 98 2,334 14 0 00 59 67 56 69 6 98 1,193 44 NFXMC MKT	-56,341 98	RI2	0 00000000 0 00000000 0 00000000 0 000000	-3,328 82	0 00 0 00 0 00 0 00 2 14 2 04 0 24 42 56	-3,281 84
TINA 4H-23X GARVIN, OK 0 03565380 398105	04/18	MCF 1 0184	244 203	0.454	MCM MFL MGT MKTG MTT OKERRF OKEXCS OKMARG OKPROD	-16,677 03 -12,487 33 -4,528 98 -2,334 14 0 00 -59 67 -56 69 -6 98 -1,193 44			0 00000000 0 00000000 0 00000000 0 000000		0 00 0 00 0 00 0 00 -2 14 -2 04 -0 24 -42 56	
GARVIN, OK 0 03565360	04/18	GAL	344,203	0 454	156,297 76 MKTG MPROC OKERRF OKEXCS	NFXMC MKT 3,907 44 25,417 31 130 88 124 34	124,637 35	RI2	0 03565360 0 06000000 0 0000000 0 03565360 0 03565360	5,572 59 1	0 00 0 00 4 66 4 43	5,470 18
398105 TINA 4H-23X GARVIN, OK 0 03565360	04/18	N GAL	-344,203	0 454	OKPROD -156,297 76 MKTG MPROC	2,617 61 NFXMC MKT -3,907 44 -25,417 31	-124,637 35	RI2	0 03565360 0 03565360 0 00000000 0 00000000	-5,572 59	93 32	-5,470 18
398105 TINA 4H-23X GARVIN, OK	04/18	N GAL	344,203	0 454	OKERRF OKEXCS OKPROD 156,297 76 MKTG	-130 88 -124 34 -2,617 61 NFXMC MKT 3,907 44	124,637 12	RI2	0 03565360 0 03565360 0 03565360 0 03565360 0 03565360	5,572 59	0 60 -4 66 -4 43 -93 32	5,470 18
0 03565380 398105 TiNA 4H-23X GARVIN, OK 0 03565360	04/18	O BBLS	3,501	65 303	MPROC OKERRF OKEXCS OKPROD 228,605 16 TAX	5,907 44 25,417 31 130 88 124 34 2,617 61 5,030 14	223,575 02	RI2	0 00000000 0 00000000 0 03565360 0 03565360 0 03565360 0 03565360	8,150 61	0 00 0 00 4 66 4 43 93 32 179 35	7,971 26
398105 TINA 4H-23X GARVIN, OK 0 03565380	04/18	o BBLS	1	65 348	88 22 TAX	1 94	86 28	Ri2	0 03565360 0 03565360	3 15	0 07	3 06
398105 TINA 4H-23X GARVIN, OK 0 03565360		O BBLS	-3,501	65 303	-228,605 16 TAX	-5,030 14	-223,575 02	RI2	0 03565360	-8,150 61	-179 35	-7,971 26

\_

Newfield Mid-Continent 4 Waterway Square Place Suite 100 The Woodlands Texas 77380 Owner Relations 281-210-3348 866-415-4470 toll free owner-relations@newfield.com Call Center Hours . M-Th 8 00AM CST - 3 30PM CST F 8 00AM CST - 12 00PM CST

MARY & JAMES HARRISO	N FOUNDATION
Owner Number	118340 <b>- 1</b>
Check Number	1892075
Remit Number	2042666
Date	06/29/18
	Page 58 of 86

Lease Number	Prod	Product	MKT Volume	Price	MKT Gross	Deducts	MKT Net	Туре	Payment	Owner Gross	Owner Deduct	Owner Net
Lease Name County, State Entitled Interest	Date mm/yy	U O M Factor			Ded Code				Decimal			
398105	04/18	0	-1	65 348	-88 22		-86 28	RI2	0 03565360	-3 15		-3 08
TINA 4H-23X GARVIN, OK 0 03565360		BBLS			TAX	-1 94	J		0 03565360		-0 07	
398105 TINA 4H-23X	04/18	O BBLS	3,501	65 303	228,605 16		223,575 02	RI2	0 03565360	8,150 61		7,971 26
GARVIN, OK 0 03565360		BOLG			TAX	5,030 14			0 03565360		179 35	
398105 TINA 4H-23X	04/18	O BBLS	1	65 348	88 22		86 28	RI2	0 03565360	3 15		3 08
GARVIN, OK 0 03565360					TAX	1 94			0 03565360		0 07	
398107 TINA 5H-23X	05/17	G MCF	-11,120	3 201	-35,597 38	NEXMC MKT	-24,143 29	RI2	0 03607346	-1,284 12		-1,263 94
GARVIN, ÖK 0 03607346 398107 TINA 5H-23X	05/17	G MCF	11,120	3 201	MCM MGT MKTG MKTG OKERRF OKERRF OKERCS OKMARG OKPROD 35,597 38	-4,201 14 -4,817 93 -1,105 56 -889 93 0 00 -25 47 -24 20 -1 67 -509 46 NFXMC MKT	24,143 24	RI2	0 00000000 0 00000000 0 00000000 0 000000	1,284 12	0 00 0 00 0 00 0 00 0 00 -0 90 -0 90 -0 85 -0 06 -18 37	1,263 94
GARVIN, OK 0 03607346		1 0561			MCM MFL MGT MKTG MKTG OKERRF OKERCS OKMARG OKMARG	4,201 14 4,817 93 1,105 56 889 93 0 00 25 47 24 20 1 67 509 46			0 00000000 0 00000000 0 00000000 0 000000		0 00 0 00 0 00 0 00 0 00 0 90 0 85 0 06 18 37	
398107 TINA 5H-23X	05/17	N GAL	, -81,309	0 456	-37,057 81	NFXMC MKT	-30,158 82	R12		-1,336 81		-1,311 79
GARVIN, OK 0 03607346 398107	05/17		81,309	0 456	MKTG MPROC OKERRF OKEXCS OKPROD 37,057 81	-926 45 -5,404 00 -31 65 -30 07 -633 08 NFXMC MKT	30,158 77	RI2	0 0000000 0 0000000 0 03607346 0 03607346 0 03607346 0 03607346	1,336 81	0 00 0 00 -1 13 -1 06 -22 83	1,311 79
TINA 5H-23X GARVIN, OK 0 03607346 398107	05/17	GAL	٥	46 909	MKTG MPROC OKERRF OKEXCS OKPROD -5 16	926 45 5,404 00 31 65 30 07 633 08	-5 05	RI2	0 00000000 0 00000000 0 03607346 0 03607346 0 03607346 0 03607346	-0 18	0 00 0 00 1 13 1 06 22 83	-0 18
TINA 5H-23X GARVIN, OK 0 03607346	USITY	BBLS	ŭ	40 505	TAX	-0 11	-203	niz	0 03607346	-018	0 00	-0 10
398107	05/17	0	-2,257	46 874	-105,773 64		-103,444 01	RI2	0 03607346	-3,815 62		-3,731 58
TINA 5H-23X GARVIN, OK D 03607346		BBLS			ТАХ	-2,329 63			0 03607346		-84 04	
398107 TINA 5H-23X	05/17	O BBLS	O	46 909	5 16	-	5 05	RI2	0 03607346	D 18	٦	0 18
GARVIN, OK 0 03607346		BBLƏ			`XAT	0 11			0 03607346		0 00	
398107 TINA 5H-23X GARVIN, OK 0 03607346	05/17	BBLS	2,257	46 874	105,773 64 TAX	2,329 63	103,444 01	RI2	0 03607346 0 03607346	3,815 62	84 04	3,731 58
398107 TINA 5H-23X	06/17	G MCF	-114,094	3 287	-375,063 89	NEXMC MKT	-255,431 16	RI2	0 03607346	-13,529 84		-13,315 88
GARVIN OK 0 03607346		1 0514			MCM MFL MGT MKTG MTT OKERRF OKEXCS	-43,189 41 -51,047 10 -11,365 63 -9,376 60 0 00 -269 46 -255 99			0 00000000 0 00000000 0 00000000 0 000000		0 00 0 00 0 00 0 00 0 00 -9 71 -9 22	
1					OKMARG OKPROD	-17 13 -5,389 24			0 03607346 0 03607346		-0 61 -194 42	

00074600630

鱁

Newfield Mid-Continent 4 Waterway Square Place Surte 100 The Woodlands Texas 77380 Owner Relations 281-210-3348 866-415-4470 toll free owner-relations@newfield.com Call Center Hours M-Th & 00AM CST - 3 30PM CST F & 00AM CST - 12 00PM CST

MARY & JAMES HARRISON FOUNDATION									
Owner Number	118340 - 1								
Check Number	1892075								
Remit Number	2042666								
Date	06/29/18								
	Page 59 of 86								

Lease Number Lease Name County, State Entrited Interest 398107 TINA 5H-23X GARVIN, OK 0 03607346	Prod Date mm/yy		MKŤ Volume	Price	MKT Gross	Deducts	MKT Net	Туре	Payment	Owner Gross	Owner Deduct	Owner Net
398107 TINA 5H-23X GARVIN, OK					Ded Code				Decimal			
GARVIN, OK	06/17	G	114,094	3 287	375,063 89		255,430 62	RI2	0 03607346	13,529 84		13,315 8/
398107 TINA 5H-23X	06/17	NCF 1 0514 N GAL	-849,800	0 406	MCM MFL MGT MKTG OKERRF OKERCS OKMARG OKPROD -344,711 14	43,189 41 51,047 10 11,365 63 9,376 60 0 00 269 46 255 99 17 13 5,389 24 NFXMC MKT			0 00000000 0 0000000 0 0000000 0 0000000	-12,434 93	0 00 0 00 0 00 0 00 9 71 9 22 0 81 194 42	-12,205 96
GARVIN, OK 0 03607346					MKTG MPROC OKERRF OKEXCS OKPROD	-8,617 78 -55,655 22 -289 16 -274 70 -5,783 12			0 0000000 0 00000000 0 03607346 0 03607346 0 03607346		0 00 0 00 -10 43 -9 90 -208 62	
398107 TINA 5H-23X GARVIN, OK 0 03607346	06/17	GAL	849,800	0 406	344,711 14 MKTG MPROC OKERRF	NFXMC MKT 8,617 78 55,555 22 289 16		RI2	0 03607346 0 00000000 0 00000000	12,434 93	000	12,205 98
396107 TINA 5H-23X GARVIN, OK 0 03607346	06/17	0 BBLS	-23,524	43 626	OKEXCS OKPROD -1,026,257 53 TAX	274 70 5,783 12 -22,608 69		RI2	0 03607346 0 03607346 0 03607346 0 03607346 0 03607346	-37,020 66	10 43 9 90 208 62 -815 58	-36,205 08
398107 TINA 5H-23X GARVIN, OK 0 03607346	06/17	O BBLS	.27	43 676	-1,174 89 TAX	-25 88	-1,149 01	RI2	0 03607346 0 03607346	-42 37	-0 91	-41 46
398107 TINA 5H-23X GARVIN, OK 0 03807346	06/17	O BBLS	23,524	43 626	1.026,257 53 TAX	22,608 69	1,003,648 84	RI2	0 03607346 0 03607346	37,020 66	815 58	36,205 08
398107 TINA 5H-23X GARVIN, OK 0 03607346	06/17	O BBLS	27	43 676	1,174 89 TAX	25 88	1,149 01	RI2	0 03607346 0 03607346	42 37	Ô 91	41 48
398107 TINA 5H-23X GARVIN, OK 0 03607345	07/17	G MCF 1 0577	-109,321	3 124	-341,500 73 MCM MFL MGT MKTG MTT OKERRF OKERCR OKEACS OKMARG OKPROD	NFXMC MKT -38,960 37 -45,353 36 -10,650 08 -8,537 52 0 00 -246 54 -234 21 -16 42 -4,930 74	-233,734 99	RI2	0 03607346 0 00000000 0 00000000 0 00000000 0 000000	-12,319 11	0 00 0 00 0 00 0 00 0 00 -8 89 -8 44 -0 58	-12,123 33
398107 TINA 5H-23X GARVIN, OK 0 03607348	07/17	G MCF 1 0577	109,321	3 124	341,500 73 MCM MFL MGT MKTG MTT OKERRF OKEXCS OKMARG	NFXMC MKT 38,960 37 45,353 36 10,650 68 8,537 52 0 00 246 54 234 21 16 42	233,734 50	RI2	0 03607346 0 03607346 0 00000000 0 00000000 0 00000000 0 000000	12,319 11	-177.67 0.00 0.00 0.00 0.00 8.89 8.44 0.58	12,123 33
398107 TINA 5H-23X GARVIN, OK 0 03607346	07/17	N GAL	-763,777	0 444	OKPROD -338,977 45 MKTG MPROC	4,930 74 NFXMC MKT -8,474 44 -52,057 48	-273,302 53	RI2	0 03607346 0 03607346 0 09000000	-12,228 09	177_87 	-12,000 94
398107 TINA 5H-23X GARVIN, OK	07/17	N GAL	763,777	0 444	OKERRF OKEXCS OKPROD 338,977 45	-286 92 -272 57 -5,736 40 NFXMC MKT	273,302 04	RI2	0 00000000 0 03607346 0 03607346 0 03607346 0 03607346	12,228 09	0.00 -10.34 -9.82 -206.99	12,000 94
0 03607346		O BBLS	-18,378	45 249	MKTG MPROC OKERRF OKEXCS OKPROD -831,579 65 TAX	8,474 44 52,057 48 286 92 272 57 5,738 40 -18,317 50	-813,262 15	RI2	0 0000000 0 0000000 0 03607346 0 03607346 0 03607346 0 03607346 0 03607346	-29,997 96	0 00. 0 00 10 34 9 62 206 99 -660 77	-29,337 19

Newfield Mid-Continent 4 Waterway Square Place Suite 100 The Woodlands Texas 77380 Owner Relations 281-210-3348 866-415-4470 toll free owner-relations@newfield.com Call Center Hours M-Th 8 00AM CST - 3 30PM CST F 8 00AM CST - 12 00PM CST

MARY & JAMES HARRISON FOUNDATION									
Owner Number	118340 - 1								
Check Number	1892075								
Remit Number	2042666								
Date	06/29/18								
	Page 60 of 86								

Lease Number Lease Name County, State Entitled Interest	Prod Date mm/yy	Product U O M Factor	MKT Volume	Рпсе	MKT Gross Ded Code	Deducts	MKT Net	Туре	Payment Decimal	Owner Gross	Owner Deduct	Owner Net
398107 TINA 5H-23X GARVIN, OK 0 03607346	07/17	o Bøls	-11	45 298	-507 34 TAX	-11 18	-496 16	RI2	0 03607346 0 03607346	-18 30	-0 39	-17 91
398107 TINA 5H-23X GARVIN, OK 0 03607346	07/17	o BBLS	18,378	45 249	831,579 65 TAX	18,317 50	813,262 15	RI2	0 03607346 0 03607346	29,997 96	660 77	29,337 19
398107 TINA 5H-23X GARVIN, OK 0 03607346	07/17	O BBLS	11	45 298	507 34 TAX	11 18	496 16	R!2	0 03607346 0 03607346	18 30	0.39	17 91
398107 TINA 5H-23X GARVIN, OK 0 03607346	08/17	G MCF 1 0223	-90,939	2 876	-261,504 70 MCM MFL MGT	NFXMC MKT -34,567 69 -37,867 07 -9,487 31	-170,000 02	RI2	0 03607346 0 00000000 0 00000000 0 00000000 0 000000	-9,433 38	0 00 0 00 0 00 0 00	-9,290 69
398107	08/17		90,939	2 876	MKTG MTT OKERRF OKEXCS OKMARG OKPROD 261,504 70	-6,537 62 0 00 -179 60 -170 62 -13 66 -3,592 05 NFXMC MKT	169,999 64	RI2	0 00000000 0 03607345 0 03607346 0 03607346 0 03607346 0 03607346	9,433 38	0 00 -6 48 -6 15 -0 48 -129 58	9,290 69
TINA 5H-23X GARVIN, OK U 03607346		MCF 1 0223			MCM MFL MGT MKTG OKERRF OKERRF OKEXCS OKMARG	34,567 69 37,867 07 9,467 31 6,537 62 0 00 179 60 170 62 13 66			0 00000000 0 00000000 0 00000000 0 000000		0 00 0 00 0 00 0 00 6 48 6 15 0 48	
398107 TINA 5H-23X GARVIN, OK 0 03607346	08/17	N GAL	-826,207	0 438	OKPROD -361,474 47 MKTG MPROC OKERRF	3,592 05 NFXMC MKT -9,036 86 -44,455 40 -317 02	-302,255 17	RI2	0 03607346 0 03607346 0 00000000 0 00000000 0 03607346	-13,039 63	129 58 0 00 0 00 -11 43	-12,788 63
398107 TINA 5H-23X GARVIN, OK 0 03607346	08/17	N GAL	826,207	0 438	OKEXCS OKPROD 361,474 47 MKTG MPROC	-301 17 -5,340 38 NEXMC MKT 9,036 86 44,455 40	302,254 65	RI2	0 03607346 0 03607346 0 03607346 0 00000000 0 00000000	13,039 63	-10 86 -228 71 0 00 0 00	12,785 63
398107 TINA 5H-23X GARVIN, OK 0 03607346	08/17	o BBLS	-14,476	46 662	OKERRF OKEXCS OKPROD -675,461 81 TAX	317 02 301 17 6,340 38 -14,877 05	-660,584 76	RI2	0 03607346 0 03607346 0 03607346 0 03607346 0 03607346	-24,366 23	11 43 10 86 228 71 -536 68	-23,829 55
398107 TINA 5H-23X GARVIN, OK 0 03607346	08/17	0 BBLS	-3	46 711	-134 06 TAX	-2 95	-131 11	RI2	0 03607346 0 03607346	-4 84	-0 10	-4 74
398107 TINA 5H-23X GARVIN, OK 0 03607346	08/17	O BBLS	14,476	46 662	675,461 81 TAX	14 <u>.</u> 877 05	660,584 76	RI2	0 03607346 0 03607346	24,366 23	536 68	23,829 55
398107 TINA 5H-23X GARVIN, OK 0 03607346	08/17	o BBLS	. 3	46 711	134 06 TAX	2 95	131 11	RI2	0 03607346	4 84	0 10	474
398107 TINA 5H-23X GARVIN, OK 0 03607346	09/17	G MCF 1 0244	-86,700	3 046	-264,105 71 MCM MFL MKTG OKERRF OKEXCS OKMARG OKPROD	NFXMC MKT -32,733 77 -38,764 63 -8,955 29 -6,602 64 0 00 -183 65 -174 47 -13 02 -3,673 04	-173,904 99	RI2	0 03607346 0 0000000 0 0000000 0 0000000 0 0000000	-9,527 21	0 00 0 00 0 00 0 00 -6 64 -6 28 -0 46 -132 52	

Newfield Mid-Continent 4 Waterway Square Place Suite 100 The Woodlands Texas 77380 Owner Relations 281-210-3348 868-415-4470 toll free owner-relations@newfield com Call Center Hours M-Th 8 00AM CST - 3 30PM CST F 8 00AM CST - 12 00PM CST

MARY & JAMES HARRISON FOUNDATION								
Owner Number	118340 - 1							
Check Number	1892075							
Remit Number	2042666							
Date	06/29/18							
	Page 61 of 86							

Lease Number	Prod	Product	MKT Volume	Price	MKT Gross	Deducts	MKT Net	Тур	<u>.                                    </u>	Owner Gross	Owner Deduct	
Lease Name County, State	Date mm/y	UOM	,		Ded Code			1.10	Payment Decimal	Owner Gross	r Owner Deduct	Owner Net
Entitled Interest 398107	09/17		86,700	3 046	001405 74							
TINA 5H-23X GARVIN, OK 0 03607346	0.571	MCF 1 0244	86,700	3046	264,105 71 MCM MFL	32,733 77	,	2 Ri2	0 000000000	9,527 21	0.00	
					MGT MKTG MTT	38,764 63 8,955 29 6,602 64 0 00	1		0 00000000 0 00000000 0 00000000 0 000000		0.00 0.00 0.00	
					OKERRF OKEXCS OKMARG	183 65 174 47 13 02			0 03607346 0 03607346 0 03607346		0 00 6 84 6 28 0 46	ļ
398107 TINA 5H-23X GARVIN, OK	09/17	N GAL	-777,384	0 490	OKPROD -380,949 68	3,673 04 NFXMC MKT	i]	RI2	0 03607346	-13,742 17	132 52	-13,480 2
0 03607346 398107	09/17				MKTG MPROC OKERRF OKEXCS OKPROD	-9,523 74 -50,099 43 -330 85 -314 31 -6,617 01			0 00000000 0 00000000 0 03607346 0 03607346 0 03607346		0 00 0 00 -11 92 -11 33 -238 69	
TINA 5H-23X GARVIN, OK 0 03607346	09/17	GAL	777,384	0 490	380,949 68 MKTG MPROC	9,523 74 50,099 43		RI2	0 03607346	13,742 17	0.00	13,480 2,
398107	09/17	0	-11,956	48 528	OKERRF OKEXCS OKPROD -580,208 24	330 85 314 31 6,617 01		812	0 0000000 0 03607346 0 03607346 0 03607346 0 03607346	-20,930 11	0 00 11 92 11 33 238 69	~ ~ ~ ~
TINA 5H-23X GARVIN, OK 0 03607346		BBLS			TAX	-12,777 42	-		0 03607346	-20,000 11	-460 92	-20,469 19
398107 TINA 5H-23X GARVIN, OK	09/17	O BBLS	-4	48 577	-202.08		-197 63	RI2	0 03607346	-7 29		-7 13
0 03607346	09/17	0	11,956	48 528	TAX	-4 45			0 03607346		-0 16	
TINA 5H-23X GARVIN, OK 0 03607346		BBLS	11,950	40 526	580,208 24 TAX	12,777 42	567,430 82	RI2	0 03607346 0 03607346	20,930 11	460 92	20,469 19
398107 TINA 5H-23X GARVIN, OK 0 03607346	09/17	O BBLS	4	48 577	202.08 TAX	4 45	197 63	RI2	0 03607346 0 03607346	7 29	0 16	7 13
398107 TINA 5H-23X	10/17	G MCF	-79,519	2 920	-232,221 65	NFXMC MKT	-152,910 72	RI2	0 03607346	-8,377 04		-8,248 75
GARVIN, OK 0 03607346 398107 TINA 5H-23X	10/17	1 0244 G MCF	79,519	2 920	MCM MFL MGT MKTG MTT OKERRF OKEXCS OKMARG OKPROD 232,221 65	-29,687 96 -32,968 22 -8,083 92 -5,805 54 0 00 -161 48 -153 41 -11 94 -3,229 63 NFXMC MKT	152,910 39	RI2	0 00000000 0 00000000 0 00000000 0 000000	8,377 04	0 00 0 00 0 00 0 00 -5 82 -5 53 -0 43 -116 51	8,248 75
GARVIN. OK 0 03607346		1 0244			MCM MFL MGT MKTG MTT OKERRF OKEXCS OKMARG	29,687 96 32,968 22 8,083 92 5,805 54 0 00 161 48 153 41 11 94			0 00000000 0 00000000 0 00000000 0 000000		0 00 0 00 0 00 0 00 5 82 5 53 0 43	
398107 TINA 5H-23X GARVIN, OK	10/17	N GAL	-688,245	0 510	OKPROD -350,670 15	3,229 63 NFXMC MKT	-289,897 32		0 03607346 0 03607346	·12,649 8 <del>9</del>	116 51	-12,409 05
0 03607346 398107	10/17	N	688,245	0 510	MKTG MPROC OKERRF OKEXCS OKPROD 350,670 15	-8,766 75 -46,524 79 -304 16 -268 94 -6,062 91	200 000 00		0 0000000 0 00000000 0 03607346 0 03607346 0 03607346		0 00 0 00 -10 98 -10 42 -219 44	
TINA 5H-23X SARVIN, OK 0 03607346		GAL	000,240		350,670 15 MKTG MPROC	NFXMC MKT 8,766 75 46,524 79	269,696 82		0 03607348	12,649 89	0.00	12,409 05
98107 TNA 5H-23X	10/17	O BBLS	-10,045	49 860	OKERRF OKEXCS OKPROD -500,824 72	46,52479 30415 28894 6,08291	-489,796 46		0 0000000 0 03607346 0 03607346 0 03607346 0 03607346	-18,066 46	0 00 30 98 10 42 219 44	-17,668 62
3ARVIN, OK 03607346					TAX	11,028 26			0 03607346		-397 84	

Newfield Mid-Continent 4 Waterway Square Place Suite 100 The Woodlands Texas 77380 Owner Relations 281-210-3348 886-415-4470 toll free owner-relations@newfield com Call Center Hours M-Th 8 00AM CST - 3 30PM CST F 8 00AM CST - 12 00PM CST

MARY & JAMES HARRISC	N FOUNDATION
Owner Number	118340 - 1
Check Number	1892075
Remit Number	2042666
Date	06/29/18
	Page 62 of 86

Lease Number Lease Name	Prod	Product	MKT Volume	Рисе	MKT Gross	Deducts	MKT Net	Туре	Payment	Owner Gross	Owner Deduct	Owner Net
County, State Entitled Interest	Date mm/yy	U O M Factor			Ded Code				Decimal			
398107 TINA 5H-23X	10/17	O BBLS	0	49 903	-15 47		-15 13	RI2	0 03607346	-0 54		-0 53
GARVIN, OK 0 03607346		DDLJ			TAX	-0 34			0 03607346		-0 01 .	
398107	10/17	0	10,045	49 860	500,824 72		489,796 46	RI2	0 03607346	18,066 46		17,668 62
TINA 5H-23X GARVIN, OK 0 03607346		BBLS			TAX	11,028 26			0 03607346		397 84	
398107	10/17	0	0	49 903	15 47		15 13	RI2	0 03607346	0 54	1 1	0 53
TINA 5H-23X GARVIN, OK 0 03607346		BBLS			ΤΑΧ	0 34			0 03607346		0 01	
398107 TINA 5H-23X	11/17	G MCF	-64,564	2 993	-193,212.61	NFXMC MKT	-133,074 98	RI2	0 03607346	-6,969 85	1 1	6,858 42
GARVIN, OK 0 03507346		1 0642			MCM MFL MGT MKTG OKERRF OKERCS OKMARG OKPROD	-22,227 61 -24,619 71 -6,028 16 -4,830 32 0 00 -140 34 -133 32 -9 70 -2,806 74			0 00000000 0 00000000 0 00000000 0 000000		0 00 0 00 0 00 0 00 -5 05 -4 80 -0 35 -101 23	
398107 TINA 5H-23X	11/17	G MCF	64,564	2 993	193,212 61	NFXMC MKT	133,074 71	RI2	0 03607346	6,969 85		6,858 42
0 03607346		1 0642			MCM MFL MKTG MKTG OKERRF OKERCS OKMARG OKPROD	22,227 61 24,619 71 6,028 16 4,830 32 0 00 140 34 133 32 9 70 2,806 74			0 00000000 0 00000000 0 00000000 0 000000		0 00 0 00 0 00 0 00 5 05 4 80 0 35 101 23	
398107 TINA 5H-23X	11/17	N GAL	-402,623	0 605	-243,486 61	NFXMC MKT	-198,947 06	RI2	0 03607346	-8,783 40	] ]	-8,618 10
GARVIN, OK 0 03607346 398107	11/17	พ	402,623	0 605	MKTG MPROC OKERRF OKEXCS OKPROD 243,486 61	-6,087 17 -34,699 04 -208 79 -198 35 -4,175 75 NFXMC MKT	198,946 72	RI2	0 00000000 0 00000000 0 03607346 0 03607346 0 03607346 0 03607346	8,783 40	0 00 0 00 -7 52 -7 15 -150 63	8,618 10
TINA 5H-23X GARVIN, OK 0 03607346		GAL	1		MKTG MPROC OKERRF OKEXCS OKPROD	6,087 17 34,699 04 208 79 198 35 4,175 75	440.070.05	0.0	0 00000000 0 00000000 0 03607346 0 03607346 0 03607346	46 457 74	0 00 0 00 7 52 7 15 150 63	45 447 40
398107 TINA 5H-23X GARVIN, OK 0 03607346	11/17	O BBLS	-7,767	. 55 172	-428,506 76 TAX	-9,432 91	-419,073 85	RI2	0 03607346 0 03607346	-15,457 74	-340 28	-15,117 46
398107	11/17	0	10	55 223	-1,049 78		-1,026 67	RI2	0 03607346	-37 86		-37 04
TINA 5H-23X GARVIN, OK 0 03607346		ÉBLS	-10	00 220	TAX	-23 11	1,020 01		0 03607346		-0 82	0101
398107	11/17	0	7,767	55 172	428,506 76		419,073 85	RI2	0 03607346	15,457 74		15,117.46
TINA 5H-23X GARVIN, OK 0 03607346		BBLS		:	TAX	9,432 91			0 03607346		340 28	
398107 TINA 5H-23X GARVIN, OK 0 03607346	11/17	o BBLS	19	55 223	1,049 78 TAX	23 11	1,026 67	RI2	0 03607346 0 03607346	37 86	0 62	37 04
398107	12/17	G	-8,042	3 077	-24,744 25	NFXMC MKT	-17,218 94	RI2	0 03607346	-692 62		-878 24
TINA 5H-23X GARVIN, OK 0 03607346		MCF 1 0642			MCM MFL MGT MKTG OKERRF OKEXCS OKMARG OKMARG	-2,722 05 -3,126 07 -743 22 -618 61 0 00 -18 15 -17 25 -1 21 -363 06			0 00000000 0 00000000 0 00000000 0 000000		0 00 0 00 0 00 0 00 0 00 -0 64 -0 61 -0 05 -13 08	

Newfield Mid-Continent 4 Waterway Square Place Suite 100 The Woodlands Texas 77380 Owner Relations 281-210-3348 866-415-4470 toll free owner-relations@newfield.com Call Center Hours M-Th 8 00AM CST - 3 30PM CST F 8 00AM CST - 12 00PM CST

MARY & JAMES HARRIS	SON FOUNDATION
Owner Number	118340 - 1
Check Number	1892075
Remit Number	2042666
Date	06/29/18
	Page 63 of 86

Lease Number			MKT Volume	Price	MKT Gross	Deducts	MKT Net	Turk				
Lease Name	Prod Date	Product U O M	Anni Tolanc	1	MICE GIUSS	Deducts	WIKT NET	Туре	Раутел	Owner Gross	Owner Deduct	Owner Net
County, State	mm/y			1 1	Ded Code			1	Decimal			
Entitled Interest 398107		1					<u> </u>	I				_
TINA 5H-23X	12/17	G MCF	8,042	3 077	24,744 25	NFXMC MKT	17,218 90	RI2	0 03607346	892 62	-	878 2
GARVIN, OK		1 0642			MCM	2,722.05			0 000000000		0.00	
0 03607346					MFL	3,126 07			0 00000000		0.00	
		1			MGT	743 22	[		0 00000000		000	
					MKTG	618 61			0 000000000		0.00	
					MTT OKERRF	0 00 18 15			0.00000000		0.00	
					OKEXCS	17 25			0 03607346		064	
		1			OKMARG	1 21			0 03607346		0 05	
398107	4047			[ [	OKPROD	363 06	ļ.		0.03607346		13 08	
TINA 5H-23X	12/17	N GAL	-49,189	0 562	-27,626.06	NFXMC MKT	-22,188 89	RI2	0 03607346	-996 56		-978 1:
GARVIN, OK					MKTG	-690 65			0.00000000			
0 03607346		i			MPROC	-4,329 27			0 0000000000000000000000000000000000000		0 00 0 00 0 00 0 00 0 00 0 00 0 00 0 0 0	
					OKERRF	-23 30		1	0 03607346		-0 83	
					OKEXCS	-22 13			0 03607346		-0 78	
398107	12/17	N	40.490	0.000	OKPROD	-465 94			0 03607346		-16 82	
TINA 5H-23X	1217	GAL	49,189	0 562	27,626.06	NFXMC MKT	22,188 85	RI2	0 03607346	996 56		978 13
GARVIN, OK		0.12			мкто	690 65			0 000000000		0.00	
0 03607346					MPROC	4,329 27	]		0 00000000		000	
1					OKERRF	23 30		1	0 03607346		0.83	
1					OKEXCS	22 13			0 03607346		0 78	
398107	12/17	0	1.063	56 570	OKPROD	465,94	50 004 40	-	0 03607346		16 82	
TINA 5H-23X	1.2.1	BBLS		30 370	-60,148.09		-58,824 12	RI2	0 03607346	-2,169 74		-2,121 98
GARVIN, OK					TAX	-1,323 97			0 03607346		-47 76	
0 03607346						**					-47.75	
398107	1.047			l					( I	. ]	.	
TINA 5H-23X	12/17	BBLS	1,063	56 570	60,148.09		58,824 12	Ri2	0 03607346	2,169 74	· 1	2,121 98
GARVIN, OK		0000		!	TAX	1,323 97			0 03607346		47.70	
0 03607346					100	1,020.01			0 03007340		47 76	
		}										
398107 TINIA ELL 22Y	01/18		-53,414	3 082	-164,638 21	NFXMC MKT	-113,746 50	RI2	0 03607346	-5,939 08		-5,843 82
TINA 5H-23X GARVIN, OK		MCF 1 0642			41514	10.011.03						
0 03607346		10042			MCM MFL	-18,811 97 -20,799 30			0.00000000		0 00	
					MGT	-5,084 64			0 000000000		0 00 0 0 0	
					MKTG	4,115,96			0 000000000		0.00	
	ļ				MTT	0.00			0 00000000		0 00	
					OKERRF	-119 94			0 03607346		-4 32	
		!			OKEXCS OKMARG	-113 95 -6 02			0 03607346		-4 11	
					OKPROD	-2,398.85			0 03607346 0 03607346		-0 29	
398107	01/18	G I	53,414	3 082	164,638 21	NEXMC MKT	113,746 27	RI2	0 03607348	5,939 08	-86 54	5 8 4 2 9 2
TINA 5H-23X		MCF						102	0 0000 040	3,535.00		5,843 82
GARVIN, OK 0 03607346		1 0642			MCM	18,811 97			0 000000000		0 00	
0 03007340		1			MFL	20,799 30			0 00000000	ĺ	0.00	
					MGT MKTG	5,084 64	ĺ		0 00000000		0.00	
					MIT	4,115.98			0 00000000		0 00 0	
					OKERRE	119 94			0 03607346	1	4 32	
					OKEXCS	113 95			0 03607346		4 11	
					OKMARG :	8 02			0 03607346		0 29	
398107	01/18	N	-326,707	0 572	OKPROD -186,739 74	2,398 85	150 700 00	Dia	0 03607346		<b>86 54</b>	
TINA 5H-23X	1,00	GAL	-320,707	0.572	-100,73974	NFXMC MKT	150,792 32	RI2	0 03607346	-6,736 34		-6,611 01
GARVIN, OK					MKTG	-4,668 49			0 00000000	[	0.00	
0 03607346					MPROC	-28,440 47			0 00000000		0.00	
					OKERRF	-158 30	İ		0 03607346		-5 71	
					OKEXCS	-150 38 -3,165 99			0 03607346		-5 42	
									0 03607346		-114 20	
398107	01/18	N	326 707	0.572	OKPROD		150 702 05	in l	a assessment	_ = = a a a . 1	1	A
TINA 5H-23X	01/18	N GAL	326,707	0 572	0KPROD 186,739 74	NFXMC MKT	150,792 05	Ri2	0 03607346	6,736 34		6,611 01
TINA 5H-23X GARVIN, OK	01/18		326,707	0 572	186,739 74 MKTG	NFXMC MKT 4,668 49	150,792 05	Riz	0 00000000	6,736 34	0.00	6,611 01
TINA 5H-23X	01/18		326,707	0 572	186,739 74 MKTG MPROC	NFXMC MKT 4,668 49 28,440 47	150,792 05	RI2	0 00000000	6,736 34	0.00	6,611 01
TINA 5H-23X GARVIN, OK	01/18		326,707	0 572	186,739 74 MKTG MPROC OKERRF	NFXMC MKT 4,668 49 28,440 47 158 30	150,792.05	Ri2	0 00000000 0 00000000 0 03607346	6,736 34	0 00 5 71	6,611 01
TINA 5H-23X GARVIN, OK	01/18		326,707	0 572	186,739 74 MKTG MPROC OKERRF OKEXCS	NFXMC MKT 4,668 49 28,440 47 158 30 150 38	150,792.05	Ri2	0 00000000 0 00000000 0 03607346 0 03607346	6,736 34	0 00 5 71 5 42	6,611 01
TINA 5H-23X GARVIN, OK 0 03607346 398107	01/18	GAL			186,739 74 MKTG MPROC OKERRF OKEXCS OKPROD	NFXMC MKT 4,668 49 28,440 47 158 30			0 00000000 0 00000000 0 03607346 0 03607346 0 03607346		0 00 5 71	·
TINA 5H-23X GARVIN, OK 0 03607346 398107 TINA 5H-23X		GAL	326,707 -6,671		186,739 74 MKTG MPROC OKERRF OKEXCS	NFXMC MKT 4,668 49 28,440 47 156 30 150 38 3,165 99			0 00000000 0 00000000 0 03607346 0 03607346	6,736 34	0 00 5 71 5 42	6,611 01 -14,705 26
TINA 5H-23X GARVIN, OK 0 03607346 398107 TINA 5H-23X GARVIN, OK		GAL			186,739 74 MKTG MPROC OKERRF OKEXCS OKPROD	NFXMC MKT 4,668 49 28,440 47 158 30 150 38			0 00000000 0 00000000 0 03607346 0 03607346 0 03607346		0 00 5 71 5 42	·
TINA 5H-23X GARVIN, OK 0 03607346 398107 TINA 5H-23X		GAL			186,739 74 MKTG MPROC OKERRF OKEXCS OKPROD -416,820 14	NFXMC MKT 4,668 49 28,440 47 156 30 150 38 3,165 99 -9,172 55			0 00000000 0 00000000 0 03607346 0 03607346 0 03607346 0 03607346		0 00 5 71 5 42 114 20	·
TINA 5H-23X GARVIN, OK 0 03607346 398107 TINA 5H-23X GARVIN, OK 0 03607346	01/18	GAL O BBLS	-6,671	62 484	186,739 74 MKTG MPROC OKERRF OKEXCS OKPROD -416,820 14 TAX	NFXMC MKT 4,668 49 28,440 47 156 30 150 38 3,165 99	-407,647 59	RI2	0 00000000 0 00000000 0 03607346 0 03607346 0 03607346 0 03607346 0 03607346	-15,036 15	0 00 5 71 5 42 114 20	-14,705 26
TINA 5H-23X GARVIN, OK 0 03607346 398107 TINA 5H-23X GARVIN, OK	01/18	GAL O BBLS O	-6,671		186,739 74 MKTG MPROC OKERRF OKEXCS OKPROD -416,820 14	NFXMC MKT 4,668 49 28,440 47 156 30 150 38 3,165 99 -9,172 55	-407,647 59	RI2	0 00000000 0 00000000 0 03607346 0 03607346 0 03607346 0 03607346		0 00 5 71 5 42 114 20	·
TINA 5H-23X GARVIN, OK 0 03607346 398107 TINA 5H-23X GARVIN, OK 0 03607346 398107 TINA 5H-23X GARVIN, OK	01/18	GAL O BBLS	-6,671	62 484	186,739 74 MKTG MPROC OKERRF OKEXCS OKPROD -416,820 14 TAX -145 08	NFXMC MKT 4,668 49 28,440 47 156 30 150 38 3,165 99 -9,172 55	-407,647 59	RI2	0 00000000 0 00000000 0 03607346 0 03607346 0 03607346 0 03607346 0 03607346	-15,036 15	0 00 5 71 5 42 114 20 -330 89	-14,705 26
TINA 5H-23X GARVIN, OK 0 03607345 398107 TINA 5H-23X GARVIN, OK 0 03607346 398107 TINA 5H-23X	01/18	GAL O BBLS O	-6,671	62 484	186,739 74 MKTG MPROC OKERRF OKEXCS OKPROD -416,820 14 TAX	NFXMC MKT 4,668 49 28,440 47 156 30 150 38 3,165 99 -9,172 55	-407,647 59	RI2	0 00000000 0 00000000 0 03607346 0 03607346 0 03607346 0 03607346 0 03607346	-15,036 15	0 00 5 71 5 42 114 20	-14,705 26
TINA 5H-23X GARVIN, OK 0 03607346 398107 TINA 5H-23X GARVIN, OK 0 03607346 398107 TINA 5H-23X GARVIN, OK 0 03607346	01/18 01/18	GAL D BBLS BBLS	-6,671 -2	62 484 62 534	186,739 74 MKTG MPROC OKERRF OKEXCS OKPROD -416,820 14 TAX -145 08 TAX	NFXMC MKT 4,668 49 28,440 47 156 30 150 38 3,165 99 -9,172 55	-407,647 59	RI2	0 00000000 0 00000000 0 03607346 0 03607346 0 03607346 0 03607346 0 03607346	-15,036 15	0 00 5 71 5 42 114 20 -330 89	-14,705 26
TINA 5H-23X GARVIN, OK 0 03607346 398107 TINA 5H-23X GARVIN, OK 0 03607346 398107 TINA 5H-23X GARVIN, OK 0 03607346 398107	01/18 01/18	GAL D BBLS BBLS O	-6,671 -2	62 484	186,739 74 MKTG MPROC OKERRF OKEXCS OKPROD -416,820 14 TAX -145 08	NFXMC MKT 4,668 49 28,440 47 156 30 150 38 3,165 99 -9,172 55	-407,647 59 .141 89	RI2 RI2	0 00000000 0 00000000 0 03607346 0 03607346 0 03607346 0 03607346 0 03607346	-15,036 15	0 00 5 71 5 42 114 20 -330 89	-14,705 26
TINA 5H-23X GARVIN, OK 0 03607346 398107 TINA 5H-23X GARVIN, OK 0 03607346 398107 TINA 5H-23X GARVIN, OK 0 03607346	01/18 01/18	GAL D BBLS BBLS	-6,671 -2	62 484 62 534	186,739 74 MKTG MPROC OKERRF OKEXCS OKPROD -416,820 14 TAX -145 08 TAX	NFXMC MKT 4,668 49 28,440 47 156 30 150 38 3,165 99 -9,172 55	-407,647 59 .141 89	R12 R12 R12	0 00000000 0 0000000 0 03607346 0 03607346 0 03607346 0 03607346 0 03607346 0 03607346 0 03607346	-15,036 15 -5 23	0 00 5 71 5 42 114 20 -330 89	-14,705 26 -5 12

Newfield Mid-Continent 4 Waterway Square Place Suite 100 The Woodlands Texas 77380 Owner Relations 281-210-3348 866-415-4470 toll free owner-relations@newfield.com Call Center Hours M-Th 8 00AM CST - 3 30PM CST F 8 00AM CST - 12 00PM CST

MARY & JAMES HARRIS	ON FOUNDATION
Owner Number	118340 - 1
Check Number	1892075
Remit Number	2042666
Date	06/29/18
	Page 64 of 86

Lease Number	Prod	Product	MKT Volume	Price	MKT Gross	Deducts	MKT Net	Туре	Payment	Owner Gross	Owner Deduct	Owner Net
Lease Name County, State	Date	UOM			Ded Code				Decimal			
Entitled Interest	mm/yy	Factor										
398107	01/18	0	2	62 534	145 08		141 89	RI2	0 03607346	5 23		5 12
TINA 5H-23X GARVIN, OK 0 03607346		BBLS			TAX	3 19			0 03607346		0 11	
398107 TINA 5H-23X	02/18	G MCF	-49,564	3 012	-149,271 74	NFXMC MKT	-103,136 67	RI2	0 03607346	-5,384 74		-5,298 36
GARVIN, OK 0 03607346	-	1 0642			MCM MFL MGT MKTG MTT OKERRF OKERRF OKEXCS OKMARG	-17,199 47 -18,659 24 -4,658 53 -3,731 79 -000 -108 75 -103 32 -7 44			0 0000000 0 00000000 0 00000000 0 000000		0 00 0 00 0 00 -3 92 -3 72 -3 72 -0 26	
398107 TINA 5H-23X	02/18	G MCF	49,564	3 012	OKPROD 149,271 74	-2,175 09 NFXMC MKT	103,136 46	RI2	0 03607346 0 03607346	5,384 74	-78 48	5,298 36
GARVIN, OK 0 03607346		1 0642			MCM MFL MKTG MKTG OKERRF OKEXCS OKMARG OKPROD	17,199 47 18,659 24 4,658 53 3,731 79 0 00 108 75 103 32 7 44 2,175 09			0 00000000 0 00000000 0 00000000 0 000000		0 00 0 00 0 00 0 00 0 00 3 92 3 72 0 26 78 48	
398107	02/18	N	-293,010	0 528	-154,819 37	NFXMC MKT	-119,826 38	RI2	0 03607346	-5,584 88		-5,485 18
TINA 5H-23X GARVIN, OK 0 03607346		GAL			MKTG MPROC	-3,870 48 -28,885 73 -125 93			0 00000000 0 00000000 0 03607346		0 00 0 00 -4 54	
398107 TINA 5H-23X	02/18	N GAL	293,010	0 528	OKERRF OKEXCS OKPROD 154,819 37	-125 95 -119 64 -2,518 67 NFXMC MKT	119,826 16	RI2	0 03607346 0 03607346 0 03607346 0 03607346	5,584 88	-4 31 -90 85	5,485 18
GARVIN, OK 0 03607346		GAL			MKTG MPROC OKERRF OKEXCS OKPROD	3,870 48 26,885 73 125 93 119 64 2,518 67			0 00000000 0 00000000 0 03607346 0 03607346 0 03607346	s.	0 00 0 00 4 54 4 31 90 85	
398107 TINA 5H-23X GARVIN, OK 0 03607346	02/18	O BBLS	-5,965	61 143	-364,086 47 TAX	-8,012 54	-356,073 93	RI2	0 03607346 0 03607346	-13,133 89	-289 05	-12,844 84
398107 TINA 5H-23X GARVIN, OK 0 03607346	02/18	0 BBLS	-5	61 194	-303 52 TAX	-6 68	-296 84	RI2	0 03607346 0 03607346	-10 95	-0 24	-10 71
398107 TINA 5H-23X GARVIN, OK	02/18	o BBLS	5,955	61 143	364,086 47 TAX	8,012 54	356,073 93	RI2	0 03607346	13,133 89	289 05	12,844 84
0 03607346						0,012.04						
398107	02/18	0	5	61 194	303 52		296 84	RI2	0 03607346	10 95		10 71
TINA 5H-23X GARVIN, OK 0 03607346		BBLS			TAX	6 68			0 03607346		0 24	
398107 TINA 5H-23X GARVIN, OK	03/18	G MCF 1 0642	-60,591	2 276	-137,884 20 MCM	NFXMC MKT	-88,265 75	RI2	0 03607346	-4,973 96	0.00	-4,899 78
0 03607346 398107	03/18	G	60,591	2 276	MFL MFL MGT MKTG OKERRF OKEXCS OKMARG OKMARG 0KPROD 137,884 20	-27,344 65 -17,452 14 -5,787 10 -3,447 11 0 00 -93 30 -88 64 -9 10 -1,866 00 NFXMC MKT	88,265 55	RI2	0 00000000 0 00000000 0 00000000 0 000000	4,973 96	000 000 000 -338 -319 -032 -6731	4,899 78
TINA 5H-23X GARVIN, OK 0 03607346		MCF 1 0642	·		MCM MFL MGT MKTG OKERRF OKERCS OKMARG OKPROD	21,344 83 17,452 14 6,787 10 3,447 11 0 00 93 30 88 64 9 10 1,866 00			0 00000000 0 00000000 0 00000000 0 000000		0 00 0 00 0 00 0 00 3 36 3 19 0 32 67 31	

Newfield Mid-Continent 4 Waterway Square Place Surie 100 The Woodlands Texas 77380 Owner Relations 281-210-3348 866-415-4470 toll free owner-relations@newfield.com Call Center Hours M-Th 8 00AM CST - 3 30PM CST F 8 00AM CST - 12 00PM CST

MARY & JAMES HARRIS	ON FOUNDATION
Owner Number	118340 - 1
Check Number	1892075
Remit Number	2042666
Date	06/29/18
	Page 65 of 86

Lease Number Lease Name	. Prod	Product	MKT Volume	Price	MKT Gross	Deducts	MKT Net	Туре	Payment	Owner Gross	Owner Deduct	Owner Net
County, State Entriled Interest	Date mm/yy	U O M Factor			Ded Code				Decimal			
398107 TINA 5H-23X	03/18	<u> </u>	-373,454	0 512	-191,033 95	NFXMC MKT	-153,098 69	L. RI2	0 03607346	-6,891 26	 	-6,763 97
GARVIN, OK 0 03607346					MKTG MPROC OKERRF OKEXCS OKPROD	-4,775 85 -30,281 76 -160 75 -152 71 -3,215 04			0 00000000 0 00000000 0 03607346 0 03607346 0 03607346		0 00 0 00 -5 79 -5 51 -115 99	
398107 TINA 5H-23X GARVIN, OK 0 03607346	03/18	N GAL	373,454	0 512	191,033 95 MKTG MPROC OKERRF	NFXMC MKT 4,775 85 30,281 76 160 75	153,098 41	RI2	0 03607346 0 00000000 0 00000000 0 03607346	6,891 26	0 00 0 00 5 79	6,763 97
398107 TINA 5H-23X GARVIN, OK 0 03607346	03/18	o BBLS	-6,471	61 886	OKEXCS OKPROD -400,447 09 TAX	152 71 3,215 04 -8,812 46	-391,634 63	RI2	0 03607346 0 03607346 0 03607346 0 03607346	-14,445 51	5 51 115 99 -317 90	-14,127 61
398107 TINA 5H-23X GARVIN, OK	03/18	O BBLS	-6	61 937	-393 30 TAX	-8 66	-384 64	RI2	0 03607346	-14 17	0.21	-13 86
0 03607346						-000		ĺ	0 03007 340		-0 31	
398107 TINA 5H-23X GARVIN, OK	03/18	o BBLS	6,471	61 586	400,447 09 TAX	8,812 46	391,634 63	RI2	0 03607346	14,445 51	317 90	14,127 61
0 03607346												
396107 TINA 5H-23X GARVIN, OK 0 03607346	03/18	O BBLS	6	61 937	393 30 TAX	8 66	384 64	RI2	0 03607346 0 03607346	14 17	031	13 86
398107	04/18	G .	52 975	2.070	400.000.01							
TINA 5H-23X GARVIN, OK 0 03607346		MCF 1 0202	53,875	2 020	108,620 01 MCM MFL	NFXMC MKT 19,955 78 14,942 38	64,640 83	RI2	0 03607346 0 00000000 0 00000000	3,925 49	0 00 0 00	3,870 92
398107	04/18	G	53,875	2 020	MGT MKTG MTT OKERRF OKEXCS OKMARG OKPROD	5,419 39 2,720 50 0 00 68 50 65 08 8 09 1,370 05		i	0 00000000 0 00000000 0 00000000 0 03607346 0 03607346 0 03607346 0 03607346		0 00 0 00 2 48 2 36 0 29 49 44	
TINA 5H-23X GARVIN, OK 0 03607346		MCF 1 0202	55,673	2 0 2 0	108,820 01 MCM MFL MGT MKTG MTT OKERRF	NFXMC MKT 19,955 78 14,942 38 5,419 39 2,720 50 0 00 68 50	64,640 83	RI2	0 03607346 0 00000000 0 00000000 0 00000000 0 000000	3,925 49	0 00 0 00 0 00 0 00 0 00 2 48	3,870 92
398107 TINA 5H-23X		G MCF	-53,875	2 020	OKEXCS OKMARG OKPROD -108,820 01	65 08 8 09 1,370 05 NFXMC MKT	-64,640 83	RI2	0 03607346 0 03607346 0 03607346 0 03607346	-3,925 49	2 36 0 29 49 44	-3,870 92
GARVIN, OK 0 03607346		1 0202	2		MCM MFL MGT MKTG MTT OKERRF OKEXCS	-19,955 78 -14,942 38 -5,419 39 -2,720 50 0 00 -68 50 -65 08			0 00000000 0 00000000 0 00000000 0 000000		0 00 0 00 0 00 0 00 -2 48 -2 35	
398107 TINA 5H-23X	04/18	N GAL	429,833	0 456	OKMARG OKPROD 200,280 98	-6 09 -1,370 05 NFXMC MKT	161,813 31		0 03607346 0 03607346	7,224 82	-2 38) -0 29 -49 44	7,090 36
3ARVIN, OK 1 03607346		ļ			MKTG MPROC OKERRF OKEXCS OKPROD	5,007 02 30,414 42 169 87 161 37 3,397 33		1	6 0000000 0 0000000 0 03607346 0 03607346 0 03607346		0 00 0 00 6 11 5 81 122 54	
398107 FINA 5H-23X	04/18	N GAL	-429,833	0 466	-200,280 98	NFXMC MKT	-161,813 31		0 03607346	-7,224 82	122.34	-7,090 36
3ARVIN, OK ) 03607346					MKTG MPROC OKERRF OKEXCS OKPROD	-5,007 02 -30,414 42 -169 87 -161 37 -3,397 33			0 00000000 0 00000000 0 03607346 0 03607346 0 03607346		0 00 0 00 -6 11 -5 81 -122 54	

Newfield Mid-Continent 4 Waterway Square Place Suite 100 The Woodlands Texas 77380 Owner Relations 281-210-3348 866-415-4470 toll free owner-relations@newlield.com Call Center Hours M-Th & DOAM CST - 3 30PM CST F 8 00AM CST - 12 00PM CST

MARY & JAMES HARRIS	ON FOUNDATION
Owner Number	118340 - 1
Check Number	1892075
Remit Number	2042666
Date	06/29/18
	Page 66 of 86

Lease Number	Prod	Developed	MKT Volume	Price	MKT Gross	Deducts	MKT Net	Туре	Deserved	Owner Gross	Owner Deduct	Owner Net
Lease Name County, State Entitled Interest	Date mm/yy	Product U O M Factor			Ded Code				Payment Decimal	ĺ		
398107	04/18	N	429,833	0 466	200,280 98	NFXMC MKT	161,813.03	RI2	0 03607346	7,224 82		7,090 36
TINA 5H-23X GARVIN, OK 0 03607346 398107 TINA 5H-23X GARVIN, OK 0 03807346	04/18	GAL O BBLS	5,363	65 303	MKTG MPROC OKERRF OKEXCS OKPROD 350,249 72 TAX	5,007 02 30,414 42 169 87 161 37 3,397 33 7,706 75	342,542 97	RI2	0 00000000 0 00000000 0 03607346 0 03607346 0 03607346 0 03607346	12,634 72	0 00 0 00 6 11 5 81 122 54 278 02	12,356 70
398107 TINA 5H-23X GARVIN, OK	04/18	O BBLS	2	65 356	115.68 TAX	2 55	113 13	RI2	0 03607346	4 17	0 09	4 08
0 03607346 398107 TINA 5H-23X GARVIN, OK	04/18	O BBLS	-5,363	65 303	-350,249 72 TAX	-7,706 75	-342,542 97	RI2	0 03607346	-12,634 72	-278 02	-12,356 70
0 03607346 398107 TINA 5H-23X GARVIN, OK	04/18	O BBLS	-2	65 356	-115 68 TAX	-2 55	-113 13	RI2	0 03607346 0 03607346	-4 17	-0 09	-4 08
0 03607346 398107 TINA 5H-23X GARVIN, OK	04/18	o BBLS	5,363	65 303	350,249 72 TAX	7,706 75	342,542 97	RI2	0 03607346	12,634 72	278 02	12,356 70
0 03607346 398107 TINA 5H-23X	04/18	O BBLS	2	65 356	115 68	1,10013	113 13	RI2	0 03607346	4 17	278 02	4 08
GARVIN, OK 0 03607346					TAX	2 65			0 03607346		0 09	
398109 TINA 6H-23X GARVIN, OK 0 03570944	05/17	G MCF 1 0561	-7,383	3 193	-23,573 32 MCM MGT MKTG MKTG CKERRF	NFXMC MKT -2,736 33 -3,138 06 -720 09 -589 33 0 00 -16 98	-16,096 63	RI2	0 03570944 0 000000000 0 00000000 0 00000000 0 000000	-841 79	0 00 0 00 0 00 0 00 0 00 -0 59	-828 48
398109 TINA 6H-23X GARVIN, OK 0 03570944	05/17	G MCF 1 0561	7,383	3 193	OKEXCS OKMARG OKPROD 23,573 32 MCM MFL MGT	-16 13 -1 11 -339 58 NFXMC MKT 2,736 33 3,138 06 720 09	16,096 60	RI2	0 03570944 0 03570944 0 03570944 0 03570944 0 00000000 0 00000000 0 00000000 0 000000	841 79	-0 57 -0 04 -12 11 0 00 0 00 0 00	828 48
398109 TINA 6H-23X	05/17	N	-51,178	0 460	MKTG MTT OKERRF OKEXCS OKMARG OKPROD -23,517 22	589 33 0 00 16 98 16 13 1 11 339 58 NFXMC MKT	-19,051 29	RI2	0 0000000 0 0000000 0 03570944 0 03570944 0 03570944 0 03570944 0 03570944	-839 61	0 00 0 00 0 59 0 57 0 04 12 11	-824 16
GARVIN, OK 0 03570944 398109	05/17	N	51,178	D 460	MKTG MPROC OKERRF OKEXCS OKPROD 23,517 22	-587 93 -3,519 78 -20 00 -19 00 -399 95 NFXMC MKT	19,051 26	Ri2	0 00000000 0 00000000 0 03570944 0 03570944 0 03570944 0 03570944	839 81	0 00 0 00 -0 70 -0 66 -14 29	824 16
TINA 6H-23X GARVIN, OK 0 03570944		GAL			MKTG MPROC OKERRF OKEXCS OKPROD	587 93 3,519 78 20 00 19 00 399 95			0 00000000 0 00000000 0 03570944 0 03570944 0 03570944		0 00 0 00 0 70 0 86 14 29	
398109 TINA 6H-23X GARVIN, OK 0 03570944	05/17	O BBLS	-1	46 921	-35 66 TAX	-0 79	-34 87	RI2	0 03570944 0 03570944	-1 28	-0 02	-1 26
398109 TINA 6H-23X GARVIN, OK 0 03570944	05/17	o BBLS	-1,382	46 874	-64,798 51 TAX	-1,427 17	-63,371 34	RI2	0 03570944 0 03570944	-2,313 92	-50 96	-2,262 96

00074600634

Newfield Mid-Continent 4 Waterway Square Place Suite 100 The Woodlands Texas 77380 Owner Relations 281-210-3348 866-415-4470 toll free owner-relations@newfield.com Call Center Hours M-Th 8 00AM CST - 3 30PM CST F 8 00AM CST - 12 00PM CST

÷.

MARY & JAMES HARRISON FOUNDATION									
Owner Number	118340 - 1								
Check Number	1892075								
Remit Number	2042666								
Date	06/29/18								
	Page 67 of 86								

Lease Number Lease Name	Prod	Product	MKT Volume	Price	MKT Gross	Deducts	MKT Net	Type	Payment	Owner Gross	Owner Deduct	Owner Net
County, State Entitled Interest	Date mm/yy	U O M Factor			Ded Code				Decimal			
398109 TINA 6H-23X	05/17	O BBLS	1	46 921	35 66		34 87	RI2	0 03570944	1 28		1 26
GARVIN, OK 0 03570944					TAX	0 79			0 03570944		0 02	
398109 TINA 6H-23X	05/17	O BBLS	1,382	46 874	64,798 51		63,371 34	Ri2	0 03570944	2,313 93		2,262 97
GARVIN, OK 0 03570944					TAX	1,427 17			0 03570944		50 96	
398109 TINA 6H-23X GARVIN, OK	06/17	G MCF 1 0514	-86,204	3 291	-283,681 94	NFXMC MKT	-192,677 42	RI2	0 03570944	-10,130 12		-9,970 35
0 03570944					MCM MFL MGT MKTG OKERRF OKERCS OKMARG OKPROD	-32,886 91 -38,870 22 -8,654 45 -7,092 05 0 00 -203 27 -193 11 -12 95 -4,065 41			0 00000000 0 00000000 0 00000000 0 000000		0 00 0 00 0 00 0 00 -7 26 -6 89 -0 45	
398109 TINA 6H-23X	06/17	G MCF	86,204	3 291	283,681 94	NFXMC MKT	192,677 00	RI2	0 03570944 0 03570944	10,130 12	-145 17	9,970 35
GARVIN, OK 0 03570944		1 0514			MCM MFL MGT MKTG MTT OKERRF OKERCS OKMARG	32,886 91 38,870 22 8,654 45 7,092 05 0 00 203 27 193 11 12 95			0 00000000 0 00000000 0 00000000 0 00000000		0 00 0 00 0 00 0 00 7 26 6 89 0 45	
398109 TINA 6H-23X	06/17	N GAL	-653,115	0 410	OKPROD -267,813 74	4,065 41 NFXMC MKT	-214,784 85	RI2	0 03570944 0 03570944	-9,563 49	145 17	-9,386 73
GARVIN, OK 0 03570944					MKTG MPROC OKERRF OKEXCS OKPROD	-6,695 34 -42,302 96 -225 51 -214 24 -4,510 22			0 00000000 0 00000000 0 03570944 0 03570944 0 03570944		0 00 0 00 -8 05 -7 65 -161 06	
398109 TINA 6H-23X GARVIN, OK	06/17	GAL I	653,115	0 410	267,813 74 MXTG	NFXMC MKT 6,695-34	214,784 44	RI2	0 03570944	9,563 49		9,386 73
398109 TINA 6H-23X GARVIN, OK	06/17	Ó BBLS	-16,753	43 626	MPROC OKERRF OKEXCS OKPROD -730,889 26	42,302 96 225 51 214 24 4,510 22	-714,787 60	RI2	0 0000000 0 03570944 0 03570944 0 03570944 0 03570944 0 03570944	-26,099 64	0 00 0 00 8 05 7 65 161 06	-26,524 66
0 03570944					TAX	-16,101 66			0 03570944		-574 98	
398109 TINA 6H-23X GARVIN, OK	06/17	o Bels	-26	43 676	-1,136 02 TAX	-25 03	-1,110 99	Rt2	0 03570944 0 03570944	-40 56	-0 87	-39 69
0 03570944 398109	06/17	0	16,753	13 636	730,889 26		24.4 707.00					
TINA 6H-23X GARVIN, OK 0 03570944	00/17	BBLS	10,735	45 626	730,889 28 TAX	16,101 66	714,787 60	RI2	0 03570944 0 03570944	26,099 65	574 98	25,524 67
398109 TINA 6H-23X GARVIN, OK 0 03570944	.06/17	o BBLS	26	43 676	1,136 02 TAX	25 03	1,110 99	หเว	0 03570944 0 03570944	40 56	0 87	39 69
396109		G	-82,296	3 126	-257,279 57	NEXMC MKT	-175,744 34	RI2	0 03570944	-9,187 31	-	-9,041 57
TINA 6H-23X GARVIN, OK 0 03570944		MCF 1 0577			MCM MFL MGT MKTG MTT OKERRF OKEXCS	-29,500 20 -34,340 87 -8,064 06 -6,431 99 -000 -185 37 -176 11			0 00000000 0 00000000 0 00000000 0 000000		0 00 0 00 0 00 0 00 -6 62 -6 29	
					OKMARG OKPROD	-12 36 -3,707 49			0 03570944 0 03570944		-0 43 -132 40	

\_

Newfield Mid-Continent 4 Waterway Square Place Suite 100 The Woodlands Texas 77380 Owner Relations 281-210-3348 386-415-4470 toll free owner-relations@newfield com Call Certler Hours M-Th 8 00AM CST - 3 30PM CST F 8 00AM CST - 12 00PM CST

MARY & JAMES HARP	RISON FOUNDATION
Owner Number	118340 - 1
Check Number	1892075
Remit Number	2042666
Date	06/29/18
	Page 68 of 86

Lease Number	Prod	Product	MKT Volume	Price	MKT Gross	Deducts	MIKT Net	Type	Payment	Owner Gross	Öwner Deduct	Owner Net
Lease Name County, State Entitled Interest	Date	UOM			Ded Code				Decimal			
398109 TINA 6H-23X		G MCF	82,296	3 126	257,279 57	NFXMC MKT	175,743 95	812	0 03570944	9,187 31		9,041 57
GARVIN, OK 0 03570944 398109 TINA 6H-23X	07/17	N GAL	-583,307	0 446	MCM MFL MGT MKTG OKERRF OKEXCS OKMARG OKPROD -259,952 84	29,500 20 34,340 87 8,064 06 6,431 99 0 00 185 37 176 11 12 36 3,707 49 NFXMC MKT	-210,088 52	RI2	0 0000000 0 0000000 0 0000000 0 0000000 0 000000	-9,282 76	0 00 0 00 0 00 0 00 6 62 6 29 0 43 132 40	-9,109 89
398109	07/17	N	583,307	0 446	MKTG MPROC OKERRF OKEXCS OKPROD	-6,498 82 -39,417 13 -220 54 -209 51 -4,410 71	210 096 13		0 00000000 0 00000000 0 03570944 0 03570944 0 03570944	0 282 75	0 00 0 00 -7 87 -7 49 -157 51	0400 50
TINA 6H-23X GARVIN, OK 0 03570944	0/11	GAL	363,307	0 446	259,952 84 MKTG MPROC OKERRF OKEXCS OKEXCS	NFXMC MKT 6,498 82 39,417 13 220 54 209 51 4,410 71	210,088 13	RIZ	0 03570944 0 00000000 0 00000000 0 03570944 0 03570944 0 03570944	9,282 75	0 00 0 00 7 87 7 49 157 51	9,109 88
398109 TINA 6H-23X GARVIN, OK 0 03570944	07/17	O BBLS	-12,865	45 249	-582,104 31 TAX	-12,822 22	-569,282 09	RI2	0 03570944	-20,786 63	-457 88	-20,328 75
398109 TINA 6H-23X GARVIN, OK 0 03570944	07/17	O BBLS	-10	45 299	- <b>4</b> 47 10 TAX	-9 85	-437 25	RI2	0 03570944 0 03570944	-15 98	-0 35	-15 63
398109 TINA 6H-23X GARVIN, OK 0 03570944	07/17	O BBLS	12,865	45 249	582,104 31 TAX	12,822 22	569,282.09	RI2	0 03570944 0 03570944	20,786 64	457 88	20,328 76
398109 TINA 6H-23X GARVIN, OK 0 03570944	07/17	o BBLS	10	45 299	447 10 TAX	9 85	437 25	RI2	0 03570944 0 03570944	15 98	0 35	15 63
398109 Tina 6H-23X Garvin, OK 0 03570944	08/17	G MCF 1 0214	-67,725	2 872	-194,521 06 MCM MFL MGT MKTG MTT	NFXMC MKT -25,666 86 -28,116 69 -7,029 58 -4,863 03 0 00 0 00	-126,567 62	RI2	0 03570944 0 00000000 0 00000000 0 00000000 0 00000000	-6,946 23		-6,841 08
398109 TINA 6H-23X GARVIN, OK	08/17	G MCF 1 0214	67,725	2 872	OKERRF OKEXCS OKMARG OKPROD 194,521 06 MCM	-133 71 -127 02 -10 17 -2,674 16 NFXMC MKT 25,666 86	126,567 32	RI2	0 03570944 0 03570944 0 03570944 0 03570944 0 03570944 0 03570944	6,946 24	-4 77 -4 53 -0 36 -95 49 0 00	6,841 09
0 03570944					MFL MGT MKTG MTT OKERRF OKEXCS OKMARG	28,116 69 7,029 58 4,863 03 0 00 133 71 127 02 10 17			0 0000000 0 0000000 0 0000000 0 0000000 0 000000	:	0 00 0 00 0 00 0 00 4 77 4 53 0 36	
398109 TINA 6H-23X GARVIN, OK 0 03570944	08/17	N GAL	-611,449	0 438	OKPROD -267,796 05 MKTG MPROC	2,674 16 NFXMC MKT -6,694 90 -33,008 60	-223,858 28		0 03570944 0 03570944 0 00000000 0 00000000	-9,562 83	95 49 0 00 0 00	·9,378 81
398109 TINA 6H-23X GARVIN, OK	08/17	N GAL	611,449	0 438	OKERRF OXEXCS OKPROD 267,796 05 MKTG	-234 79 -223 05 -4,695 75 NFXMC MKT 6,694 90	223,857 87	RI2	0 03570944 0 03570944 0 03570944 0 03570944 0 03570944	9,562 83	-8 37 -7 96 -167 69	9,378 81
0 03570944 398109	06/17	0	-9,782	46 662	MKIG MPROC OKERRF OKEXCS OKPROD -456,451 80	5,694 90 33,008 60 234 79 223 05 4,695 75	-446,398 45	RI2	0 0000000 0 03570944 0 03570944 0 03570944	-16,299 63	0 00 0 00 8 37 7 96 167 69	-15,940 62
TINA 6H-23X GARVIN, OK 0 03570944		BBLS		-	TAX	-10,053 35			0 03570944		-359 01	, o , o dL

Newfield Mid-Continent 4 Waterway Square Place Surie 100 The Woodlands Texas 77380 Owner Relations 281-210-3348 866-415-4470 toll free owner-relations@newfield.com Call Center Hours M-Th & 00AM CST - 3 30PM CST F & 00AM CST - 12 00PM CST

MARY & JAMES HARRISC	N FOUNDATION
Owner Number	118340 - 1
Check Number	1892075
Remit Number	2042666
Date	06/29/18
	Page 69 of 86

Lease Number	Prod	Product	MKT Volume	Рпсе	MKT Gross	Deducts	MKT Net	Туре	Payment	Owner Gross	Owner Deduct	Owner Net
Lease Name County, State Entitled Interest	Date mm/yy	UOM			Ded Code				Decimal			
398109 TINA 6H-23X	08/17	O BBLS	·2	46 709	-109 30		-106 89	<b>R</b> I2	0 03570944	-3 90		-3 82
GARVIN, OK 0 03570944		BOLS			TAX	-2 41			0 03570944		-0 08	
398109 TINA 6H-23X	08/17	O BBLS	9,782	46 662	458,451 80		446,398 45	RI2	0 03570944	16,299 63		15,940 62
GARVIN, OK 0 03570944					TAX	10,053 35			0 03570944		359 01	
398109 TINA 6H-23X	08/17	O BBLS	2	46 709	109 30		106 89	RJ2	0 03570944	. 390		3 82
GARVIN, OK 0 03570944					TAX	2 41			0 03570944		0.08	
398109 TINA 6H-23X GARVIN, OK	09/17	G MCF	-63,651	3 026	-192,638 42	NFXMC MKT	-128,209 55	RI2	0 03570944	-6,879 01		-6,772 62
0 03570944 398109	09/17	1 0244 G	63,651	3 026	MCM MFL MGT MKTG MTT OKERRF OKERRF OKERRS OKERRS	-23,303 21 -27,615 36 -6,375 28 -4,815 96 0 00 -135 34 -128 58 -9 56 -2,766 89	128 200 26	BIO	0 00000000 0 00000000 0 00000000 0 000000		0 00 0 00 0 00 0 00 -4 83 -4 58 -0 34 -96 64	
TINA 6H-23X GARVIN, OK	03/17	MCF 1 0244	00,001	- 1020	192,638 42	NFXMC MKT	128,209 26	RI2	0 03570944	6,879 01		6,772 62
0.03570944		1 0244			MCM MFL MGT MKTG MKTG OKERRF OKERCS OKMARG	23,303 21 27,615 36 6,375 28 4,815 96 0 00 135 34 128 58 9 956			0 00000000 0 00000000 0 00000000 0 000000		0 00 0 00 0 00 0 00 4 83 4 58 0 34	:
398109 TINA 6H-23X	09/17	N GAL	-534,059	0 482	ÓKPROD -257,340 88	2,706 89 NFXMC MKT	-211,259 18	RI2	0 03570944	-9,189 49	96 64	-9,015 74
GARVIN, OK 0 03570944	09/17	N	534,059	0 482	MKTG MPROC OKERRF OKEXCS OKPROD 257,340 88	-6,433 52 -35,665 83 -221 68 -210 59 -4,433 50 NFXMC MKT	211,258 80	ŔI2	0 00000000 0 00000000 0 03570944 0 03570944 0 03570944 0 03570944	9,189 50	0 00 0 00 -7 91 -7 52 -158 32	9,015 75
TINA 6H-23X GARVIN, OK 0 03570944		GAL			MKTG MPROC OKERRF OKEXCS OKPROD	6,433 52 35,665 83 221 68 210 59 4,433 50			0 00000000 0 00000000 0 03570944 0 03570944 0 03570944	9,103.00	6 00 0 00 7 91 7 52 158 32	9,013 73
398109 TINA 6H-23X GARVIN, OK 0 03570944	09/17	O BBLS	-8,157	48 528	-396,321 89 TAX	-8,727 85	-387,594 04	ŘI2	0 03570944 0 03570944	-14,152 42	-311 67	-13,840 75
398109	09/17	0	-3	48 579	-151 08		447.75		0.000700.44			
TINA 6H-23X GARVIN, OK 0 03570944		BBLS		40 373	TAX	-3 33	-147 75	RI2	0 03570944 0 03570944	-5 40	-0 12	-5 28
398109	09/17	0	8,167	48 528	396,321 89		367,594 04	RIŻ	0 03570944	. 14,152 43		13,840 76
TINA 6H-23X GARVIN, OK 0 03570944		BBLS			TAX	8,727 85			0 03570944	14,102 40	311 67	10,040 70
398109 TINA 6H-23X GARVIN, OK	09/17	O BBLS	3	48 579	151 08 TAX	3 33	147 75	RI2	0 03570944 0 03570944	5 40	0 12	5 28
0 03570944 398109	10/17	<i>c</i>	C4 6 40		170 000 10							
TINA 6H-23X GARVIN, OK		G MCF 1 0244	-61,646	2 918	-179,863 42	NFXMC MKT	-118,436 65	RI2	0 03570944	-6,422 81		-6,324 46
0 03570944		1 9244			MCM MFL MGT MKTG MTT OKERRF OKEXCS	-22,995 36 -25,538 17 -6,261 55 -4,496 59 0 00 -125 07 -118 82	ŝ		0 00000000 0 000000000 0 00000000 0 000000		0 00 0 00 0 00 0 00 -4 47 -4 24	
					OKMARG OKPROD	-9 26 -2,50 <u>1 41</u>			0 03570944 0 03570944		-0 32 -89 32	

Newfield Mid-Continent 4 Waterway Square Place Suite 100 The Woodlands Texas 77380 Owner Relations 281-210-3348 866-415-4470 toll free owner-relations@newfield.com Call Center Hours M-Th 8 00AM CST - 3 30PM CST F 8 00AM CST - 12 00PM CST

	Page 70 of 86							
Date	06/29/18							
Remit Number	2042666							
Check Number	1892075							
Owner Number	118340 - 1							
MARY & JAMES HARRISON FOUNDATION								

Lease Number	Prod	Product	MKT Volume	Price	MKT Gross	Deducts	MKT Net	Type	Payment	Owner Gross	Owner Deduct	Owner Net
Lease Name County, State	Date mm/yy	U O M Factor			Ded Code				Decimal			
Entitled Interest 398109	10/17		61,646	2918	179,863 42	NEXMC MKT	118,436 38	BI2	0 03570944	6,422.81	ļ	6,324 46
TINA 6H-23X GARVIN, OK D 03570944		MCF 1 0244			MCM MFL MKTG MTT OKERRF	22,995 36 25,536 17 6,261 55 4,496 59 0 00 125 07			0 00000000 0 00000000 0 0000000 0 000000		0 00 0 00 0 00 0 00 0 00 0 00 4 47	
398109 TINA 6H-23X	10/17	N GAL	-531,898	0 513	OKEXCS OKMARG OKPROD -272,626 11	118 82 9 26 2,501 41 NFXMC MKT	-225,516 56	Ri2	0 03570944 0 03570944 0 03570944 0 03570944	-9,735 33		-9,549 92
GARVIN, OK 0 03570944					MKTG MPROC OKERRF OXEXCS OKPROD	-6,815 65 -36,036 66 -236 59 -224 76 -4,731 79			0 00000000 0 00000000 0 03570944 0 03570944 0 03570944		0 00 0 00 -8 43 -8 02 -168 96	
398109 TINA 6H-23X GARVIN, OK 0 03570944	10/17	N GAL	531,898	0 513	272,626 11 MKTG MPROC OKERRF	NFXMC MKT 6,815 65 36,036 66 236 59	225,516 15	RI2	0 03570944 0 00000000 0 00000000 0 03570944	9,735 34	0 00 0 00 8 43	9,549 93
398109 TINA 6H-23X GARVIN, OK 0 03570944	10/17	O BBLS	-6,898	49 860	OKEXCS OKPROD -343,947 29 TAX	224 76 4,731 79 -7,573 79	-336,373 50	RI2	0 03570944 0 03570944 0 03570944 0 03570944	-12,282 17	8 02 168 96 -270 45	-12,011 72
398109 TINA 6H-23X GARVIN, OK 0 03570944	10/17	O BBLS	0	49 903	-15 47 TAX	-0 34	-15 13	RI2	0 03570944	-0 54	-0 01	-0 53
398109 TINA 6H-23X GARVIN, OK 0 03570944	10/17	o BBLS	6,898	49 860	343,947 29 TAX	7,573 79	336,373 50	RI2	0 03570944 0 03570944	12,282 17	270 45	12,011 72
398109 TINA 6H-23X GARVIN, OK 0 03570944	10/17	o BBLS	ò	49 903	15 47 TAX	0 34	15 13	RI2	0 03570944 0 03570944	0 54	0.01	0 53
398109 TINA 6H-23X GARVIN, OK 0 03570944	11/17	G MCF 1 0642	-56,404	2 987	-168,454 38 MCM MFL	NFXMC MKT 19,445 89 -21,538 60	-115,872 38	R42	0 03570944	-6,015 41	0 00 0 00	-5,919 33
398109 TINA 6H-23X	11/17	G MCF	56,494	2 987	MGT MKTG MTT OKERRF OKEXCS OKMARG OKPROD 168,454 36	-5,273 74 -4,211 36 0 00 -122 20 -116 09 -8 47 -2,443 92 NFXMC MKT	115,872 13	R12	0 0000000 0 0000000 0 03570944 0 03570944 0 03570944 0 03570944 0 03570944	6,015 42	0 00 0 00 -4 36 -4 14 -0 30 -87 28	5,919 34
GARVIN, OK 0 03570944		1 0642			MCM MFL MGT MKTG MTT OKERRF OKERRF OKEARG	19,445 89 21,538 60 5,273 74 4,211 36 0 00 122 20 116 09 8 47			0 00000000 0 00000000 0 00000000 0 000000		0 00 0 00 0 00 0 00 4 36 4 14 0 30	
398109 TINA 6H-23X GARVIN, OK	11/17	N GAL	-352,841	0 615	OKPROD -216,992 48 MKTG	2,443 92 NFXMC MKT -5,424 81	-177,860 64	RI2	0 03570944	-7,748 67	87 28 0 00	-7,602 37
0 03570944 398109 TINA 6H-23X	11/17	N GAL	352,841	0 615	MPROC OKERRF OKEXCS OKPROD 216,992 48	-30,355 25 -186 64 -177 31 -3,732 74 NFXMC MKT	177,860 32	R12	0 00000000 0 03570944 0 03570944 0 03570944 0 03570944	7,748 86	0 00 -6 67 -6 34 -133 29	7,602 36
GARVIN, OK 0 03570944 398109	11/17		-6,021	55 172	MKTG MPROC OKERRF OKEXCS OKPROD -332,215 39	5,424 81 30,355 25 186 64 177 31 3,732 74	-324,902 19	RI2	0 00000000 0 00000000 0 03570944 0 03570944 0 03570944 0 03570944	-11,863 23	0 00 0 00 6 67 6 34 133 29	-11,602 09
TINA 6H-23X GARVIN, OK 0 03570944		BBLS	ĺ		TAX	-7,313 20		İ	0 03570944		-261 14	

00074600636

畿

Newfield Mid-Continent 4 Waterway Square Place Suite 100 The Woodlands Texas 77380 Owner Relations 281-210-3348 866-415-4470 toll free owner-relations@newfield.com Call Center Hours M-Th 8 00AM CST - 3 30PM CST F 8 00AM CST - 12 00PM CST

MARY & JAMES HARRISON FOUNDATION								
Owner Number	118340 - 1							
Check Number	1892075							
Remit Number	2042666							
Date	06/29/18							
	Page 71 of 86							

Lease Number Lease Name County, State Entitled Interest	Prod Date mm/yy	Product U O M Factor	MKT Volume	Price	MKT Gross	Deducts	MKT Net	Туре	Payment Decimal	Owner Gross	Owner Deduct	Owner Net
398109 TINA 6H-23X GARVIN, OK 0 03570944	11/17	O BBLS	-21	55 223	-1,163 54 , TAX	-25 61	-1,137 93	RI2	0 03570944	-41 58	-0 89	-40 67
398109 TINA 6H-23X GARVIN, OK 0 03570944	11/17	O BBLS	6,021	55 172	332,215 39 TAX	7,313 20	324,902 19	RI2	0 03570944 0 03570944	11,863 22	261 14	11,602.08
398109 TINA 6H-23X GARVIN, OK 0 03570944	11/17	O BBLS	21	55 2 <u>2</u> 3	1,163 54 TAX	25 61	1,137 93	RI2	0 03570944 0 03570944	41 56	0 89	40 67
398109 TINA 6H-23X	12/17	G MCF	-7,765	3 079	-23,907 85	NFXMC MKT	-16,588 49	RI2	0 03570944	-853 74		-840 02
GARVIN, OX 0 03570944 398109 TINA 6H-23X GARVIN, OX	12/17	G MCF 1 0642	7,765	3 079	MCM MFL MGT MKTG OKERRF OKERCS OKMARG OKPROD 23,907 85 MCM	-2,650 76 -3,044 19 -723 75 -597 70 0 00 -17 49 -16 61 -1 17 -349 78 NFXMC MKT 2,650 75	16,588 45	RI2	0 0000000 0 0000000 0 0000000 0 0000000 0 000000	853 74	0 00 0 00 0 00 0 00 0 00 0 00 0 00 0 0	840 02
0 03570944 398109 TINA 6H-23X	12/17		-48,410	0 575	MFL MGT MKTG MTT OKERRF OKEXCS OKMARG OKPROD 27,830 19	2,004 19 3,044 19 723 75 597 70 0 00 17 49 16 61 1 17 349 78 NFXMC MKT	-22,495 77	RI2	0 00000000 0 00000000 0 00000000 0 03570944 0 03570944 0 03570944 0 03570944	-993 82	0 00 0 00 0 00 0 00 0 61 0 58 0 05 12 48	-975 34
GARVIN, OK 0 03570944 398109	12/17	N	48,410	0 575	MKTG MPROC OKERRF OKEXCS OKPROD 27,830 19	695 75 -4,215 87 -23 61 -22 43 -472 29 NFXMC MKT	22,495 73	R12	6 00000000 6 00000000 0 03570944 0 03570944 0 03570944 0 03570944	993 82	0 00 0 00 -0 82 -0 79 -16 87	975 34
TINA 6H-23X GARVIN, OK 0 03570944 398109	12/17	GAL O	-883	56 569	MKTG MPROC OKERRF OKEXCS OKPROD -49,940 12	695 75 4,215 87 23 61 22 43 472 29	-48,840 84	Ri2	0 00000000 0 00000000 0 03570944 0 03570944 0 03570944 0 03570944	-1,783 33	0 00 0 00 0 82 0 79 16 87	-1,744 07
TINA 6H-23X GARVIN, OK 0 03570944		BBLS			TAX	-1,099 28			0 03570944	1,100 00	-39 26	1,744.07
398109 TINA 6H-23X GARVIN, OK 0 03570944	12/17	O BBLS	883	56 569	49,940 12 TAX	1,099 28	48,840 84	Ř12	0 03570944 0 03570944	1,783 33	39 26	1,744 07
398109 TINA 6H-23X GARVIN, OK 0 03570944	01/18	G MCF 1 0642	-59,544	3 ()84	-183,620 02 MCM MFL MGT MKTG MTT	NFXMC MKT -21,146 91 -23,380 91 -5,715 74 -4,590 50 0 00	-126,479 75	RI2	0 03570944 0 00000000 0 00000000 0 00000000 0 000000	-6,556 96	0 00 0 00 0 00 0 00 0 00 0 00	-6,452 10
398109 TINA 6H-23X GARVIN, OK 0 03570944		G MCF 1 0642	59,544	3 084	OKERRF OKEXCS OKMARG OKPROD 183,620 02 MCM MFL MGT MKTG	-133 38 -126 71 -8 94 -2,667 53 NFXMC MKT 21,146 91 23,380 91 5,715 74 4,590 50	126,479 47		0 03570944 0 03570944 0 03570944 0 03570944 0 03570944 0 03570944 0 00000000 0 00000000 0 00000000 0 000000	6,556 97	4 78 -4 53 -0 31 -95 26 - 0 00 0 00 0 00 0 00 0 00	6,452 11
					MTT OKERRF OKEXCS OKMARG OKPROD	0 00 133 38 126 71 8 94 2,667 53			0 00000000 0 03570944 0 03570944 0 03570944 0 03570944 0 03570944		0 00 4 76 4 53 0 31 95 26	

Newfield Mid-Continent 4 Waterway Square Place Suite 100	MARY & JAMES HARRIS	SON FOUNDATION
The Woodlands Texas 77380 Owner Relations	Owner Number	118340 - 1
281-210-3348 866-415-4470 toll free	Check Number	1892075
Call Center Hours	Remit Number	2042666
M-Th 8 00AM CST - 3 30PM CST F 8 00AM CST - 12 00PM CST	Date	06/29/18
F 8 00AW CST - 12 00FW CST		Page 72 of 86

Lease Number			MKT Volume	Price	MKT Gross	Deducts	MKT Net	Туре		Owner Gross	Owner Deduct	Owner Net
Lease Name County, State	Prod Date mm/yy	Product U O M Factor			Ded Code				Payment Decimal			
Entitled Interest - 398109	01/18	)   N	-371,196	0 586	-217,526 91	NFXMC MKT	-176,792.03	Ri2	0 03570944	-7,767 75	I	7,622,28
TINA 8H-23X GARVIN, OK 0 03570944	1	GAL			MKTG MPROC OKERRF OKEXCS	-5,438 17 -31,970 49 -185 56 -176 28			0 00000000 0 00000000 0 03570944 0 03570944		0 00 0 00 -6 63 -6 31	
398109 TINA 6H-23X GARVIN, OK 0 03570944	01/18	N GAL	371,196	0 586	OKPROD 217,526 91 MKTG MPROC	-3,711 13 NFXMC MKT 5,438 17 31,970 49	176,791 70	RI2	0 03570944 0 03570944 0 00000000 0 00000000	7,767 75	-132 53 0 00 0 00	7,622 28
398109	01/18	0	-5,685	62 484	OKERRF OKEXCS OKPROD -355,224 66	185 56 176 28 3,711 13	-347,407 58	RI2	0 03570944 0 03570944 0 03570944	-12,684 88	6 63 6 31 132 53	-12,405 74
TINA 6H-23X GARVIN, OK 0 03570944		BBLS			TAX	-7,817 08			0 03570944		-279 14	
398109 TINA 6H-23X GARVIN, OK 0 03570944	01/18	O BBLS	-4	62 535	-250 14 TAX	-5 50	-244 64	RI2	0 03570944 0 03570944	-8 93	-0 20	-8 73
398109 TINA 6H-23X GARVIN, OK 0 03570944	01/18	O BBLS	5,685	62 484	355,224 66 TAX	7,817 08	347,407 58	RI2	0 03570944 0 03570944	12,684 89	279 14	12,405 75
398109 TINA 6H-23X	01/18	OBBLS	. 4	62 535	250 14	-	2 <b>44</b> 64	RI2	0 03570944	8 93		8 73
GARVIN, OK 0 03570944					TAX	5 50			D 03570944		0 20	
398109 TINA 6H-23X GARVIN, OK	02/18	G MCF 1 0642	-42,221	3 014	-127,250 77 МСМ	NFXMC MKT	-87,443 29	RI2	0 03570944	-4,544 04	0.00	-4,471 52
0 03570944 398109 TIMA 6H-23X	02/18	G MCF	42,221	3 014	MFL MGT MKTG OKERRF OKEXCS OKMARG OKPROD 127,250 77	-16,133 38 -4,027 91 -3,181 27 0 00 -92 22 -87 61 -6 34 -1,844 37 NFXMC MKT	87,443 10	R12	0 00000000 0 00000000 0 00000000 0 000000	4,544 04	0 00 0 00 0 00 -3 30 -3 14 -0 22 -65 86	4,471 52
GARVIN, DK 0 03570944 398109	02/18	1 0642 N	-258,301	0 554	MCM MFL MKTG MKTG OKERRF OKERRF OKERCS OKMARG OKPROD -143,11977	14,871 22 16,133 38 4,027 91 3,181 27 0 00 92 22 87 61 6 34 1,844 37 NFXMC MKT	-112,464 29		0 00000000 0 00000000 0 00000000 0 000000	-5,110 74	0 CO 0 CO 0 DO 0 DO 0 DO 3 30 3 14 0 22 65 86	-5,018 14
TINA 6H-23X GARVIN, OK 0 03570944		GAL		D.C.C.I	MKTG MPROC OXERRF OKEXCS OKPROD	-3,577 99 -24,975 54 -118 14 -112 24 -2,362 88			0 00000000 0 00000000 0 03570944 0 03570944 0 03570944	6 4 10 7	0 00 0 00 -4 21 -4 01 -84 38	5.018 14
398109 TINA 6H-23X GARVIN, OK 0 03570944	02/18	N GAL	258,301	0 554	143,119 77 MKTG MPROC OKERRF OKEXCS OKPROD	NFXMC MKT 3,577 99 24,975 54 118 14 112 24 2,362 88	112,464 08	1712	0 03570944 0 00000000 0 00000000 0 03570944 0 03570944 0 03570944	5,110 74	0 00 0 00 4 21 4 01 84 38	ə,uto 14
398109 TINA 6H-23X GARVIN, OK 0 03570944	02/18	o BBLS	-4,426	61 143	-270,606 44 TAX	-5,955 30	-264,651 14	RI2	0 03570944	-9,663 17	-212 65	-9,450 52
398109 TINA 6H-23X GARVIN, OK 0 03570944	02/18	O BBLS	-5	61 193	-316 37 TAX	-6 96	-309 41	RI2	0 03570944 0 03570944	-11 28	-0 24	-11 04
398109 TINA 6H-23X GARVIN, OK 0 03570944	02/18	O BBLS	4,426	61 143	270,606 44 TAX	5,955 30	264,651 14	RIŻ	0 03570944 0 03570944	9,663 17	212 65	9,450 52

Newfield Mid-Continent 4 Waterway Square Place Suite 100 The Woodlands Texas 77380 Owner Relations 281-210-3348 866-415-4470 toil free owner-relations@newfield com Call Center Hours M-Th 8 00AM CST - 3 30PM CST F 8 00AM CST - 12 00PM CST

İ.

MARY & JAMES HARRISON FOUNDATION								
Owner Number	118340 - 1							
Check Number	1892075							
Remit Number	2042666							
Date	06/29/18							
	Page 73 of 86							

Lease Number Lease Name County, State	Prod Date mm/yy	Product U O M Factor	MKT Volume	Price	MKT Gross Ded Code	Deducts	MKT Net	Туре	Payment Decimal	Owner Gross	Owner Deduct	Owner Net
Entriled Interest 398109	02/18	<u> </u>		61 193	010.07							
TINA 6H-23X GARVIN, OK 0 03570944	02/18	BBLS	5	61 193	316 37 TAX	6 96	309 41	RI2	0 03570944 0 03570944	11 28	0 24	11 04
398109 TINA 6H-23X	03/18	MCF	-48,058	2 279	-109,541 84	NFXMC MKT	-69,805 91	RI2	0 03570944	-3,911 67		-3,853 56
GARVIN, OK 0 03570944		1 0642			MCM MFL MKTG MTT OKERRF OKEXCS OKMARG	-17,113 75 -13,992 69 -4,639 95 -2,738 55 0 000 -73 80 -70 11 -7 22			0 00000000 0 00000000 0 00000000 0 000000		0 00 0 00 0 00 0 00 - 2 64 -2 51 -0 26	
398109 TINA 6H-23X GARVIN, OK	03/18	G MCF 1 0642	48,058	2 279	OKPROD 109,541 84 MCM	-1,475,91 NFXMC MKT 17,113,75	69,805 75	RI2	0 03570944 0 03570944 0 00000000	3,911 67	-52 70	3,853 56
0 03570944 398109 TINA 6H-23X	03/18		-304,321	0 521	MFL MGT MKTG MKTG OKERRF OKERCS OKMARG OKMARG OKPROD -158,660 56	13,992 69 4,639 95 2,738 55 0 00 73 80 70 11 7 22 1,475 91 NFXMC MKT	-128,009 89	RI2	0 00000000 0 00000000 0 00000000 0 000000	-5,665 67	0 00 0 00 0 00 0 00 2 64 2 51 0 26 52 70	-5,560 38
GARVIN, OX 0 03570944 398109	03/18	N	304,321	0 521	MKTG MPROC OKERRF OKEXCS OKPROD	-3,966 51 -24,279 15 -134 38 -127 66 -2,687 63	400 000 00		6 0000000 0 0000000 0 03570944 0 03570944 0 03570944		0 00 0 00 -4 79 -4 55 -95 95	
GARVIN, OK 0 03570944	i da re	GAL	304,321	0.521	158,660 56 MKTG MPROC OKERRF OKEXCS	NFXMC MKT 3,966 51 24,279 15 134 38 127 66	128,009 65	RI2	0 03570944 0 00000000 0 00000000 0 03570944 0 03570944	5,665 67	0 00 0 00 4 79 4 55	5,560 38
398109 TINA 6H-23X GARVIN, OK 0 03570944	03/18	o BBLS	-5,324	61 886	OKPROD -329,481 34 TAX	2,687 63 -7,250 75	-322,230 59	RI2	0 03570944 0 03570944 0 03570944	-11,765 60	95 95 -258 93	-11,506 87
398109 TINA 6H-23X GARVIN, OK 0 03570944	03/18	O BBLS	-6	61 936	-370 38 TAX	-8 15	-362 23	RI2	0 03570944 0 03570944	-13 21	-0 29	-12 92
398109 TINA 6H-23X GARVIN, OK 0 03570944	03/18	O BBLS	5,324	61 886	329,481 34 TAX	7,250 75	322,230 59	RI2	0 03570944 0 03570944	11,765 60	258 93	11,506 67
398109 TINA 6H-23X GARVIN, OX 0 03570944	03/18	o BBLS	6	61 936	370 38 TAX	8 15	362 23	RI2	0 03570944 0 03570944	13 21	0 29	12 92
398109 TINA 6H-23X	04/18	G MCF	52,448	2 019	105,907 00	NFXMC MKT	62,896 00	RI2	0 03570944	3,781 89		3,729 33
GARVIN, OK 0 03570944 398109	04/18	1 0198 G	52,448	2019	MCM MGT MKTG MKTG OKERRF OKEXCS OKMARG OKPROD 105,907 00	19,430 28 14,548 90 5,276 68 2,647 68 0 00 66 65 63 32 7 88 1,333 02 NFXMC MKT	62,895 00	RI2	0 00000000 0 00000000 0 00000000 0 000000	3,761 89	0 00 0 00 0 00 0 00 2 39 2 28 0 28 47 61	3,729 33
TINA 64-23X GARVIN, OK 0 03570944		MCF 1 0198			MCM MFL MKTG MKTG OKERRF OKEXCS OKMARG OKPROD	19,430 28 14,548 90 5,276 68 2,647 68 0 00 66 65 63 32 7 88 1,333 02			0 00000000 0 00000000 0 00000000 0 000000		0 00 0 00 0 00 2 39 2 28 0 28 47 61	

Newfield Mid-Continent 4 Waterway Square Place Suite 100 The Woodfands Texas 77380 Owner Relations 281-210-3348 866-415-4470 toll free owner-relations@newfield com Call Center Hours M-Th 8 00AM CST - 3 3DPM CST F 8 00AM CST - 12 00PM CST

MARY & JAMES HARRISON FOUNDATION								
Owner Number	118340 - 1							
Check Number	1892075							
Remit Number	2042666							
Date	06/29/18							
	Page 74 of 86							

Lease Number Lease Name	Prod	Product	MKT Volume	Price	MKT Gross	Deducts	MKTNet	Туре	Payment	Owner Gross	Owner Deduct	Owner Net
County, State Entitled Interest	Date mm/yy	U O M Factor			Ded Code				Decimal			
398109	04/18	G	-52,448	2 019	-105,907 00	NFXMC MKT	-62,896 00	RI2	0 03570944	-3,781 89		-3,729 33
TINA 6H-23X GARVIN, OK 0 03570944 398109	04/18	MCF 1 0198	419,547	0 462	MCM MFL MKTG MKTG MKTRF OKERRF OKEXCS OKMARG OXPROD 193,950 27	-19,430 28 -14,548 90 -5,276 68 -2,647 68 0 00 -66 65 -63 32 -7 88 -1,333 02 NFXMC MKT	156,546 61	ŘI2	0 00000000 0 00000000 0 00000000 0 000000	6,925 88	0 00 0 00 0 00 0 00 -2 39 -2 28 -0 28 -0 28 -47 61	6,797 09
TINA 6H-23X GARVIN, OK 0 03570944 398109	04/18	GAL	-419,547	0 462	MXTG MPROC OKERRF OKEXCS OKPROD -193,950 27	4,848 76 29,613 52 164 34 156 12 3,286 74 NFXMC MKT	-156,546 61	RI2	3 00000000 0 00000000 0 03570944 0 03570944 0 03570944 0 03570944	-6,925 88	0 00 0 00 5 86 5 57 117 36	-6,797 09
GARVIN, OK 0 03570944		GAL			MKTG MPROC OKERRF OKEXCS OKPROD	4,848 76 -29,613 52 -164 34 -156 12 -3,286 74			0 00000000 0 00000000 0 03570944 0 03570944 0 03570944		0 00 0 00 -5 86 -5 57 -117 36	
398109 TINA 6H-23X GARVIN, OX 0 03570944	04/18	GAL	419,547	0 462	193,950 27 MKTG MPROC OKERRF OKEXCS OKPROD	NFXMC MKT 4,848 76 29,613 52 164 34 156 12 3,286 74	156,546 31	RI2	0 03570944 0 00000000 0 00000000 0 03570944 0 03570944 0 03570944	6,925 87	0 00 0 00 5 86 5 57 117 36	6,797 08
398109 TINA 6H-23X GARVIN, OK 0 03570944	04/18	O BBLS	4,061	65 303	265,198 84 TAX	5,835 33	259,363 51	RI2	0 03570944	9,470 10	208 38	9,261 72
398109 TINA 6H-23X GARVIN, OK 0 03570944	04/18	O BBLS	2	65 351	109 79 TAX	2 42	107 37	RI2	0 03570944 0 03570944	3 92	0.08	3 84
398109 TINA 6H-23X GARVIN, OK 0 03570944	04/18	O BBLS	-4,061	65 303	-265,198 84 TAX	-5,835 33	-259,363 51	RI2	0 03570944 0 03570944	-9,470 10	-208 38	-9,261 72
398109 TINA 6H-23X GARVIN, OK 0 03570944	04/18	O BBLS	-2	65 351	-109 79 TAX	-2 42	-107 37	RI2	0 03570944 0 03570944	-3 92	-0 08	-3 84
398109 TINA 6H-23X GARVIN, OK 0 03570944	04/18	O BBLS	4,061	65 303	265,198 84 TAX	5,835 33	259,363 51	RI2	0 03570944 0 03570944	9,470 10	208 38	9,261 72
398109 TINA 6H-23X GARVIN, OK	04/18	O BBLS	2	65 351	109 79 TAX	2 42	107 37	RI2	0 03570944 0 03570944	3 92	0 68	384
0 03570944 401752 TINA 7H-23X	05/17	G MCF	-6,320	3 2 1 9	-20,347 37	NEXMC MAT	-13,598 41	RI2	0 03576013	.727 63	000	-716 34
GARVIN, OK 0 03576013 401752 TINA 7H-23X GARVIN, OK	05/17	G MCF 1 0561	6,320	3 219	MCM MFL MGT MKTG OKERRF OKEXCS OKMARG OKPROD 20,347 37 MCM	-2,487 18 -2,852 34 -654 52 -508 68 0 00 -14 35 -13 64 -0 95 -287 07 NFXMC MKT 2,487 18	13,598 38		6 00000000 0 00000000 0 00000000 0 000000	727 63	0 00 0 00 0 00 - 0 50 - 0 48 - 0 03 - 10 28	716 34
0 03576013					MFL MGT MKTG MTT OKERRF OKERRF OKERCS	2,852 34 654 52 508 68 0 00 14 35 13 64 0 95 287 07			0 00000000 0 00000000 0 00000000 0 000000		0 00 0 00 0 00 0 50 0 48 0 03 10 28	F 

١.

Newfield Mid-Continent 4 Waterway Square Place Suite 100 The Woodlands Texas 77380 Owner Relations 281-210-3348 856-415-4470 toil free owner-relations@newfield.com Call Center Hours M-Th 8 00AM CST - 3 30PM CST F 8 00AM CST - 12 00PM CST

	Page 75 of 86						
Date	06/29/18						
Remit Number	2042666						
Check Number	1892075						
Owner Number	118340 - 1						
MARY & JAMES HARRISON FOUNDATION							

Lease Number	Prod	Product	MKT Volume	Price	MKT Gross	Deducts	MXT Net	Туре	-	Öwner Gross	Owner Deduct	Owner Net
Lease Name County, State Entitled Interest	Date mm/y	U O M Factor			Ded Code				Payment Decimal		Owner Deduct	U U White Net
401752 TINA 7H-23X	05/17	N GAL	-50,804	0 468	-23,788 47	NFXMC MKT	19,624 11	RI2	0 03576013	-850 68		-834 55
GARVIN, OK 0 03576013 401752 TINA 7H-23X	05/17	N GAL	50,804	0 468	MKTG MPROC OKERRF OKEXCS OKPROD 23,788 47	-594 71 -3,199 30 -20 59 -19 56 -411 78 NFXMC MKT		ŔI2	0 00000000 0 00000000 0 03576013 0 03576013 0 03576013 0 03576013	850 68	0 00 0 00 -0 72 -0 68 -14 73	834 55
GARVIN, OK 0 03576013					MKTG MPROC OKERRF OKEXCS OKPROD	594 71 3,199 30 20 59 19 56 411 78			0 00000000 0 00000000 0 03576013 0 03576013 0 03576013		0.00 0.00 0.72 0.68 14.73	
401752 TINA 7H-23X GARVIN, OK 0 03576813	05/17	o BBLS	-1	46 934	-28 63 TAX	-0 63	-28 00	RI2	0 03576013 0 03576013	-1 00	-0 02	-0 98
401752 TINA 7H-23X GARVIN, OK	05/17	O BBLS	-1,209	46 874	-56,650 35 TAX	-1,247 71	-55,402 64	RI2	0 03576013	-2,025 80	-44 62	-1,981 18
0 03576013												
401752 TINA 7H-23X GARVIN, OK 0 03576013	05/17	O BBLS	1	46 934	28 63 TAX	0 63	28 00	RI2	0 03576013 0 03576013	1 00	0 02	0 98
401752 TINA 7H-23X	05/17	o BBLS	1,209	45 874	56,650 35		55,402 64	RI2	0 03576013	2,025 80		1,981 18
GARVIN, OK 0 03576013					TAX	1,247 71			0 03576013		44 62	
401752 TINA 7H-23X GARVIN, OK	06/17	G MCF 1 0514	-95,923	3 288	-315,440 07 MCM	NFXMC MKT -36,404 53	-214,638 82	RI2	0 03576013	-11,280 18		-11,101 95
0 03576013 401752 TINA 7H-23X	06/17	G MCF	95,923	3 288	MFL MKTG MITT OKERRF OKEXCS OKMARG OKPROD 315,440 07	-43,027 81 -9,580 14 -7,886 00 -0 00 -226 43 -215 11 -14 41 -4,528 55 NFXMC MKT	214,638 35	RI2	0 00000000 0 00000000 0 00000000 0 000000	11,280 17	0 00 0 00 0 00 0 00 - 8 09 -7 69 -0 51 -161 94	11,101 94
GARVIN, OK 0 03576013 401752 TINA 7H-23X		1 0514 N GAL	-722,371	0 399	MCM MGT MKTG MKTRG OKERRF OKERCS OKMARG OKPROD -286,585 99	36,404 53 43,027 81 9,580 14 7,886 00 0 00 226 43 215 11 14 41 4,528 55 NFXMC MKT	-230,226 67	RI2	0 00000000 0 00000000 0 00000000 0 000000	-10,319 88	6 00 0 00 0 00 0 00 8 09 7 69 0 51 161 94	-10,130 16
GARVIN, OK 0 03576013 401752 TINA 7H-23X	06/17		722,371	0 399	MKTG MPROC OKERRF OKEXCS OKPROD 288,585 99	-7,214 65 -46,827 72 -241 76 -229 67 -4,835 17 NFXMC MKT	230,226 24	I	0 60000000 0 00000000 0 03576013 0 03576013 0 03576013 0 03576013	10,319 88	0 00 0 00 -8 63 -8 20 -172 89	10,130 16
GARVIN, OK 0 03576013 401752 TINA 7H-23X GARVIN, OK	06/17		-22,219	43 626	MKTG MPROC OKERRF OKEXCS OK/PROD -969,353 06	7,214 65 46,827 72 241 76 229 67 4,835 17 -21,355 07	-947,997 99	RI2	0 00000000 0 00000000 0 03576013 0 03576013 0 03576013 0 03576013	-34,664 19	0 00 0 00 8 63 8 20 172 89	-33,900 52
0 03576013 401752 TINA 7H-23X CARVINI OK	06/17	O BBLS	-29	43 676	-1,270 11		-1,242 13		0 03576013	-45 42	-763 67	-44 44
GARVIN, OK 0 03576013					TAX	-27 98		ļ	0 03576013		-0 98	
401752 FINA 7H-23X GARVIN, OK 0 03576013	D6/17	O BBLS	22,219	43 626	969,353 05 TAX	21,355 07	947,997 99		0 03576013 0 03576013	34,664 19	763 67	33,900 52

Newfield Mid-Continent 4 Waterway Square Place Suite 100 The Woodlands Texas 77380 Owner Relations 281-210-3348 865-415-4470 toll free owner-relations@newfield.com Call Center Hours M-Th & 00AM CST - 3 30PM CST F & 00AM CST - 12 00PM CST

MARY & JAMES HARRISON	N FOUNDATION
Owner Number	118340 - 1
Check Number	1892075
Remit Number	2042666
Date	06/29/18
	Page 76 of 86

Lease Number Lease Name	Prod Date	Product U O M	MKT Volume	Price	MKT Gross	Deducts	MKT Net	Туре	Payment Decimal	Owner Gross	Owner Deduct	Owner Net
County, State Entitled Interest	mm/yy	Factor			Ded Code				Decimar			
401752 TINA 7H-23X	06/17	O BBLS	29	43 676	1,270 11		1,242 13	RI2	0 03576013	45 42		44 44
GARVIN, OK 0 03576013		Balo			TAX	27 98			0 03576013		0 98	
401752 TINA 7H-23X	07/17	G MCF	-96,648	3 125	-301,992 37	NFXMC MKT	-206,560 85	RI2	0 03576013	-10,799 29		-10,627 77
GARVIN, OK 0 03576013		1 0577			MCM MFL MGT	-34,511 76 -40,174 77 -9,434 00			0 00000000 0 00000000 0 00000000		0 00 0 00 0 00	
401752	07/17	G	96,648	3 125	MKTG MTT OKERRF OKEXCS OKMARG OKPROD 301,992 37	-7,549 81 0 00 -217 87 -206 98 -14 51 -4,357 44 NFXMC MKT	206,560 40	RI2	0 0000000 0 0000000 0 03576013 0 03576013 0 03576013 0 03576013 0 03576013	10,799 30	0 00 0 00 -7 79 -7 41 -0 51 -155 81	10,627 78
TINA 7H-23X GARVIN, OK 0 03578013		MCF 1 0577			MCM MFL MGT MKTG MKTG OKERRF OKEXCS OKEXCS	34,511 76 40,174 77 9,434 00 7,549 81 0 00 217 87 206 98 14 51			0 00000000 0 00000000 0 00000000 0 000000		0 00 0 00 0 00 0 00 0 00 7 79 7 41 0 51	
401752 TINA 7H-23X	07/17	N GAL	-662,269	0 437	OKPROD -297,949 82	4,357 44 NFXMC MKT	-239,881 63	R12	0 03576013 0 03576013	-10,654 72	155 81	-10,457 06
GARVIN, OK 0 03576013					MKTG MPROC OKERRF OKEXCS OKPROD	-7,448 75 -46,113 39 -251 84 -239 24 -5,036 73			0 00000000 0 00000000 0 03576013 0 03576013 0 03576013		0 00 0 00 -9 00 -8 54 -180 12	
401752 TINA 7H-23X	07/17	GAL	682,269	0 437	297,949 82	NFXMC MKT	239,881 19	R 2	0 03576013	10,654 72	1	10,457 06
GARVIN, OK 0 03576013		-			MKTG MPROC OKERRF OKEXCS OKPROD	7,448 75 46,113 39 251 84 239 24 5,036 73			0 00000000 0 00000000 0 03576013 0 03576013 0 03576013		0 00 0 00 9 00 8 54 180 12	
401752 TINA 7H-23X GARVIN, OK 0 03576013	07/17	o BBLS	-16,880	45 249	-763,773 87 TAX	-16,823 91	-745,949 96	RI2	0 03576013 0 03576013	-27,312 68	-601 64	-26,711 04
401752 TINA 7H-23X GARVIN, OK 0 03576013	07/17	O ƏBLS	-17	45 298	-754 87 TAX	-16 62	-738 05	R 2	0 03576013 0 03576013	-27 00	-0 58	-26 42
401752	07/17	0	16 880	45 249	763,773 87		746,949 96	RI2	0 03576013	27,312 67		26,711 03
TINA 7H-23X GARVIN, OK 0 03576013		BBLS			TAX	16,823 91			0 03576013		601 64	10,,,,,,,,,
401752	07/17		17	45 298	754 67		738 05	RJ2	0 03576013	27 00		26 42
TINA 7H-23X GARVIN, OK 0 03576013		BBLS			TAX	16 62			0 03576013		0 58	
401752 TINA 7H-23X GARVIN, OK	08/17	G MCF 1 0223	-85,606	2 872	-245,861 29 MCM	NFXMC MKT -32,258 62	-160,394 90	Ri2	0 03576013	-8,792 02	0.00	-8,658 57
0 03576013	08/17	G	85,606	2 872	MFL MGT MKTG OKERRF OKERKG OKMARG OKPROD 245,861 29	-35,337 61 -8,834 91 -6,146 53 0 00 -169 43 -169 96 -12 86 -3,388 60 NFXMC MKT	160,394 53	RI2	0 00000000 0 00000000 0 00000000 0 03576013 0 03576013 0 03576013 0 03576013 0 03576013	8,792 03	0 00 0 00 0 00 -6 07 -5 75 -0 45 -121 18	8,658 58
TINA 7H-23X GARVIN, OK 0 03576013	-	MCF 1 0223			MCM MFL MGT MKTG MTT OKERRF OKEXCS OKMARG OKMARG OKPROD	32,258 62 35,337 61 8,834 91 6,146 53 0 00 169 43 160 96 12 86 3,388 60			0 00000000 0 00000000 0 00000000 0 000000		0 00 0 00 0 00 0 00 0 00 6 07 5 75 0 45 121 18	

00074600639

諁

Newfield Mid-Continent 4 Waterway Square Place Suite 100 The Woodlands Texas 77380 Owner Relations 281-210-3348 866-415-4470 toll free owner-relations@newfield.com Call Center Hours M-Th & 00AM CST - 3 30PM CST F & 00AM CST - 12 00PM CST

MARY & JAMES HARRISON FOUNDATION							
Owner Number	118340 - 1						
Check Number	1892075						
Remit Number	2042666						
Date	06/29/18						
· · ·	Page 77 of 86						

Lease Number			MYT Molumo	Deven 3	NICT CLIENT			1-	· ·			
Lease Name	Prod	Product	MKT Volume	Price	MKT Gross	Deducts	MKT Net	Туре	Payment	Owner Gross	Owner Deduct	Owner Net
County, State	Date mm/yy	UO M Factor			Ded Code			1	Decimal			
Entitled Interest		<u> </u>									Í	
401752 TINA 7H-23X	08/17	N	-768,479	0 426	-327,257 55	NFXMC MKT	-272,439 84	RI2	0 03576013	-11,702 77		-11,478 47
GARVIN, OK		GAL			MKTG	8 101 44		1	0.00000000			
0 03576013					MPROC	-8,181 44 -41,485 85			0 000000000 0 0 00000000000000000000000		000	
		÷.			OKERRF	-285 77			0 03576013		-10 23	
					OKEXCS	-271 48		1	0.03576013		-970	
401752	08/17	N	769 470	0.000	OKPROD	-5,715 43			0 03576013		·204 37	
TINA 7H-23X	00/17	GAL	768,479	0 426	327,257 55	NEXMC MKT	272,439 35	RI2	0 03576013	11,702 77		11,478 47
GARVIN, OK					мкта	8,181 44	1		0 000000000		0.00	
0 03576013					MPROC	41,485 85			0 00000000		ŏŏŏ	
					OKERRF	285 77			0 03576013		10 23	
					OKPROD	271 48 5,715 43			0 03576013 0 03576013		970	
401752	08/17	0	-13,538	46 662	-631,715 15	3,11343	-617,801 62	RI2	0 03576013	-22,590 22	204 37	-22,092 67
TINA 7H-23X		BBLS								11,000 22		-22,002 01
GARVIN, OK 0 03576013					TAX	-13,913 53			0 03576013		-497 55	
0 00010010	1						1					
401752	08/17	0	-4	46 711	-200 39		-195 98	RI2	0 03576013	-7 15	-	7.00
TINA 7H-23X		BBLS			~~~~~		-100 80	1.12	000010	-7 15		-7 00
GARVIN, OK			:		TAX	-4 41			0 03576013		-0 15	
0 03576013							-				i	
401752	08/17	0	13 639	46 662	P24 745 15	·	Ar7 001 00	-		·		
TINA 7H-23X	<b>1</b>	BBLS	10,000	40 002	631,715 15		617,801 62	RI2	0 03576013	22,590 22		22,092 67
GARVIN, OK					TAX	13,913 53			0 03576013		497 55	
0 03576013	1										407 00	
401752	08/17	0										
TINA 7H-23X	00/17	BBLS	4	46 711	200 39		195 98	RI2	0 03576013	7 15		7 00
GARVIN, OK		0020			TAX	4 41			0 03576013		0 15	
0 03576013							1		0.0010010		013	
401752	0047											
401752 TINA 7H-23X	09/17	G MCF	-88,018	3 027	-266,425 13	NFXMC MKT	-177,565 80	RI2	0 03576013	-9,527 38		-9,379 77
GARVIN, OK		1 0244			MCM	-32,124 17			0 000000000		0.00	
0 03576013					MFL	38,072 12			0 00000000		0.00	
					MGT	-8,788 52			0 00000000		0 00	
					MKTG	6,660,63			0.00000000		0.00	
					MTT OKERRE	0 00 -187 44			0 00000000 0 0 03576013		0.00	
					OKEXCS	-178 07			0 03576013		-6 71 -6 38	
					OKMARG	-13 22			0 03576013		-0 46	
401752	0047		0.0.0		OKPROD	-3,748 81			0 03576013		-134 06	
TINA 7H-23X	09/17	G MCF	88,018	3 027	266,425 13	NFXMC MKT	177,565 40	RI2	0 03576013	9,527 39		9,379 78
GARVIN, OK		1 0244			мсм	32,124 17			0 00000000	ľ	0 00	
0 03576013					MFL	38,072 12			0 00000000		0 00	
					MGT	8,788 52			0 00000000		0.00	
					MKTG MTT	6,660 63 0 00			0 00000000		0 00	
					OKERRF	187 44			0 03576013		0 00 6 71	
					OKEXCS	178 07			0 03576013		6 38	
					OKMARG	13 22			0 03576013		0 46	
401752	09/17	N	-738,488	0 470	OKPROD	3,748.81	2014 014 00	015	0 03576013		134 06	
TINA 7H-23X		GAL	-750,400	04/0	-347,241 36	NFXMC MKT	-284,041 96	RI2	0 03576013	-12,417 40		-12,183 42
GARVIN, OK					MKTG	-8,681 03			0 00000000		0 00	
0 03576013					MPROC	-49,166 42			0 00000000		0 00	
					OKERRF OKEXCS	-298 07			0 03576013	ł	-10 66	
					OKPROD	-283 17 -5,961 50			0 03576013 0 03576013		-10 13 -213 19	
401752	09/17	N	738,488	0 470	347,241 36	NFXMC MKT	284,041 44	RI2	0 03576013	12,417 40	-215 19	12,183 42
TINA 7H-23X		GAL					201,011 11	1.12	0 0007 00 10	12,417 40		12,103 42
GARVIN, OK 0 03576013			i		MKTG	8,681 03			0.00000000		0.00	
0 033700 13					MPROC	49,166 42			0 00000000	-	0.00	
		F			OKERRF OKEXCS	298 07 283 17	[		0 03576013 0 03576013		10 66 10 13	
			1		OKPROD	5,961 50	1		0 03576013		213 19	
401752		0	-11,509	48 528	-558,530 16		-546,230 14	RI2	0 03576013	19,973 10		19,533 25
TINA 7H-23X GARVIN, OK	F	BBLS										
0 03576013				-	TAX	-12,300 02			0 03576013		-439 85	
			1						1	F		
401752		o [	-6	48 579	-311 39	. 1	-304 53	RI2	0 03576013	-11 12		-10 88
TINA 7H-23X		BBLS					ł					10 00
GARVIN, OK 0 03576013					TAX	-6 86			0 03576013		-0.24	
		[				1						
0.03070013		1			550 505 40			-	ļ		-	
401752	09/17	0	11,509	48 528	558.530 161		546 230 14	212	0.03576013	19 073 10 /		
401752 TINA 7H-23X	09/17	o BBLS	11,509	48 528	558,530 16		546,230 14	RI2	0 03576013	19,973 10		19,533 25
401752	09/17	O BBLS	11,509	48 528	558,530 16 TAX	12,300 02	546,230 14	RIZ	0 03576013 0 03576013	19,973 10	439 85	19,533 25

Newfield Mid-Continent 4 Waterway Square Place Suite 100 The Woodlands Texas 77380 Owner Relations 281-210-3348 866-415-4470 toll free owner-relations@newfield.com Call Center Hours M-Th 8 00AM CST - 3 30PM CST F 8 00AM CST - 12 00PM CST

MARY & JAMES HARRIS	ON FOUNDATION
Owner Number	118340 - 1
Check Number	1892075
Remit Number	2042666
Date	06/29/18
	Page 78 of 86

Lease Number Lease Name	Prod Date	Product U O M	MKT Volume	Price	MKT Gross	Deducts	MKT Net	Туре	Payment Decimal	Owner Gross	Owner Deduct	Owner Net
County, State Entitled Interest	mm/yy				Ded Code							
401752 TINA 7H-23X GARVIN, OK	09/17	o BBLS	6	48 579	311 39 TAX	6 86	304 53	RI2	0 03576013 0 03576013	11 12	0 24	10 88
0 03576013 401752	10/17	G	-73,544	2912	-214,186 66	NFXMC MKT	-141,769 76	RI2	0 03576013	-7,659 35	ļ	-7,541 49
TINA 7H-23X GARVIN, OK 0 03576013		MCF 1 0244			MCM MFL	-27,069 17 -30,060 08		i	0 00000000 0 00000000		0.00	
					MGT MKTG MTT OKERRF OKEXCS OKMARG OKPROD	-7,370 83 -5,354 67 0 00 -149 69 -142 20 -11 04 -2,993 73			0 0000000 0 0000000 0 0000000 0 03576013 0 03576013 0 03576013 0 03576013		0 00 0 00 -5 35 -5 07 -0 38 -107 06	
401752 TINA 7H-23X	10/17	MCF	73,544	2 912	214,186 66	NFXMC MKT	141,769 44	RI2	0 03576013	7,659 35		7,541 49
GARVIN, OK 0 03576013		1 0244			MCM MFL MGT MKTG MTT OKERRF OKERRF OKERRS OKMARG	27,069 17 30,060 08 7,370 83 5,354 67 0 00 149 69 142 20 11 04			0 00000000 0 00000000 0 00000000 0 000000		000 000 000 000 000 535 535 507 038	
401752 TINA 7H-23X	10/17	N GAL	-620,845	0 496	OKPROD -308,016 43	2,993 73 NFXMC MKT	-253,121 63	RI2	0 03576013 0 03576013	-11,014 72	107 06	-10,806 26
GARVIN, OK 0 03576013					MKTG MPROC OKERRF OKEXCS OKPROD	-7,700 41 -42,420 84 -265 60 -252 32 -5,311 91			0 00000000 0 00000000 0 03576013 0 03576013 0 03576013		0 00 0 00 -9 49 -9 02 -189 95	
401752 TINA 7H-23X	10/17	N GAL	620,845	0 496	308,016 43	NFXMC MKT	253,121 17	RI2	0 03576013	11,014 71		10,806 25
GARVIN, OK 0 03576013					MKTG MPROC OKERRF OKEXCS OKPROD	7,700 41 42,420 84 265 60 252 32 5,311 91			0 00000000 0 00000000 0 03576013 0 03576013 0 03576013	i	0 00 0 00 9 49 9 02 189 95	
401752 TINA 7H-23X GARVIN, OK 0 03576013	10/17	O BBLS	-9,314	49 860	-464,415 32 TAX	-10,226 52	-454,188 80	RI2	0 03576013 0 03576013	-16,607 56		-16,241 86
401752 TINA 7H-23X GARVIN, OK 0 03576013	10/17	O BBLS	ō	49 857	-3 49 TAX	-0 08	-3 41	RI2	0 03576013 0 03576013	-0 13	0.00	-0 13
401752 TINA 7H-23X	10/17	O BBLS	9,314	49 860	464,415 32		454,188 80	RI2	0 03576013	16,607 56		16,241 86
GARVIN, OK 0 03576013				i l	TAX	10,226 52			0 03576013		365 70	
401752 TINA 7H-23X	10/17	O BBLS	0	49 857	3 49		3 41	RI2	0 03576013	0 13		0 13
GARVIN, OK 0 03576013					TAX	0.08			0 03576013		0.00	
401752 TINA 7H-23X GARVIN, OK	11/17	G MCF 1 0642	-55,530	2 991	-166,086 54 MCM	NFXMC MKT <sup>1</sup> -19.053 39	-114,520 31	RI2	0 03576013	-5,939 28	0 00	-5,844 21
401752	11/17		55,530	2 991	MFL MFL MGT MKTG OKERRF OKEXCS OKMARG OKMARG OKPROD 166,086 54	-21,103 38 -5,167 30 -4,152 16 0 00 -120 76 -114 72 -8 34 -2,415 24 NFXMC MKT	114,520.06	RI2	0 00000000 0 00000000 0 00000000 0 000000	5,939 29	0 00 0 00 0 00 -4 31 -4 09 -0 29 -86 38	5,844 22
TINA 7H-23X GARVIN, OK 0 03576013		MCF 1 0642			MCM MFL MGT MKTG OKERRF OKEXCS OKMARG OKMARG	19,053 39 21,103 88 5,167 30 4,152 16 0 00 120 76 114 72 8 34 2,415 24	-		0 00000000 0 00000000 0 00000000 0 000000	-	0 00 0 00 0 00 0 00 0 00 4 31 4 09 0 29 86 38	

00074600640

\_

Newfield Mid-Continent 4 Waterway Square Place Suite 100 The Woodlands Texas 77380 Owner Relations 281-210-3348 856-415-4470 toll free owner-relations@newfield.com Call Center Hours M-Th 8 00AM CST - 3 30PM CST F 8 00AM CST - 12 00PM CST

MARY & JAMES HARRIS	ON FOUNDATION
Owner Number	118340 - 1
Check Number	1892075
Remit Number	2042666
Date	06/29/18
	Page 79 of 86

Lease Number Lease Name County, State Entitled Interest	Prod Date mm/yy	Product U O M Factor	MKT Volume	Price	MKT Gross Ded Code	Deducts	MKT Net	Туре	Payment Decimal	Owner Gross	Owner Deduct	Owner Net
401752 TINA 7H-23X	11/17	N GAL	-344,170	0 598	-205,896 16	NFXMC MKT	-167,844 55	RI2	0 03576013	-7,362.87	<u> </u>	-7,224 60
GARVIN, OK 0 03576013 401752	11/17	N	344,170	0 598	MKTG MPROC OKERRF OKEXCS OKPROD 205,896 16	-5,147 40 -29,743 74 -176 15 -167 34 -3,523 05 NEXMC MKT	187,844 25	RI2	0 00000000 0 00000000 0 03576013 0 03576013 0 03576013 0 03576013	7,362 87	0 00 0 00 -6 30 -5 98 -125 99	7,224.60
TINA 7H-23X GARVIN, OK 0 03576013		GAL			MKTG MPROC OKERRF OKEXCS OKPROD	5,147 40 29,743 74 176 15 167 34 3,523 05			0 00000000 0 00000000 0 03576013 0 03576013		0 00 0 00 6 30 5 98	1,224 00
401752 TINA 7H-23X GARVIN, OK 0 03576013	11/17	o BBLS	-6,852	55 172	-378,019 01 TAX:	-8,321 50	-369,697 51	RI2	0 03576013 0 03576013 0 03576013	-13,517 99	125 99 -297 58	-13,220 41
401752 TINA 7H-23X GARVIN, OK 0 03576013	11/17	O BBLS	-31	55 222	-1,716 31 TAX	-37 78	-1,678 53	RI2	0 03576013 0 03576013	-61 38	-1 34	-60 04
401752 TINA 7H-23X GARVIN, OK 0 03576013	11/17	O BBLS	6,852	55 172	378,019 01 TAX	8,321 50	369,697 51	RI2	0 03576013 0 03576013	13,517 99	297 58	13,220 41
401752 TINA 7H-23X GARVIN, OK 0 03576013	11/17	o BBLS	31	55 222	1,716 31 TAX	37 78	1,678 53	RI2	0 03576013 0 03576013	61 38	1 34	60 04
401752 TINA 7H-23X GARVIN, OK 0 03576013	12/17	G MCF 1 0642	-6,590	3 084	-20,324 97 MCM	NEXMC MKT -2,259 86	-14,087 38	RI2	0 03576013	-726 82	0 0G	-715 15
401752 TINA 7H-23X		G MCF	6,590	3 084	MFL MGT MKTG MTT OKERRF OKEXCS OKMARG OKPROD 20,324 97	-2,595 28 -817 02 -508 12 0 00 -14 85 -14 11 -0 99 -297 06 NFXMC MKT	14,087 35	Ri2	0 00000000 0 00000000 0 00000000 0 000000	726 82	0 00 0 00 0 00 -0 52 -0 50 -0 03 -10 62	715 15
SARVIN, OK 203576013 101752		1 0642			MCM MFL MGT MKTG MKTR OKERRF OKEXCS OKMARG OKPROD	2,259 86 2,595 28 617.02 508 12 0 00 14 85 14 11 0 99 297 06			0 00000000 0 00000000 0 00000000 0 000000		0 00 0 00 0 00 0 00 0 00 0 50 0 50 0 03 10 62	
IINA 7H-23X SARVIN, OK 0 03576013		N GAL	-41,715	0.567	-23,671 59 MKTG MPROC OKERRF OKEXCS	NFXMC MKT -591 79 -3,694 18 -20 08 -19 07	-19,126 10		0 03576013 0 00000000 0 00000000 0 03576013 0 03576013	-846 51	0 00 0 00 -0 71 -0 67	-830 76
101752 FINA 7H-23X SARVIN, OK 0 03576013		N GAL	41,715	0 567	OKPROD 23,671 59 MKTG MPROC OKERRF	-401 55 NFXMC MKT 591 79 3,594 18 20 08	19,126 06	RI2	0 03576013 0 03576013 0 00000000 0 00000000 0 02576012	846 51	-14 37 0 00 0 00	830 76
101752 TINA 7H-23X BARVIN, OK 0 03576013	12/17	o BBLS	-902	56 569	OKEXCS OKPROD -51,014 94 TAX	19 07 401 55 -1,122 93	-49,892 01	RI2	0 03576013 0 03576013 0 03576013 0 03576013 0 03576013	-1,824 31	0 71 0 67 14 37 -40 14	-1,784 17
101752 TINA 7H-23X SARVIN, OK 03575013	12/17	O BBLS	902	56 569	51,014 94 TAX	1,122 93	49,892 01		0 03576013 0 03576013	1,824 31	40 14	1,784 17

Newfield Mid-Continent 4 Waterway Square Piace Surte 100 The Woodlands Texas 77380 Owner Relations 281-210-3348 866-415-4470 toll free owner-relations@newfield.com Call Center Hours M-Th & 00AM CST - 3 30PM CST F & 00AM CST - 12 00PM CST

MARY & JAMES HARRISON FOUNDATION							
Owner Number	118340 - 1						
Check Number	1892075						
Remit Number	2042666						
Date	06/29/18						
	Page 80 of 86						

Lease Number	Prod	Product	MKT Volume	Price	MKT Gross	Deducts	MKT Net	⊺уре	Payment	Owner Gross	Owner Deduct	Owner Net
Lease Name County, State	Date	U O M Factor			Ded Code				Decimal			
Entitled Interest 401752	mm/yy 01/18		-19,934	3 0 9 0	-61,588.66	NFXMC MKT	-42,376 05	PI7	0 03576013	-2,202 42		-2,167 24
TINA 7H-23X	07/0	MCF	-18,834	3 090			142,370.03			-2,202 42		
GARVIN, OK 0 03576013		1 0642			MCM MFL MGT	-7,113 57 -7,864 15 -1,922 48		,	0 0000000000000000000000000000000000000		0 00 0 000	
					MKTG	-1,539 72			0 000000000		0.00	
					MTT OKERRF	0 00			0 00000000 0 03576013		0 00 -1 60	
					OKEXCS	-42 45			0 03576013		-1 52	
					OKMARG OKPROD	-2 99 -893 77			0 03576013		-0 10 -31 96	
401752	01/18	G	19,934	3 0 9 0	61,588 66	NFXMC MKT	42,375 96	RI2	0 03576013	2,202 43	-0100	2,167 25
TINA 7H-23X		MCF	-			7 440 67		i	0 000000000		000	
GARVIN, OK 0 03576013		1 0642			MCM MFL	7,113 57 7,864 15			0 00000000		0.00	
					MGT MKTG	1,922 48 1,539 72		ļ	0 00000000		0 00 0 00	
					MTT	1,53972			0 000000000		0.00	
					OKERRF OKEXCS	44 69 42 45			0 03576013 0 03576013		1 60 1 52	
					OKMARG	42 45			0 03576013		0.10	
					OKPROD	893 77			0 03576013		31.96	0 557 00
401752 TINA 7H-23X	01/18	N GAL	-126,188	0 578	-72,878 28	NFXMC MKT	-59,234 56	RIZ	0 03576013	-2,606 13		-2,557 29
GARVIN, OK	-	0.12			MKTG	-1,821 96		1	0 000000000		0.00	
0 03576013					MPROC OKERRF	-10,707 02 -62 17			0 00000000 0 03576013		0 00 -2 24	
					OKEXCS	-59 06			0 03576013		-2 13	
401752	01/18	N	126,188	0 578	OKPROD 72,878 28	-1,243 43 NFXMC MKT	59,234 46	RI2	0 03576013	2,606 13	-44 47	2,557 29
TINA 7H-23X	101/18	GAL	120,100	0.378	72,070 20		00,204 40	IN Z	0 000/0010	2,000 10		2,001 20
GARVIN, OK 0 03576013			-		MKTG MPROC	1,821 96 10,707 02		1	0 000000000		0.00	
0.00010010					OKERRE	62 17			0 03576013		2 24	
					OKEXCS OKPROD	59 06 1,243 43		ļ	0 03576013		2 13 44 47	
401752	01/18	0	-2,720	62 484	-169,965 88	1,243 43	-166,225 59	RI2	0 03576013	-6,078 00	44.47	-5,944 25
TINA 7H-23X		BBLS				2 7 40 27		i .	0 03576013		100.75	
GARVIN, OK 0 03576013				i	TAX	-3,740 27			0.035/6013		-133 75	
401752	01/18		10	62 534	-596 57		-583 44	RI2	0 03576013	-21 32		-20 86
TINA 7H-23X GARVIN, OK		BBLS	:		TAX	-13 13			0 03576013		-0 46	
0 03576013						10.10		}			5.0	
401752	01/18	0	2 720	62 484	169,965 86		166,225 59	RI2	0 03576013	6,078 01		5,944 26
TINA 7H-23X		BBLS	_1		· I							
GARVIN, OK 0.03576013					TAX	3,740 27		1	0 03576013		133 75	
401752 TINA 7H-23X	01/18	O BBLS	10	62 534	596 57		583 44	RI2	0 03576013	21 32		20 86
GARVIN, OK		DUCO	:		TAX	13 13	[		0 03576013		0 46	
0 03576013								1				
401752	02/18	G	29,880	3 017	-90,140 28	NEXMC MKT	-62,164 49	RI2	0 03576013	-3,223 41		-3,171 77
TINA 7H-23X GARVIN, OK		MCF 1 0642			мсм	-10,437 58			0 00000000		0.00	
0 03576013		1 00-12			MFL	-11,323 43			0 000000000		0.00	
					MGT MKTG	-2,827 04 -2,253 51			0 0000000000000000000000000000000000000		0 00 0 00	
					MTT	0.00		<u>.</u>	0.00000000		0.00	
					OKERRF OKEXCS	-65 55 -62 27			0 03576013 0 03576013		-2 36 -2 24	
					OKMARG	-4 49			0 03576013		-D 16	
401752	02/18	G	20.660	3 017	OKPROD 90,140 28	-1,311 04 NFXMC MKT	8216436		0 03576013	2 009 44	-46 88	3 171 77
TINA 7H-23X	0218	MCF	29,880	507			62,164 36	1412		3,223 41		3,171 77
GARVIN, OK 0.03576013		1 0642			MCM MFL	10,437 58 11,323 43		!	0 0000000000000000000000000000000000000		0 00 0 00	
0.00010010					MGT	2,827 04			0 00000000		0.00	
					MKTG MTT	2,253 51 0 00		ł	0 00000000		0 00 0 00	
					OKERRF	65 55		l	0 03576013		2 36	
					OKEXCS	62 27			0 03576013		2 24	
					OKMARG OKPROD	4 49 1,311 04			0 03576013		0 16 46 88	
401752	02/18	N	-180,569	0 522	-94,262 10	NEXMC MKT	-73,015 99	RI2	0 03576013	-3,370 82		-3,310 57
TINA 7H-23X GARVIN, OK		GAL			MKTG	-2,356 55			0 00000000		D 00	
0 03576013		1			MPRÓC	17,528 51			0.00000000		0.00	
					OKERRF OKEXCS	-76 73 -72 90			0 03576013 0 03576013		-2 75 -2 61	
		4			OKPROD	-1,534 67	ł	1	0 03576013		-54 89	

00074600641

Newfield Mid-Continent 4 Waterway Square Place Suite 100 The Woodlands Texas 77380 Owner Relations 281-210-3348 866-415-4470 toll free owner-relations@newfield.com Call Center Hours M-Th & DOAM CST - 3 30PM CST F & 00AM CST - 12 00PM CST

MARY & JAMES HARRISON FOUNDATION							
Owner Number	118340 - 1						
Check Number	1892075						
Remit Number	2042666						
Date	06/29/18						
	Page 81 of 86						

Lease Number	_	<u> </u>	NOT YOU	1.0	1.1.2	<u> </u>						
Lease Name County, State Entitled Interest	Prod Date mm/yy	Product U O M Factor	MKT Volume	Price	MKT Gross Ded Code	Deducts	MKT Net	Туре	Payment Decimal	Owner Gross	Owner Deduct	Owner Net
401752	02/18	N	180,569	0 522	94,262 10	NEXING MIKT	73,015 85	RI2	0 03576013	3,370 82	ļ	3,310 57
TINA 7H-23X GARVIN, OK 0 03576013 401752 TINA 7H-23X GARVIN, OK 0 03576013	02/18	GAL O BBLS	-3,790	61 143	MKTG MPROC OKERRF OKEXCS OKPROD -231,712 01 TAX	2,356 55 17,528 51 76 73 72 90 1,534 67 -5,099 34	-226,612 67		0 00000000 0 00000000 0 03576013 0 03576013 0 03576013 0 03576013 0 03576013	-8,286 05	0 00 0 00 2 75 2 61 54 89 -182 36	-8,103 69
401752 TINA 7H-23X GARVIN, OK 0 03576013	02/18	o BBLS	-11	61 194	-685 98 TAX	-15 10	-670 88	RI2	0 03576013	-24 54	-0 53	-24 01
401752 TINA 7H-23X GARVIN, OK 0 03576013	02/18	O BBLS	3,790	61 143	231,712 01 TAX	5,099 34	226,612 67	Ri2	0 03576013 0 03576013	8,286 05	182 38	8,103 69
401752 TINA 7H-23X GARVIN, OK 0 03576013	02/18	O BBLS	11	61 194	685 98 TAX	15 10	670 88	R12	0 03576013 0 03576013	24 54	0 53	24 01
401752 TINA 7H-23X	03/18	G MCF	-38,009	2 273	-86,408 90	NFXMC MKT	-55,281 36	RI2	0 03576013	-3,090 00		3,043 93
GARVIN, OK 0 03578013 401752	03/18	1 0642	. 38,009	2 273	MCM MFL MKTG MKTG OKERRF OKERRF OKEXCS OKMARG OKPROD 86,408 90	-13,393 32 -10,950 75 -3,631 25 -2,160 22 -0 00 -58 43 -55 51 -5 71 -1,166 67 NFXMC MKT	55,281 23	-	0 00000000 0 00000000 0 00000000 0 000000		0.00 0.00 0.00 0.00 -2.10 -1.99 -0.20 -41_78	
TINA 77-23X GARVIN, OK 0 03578013		MCF 1 0642			MCM MFL MKTG MKTG OKERRF OKERRF OKERKG	13,393 32 10,950 75 3,631 25 2,160 22 0 00 58 43 55 51 5 71	30,201 23	Rł2	0 03576013 0 00000000 0 00000000 0 00000000 0 000000	3,090 00	0 00 0 00 0 00 0 00 2 10 1 99 0 20	3,043 93
401752 TINA 7H-23X GARVIN, OK		N GAL	-235,063	0.511	OKPROD -120,058 62 MKTG	1,168 67 NEXMC MKT -3,001 47	-96,249 66	RI2	0 03576013 0 03576013 0 00000000	-4,293 30	41 78	-4,213 98
0 03576013 401752 TINA 7H-23X		N GAL	235,063	0 511	MPROC OKERRF OKEXCS OKPROD 120,058 52	-19,001 00 -101 06 -96 00 -2,021 15 NFXMC MKT	96,249 48	RI2	0 00000000 0 03576013 0 03576013 0 03576013 0 03576013	4,293 30	0 00 -3 61 -3 43 -72 28	4,213 98 <sup>8</sup>
GARVIN, OK 0 03576013 401752	03/18	0	-5,312	61 886	MKTG MPROC OKERRF OKEXCS OKPROD -328,754 17	3,001 47 19,001 00 101 06 96 00 2,021 15	-321,519 42	RI2	0 00000000 0 00000000 0 03576013 0 03576013 0 03576013 0 03576013	-11,756 30	0 00 0 00 3 61 3 43 72 28	-11,497 60
TINA 7H-23X GARVIN, OK 0 03576013		BBLS			TAX	-7,234 75	021,010 42		0 03576013	-11,730 30	-258 70	411,497 OU
401752 TINA 7H-23X GARVIN, ОК D 03576013	03/18	O BBLS	-12	61 936	-763 67 TAX	· <b>1</b> 6 81	-746 86	l	0 03576013 0 03576013	-27 32	-0 59	-26 73
401752 TINA 7H-23X GARVIN, OK 0 03576013		O BBLS	5,312	61 886	328,754 17 TAX	7,234 75	321,519 42	- 1	0 03576013 0 03576013	11,756 29	258 70	11,497 59
401752 FINA 7H-23X GARVIN, OK 0 03576013	03/18	o BBLS	12	61 936	763 67 TAX	16.81	746 86	İ	0 03576013 0 03576013	27 32	0 59	26 73

Newfield Mid-Continent 4 Waterway Square Place Suite 100 The Woodlands Texas 77380 Owner Relations 281-210-3348 866-415-4470 toll free owner-relations@newfield com Call Center Hours M-Th 8 00AM CST - 3 30PM CST F 8 00AM CST - 12 00PM CST

MARY & JAMES HARRISON FOUNDATION						
Owner Number	118340 - 1					
Check Number	1892075					
Remit Number	2042666					
Date	06/29/18					
-	Page 82 of 86					

Lease Number Lease Name County, State	Prod Date	Preduct U O M	MKT Volume	Рпсе	MKT Gross	Deducts	MKT Net	Туре	Payment Decimal	Owner Gross	Owner Deduct	Owner Net
Entried Interest 401752	04/18	Factor	34,140	2 020	68,964,95	NFXMC MKT	40,865 61	RI2	0 03576013	2,466 19		2,432 02
TINA 7K-23X GARVIN, OK 0 03576013 401752	04/18	MCF 1 0196	34,140		MCM MFL MGT MKTG MKTG OKERRF OKEXCS OKMARG OKMARG OKPROD 68,964 95	12,698 75 9,508 50 3,448 60 1,724 12 0 00 43 31 41 14 5 13 866 18 NFXMC MKT	40,865 61	RI2	0 000000000 0 00000000 0 00000000 0 000000	2,466 19	0 00 0 00 0 00 0 00 0 00 1 55 1 47 0 17 30 98	2,432 02
TINA 7H-23X GARVIN, OK 0 03576013 401752	04/18	MCF 1 0196	-34,140	2 020	MCM MFL MKTG MKTG OKERRF OKERRF OKMARG OKMARG OKMARG 68,964 95	12,698 75 9,508 50 3,448 60 1,724 12 0 00 43 31 41 14 5 13 866 18 NFXMC MKT	-40,865 61	RI2	0 00000000 0 00000000 0 00000000 0 000000	-2,466 19	0 00 0 00 0 00 0 00 1 55 1 47 0 17 30 98	-2,432 02
TINA 7H-23X GARVIN, OK 0 03576013 401752	04/18	MCF 1 0196	276,181	0 461	MCM MFL MKTG OKERRF OKERRF OKMARG OKMARG OKPROD 127,188 40	-12,698 75 -9,508 50 -3,448 60 -1,724 12 0 00 -43 31 -41 14 -5 13 -866 18 NFXMC MKT	102,723 84	RI2	0 00000000 0 00000000 0 00000000 0 000000	4,548 29	0 00 0 00 0 00 0 00 -1 55 -1 47 -0 17 -30 98	4,463 66
TINA 7H-23X GARVIN, OK 0 03576013		GAL			MKTG MPROC OKERRF OKEXCS OKPROD	3,179 71 19,354 06 107 83 102 44 2,156 69	-102,723 84	Dia	0 00000000 0 00000000 0 03576013 0 03576013 0 03576013 0 03576013	-4,548 29	0 00 0 00 3 86 3 65 77 12	-4,463 66
401752 TINA 7H-23X GARVIN, OK 0 03576013 401752	04/18 04/18	N GAL N	-276,181 276,181	0 461	-127,188 40 MKTG MPROC OKERRF OKERCS OKPROD 127,188 40	NFXMC MKT -3,179 71 -19,354 06 -107 83 -102 44 -2,156 69 NFXMC MKT	102,723 64		0 00000000 0 00000000 0 03576013 0 03576013 0 03576013 0 03576013	4,548 28	0 00 0 00 -3 86 -3 65 -77 12	4,463 65
TTINA 7H-23X GARVIN, OK 0 03576013 401752 TTINA 7H-23X	04/18	O BBLS	4,233	65 303	MKTG MPROC OKERRF OKEXCS OKPROD 276,419 14	3,179 71 19,354 06 107 83 102 44 2,156 69	270,336 92	RI2	0 00000000 0 00000000 0 03576013 0 03576013 0 03576013 0 03576013	9,884 79	0 00 0 00 3 86 3 65 77 12	9,667 27
GARVIN, OK 0 03576013					TAX	6,082 22	445 70	613	0 03576013	5 33	217 52	5 21
401752 TINA 7H-23X GARVIN, OK 0 03576013	04/18	O BBLS		65 351	149 00 TAX	3 28	14372	RIZ	0 03576013		0 12	02
401752 TINA 7H-23X GARVIN, OK 0 03576013	04/18	O BBLS	-4,233	65 303	-276,419 14 TAX	-6,082 22	-270,336 92	RI2	0 03576013 0 03576013		-217 52	-9,667 27
401752 TINA 7H-23X GARVIN, OK 0 03576013	04/18	BBLS	-2	65 351	-149 00 TAX	-3 28	-145 72	RI2	0 03576013 0 03576013	-5 33	-0 12	-5 21
401752 TINA 7H-23X GARVIN, OK 0 03576013	04/18	O BBLS	4,233	65 303	276,419 14 TAX	6,082 22	270,336 92	RI2	0 03576013 0 03576013	9,884 80	217 52	9,667 28
401752 TINA 7H-23X GARVIN, OK 0 03576013	04/18	O BBLS	2	65 351	149.00 TAX	3 28	145 72	RI2	0 03576013	5 33	0 12	5 21

Newfield Mid-Continent 4 Waterway Square Place Suite 100 The Woodlands Texas 77380 Owner Relations 281-210-3348 865-415-4470 toll free owner-relations@newfield.com Call Center Hours M-Th & 00AM CST - 3 30PM CST F & 00AM CST - 12 00PM CST

	Page 83 of 86					
Date	06/29/18					
Remit Number	2042666					
Check Number	1892075					
Owner Number	118340 - 1					
MARY & JAMES HARRISON FOUNDATION						

Lease Number		т —	MKT Volume	Price	MKT O			1-			·	
Lease Name County, State Entitled Interest	Prod Date mm/yy	Product U O M Factor	MICE VOIUTILE	Prince	MKT Gross	Deducts	MKT Net	Тур	Payment Decimal	Owner Gross	Owner Deduct	Owner Net
401754 TINA 8H-26	04/18	G MCF	25,650	2 013	51,626.08	NFXMC MKT	30,915 64	RI2	0 04292763	2,216 18		2,185 13
GARVIN, OK 0 04292763 401754	04/18	1 0189	197,544	0 446	MCM MFL MKTG MKTT OKERRF OKERCD OKMARG OKPROD 88,195.67	9,328 66 6,985 06 2,533 39 1,290 65 0 00 32 78 31 14 3 85 655 58 NFXMC MKT		RI2	0 00000000 0 00000000 0 00000000 0 000000		0 00 0 00 0 00 0 00 0 00 1 41 1 34 0 16 28 14	
TINA 8H-26 GARVIN, OK 0 04292763		GAL			MKTG MPROC OKERRF OKEXCS OKPROD	2,204 89 14,217 72 73 98 70 28 1,479 56			0 00000000 0 00000000 0 04292763 0 04292763	3,786 03	0 00 . 0 00 3 17 3 01	3,716 34
401754 TINA 8H-26 GARVIN, OK 0 04292763	04/18	O BBLS	2,428	65 303	158,541 24 TAX	3,488 48	155,052 76	RI2	0 04292763 0 04292763 0 04292763	6,805 81	63,51 149,76	6,656 05
401754 TINA 8H-26 GARVIN, OK	04/18	O BBLS	1	65 351	96 72 TAX	213	94 59	RI2	0 04292763	4 16	0 09	4 07
0 04292763											000	
401835 FERGUSON 7H-14X GARVIN, OK 0 01007464	01/18	G MCF 1 0741	48,212	3 1 4 2	151,496 83 MCM MFL	NFXMC MKT 18,488 12 20,441 24	101,866 88	RI2	0 01007464	1,526 26	0.00	1,502 38
401835 FERGUSON 7H-14X GARVIN. OK	01/18	N GAL	. 361,171	0 612	MGT MKTG MTT OKERRF OKEXCS OKMARG OKPROD 220,974 17	4,997 11 3,787 42 0 00 107 57 102 19 7 24 2,151 41 NFXMC MKT	183,951 07	RI2	0 0000000 0 00000000 0 00000000 0 000000	2,226 23	0 00 0 00 0 00 0 00 1 09 1 04 0 07 21 68	. 2,183 56
0 01007484 401835 FERGUSON 7H-14X GARVIN, OK	01/18	O BBLS	11,864	61 534	MKTG MPROC OKERRF OKEXCS OKPROD 717,744 27 TAX	5,524 35 27,950 86 193 02 183 37 3,860 47 15,795 31	701,948 96	RI2	0 00000000 0 00000000 0 01007464 0 01007464 0 01007464 0 01007464 0 01007464	7,231 01	0 00 0 00 1 94 1 84 38 89	7,071 88
0 01007464						10,100 01			0 01007484		159 13	
401835 FERGUSON 7H-14X GARVIN, OK 0 01007464	01/18	O BBLS	137	62 534	8,565 91 TAX	188 50	8,377 41	RI2	0 01007464 0 01007464	86 30	1 89	84 41
401835 FERGUSON 7H-14X GARVIN, OK 0 01007463		G MCF 1 0642	40,111	3 042	122,015 15 MCM MFL MKTG MKTG MKTRG	NFXMC MKT 14,597 64 15,836 59 3,953 81 3,050 38 0 00 87 63	82,930 72	RI2	0 01007463 0 00000000 0 00000000 0 00000000 0 000000	1,229 26	0 00 0 00 0 00 0 00 0 00 0 00	1,209 80
401835 FERGUSON 7H-14X GARVIN, OK 0 01007463	02/18	N GAL	267,338	0 553	OKEXCS OXMARG OKPROD 147,846 66 MKTG MPROC OKERRF	85 25 6 02 1,752.54 NFXMC NIKT 3,696 17 24,516 07 24,516 07	117,270 76		0 01007463 0 01007463 0 01007463 0 01007463 0 01007463 0 00000000 0 00000000	1,489 49	0 84 0 06 17 67 0 00 0 00	1,462 23
401835 FERGUSON 7H-14X	02/18	0 BBLS	15,49 <del>5</del>	60 193	OKERRF OKEXCS OKPROD 932,723 44	123 33 117 16 2,466 61	912,195 93		0 01007463 0 01007463 0 01007463 0 01007464	9,396 86	1 24 1 18 24 84	9,190 05
GARVIN, OK 0 01007464					TAX	20,527 51		l	0 01007464		206 81	
401835 FERGUSON 7H-14X GARVIN, OK		O BBLS	185	59 193	10,951 93		10,710 89		0 01007464	110 35	-	107 92
0 01007464					TAX	241 04	4		0 01007464		2 43	

Newfield Mid-Continent 4 Waterway Square Place Suite 100 The Woodlands Texas 77380 Owner Relations 281-210-3348 866-415-4470 toll free owner-relations@newfield.com Cail Center Hours M-Th 8 00AM CST - 3 30PM CST F 8 00AM CST - 12 00PM CST

MARY & JAMES HARRISON FOUNDATION						
Owner Number	118340 - 1					
Check Number	1892075					
Remit Number	2042666					
Date	06/29/18					
	Page 84 of 86					

Lease Number	Prod	Product	MIKT Volume	Price	MKT Gross	Deducts	MKT Net	Туре	Payment	Owner Gross	Owner Deduct	Owner Net
Lease Name	Date	U O M			Ded Code				Decimal			
County, State Entitled Interest	rnm/yy	Factor						L				
401835 FERGUSON 7H-14X GARVIN, OK 0 01007464	02/18	O BBLS	47	61 193	2,858 34 TAX	62 90	2,795 44	RI2	0 01007464 0 01007464	26 79	0 62	28 17
401835 FERGUSON 7H-14X	03/18	G MCF	79,077	2 280	180,319 60	NFXMC MKT	114,512 94	RI2	0 01007463	1,816 66		1,789 74
GARVIN, OK 0 01007463		1 0642			MCM MFL MGT MKTG OKERRF OKEXCS OKEXCS OKMARG OKPROD	28,267 42 23,112 25 7,663 98 4,507 99 0 00 121 27 115 21 11 88 2,425 52			0 00000000 0 00000000 0 00000000 0 000000		0 00 0 00 0 00 0 00 1 21 1 15 0 12 24 44	
401835 FERGUSON 7H-14X GARVIN, OK D D1007463	03/18	GAL	505,214	0 526	265,824 71 MKTG MPROC OKERRF	NFXMC MKT 6,645 62 40,102 77 225 72	214,739 21	RI2	0 01007463 0 00000000 0 00000000 0 01007463	2,678 08	0 00 0 00 2 28	2,628 16
401835 FERGUSON 7H-14X	03/18	OBELS	19,465	60 936	OKEXCS OKPROD 1,186,144 09	214 44 4,514 44	1,160,040 10	RI2	0 01007463 0 01007463 0 01007464	11,949 98	2 15 45 49	11,687 00
GARVIN, OK 0 01007464					TAX	26,103 99	1		0 01007464		262 98	
401835 FERGUSON 7H-14X GARVIN, OK 0 01007464	03/18	O BBLS	45	61 936	2,812 53 TAX	61 89	2,750 64	RIŻ	0 01007464 0 01007464	28 32	0.61	27 71
401835 FERGUSON 7H-14X GARVIN, QK	04/18	G MCF 1 0642	48,297	2 1 1 3	102,057 73 MCM	NFXMC MKT 19,060 75	59,831 94	RI2	0 01007463	1,028 21	0.00	1,014 09
0 01007463					MFL MGT MKTG MTT OKERR# OKEXCS OKMARG OKPROD	14,272,20 5,176,33 2,551,45 0,00 63,55 60,37 7,25 1,270,97			0 00000000 0 00000000 0 00000000 0 000000	•	0 00 0 00 0 00 0 64 0 61 0 07 12 80	
401835 FERGUSON 7H-14X GARVIN, OK 0 01007463	04/18	GAL	421,072	0 479	201,543 82 MKTG MPROC OKERRF OKEXCS OKPROD	NFXMC MKT 5,038 59 29,050 32 172 50 163 87 3,449 87	164,136 85	R12	0 01007463 0 00000000 0 00000000 0 01007463 0 01007463 0 01007463	2,030 49	0 00 0 00 1 73 1 66 34 75	1,992 35
401835 FERGUSON 7H-14X GARVIN, OK 0 01007464	04/18	O BBLS	13,512	64 353	869,551 05 TAX	19,133 94	850,417 11	RI2	0 01007464 0 01007464	8,760 41	192 75	8,567 66
401835 FERGUSON 7H-14X GARVIN, OK 0 01007454	04/18	O BBLS	6	65 353	423 49 TAX	9 32	414 17	R12	0 01007464 0 01007464	4 26	0.09	4 16
401837 FERGUSON 8H-14X	01/18	MCF	57,095	3 142	179,409 20	NFXMC MKT	120,653 78	RI2		1,767 19		1,739 55
GARVIN, OK 0 00985003		1 0741			MCM ME MGT MKTG OKERRF OKEXCS OKMARG OKPROD	21,894 45 24,207 41 5,917 79 4,485 23 0 00 127 39 121 02 8 57 2,547 79			0 00000000 0 00000000 0 00000000 0 000000		0 00 0 00 0 00 0 00 1 27 1 20 0 08 25 09	
401837 FERGUSON 8H-14X GARVIN, OK 0 00985003	01/18	N GAL	427,715	0.612	MKTG MPROC OKERRF OKEXCS	NFXMC MKT 6,542 18 33,100 64 228 59 217 16		RI2	0 00000000 0 00000000 0 00985003 0 00985003	2,577 63	0 00 0 00 2 25 2 13	2,528 23
401837 FERGUSON 8H-14X GARVIN, OK 0 00985003	01/18	O BBLS	12,164	61 534	OKPROD 748,477 42 TAX	<b>4,57</b> 1 73 16,471 65	732,005 77	RI2	0 00985003 0 00985003 0 00985003	7,372 52	45 02 162 25	7,210 27

2

DETACH AND RETAIN THIS STATEMENT FOR TAX PURPOSES COPIES WILL NOT BE PROVIDED WHEN MAKING INQUIRIES, PLEASE HAVE OWNER NUMBER AND

Newfield Mid-Continent 4 Waterway Square Place Suite 100 The Woodlands Texas 77380 Owner Relations 281-210-3348 281-270-3348 865-415-4470 toll free owner-relations@newfield.com Call Center Hours M-Th 8 00AM CST - 3 30PM CST F 8 00AM CST - 12 00PM CST

> . .

MARY & JAMES HARRISON FOUNDATIO						
Owner Number	118340 - 1					
Check Number	1892075					
Remit Number	2042666					
Date	06/29/18					
	Page 85 of 86					

Ended         DOT         Fund         Local         Local         Local         Local         Local         Local         Local         Local         Local         Local         Local         Local         Local         Local         Local         Local         Local         Local         Local         Local         Local         Local         Local         Local         Local         Local         Local         Local         Local         Local         Local         Local         Local         Local         Local         Local         Local         Local         Local         Local         Local         Local         Local         Local         Local         Local         Local         Local         Local         Local         Local         Local         Local         Local         Local         Local         Local         Local         Local         Local         Local         Local         Local         Local         Local         Local         Local         Local         Local         Local         Local         Local         Local         Local         Local         Local         Local         Local         Local         Local         Local         Local         Local         Local         Local         Lo	Lease Number Lease Name County, State	Prod Date	Product U O M	MKT Volume	Price	MKT Gross Ded Code	Deducts	MKT Net	Туре	Payment Decimal	Owner Gross	Owner Deduct	Öwner Net
Introductors         Actor         Actor         Actor         Actor         Actor         Actor         Actor         Actor         Actor         Actor         Actor         Actor         Actor         Actor         Actor         Actor         Actor         Actor         Actor         Actor         Actor         Actor         Actor         Actor         Actor         Actor         Actor         Actor         Actor         Actor         Actor         Actor         Actor         Actor         Actor         Actor         Actor         Actor         Actor         Actor         Actor         Actor         Actor         Actor         Actor         Actor         Actor         Actor         Actor         Actor         Actor         Actor         Actor         Actor         Actor         Actor         Actor         Actor         Actor         Actor         Actor         Actor         Actor         Actor         Actor         Actor         Actor         Actor         Actor         Actor         Actor         Actor         Actor         Actor         Actor         Actor         Actor         Actor         Actor         Actor         Actor         Actor         Actor         Actor         Actor         Actor         Actor		(ע/עתיתי											
OATURY, OC         Display         Image: state state state state state state state state state state state state state state state state state state state state state state state state state state state state state state state state state state state state state state state state state state state state state state state state state state state state state state state state state state state state state state state state state state state state state state state state state state state state state state state state state state state state state state state state state state state state state state state state state state state state state state state state state state state state state state state state state state state state state state state state state state state state state state state state state state state state state state state state state state state state state state state state state state state state state state state state state state state state state state state state state state state state state state state state state state state state state state state state state state state state state state state state state state state state state state state state state state state state state state state state state state state state state state state state state state state state state state state state state state state state state state state state state state state state state state state state state state state state state state state state state state state state state state state state state state state state state state state state state state state state state state state state state state state state state state state state state state state state state state state state state state state state state state state state state state state state state state state state state state state state state state state state state state state state state state state state state state state state state state state state state state state state state state state s		02/18	I G I MCF	41,246	3 042	125,466 73	NFXMC MKT	85,273 25	RI2	0 00985004	1,235 86		1,216
ATT S27 FERCUEND B1+LAX 0 00085004         0078 CAL         274,000         0553         1152/22 07         MPAME MT         120,215         00085005         00085005         00085005         00085005         00085005         00085005         00085005         00085005         00085005         00085005         00085005         00085005         00085005         00085005         00085005         00085005         00085005         00085005         00085005         00085005         00085005         00085005         00085005         00085005         00085005         00085005         00085005         00085005         00085005         00085005         00085005         00085005         00085005         00085005         00085005         00085005         00085005         00085005         00085005         00085005         00085005         00085005         00085005         00085005         00085005         00085005         00085005         00085005         00085005         00085005         00085005         00085005         00085005         00085005         00085005         00085005         00085005         00085005         00085005         00085005         00085005         00085005         00085005         00085005         00085005         00085005         00085005         00085005         00085005         00085005 <th< td=""><td></td><td></td><td>1 0642</td><td></td><td></td><td>MFL MGT MKTG MTT OKERRF</td><td>16,284 58 4,065 66 3,136 67 0 00 90 11</td><td></td><td></td><td>0 00000000 0 00000000 0 00000000 0 000000</td><td></td><td>0 00 0 00 0 00 0 00 0 89</td><td></td></th<>			1 0642			MFL MGT MKTG MTT OKERRF	16,284 58 4,065 66 3,136 67 0 00 90 11			0 00000000 0 00000000 0 00000000 0 000000		0 00 0 00 0 00 0 00 0 89	
GAPUN, DC         Outside         Image: Construct of the construct of the construct of the construct of the construct of the construct of the construct of the construct of the construct of the construct of the construct of the construct of the construct of the construct of the construct of the construct of the construct of the construct of the construct of the construct of the construct of the construct of the construct of the construct of the construct of the construct of the construct of the construct of the construct of the construct of the construct of the construct of the construct of the construct of the construct of the construct of the construct of the construct of the construct of the construct of the construct of the construct of the construct of the construct of the construct of the construct of the construct of the construct of the construct of the construct of the construct of the construct of the construct of the construct of the construct of the construct of the construct of the construct of the construct of the construct of the construct of the construct of the construct of the construct of the construct of the construct of the construct of the construct of the construct of the construct of the construct of the construct of the construct of the construct of the construct of the construct of the construct of the construct of the construct of the construct of the construct of the construct of the construct of the construct of the construct of the construct of the construct of the construct of the construct of the construct of the construct of the construct of the construct of the construct of the construct of the construct of the construct of the construct of the construct of the construct of the construct of the construct of the construct of the construct of the construct of the construct of the construct of the construct of the construct of the construct of the construct of the construct of the construct of the construct of the construct of the construct		02/18		274,900	0 553	OKMARG OKPROD	6 19 1,802 12		RI2	0 00985004 0 00985004	1,497 49	0.06	1,470 (
All 1637 (FRCUSCON BL-LAX SARVIN, OK SARVIN,					MPROC OKERRF OKEXCS	25,209 59 126 82			0 0000000000000000000000000000000000000		0 00 1 24		
0.0068003         0218         0218         0218         0218         0218         0218         0218         0218         0218         0218         0218         0218         0218         0218         0218         0218         0218         0218         0218         0218         0218         0218         0218         0218         0218         0218         0218         0218         0218         0218         0218         0218         0218         0218         0218         0218         0218         0218         0218         0218         0218         0218         0218         0218         0218         0218         0218         0218         0218         0218         0218         0218         0218         0218         0218         0218         0218         0218         0218         0218         0218         0218         0218         0218         0218         0218         0218         0218         0218         0218         0218         0218         0218         0218         0218         0218         0218         0218         0218         0218         0218         0218         0218         0218         0218         0218         0218         0218         0218         0218         0218	FERGUSON 8H-14X GARVIN, OK	02/18		13,417	60 193	807,590 16		789,816 60	RI2	0 00985004 0 00985003	7,954 79	24 99	7,7797
EFRC USON 841-14X D 0 00965003         Cord         BeLS         Cord         Cord         Cord         Cord         Cord         Cord         Cord         Cord         Cord         Cord         Cord         Cord         Cord         Cord         Cord         Cord         Cord         Cord         Cord         Cord         Cord         Cord         Cord         Cord         Cord         Cord         Cord         Cord         Cord         Cord         Cord         Cord         Cord         Cord         Cord         Cord         Cord         Cord         Cord         Cord         Cord         Cord         Cord         Cord         Cord         Cord         Cord         Cord         Cord         Cord         Cord         Cord         Cord         Cord         Cord         Cord         Cord         Cord         Cord         Cord         Cord         Cord         Cord         Cord         Cord         Cord         Cord         Cord         Cord         Cord         Cord         Cord         Cord         Cord         Cord         Cord         Cord         Cord         Cord         Cord         Cord         Cord         Cord         Cord         Cord         Cord         Cord         Cord	0.00982003		-										
0.0985003         0.3718         G         45,901         2.230         104,868 22         NFXMC MKT         60,467 27         R12         0.0085004         1,030 98         1.011           0.0985004         1.0642         45,901         2.280         104,668 22         NFXMC MKT         66,467 27         R12         0.0085004         1,030 98         1.011           GARVIN, OK         0.006         0.0000000         0.000         0.000         0.000         0.000         0.000         0.000         0.000         0.000         0.000         0.000         0.000         0.000         0.000         0.000         0.000         0.000         0.000         0.000         0.000         0.000         0.000         0.000         0.000         0.000         0.000         0.000         0.000         0.000         0.000         0.000         0.000         0.000         0.000         0.000         0.000         0.000         0.000         0.000         0.000         0.000         0.000         0.000         0.000         0.000         0.000         0.000         0.000         0.000         0.000         0.000         0.000         0.000         0.000         0.000         0.000         0.000         0.000         0.000	FERGUSON 8H-14X	02/18		183	59 193			10,579 47	RI2		106 54		104 2
EERCUSON BH-14X DOG\$5004         Char Nor Fercuson Barlow         Char Nor Fercuson Barlow         Char Nor Fercuson Barlow         Char Nor Fercuson Barlow         Char Nor Fercuson Barlow         Char Nor Fercuson Barlow         Char Nor Fercuson Barlow         Char Nor Fercuson Barlow         Char Nor Fercuson Barlow         Char Nor Fercuson Barlow         Char Nor Fercuson Barlow         Char Nor Fercuson Barlow         Char Nor Fercuson Barlow         Char Nor Fercuson Barlow         Char Nor Fercuson Barlow         Char Nor Fercuson Barlow         Char Nor Fercuson Barlow         Char Nor Fercuson Barlow         Char Nor Fercuson Barlow         Char Nor Fercuson Barlow         Char Nor Fercuson Barlow         Char Nor Fercuson Barlow         Char Nor Fercuson Barlow         Char Nor Fercuson Barlow         Char Nor Fercuson Barlow         Char Nor Fercuson Barlow         Char Nor Fercuson Barlow         Char Nor Fercuson Barlow         Char Nor Fercuson Barlow         Char Nor Fercuson Barlow         Char Nor Fercuson Barlow         Char Nor Fercuson Barlow         Char Nor Fercuson Barlow         Char Nor Fercuson Barlow         Char Nor Fercuson Barlow         Char Nor Fercuson Barlow         Char Nor Fercuson Barlow         Char Nor Fercuson Barlow         Char Nor Fercuson Barlow         Char Nor Fercuson Barlow         Char Nor Fercuson Barlow         Char Nor Fercuson Barlow         Char Nor Fercuson Barlow         Char Nor Fercuson Barlow         Char Nor Fercuson Barlow         Char Nor Fercuson BarlowNor Fercuson BarlowNor Fercuson BarlowNor Ferc						TAX	238 09			0 00985003		2 34	
D G0985004         MFL         12,445,87         0.0000000         0.00           MKTG         2,445,87         0.0000000         0.00         0.00           MKTG         2,445,87         0.0000000         0.00         0.00           MKTG         2,445,87         0.0000000         0.00         0.00           MKTG         2,445,87         0.0000000         0.00         0.00           MKTG         2,847,87         0.40         0.00095004         0.00           MKTG         2,847,87         0.40         0.00955004         0.00           MKTG         2,847,83         0.000955004         0.00955004         0.000           MKTG         2,237,83         0.000955004         1.519,86         1.491           ANRIN, OK         0.00100         0.0000000         0.000         0.000           MKTG         2,237,83         0.00095004         1.519,86         1.491           MKTG         2,247,83         0.00095004         1.519,86         1.283           ANRIN, OK         0.0010         2,550,45         0.00095004         1.519,86         6,980           MCBAN, OK         1.0491         1.0491         1.0491         0.00095000         0.000         0.	FERGUSON 8H-14X	03/18	MCF	45,901	2 280	104,668 22	NEXMC MKT	66,467 27	RI2	0 00985004	1,030 98	-	1,015 6
Of B37 EFRCUSION BH-14X ARVIN, OK         03/18 GAL         N         293,256         0.526         0526         154,300 47 154,300 47         14,407 52 114,407 52         R12         0.00985004         0.00985004         0.009         0.000         0.000         0.000         0.000         0.000         0.000         0.000         0.000         0.000         0.000         0.000         0.000         0.000         0.000         0.000         0.000         0.000         0.000         0.000         0.000         0.000         0.000         0.000         0.000         0.000         0.000         0.000         0.000         0.000         0.000         0.000         0.000         0.000         0.000         0.000         0.000         0.000         0.000         0.000         0.000         0.000         0.000         0.000         0.000         0.000         0.000         0.000         0.000         0.000         0.000         0.000         0.000         0.000         0.000         0.000         0.000         0.000         0.000         0.000         0.000         0.000         0.000         0.000         0.000         0.000         0.000         0.000         0.000         0.000         0.000         0.000         0.000         0.000			1 0642			MFL MGT MKTG MTT	13,415 72 4,448 63 2,616 71 0 00	į		0 00000000 0 00000000 0 00000000 0 000000		0 00 0 00 0 00 0 00 0 00	
SARVIN, OK D0995004         Value         Marco MPROC C23,278 03 OKERREF         Marco 23,278 03 D04Ref         0 0000000 0 0000000 0 00000000         0 00 0 0000000 0 00000000         0 00 0 00000000           101837 ERGUSON 8H-14X SARVIN, OK 100985004         0 2/18 BELS         0 11,902         11,902         90 936         772,528 94         709,297 85         R12         0 00985004         23 82 000885004         5,966 23 827 124           101837 ERGUSON 8H-14X SARVIN, OK         04/18         G MCF         37,054         2 113         76,299 95         NFXMC MKT         45,901 67         R12         0 00885004         771 26         760           100985004         0 64/18         G MCF         37,054         2 113         76,299 95         NFXMC MKT         45,901 67         R12         0 00885004         771 26         760           100985004         0 4/18         G MCF         37,054         2 113         76,299 95         NFXMC MKT         45,901 67         R12         0 00885004         0 00000000         0 000           100985004         0 4/18         MCF         10949 81         0 00000000         0 000         0 000         0 000         0 000         0 00         0 000         0 00         0 00         0 00         0 00         0 000         0 00         0 00 <td></td> <td>03/18</td> <td></td> <td>293,256</td> <td>0 526</td> <td>OKEXCS OKMARG OKPROD</td> <td>66 88 6 89 1,407 92</td> <td>r 124,643 21</td> <td>RI2</td> <td>0 00985004 0 00985004 0 00985004</td> <td>1,519 86</td> <td>0.67</td> <td>1,491 5</td>		03/18		293,256	0 526	OKEXCS OKMARG OKPROD	66 88 6 89 1,407 92	r 124,643 21	RI2	0 00985004 0 00985004 0 00985004	1,519 86	0.67	1,491 5
001837 ERGUSON 8H-14X SARVIN, OK         03/18 DBLS         0         11,902         90 936         725,258 94         709,297 85         RI2         0 0085003         7,143 82         6,986           001837 ERGUSON 8H-14X SARVIN, OK         04/18         G         37,054         2 113         78,299 95         NFXMC MKT         45,901 67         RI2         0 00985003         771 28         760           001837 ERGUSON 8H-14X SARVIN, OK         04/18         G         37,054         2 113         78,299 95         NFXMC MKT         45,901 67         RI2         0 00985004         771 28         760           009835004         0 0642         MCF         10,949 81         0 00000000         0 000         0 000         0 000         0 000         0 000         0 000         0 000         0 000         0 000         0 000         0 000         0 000         0 000         0 000         0 000         0 000         0 000         0 000         0 000         0 000         0 000         0 000         0 000         0 000         0 000         0 000         0 000         0 000         0 000         0 000         0 000         0 000         0 000         0 000         0 000         0 000         0 000         0 000         0 000         0 00085004	SARVIN, OK		GAL			MPROC OKERRF OKEXCS	23,278 03 131 02 124 47			0 00000000 0 00985004 0 00985004		0 00 1 28 1 23	
0.00985003         04/18         G         37,054         2 113         78,299 95         NFXMC MKT         45,901 67         R12         0 00985004         771 26         760           401837 FERGUSON 8H-14X 50 00985004         04/18         G         37,054         2 113         78,299 95         NFXMC MKT         45,901 67         R12         0 00985004         771 26         760           3ARVIN, 0K         0 00985004         1 0642         MCM         14,623 64         0 00000000         0 000         0 000           0 00985004         0 00000000         0 000         0 000         0 000         0 000         0 000         0 000         0 000         0 000         0 000         0 000         0 000         0 000         0 000         0 000         0 000         0 000         0 000         0 000         0 000         0 000         0 000         0 000         0 000         0 000         0 000         0 000         0 000         0 000         0 000         0 000         0 000         0 000         0 000         0 000         0 000         0 000         0 000         0 000         0 000         0 000         0 000         0 000         0 000         0 000         0 000         0 000         0 000         0 000	FERGUSON 8H-14X	03/18		11,902	60 936	725,258 94		709,297 85	RI2	0 00985063	7,143 82	25 82	6,986 6
EFERGUSON 8H-14X         CF         D1/054         2 /10         7/028 93         INFAME INTI         43,901 67         R12         0.00985004         7/128         760           SARVIN, OK         1.0642         1.0642         MCF         1.0642         0.0000000         0.000         0.000         0.000         0.000         0.000         0.000         0.000         0.000         0.000         0.000         0.000         0.000         0.000         0.000         0.000         0.000         0.000         0.000         0.000         0.000         0.000         0.000         0.000         0.000         0.000         0.000         0.000         0.000         0.000         0.000         0.000         0.000         0.000         0.000         0.000         0.000         0.000         0.000         0.000         0.000         0.000         0.000         0.000         0.000         0.000         0.000         0.000         0.000         0.000         0.000         0.000         0.000         0.000         0.000         0.000         0.000         0.000         0.000         0.000         0.000         0.000         0.000         0.000         0.000         0.000         0.000         0.000         0.000         0.000						TAX	15,961 09			0 00985003		157 21	
100985004         10,023,03         0,0000000         0,000         0,000         0,000         0,000         0,000         0,000         0,000         0,000         0,000         0,000         0,000         0,000         0,000         0,000         0,000         0,000         0,000         0,000         0,000         0,000         0,000         0,000         0,000         0,000         0,000         0,000         0,000         0,000         0,000         0,000         0,000         0,000         0,000         0,000         0,000         0,000         0,000         0,000         0,000         0,000         0,000         0,000         0,000         0,000         0,000         0,000         0,000         0,000         0,000         0,000         0,000         0,000         0,000         0,000         0,000         0,000         0,000         0,000         0,000         0,000         0,000         0,000         0,000         0,000         0,000         0,000         0,000         0,000         0,000         0,000         0,000         0,000         0,000         0,000         0,000         0,000         0,000         0,000         0,000         0,000         0,000         0,000         0,000         0,000         0,000	ERGUSON 8H-14X	04/18	MCF	37,054	2 1 <b>13</b>		NFXMC MKT	45,901 67	RI2	0 00985004	771 26		760 6
01837 ERGUSON 8H-14X 3ARVIN, OK         04/18 GAL         N         323,051         0 479         0575 10 0479         0564 00KPRCD         0 00985004 975 10 975 10         0 00985004 000985004         0 004 0 00985004         0 004 9 61           01837 100985004         GAL         323,051         0 479         154,628 90 0KPRCD         NFXMC MKT         125,923 60         RI2         0 00985004         1,523 07         1,494           00985004         GAL         MKTG         3,865 67 0KERCF         0 00000000         0 00         0 00         0 00           01837 ERGUSON 8H-14X 3ARVIN, OK         04/18         0         10,135         64 353         652,235 20         637,883 16         RI2         0 00985004         124           01837 ERGUSON 8H-14X ARVIN, OK         04/18         0         10,135         64 353         652,235 20         637,883 16         RI2         0 00985003         6,424 54         6,283			1 0642			MFL MGT MKTG MTT	10,949 81 3,971 34 1,967 50 0 00			D 00000000 0 00000000 0 00000000 0 000000		0 00 0 00 0 00 0 00	
Choose of 14A         CAL         MKTG         3,865 67         0 0000000         0 00           100985004         MRTG         3,865 67         0 00000000         0 00         0 00           100985004         MPROC         22,287 76         0 00000000         0 00         0 00           01837         04/16         0         10,135         64 353         652,235 20         637,883 16         Rt2         0 00985003         6,424 54         6,283           ARVIN, 0K         TAX         14 352 04         0 00985003         6,424 54         6,283				323,051	0 479	OKEXCS OKMARG OKPROD	46 32 5 56 975 10	125,923 60		0 00985004 0 00985004 0 00985004	1,523 07	0 44 0 04	1,494 4
01837 04/18 0 10,135 64 353 652,235 20 637,883 16 Rt2 0 00985003 6,424 54 6,283 ERGUSON 8H-14X BBLS TAX 14 352 04 0 00985003 6,424 54 6,283	SARVIN, OK		GAL			MPROC OKERRE	22,287 76 132 34			0 00000000 0 00000000 0 00985004		0.00	.,
	ERGUSON 8H-14X ARVIN, OK			10,135	64 353	OKPROD 652,235 20	2,646 79	637,883 16	Rf2	0 00985004 0 00985003	6,424 54	26 08	6,283 16
								Į					

.

Newfield Mid-Continent 4 Waterway Square Place Surie 100	MARY & JAMES HARRIS	SON FOUNDATION
The Woodlands Texas 77380 Owner Relations	Owner Number	118340 - 1
281-210-3348 865-415-4470 toll free owner-relations@newfield.com Calt Center Hours	Check Number	1892075
	Remit Number	2042666
M-Th & 00AM CST - 3 30PM CST F & 00AM CST - 12 00PM CST	Date	06/29/18
F 8 BRAM CST - 12 BOPM CST		Page 86 of 86

Newfield requires that address changes/corrections be submitted in writing. You can find the Notice of Change of Address form by logging into our owner relations website <a href="https://secure.pds-austin.com/newfield/login.asp">https://secure.pds-austin.com/newfield/login.asp</a> If you prefer to have the form mailed to you, please email owner-relations@newfield.com <a href="https://secure.pds-austin.com/newfield/com">secure.pds-austin.com/newfield/login.asp</a> If you prefer to have the form mailed to you, please email owner-relations@newfield.com <a href="https://secure.pds-austin.com/newfield/com">secure.pds-austin.com/newfield/login.asp</a> If you prefer to have the form mailed to you, please email owner-relations@newfield.com</a> or call 281-210-3348 or toll free 866-415-4470 with your request

The calculation of royalty and revenue payments for Newfield's share of production is based upon the revenues received by Newfield for the sale of the oil, gas or other products to non-affiliated purchasers or processors. The payment reflected in the check may show certain deductions under the column titled "Deducts" for a proportionate share of costs paid by Newfield to non-affiliated third parties who provide certain services with respect to the production that was sold. Where Newfield is the Operator of the well, this statement may also depict information with respect to production sold by other oil and gas producer(s) who have remitted their royalty share of proceeds to Newfield for distribution. As to those proceeds, the information shown in this statement is based upon the information Newfield received from the other producer(s) or their purchaser(s). Federal and State taxes have been deducted as required.

#### Legend

(Gas = G, OII = O, NGL = N)
MKT = Marketed Volume
ROYALTY INTEREST
Royaity interest
MID CONT PAYOR REMITTED PROCESSING CHARGE
MID CON - TREATING/SEPARATION DEDUCTION
MID CON - FUEL / SHRINKAGE OR LINE LOSS DEDUCTION
OKLAHOMA PRODUCTION TAX
MID CON - COMPRESSION DEDUCTION
MID CON - GATHERING - 3RD PARTY GATHERING CHARGE
OKLAHOMA MARGINAL WELL FEE
MARKETING FEE CHARGED TO MID C WORKING INTEREST OWNERS - 2 5%
MID CON - GATHÉRING DÉDUCTION
OKLAHOMA ENERGY RESOURCES REVOLVING FUND

29/18 1892075 \$360,118.10
Ž

PAY TO THE

OF

MARY & JAMES HARRISON FOUNDATION C/O BOKF NA AGENT PO BOX 1588 TULSA OK 74101

Three Hundred Sixty Thousand One Hundred Eighteen Dollars and 10/100 Cents

ORDER

Void 90 days after date of issue

0007460060

#### #01892075# 40412038244 9600088245#

# DIVISION ORDERS





# **DIVISION ORDERS**



### DIVISION ORDER

--- ---

#### TO: NEWFIELD EXPLORATION COMPANY 4 Waterway Square PI, Suite 100 The Woodlands, TX 77380

Date: May 26, 2017 Effective: First Sales

MARY & JAMES HARRISON FOUNDATION C/O BOKF NA AGENT PO BOX 1588 TULSA ,OK 74101-1588 Owner: 118340 Interest: See Exhibit A.88

The undersigned certify the ownership of their decimal interests in production or proceeds as described on Exhibit A.88, attached and made a part hereof, payable by Newfield Exploration Company or the affiliate designated as Operator on Exhibit A.88 ("Newfield")

Newfield shall be notified, in writing, of any change in ownership, decimal interest, or payment address. All such changes shall be effective the first day of the month following receipt of such notice.

Newfield is authorized to withhold payment pending resolution of a title dispute or adverse claim asserted regarding the interest in production claimed herein by the undersigned. The undersigned agree to indemnify and reimburse Newfield any amount attributable to an interest to which the undersigned are not entitled and to indemnify and hold Newfield harmless from any action which is successfully asserted against Newfield, directly or indirectly, arising out of its payments to the undersigned and will reimburse Newfield for all reasonable expenses incurred by it in defending any such claim or cause of action.

Newfield may accrue proceeds until the total amount equals \$100.00 or pay annually, whichever occurs first, or as required by applicable state statute. You may make a written request for payments in excess of \$25.00 to be made monthly.

This Division Order does not amend any lease or operating agreement between the undersigned and the lessee or operator or any other contracts for the purchase of oil or gas.

In addition to the terms and conditions of this Division Order, the undersigned and Newfield may have certain statutory rights under the laws of the state in which the property is located.

Owner(s) Signatures	 	 
Owner(s) Tax ID#		
Owner Daytime Phone		
Owner Fax / Email	-	 

Federal Law requires you to furnish your Social Security or Taxpayer Identification Number. Failure to comply will result in tax withholding in accordance with federal law, which will not be refundable by Newfield.

# **DIVISION ORDERS**

**EXHIBIT A.88** 

. .



Property No. 500325532 500325532		DESKIN	e <b>rty Name</b> 15 1H-7X 15 1H-7X	NEWFIELD	Operator NewField Exploration Mid-Continent INC NewField Exploration Mid-Continent INC		County/State GRADY CO, OK GRADY CO, OK	Description SEC 7-8N-5W SEC 18-8N-5W
OWNERS	HIP IN PRO	DUCTI	ON OR PROCEEDS FROM H	REIN DESCRIBED	PROPERTY(S):			
Owner				•			,	•
No 118340	Owner N MARY & J		HARRISON FOUNDATION	Product	Decimal	GPI	Well Decimal	Interest Type
	DESKINS 1			All	0.002976	.499062	0.00148521	RI2 -
				·				
							,	
								•

;

## **DIVISION ORDERS**

#### = RECEIVED

NADOA Model Form Supplemental Division Order (Adopted 9/95) SUPPLEMENTAL DIVISION ORDER

JUN 28 2011

TO: NEWFIELD EXPLORATION MID-CONTINENT INC.	June 27, 2011
One Williams Center, Suite 1900,	
Tulsa, OK 74172	

Property Number:	500072750	Effective: Last Distribution
Property Name:	SUE 1-11	
Operator:	NEWFIELD EXPLORATION MID-CONTINENT INC	
County and State:	GRADY CO., OK	
Property Description:	SECTION 11, TOWNSHIP 4N, RANGE 5W	

Production: X Oil X Gas Other

OWNER NO.	OWNER NAME & ADDRESS	INTEREST	INT TYPE
118340	MARY & JAMES HARRISON FOUNDATION	.00195313	RI
	C/O BOX F NA AGENT		
	PO BOX 1588	Acrt. 101 76 00010	
	TULSA ,OK 74101	Adm/BROWTF POK-20	
······		ASSOT E 4112-7718	
		Data Method JUL 172 2011	

The undersigned certifies the ownership of their decimal interest in production or proceeds as described above payable by Newfield Exploration Mid-Continent Inc..

Newfield Exploration Mid-Continent Inc. shall be notified, in writing, of any change in ownership, decimal interest, or payment address. All such changes shall be effective the first day of the month following receipt of such notice.

Newfield Exploration Mid-Continent Inc. is authorized to withhold payment pending resolution of a title dispute or adverse claim asserted regarding the interest in production claimed herein by the undersigned. The undersigned agrees to indemnify and reimburse Newfield any amount attributable to an interest to which the undersigned is not entitled.

S25, <sup>90</sup> Newfield Exploration Mid-Continent Inc., may accrue proceeds until the total amount equals \$100.00 or pay annually, whichever occurs first, or as required by applicable state statute. In accordance to state statue you may make a written request for payments in excess of \$25.00 to be made monthly.

This Division Order does not amend any lease or operating agreement between the undersigned and the lessee or operator or any other contracts for the purchase of oil or gas.

In addition to the terms and conditions of this Division Order Supplement, the undersigned and Newfield Exploration Mid-Continent Inc., may have certain statutory rights under the laws of the state in which the property is located.

Owner(s) Signature(s): Owner(s) Tax ID #(s): Owner Daytime Phone #: Owner Fax #:

Federal Law requires you to furnish your Socia Failure to comply will result in tax withholding in accordance **Exploration Mid** 

It pay provisions contributed herein conflict with any previsions in the lease, the provisions in the lease shall prevail. Only such deductions as stipulated in the Oil & Gas Lease Shall have effect

Please any monthly when amount peysple enent 575.30 or more and not less that one annually regardless A HTTOUTH OLD

MARY & JAMES HARRISON FOUNDATION BOKF, NA, Agent P. O. Box 1588 Tulsa, OK 74101 TA Barder

00

By: Trent A. Baulch Senior Vice President Managing Director, Mineral Management


MARY & JAMES HARRISON FOUNDATION

# SOURCE TITLE DOCUMENTS





### SOURCE TITLE DOCUMENTS







#### QUITCLAIM MINERAL DEED

#### KNOW ALL MEN BY THESE PRESENTS:

THAT BOKF, NA, FORMERLY BANK OF OKLAHOMA, N.A., TRUSTEE OF THE J. JAMES HARRISON MARITAL TRUST, hereinafter called GRANTOR, for and in consideration of the sum of Ten Dollars (\$10.00), cash in hand paid and other good and valuable considerations, the receipt and sufficiency of which is hereby acknowledged, do hereby grant, bargain, sell, convey, transfer, assign, deliver and quitclaim unto:

> Mary and James Harrison Foundation Charles William Harrison, Jr., Robert Theodore Harrison, David Bishop Harrison, and John Josiah Harrison, Trustees BOKF, NA, formerly Bank of Oklahoma, N.A., Agent P.O. Box 1588 Tulsa, OK 74101

hereinafter called GRANTEE, all of Grantor's right, title and interest in and to all of the oil, gas and other minerals in and under and that may be produced from the lands described in Exhibit "A", attached hereto and made a part of, situated in Grady County, State of Oklahoma, and including but not limited to any and all after-discovered mineral interests situated in said County and State, whether or not said lands and/or interests be omitted from or incorrectly described; together with the right of ingress and egress at all times for the purpose of mining, drilling, exploring, operating and developing said lands for oil, gas and other minerals, storing, handling, transporting and marketing the same therefrom with the right to remove from said land all of Grantee's property and improvements.

EXEMPT DOCUMENTARY STAMP TAX OS TITLE 68, ARTICLE 32, SECTION 3202, PARAGRAPH 4.

THIS transfer and conveyance is made subject to all valid subsisting oil and gas lease(s) of record heretofore executed; it being understood and agreed that said Grantee shall have, receive and enjoy the herein granted undivided interest in and to all bonuses, rents, royalties and other benefits which may accrue under the terms of said lease(s) insofar as it covers the herein described property.

GRANTOR MAKES NO REPRESENTATIONS OR WARRANTIES FOR ANY PURPOSE WHATSOEVER AS TO THE QUALITY, QUANTITY, USABILITY, SUITABILITY, MINEABILITY, VALUE OR CONDITION OF THE HERETO DESCRIBED PROPERTY, INCLUDING THE OIL, GAS AND ALL OTHER MINERALS WHICH MAY OR MAY NOT BE PRESENT THEREIN, AND SAID PROPERTY TOGETHER WITH ITS ENVIRONMENTAL CONDITION IS HEREBY SOLD, CONVEYED, TRANSFERRED, ASSIGNED AND DELIVERED TO GRANTEE ON AN "AS-IS AND WHERE-IS" BASIS.

### SOURCE TITLE DOCUMENTS

THIS TRANSFER AND CONVEYANCE IS MADE WITHOUT ANY WARRANTY OF TITLE, EXPRESS OR IMPLIED.

IT is Grantor's intent to convey all of its right, title and interest in the property described herein to Grantee.

GRANTOR agrees to execute such further assurances as may be requisite for the full and complete enjoyment of the rights herein granted and likewise agrees that Grantee herein shall have the right at any time to redeem for said Grantor by payment, any mortgage, taxes, or other liens on the above described property, upon default in payment by the Grantor, and be subrogated to the rights of the holder thereof.

TO HAVE AND TO HOLD the property described above with all and singular the rights, privileges and appurtenances thereunto or in any wise belonging to Grantee, their heirs, successors, personal representatives, administrators, executors and assigns forever.

WITNESS Grantor's hand this 140 day of April , 2011.

I-2011-005793 Book 4369 Pg: 330 04/20/201110:21 am Pg 0328-0331 Fee: \$ 17:00 Doc: \$ 0.00 Sheron Shoemake. Gredy County Clark State of Oklahoma

BOKF, NA, FORMERLY BANK OF OKLAHOMA, N.A., TRUSTEE OF THE J. JAMES HARRISON MARITAL TRUST

WITNESS:

Kareð L. Holestine, Assistant Cashier AL ASSO

By:

Trent A. Baulch, Senior Vice President Managing Director, Mineral Management BOKF, NA, Trustee

STATE OF OKLAHOMA

COUNTY OF TULSA

CORPORATE ACKNOWLEDGMENT

Before me, the undersigned authority, on this <u>14</u><sup>th</sup> day of <u>14</u><sup>th</sup>, 2011, personally appeared **Treut A. Baulch** and **Karen L. Holestine**, known to me to be the identical persons who subscribed the name of BOKF, NA, formerly Bank of Oklahoma, N.A., Trustee of the J. James Harrison Marital Trust, to the foregoing instrument as its Senior Vice **President & Managing Director** and Assistant Cashier, respectively, and acknowledged to me that they had willingly made and executed it as their free and voluntary act and deed of such national banking association, as such Trustee, for the uses and purposes therein expressed.

WITNESS my hand and official seal the day and year last above written.



} §

}

hella Blalock

### SOURCE TITLE DOCUMENTS

#### EXHIBIT "A"

This Exhibit "A" is attached to and made a part of that certain Quitclaim Mineral Deed, dated  $\frac{A_{OALL} 14}{14}$ , 2011, between BOKF, NA, formerly Bank of Oklahoma, N.A., Trustee of the J. James Harrison Marital Trust, as GRANTOR, and Mary and James Harrison Foundation, as GRANTEE.

#### GRADY COUNTY, OKLAHOMA

S/2 SW/4, S/2 NW/4 SW/4, SE/4 NE/4 SW/4 and S/2 SW/4 NE/4 SW/4 ✓ In Section 11, Township 4 North, Range 5 West;

NW/4 SW/4, W/2 NW/4 in Section 14, Township 4 North, Range 5 West; 🖌

NW/4 NW/4 NE/4; N/2 NE/4 NW/4; Lot 1, and West 17.44 acres, and North ~ 10 acres, NE 10 acres of Lot 2; and NW 8.77 acres of Lot 3 in Section 18, Township 8 North, Range 5 West;

N/2 in Section 20, Township 9 North, Range 6 West.

#### \*\*\*\*\*\*

1-2011-005783 Bock 4368 Pg: 331 04/20/201110:21 am Pg 0328:0331 Fee: \$17.00 Doc: \$0.00 Sharon Shoamake Grady County Clerk Sharon Shate of Okiehoma

\_\_\_\_\_

# CONVEYING MINERAL DEED





### **CONVEYING MINERAL DEED**

COUNTY, \_\_\_\_ PREPARED BY: STEPHANIE CATTERSON BOKF, NA

#### **EXHIBIT B-5**

(to be attached as Ex. E to the Agreement to Purchase)

#### **MINERAL DEED**

#### KNOW ALL MEN BY THESE PRESENTS:

THAT \_\_\_\_\_\_, hereinafter called GRANTOR, for and in consideration of the sum of Ten Dollars (\$10.00), cash in hand paid and other good and valuable considerations, the receipt and sufficiency of which is hereby acknowledged, do hereby grant, bargain, sell, convey, transfer, assign, and deliver unto:

hereinafter called GRANTEE, all of Grantor's right, title and interest in and to all of the oil, gas and other minerals in and under and that may be produced from the lands described below, situated in \_\_\_\_\_\_ County, State of \_\_\_\_\_, to-wit:

#### **INSERT LEGAL DESCRIPTION**

together with the right of ingress and egress at all times for the purpose of mining, drilling, exploring, operating and developing said lands for oil, gas and other minerals, storing, handling, transporting and marketing the same therefrom with the right to remove from said land all of Grantee's property and improvements.

THIS transfer and conveyance is made subject to all valid subsisting oil and gas lease(s) of record heretofore executed; it being understood and agreed that said Grantee shall have, receive and enjoy the herein granted undivided interest in and to all bonuses, rents, royalties and other benefits which may accrue under the terms of said lease(s) insofar as it covers the said described property from the Effective Date hereinafter defined.

GRANTEE REPRESENTS AND WARRANTS IT HAS EXAMINED TITLE TO THE EXTENT GRANTEE DEEMS NECESSARY AND THUS ACCEPTS TITLE IN ITS CURRENT CONDITION. MOREOVER, GRANTEE UNDERSTANDS AND ACCEPTS THAT THIS DEED IS MADE WITHOUT WARRANTY OF TITLE, EXPRESS OR IMPLIED AND GRANTOR SHALL NOT BE OBLIGATED FOR ANY TITLE CURATIVE SUBSEQUENT TO EXECUTION OF THIS DEED. GRANTOR MAKES NO REPRESENTATIONS OR WARRANTIES FOR ANY PURPOSE WHATSOEVER AS TO THE QUALITY, QUANTITY, USABILITY, SUITABILITY, MINEABILITY, VALUE OR CONDITION OF THE SAID DESCRIBED PROPERTY, INCLUDING THE OIL, GAS AND ALL OTHER MINERALS

### **CONVEYING MINERAL DEED**

WHICH MAY OR MAY NOT BE PRESENT THEREIN, AND SAID PROPERTY TOGETHER WITH ITS ENVIRONMENTAL CONDITION IS HEREBY SOLD, CONVEYED, TRANSFERRED, ASSIGNED AND DELIVERED TO GRANTEE ON AN "AS-IS AND WHERE-IS" BASIS. THIS TRANSFER AND CONVEYANCE IS MADE WITHOUT ANY WARRANTY OF TITLE, EXPRESS OR IMPLIED.

IT is the express intention of Grantor to convey all of its interest described herein to Grantee.

GRANTOR agrees to execute such further assurances as may be requisite for the full and complete enjoyment of the rights herein granted and likewise agrees that Grantee herein shall have the right at any time to redeem for said Grantor by payment, any mortgage, taxes, or other liens on the above described property, upon default in payment by the Grantor, and be subrogated to the rights of the holder thereof.

IT is a condition to this Mineral Deed, as hereafter described, that Grantee, at any time prior to the date of execution of this Mineral Deed was not an employee, affiliate, representative or agent of the Grantor.

IN the event that Grantor determines that Grantee was an employee, affiliate, representative or agent of the Grantor prior to the date of the Mineral Deed, then within sixty days following the date this Mineral Deed is recorded in the records of the office of the clerk in which conveyances of property of the kind and nature conveyed herein are duly recorded (the "Official Records"), this Mineral Deed shall be deemed null and void, provided that Grantor within such sixty day period shall execute and file an Affidavit of Notice of Condition Precedent ("Notice of Condition") in the Official Records stating that Grantor has discovered that Grantee failed to meet the condition precedent to Mineral Deed. In the event that Grantor files a Notice of Condition, Grantor shall pay Grantee the price paid by Grantee for the property described herein, less any fees or costs paid by Grantee, including real estate, brokerage and auction commissions or fees, which shall be borne by the Grantee and which shall not be repaid by Grantor. In the event that Grantor fails to file the Notice of Condition, described herein, within the time period provided hereby, this Mineral Deed shall be deemed to be unconditioned with respect to such limitation and the Grantor shall have no further right to void transfer of the property described herein to the Grantee on such basis.

TO HAVE AND TO HOLD the property described hereto with all and singular the rights, privileges and appurtenances thereunto or in any wise belonging to Grantee, their heirs, successors, personal representatives, administrators, executors and assigns forever.

IN WITNESS WHEREOF, the undersigned have executed this instrument on the date of acknowledgements annexed hereto, but to be made effective for all purposes from and after 7:00 a.m., C.S.T., the \_\_\_\_\_day of \_\_\_\_\_.

### **CONVEYING MINERAL DEED**

\*\*\*\*\*\*

#### STATE OF OKLAHOMA

COUNTY OF \_\_\_\_\_

#### ACKNOWLEDGMENT

Before me, the undersigned authority, on this \_\_\_\_\_ day of \_\_\_\_\_, 2018, personally appeared \_\_\_\_\_\_, to me known to be the identical person who executed the within and foregoing instrument and acknowledge to me that she had willingly made and executed it as her free and voluntary act and deed, for the uses and purposes therein expressed.

WITNESS my hand and official seal the day and year last above written.

}

}

} §

Notary Public



PO Box 508 950 North Liberty Drive Columbia City, IN 46725 800.451.2709 260.244.7606 www.schraderauction.com



Follow Us and Get Our New Schrader IOS App **f b** You Tube **b** Pownload on the App Store