

www.SchraderAuction.com

LAND AUCTION

Lima, Ohio • Allen County

TUESDAY, APRIL 23RD • 6PM AUCTION HELD AT HOWARD JOHNSON CONFERENCE CENTER IN LIMA, OHIO

TES ACRES

14 Tracts Offered Individually, in Combination, and as a Whole

ELAND AUCTION

Lima, Ohio • Allen County

- 2019 Farming Rights
- Immediate Possession
 After Auction
- Productive Tillable Land
- Home with Outbuildings
- Potential Development



14 Tracts Offered Individually, in Combination, and as a Whole







TUESDAY, APRIL 23RD - 6:00PM

HOWARD JOHNSON CONFERENCE CENTER IN LIMA, OHIO



Online bidding available! Visit the website for details!

SCHRAIL THE SARY

800-451-2709 • www.SchraderAuction.com

800-451-2709 • www.SchraderAuction.com

MARIAND AUCTION MARIL 23 -

Lima, Ohio • Allen County

14 Tracts Offered Individually, in Combination, and as a Whole

• 2019 Farming Rights • Immediate Possession after Auction Productive Tillable Land • Home with Outbuildings • Potential Development

Inspection Dates


Monday, April 8 • 10am-Noon, Tuesday, April 16 • 2-4pm, Meet Schrader representatives at Howard Johnson Conference Center Grand Ballroom for more info.



ONLINE BIDDING AVAILABLE

You may bid online during the auction at www. schraderauction.com. You must be registered One Week in Advance of the Auction to bid online. For online bidding information, call Schrader Auction Company: 800-451-2709.

Contact Auction Company for Detailed Information Booklets for each property with additional **Due-Diligence Materials,** including information such as: soil maps, FSA, and county records information.





Watch the website for the upcoming equipment sale on Wednesday, April 24 at 10am in Lima, OH.

SELLER: Receiver for Rivercrest Farm, Inc. and Kruger Properties, LLC

Schrader Real Estate & Auction Company, Inc.

Auction Held at Howard Johnson Conference Center Grand Ballroom



Auction and Inspection Location

Both the auction and the inspections will be held at the Howard Johnson Conference Center Grand Ballroom, 1920 Roschman Ave, Lima, OH. Located 6 miles west of Tracts 11-13 on the south side of Harding Hwy/309 just before the I-75 interchange. (Turn south at the Panera Bread.)

Property Locations

All of the properties are located iust east of Lima. Ohio between Highway 309 (Harding Hwy) and US 30.

TRACTS 1-3: From the intersection I-75 and Napoleon Road (eastbound exit 134), near Beaverdam, OH, travel south on Napoleon Road 1 mile to Sugar Creek Road. Travel east 3/4 mile on Sugar Creek to Reppert Road. Travel north on Reppert 1/4 mile to the property.

TRACTS 4+5: From the intersection I-75 and Napoleon Road, travel south on Napoleon Road 3 miles to the property.

TRACTS 6+7: From the intersection I-75 and Napoleon Road, travel south on Napoleon Road 3 miles to Sandusky Road. Travel east 1 mile to the property.

TRACTS 8-10: From the intersection 1-75 and Napoleon Road, travel south on Napoleon Road 3-1/4 miles to the property. Tract 10 can be accessed from the south on Fisher Road only. TRACTS 11-13: From the intersection of I-75 and Highway 309 (Harding Hwy, exit 125), on the east side of Lima, travel east on Harding Hwy 6 miles to the property.

TRACT 14: From the intersection of 1-75 and Harding Hwy, on the east side of Lima, travel east on Harding Hwy 4-1/4 miles to Cool Road. Travel north on Cool Road 1/2 mile to the property.

Rex D. Schrader II, Ohio Auctioneer #2012000041 #BRK.2014002282

800-451-2709 • www.SchraderAuction.com

Online bidding available! Check website for details.



Lima, Ohio • Allen County



(3)

65± acres

TRACT 1: 9± acres tillable with frontage on Reppert Road. Consider the possible building site this location has to offer with guick access to US 30 and I-75.

TRACT 2: 83± acres tillable with frontage on Reppert Road. Blount and Pewamo soils.

TRACT 3: 65± acres mostly tillable with about 12± acres of woods. Frontage on Reppert Road.

TRACT 4: 29.5± acres tillable with frontage on Napoleon Road. Blount and Pewamo soils.

TRACT 5: 20.5± acres mostly tillable with frontage on Napoleon and Sandusky Roads.







Schrader Real Estate & Auction Company, Inc.

#63198513759 #REC.0000314452 #BBB.2010001376

ELAND AUCTION E APRIL 23 • 6PM

Auction Held at Howard Johnson Conference Center Grand Ballroom







TRACT 6: 36± acres tillable with frontage on Sandusky and Swaney Roads. Primarily Blount and Pewamo soils.

TRACT 7: 21.5± acres tillable with frontage on Sandusky Road. Primarily Pewamo and Glynwood soils.

TRACT 8: 11± acres of mostly tillable with frontage on Napoleon Road. Primarily Medway soils.

TRACT 9: 40.5± acres mostly tillable with approximately 7± acres of woods. Primarily Pewamo, Glynwood and Blount soils. TRACT 10: 55± acres of mostly tillable with a nice 6± acre woods on the south end of the property and another 3± acres to the northeast. Consider the hunting potential on this secluded tract!

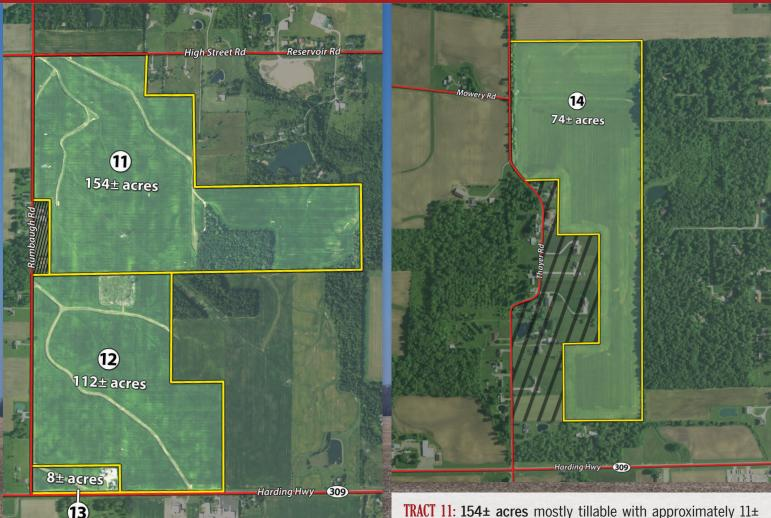


Rex D. Schrader II, Ohio Auctioneer #2012000041 #BRK.2014002282

800-451-2709 • www.SchraderAuction.com

Online bidding available! Check website for details.

Lima, Ohio • Allen County



TRACT 11: 154± acres mostly tillable with approximately 11± acres of woods. A power line crosses this tract. Primarily Glynwood and Blount soils with frontage on Rumbaugh and High Street Roads.

TRACT 12: 112 ± acres mostly tillable with frontage on Rumbaugh Road and Harding Hwy. Primarily Glynwood and Pewamo soils. TRACT 13: 8± acres including the home and outbuildings plus frontage on Harding Hwy and Rumbaugh Road. Includes about 4± acres of tillable land. Address: 7835 Harding Hwy, Lima, OH


TRACT 14: 74± acres tillable land with access from Thayer Road. Primarily Pewamo and Blount soils.

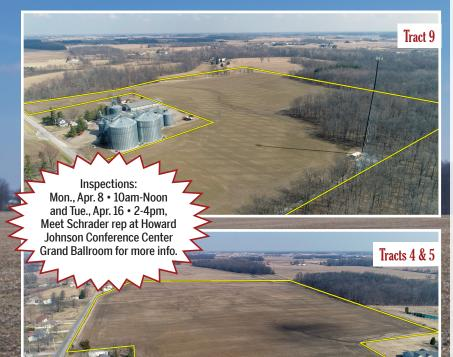
Schrader Real Estate & Auction Company, Inc. #63198513759 #REC.0000314452 #BBB.2010001376

Tracts 12 & 13

E LAND AUCTION E APRIL 23 • 6PM

Auction Held at Howard Johnson Conference Center Grand Ballroom





SELLER: Receiver for Rivercrest Farm, Inc. and Kruger Properties, LLC

PROCEDURE: The property will be offered in 14 individual tracts, any combination of tracts and as a total 719± acre unit. There will be open bidding on all tracts and combinations during the auction as determined by the Auctioneer. The auction will be offered in individual tracts

DOWN PAYMENT: 10% down payment on the day of auction for individual tracts or combinations of tracts. The down payment may be made in the form of cashier's check, personal check, or corporate check. YOUR BIDDING IS NOT CONDITIONAL UPON FINANCING, so be sure you have arranged financing, if needed, and are capable of paying cash at closing.

IMMEDIATE ACCESS: Immediate access will be available for certain crop farming activities prior to closing. Buyer must deliver an additional 10% (for a total of 20%) and sign a Pre-Closing Access reement. Contact Auction Company for details.

ACCEPTANCE OF BID PRICES: All successful bidders will be required to enter into Purchase Agreements at the auction site immediately following the close of the auction. All final bid prices are subject to the Sellers' acceptance or rejection.

EVIDENCE OF TITLE: Seller shall provide a final commitment, dated after the Auction, for the issuance of an owner's title insurance policy in the amount of the purchase price insuring marketable title to the Purchased Tracts in the name of Buyer, subject to all standard requirements conditions and exceptions and subject to the Permitted Exceptions. If Buyer and/or Buyer's lender elect(s) to purchase title insurance, the premiums for issuing the owner's and/or lender's title insurance policy shall be charged to Buyer

DEED: Seller shall provide Receiver's Deed(s)

CLOSING: The balance of the real estate purchase price is due at closing, which will take place 30 days after the auction, subject to Court Confirmation Order(s)

POSSESSION: Possession is at closing.

REAL ESTATE TAXES: Real estate taxes will be the responsibility of the Buyer(s) beginning with the 2019 taxes due in 2020 and thereafter. If the purchased tracts have been taxed at a reduced CAUV, Buyer will be responsible for the payment of any CAUV recoupment taxes if Buyer converts the property to a non-agricultural use or if the property otherwise fails to qualify for CAUV due to

PROPERTY INSPECTION: Each potential Bidder is responsible for conducting, at their own risk, their own independent inspections, investigations, inquiries and due diligence concerning the property. Inspection dates have been scheduled and will be staffed with auction personnel Further, Seller disclaims any and all responsibility for Bidder's safety during any physical inspection of the property. No party shall be deemed an invitee of the property by virtue of the offering of the property for sale.

ACREAGE: All tract acreages, dimensions, and proposed boundaries are appro peen estimated based on current legal descriptions and/or aerial photos.

SURVEY: The Seller shall provide a new survey where there is no existing legal description or where new boundaries are created by the tract divisions in this auction. Any need for a new survey shall be determined solely by the Seller. Seller and successful bidder shall éach pay half (50:50) of the cost of the survey. The type of survey performed shall be at the Seller's option and sufficient for providing title insurance. Combination purchases will receive a perimeter survey only.

AGENCY: Schrader Real Estate & Auction Company, Inc. and its representatives are exclusive

DISCLAIMER AND ABSENCE OF WARRANTIES: All information contained in this brochure and all related materials are subject to the terms and conditions outlined in the Purchase Agreement. The property is being sold on an "AS IS, WHERE IS" basis, and no warranty or representation, either expressed or implied, concerning the property is made by the Seller or the Auction Company. All sketches and dimensions in the brochure are approximate. Each potential bidder is responsible for conducting his or her own independent inspections, investigations, inquiries, and due diligence concerning the property. The information contained in this brochure is subject to verification by all parties relying on it. No liability for its accuracy, errors, or omissions is assumed by the Seller or the Auction Company Conduct of the auction and increments of hidding are at the direction. and discretion of the Auctioneer. The Seller and Selling Agents reserve the right to preclude any person from bidding if there is any question as to the person's credentials, fitness, etc. All decision

ANY ANNOUNCEMENTS MADE THE DAY OF THE SALE TAKE PRECEDENCE OVER PRINTED

SCHRADER REAL ESTATE AND AUCTION CO., INC 260-244-7606 or 1-800-451-2709 www.schraderauction.com #2012000041 #63198513759

Rex D. Schrader II, Ohio Auctioneer #2012000041 #BRK.2014002282

800-451-2709 • www.SchraderAuction.com

Online bidding available! Check website for details.

