MONTGOMERY COUNTY & LABETTE COUNTY, KS

-Tuesday

M EO

Approved to the second ACRES AND HUNTING LAND

CARC

Offered in 15 Tracts from 6± to 162± acres

• 782± Tillable Acres per FSA Immediate Possession Available Trophy Deer Hunting Multiple Potential Building Sites Live Water Creeks and Ponds Highway 400 Frontage

2709 · SchraderAuction - com



All information contained is believed to be accurate and from accurate resources. However, buyers are encouraged to do their own due diligence. Schrader Auction Company assumes no liability for the information provided.

AUCTION MANAGER BRENT WELLINGS • 972-768-5165 • brent@schraderauction.com



950 N. Liberty Dr., Columbia City, IN 46725 800.451.2709 | 260.244.7606 | www.schraderauction.com

Follow us and download our Schrader iOS app



BOOKLET NDEX





Real Estate Auction Registration Forms Location Map Tract Maps Tract Descriptions & Auction Terms Soils Maps & Productivity Information Topography Maps Wetlands Maps Flood Zone Maps FSA Information Crop Insurance History Tax Statements Preliminary Titles

Property Photos

BIDDER PRE-REGISTRATION FORM

TUESDAY, FEBRUARY 11, 2020 1061 ACRES - MONTGOMERY & LABETTE COUNTIES, KANSAS

For pre-registration, this form must be received at Schrader Real Estate and Auction Company, Inc., P.O. Box 508, Columbia City, IN, 46725,

Email to <u>auctions@schraderauction.com</u> or fax to 260-244-4431, no later than Tuesday, February 4, 2020. Otherwise, registration available onsite prior to the auction.

BIDDER INFORMATION					
	(FOR OFFICE USE ONLY)				
Name	Bidder #				
Address					
City/State/Zip					
Telephone: (Res) (Office)					
My Interest is in Tract or Tracts #					
BANKING INFORMATION					
Check to be drawn on: (Bank Name)					
City, State, Zip:					
Contact: Phone No:					
HOW DID YOU HEAR ABOUT THIS A	UCTION?				
□ Brochure □ Newspaper □ Signs □ Internet □ Radi	o 🗆 TV 🗖 Friend				
□ Other					
WOULD YOU LIKE TO BE NOTIFIED OF FUT	TURE AUCTIONS?				
Regular Mail E-Mail E-Mail address:					
□ Tillable □ Pasture □ Ranch □ Timber □ Recreati	onal 🛛 Building Sites				
What states are you interested in?					
Note: If you will be bidding for a partnership, corporation or other entity, y with you to the auction which authorizes you to bid and sign a Purchase Ag					
I hereby agree to comply with terms of this sale including, but not limited to, premiums, and signing and performing in accordance with the contract if I am Real Estate and Auction Company, Inc. represents the Seller in this transaction	the successful bidder. Schrader				

Signature: _____ Date: _____

Online Auction Bidder Registration 1061± Acres • Montgomery & Labette Counties, Kansas Tuesday, February 11, 2020

This form and deposit are only required if you cannot attend the auction and wish to bid remotely through our online bidding system.

This registration form is for the auction listed above only. The person signing this form is personally responsible for any bids placed on the auction site, whether bidding on behalf of their personal account or on behalf of a corporation or other third party. If you are bidding on behalf of a third party, you are responsible for obtaining the necessary documentation authorizing you to bid on behalf of the third party. Schrader Real Estate and Auction Co., Inc. will look to the herein registered bidder for performance on any bid placed on this auction if you are the successful high bidder.

As the registered bidder, I hereby agree to the following statements:

1. My name and physical address is as follows:

My phone number is:

- 2. I have received the Real Estate Bidder's Package for the auction being held on Tuesday, February 11, 2020 at 6:00 PM.
- 3. I have read the information contained in the Real Estate Bidder's Package as mailed to me or by reading the documents on the website (www.schraderauction.com) and understand what I have read.
- 4. I hereby agree to comply with all terms of this sale, including paying all applicable buyer's premiums, and signing and performing in accordance with the Real Estate Purchase Agreement if I am the successful bidder.
- 5. I understand that Schrader Real Estate and Auction Co., Inc. represent the Seller in this transaction.
- 6. I am placing a deposit with Schrader Real Estate and Auction Co., Inc. Escrow in the amount of \$______. I understand that the maximum bid or combination of bids I place may not exceed an amount equal to ten times the amount of my deposit. My deposit is being conveyed herewith in the form of a cashier's check payable to Schrader Real Estate and Auction, Co., Inc. Escrow or via wire transfer to the escrow account of Schrader Real Estate and Auction, Co., Inc. per the instructions below. I understand that my deposit money will be returned in full via wire transfer on the next business day if I am not the successful high bidder on any tract or combination of tracts.

Schrader Real Estate & Auction Company, Inc. 950 North Liberty Drive / P.O. Box 508, Columbia City, IN 46725 Phone 260-244-7606; Fax 260-244-4431

For wire instructions please call 1-800-451-2709.

- 7. My bank routing number is ______ and bank account number is ______. (This for return of your deposit money). My bank name, address and phone number is:
- 8. **TECHNOLOGY DISCLAIMER:** Schrader Real Estate and Auction Co., Inc., its affiliates, partners and vendors, make no warranty or guarantee that the online bidding system will function as designed on the day of sale. Technical problems can and sometimes do occur. If a technical problem occurs and you are not able to place your bid during the live auction, Schrader Real Estate and Auction Co., Inc., its affiliates, partners and vendors will not be held liable or responsible for any claim of loss, whether actual or potential, as a result of the technical failure. I acknowledge that I am accepting this offer to place bids during a live outcry auction over the Internet *in lieu of actually attending the auction* as a personal convenience to me.
- 9. This document and your deposit money must be received in the office of Schrader Real Estate & Auction Co., Inc. by **4:00 PM**, **Tuesday**, **February 4**, **2020**. Send your deposit and return this form via fax to: **260-244-4431**.

I understand and agree to the above statements.

Registered Bidder's signature

Date

Printed Name

This document must be completed in full.

Upon receipt of this completed form and your deposit money, you will be sent a bidder number and password via e-mail. Please confirm your e-mail address below:

E-mail address of registered bidder:

Thank you for your cooperation. We hope your online bidding experience is satisfying and convenient. If you have any comments or suggestions, please send them to: kevin@schraderauction.com or call Kevin Jordan at 260-229-1904.

MONTGOMERY COUNTY & LABETTE COUNTY, KS



OCATION MAP

LOCATION MAP



AUCTION SITE:

Cardinal Event Center, 1306 Main St, Parsons, KS 67357 Located on the east side of downtown Parsons!

ONLINE BIDDING AVAILABLE You may bid online during the auction at www.schraderauction.com. You must be registered One Week in Advance of the Auction to bid online. For online bidding information, call at Schrader Auction Company.

INSPECTION DATES:

Thursday, January 23 from 10 AM to 1 PM Monday, February 10 from 2 to 5 PM

Meet a Schrader Representative at the Headquarters for detailed information!

INSPECTION HEADQUARTERS:

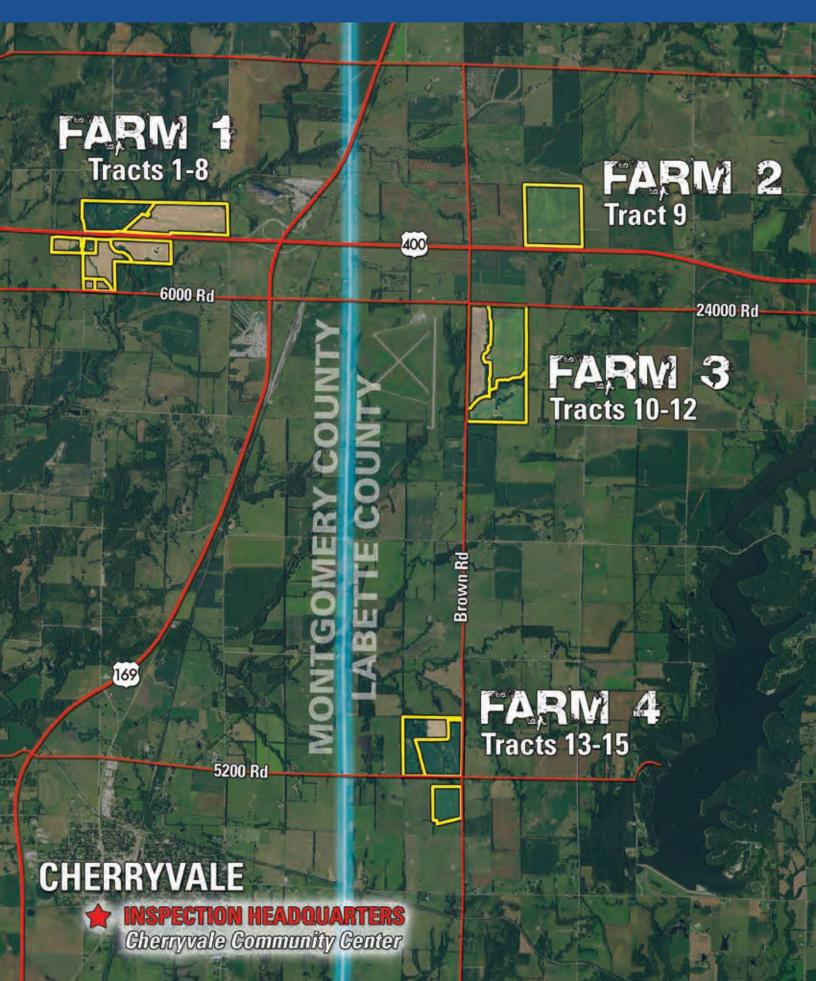
Cherryvale Community Center, 712 S. Liberty St, Cherryvale, KS 67335 Located just south of the Pizza Hut on Liberty St.

MONTGOMERY COUNTY & LABETTE COUNTY, KS

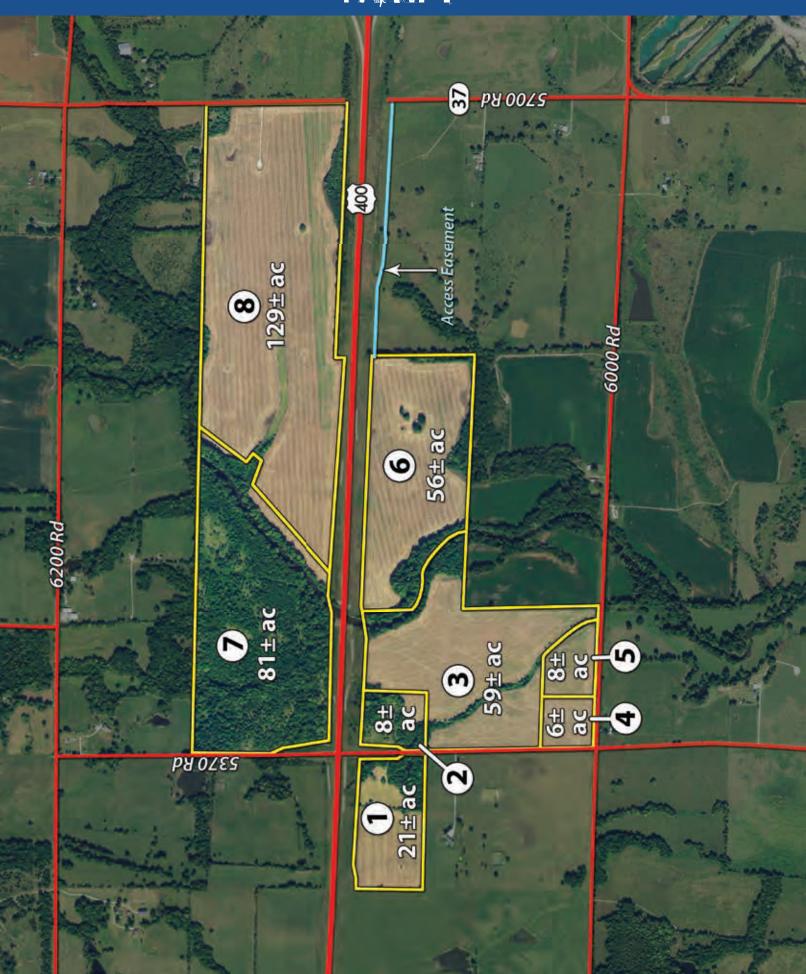


TRACT MAPS

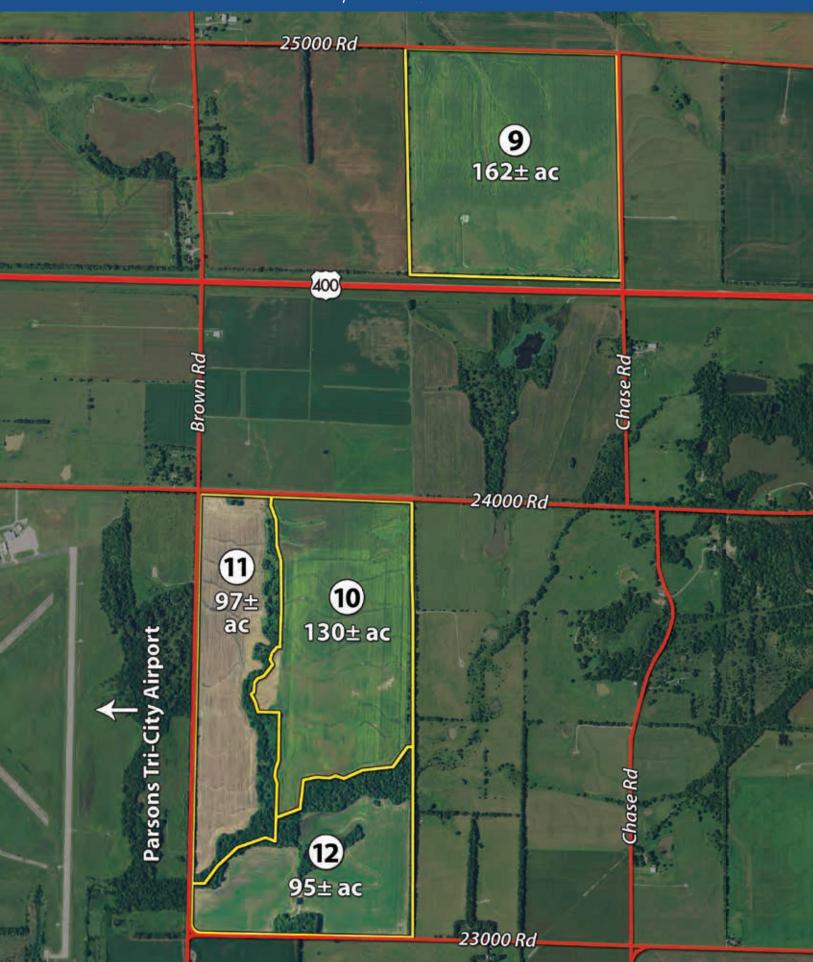
TRACT MAP



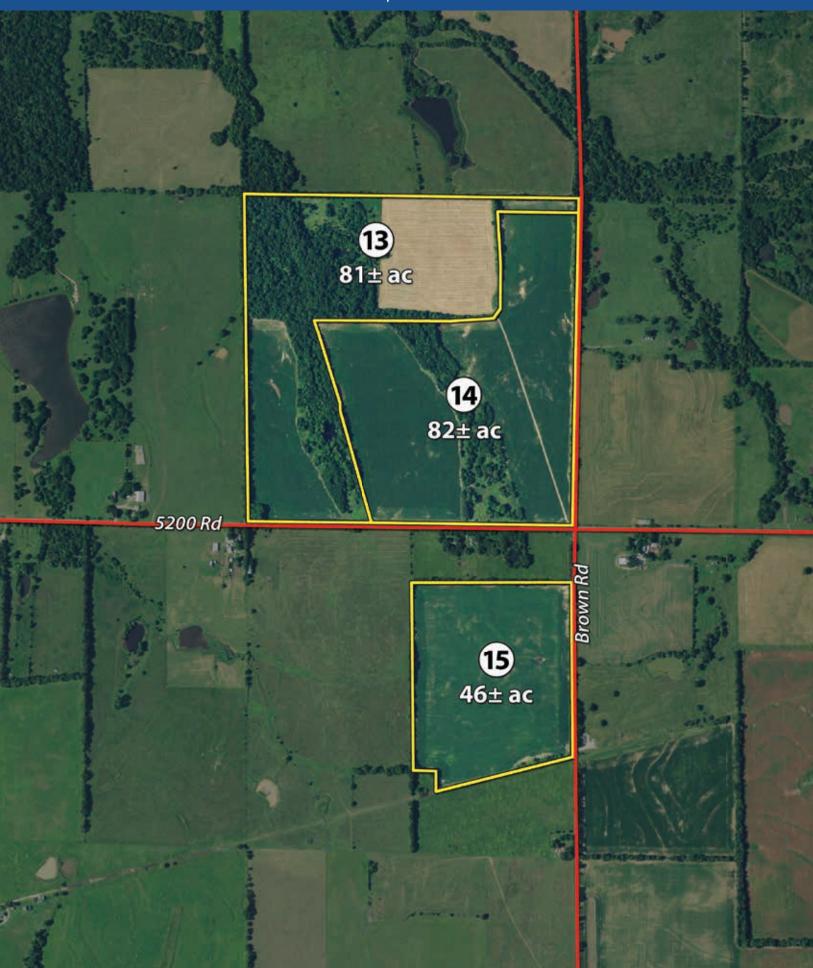
TRACT MAP FARM 1



TRACT MAP FARMS 2 & 3



TRACT MAP FARM 4



MONTGOMERY COUNTY & LABETTE COUNTY, KS CRIPTIONS



MONTGOMERY COUNTY & LABETTE COUNTY, KS

BETTE COUNTY, KS SILLABLE AND HUNTING LAND SILLABLE AND HUNTING LAND

This auction includes a high quality and diverse offering of Southeast Kansas farmland with exceptional hunting and water features! Comprised of 1,061± total acres located in both Labette and Montgomery Counties, this portfolio of farms offers something for a variety of bidders: guality tillable land, exceptional hunting property, live water creeks and ponds plus multiple potential building sites with easy access to Highway 400 and 169. Offered in 15 individual tracts that range from 6± to 162± acres, review the maps and tract descriptions for the tract or combination of tracts that best fits your needs!

Offered in 15 Tracts from 6± to 162± acres

TRACT 1: 21± acres located at the intersection of Highway 400 and 5375 Road with gorgeous views overlooking the surrounding landscape and a small pond, which makes for an attractive potential building site.

TRACT 2: 8± acres located at the intersection of Highway 400 and 5375 Road that has some mature trees and a beautiful view overlooking the Drum Creek and the farmland bottoms below.

TRACT 3: 59± acres with approximately 51± tillable acres per FSA with excellent hunting and fishing along Drum Creek; primary soil type is Kenoma Silt Loam.

TRACT 4: 6± acres located at the intersection of 5375 Road and 6000 Road, a beautiful potential building site with paved road frontage.

TRACT 5: 8± acres with paved road frontage along 6000 Road and a nice view.

TRACT 6: 56± acres with 45.03± tillable acres per FSA with excellent hunting and fishing land along Drum Creek. Primary soil types are Mason Silt Loam, Lanton Silty Clay Loam and Wagstaff Silty Clay Loam.

TRACT 7: 81± acres that is an outstanding recreational property with excellent deer hunting, plus fishing and waterfowl hunting along 2,000 + feet of Drum Creek frontage; the property is an excellent mixture of mature timber and dense understory with mixed cedar. Check out the trail cam pictures!

TRACT 8: 129± acres that sits adjacent to Hwy 400 with approximately 118 tillable acres per FSA. Primary soil types include Kenoman Silt Loam and Wagstaff Silty Clay Loam. **TRACT 9:** 162± acres at the intersection of Chase Road and

Highway 400 that has approximately 152.23± acres of tillable

land per FSA. Primary soil types include Wagstaff Silty Clay Loam, Kenoma Silt Loam and Parsons Silt Loam. **TRACT 10:** 130± acres with a nice topography, frontage on 24000 Road and 121.43± tillable acres per FSA. Primary soil types include Kenoma Silt Loam and Zaar Silty Clay.

TRACT 11: 97± acres located along Brown Road that is a mixture of 70.01± tillable acres per FSA (Kenoma & Zaar Soils) and dense trees with edge cover along the creek, which runs north and south on the property. A nice pond is located along the eastern boundary and there is abundant deer sign, check out the trail camera pictures!

TRACT 12: 95± acres located along Brown Road that is a mixture of 70.87± tillable acres per FSA with Wagstaff Silt Loam Soils and the balance of the property being excellent wildlife habitat. Large rubs and scrapes line the creek bottom on the north side of the tract, check out the trail camera pictures!

TRACT 13: 81± acres with access from Brown Road and 5200 Road that is a recreational paradise! Excellent deer cover. mature trees, live water creeks, 18.71± tillable acres, seclusion and 2 ponds! Mallards have been jumped off both ponds at every property visit this fall. Huge rubs can be found on the property and don't miss the trail camera pictures on this unique tract! **TRACT 14:** 82± acres at the intersection of Brown Road and 5200 Road with 71.93± tillable acres per FSA. Primary soil type is Bates Loam and a nice tree lined creek runs diagonal across the property, making excellent deer habitat.

TRACT 15: 46± acres located along Brown Road with 45.81± tillable acres per FSA; excellent tillable piece with Dennis Silt Loam soils.

Auction Terms and Conditions:

PROCEDURE: Tracts 1 though 15 will be offered in individual tracts, in any combination of these tracts, or as a total unit per auction date and time. There will be open bidding on all tracts and combinations during the auctions as determined by the Auctioneer. Bids on tracts, tract combinations and the total property may compete. The property will be sold in the manner resulting in the highest total sale price.

DOWN PAYMENT: 10% of the total contract purchase price will be due as a down payment on the day of auction, with the balance due in cash at closing. The down payment may be made in the form of cashier's check, personal check, or corporate check. YOUR BIDDING IS NOT CONDITIONAL UPON FINANCING, SO BE SURE YOU HAVE ARRANGED FINANCING, IF NEEDED, AND ARE CAPABLE OF PAYING CASH AT CLOSING

BUYER'S PREMIUM: A 4% Buyer's Premium will be added to the Bid Price and included in the Contract Purchase Price.

APPROVAL OF BID PRICES: All successful bidders will be required to enter into purchase agreements at the auction site immediately following the close of the auction. The auction bids are subject to the acceptance or rejection by the Seller.

DEED: Seller shall be obligated only to convey a merchantable title by warranty deed.

EVIDENCE OF TITLE: Seller agrees to make available to bidder a preliminary title insurance commitment to review prior to auction. The cost of title insurance shall be charged to Seller and Buyer at closing in equal shares (50:50). Seller agrees to provide

merchantable title to the property subject to matters of record, general conditions of title, and similar related matters. All tracts sold "AS-IS

CLOSING: The closing shall take place 30 days after the auction or as soon thereafter as applicable closing documents are completed by Seller

POSSESSION: Possession of the land shall be at closing. Possession of the land, for the purpose of conducting certain spring farming activities, is available prior to closing with the delivery of an additional 10% earnest money deposit and execution of the Pre-Closing Access Addendum.

REAL ESTATE TAXES: Real Estate taxes shall be prorated to the date of closing

MINERALS: The sale shall include any of the Owner(s) mineral rights, however; Owner(s) or Auction Company makes no representation or warranty to the extent of mineral ownership, if any, held by Owner(s).

SURVEY: The Seller shall provide a new survey where there is no existing legal description or where new boundaries are created by the tract divisions in this auction. Any need for a new survey shall be determined solely by the Seller. Seller and successful bidder shall each pay half (50:50) of the cost of the survey. The type of survey performed shall be at the Seller's option and sufficient for providing title insurance. Closing prices shall be adjusted to reflect any difference between advertised and surveyed acres, if a new survey

is determined to be necessary by the Seller. ACREAGE AND TRACTS: All acreages are approximate and have

been estimated based on current legal descriptions and/or aerial photos. Any corrections, additions, or deletions will be made known prior to the auction.

AGENCY: Schrader Real Estate and Auction Company, Inc. and their representatives are exclusive agents of the Selle

DISCLAIMER AND ABSENCE OF WARRANTIES: All information contained in this brochure and all related materials are subject to the terms and conditions outlined in the Purchase Agreement. The property is being sold on an "AS IS, WHERE IS" basis, and no warranty or representation, either expressed or implied, concerning the property is made by the Seller or the Auction Company. All sketches and dimensions in the brochure are approximate. Each potential bidder is responsible for conducting his or her own independent inspections, investigations, inquiries, and due diligence concerning the property. The information contained in this brochure is subject to verification by all parties relying on it. No liability for its accuracy, errors, or omissions is assumed by the Seller or the Auction Company. Conduct of the auction and increments of bidding are at the direction and discretion of the Auctioneer. The Seller and Selling Agents reserve the right to preclude any person from bidding if there is any question as to the person's credentials, fitness, etc. All decisions of the Auctioneer are final. ANY ANNOUNCEMENTS MADE THE DAY OF THE SALE TAKE PRECEDENCE OVER PRINTED MATERIAL OR ANY OTHER ORAL STATEMENTS MADE. CORRECTIONS AND CHANGES: Please arrive prior to scheduled

auction time to inspect any changes or additions to the property information

MONTGOMERY COUNTY & LABETTE COUNTY, KS



SOILS MAPS

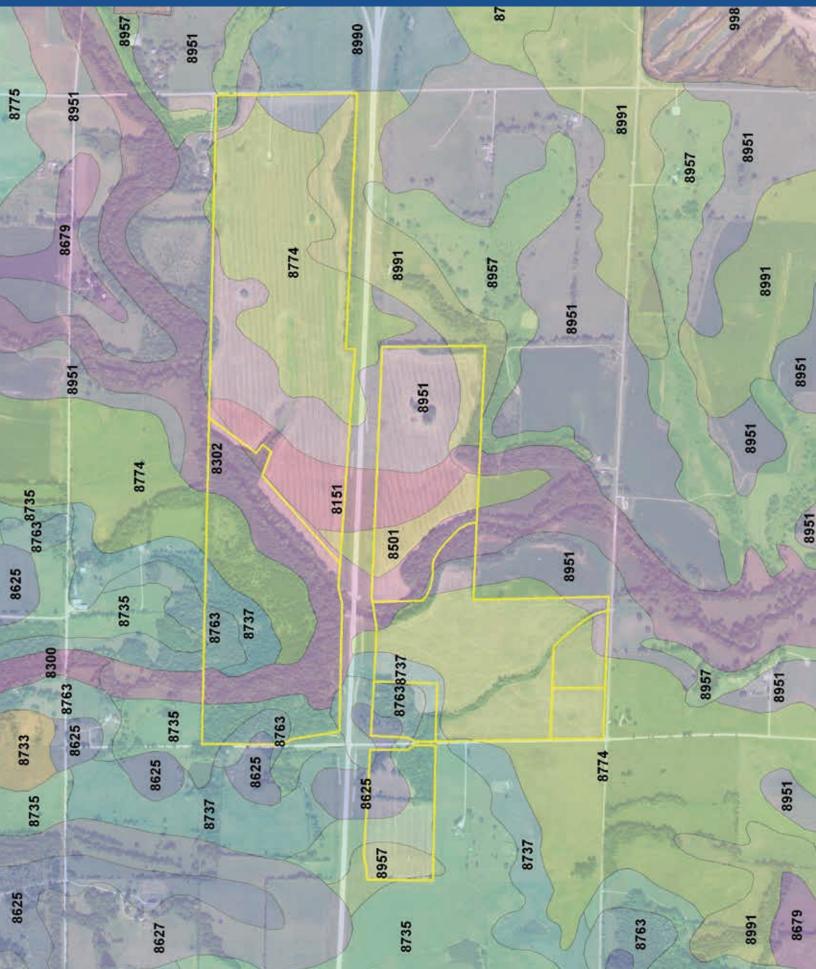
8957 8735 8737 8735 8737 8735 8737 8737 87	8 6200 Rd 9 10 10 10 10 10 10 10 16 15 10 10 16 15 10 10 16 15 20 21 22 22 20 21 22 22 20 21 22 22 20 21 22 22 20 21 22 22 20 21 22 22 20 21 22 22 20 21 22 22 20 21 22 22 20 21 22 22 21 22 22 22 22 20 21 22 23 20 21 22 24 20 21 22 25 2019 April Ap
Soils data provided by USDA and NRCS.	Real Estate and Auction Company, Inc.

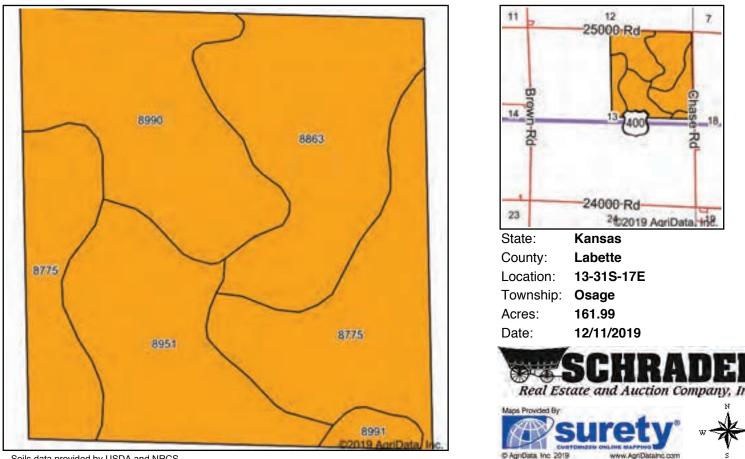
	Symbol: KS125. Soil Area Version:										1
Code	Soil Description	Acres	Percent of field	Non-Irr Class Legend	Non-Irr Class	Warm season grasses	*n NCCPI Overall	*n NCCPI Corn	*n NCCPI Small Grains	*n NCCPI Soybeans	*n NCCPI Cotton
8774	Kenoma silt loam, 0 to 1 percent slopes	142.79	38.7%		Ille		60	50	51	56	60
8951	Wagstaff silty clay loam, 1 to 3 percent slopes	55.18	14.9%		Ille		52	37	52	29	39
8302	Verdigris silt loam, 0 to 1 percent slopes, occasionally flooded	50.56	13.7%		llw		79	79	67	79	41
8151	Lanton silty clay loam, 0 to 2 percent slopes, occasionally flooded	25.43	6.9%		llw		67	67	49	65	47
8735	Eram silty clay loam, 3 to 7 percent slopes	20.21	5.5%		IVe		41	40	41	31	36
8991	Zaar silty clay, 1 to 3 percent slopes	19.05	5.2%		llle		47	38	45	47	29
8763	Eram-Talihina silty clay loams, 5 to 20 percent slopes	13.82	3.7%		Vle		33	27	33	21	25
8737	Eram silty clay loam, 3 to 7 percent slopes, eroded	13.79	3.7%		IVe	1	24	24	20	20	8
8501	Mason silt loam, 0 to 1 percent slopes, rarely flooded	8.82	2.4%		lw		70	67	68	70	62
8625	Bates-Collinsville complex, 1 to 3 percent slopes	7.15	1.9%		Ve		36	31	36	27	15
8957	Wagstaff-Shidler complex, 1 to 8 percent slopes	6.82	1.8%		Ve		34	25	34	22	14
8990	Zaar silty clay, 0 to 1 percent slopes	5.65	1.5%		IIIw		50	38	45	50	29
				Weighted	Average	*-	*n 57	*n 49.6	*n 50.2	*n 50.3	*n 45.1

*n: The aggregation method is "Weighted Average using major components"

Г





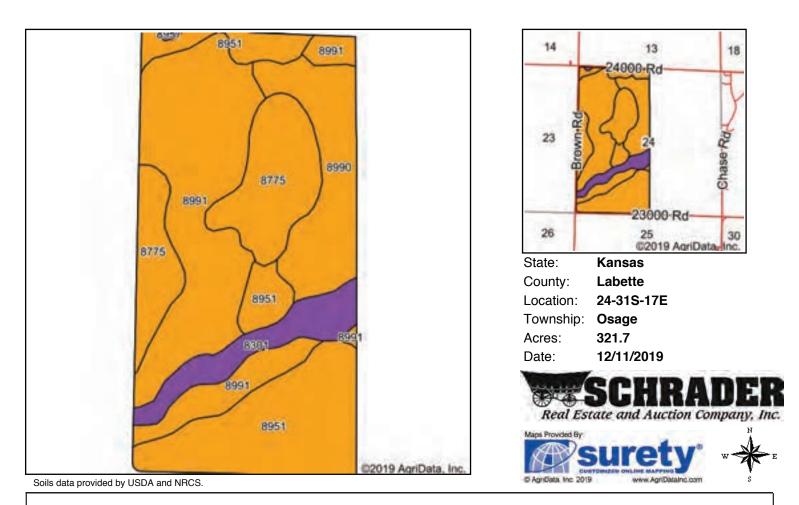


Soils data provided by USDA and NRCS.

Т

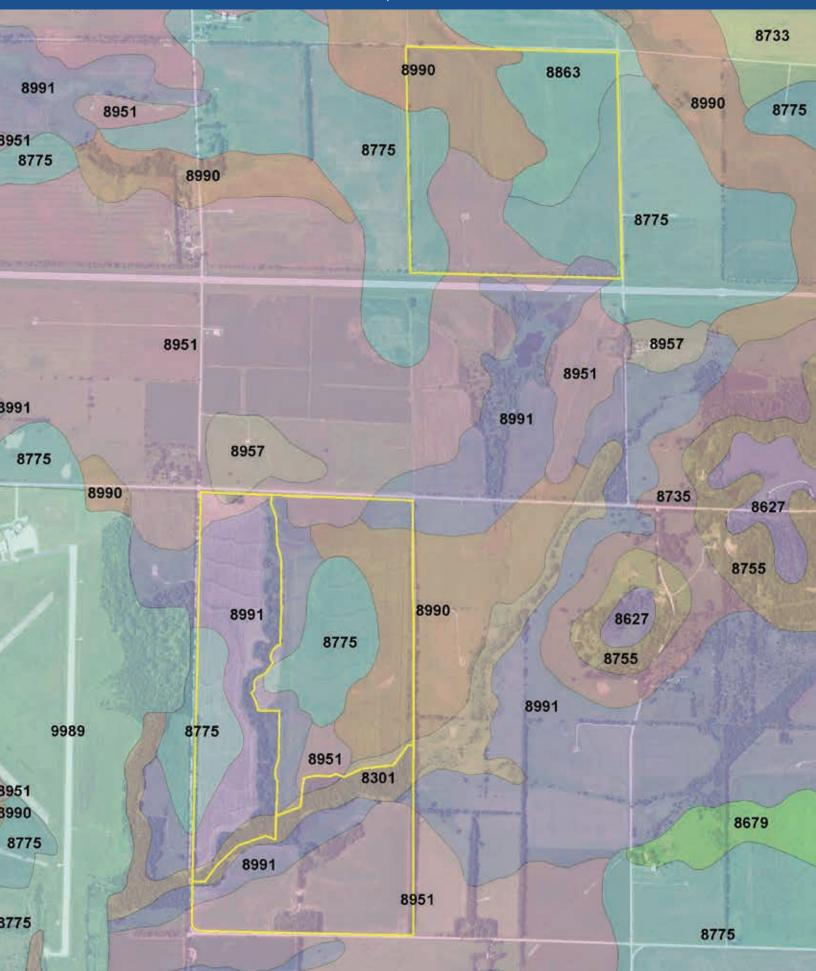
Area Symbol: KS099, Soil Area Version: 18										
Code	Soil Description	Acres	Percent of field	Non-Irr Class Legend	Non-Irr Class	*n NCCPI Overall	*n NCCPI Corn	*n NCCPI Small Grains	*n NCCPI Soybeans	*n NCCPI Cotton
8775	Kenoma silt loam, 1 to 3 percent slopes	49.93	30.8%		llle	58	53	54	58	55
8863	Parsons silt loam, 0 to 1 percent slopes	39.98	24.7%		IIIw	75	75	48	63	68
8990	Zaar silty clay, 0 to 1 percent slopes	37.75	23.3%		IIIw	50	38	45	50	29
8951	Wagstaff silty clay loam, 1 to 3 percent slopes	31.36	19.4%		llle	52	37	52	29	39
8991	Zaar silty clay, 1 to 3 percent slopes	2.97	1.8%		llle	47	38	45	47	29
				Weighte	d Average	*n 59	*n 51.6	*n 49.9	*n 51.6	*n 48.6

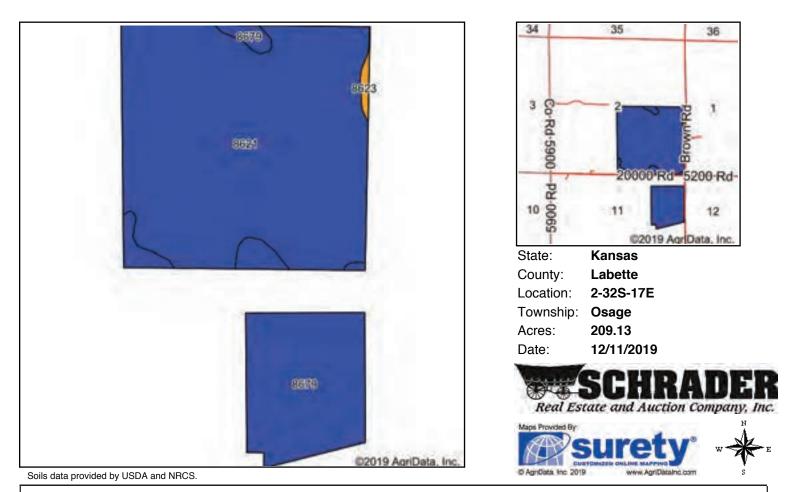
*n: The aggregation method is "Weighted Average using major components" Soils data provided by USDA and NRCS.



Area S	rea Symbol: KS099, Soil Area Version; 18									
Code	Soil Description	Acres	Percent of field	Non-Irr Class Legend	Non-Irr Class	*n NCCPI Overall	*n NCCPI Corn	*n NCCPI Small Grains	*n NCCPI Soybeans	*n NCCPI Cotton
8991	Zaar silty clay, 1 to 3 percent slopes	114.18	35.5%		llle	47	38	45	47	29
8951	Wagstaff silty clay loam, 1 to 3 percent slopes	80.24	24.9%		llle	52	37	52	29	39
8775	Kenoma silt loam, 1 to 3 percent slopes	57.37	17.8%		llle	58	53	54	58	55
8990	Zaar silty clay, 0 to 1 percent slopes	45.31	14.1%		Illw	50	38	45	50	29
8301	Verdigris silt loam, 0 to 1 percent slopes, frequently flooded	23.92	7.4%		Vw	58	58	51	51	17
8957	Wagstaff-Shidler complex, 1 to 8 percent slopes	0.68	0.2%		Ve	34	25	34	22	14
				Weighte	d Average	*n 51.4	*n 41.9	*n 48.8	*n 45.1	*n 35.2

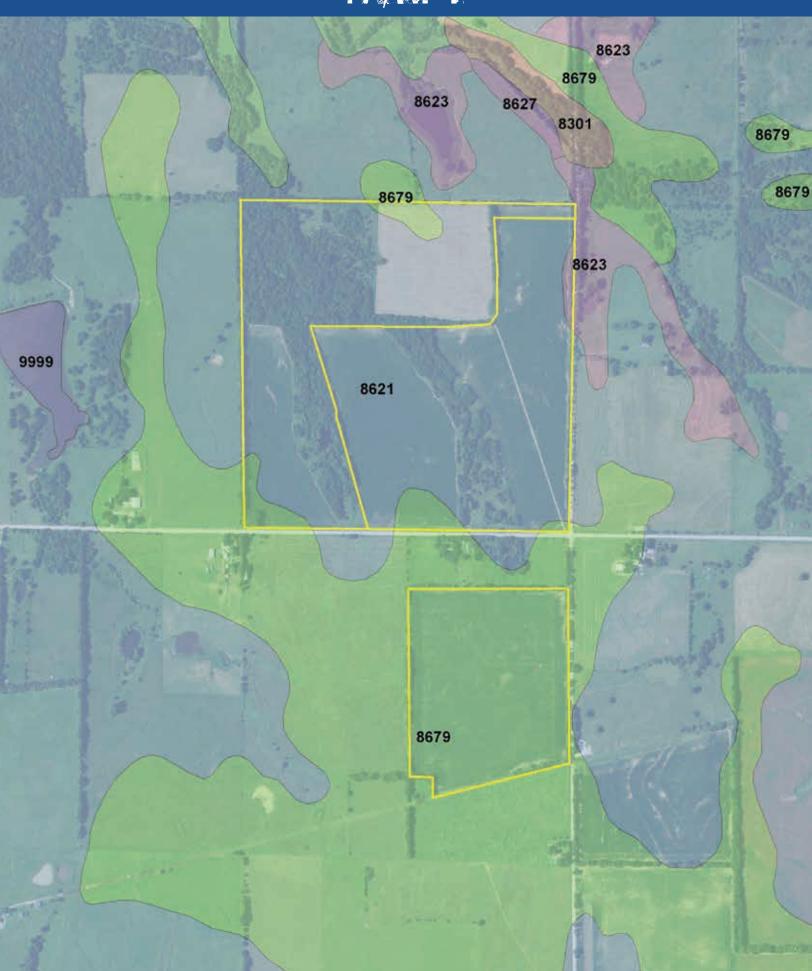
*n: The aggregation method is "Weighted Average using major components" Soils data provided by USDA and NRCS.





Area S	Symbol: KS099, Soil Area Vers	ion: 18								
Code	Soil Description	Acres	Percent of field	Non-Irr Class Legend	Non-Irr Class	*n NCCPI Overall	*n NCCPI Corn	*n NCCPI Small Grains	*n NCCPI Soybeans	*n NCCPI Cotton
8621	Bates loam, 1 to 3 percent slopes	152.69	73.0%		lle	55	53	55	44	52
8679	Dennis silt loam, 1 to 3 percent slopes	55.22	26.4%		lle	72	72	54	64	71
8623	Bates loam, 3 to 7 percent slopes	1.22	0.6%		llle	51	50	51	40	49
				Weighte	d Average	*n 59.5	*n 58	*n 54.7	*n 49.3	*n 57

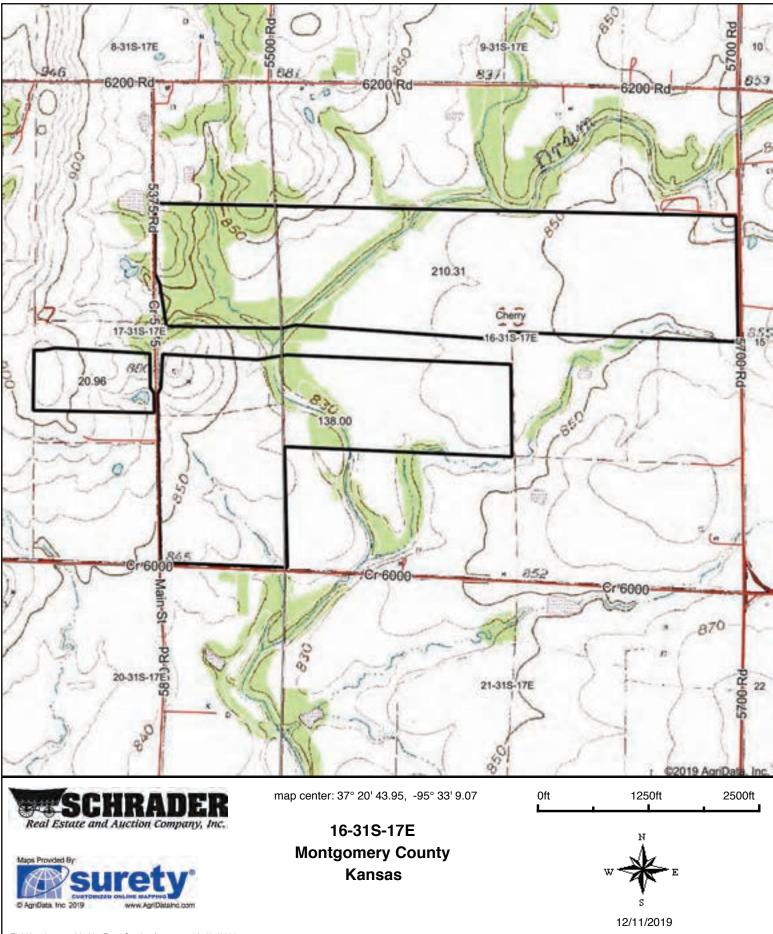
*n: The aggregation method is "Weighted Average using major components" Soils data provided by USDA and NRCS.



MONTGOMERY COUNTY & LABETTE COUNTY, KS MAPS

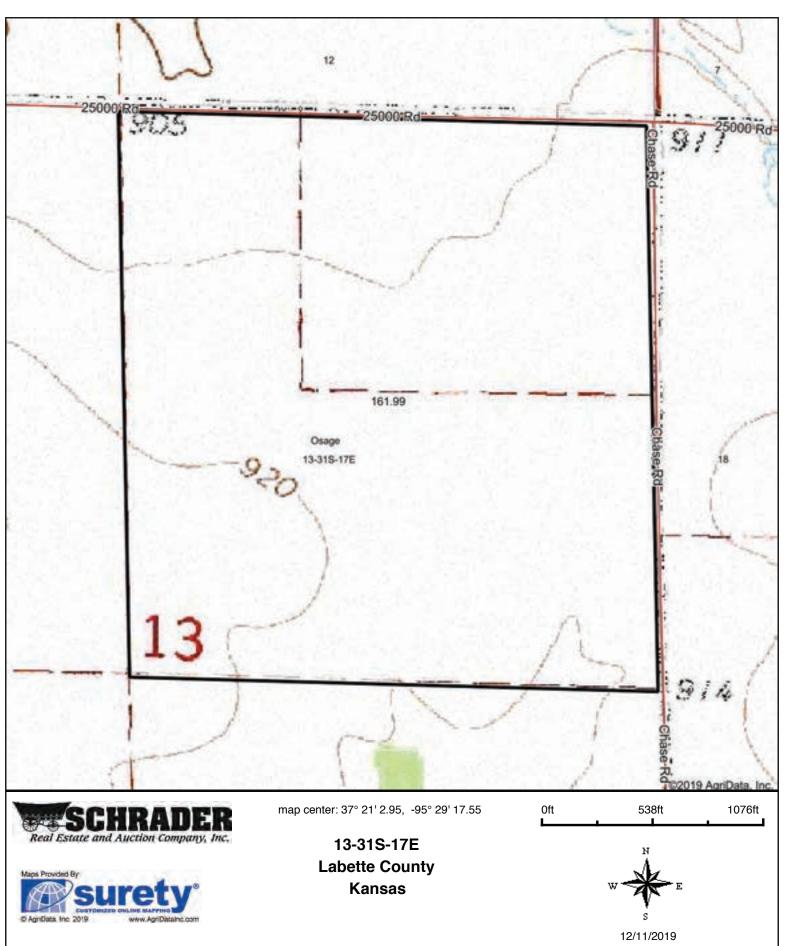




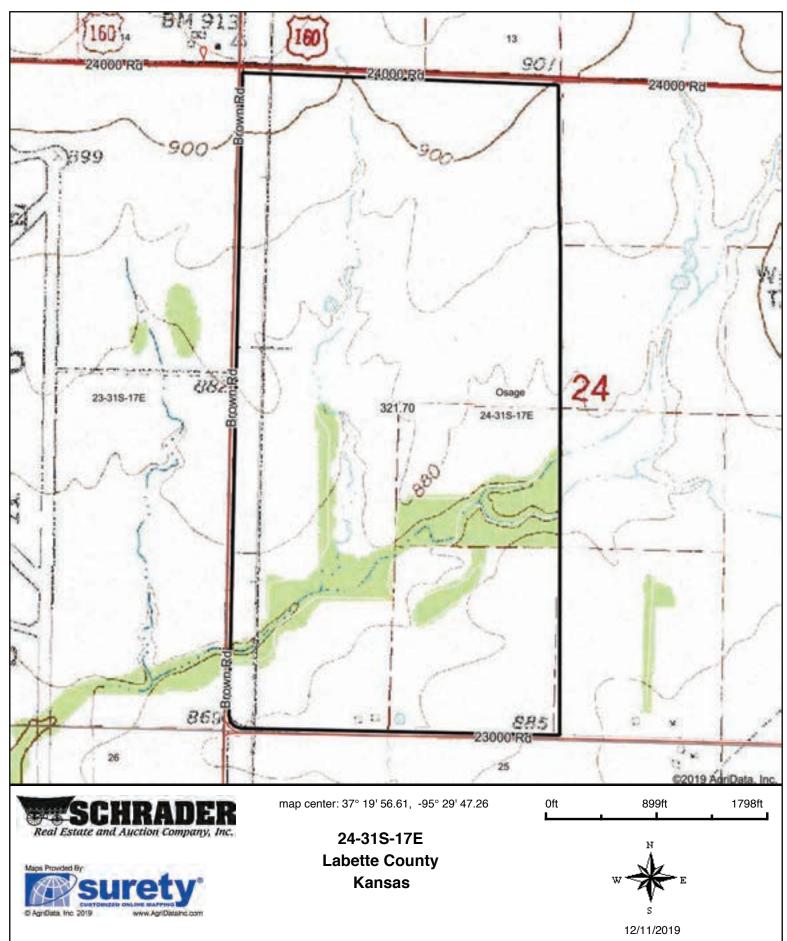


Field borders provided by Farm Service Agency as of 5/21/2008.



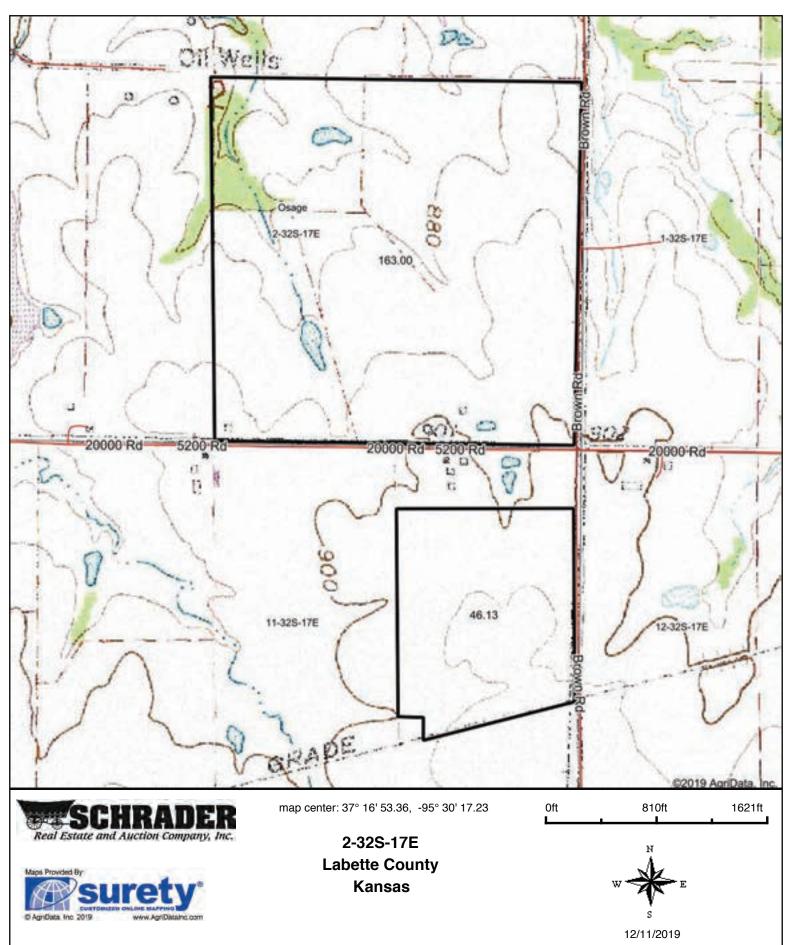






Field borders provided by Farm Service Agency as of 5/21/2008.





Field borders provided by Farm Service Agency as of 5/21/2008.

MONTGOMERY COUNTY & LABETTE COUNTY, KS ADDS MAPS



WETLANDS MAP FARM 1

	State: Kansas Location: 16-315 County: Montgo Township: Cherry Date: 12/11/2 Date: 12/11/2	and and a second
	Oft 1818ft	3635ft
Classification Code R2UBF	Type Riverine	Acres 6.97

Classification Code	Туре	Acres
R2UBF	Riverine	6.97
PEM1C	Freshwater Emergent Wetland	1.26
R4SBC	Riverine	0.80
PABFh	Freshwater Pond	0.51
PEM1A	Freshwater Emergent Wetland	0.50
PFOA	Freshwater Forested/Shrub Wetland	0.28
	Total Acres	10.32

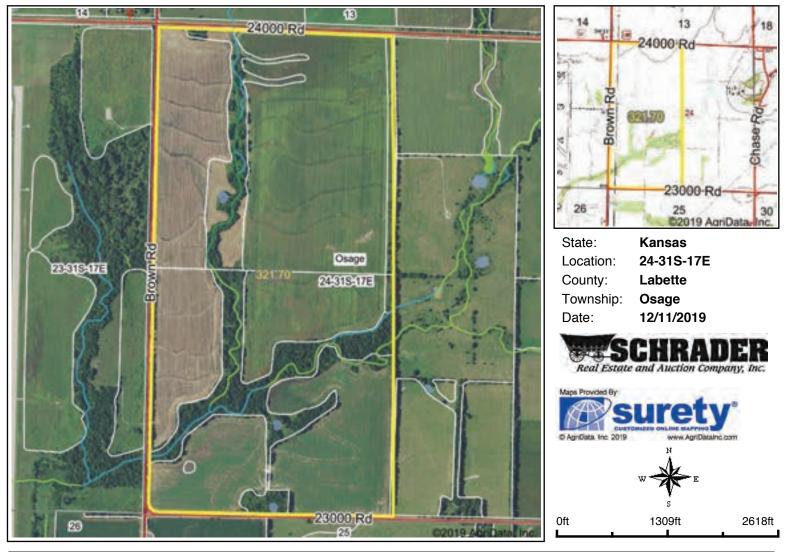
Data Source: National Wetlands Inventory website. U.S. Dol, Fish and Wildlife Service, Washington, D.C. http://www.fws.gov/wetlands/

WETLANDS MAP FARM 2



Data Source: National Wetlands Inventory website. U.S. Dol, Fish and Wildlife Service, Washington, D.C. http://www.fws.gov/wetlands/

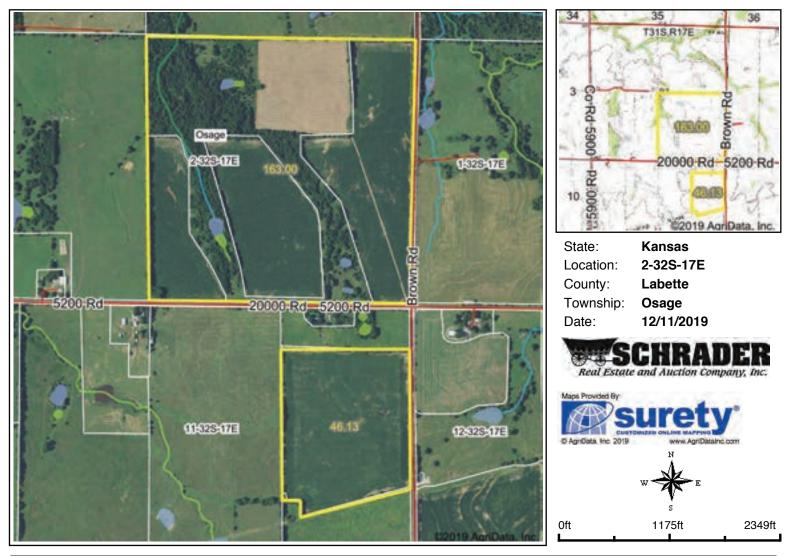
WETLANDS MAP FARM 3



	Classification Code	Туре	Acres
	R4SBC	Riverine	1.77
	PEM1C	Freshwater Emergent Wetland	1.03
	PSSA	Freshwater Forested/Shrub Wetland	1.01
	PEM1A	Freshwater Emergent Wetland	0.90
	PABFh	Freshwater Pond	0.62
Γ		Total Acres	5.33

Data Source: National Wetlands Inventory website. U.S. Dol, Fish and Wildlife Service, Washington, D.C. http://www.fws.gov/wetlands/

WETLANDS MAP FARM 4

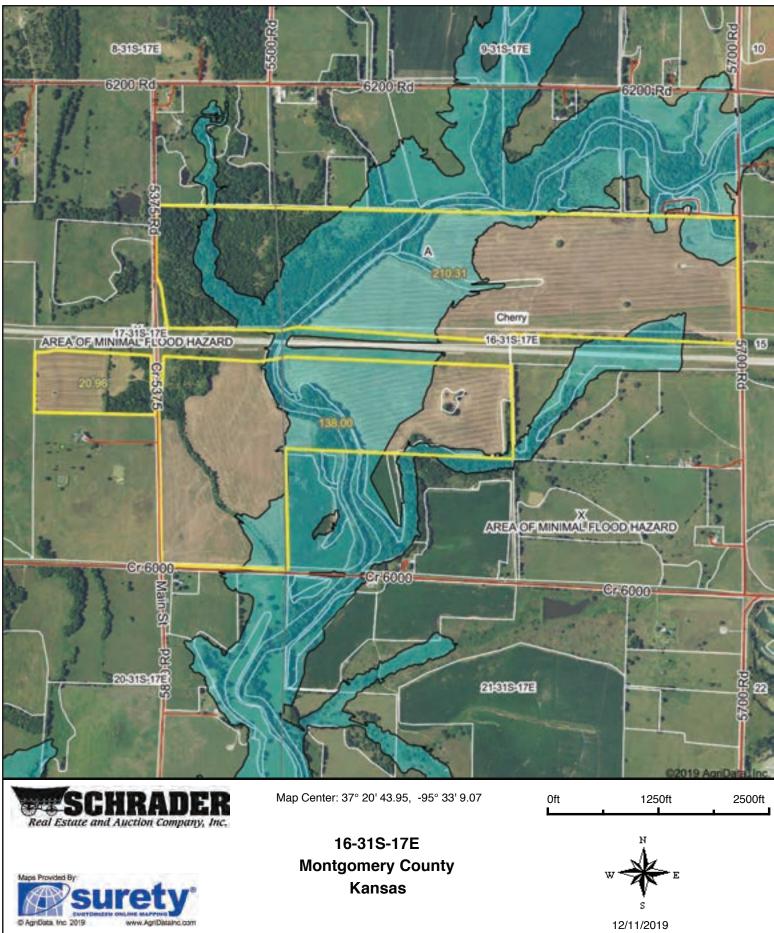


	Classification Code	Туре	Acres
	PABFh	Freshwater Pond	1.10
	PFOA	Freshwater Forested/Shrub Wetland	0.65
	PEM1Ch	Freshwater Emergent Wetland	0.45
	R4SBC	Riverine	0.37
	R5UBH	Riverine	0.01
Γ		Total Acres	2.58

Data Source: National Wetlands Inventory website. U.S. Dol, Fish and Wildlife Service, Washington, D.C. http://www.fws.gov/wetlands/

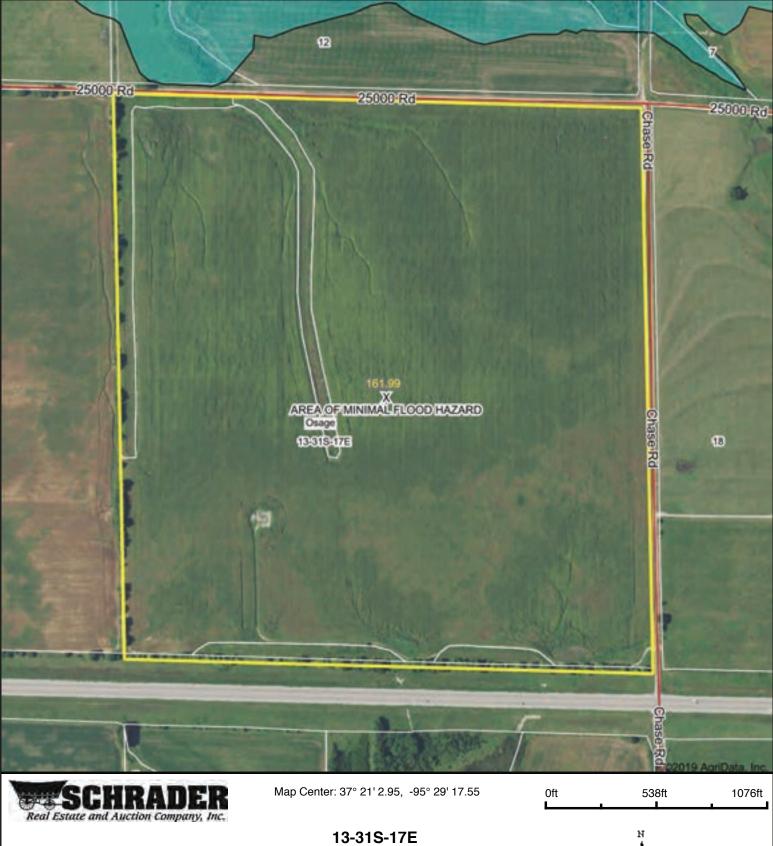


FARM 1



Field borders provided by Farm Service Agency as of 5/21/2008. Flood related information provided by FEMA





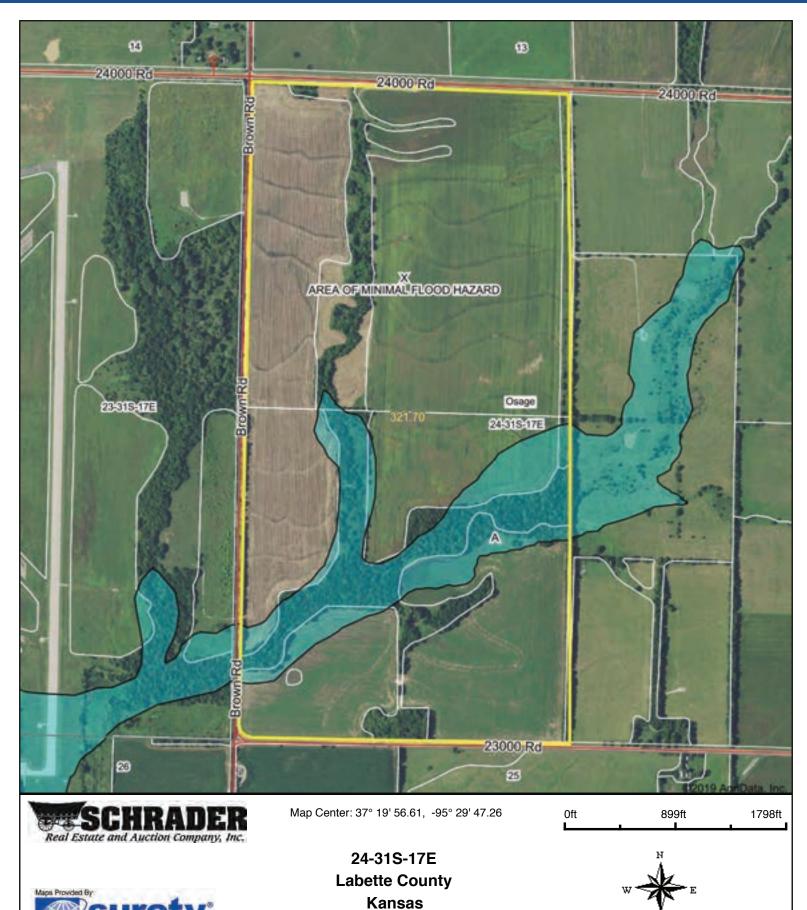


13-31S-17E Labette County Kansas



Field borders provided by Farm Service Agency as of 5/21/2008. Flood related information provided by FEMA



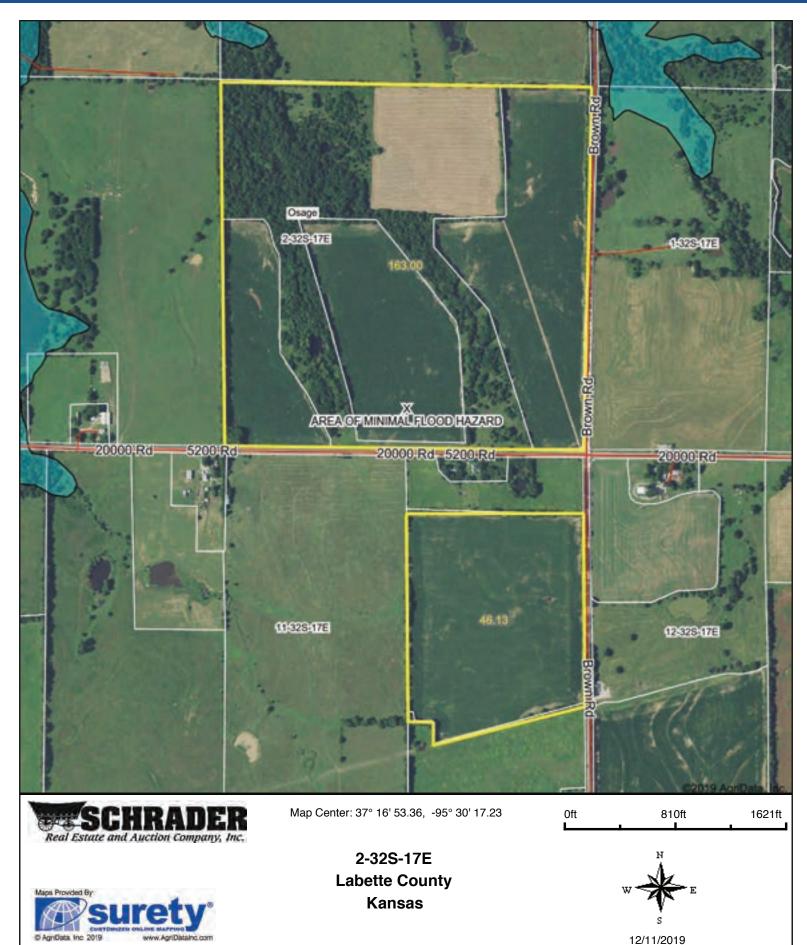


Field borders provided by Farm Service Agency as of 5/21/2008. Flood related information provided by FEMA

D AgnOata Inc 2019







Field borders provided by Farm Service Agency as of 5/21/2008. Flood related information provided by FEMA

MONTGOMERY COUNTY & LABETTE COUNTY, KS



800,451.2709 · SchraderAuction - com



Kansas Labette Report ID: FSA DISCLAIMER: Th and complete rep	is is data extracted	d from the web farm a contained in the Mi	F Abbrev database. Beca	arm Service iated 156	Farm Rec	ord failures in MIC	AS, this dat rds.	Crop Year: Page:	5377 12/18/19 2:55 PM 2020 1 of 3 seed to be an accurat
Operator Name						dentifier of 5360 and 5	375	1	Recon Number 2011 20099 20
Farms Associat	ted with Operato	or:							
ARC/PLC G/I/F	Eligibility: Eligib	le							
CRP Contract N	lumber(s): 462B								
		DCP	Sec. 1	-		CRP	-	Farm	Number of
Farmland	Cropland	Cropland	WBP	WRP/EN		opland 9.8	GRP	Status	
848.02	673.35	673.35	0.0	0.0		0.0	0.0	Active	3
State Conservation	Other Conservation	Effective DCP Cropland	Double Cropped	MPL/FV	VP				
0.0	0.0	663.55	40.4	0.0					
				ARC	PLC		12.11	12.2	
PLC		ARC-CO	ARC	łC	PLC-De	fault	ARC-CO-		ARC-IC-Default
NON	E	NONE	NON	E	NON	Æ	WHEAT,	SOYBN	NONE
		ase		PLC	CCC-505				
Crop		eage		L.A.	CRP Reductio	on			
WHEAT		0.91		36	0.0				
SOYBEANS		6.69		u.	0.0				
Total Base Acre	os: 63	37.6		-		_			
Tract Number:	2735 De	escription MONT	G. CO. Sect. 1	6-31-17 & 17	-31-17				
FSA Physical L	ocation : Mon	tgomery, KS	ANSI	Physical Lo	ocation: Mon	tgomery, KS			
BIA Range Unit	Number:								
HEL Status: N	NHEL: no agricult	tural commodity pla	anted on undete	rmined field	s				
Wetland Status	: Wetland det	erminations not con	mplete						
WL Violations:	None								
			DCP	1.2		11000		CRP	
Farmland			Cropland	WE		WRP/EW		Cropland	GRP
362.58		3.71	243.71	0.		0.0		0.0	0.0
State Conservation			Effective P Cropland	Dou Crop		MPL/FW	-		
0.0	(0.0	243.71	14	.6	0.0			
		Base	PL	c c	CC-505				
Crop	P	Acreage	Yic		Reduction	× 1			
WHE	AT	73.71	3	5	0.0				
SOVE	BEANS	160.22	1	7	0.0				
Total	Base Acres:	233.93							
						NERS LLC			

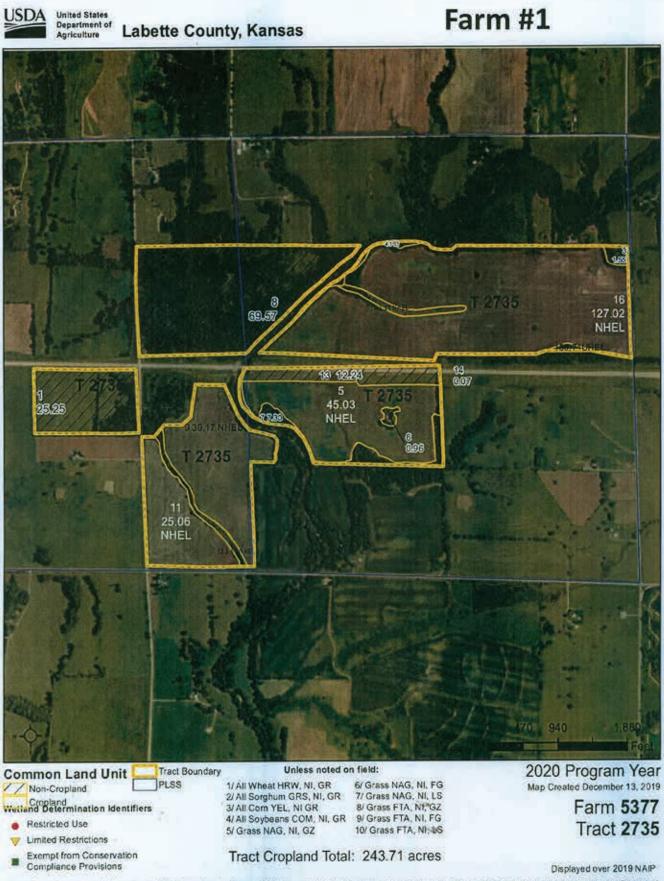
Owners: LIVINGSTON, JERRY TRIGGER PARTNERS LLC



					FARM:	5377
Kansas		U.S. Depa	rtment of Agriculture	e	Prepared:	12/18/19 2:55 PM
abette		Farm	Service Agency		Crop Year:	
Report ID: FSA-156E2		1 1111 2 2 2 2 2 2 2	d 156 Farm Rec			2 of 3
SCLAIMER: This is da and complete representa	ta extracted from the web tion of data contained in	farm database. Because the MIDAS system, which	of potential messaging is the system of record	failures in MIDAS, this for Farm Records.	s data is not guarant	teed to be an accurate
Other Producers: N	one					
Tract Number: 2737	Description N	E4 13-31-17 (B2)	1.1.1.1			
FSA Physical Location	n : Labette, KS	ANSI Phy	sical Location: Labe	tte, KS		
BIA Range Unit Numb	er:					
HEL Status: NHEL:	no agricultural commod	ity planted on undetermin	ned fields			
Wetland Status: W	etland determinations r	ot complete				
WL Violations: Non	10					
		DCP			CRP	
Farmland	Cropland	Cropland	WBP	WRP/EWP	Cropland	GRP
161.88	160.88	160.88	0.0	0.0	9.8	0.0
State	Other	Effective DCP Cropland	Double Cropped	MPL/FWP		
0.0	0.0	151.08	8.8	0.0		
	Base	PLC	CCC-505			
Crop	Acreage	Yield	CRP Reduction			
WHEAT	45.63	36	0.0			
SOYBEANS	3 99.17	17	0.0			
Total Base	Acres: 144.8					
Owners: LIVINGSTON			LDL PART	INERS LLC		
TRIGGER P	ARTNERS LLC					
Other Producers: N	lone					
Tract Number: 6695		Vest Half 24-31-17				
FSA Physical Locatio	on : Labette, KS	ANSIPh	vsical Location: Labe	sile, KS		
BIA Range Unit Num!						
		lity planted on undetermi	ned fields			
Wetland Status: W	Vetland determinations	not complete				
WL Violations: Nor	ne					
		DCP		in the second second	CRP	
Farmland	Cropland	Cropland	WBP	WRP/EWP	Cropland	GRP
323.56	268.76	268.76	0.0	0.0	0.0	0.0
060.00	Other Conservation	Effective DCP Cropland	Double Cropped	MPL/FWP		
State Conservation	Conservation	A 10 10 10 10 10	17.0	0.0		
State	0.0	268.76				
State Conservation		268.76				
State Conservation		PLC	CCC-505			
State Conservation	0.0					
State Conservation 0.0	0.0 Base	PLC	CCC-505			

Total Base Acres: 258.87





United States Department of Agriculture (USDA) Farm Service Agency (FSA) maps are for FSA Program administration only. This map does not represent a legal survey or reflect actual ownership, rather it depicts the information provided directly from the producer and/or National Agricultural Imagory Program (NAIP) imagery. The producer accepts the data as is' and assumes all risks associated with its use. USDA-FSA assumes no responsibility for actual or consequential damage incurred as a result of any user's reliance on this data outside FSA Programs. Wetland identifiers do not represent the size, shape, or specific determination of the area. Refer to your original determination (CPA-026 and attached maps) for exact boundaries and determinations or contact USDA Natural Resources Conservation Service (NRCS).

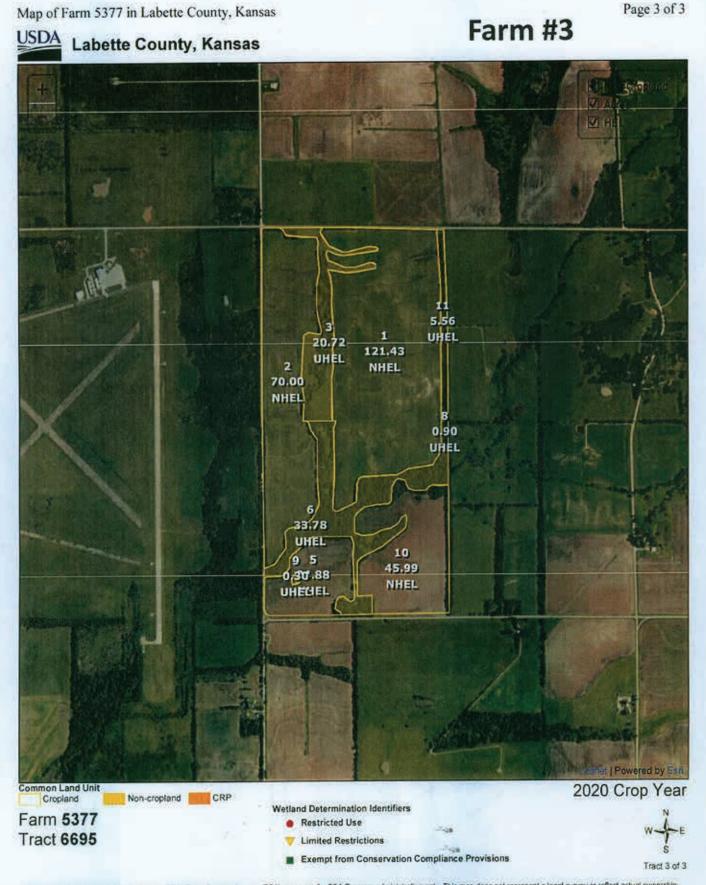




United States Department of Agriculture (USDA) Farm Service Agency (FSA) maps are for FSA Program administration only. This map does not represent a legal survey or reflect actual ownership, nather is depicts the information provided directly from the producer and/or National Agricultural Imagery Program (NAIP) imagery. The producer accepts the data 'as is' and assumes all risks associated with its use. USDA-FSA assumes no responsibility for actual or consequential damage incurred as a result of any user's reflance on this data outside FSA Programs, Welland identifiers do not represent the size, shape, or specific determination of the area, Refer to your original determination (CPA-026 and attached maps) for exact boundaries and determinations or contact USDA Natural Resources Conservation Service (NRCS).

https://intranet-apps.fsa.usda.gov/cars/setUpReports.do?dispatchTo=report&report=fsa578Map&farmNu... 12/13/2019

FSA NFORMATION FARM 3



United States Department of Agriculture (USDA) Farm Service Agency (FSA) maps are for FSA Program administration only. This map does not represent a legal survey or reflect actual ownership, rather it depicts the information provided directly from the producer and/or National Agricultural Imagery Program (NAIP) imagery. The producer accepts the data as it' and assumes all risks associated with its use. USDA-FSA assumes no responsibility for actual or consequential damage incurred as a result of any user's reliance on this data outside FSA Programs. Wetland identifiers do not represent the size, shape, or specific determination of the area. Refer to your original determination (CPA-026 and attached maps) for exact boundaries and determinations or contact USDA. Natural Resources Conservation Service (NRCS).



Cancar			USO	epartment of A	ariculture		FARM: Prepared:	12/18/19 2:58 PM
ansas abette				arm Service Ag	Contraction of the local division of the loc		Crop Year:	2020
				arm Service Ag			Page:	
Report ID: FSA-156	data extracted fr	om the web farm	database. Beca	use of potential r	messaging failures	in MIDAS, this dat	and the second se	
nd complete represer	ntation of data co	ontained in the M	DAS system, wh	lich is the system			_	a for the state
perator Name					Farm Identified div of 5358			2011 20099 19
arms Associated v	with Operator:							
RC/PLC G/I/F Eligi	ibility: Eligible							
CRP Contract Numb	ber(s): None							
Familand	Cropland	DCP	WBP	WRP/EWP	CRP Cropland	GRP	Farm	Number of Tracts
	Cropland	Cropland		0.0	0.0	0.0	Active	cost five
378.97	240.93	240.93	0.0	0.0	ditte	0.0	ACUAR	2
State Conservation Co	Other	Effective DCP Cropland	Double Cropped	MPL/FWP				
0.0	0.0	240.93	14.1	0.0				
				ARC/PLC				
PLC	14	ARC-CO	ARC-		PLC-Default	ARC-CO	3.5.5.5	ARC-IC-Default
NONE		NONE	NON	E	NONE	WHEAT.	SOYBN	NONE
	Bas	e	10	PLC C	CC-505			
Crop	Acrea			Yield CRP	Reduction			
WHEAT	68.9	9		36	0,0			
SOYBEANS	138.0	11		20	0.0			
otal Base Acres:	207.	0	_					
Fract Number: 6294	4 Desc	ription SE4 36	-31-17(B3)					
SA Physical Locat	tion : Labette	, KS	ANSI	Physical Local	tion: Labette, KS			
BIA Range Unit Nur	mber:							
HEL Status: HEL		not complete						
		minations not co	mplete					
	lone							
-			DCP			P/EWP	CRP	GRP
Farmland 158.04	Cropla 104.4		Cropland 104.48	0.0).0	Cropland 0.0	0.0
State	Othe	r	Effective P Cropland	Double		/FWP	200	
Conservation 0.0	0.0		104.48	6.1		0.0		
0.0	0.0		and the					
		Base	PL Yie					
Cron					Protection in the	0.1		
Crop			36	0.0	1			
WHEAT		29.91	36					
	NS		36 20					



					FARM:	5376
Kansas		U.S. Depa	rtment of Agricultur	e	Prepared:	12/18/19 2:58 PM
Labette			Service Agency		Crop Year:	2020
Report ID: FSA-156E			ed 156 Farm Rec		Page:	
DISCLAIMER: This is da and complete represent:	ta extracted from the we ation of data contained in	b farm database. Because the MIDAS system, which	of potential messaging is the system of record	failures in MIDAS, thi for Farm Records.	s data is not guarant	eed to be an accurat
Other Producers:						
Tract Number: 6295	Description S	E4 2-32-17,60AC E2NE4	11-32-17(A4	10		
FSA Physical Locatio	n: Labette, KS	ANSI Phy	vsical Location: Labe	tte, KS		
BIA Range Unit Numb	per:					
HEL Status: NHEL:	no agricultural commod	lity planted on undetermin	ned fields			
Wetland Status: W	etiand determinations	not complete				
WL Violations: Nor	ne					
Farmland	Cropland	DCP Cropland	WBP	WRP/EWP	CRP Cropland	GRP
220.93	136.45	136.45	0.0	0.0	0.0	0.0
State Conservation	Other Conservation	Effective DCP Cropland	Double Cropped	MPL/FWP		
0.0	0.0	136.45	8.0	0.0		
Crop	Base Acreage	PLC Yield	CCC-505 CRP Reduction			
WHEAT	39.08	36	0.0			
SOYBEANS	5 78.17	20	0.0			
Total Base	Acres: 117.25					
Owners: LIVINGSTON TRIGGER P	N, JERRY ARTNERS LLC		LDL PART	INERS LLC		
Other Producers: M	ARCH, LARRY JOE					

FSA NFORMATION FARM 4



United States Department of Agriculture (USDA) Farm Service Agency (FSA) maps are for FSA Program administration only. This map does not represent a legal survey or reflect actual ownership; rather it depicts the information provided directly from the producer and/or National Agricultural Imagery Program (NAIP) imagery. The producer accepts the data as is' and assumes all risks associated with its use. USDA-FSA assumes no responsibility for actual or consequential damage incurred as a result of any user's reliance on this data outside FSA Programs. Wetland identifiers do not represent the size, shape, or specific determination of the area. Refer to your original determination (CPA-026 and attached maps) for exact boundaries and determinations or contact USDA Natural Resources Conservation Service (NRCS).

MONTGOMERY COUNTY & LABETTE COUNTY, KS CROOPANSURANCE



APH Database Form

15011 College Blvd, Sulte 210 Lenexa, KS 66219 Phone, (800) 366-2767 Fax (866) 306-3036

reported for this crop year -turk production of the actual mation n Antir 0 This

and Other Contact Information	Information				9	inter i con	Policy Number	
LDL Partners LLC c/o Sherry Timms		CORNER F ERIC WILE	CORNER POST CROP INSURANCE (205084-00) ERIC WILES (5004)	5084-00)		2020	20-987-1018041	018041
5566 State Route 56 W		PO BOX 467	PO BOX 467				State	
ntnit vii une Buisin		INDEFEN	ENCE, NO 01301			¥	Kansas (20)	
Phone: (812) 438-2064 Home		Phone- (63	13 (0C3) waren 1000 202 10	16. EDBA Anent		Assignm	Assignment of Indemnity	y
Email: ID Type and Number: EIN XX-XX9980 Person Type: Limited Liability Company		Email: crio	Email: ericwiles@cornerpostcrop.com	R.				
Spouse's Name: Spouse's ID Type and Number:			Signature Authorization(s): Konneth March (Power of Attorney)	rization(s): ower of Attorney				
Crop Summary								
County O	Crop(s) Covered NP = New Producer	Plan	Type / Practice	Level	% of Price Election	Option(s) Elected / Unit Structure Applied at Coverage	iit Structure	Total Acres Planted
Labette (099)	Com (0041) NP	RP (02)		70%	100%	YA, YC/EU		0.0
Labette (099) Grai	Grain Sorghum (0051)	RP (02)		%02	100%	YA, YC / EU		0.0
Labette (099) S	Soybeans (0081)	RP (02)		20%	100%	YA, YC/ EU		0.0
Montgomery (125)	Com (0041)	RP (02)		3602	100%	YA, YC / EU	1	0.0
Montgomery (125) Grai	Grain Sorghum (0051)	RP (02)		70%	100%	YA, YC/EU	1	0.0
Montgomery (125) S	Soybeans (0081)	RP (02)		%02	100%	YA, YC / EU		0.0

Legend: "Auditionel Exist " Legen Description - Section Township, Range & Other Land Identifiers (e.g. Spanish Land grants, motes & bounds, atc.) " Adjustment Option Applied C = Claim Record

765APH (Rev. 02-2018)

See Last Page of the APH Database Form for Required Statements.



APH Database Form

16011 College Elva Suite 210 Lenexa, KS 65219 Phone (800) 366-2767 Env. 6800 366-2767

UDL Partners LUC 093) Crop: Com (0041) County: Latette (0 Unit: 0001-3001 EU YC - Cpt Out? - N Plan: RP (02) Practice: NON RR (000) Share: 11,1% Type: GSG (016) Aduction Acres Yield Desc. (Adj. Yield)		Agency and Agent Name	Ctop Year		Policy Number	ther
033) Crop: Corn (0041) County: Laterte (039) Unit: 0001-0051 EU YC: Opt Out?: N Plan: RP (02) Practices: NON RR (003) Share: 11.1% Type: GSG (016) Aduction Acres Yield Desc. (Ad). Yield)	ERIC WILES (5004)	CORNER POST CKOP INSURANCE (203084-00) ERIC WILES (5004)	2020	20	20-987-1018041	8041
Unit: 0001-0061 EU YC - Opt Out? - N Plan: RP (02) Practice: NON IRR (003) Share: 11,1% Type: GSG (016) oduction Acres Yrield Desc. (Adj. Yield) Year Total Production	Crop: Con (0041)		County: Labette (099)	Crop	Crop: Grain Sorghum (00b1	(1:0001) minut
Practice: NON IRR (J003) Share: 11.1% Type: GSG (U16) Aduction Acres Yield Desc. (Ad). Yield Year Total Production	Unit: 0001.0004 EU	YC-optout? N	Plant: RF (02)	Unit: 0001-0001 EL	2	YC- ON OUT -N
Total Production Acres Yield Desc. (Ad). Year Total Production	Practice: NON IRR (003)	Share: 11.1%	Type: NTS (997)	Practice: NON II	R (003)	Share: 11.1%
	Acres Yield	Desc. (Ad). Yield)	Year Total Production	Acres	Yield	Desc. (Adj. Yield)
					0.69	T
			14,74	92	55.0	×
20:4 0.0	0.06 0.0		2014 2014	0.0	0.0	2
2015 0.0 0.0 90/0 1 2015 0.0	0.05 0.0	1	2015 7,857.0	127.4	0.83	A
2016 0.0 0.0 80.0 + 2016 0.0	0.0 30.0	1	2016 17,316.0	2	123.0	Ø
2017 17,114.0 121.4 141.0 A 2017 22,969.0	151.1 152.0	A.	2017 0.0	0.0	00	2
2018 138430 14219 9210 A 2018 01	00 00	7	2018 0.0	0.0	0.0	2
2019 0.0 0.0 Z Z019 0.0	0.0 0.0	7	2019 0.0	0.0	0/0	2
Prior Yield: 10/ 0/Yield Total: 420.0 # Trees / Vines:	Prior Yield: 108.0 Y	108.0 Vield Total: 422.0	# Trees / Vines:	Prior Yield	NO DE/	/30 Yield Total: 3140
T-Yield Map Area / Area Prei, Yield: 105.0 T-Yield Map Area / Area Prei, Class: - P. D-Area / Area / Area D-Area Prei, 105.0 Class: - P. D-Area / Area Prei, 105.0 Class: - P.	Pret: Yield: N/A A	N/A Avg. Yield: 108.0	T-Yield Map Area / Area Class.: - /-	Prel, Yield;	NIA AV	73 C Ann Vield: 79.0
		1000	Province of Manual Street, Str	Contra Linea.		
Processor # / Name: T-Yield: 90.0 App. Yield Info: Processor # / Name: T-Yield: Adi Yield: 0.0	4	0.0 App. Yield Into:	Processos #/ Name:	T-Yield: Adi. Yield:	0.0	0.0 App. Yield Into:
view Regureury Yield Indicator: Dinspect inv Liningston, Alten Livingston Rev Trust Person(s)	view Requir	feld Indicator: gger Parmers LLC	Inspection Required? Theid Review Required? Yield Indicator: Person(s) Sharing: Kenneth March Jeny Lingston Trigger Partners LLC	Field Review Required? Yield Indicator: March Jesty Liningston, Trigger Partners	equired? Yie ingston. Trig	eld Indicator; der Partners LLC
Comments / Other / Other Characteristics: Comments / Other / Other Characteristics	racteristics:		Comments / Other / Other Characteristics	r Characteristics:		
Legal Desc.** FSA Farm / Tract / Field # Farm Name Legal Desc.** FSA (024) 0315-017E 5377 / 6655 / a E&W Lawson (013) 0315-017E FSA	FSA Farm / Tract / Field # 5377 / 2731 / .	Farm Name Bender	Legal Des C.**	FSA Farm (Tract / Field # 5377 / 6696 / -	# Pleigt #	Farm Name E&WLawson
Legend: *Adoitimat Exist ••• Legan Description = Section. Township, Range & Other Land Identifiers (e.g. Spansh Land grants, mates & bounds. etc.) ••• Adjustment Option Applied C.e. Claim Record	es à bounds étc.)					

CROP INSURANCE HISTORY

See Last Page of the APH Database Form for Required Statements.



APH Database Form

16011 College Bivd. Suite 210 Lenexa, KS 68219 Phone (800) 365-270

Other than the network Constant has network Constan			Insure	ed's Name				Agenc	y and Agent	Name	1	Crop Year		Policy Number	umber	
Construction Construction<			TOT N	artnors LLC			CORN	ER POST C	C WILES (50)	NCE (205084-00) 24)		2020		20-987-10	018041	
Image: constraint of the	ounty: Laber		Crop:	Grain Sorghu	m (0051)	County	Dotte	Crop:	Soybeans (008	(4)	County			Crop: Soyboar	ns (0081)	
Pretriction Statutes In Construction Statutes In Construction Statutes In Construction Pretriction Pretriction<	tam: RP (02)	1	Unit: 00c1-00	Od EU	YC - OH OH2+ H	Plate R	2)	Unit: 0001-00	007 EU		Plan: F		Unit: 0001-00	OT EU	YO LON ON	Ned
other Year Year <t< th=""><th>ype: NTS (99</th><th></th><th>Practice: NON</th><th>N 1RR (003)</th><th>Share: 11 198</th><th>Type: /</th><th>(166)</th><th>Practice: FA</th><th>C NRR (043)</th><th>Share: 11.5%</th><th>-</th><th></th><th>Practice: NF</th><th>AC-NIRR (053)</th><th>Share</th><th>11.1%</th></t<>	ype: NTS (99		Practice: NON	N 1RR (003)	Share: 11 198	Type: /	(166)	Practice: FA	C NRR (043)	Share: 11.5%	-		Practice: NF	AC-NIRR (053)	Share	11.1%
Prime Dots 1600 1600 1600 1700 2000 <t< th=""><th>Yeat Total</th><th>oduction</th><th>Actes</th><th>Yield</th><th>Desc. (Adj. Yield)</th><th>Year</th><th>al Production</th><th>Acres</th><th>Yield</th><th>Desc. (Ad). Yield)</th><th>Year</th><th>oduction</th><th></th><th>Yield</th><th>Desc. (Adj. Y</th><th>eld)</th></t<>	Yeat Total	oduction	Actes	Yield	Desc. (Adj. Yield)	Year	al Production	Acres	Yield	Desc. (Ad). Yield)	Year	oduction		Yield	Desc. (Adj. Y	eld)
1 0						2001	1 603 0	140.0	110	A	1997	8,347.0		34.0	Y.	
0 0						2002	685.0		8.0	YA (9.0)	1999	0,722.0		14.0	*	1
0 0.0 0.00 0.01 0.00 0.01 0.00 0.0	012	0.0		69.0		2003	619.0		0.6	A	1999	3,388.0		13,0	×	
00 00 000	013	0'0		69.0		2004	1,535,0	70.0	22.0	A	2002	2,658.0		0'81	A	
15360 151 1000 2011 2000 2000 2000 2000 2000 2000 2000 7750 200 40 41 00 00 2 2011 2000 2000 2000 2000 2000 4 4 00 00 2 2011 2000 2000 2000 2000 4 4 00 00 2 2011 2000 2000 2000 2000 4 4 1	074	0:0		69.0		6002	5.576.0	262,3	21.0	4	2003	302.0	24-	60	YA (120)	
00 00 00 0 213 3114.0 115.0 217.0 223.0 223.0 200 A 00 0 0 0 2 301 237.0 263 300 4 0.0 0 0 2 301 231.1 301 231.1 301 233.0 4 4 0.0 0 0 2 301 231.1 301 231.1 301 233.0 300 4 4 0.0 0 0 2 301 231.1 211.4 201 4	015	15,348,0	1	102.0		14.02	432.0		2.0	YA (9.0)	2005	2,963.0		011	YA (120)	
Dip Dip <thdip< th=""> <thdip< th=""> <thdip< th=""></thdip<></thdip<></thdip<>	016	0,0		0.0		2015	3,174,0	116,0	27.0	a	2008	4,237.0		20.0	×	
00 301 00 201 400 321 401 421 300 402 300 402 300 402 300 402 300 402 300 402 300 402 300 402 300 402 300 402 300 402 300 402 300 400	110	00		0/0	I	2016	3-460,0		280	A	2010	2,782.0		20:0	YA (11 0)	1
0.0 3.01 0.01 2.01 3.01.0	018	0.0		0/0		2017	4,699,0	140.9	33.0	A	2012	7,072.0		27.0	*	1
Prior Videt Total	019	0.0		0.0		2018	3311.0	127.4	27.0	A	2014	8,605,0		33.0	12	
Triving	frees / Vines		Prior Vield:	780				Prior Yield	20.01			/ Vines:	Prior Yieldt	20.0	Yield Total:	187.0
TO App. Yield: To App. Yield	rield Map A		Prel. Yield:	THIA.			p Area / Area	Prel. Yield:	NIASA			ap Area / Area	Prel. Yield:	AUA #	Avg. Yield:	19.0
DID DID Adji Yrleti: 200 Reguled 2YReld Indicator: Inspection Regulero? Inspecine Regulero? Inspecine Regulero?	ocessor # /]	-	Rate Vield: T-Vield:	69.0			#/ Name:	Rate Yield: T-Yield:	20 C A	nfo:		c # / Name:	Rate Yield: T-Vield:	23.04	App. Yield: App. Yield Info:	8
Required?/Yeld Indicator: Import Im			Adj. Yield:	0.0				Adj. Yield:	20.0				Adj. Yield:	20.0		
inigation. Trigger Patricers LLC Personis) Sharing: Kenneth March, Jerry Lungston, Trigger Patricers LLC Personis) Sharing: Kenneth March, Jerry Lungsdon, Trigger Tatrices. Comments / Other / Initial # Comments / Other / Other / Other / Other / Other / Other / Initial # Comments / Other / Oth	Irrepution F	hequired?	C Field Revi	tew Required?	Yield Indicator:	derit -	ection Required?	D Fletd Revi	ew Required?	field Indicator:	D Irsp	ection Required?	T Field Revi	ew Required?	Yield Indicator:	
Comments / Other / India Comments / Other / Other / Other / India If / Field # Legal Desc.** F&A Farm / Tradt / Field # Farm / Tradt / Field # If / India Legal Desc.** F&A Farm / Tradt / Field # Legal Desc.** If / India Legal Desc.** F&A Farm / Tradt / Field # India If / India India India India If / India India India India If / India E&M Lawson India India If / India E&M Lawson India India	rson(s) Sha	ring: Kenne	th March, Jen	y Livingston,	Trigger Pathers LLC	Person	(s) Sharing: Kenne	th Morch, Jen	ry Livingston, Tr	oper Partners LLC	Person	(s) Sharing: Kenne	eth March, Jen	y Ewingston. To	rigger Partners L	9
FEA Farm / Tract / Field # Legal Desc.** ESA Farm / Tract / Field # Legal Desc.** FSA Farm / Tract / Field # 6377 / 2737 / 0237 / 2737 / 0235 077E EAM Lawson U230 0355 077E EAM Lawson 6377 / 5737 / 0237 / 5737 / 0235 077E EAM Lawson 0230 0355 077E EAM Lawson 6377 / 6885 / EAM Lawson 0230 0355 077E EAM Lawson 0230 0355 077E EAT / 10085 / 601 * Feeton Townstrip, Range & Other Land Identifiers (e.g. Spanish Land grants, meles & bounds, etc.) EAM Lawson 0230 0355 077E EAM Lawson	mments / O	ther / Other	Characterist	ics:		Comm	ents / Other / Other	Characterist	1cs:		Comme	ints / Other / Other	Characterist	ics;		
gend: "Adational Exst "Legal Description = Section Township, Range & Other Land Jdenifiers le g Spanish Land grants, meles & bounds, etc.l ""Adjustment Option Applied	Legat De (013) 0315	-017E	FSA Farm / 5377 /	17act / Fleid		3.0	an date of the	FSA Farm / Barry	/ 6895 / Field #	Farm Name E&WLawson	3 ²	n) 0315.017E	FSA Farm	(6695 / field #		son
	gend: "Ada	tional Exst pai Description	on = Section I ton Applied	Township, Rar	nge & Other Land Identit	sta le d	Spanish Land grants	meles à bou	irds, etc.)							

CROP INSURANCE HISTORY

See Last Page of the APH Dutabase Form for Required Statements

APH Database Form

16011 College Elvc: Suite 210 Lenexa: KS 86219 -Phone (eU0) 356-2767 Fax (666) 306-3030

(099). Unit: (957.0 957.0 95.0 95.0 90.0			Insul	Insured's Name				Agenc	y and Agent	Name		Crop Year		Policy Number	imber
Image: Sec: Constraint (Sec) County Linder (SE) <			TDL	Partners LLC			CORNE	ER POST C	C WILES (50	ANCE (205084-00) 04)		2020		20-987-10	118041
Image: Inclusion: On the	County	r: Labette (099)	Crop	4 Soybeans (006	1)	County:	Labelle	Crop:	Solybeans (00	81)	County	rt Labette (039)		Crop: Soybear	2
Practice: Control (rel is a line) Control (rel is a line) Description Descrip Descrip Descript	Plan: R	3P (02)	Unit: 0001-0	002 EU	- Opt Out 2- N	Plant: R0	(2)	Jnit: 0001-00	102 EU	1.14	Plan: R		Unit: 3031-00	003 EU	
diate Case Visit Desc. (Aq. Yisit) Val Desc. (Aq. Yisit) Desc. (Aq	Type: 1	NTS (997)	Practice: FA	IC NIRR (043)	2	Type: N	(267)	Practice: NF/	AC-NIRR (053)	Share: 11.1%	-		Practice: FA	C NIRF (043)	Share: 11 1
effect 100 A 100 100 0.0 <th>Year</th> <th>Total Productio</th> <th></th> <th>Yield</th> <th></th> <th>Year</th> <th>Total Production</th> <th>Acres</th> <th>Yield</th> <th>Desc. (Adj. Yield)</th> <th>Year</th> <th>Total Production</th> <th>Acres</th> <th>Yield</th> <th>Desc. (Adj. Yield)</th>	Year	Total Productio		Yield		Year	Total Production	Acres	Yield	Desc. (Adj. Yield)	Year	Total Production	Acres	Yield	Desc. (Adj. Yield)
0 0	2005	857			A	1997	1,583,0	45.6	35.0	Å	2001	270.0	ľ	0.6	Å
666 690 8 706 717 700 700	2003				A	ZOOZ	864,0	455	19.0	×	2002	650.0		11.0	A
00 00 20 200 200 5 200 5 200 201 200 201 200 201 200 201 200 201 200 201 200 201 200 201 200 201	2009	0			A.	2004	1,743,0	45.8	39.0	A	2003	0.910	1	4.0	(0:6) MA
(1) (2) <td>1100</td> <td></td> <td></td> <td></td> <td>2</td> <td>2005</td> <td>2,252.0</td> <td>45.8</td> <td>49.0</td> <td>×</td> <td>2004</td> <td>0.012.5</td> <td>60.5</td> <td>25.0</td> <td>X</td>	1100				2	2005	2,252.0	45.8	49.0	×	2004	0.012.5	60.5	25.0	X
00 00 00 2 2010 1,1440 560 3,011 3,06 3,61 4,42 1 0 0 2 201 1,440 560 3,61 3,60	2012				Y	2006	925.0	45,8	20.02	*	2006	129.0		40	YA (9'0)
(10) (20) (11) (20) (11) (20) (11) (20) (14) (20) <th< td=""><td>2013</td><td></td><td></td><td></td><td>2</td><td>2010</td><td>1,744.0</td><td>0.92</td><td>14:0</td><td>A</td><td>2009</td><td>3,041.0</td><td>1</td><td>34.0</td><td>A</td></th<>	2013				2	2010	1,744.0	0.92	14:0	A	2009	3,041.0	1	34.0	A
01 00 2 3013 11410 580 A 1 01 010 2014 2015 2015 2015 2015 2016 201 2010 2010 2010 2010 2010 2010 2010 2010 2010 2010 2010 2010 2010 2010 2010 2010 2010<	2016	121			A	1102	282 0	45.8	6.0	YA(110)	2012	1,442.0	9.06	16.0	¥
(b) (b) (b) (b) (c) (c) <td>2017</td> <td></td> <td></td> <td></td> <td>4</td> <td>2013</td> <td>1,1440</td> <td>45.8</td> <td>25.0</td> <td>W</td> <td>2016</td> <td></td> <td></td> <td>38.0</td> <td>A</td>	2017				4	2013	1,1440	45.8	25.0	W	2016			38.0	A
iiiiiiiiiiiiiiiiiiiiiiiiiiiiiiiiiiii	201B				A.	2014	1,026.0	45,8	22.0	X	2018	197	Nex.	22.0	A
File Vent 2-01 (Neutrino) Prior Vent: 2-01 (Neutrino) Prior Priori Prior	2019				T.	1102	1,690.0	45.8	37.0	Y	2019	0.0		0.0	7
Price XVIAINA Price YVIAINA	#Tree	s / Vines:	1		1440	# Trees	(nes:	Prior Yield:	29.0				Prior Yield:	0.8t	
Extent Vield: 20(App. Yield: 20(App	T-Yield	d Map Area / Area			24.0		ap Area / Area	Prel, Yield:	NIN			ap Area / Area	Prel. Yield:	NIA.	
Adv Tradit Total Revee Adj Yeads 23 0 Adj Yeads Yeads <thyeads< th=""> <thyeads< th=""> <thyeads< th=""></thyeads<></thyeads<></thyeads<>	Class.	sor # / Name:	Rate Yield: T-Yield:	2401	24.0		c#/Name:	Rate Yield: T-Yield:	23.0	into:		r #/ Name:	Rate Yield: T-Yield:	20.01	
In Field Revee, Required Inspection Inspection Required Inspection Required Inspection Required Inspection Required Inspection Required Inspection Required Researds Sharing: Kommit Match. Bit Revee, Required Teple Revee, Required Reveel (Sharing: Kommit Match.) Reveel (Sharing: Kommit Match.) Reveel (Sharing: Reveel (Sharing: Kommit Match.) Reveel (Sharing: Reveel (Sharing: Kommit Match.) Reveel (Sharing: Kommit Match.)<			Acti Vialet					Adi. Yinid.	0.60				Adl. Yield:	19.0	
Characteristics: Comments / Other / Othe	Person	pection Required?	D Field Ren	view Required?		Person	scion Required? s) Sharing: Kennet	Theid Retvin	ew Required?	Yield Indicator:	Person	ection Required?	CI Field Revi	ww.Required?	Yield Indicator:
r Characteristics: Comments / Other /															
Fan Kraat Field # Farm Name Legal Desc. ¹¹ Fa Farm Name Legal Desc. ¹¹ Fan Name Legal Desc. ¹¹ Far Kraat Field # Farm Name Baris Baris (2006, 1206, 11) and 10 a	Comm	hents / Other / Oth	er Characteris	stics:		Comme	nts / Other / Other	Characterist	tics:		Comm	ents / Other / Other	Characterist	tics;	
bon - Section, Township, Rangé & Otter Land Identifiers (e & Spanien Land grants. males & bounds, etc.).	20	egal Desc	F3A Farm 5376	si Szasti Field #		20	gal Desc	5316.1 5316.1	Tract / Field #		(of t	ogal Desc.*** 02) 0335.017E	FSA Faim / 5376	/ S295 /	
bon - Section, Townshp, Rangé & Other Land Identifiers (e.g. Spanieri Land grante. males & bounds, etc.). picon Applied d															
	Legen	d: "Acctional Exe •• Legal Descri ••• Actustment (C = Claim Reco	st pbon - Section Option Applied ord	Towrathp, Ran	nge & Other Land laont/le	ors (e.g. s	panien Land grants	males & bou	andia: ato)						The second

CROP INSURANCE HISTORY

APH Database Form

19011 Cellege Bivd Suite 210 Lerrexa, KS 66219 Phone (800) 365-2767

		Insur	Insured's Name				Agenc	y and Agent	Agency and Agent Name		Crop Year		Policy Number	mber
		TOLF	LDL Partners LLC			CORN	ER POST C	T CROP INSURANC ERIC WILES (5004)	ANCE (205084-00)		2020		20-987-1018041	18041
County: Labena (09)	(660)	Crop:	Crop: Scybcons (0081	315	County: La	: Labette (099)	Crop:	: Sloybcarie (008	81)	Countyr	- Labotto (099)		Crop: Soybean	m (0031)
(02)		Unit: 0001 0003 EU	103 EU	YC+ Opt Out? - N	Plan: RP (0	31	Unit: 0001-0004 EU	004 EU	YG - Cpt Out? - N.	Plan: RP (02)	(02)	Unit: 0001-0004 EL	04 EU	YC - Opt Out >- N
Type: NTS (997) Year Total Production	Puction	Acres	Practice: NFAC-WIRR (063) Acres Yield	Share: 111% Desc. (Ad). Yield)	Type.	(997) al Production	Practice: FAC NIRR (043) Acres Vield	C NRR (043) Vield	Share: 11 1% Desc. (Ad), Yield)	Type: /	Type: NTS (997) Year Total Production	Practice: NF Acres	Practice: NFAC-NIRR (053) Acres Yield	Share: 11 1% Desc. (Adj. Yield)
1.0														
2003	2740	808	50	YA (32.0)	1996	3,560.0	158.7	22.0	4	1993	0.0		28.0	A
2004	963.0	30.2	32.0	V.	2006	2,4/5.0	151.9	16.0	A	1997	4,670,0	4.891	20.0	A
3005	655.0	9.06	47	YA (12.0)	2009	61.0	152.2	0.0	VA (9.0)	1998	2,689.0	/ 851.	12.0	A
2006	314.0	80.5	6.0	YA (12:0)	2013	0.0	0.0	0.0	4	1999	2,786.0.		180	4
2002	528.0	30.2	D/24	A	2014	0.0	0.0	0.0	2	2004	4,802.0	145.8	33.0	A
2010 2	2,387,0	906	26.0	A	2016.	0.0	0.0	0.0	Z	2000	3,198.0	101 9	21.0	A
2011	516.0	2.06	0.8	YA (11.0)	2016	4,031.0	1511	27.0	4	2007	3,165.0	6 151	21.0	A
2013	1,692,6	9.06	0.61	A.	2017	0.0	0.0	0.0	R	2010	866.0	152.2	60	YA (110)
2014 2	2,517,0	906	0.92	4	2018	3,418.0	1121	23.0	a	1102	2,458.0	152.3	16.0	*
2017 3	3.005.0	30.6	33.0	A	2015	0.0	0.0	0.0	24	2012.	2,618.0	152.2	17.0	A
# Trees / Vines:	-	Prior Yield:	20.01	20 0 Vield Total: 178.0	178.0 # Trees / Vines:	/ Vines:	Prior Yield:	19.01	Vield Total: 88.0		# Trees / Vines:	Prior Yield:	210/	21.0 Yield Total: 207
T-Yield Map Area / Area		Prel, Yield:	TUIN A	N/A Avg. Yield: 18.0	T-Yield	sp Area / Area	Prol. Yield:	NIE	M/A Avg. Yield: 18.0		T-Yield Map Area / Area	Prei, Yield:	ANA A	NUA Avg. Vield: 21.0
Class,: -/- Processor # / Name:		Rate Vield: T-Vield:	180	18.0 App. Yield: 20.0 23.0 App. Yield Info:	Class.: -1-	-1- sor#/Namo:	Rate Yield: T-Vield:	180	18.0 App, Yield: 19.0 20.0 App, Yield Into:		Class. // Processor #/ Name:	Rate Yield: T.Yield:	210 4	21.0 App. Yield: 21 23.0 App. Yield Info:
		Adi. Yield.	200				Adi. Yield:	19.0				Adj. Yield:	210	
C Inspection Required?		Teld Rev	www.Required	D Field Review Required? Yield Indicator:	D Instra	edian Regulated?	Elett Rev	ew Required?	Yield Indicator:	D trap	It spector Required ³	D Field Rev	Champed wa	C Field Revew Required? Yield Indicator:
Person(s) Sharing: Kenneth Merch, Jerry Liningston, Tagger Partners LLC	Kennettr	Merch, Jen	or Livingston, Tr	ngger Partners LLC	Person	Person(s) Sharing: Kenneth March, Jerry Livingston, Fagger Partners L	th March, Jer	ry Livingston, T	Trigger Partners LLC	Person	Person(s) Sharing: Kerneth March. Jeny Livingston,	th March, Jen	y Livingstan, Tr	Trigger Partners LLC
Comments / Other / Other Characteristics:) Other C	Sharacteris	1521		Comments	nts / Other / Other Characteristics	Characteris	tics:		Comme	Comments / Other / Other Characteristics:	Characterist	ICSE	
Legal Desc.*** (002) 0325:047E		FSA Farm 1 5376	FSA Farm / Tract / Field # 5376 / 5295 /	Farm Name Bell ESM	10.	Legal Desc (013) 0315-017E	FSA Farm	FSA Farm / Tract / Field # 5377 / 2737 / .	Bardoi	35	Legal Desc.*** (013).0315.017E	. FSA Farm 1 5377	FSA Farm I Tract / Fiold # 5377 / 2737 / -	Farm Name Bender
									11					
Legend: "Additional Fust " Legel Descriptio " Adjustment Opt C = Claim Record	a Eust Description Perconti	n = Section on Applied	Township, Ran	Additional Exist •• Legal Description = Section. Township, Range & Other Land Identifiers (e.g. Spanish Land grants, therea & bounds, etc.) ••• Adjustment: Option Appried C = Claim Record	s B a) sua	speriish Land grants	, theres & bon	unds, etc.)						
765APH (Rev. 02-2018)	2018)			ŵ	See Latt Page	age of the APH Database Form for Required Statements.	sbase Form f	or Required Stu	atements					Page 5 of 9

CROP INSURANCE HISTORY

APH Database Form

16011 College Bivd, Suite 210 Lerexa, KS 66219 Phone (300) 366-2757 Fax (885) 305-3036

		Insul	Insured's Name			Agency and Agency and Agent Name	Agenc	ty and Agent	Name		Crop Year		Policy Number	umber
		TDLF	artners LLC			CORN	ER POST C	IC WILES (50	CORNER POST CROP INSURANCE (205084-00) ERIC WILES (5004)		2020		20-987-1018041	018041
County: Montgomeny	itgomeny (125)	Crop	Cropt Coin (0041)		County: W	: Montgomery (125)	Crop:	Ctop: Com (0041)		County	gomery (125)		Crop: Grain Sorghum	sorghum (0051)
Plant RP (02)		Unit: 0001-0001 EU	DO1 EU		Plant RP		Unit: 0001-0002 EU	002 EU	VC-Opt Out?- N	Plant RP (02)		Unit: 0001-0001 EU	COT EU	YC - Opt Out? - N
		à	MIRR (003)	8	Type: C	100	Practice: NON IRR (003)	ON IRR (003)	Share: 111%	_		Practice: NON IRR (003	ON IRE (003)	Share: 11 1%
Year Tota	Total Production	Acres	Yield	Desc. (Adj. Yield)	Year	Year Total Production	Acres	Yield	Desc. (Adj. Yield)	Year	Total Production	Acres	Teld	Desc. (Ag). Tied)
											00	10	A 44	W
										1107				
										2012			0/10	
										2013			0.76	
2014	0.0	0.0	63.0	12						2014	213140	312.1	124.0	
2015	0.0	0.0	83.0	14	2016	0.0	0.0	0.08	O	2015		0.0	0.0	
2015	25,949,0	1721	151.0	N.	2016	0.0	0.0	0.08	0	2016			0.0	
2012	0.Q	0.0	0.0	*	2017	0.0	0.0	0.06	o	2011			0.0	1
2018	16,102,0	1721	94.0	A.	2018	5,505.0	642	0.98	N.	2018			0.0	Z
2019	00	0.0	0.0	2	2019	0.0	0.0	00	2	2019	0.0	CO	0.0	2
# Trees / Vines:	145	Prior Yield:	10101	101 0 Yield Total: 411.0			Prior Yield:	0.60	09 0 Yield Total: 356 0			Prior Yield:	0.47	71.0 Yield Total: 260.0
T-Yield Map Area / Area	1.0	Prel. Yield:	NHA A	103.0	T-Vield	top Area / Area	Prel. Yield:	NIG			Ap Area / Area	Prel, Yield:	NIA	
Processor # / Name:	/ Name:	Rate Yield: T-Yield:	103.0 A	103 0 App. Yield: 103 0 92 0 App. Yield Info:	Processo	or # / Name:	Rate Yield: T-Yield:	90.06	89.0 App. Yield: 89.0 90.0 App. Yield Info:		or #/ Name:	Rate Yield: T-Yield:	52.01	66 0 App. Yield; 66 0 52 0 App. Yield Info:
		Adi Viste	00				Adi Viald'	00				Adl. Vield-	0.0	
Thenoretine Daminod?	Devisedy	T Field Day	D Earld Decision Decision of Vield Indicator	field Indicator:	T inevert	on Recurred?	T Clarke Rave	Chan mad way	Titler Review Reminents Yield Indicator:	11 Inst	tection Reduced?	LI Fipiri Row	tow Receipter	C Field Review Retriterol Yield Indicator:
Person(s) S	haring: Kenne	th March, Jer	rev Livingston, Tr.	rc.	Person(s)	(s) Sharing: Kerne	th March, Jen	TV Livingston, T	on recourse of a rock warm when any providence of the second strainers LLC.	Person	Person(s) Sharing: Kenneth March, Jerry Livingston, 1ngger Partners LLC	wh March, Jen	ry Lyngston, 1	ngger Partners ULC
Comments	Comments / Other / Other Characteristics:	r Characteris	tics:		Comme	Comments / Other / Other Characteristics	Characteris	tics:		Comm	Comments / Other / Other Characteristics:	Characteris	tics:	
Legal I OTB) 03	Legal Desc."	FSA Farm 5377	FSA Farm / Tract / Field # 5377 / 2735 /-	Faim Name Shoamaker NS	1.6	(MY7) 031S-017E	PSA Farm	FSA Farm' fract / Fred # 6377 / 2736 /	Farm Name Lamb	1 ¢	(016) 0315.017E	FSA Farm	FSA Farm / Tract / Field #	Eatm Name Shostnaker NS
D D D D D D D D D D D D D D D D D D D	- Additional Exist - Legal Descriptio 	on = Section Minn Appleed	Township, Rang	*adaltional Exist •• Legal Description = Section, Township, Risinge & Other Land Identifiers (a.g. Spa ••• Adjustment Option Appleed C = Otem Record	the (a.g.	stameth Land grante, mores & bounds, eto)	motes & bo	unds, etc.)						
765APH (R	765APH (Rev. 02-2018)			- În	e Latt P	See Last Page of the APH Database Form for Regulad Statements	abase Form	or Required Sti	tements					Page 6 of 9

CROP INSURANCE HISTORY

See Last Page of the APH Database Form for Required Statements

APH Database Form

16011 College Blvd, Suite 210 Lenexe, KS 66219 Phone (800) 366 2767

	Crop Year Policy N	Policy Number
2020 20-987-1018		20-987-1018041
County: Montgomery (125) Crop: Soybears ()	(125)	Crop: Soybears (0081)
Unit: 0001-0001 EU	Unit: 0001-0001 EU	YC.
NTS (997) Practice: NEAC WIRR (053)		1
Year Total Production Acres Yield L	Acres	Yield Desc. (Adj. Yield)
1955 0.00 158.0 19.0	158.0	19.0 A
1996 1,961.0 51.0 32.0	61.0	320 A
1997 1,919.0 11.9 31.0	87.8	310 A
1993 3,165.0 245.0 13.0	245/0	13.0 A
1999 231.3 15.0	231.3	16:0 A
- 231.3	231.3	20 YA (130)
2001 236330 239.5 15.0	239/2	15.0 A
	167.8	
2011 1.309.0 172.5 8.0	172.5	80 YA (140)
2012 3,1160 172.1 18.0	172.1	18 D
# Trees / Vines: Prior Yield; 20.0 Yiel	20.0	20.0 Yield Total:
lap Area / Area Prei. Yield:	Prel. Yield:	N/A Avg. Yield:
Rate Yield:	Rate Yield:	19.0 App. Yield:
	T-Yield: Adi, Yield:	25.0 App. Yield Info:
		w Required? Yield Indicator:
2	Kenneth March, Jethy Lwingston, 1	Livingston, Ingger Partners L
Comments / Other / Other Characteristics:	Other Characteristics:	cs:
Legal Desc."* FSA Farm! Fract / Field # 019) 0315.017E 5377 / 2735 / .		fract / Field # Farm Name 2735 / - Shoarraker NS
Frocessor # / Name: T.Yfeld: Unspectan Required? U field Review Reg Person(s) Shating: Kenneth March, Jeth/ Living Comments / Other / Other Characteristics: Legal Desc.** FSA Farm / Yract / D19) 2315.017E 5377 / 2735 /	E T-Yreid: ed? U Field Review Re- Kenneth March, Jethy Living Other Characteristics: FSA Farm / Tract / FSA Farm / 12735/	(Living cs: 2735/

CROP INSURANCE HISTORY

APH Database Form

16011 Colega Blvd, Surte 210 Lenexa, KS 66219 Phone, (800) 366-2767

CDL Patricine LLC CDL Patricine LLC EGO NEE ROPANCE (2000-000-000-000-000-000-000-000-000-00	Unterentification Contract and match	OF Partner LG Comparison Constant of the partner constant of the part	1 1 1 1 1 1 1 1 1 1 1 1 1 1	051)			CORNE	AN AN AN		- Control					
Outcome Constrained <	montion Constrained <	manual (1) Control (1)	gameny (125) 97) Praduction Act 976.0 976.0 876.0 512.0 512.0 512.0					R POST CH	COP INSURA	NCE (205084-00)		2020	2(0-987-10	018041
Off Description Area Description Descrin Descrin <th>Image: market in the part of t</th> <th>Image: constraint of the state of</th> <th>Unit: 0001-0002 EU 97) Practice: FAC MIRR ((Production Acres 7160 976.0 81.0 878.0 84.0 512.0 64.2 512.0 64.2 512.0 64.2</th> <th>34</th> <th></th> <th>County:</th> <th>Montgomery (125)</th> <th>Crop:</th> <th>Soyboang (008</th> <th>10</th> <th>County</th> <th></th> <th>Cre</th> <th>:de</th> <th></th>	Image: market in the part of t	Image: constraint of the state of	Unit: 0001-0002 EU 97) Practice: FAC MIRR ((Production Acres 7160 976.0 81.0 878.0 84.0 512.0 64.2 512.0 64.2 512.0 64.2	34		County:	Montgomery (125)	Crop:	Soyboang (008	10	County		Cre	:de	
Predictor Fractions: First of Mark Desc. (ApJ, Yeal) Total Fraction: Areas Tradies: First of Mark Tradies: First of Mark Prediction Areas Yeal Desc. (ApJ, Yeal) Yeal Desc. (ApJ, Yeal) Yeal Prediction Areas Yeal Desc. (ApJ, Yeal) Yeal Prediction Areas Yeal Desc. (ApJ, Yeal) Yeal Yeal Prediction Areas Yeal Yeal Areas Areas Yeal <t< th=""><th>Protector: FALC FORME (CA) States: FALC FORME (CA) States: FALC FORME (CA) Protector: FALC FORME (CA) Prote</th><th>Transfer: FAC order (LOA) States: Virial Type MTS (B07) Transfer: FAC order (LOA) <t< th=""><th>Practice: FAC MIRR () 976.0 81.0 7440 878.0 84.0 84.0 52.2 0 84.2 51.2 0 84.2 51.2 0 51.2 10 10 10 10 10 10 10 10 10 10 10 10 10</th><th></th><th>C Opt Out? - M</th><th>Plan: RF</th><th>2)</th><th>Init: 0001-00</th><th>02 EU</th><th>VC- Options- N</th><th></th><th></th><th>Unit:</th><th></th><th></th></t<></th></t<>	Protector: FALC FORME (CA) States: FALC FORME (CA) States: FALC FORME (CA) Protector: FALC FORME (CA) Prote	Transfer: FAC order (LOA) States: Virial Type MTS (B07) Transfer: FAC order (LOA) Transfer: FAC order (LOA) <t< th=""><th>Practice: FAC MIRR () 976.0 81.0 7440 878.0 84.0 84.0 52.2 0 84.2 51.2 0 84.2 51.2 0 51.2 10 10 10 10 10 10 10 10 10 10 10 10 10</th><th></th><th>C Opt Out? - M</th><th>Plan: RF</th><th>2)</th><th>Init: 0001-00</th><th>02 EU</th><th>VC- Options- N</th><th></th><th></th><th>Unit:</th><th></th><th></th></t<>	Practice: FAC MIRR () 976.0 81.0 7440 878.0 84.0 84.0 52.2 0 84.2 51.2 0 84.2 51.2 0 51.2 10 10 10 10 10 10 10 10 10 10 10 10 10		C Opt Out? - M	Plan: RF	2)	Init: 0001-00	02 EU	VC- Options- N			Unit:		
Order for the mode (m) Acres Tread Desc., (Au), Tread Tread Desc., (Au), Tread Tread Desc., (Au), Tread	Operation Frant Total	Option Area Test Test Area Area Test Area <	Total Production Acres Yield 976/0 61/0 0.0 0/0 0.0 64/0 512/0 64/2 512/0 0.50 52/2 52/2		8	Type, N	(287)	ractice: NFA	(C-NIRR (053)	Share: 11.19			Practice:	1 1 1 1	Share:
970 0	910 010 100 <th>3190 010 100 0 100 200 000 0 <</th> <th>976/0 81.0 976/0 81.0 878/0 9.0 878/0 84/0 512/0 84/2 35/0 94/2</th> <th></th> <th></th> <th>Year</th> <th>Total Production</th> <th>Acres</th> <th>Yield</th> <th>Desc. (Ad), Yield)</th> <th>Year</th> <th>Total Production</th> <th>Acres</th> <th>Vield</th> <th>Desc, (Ad), Yield)</th>	3190 010 100 0 100 200 000 0 <	976/0 81.0 976/0 81.0 878/0 9.0 878/0 84/0 512/0 84/2 35/0 94/2			Year	Total Production	Acres	Yield	Desc. (Ad), Yield)	Year	Total Production	Acres	Vield	Desc, (Ad), Yield)
$ \begin{array}{ c c c c c c c c c c c c c c c c c c c$	(1) (1) <td>10 00<</td> <td>0.0 0.0 840 878.0 840 512.0 842 55.0 842</td> <td>160</td> <td>W.</td> <td>2005</td> <td>0,0</td> <td>0.0</td> <td>26.0</td> <td>T.</td> <td></td> <td></td> <td></td> <td></td> <td></td>	10 00<	0.0 0.0 840 878.0 840 512.0 842 55.0 842	160	W.	2005	0,0	0.0	26.0	T.					
8780 640 141 A 2001 100 0.0 <td>918 940 141 A 2004 0.00 0.00 0.00 A</td> <td>918 940 140 700<td>878.0 84.0 512.0 84.2 35.0 52.2</td><td>0.0</td><td>2</td><td>1002</td><td>816.0</td><td>64.7</td><td>13.0</td><td>YA.(14.0)</td><td></td><td></td><td></td><td></td><td></td></td>	918 940 141 A 2004 0.00 0.00 0.00 A	918 940 140 700 <td>878.0 84.0 512.0 84.2 35.0 52.2</td> <td>0.0</td> <td>2</td> <td>1002</td> <td>816.0</td> <td>64.7</td> <td>13.0</td> <td>YA.(14.0)</td> <td></td> <td></td> <td></td> <td></td> <td></td>	878.0 84.0 512.0 84.2 35.0 52.2	0.0	2	1002	816.0	64.7	13.0	YA.(14.0)					
5/20 6/4 6/0 1/10/0 2010 1/10/0 6/1 1/10/0 6/1 1/10/0 6/1 1/10/0 1/	5:20 612 500 7100 672 500 642 500 600 7 6 7 6 7 7 6 7 7 6 7 7 6 7	5:20 612 500 710 1300 622 200 0 1	512.0 64.2 35.0 52.2	140	A.	2008	00	0:0	0.0	N.					
300 322 10 VA (100) 2013 1000 0	336 632 10 V(100) 302 1033 013<	330 322 10 V1(10) 3213 1000 642 960 6 1 1 1 1200 643 990 A 2013 0.00 0.00 0.0 2 0 0 1	35.0 522	-	VA (10.0)	2010	1,304.0	64.2	20.00	4					
1/20260 64-3 130 A 2015 0.00 0.00 2 1 1 1 1 1/20260 64-2 310 A 2015 0.00 0.0 2 A 1	12030 643 910 A 2035 0.0 0.0 0.0 2 A A A 100 642 340 2 201 0.0 0.0 0.0 2 0 <	12030 643 910 A 2035 0.00 0.00 2 A	1040 V. 040 -		YA (10.0)	2012	1,033.0	04.2	10.01	A					
00 00 00 2 315 00 00 2 1<	0.0 0.0 <td>00 00 00 00 00 00 00 0<</td> <td>1.226.0 64.5</td> <td>19.0</td> <td>A</td> <td>2015</td> <td>0.0</td> <td>00</td> <td>0.0</td> <td>2</td> <td></td> <td></td> <td></td> <td></td> <td></td>	00 00 00 00 00 00 00 0<	1.226.0 64.5	19.0	A	2015	0.0	00	0.0	2					
31900 942 340 A 2017 0.0 0.0 0.0 0.0 2 A A A 10 00 0 0 0 0 2 A A A 10 00 10 0 2 0 A A A 10 00 2 0 0 2 0 A A 10 00 10 2 0 10 2 A A A 10 100 10 2 3 17 Aet A	3/100 642 340 A 2011 0.0	3.100 0.12 0.01 0.0	0.0	0.0	2	2016	0.0	0.0	D.0	2					
136.16 64.2 31.0 A 2016 0.0 0.0 0.0 0.0 2.0 0.0 2.0 0.0 0.0 2.0 0.0 2.0 0.0 2.0 0.0 0.0 2.0 0.0 0.0 2.0 0.0 0.0 2.0 0.0 0.0 2.0 0.0 0.0 2.0 0.0 2.0 0.0 2.0 0.0 2.0 0.0 0.0 2.0 0.0 2.0 0.0 2.0 0.0 0.0 2.0 0.0 0.0 2.0 0.0 0.0 2.0 0.0 0.0 2.0 0.0 0.0 2.0 0.0 0.0 2.0 0.0 0.0 2.0 0.0 0.0 2.0 0.0 0.0 2.0 0.0 2.0 0.0 2.0 0.0 2.0 0.0 2.0 0.0 2.0 2.0 2.0 2.0 2.0 2.0 2.0 2.0 2.0 2.0 2.0 2.0 2.0 <th2.0<< td=""><td>1960 642 310 A 2018 O D <thd< th=""> D <thd< td=""><td>19/00 642 310 A 2018 0.0<td>2,190.0 04.2</td><td>340</td><td>A</td><td>2017</td><td>0.0</td><td>0.0</td><td>0.0</td><td>Z</td><td></td><td></td><td></td><td></td><td></td></td></thd<></thd<></td></th2.0<<>	1960 642 310 A 2018 O D <thd< th=""> D <thd< td=""><td>19/00 642 310 A 2018 0.0<td>2,190.0 04.2</td><td>340</td><td>A</td><td>2017</td><td>0.0</td><td>0.0</td><td>0.0</td><td>Z</td><td></td><td></td><td></td><td></td><td></td></td></thd<></thd<>	19/00 642 310 A 2018 0.0 <td>2,190.0 04.2</td> <td>340</td> <td>A</td> <td>2017</td> <td>0.0</td> <td>0.0</td> <td>0.0</td> <td>Z</td> <td></td> <td></td> <td></td> <td></td> <td></td>	2,190.0 04.2	340	A	2017	0.0	0.0	0.0	Z					
D0 D0 D0 D0 D0 D0 D0 D1 Mail	Display Display <thdisplay< th=""> <thdisplay< th=""> <thdisplay< th=""></thdisplay<></thdisplay<></thdisplay<>	Diff	1,976.0 54.2	31.0	W	2018	00	00	0.0	Z				V	
Trice Yreid: Toror Yreid:<	Interview Total View Total Vi	Image: Verter Colored is the structures Dear Verter Colored is the structures Colored is the structures Dear Verter Colored is the structures Pairov Verter	0.0	00	2	2019	00	0.0	0.0	2					
Image: Comments / Other / And / Ang / Yield:	13.0 T.Yreidt Map Area / Area Prei, Yraid: 19.0 Tweid Map Area Prei, Yraid: App W 10.0 Classs: // Rate Yraid: 200 Classs: // App W 10.0 Processor # Name: Tyreid: 200 Classs: // App W 11.0 Processor # Name: Tyreid: 200 Classs: // App W 11.0 Processor # Name: Tyreid: 200 Classs: // App W 11.0 Processor # Name: Tyreid: 200 Classs: // App W 11.0 Processor # Name: Tyreid: 200 Comments / Other / Jenut App W 11.0 Comments / Other / Other / Jenut Legal Desc. Estime / Track / Flaid # App W 10.11 Class of the field # Legal Desc. FSA Farm / Track / Flaid # 10.11 Class of the field # Legal Desc. FSA Farm / Track / Flaid # 10.11 Class of the field # Legal Desc. FSA Farm / Track / Flaid # 10.11 Class of the field # Legal Desc. FSA Farm / Track / Flaid #	Bit O Twinding Name First Name Production Production Provided Name Provided Name Production Production Production Production Provided Name Production Production Provided Name Provided Name Provided Name Production Provided Name Provided Name </td <td>Prior Yield:</td> <td>190 Vield</td> <td></td> <td># Trees.</td> <td>2</td> <td>Prior Yield:</td> <td>20.0</td> <td></td> <td></td> <td>/ Vines:</td> <td>Prior Yield:</td> <td></td> <td>Yield Total:</td>	Prior Yield:	190 Vield		# Trees.	2	Prior Yield:	20.0			/ Vines:	Prior Yield:		Yield Total:
Top Overset: Rate Vield: 10 Overset: 10 Overset: 25 Overset: 10 Overset: Rate Vield: App Vield: Processor # /Name: T:Yrled: 25 Overset: 25 Overset	Operation Table Vield: Totol Apply Vield Induction Apply Vield Induces or # / Name: Apply Vield Processor # / Name: Anity Vield: 30 Apply Vield Induces or # / Name: Apply Vield Processor # / Name: Adj. Vield: 30 Apply Vield Induces or # / Name: Apply Vield Processor # / Name: Adj. Vield: 30 Apply Vield Induces or # / Name: Apply Vield Induces or # / Name: Apply Vield Processor # / Name: Adj. Vield: 30 Apply Vield Induces or # / Name: D Fleud Required? Yield Induces or # / Name: Apply Vield: Apply Vield: Processor # / Name: D fleud Required? Yield Induces or # / Name: D fleud Required? Yield Induces or # / Name: D fleud Required? Yield Required? Yield Induces or # / Name: Apply Vield: Leggial Desc.** FSA Farm / Track! Field # Farm Name: Leggial Desc.** FSA Farm / Track! Field # (D11) 0315 Christ Other / Track! Field # Leggial Desc.** FSA Farm / Track! Field # (D11) 0315 Christ Other / Field # Lengial Desc.** FSA Farm / Track! Field #	Operation Table Manuer Table Manuer Table Manuer Table Manuer Ma	Map Area / Area Prel. Yield:	VUA AVG. Y		T-Yield	-	Prol. Yield:	4114				Prel. Vield:		Avg. Yield:
Processor # / Name: T.Yked: 25.0 App. Yead mode: 25.0 App. Yead mode: 7.1 App. Yead mode: 7.4 Mdd: 7.	Processor # Name: TYteld: 35 0 App. Trend to the transmission App. Trend to the trend to the trend to the transmission App. Trend t	Processor # Name T-Metal 30 (App Netal mode) T-Metal T-Metal <tht-metal< th=""> T-Metal T-M</tht-metal<>	Rate Yield:	18.0 App. 1		14000	-	Rate Yield:	10.01	pp. Yield: 20		and the second se	Rate Yield:		App. Vield:
Inspection Required? Inspection Required? Inspection Required? Inspection Required? Yield Indicator: Person(s) Sharing: Kerneth March. Jerry Lumgston, Trigger Fartness LLC Reson(s) Sharing: Reson(s) Sharing: Comments / Other / Indicator: Legal Desc.** FSA Farm / Tract / Field # (p11), 0318, 017E S317/ / 2/38 / - Lamb Legal Desc.** FSA Farm / Tract / Field #	Image: Inspection Required? Image: NetWith Required? Image: Image: NetWith Required? Image: Image: NetWith Required? Image: NetWith Requiter NetWith Requ	Imspection Required? Field Review Regurined? Tell Review Regurined? Tell Review Regurined? Person(s) Sharing: Kerneth March, Jerry, Lungston, Trigger Perheis LLC Imspection Required? Tell Review Required? Comments / Other / Track / Field # Exemption FsA Farm / Track / Field # Loggal Desc.*** FSA Farm / Track / Field # Farm Name Loggal Desc.*** FSA Farm / Track / Field # (p11), 031s 017E FSA Farm / Track / Field # Farm Name Leggal Desc.*** FSA Farm / Track / Field #	T-Yield: Adi. Yield:	20 0 App.		Locess		T-Yield: Vdi, Yield:	8.92	pp. Herd mito: Filon	FIOCHS	SOL # / NOTE:	Adj. Yield:		white is a second second
Person(s) Sharing: Kerneth March, Jerry Lumgston, Trigger Partnels LLC Person(s) Sharing: Comments / Other / Other Characteristics: Comments / Other / Tract / Field # Legal Desc.** Legal Desc.** FSA Farm / Tract / Field # Farm Name Legal Desc.** (p11) 0318 017E S317 / 2738 / - Lamb	Purson(s) Sharing: Kometh March. Jerry Lumgston, Trgger Partners LLC Person(s) Sharing: Comments: Kometh March. Jerry Lumgston, Trgger Partners LLC Person(s) Sharing: Kometh March. Jerry Lumgston, Trgger Partners Comments: / Other / Farm / Tract / Field # Comments: / Other / Tract / Field # Legal Desc.** FBA Farm / Tract / Field # Farm Name Legal Desc.** FBA Farm / Tract / Field # Ip11) cd4s CuTE S377 / 2738 / Lumb Lamb Legal Desc.** FBA Farm / Tract / Field #	Person(s) Sharing: Kerneth March, Jeny Lungskon, Trgger Partvers LLC Person(s) Sharing: Comments / Other / Other / Diner Characteristics: Comments / Other / Other / Diner Characteristics: Legal Desc.** FSA Farm / Tract / Field # Farm Nime (p11), 0345 OTTE S377 / 9238 / Lumb Legal Desc.** FSA Farm / Tract / Field # (p11), 0345 OTTE S377 / 9238 / Lumb Legal Desc.** FSA Farm / Tract / Field #	Inscription Recurrent Field Review Recur	Weid Vield	T	C Insue		T Field Revie	W Required? Y	field Indicator:	D 1080	editon Required?	C Field Review	Required?	Yield Indicator:
Comments / Other / Ot	Comments / Other Characteristics: Comments / Other Characteristics: S1 / Field # Earn Name Legal Desc.** FSA Farm / Tract / Field # S1 / Larna Un1) C315 OT/E S377 / 2735 / Larna Legal Desc.** FSA Farm / Tract / Field #	Comments / Other / Ot	Person(s) Sharing: Kennetti Marci, Jeny Liwitgs	pation Tugget		Person(s) Sharing: Kennel	March. Jerry	r Livingston, Tr	igger Partnets LLC	Person	(s) Sharing:			
FSA Farm / Tract / Field # Farm Name Legial Desc.** FSA Farm / Tract / Field # Farm Name Legial Desc.** FSA Farm / Tract / Field # Lamb (p11):0318:077E S377.12738.1- Lamb	FSA Farm / Tract / Field # Farm Name Long Desc.** FSA Farm / Tract / Field # Legal Desc.** FSA Farm / Tract / Field # Lend 3377 / 2736 / Lunda (011); 0393 0375 / 2736 / 2010 / 2	FSA Faim / Tract / Field # Farm Name Legal Desc.** FSA Farm / Tract / Field # Lamb (011), 0315 0015 Field # Farm / Tract / Field # Lamb (011), 0315 0015 Field # Farm / Tract / Field # Lamb (011), 0315 0015 Field # Farm / Tract / Field # Lamb (011), 0315 0015 Field # Farm / Tract / Field # Lamb (011), 0315 0015 Field # Farm / Tract / Field # Lamb (011), 0315 0015 Field # Farm / Tract / Field # Lamb (011), 0315 0015 Field # Farm / Tract / Field # Lamb (011), 0315 0015 Field # Farm / Tract / Field # Lamb (011), 0315 0015 Field # Farm / Tract / Field # Lamb (011), 0315 0015 Field # Farm / Tract / Field # Farm / Tract / Field # Farm / Tract / Field # Lamb (011), 0315 0015 Field # Farm / Tract / Field # Farm / Field # Farm / Tract / Field # Farm / Field # Farm / Field # Farm / Tract / Field # Fa	Comments / Other / Other Characteristics:			Comme	its / Other / Other	characteristi	25		Comme	ints / Other / Other	Characteristics	à	
	oon = Section Township, Rango & Chrief Land Identifiers (e.g. Spanish Land grants metes & bounds, etc.). do	on = Section Township, Range & Chrief Land (dectrifiers (e g Spanish Land grants, metes & bounds, etc.) (dectrified		# 19 au	Farm Name Lamb	(D1)		FSA Farm / Sam /	2736 (- 2736 (-	Farm Name Lamb	4	sgal Desc.**	FSA Farm / Tr	act / Fields	
			Legend: "Additional Exest 	HD, Range B.C	Other Land Identifie	s (e \$ S	oamsh Land gram's	metes & bou	nds. etc.)						

See Last Page of the APH Datatase Form for Required Statements.





CROP INSURANCE HISTORY

APH Database Form

This is a confirmation of the actual production history reported for this crop year. This form is not to be used as a reporting form.

Policy Number	20-987-1018041
Grop Year	2020
Agency and Agent Name	CORNER POST CROP INSURANCE (205084-00) ERIC WILES (5004)
Insured's Name	LDL Partmers LLC

Viold Cup (YC) Note: "An insured is only required to sign the APH database when YC is elected to not apply to the APH database."

Collection of Information and Data (Privacy Act) Statement Agents, Loss Adjusters and Policyholders

Acts, and the regulations promulgated thereunder, to solicit the information requested on the documents established by RMA or by approved insurance providers (AiPs) that have been approved by the Federal Crup The following statements are made in accordance with the Privacy Act of 1974 (5 U.S. C. 552a). The Risk Management Agency (RMA) is authorized by the Federal Crop Insurance Act (7 U.S.C. 1501-1524) or other regulations, or RMA-approved procedures and the denial of program eligibility or benefits derived therefrom. Also, failure to provide true and correct information may result in civil suit or criminal prosecution and the foreign agencies, magistrate, administrative tribuna! AIPs contractors and poperators. Comprehensive Information Management System (CIMS), congressional offices, or entities under contract with RMA analysis, and ensure program integrity. Information provided herein may be furnished to other Federal. State, or local agencies, as required or permitted by taw, law enforcement agencies, courts or adjudicative However The information is necessary for AIPs and RMA to operate the Federal crop insurance program, determine program eligibility, conduct statistical For insurance agents, certain information may also be disclosed to the public to assist interested individuals in locating agents in a particular area. Disclosure of the information requested is voluntary. Howeve failure to correctly report the requested information may result in the rejection of this document by the AIP or RMA in accordance with the Standard Reinsurance Agreement between the AIP and FCIC, Federal For insurance agents, certain information may also be disclosed to the public to assist interested individuals in locating agents in a particular area. Insurance Corporation (FCIC) to deliver Federal crop insurance. assessment of penalties or pursuit of other remedies. bodies.

Non-Discrimination Statement

family/parental status, income derived from a public assistance program, political beliefs, or reprisal or retaliation for prior civil rights activity, in any program or activity conducted or funded by USDA (not all bases In accordance with Federal law and U.S. Department of Apriculture (USDA) civil rights regulations and policies, the USDA, its Agencies, offices, and employees, and institutions participating in or administering mental status. USDA programs are prohibited from discriminating on the basis of race, color, national origin, religion, sex, gender identity (including gender expression), sexual orientation, disability, age. apply to all programs)

To File a Program Complaint - If you wish to file a Civil Rights program complaint of discrimination, complete the USDA Program Discrimination Complaint Form, found online at https://www.ascr.usda.gov/ad-3027 completed complaint form or letter by mail to the U.S. Department of Agriculture, Office of the Assistant Societary for Civil Rights, 1400 independence Avenue, S.W., Washington, D.C. 20250-9410 or email at usda-program-discrimination-complaint-form, or at any USDA office, or call (866) 632-9982 to request the form. You may also write a letter containing all of the information requested in the form. Send your program.ntake@usda.gov

program information may be made available in languages other than English. Persons with disabilities, who wish to file a program compliant, please see information above on how to contact the Department by mail Persons with Disabilities - Persons with disabilities who require alternative means of communication for program information (e.g., Braille, large print, audiotape, American Sign Language, etc.) should contact the responsible State or local Agency that administers the program or USDA's TARGET Center at (202) 720-2600 (voice and TTY) or contact USDA through the Federal Relay Service at (800) 877-3339. Additionally directly or by email

Producers Ag Insurance Group Privacy Notice

parties such as consumer reporting agency. To serve our Customers and to service our outsiness our employees have access to Customers personal information in the course of doing their jobs and we may share Unided States Department of Agriculture, with your insurance agent and other insurance companies or with banks where a written permission to transfer such information has been granted by the policyholder. We The Producers Ag insurance Group (ProAg Group) is committed to respecting the individual privacy of our policyholders and their significant beneficial interest owners (Customers). We collect nonpublic personal may also share non-public personal information with affiliates and with non-affiliated third parties as permitted by law. The ProAg Group will not sell or share your personal information with anyone for purposes disclose non-public personal information about the Customers to affiliates within the ProAq Group or with non affiliated third parties with whom we have a contractual relationship such as agencies within the information about Customers from information we receive from them such as information provided on applications or other forms, which may include name, address and social security numbers and iron third unrelated to our business functions without our offening to the Customer the apportunity to 'opl-out' or 'opl-in' as required by 'aw 5

Certification Statement

certify that to the best of my knowledge and beliefall of the information on this form is correct. Laiso understand that failure to report completely and accurately may result in sanctions under my policy, including but not limited to voldance of the policy, and in criminal or civil penalties (18 U.S.C. §1006 and §1014, 7 U.S.C. §1506) 31 U.S.C. §3729, §3730 and any other applicable fedoral statutes).

	Date	
2	Insured's Signature	
	LDL Partners LLC	



APH Database Form

16011 College Elvo, Suite 210 Lenexa, KS 68219 Phone, (800) 366-2767 Fax, (866) 306-3038

		This form	This form is not to be used as a reporting form.	g form.		and the second se	H	FILL Date: 12/2/12013
Insured's Name, and Othe	Insured's Name, Mailing and / or Street Address and Other Contact Information		Agency Name and Agent Contact Information	ontact Informa	tion	Crop Year	Palicy	Policy Number
LDL Partners LLC c/o Sherry Timms		CORNER ERIC WIL	CORNER POST CROP INSURANCE (205084-00) ERIC WILES (5004)	(084-00)		2020	20-987-	20-987-1016794
5566 State Route 56 W		PO BOX 467	467				State	
KISING SUD, IN 47.040		INDEPE	INDEPENDENCE, KS 6/301				Kansas (20)	
Phone: (812) 438-2064 Home			and there are a service and there			Assign	Assignment of Indemnity	ty
Email: ID Type and Number: EIN XX-XX3980 Person Type: Limited Liability Company	XXX9980 Company	Email: or	Findes (o∠u) or 1420 rogeroy (o∠u) ore oues Agen Email: ericwiles@corrrerposterop.com	Hisfy tono o				
Spouse's Name: Spouse's ID Type and Number:	28	-	Signature Authorization(s): Kenneth March (Power of Attorney)	zation(s): wer of Attorney				
Crop Summary								
County	Crop(s) Covered NP = New Producer	Plan	Type / Practice	Level	% of Price Election	Option(s) Elected / Unit Structure Applied at Coverage	nit Structure te	Total Acres Planted
Labette (099)	Wheat (0011)	RP (02)		20%	100%	YA, YC / EU	2	0.0
Montgomery (125)	Wheat (0011)	RP (02)		20%	100%	YA, YC/EU	c	236.3

CROP INSURANCE HISTORY

Legend: "Additional Exist "Legal Description = Section, Township, Range & Other Land Identifiers (e.g. Spanish Land grants, metes & bounds, etc.) "Adjustment Option Applied C = Claim Record

765APH (Rev. 02-2018)

See Last Page of the APH Database Form for Required Statements.



APH Database Form

16011 College Bivd, Suite 210 Leneixa KS 66219 Phone (800) 366-2767 Fax (865) 305-3036

	Insul	Insured's Name			1000	Agenc	v and Agent	Agency and Agent Name		Crop Year		Policy Number	Imber
	TOT	LDI. Pariners LLC			CORN	ER POST C	T CROP INSURANC ERIC WILES (5004)	NCE (205084-00)		2020		20-987-1016794	16794
County; Labelte (009)	Crop	Crop: Wheat (0011)		County:	Labetto (099)	Crop:	Crop: Wheat (0011)		County:	Labette (099)		Crop: Wheat ((0011)
Plan: BP (02)	Unit: 0002 0001 BU	001 BU	VC Opt Out? N	Plan: RD	(02)	Unit: 0002-0002-BU	02.BU	VC ODIOND N	Plan: RP (02)		Unit: 0002:0003 BU	IDS BU	VC - Opt Out > N
Type: W (051)	Practice: NCN IRR (003)	M IRR (003)	Share: 11 1%	Type: W	(011)	Practice: NON IRR (000	N IRR (003)	Share: 11.1%	-		Practice: NON IRR (003)	N IRR (CO3)	Share: 11 194
Year Total Production	ion Acros	Vield	Dosc. (Adj. Yield)	Year 1	Total Production	Acres	Vield	Desc. (Adj. Yield)	Year	Production	Acres	Vield	Desc. (Adj. Yield)
2007. 98	988.0 262.2	40	(XA (150)	20th3	14,962.0	446.6	33.0	4	2003	14,962,0	448.5	33.0	A
2008 5,089.0	9.0 262.2	20.0	A	2004	13,781.0	72277	36.0	¥	2004	11,781.0	2.476	36.0	A
2009	0.0 2623	19.0	de	2006	8.460.0	229.9	37.0	¥	2006	B,460.0	229.9	370	W.
2011 11,966.0	60 2623	460	A	2007	172.0	45,8	40	YA (19.0)	2007	228.0	90.5	40	YA (19.0)
2014	00 1112	0.0	YA (20.0)	2008.	7,846.0	45/3	40.0	×	2008	1 803 0	0.05	20.0	×
2015 7,811.0	1.0 140.9	55.0	et	- 2002	0.0	45,6	20.0	H.	2009	0.0	6.60	06.	dd
2016 7.892.0	121 1214	650	A	2012	2,490.0	45,8	54.0	×	2012	3,933.0	2.05	43.0	¥
2017 8,485.0	507. 05	48.0	A	2015	2,107.0	45.8	46.0	A	2015	3542.0	9.08	39.0	A
2018 5.897.0	7.0 321.4	0.24	A	2016	1,943.0.	45.8	42.0	A	2016	5,116.0	9.00	98.0	Y
2019	00 00	00	2	2018	2,026.0	45.8	44.0	Y	2018	4,185.0	9.03	46.0	Y
# Trees / Vines:	Prior Yield:	39.01	39.0 Yield Total: 308.0	308 0 # Trees / Vines	Vines:	Prior Yield:	a7.0	37.0 Yield Total: 356.0	# Trees	/Vines:	Prior Yield:	35.0	35.0 Yield Total: 333.0
T-Yield Map Area / Area Class - /-		NIA		34.0 T-Yield Ma	p Area / Area	Prel. Yield:	NIA	N/A Avg. Yield: 36.0	Class	ap Area / Area	Prel. Yield:	NIA	
Processor # / Name:	T-Vield:	39.01	39 D App. Yield Info:	Processo	Processor# / Name:	T.Yield:	0.02	30.0 App. Vield Info:		Processor # / Name:	T-Vield:	30.01	39 n App. Yield Info:
	Adj Vield:	38.0				Adj. Yield.	37.0				Adj. Vields	35.0	
D Inspection Required? D Field Review Required? Yield Indicator:	2 D Field Row	iow Required?	Yield Indicator:	Inspect	thon Required?	D Field Rovi	tw Required?	Eleid Roview Required's Vield Indicator:	_	Inspection Required?	T Field Revie	W Required?	C Field Review Required? Yield Indicator:
Person(s) Sharing: Jen Kenneta March (66.7%)	my Livingston [11	1%), Alton Livi	Tast LL) tarts Till notabli	Person(s) Kennetin N	i) Sharing: Jory L March	iningston (11.	196), Alton LMI	Sharing: Jerry Livingston (11.1%), Mon Livingston in Trust (11.1%) faten	_	s) Sharing: Jery L	Invirgation, Alto	n Lvingston In	Person(s) Sharing: Jeny Livingston, Alton Livingston In: Trust, Kenneth March
Comments / Other / Other Characteristics:	ther Characteris	tics:		Commen	Comments / Other / Other Characteristics	Characterist	kes:		Comme	Comments / Other / Other Characteristics:	Characteristi	ids:	
Ligal Desc.*** (024) g8:S.317E	5377 5377	FSA Farm / Tract / Field # 5377 (15895 / -	I Farm Name	1 de	Legal Desc.***	FSA Farm/	FSA Fairn / Traigt Field # 5376 / 5295 / .	Farm Name Bell South	(00)	(002) 0325.017E	FSA Farm /	FSA Farm / Tract / Field # 5375 / 5295 / .	Farm Name
Legend: *Accubral Exist	181.												E CASE
** Logal Descriptio	** Lugal Description = Section ***Adjustment Option Applied	Township, Ran	** Logal Description = Section Township, Range & Other Land Identifiers (e.g.Spanish Land grants, meres & bounds, ecc) ****Advisiment Option Applied	ers (e.g.St	anish Lanc grants	mores & pour	nds. etc.)						G.

CROP INSURANCE HISTORY

See Last Page of the APH Database Form for Required Statements



APH Database Form

16011 College Blvd, Sulle 210 Lenexa, KS 66219 Phone (800) 366-2767

Uniformettal 2020-10153 2020-		usul	Insured's Name				Agency	and Agent	Name		Crop Year		Policy Number	umber
Control Control Description Control Monto Proves Monto Monto <th></th> <th>TOF</th> <th>Partners LLC</th> <th></th> <th></th> <th>CORN</th> <th>ER POST CR</th> <th>COP INSURA</th> <th>NCE (205084-00)</th> <th></th> <th>2020</th> <th></th> <th>20-987-10</th> <th>116794</th>		TOF	Partners LLC			CORN	ER POST CR	COP INSURA	NCE (205084-00)		2020		20-987-10	116794
Matche Street (COL) Current COL (COL) (COL) <th>County: Labette (099)</th> <th>Crop</th> <th>0,Wheat (0011)</th> <th></th> <th>County.</th> <th>Manlgomery (125)</th> <th>Crop:</th> <th>(1101) (0011)</th> <th></th> <th>Gounty:</th> <th>Montgomery (125</th> <th></th> <th>Crop: Wheat (0</th> <th>(1100</th>	County: Labette (099)	Crop	0,Wheat (0011)		County.	Manlgomery (125)	Crop:	(1101) (0011)		Gounty:	Montgomery (125		Crop: Wheat (0	(1100
Type: Multi-field Share: 11 % Type: Model Practice: Model Desc. (M31) Midid Descr (M31) Midid <thdesc. (m31)="" midid<="" th=""></thdesc.>	Plan: RP (02)	Unit: 0002-0	1004 BU		Plan: R	02)	Unit: 0001-00	01 OU	Vic-optonia N	Plant RP	(02)	Umit: 0001-0	002.00	ù
Ori Conc. (Ap). Tried) Yead Desc. (Ap). Tried) Tried) <th>Type: W/011)</th> <th></th> <th>IN IRR (003)</th> <th>Share: 11,146</th> <th></th> <th>F (011)</th> <th>Practice: NON</th> <th>4 IHER (0303)</th> <th>Share: 11 1%</th> <th>_</th> <th>(011)</th> <th>Practice: NC</th> <th>2N IRR (003)</th> <th>Share:</th>	Type: W/011)		IN IRR (003)	Share: 11,146		F (011)	Practice: NON	4 IHER (0303)	Share: 11 1%	_	(011)	Practice: NC	2N IRR (003)	Share:
(6) 34(0 310 4 (711) 4 0 7 0 7 0 7 0 7 0 7 0 </th <th>Year Total Productio</th> <th></th> <th>Yield</th> <th>Desc. (Ad). Yield)</th> <th>Year</th> <th>Total Production</th> <th>Acres</th> <th>Yield</th> <th>Desc, (Adj. Yield)</th> <th>Year</th> <th>Fotat Production</th> <th></th> <th>Yield</th> <th>Desc. (Ad). Yis</th>	Year Total Productio		Yield	Desc. (Ad). Yield)	Year	Total Production	Acres	Yield	Desc, (Adj. Yield)	Year	Fotat Production		Yield	Desc. (Ad). Yis
30 446 30 6 773 171 500 773 300 773 773 773 773 773 773 773 773 773 773 773 773					2002	7,095.0	177.5	0.04	Å	2004	1,671.0		0.12	Å
(1) 327 360 4 200 717.0 1 0 647 300 647 300 647 300 647 300 647 300 647 300 647 300 647 900 647 640 647 640 647 640 647 640 647 640 647 640 647 640 647 640 647 640 647 640 647 640 647 640 647 640 647 640 647					2004	9,763,0		55.0	N.	2006	0.0		20.0	di
$ \begin{array}{c c c c c c c c c c c c c c c c c c c $				A	2005	£.568.0	1	310	¥	2006	1,953.0		0.05	×
(10 (52) 140 (A/150) 300 7/130 957 500 0 <td></td> <td></td> <td></td> <td></td> <td>2005</td> <td>0.0</td> <td></td> <td>0.77</td> <td>4</td> <td>2009</td> <td>0.0</td> <td></td> <td>0.61</td> <td>ß</td>					2005	0.0		0.77	4	2009	0.0		0.61	ß
00 1522 200 PP 300 1710 1720 700 770 720 642 420 A 10 1512 800 A 2013 1120 1720 700 A 400 A 400 A 10 1511 960 A 2013 1720 1721 310 A 400 400 400					2007	7.112.0	1977	42.0	¥	2010	0.0		0.42	đđ
(10) (12) (12) (12) </td <td></td> <td></td> <td></td> <td></td> <td>2009</td> <td>0.0</td> <td>167.6</td> <td>20.02</td> <td>£</td> <td>2011</td> <td>2,6720</td> <td>1</td> <td>42.0</td> <td>x</td>					2009	0.0	167.6	20.02	£	2011	2,6720	1	42.0	x
(1) (1) <td></td> <td></td> <td></td> <td>A</td> <td>2013</td> <td>11,080.0</td> <td>1720</td> <td>70.07</td> <td>V</td> <td>2013</td> <td>2,593.0</td> <td></td> <td>40.0</td> <td>¥</td>				A	2013	11,080.0	1720	70.07	V	2013	2,593.0		40.0	¥
20 15,11 680 A 2015 6.30,0 12,2 370 6.33,60 6.43,66 6.43 6.30 A a hor/relati 300 Yield integration 2016 A 2017 2019 2037 2019 2031 2014					3015	1,120,0	124	41.0	×	2014	2,495.0		39.0	×
a) 511 500 A 2016 0 0 2 2017 23770 642 456 A Prior Yreit: 300 Arrest Vines: Prior Yreit: 300 Prior Yreit: 2017 Prior Yreit: 2016 Prior Yreit: 2016 Prior Yreit: 2017 Prior Yreit:					2017	6,362.0	1721	37.0	A	2016	4356.0		68.0	A
Prior Yrett: 300 Yretel Total: 300 Yretel 300 Yretel Total: 300 Yretel 300 Yretel </td <td></td> <td></td> <td></td> <td>A</td> <td>2019</td> <td>0.0</td> <td>00</td> <td>0.0</td> <td>2</td> <td>2017</td> <td>2.871.0</td> <td></td> <td>45.0</td> <td>Y</td>				A	2019	0.0	00	0.0	2	2017	2.871.0		45.0	Y
Image: Field Two in Mage: Two in Mode: Two in Two i	# Trees / Vines:		38.0			/ Vines:	Pitor Yield:	39.0		# Trees /	Vines:	Prior Yield:	35.0 Y	field Total:
Face Yield: 30 (App. Yield) Rate Yield: 30 (App. Yield) App. Yield) 30 (App. Yield) App. Yield)	T-Yield Map Area / Area	100	NWA			Map Area / Area	Pret, Yield:	NIN P			tap Area / Area	Prei, Yield:	N/A A	Vig. Yield:
T-Yreld: 39.01 App. Yreld Info: T-Yreld: 39.01 7 U Frield: 38.01 7 U Frield: 38.01 7 U Frield field: 38.01 7 U Frield field: 0.01 1 FSA Farm / Tract / Field # Farm Name 0.05 0.01 0.01 0.05 0.01 0.01		Rate Yield:	360				Rate Yield:	40.05		-		Rate Yield:	35.0 A	Vpp. Yield:
P Inspection Required? Vield Indicator: The Field Revew Required? Vield Indicator: Inspection Required? Vield Indicator: The Characteristics: Inspection Required? Sharing: Jeny Livingston (111%), Alton Livingston (In Trust (111%), Remeth Marcin (65.7%) The Characteristics: Comments / Other / Other Characteristics: FSA Farm / Tract / Field # Farm Name 5377 / 2797 /- Bender	Processor #/ Name:	T-Yield: Adj. Yield:	38.0	App. Yield Info:	Process		T.Yield: Adl. Yield:	41.0	App. Yield Info:	Process	or #/ Name:	T-Yield: Adi. Yield:	410 4	vpp. Yield Into:
Remeth March (96.1%) Remeth March (96.1%) Ret Characteristics: Comments / Other / Other Characteristics: FSA Farm / Tract / Field # Farm Name S377 / 2737 / - Bender (016) 0315-017E S377 / 2735 / 5, 16	D Inspection Regured? Person(s) Sharing: Jern	U Field Rev	vew Required?	Yield Indicator:		iction Required?	Eld Revie wreston (11 5	W Required?	field Indicator:		ction Required?	Theid Rev	Y Commence 1961	field Indicator:
Comments / Other / Isold # Comments / Other / Other / Other / Isold # 71- Bender Legal Desc.*** FSA Farm / Tract / Field # Farm / Name 71- Bender Up(5) (0315-077E) 5377 / 2735 / 5, 16 Up(7) 0315-017E)	Kenneth March (66 7%)			the Name - Annual and		March (66.7%)		A State State State State			March (66 756)			the second second
FSA Farm / Tract / Field # Parm Name Legal Desc.** FSA Farm / Tract / Field # 5377 / 2737 /- Bender (016) 0315-017E 5377 / 2735 / 5, 16 (017) 0335-017E 5377 / 2735 / 9, 11	Comments / Other / Oth	er Characteris	tics:		Comme	nts / Other / Other	Characteristik	ż		Commen	tts / Other / Othe	r Characteris	tics:	
	(013) 0315-017E	FSA Farm	/ 2737 /		3 Ê	gal Desc.**	FSA Farm / 5377 (27	35 / 5, 16 35 / 5, 16		100 (017)	10315.017E	FSA Farm 5377 15	77ast/9,11	1

CROP INSURANCE HISTORY

See Last Page of the APH Detabase Form for Required Statements



APH Database Form

16011 College Bivd, Sulfr 210 Lenser, KS 66219 Phone (800) 366-2757 Fax (868) 306-3038 Pmit Date 12/2/2019

> This is a confirmation of the actual production history reported for this crop year This form is not to be used as a reporting form.

Policy Number	20-987-1016794	
Crop Year	2020	
Agency and Agent Name	CORNER POST CROP INSURANCE (205084.00) ERIC WILES (5004)	
Insured's Name	LDI: Partners LLC	And the second se

Vield Cup (YC) Note: "An insured is only required to son the APH database when YC is elected to not apply to the APH database "

Collection of Information and Data (Privacy Act) Statement Agents. Loss Adjusters and Policyholders

The following statements are made in accordance with the Privacy Act or 1974 to U.S.C. 352a). The Risk Management Agency (RMA) is authorized by the Federal Orop Insurance Act (7 U.S.C. 1501-1524) or other Acts, and the regulations promulgated thereunder, to solicit the information requested on the documents established by RMA or by approved insurance providers (AIPs) that have been approved by the Federal Crop regulations, or RMA-approved procedures and the denial of program eligibility or benefits derived therefrom. Also, failure to provide true and correct information may result in civil suit or criminal prosecution and the foreign agencies, magistrate, administrative informal, AIPs contractors and cooperators, Comprehensive Information Management System (CIMS), congressional offices, or entities under contract with RMA analysis, and ensure program integrity. Information provided herein may be furnished to other Federal, State, or local agencies, as required of permitted by law, law enforcement agencies, courts or adjudicative However. Insurance Corporation (FCIC) to deliver Federal crop insurance. The information is necessary for AIPs and RMA to operate the Federal crop insurance program, determine program eligibity, conduct statistical For insurance agents, certain information may also be disclosed to the public to assist interested individuals in locating agents in a particular area. Disclosure of the information requested is voluntary. Howeve failure to correctly report the requested information may result in the rejection of this document by the AIP or RMA in accordance with the Standard Reinsurance Agreement between the AIP and FCIC. Federal For insurance agents, certain information may also be disclosed to the public to assist interested individuals in locating agents in a particular area. assessment of penalties or pursuit of other remedies bodies,

Non-Discrimination Statement

family/parential status, income dorived from a public assistance program, political beliefs, or reprisal or retaliation for prior civil rights activity, in any program or activity conducted or funded by USDA (not all bases In accordance with Federal law and U.S. Department of Apriculture (USDA) civil rights regulations and policies, the USDA, its Appendice, officies, and employees, and institutions participating in or administering USDA programs are prohibited from discriminating on the basis of race, color, national origin, religion, sex, gender identify (including gender expression), sexual orientation, disability, age, marital starus, apply to all programs)

To File a Program Complaint - If you wish to file a Civil Rights program complaint of discrimination, complate the USDA Program Discrimination Complaint Form, found online at https://www.ascr.usda.gov/ad-3027 completed completed completed for or letter by mail to the U.S. Department of Agriculture, Office of the Assistant Secretary for Civil Rights, 1400 independence Avenue, S.W. Washington, D.C. 20250-9410 or email at usda-program-discrimination-complaint-form, or at any USDA office, or call (866) 632-9992 to request the form. You may also write a letter containing all of the information requested in the form. Send your program intake@usda.gov

program information may be made available in languages other than English Persons with disabilities, who wish to file a program compliain, please see information above on how to contact the Department by mail Persons with Disabilities - Persons with disabilities who require altornative means of communication for program information (e.g., Braile, large print, audiotape, American Sign Language, etc.) should comlact the responsible State or local Agency that administers the program or USDA's TARGET Center at (202) 720-2600 (voice and TTY) or contact USDA through the Federal Relay Service at (800) 877-8339. Additionally, directly, or by email

Producers Ag Insurance Group Privacy Notice

parties such as consumer reporting agency. To serve our Customers and to service our business our employees have access to Customers personal information in the course of coing their jobs and we may share Unlied States Department of Agriculture, with your insurance agent and other insurance companies or with banks where a written permission to transfer such information has been granted by the policyhoider. We The Producers Ag Insurance Group (ProAg Group) is committed to respecting the individual privacy of our policyholders and their significant beneficial interest owners (Customers). We collect nonpublic personal may also share non-public personal information with affiliated with non-affiliated third parties as permitted by law. The ProAg Group will not sell or share your personal information with anyone for purposes disclose non-public personal information about the Customers to affiliates within the PreAg Group or with non affiliated third parties with whom we have a contractual relationship such as agencies within the information about Customers from information we receive from them such as information provided on applications or other forms, which may include name, address and social security numbers and from third unrelated to our business functions without our offering to the Customer the apportunity to 'opt-out' or 'opt-in' as reculred by law 5

Certification Statement

I corfity that to the best of my knowledge and belief all of the information on this form is correct. I also understand that failure to report completely and accurately may result in sanctions under my policy, including but not limited to volcance of the policy, and in criminal or civil penalties (18 U.S.C. §1006 and §1014, 7 U.S.C. §1506; 31 U.S.C. §3720, §3730 and any other applicable federal statutes).

Vinted Name Date Date	IS LLC	
ted Name		

