

DISCLAIMER:

This information booklet includes information obtained or derived from third-party sources. Although believed to be accurate and from reliable sources, such information is subject to verification and is not intended as a substitute for a prospective buyer's independent review and investigation of the property. Prospective buyers are responsible for completing their own due diligence.

THIS PROPERTY IS OFFERED "AS IS, WHERE IS". NO WARRANTY OR REPRESENTATION, STATED OR IMPLIED, IS MADE CONCERNING THE PROPERTY. Without limiting the foregoing, Owner and Auction Company and their respective agents and representatives, assume no liability for (and disclaim any and all promises, representations and warranties with respect to) the information and reports contained herein.

OWNERS: Joe and Ruth Ann Smolek, Jr.

AUCTION COMPANY: Schrader Real Estate and Auction Company, Inc.



SCHRADER REAL ESTATE & AUCTION CO., INC. 950 N. Liberty Dr., Columbia City, IN 46725

> 260-244-7606 or 800-451-2709 SchraderAuction.com

BOOKLET INDEX

- BIDDER PRE-REGISTRATION FORM
- ONLINE BIDDING REGISTRATION FORM
- BROCHURE
- LOCATION MAP
- AERIAL TRACT MAP
- SURETY SOIL MAPS
- WETLANDS MAP
- TOPOGRAPHY MAP
- FSA INFORMATION & MAPS



REGISTRATION FORMS

BIDDER PRE-REGISTRATION FORM

MONDAY, FEBRUARY 24, 2020 196 ACRES – NORTH JUDSON, INDIANA

For pre-registration, this form must be received at Schrader Real Estate and Auction Company, Inc., P.O. Box 508, Columbia City, IN, 46725,

Email to <u>auctions@schraderauction.com</u> or fax to 260-244-4431, no later than Monday, February 17, 2020. Otherwise, registration available onsite prior to the auction.

BIDDER INFORMATION _____

	(FOR OFFICE USE ONLY)
Name	Bidder #
Address_	
City/State/Zip	
Telephone: (Res) (Of	
My Interest is in Tract or Tracts #	
BANKING INFOR	MATION
Check to be drawn on: (Bank Name)	
City, State, Zip:	
Contact: Phone	No:
HOW DID YOU HEAR ABOU	TT THIS AUCTION?
☐ Brochure ☐ Newspaper ☐ Signs ☐ Interne	t 🗆 Radio 🗀 TV 🗀 Friend
☐ Other	
WOULD YOU LIKE TO BE NOTIFIE	D OF FUTURE AUCTIONS?
☐ Regular Mail ☐ E-Mail	
☐ Tillable ☐ Pasture ☐ Ranch ☐ Timber	☐ Recreational ☐ Building Sites
What states are you interested in?	
Note: If you will be bidding for a partnership, corporation or with you to the auction which authorizes you to bid and sign a	
I hereby agree to comply with terms of this sale including, but no premiums, and signing and performing in accordance with the concentrate Real Estate and Auction Company, Inc. represents the Seller in	ontract if I am the successful bidder. Schrader
Signature:	Date:

Online Auction Bidder Registration 196± Acres • Pulaski County, Indiana Monday, February 24, 2020

This form and deposit are only required if you cannot attend the auction and wish to bid remotely through our online bidding system.

This registration form is for the auction listed above only. The person signing this form is personally responsible for any bids placed on the auction site, whether bidding on behalf of their personal account or on behalf of a corporation or other third party. If you are bidding on behalf of a third party, you are responsible for obtaining the necessary documentation authorizing you to bid on behalf of the third party. Schrader Real Estate and Auction Co., Inc. will look to the herein registered bidder for performance on any bid placed on this auction if you are the successful high bidder.

As the registered bidder, I hereby agree to the following statements:

1.	My name and physical address is as follows:
	My phone number is:
2.	I have received the Real Estate Bidder's Package for the auction being held on Monday, February 24, 2020 at 6:00 PM.
3.	I have read the information contained in the Real Estate Bidder's Package as mailed to me or by reading the documents on the website (www.schraderauction.com) and understand what I have read.
4.	I hereby agree to comply with all terms of this sale, including paying all applicable buyer's premiums, and signing and performing in accordance with the Real Estate Purchase Agreement if I am the successful bidder.
5.	I understand that Schrader Real Estate and Auction Co., Inc. represent the Seller in this transaction.
6.	I am placing a deposit with Schrader Real Estate and Auction Co., Inc. Escrow in the amount of \$ I understand that the maximum bid or combination of bids I place may not exceed an amount equal to ten times the amount of my deposit. My deposit is being conveyed herewith in the form of a cashier's check payable to Schrader Real Estate and Auction, Co., Inc. Escrow or via wire transfer to the escrow account of Schrader Real Estate and Auction, Co., Inc. per the instructions below. I understand that my deposit money will be returned in full via wire transfer on the next business day if I am not the successful high bidder on any tract or combination of tracts.
	Schrader Real Estate & Auction Company, Inc. 950 North Liberty Drive / P.O. Box 508, Columbia City, IN 46725 Phone 260-244-7606; Fax 260-244-4431

For wire instructions please call 1-800-451-2709.

7.	7. My bank routing number is and bank	account number is
	(This for return of your deposit money). My bank name,	
		<u> </u>
8.	8. TECHNOLOGY DISCLAIMER: Schrader Real Estate partners and vendors, make no warranty or guarantee function as designed on the day of sale. Technical proble technical problem occurs and you are not able to pla Schrader Real Estate and Auction Co., Inc., its affiliates, liable or responsible for any claim of loss, whether a technical failure. I acknowledge that I am accepting this auction over the Internet <i>in lieu of actually attending the</i> me.	that the online bidding system will ems can and sometimes do occur. If a ce your bid during the live auction, partners and vendors will not be held ctual or potential, as a result of the offer to place bids during a live outcry
9.	9. This document and your deposit money must be received & Auction Co., Inc. by 4:00 PM, Monday, February 1 ′ this form via fax to: 260-244-4431.	
I under	nderstand and agree to the above statements.	
Regist	gistered Bidder's signature	Date
Printed	nted Name	
This d	s document must be completed in full.	
	on receipt of this completed form and your deposit mone I password via e-mail. Please confirm your e-mail address	
E-mail	nail address of registered bidder:	
conver	ank you for your cooperation. We hope your online bidding evenient. If you have any comments or suggestions, please serin@schraderauction.com or call Kevin Jordan at 260-229-190	nd them to:

Pulaski County, Indiana
real estate

PROPERTY LOCATION:

From the intersection of SR 10 & SR 39 South in North Judson, IN take SR 39 South 3-1/2 miles to CR 750N, take CR 750N West 2-1/2 miles to CR 1150W then approximately 1 mile south to the property. AUCTION LOCATION:

AUCTION LOCATION: Grand Central Station, 301 Lane St., North Judson, IN. Monday, February 24 6:00 EST (5:00 EST)



Productive Mostly Tillable Acres

TRACT DESCRIPTIONS:

TRACT #1: 120± IRRIGATED ACRES with Frontage on CR 1150W and CR 1100W. Maumee, Newton-Morocco, Brems-Morocco loamy find sand soils. 116± tillable acres, Lockwood 8 tower center pivot.

TRACT #2: 37± IRRIGATED ACRES with frontage on CR 1150W. Maumee, Newton-Morocco, Brems-Morocco loamy fine sand, Adrian Muck soils. 33± tillable acres, Lockwood 7 tower center pivot.

TRACT #3: 28± IRRIGATEABLE ACRES with frontage on CR 1150W and CR 600N. Maumee, Brems-Morocco, Oakville-Denham said soils. 27± tillable acres.

TRACT #4: 11.5± ACRES with frontage on CR 1150W. This tract has several outbuildings including a pole barn, dry fertilizer storage building, former mint building.

The mint equipment and NH3 storage tank are not included with this tract.

7	Inspection Da	11CE	1
1	Tuesday, Febru	ary 4	3
	1-3pm est		
\	Meeta Depresenta On Traet#A	OD O	1
1			

2 37± acres

120± acres

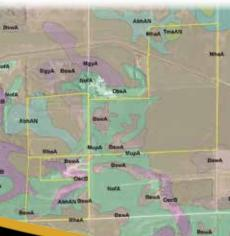
4

28± acres

3

11.5± acres

CR W 600 N



	SOIL MAP						
	CODE	SOIL DESCRIPTION					
£	MhaA	Maumee loamy fine sand, 0-1% slopes					
	NofA	Newton-Morocco loamy fine sands, 0-1% slopes					
300	BswA	Brems-Morocco loamy fine sands, 0-1% slopes					
	AbhAN	Adrian muck, drained, 0-1% slopes					
	OacB	Oakville-Denham fine sands, 1-5% slopes					
9	TmaAn	Toto muck, drained, 0-1% slopes					
7	MupA	Morocco loamy fine sand, 0-2% slopes					
-	MfrAN	Madaus muck, drained, 0-1% slopes					
Bs	_						

Owner: Joe & Ruth Ann Smolek, Jr.

Auction Manager: Arden Schrader, 260-229-2442

Call or Visit Website for More Information 800-451-2709 • SchraderAuction.com

ONLINE BIDDING AVAILABLE

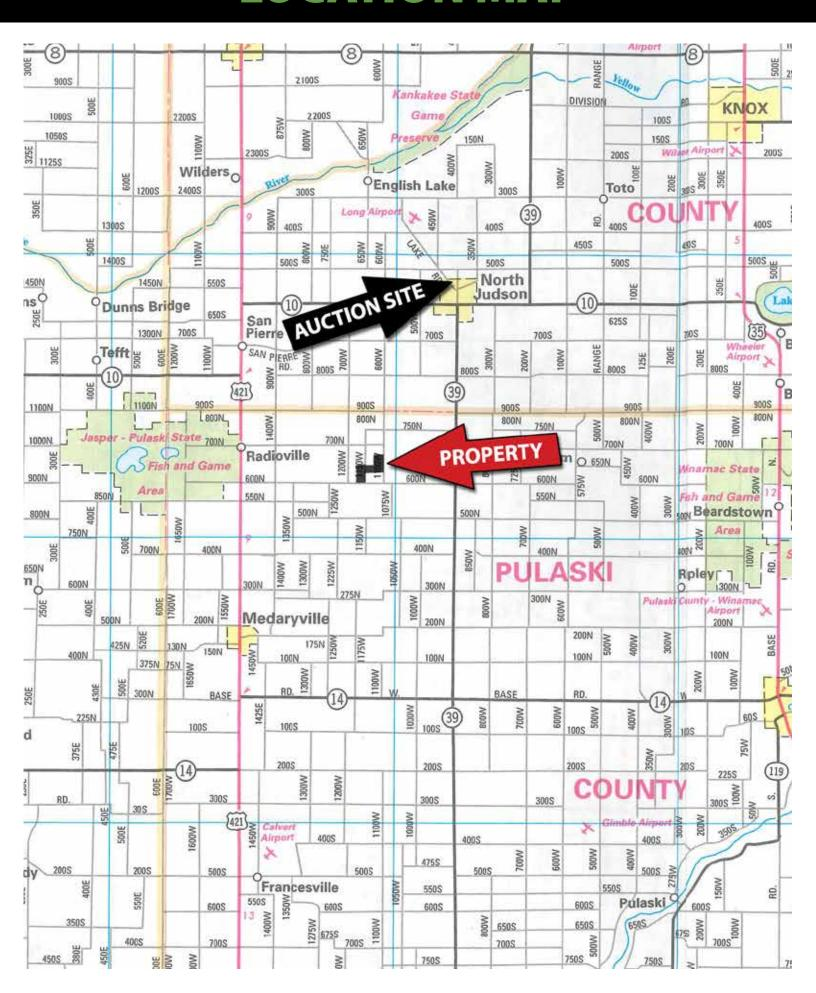
You may bid online during the auction at www.schraderauction.com. You must be registered One Week in Advance of the Auction to bid online. For online bidding information, call Schrader Auction Co. - 800-451-2709





MAPS

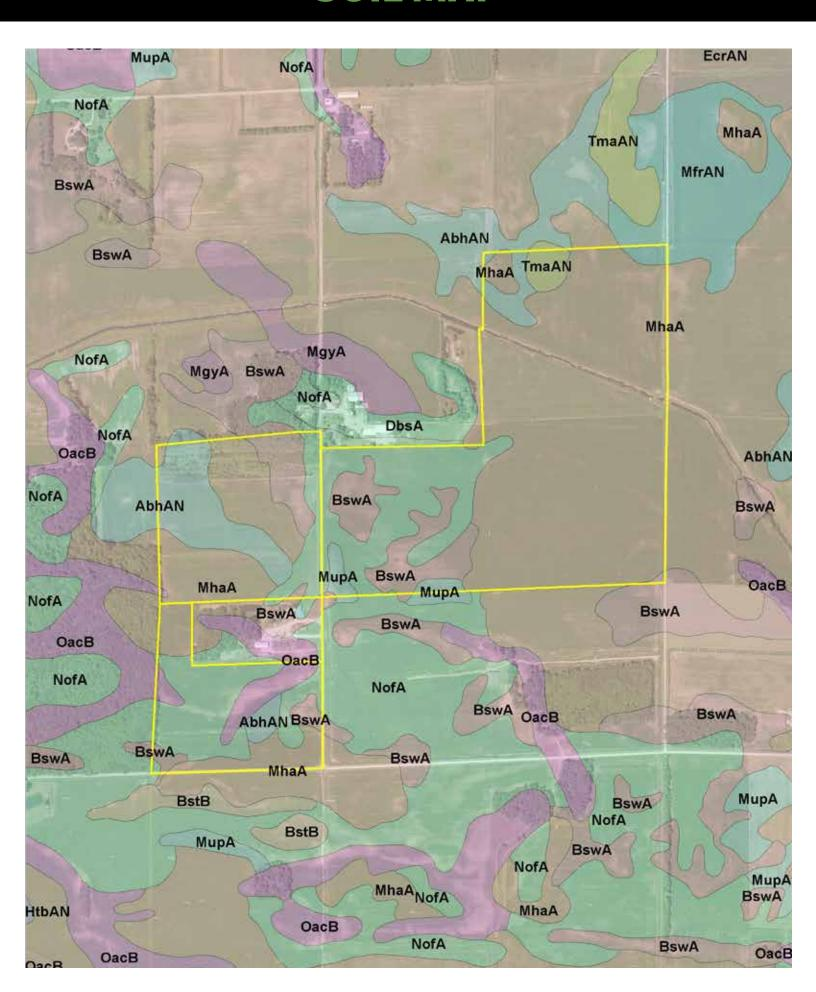
LOCATION MAP



AERIAL MAP

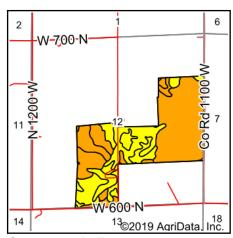


SOIL MAP



SURETY SOIL MAP

MfrAN TmaAN MhaA **AbhAN** MhaA BswA BswA AbhAN MupA Bsw/ MupA MhaA BswA **QacB** OacB₁ (Bsw/ AbhAN MhaÁ BswA ©2019 AgriData, Inc.



State: Indiana
County: Pulaski
Location: 12-31N-4W

Township: Cass
Acres: 197.24
Date: 1/9/2020





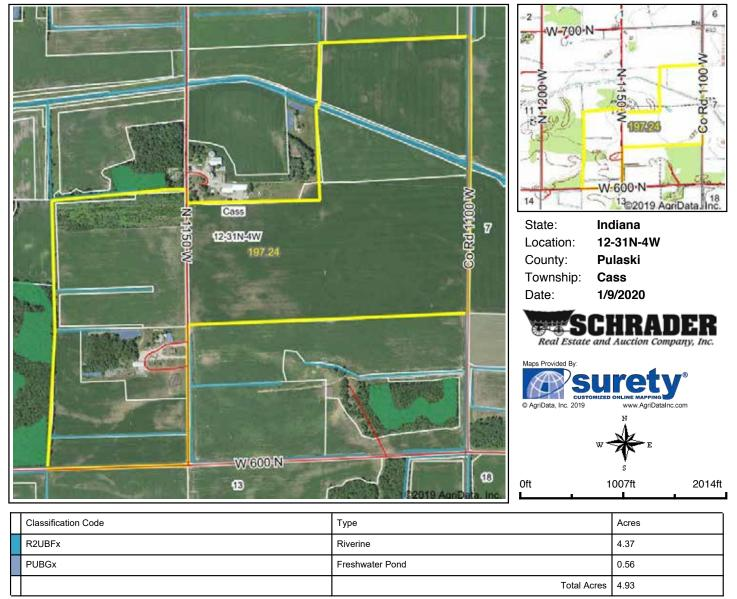


Soils data provided by USDA and NRCS.

Code	Soil Description	Acres	Percent of field	Non-Irr Class Legend	Non-Irr Class	Winter wheat	Pasture	Corn	Grass legume hay	Soybeans
MhaA	Maumee loamy fine sand, 0 to 1 percent slopes	107.99	54.8%		IIIw	54	9	134	5	47
NofA	Newton-Morocco loamy fine sands, 0 to 1 percent slopes	40.68	20.6%		IVw	48	8	115	4	28
BswA	Brems-Morocco loamy fine sands, 0 to 1 percent slopes	20.06	10.2%		IVs	44	7	98	3	31
AbhAN	Adrian muck, drained, 0 to 1 percent slopes	15.36	7.8%		IIIw	58	10	144	5	40
OacB	Oakville-Denham fine sands, 1 to 5 percent slopes	7.87	4.0%		IVs	38	5	84	3	30
TmaAN	Toto muck, drained, 0 to 1 percent slopes	2.15	1.1%		IVw	55	9	136	5	35
MupA	Morocco loamy fine sand, 0 to 2 percent slopes	2.11	1.1%		IIIs	41	7	102	3	36
MfrAN	Madaus muck, drained, 0 to 1 percent slopes	1.02	0.5%		IVw	56	9	139	5	33
				Weight	ed Average	51.3	8.5	124.9	4.5	39.9

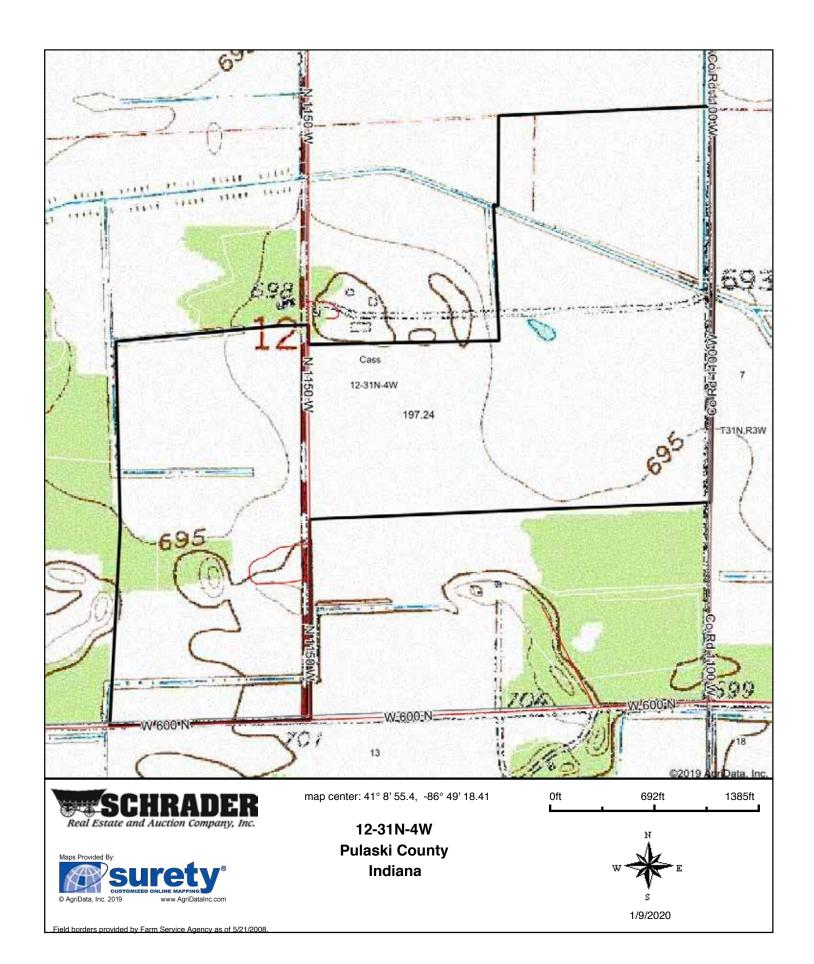
Soils data provided by USDA and NRCS.

WETLANDS MAP



Data Source: National Wetlands Inventory website. U.S. Dol, Fish and Wildlife Service, Washington, D.C. http://www.fws.gov/wetlands/

TOPOGRAPHY MAP





INDIANA

PULASKI

USDA

United States Department of Agriculture Farm Service Agency FARM: 5687

Prepared: Jan 14, 2020

Crop Year: 2020

Form: FSA-156EZ

See Page 2 for non-discriminatory Statements.

Abbreviated 156 Farm Record

Operator Name

JOSEPH ERNEST SMOLEK JR

Farms Associated with Operator:

18-131-135, 18-131-575, 18-131-792, 18-131-2792, 18-131-3639, 18-131-3663, 18-131-5265, 18-131-5490,

18-131-5518, 18-131-5544, 18-131-5687

CRP Contract Number(s)

: None

Recon ID

ARCPLC G/I/F Eligibility

Eligible

				Farm Land	Data				
Farmland	Cropland	DCP Cropland	WBP	WRP	CRP	GRP	Sugarcane	Farm Status	Number Of Tracts
236.46	203.50	203.50	0.00	0.00	0.00	0.00	0.00	Active	1
State Conservation	Other Conservation	Effective DCP Cropland	Double Cropped		MPL	Acre Election	EWP	DCP Ag.Rel. Activity	Broken From Native Sod
0.00	0.00	203.50	0.0	00	0.00		0.00	. 0.00	0.00

Crop Election Choice						
ARC Individual	ARC County	Price Loss Coverage				
None	None	None				
ARC Individual - Default	ARC County - Default	Price Loss Coverage - Default				
None	CORN	None				

DCP Crop Data						
Crop Name	Base Acres	CCC-505 CRP Reduction Acres	PLC Yield	HIP		
Corn	161.20	0.00	133			

TOTAL

161.20

0.00

NOTES

Tract Number

: 302

Description

: D2/1B SEC 12 CASS TWP 1100W-700N

FSA Physical Location :

: INDIANA/PULASKI

ANSI Physical Location :

: INDIANA/PULASKI

BIA Unit Range Number :

HEL Status

: NHEL: No agricultural commodity planted on undetermined fields

Wetland Status

: Tract contains a wetland or farmed wetland

WL Violations

: None

Owners

: MRS RUTH ANN SMOLEK, JOSEPH ERNEST SMOLEK JR

Other Producers

: None

Recon ID

: None

Tract Land Data							
Farm Land	Cropland	DCP Cropland	WBP	WRP	CRP	GRP	Sugarcane
236.46	203.50	203.50	0.00	0.00	0.00	0.00	0.00
State Conservation	Other Conservation	Effective DCP Cropland	Double Cropped	MPL	EWP	DCP Ag. Rel Activity	Broken From Native Sod
0.00	0.00	203.50	0.00	0.00	0.00	0.00	0.00

INDIANA

PULASKI

Form: FSA-156EZ

United States Department of Agriculture

Farm Service Agency

FARM: 5687

Prepared: Jan 14, 2020

Crop Year: 2020

Abbreviated 156 Farm Record

DCP Crop Data

Tract 302 Continued ...

Crop Name	Base Acres	CCC-505 CRP Reduction Acres	PLC Yield
Corn	161.20	0.00	133

TOTAL

161.20

0.00

NOTES

in accordance with Federal civil rights law and U.S. Department of Agriculture (USDA) civil rights regulations and policies, the USDA, its Agencies, offices, and employees, and institutions participating in or administering USDA programs are prohibited from discriminating based on race, color, national origin, religion, sex, gender identity (including gender expression), sexual orientation, disability, age, marital status, family/spenderl status, from each other from a public assistance program, political beliefs, or reprisal or retaliation for prior civil rights activity, in any program or activity conducted or funded by USDA (not all bases apply to all programs). Remedies and complaint filing deadlines vary by program or incident.

Persons with disabilities who require alternative means of communication for program information (e.g., Braille, large print, audiotape, American Sign Language, etc.) should contact the responsible Agency or USDA's TARGET Center at (202) 720-2500 (voice and TTY) or contact USDA through the Federal Relay Service at (800) 877-8339. Additionally, program information may be made available in languages other than English.

To file a program discrimination complaint, complete the USDA Program Discrimination Complaint Form, AD-3027, found online at https://www.ascr.usda.gov/complaint_filing_cust.html and at any USDA office or write a letter at of the information requested in the form. To request a copy of the complaint form, call (866) 632-9992. Submit your completed form or letter to USDA by: (1) mail: U.S. Department of Agriculture Office of the Assistant Secretary for Civil Rights 1400 Independence Avenue, SW Washington, D.C. 20250-9410; (2) fex: (202) 690-7442; or (3) e-mail: program_intake@usds.gov/cust.html

20250-9410; (2) fex: (202) 690-7442; or (3) e-mail: program_intake@usds.gov/cust.html

20250-9410; (2) fex: (202) 690-7442; or (3) e-mail: program_intake@usds.gov/cust.html

20250-9410; (2) fex: (202) 690-7442; or (3) e-mail: program_intake@usds.gov/cust.html

20250-9410; (2) fex: (202) 690-7442; or (3) e-mail: program_intake@usds.gov/cust.html

20250-9410; (2) fex: (202) 690-7442; or (3) e-mail: program_intake@usds.gov/cust.html

20250-9410; (2) fex: (202) 690-7442; or (3) e-mail: program_intake@usds.gov/cust.html

20250-9410; (2) fex: (202) 690-7442; or (3) e-mail: program_intake@usds.gov/cust.html

20250-9410; (2) fex: (202) 690-7442; or (3) e-mail: program_intake@usds.gov/cust.html

20250-9410; (2) fex: (202) 690-7442; or (3) e-mail: program_intake@usds.gov/cust.html

20250-9410; (2) fex: (202) 690-7442; or (3) e-mail: program_intake@usds.gov/cust.html

20250-9410; (2) fex: (202) 690-7442; or (3) e-mail: program_intake@usds.gov/cust.html

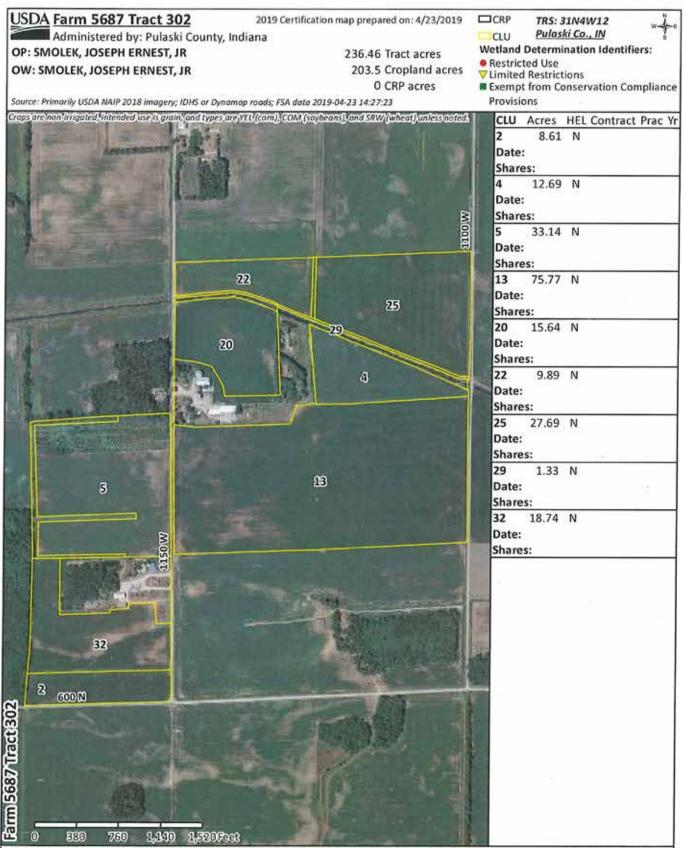
20250-9410; (2) fex: (202) 690-7442; or (3) e-mail: program_intake@usds.gov/cust.html

20250-9410; (2) fex: (202) 690-7442; or (3) e-mail: program_intake@usds.gov/cust.html


20250-9410; (2) fex: (202) 690-7442; or (3) e-mail: program_intake@usds.gov/cust.html

20250-9410; (2) fex: (202) 690-7442; or (3) e-mail: program_intake@usds.gov/cust.html

20250-9410; (2) fex: (202) 690-7442; or (3) e-mail: program_intake@usds.g



USDA FSA maps are for FSA program administration only. This map does not represent a legal survey or reflect actual ownership; rather it depicts information provided directly from the producer and/or NAIP imagery. The producer accepts the data 'as is' and assumes all risks associated with its use. The USDA Farm Service Agency assumes no responsibility for actual or consequential damage incurred as a result of any user's reliance on this data outside FSA programs. Wetland identifiers do not represent the size, shape, or specific determination of the area. Refer to your original determination (CPA-026 and attached maps) for exact boundaries and determinations or contact NRCS





SCHRADER REAL ESTATE & AUCTION CO., INC. 950 N. Liberty Dr., Columbia City, IN 46725 260-244-7606 or 800-451-2709 SchraderAuction.com

