Order Number: NCS-786782-MKE Page Number: 1



Illinois Closing Protection Letter Coverage Effective January 1, 2011

On August 20, 2010 Illinois Governor Patrick Quinn signed HB5409 (Public Act 096-1454) which mandates the issuance of closing protection letters (CPL) for commercial real property transactions under \$2 million and for all residential property transactions after January 1, 2011.

Please note, for purposes of the Act, "Buyer", "Seller", and "Borrower" are considered a single party to the transaction despite the number of individuals or entities comprising the "Buyer", "Seller", or "Borrower" groupings.

Effective immediately, First American Direct Operations and Agents must begin invoicing the following CPL charges for all transactions closing on or after January 1, 2011:

- \$25 for EACH Lender (as in a first and a second, but not the same Lender holding both a first and a second in the same transaction) in a transaction receiving a CPL in connection with either a resale or refinance;
- > \$25 to Buyers/Borrowers receiving a CPL in concurrence with a resale matter;
- \$50 to Borrowers receiving a CPL in a refinance transaction;
- ▶ \$50 to Sellers receiving a CPL in connection with a resale transaction.

Placements of the above charges on the HUD-1 for residential transactions are as follows;

\$25 charge for EACH Lender (as in a first and a second, but not the same Lender holding both a first and a second in the same transaction) in connection with *either a resale or refinance* should be included in the aggregation of charges shown on Line #1101 of the HUD-1 and referenced in the following manner,

Closing Protection Coverage - Lender;

\$25 Buyer/Borrower charges in a resale should be included in the aggregation of charges shown on Line #1101 of the HUD-1 and referenced in the following manner,

Closing Protection Coverage – Buyer/Borrower;

\$50 Borrower charges in a refinance should be included in the aggregation of charges shown on Line #1101 of the HUD-1 and referenced in the following manner,

Closing Protection Coverage - Borrower;

\$50 Seller charge, whether a cash or financed transaction, is to be itemized on HUD-1 Line #1109 and referenced in the following manner.

Order Number: NCS-786782-MKE Page Number: 2



COMMITMENT FOR TITLE INSURANCE

ISSUED BY

First American Title Insurance Company

AGREEMENT TO ISSUE POLICY

We agree to issue a policy to you according to the terms of the Commitment. When we show the policy amount and your name as the proposed insured in Schedule A, this Commitment becomes effective as of the Commitment Date shown in Schedule A.

If the Requirements shown in this Commitment have not been met within six months after the Commitment Date, our obligation under this Commitment will end. Also, our obligation under this Commitment will end when the Policy is issued and then our obligation to you will be under the Policy.

Our obligation under this Commitment is limited by the following:

The Provisions in Schedule A. The Exceptions in Schedule B. The Conditions, Requirements and Standard Exceptions on the other side of this page.

The Commitment is not valid without Schedule A and Schedule B.

First American Title Insurance Company

Juy L Smith

Dennis J. Gilmore, President

Greg L. Smith, Secretary

CONDITIONS

1. DEFINITIONS

(a) "Mortgage" means mortgage, deed of trust or other security instrument. (b) "Public Records" means title records that give constructive notice of matters affecting the title according to the state law where the land is located.

2. LATER DEFECTS

The Exceptions in Schedule B may be amended to show any defects, liens or encumbrances that appear for the first time in the public records or are created or attached between the Commitment Date and the date on which all of the Requirements (a) and (c) shown below are met. We shall have no liability to you because of this amendment.

3. EXISTING DEFECTS

If any defects, liens or encumbrances existing at Commitment Date are not shown in Schedule B, we may amend Schedule B to show them. If we do amend Schedule B to show these defects, liens or encumbrances, we shall be liable to you according to Paragraph 4 below unless you knew of this information and did not tell us about it in writing.

4. LIMITATION OF OUR LIABILITY

Our only obligation is to issue to you the Policy referred to in this Commitment, when you have met its Requirements. If we have any liability to you for any loss you incur because of an error in this Commitment, our liability will be limited to your actual loss caused by your relying on this Commitment when you acted in good faith to:

comply with the Requirements shown below

or

eliminate with our written consent any Exceptions shown in Schedule B or the Standard Exceptions noted below.

We shall not be liable for more than the Policy Amount shown in Schedule A of this Commitment and our liability is subject to the terms of the Policy form to be issued to you.

5. CLAIMS MUST BE BASED ON THIS COMMITMENT Any claim, whether or not based on negligence, which you may have against us concerning the title to the land must be based on this Commitment and is subject to its terms.

Order Number: NCS-786782-MKE Page Number: 4



First American Title Insurance Company National Commercial Services

648 N. Plankinton Ave., Suite 410 Milwaukee, WI 53202

> ALTA Commitment Schedule A

Title Inquiries to: Escrow Inquiries to:

Revision Info: 5/4/17 (update) kr 11/13/2020 (update) kr

Note: For informational purposes only, the land is known as:

No situs IL

File No.: NCS-786782-MKE

- 1. Effective Date: October 26, 2020 (White Co., IL) and November 03, 2020 (Hamilton Co., IL)
- 2. Policy or Policies to be issued:
 - a. ALTA Owner's Policy IL: ALTA 2006 Owner's Policy \$1,000.00 Proposed Insured:

To be determined

b. ALTA Loan Policy

IL: ALTA 2006 Loan Policy

\$None

Amount:

Proposed Insured: None

3. The estate or interest in the title described or referred to in this commitment and covered herein is fee simple and title to the estate or interest in said land is at the effective date hereof vested in:

John W. Williams, as Trustee of the John W. Williams Revocable Trust, under provisions of a Trust Agreement Dated May 11, 2010 and Karen G. Williams, as Trustee of the Karen G. Williams Revocable Trust, under provisions of a Trust Agreement Dated May 11, 2010, and John Martin Williams, as tenants in common, as to Tracts I, II, III, IV;

John M. Williams, as to an undivided 3/4 interest, and John W. Williams, as Trustee of the John W. Williams Revocable Trust, under provisions of a Trust Agreement Dated May 11, 2010 and Karen G. Williams, as Trustee of the Karen G. Williams revocable Trust, under provisions of a Trust Agreement Dated May 11, 2010, as to an undivided 1/4 interest, as to Tract V;

John Martin Williams, as to Tracts VI, VII;

Lois A. Williams, as to an undivided 1/2 interest, and John Martin Williams, as to an undivided 1/2 interest, as to Tract VIII;

John W. Williams, as Trustee of the John W. Williams Revocable Trust, under provisions of a Trust Agreement Dated May 11, 2010 and Karen G. Williams, as Trustee of the Karen G. Williams Revocable Trust, under provisions of a Trust Agreement Dated May 11, 2010, as to Tracts IX, X, XI, XII, XIII, XIV; XV, XVI;

John W. Williams, as Trustee of the John W. Williams Revocable Trust, under provisions of a Trust Agreement Dated May 11, 2010 and Karen G. Williams, as Trustee of the Karen G. Williams revocable Trust, under provisions of a Trust Agreement Dated May 11, 2010, an undivided 1/2 interest; and John Martin Williams, an undivided 1/2 interest, as to Tract XVII;

John W. Williams, as Trustee of the John W. Williams Revocable Trust, under provisions of a Trust Agreement Dated May 11, 2010 and Karen G. Williams, as Trustee of the Karen G. Williams Revocable Trust, under provisions of a Trust Agreement Dated May 11, 2010, as to Tracts XVIII and XIX;

John W. Williams Revocable Trust Dated 5-11-2010 and Karen G. Williams Revocable Trust Dated 5-11-2010, as tenants in common, as to Tracts XX, XXI, XXII;

4. The land referred to in this Commitment is described as follows:

TRACT I:

TEN (10) ACRES OFF THE NORTH SIDE OF THE SOUTH EAST FOURTH OF THE NORTH EAST QUARTER AND THE SOUTH HALF OF THE NORTH EAST FOURTH OF THE NORTH EAST QUARTER (S/2 NE/4 NE/4) OF SECTION TWENTY-NINE (29), TOWNSHIP FIVE (5) SOUTH, RANGE EIGHT (8) EAST OF THE THIRD PRINCIPAL MERIDIAN, IN WHITE COUNTY, ILLINOIS.

TRACT II:

THE NORTHWEST (NW) QUARTER OF THE SOUTHWEST (SW) QUARTER OF SECTION TWENTY-ONE (21), TOWNSHIP FIVE (5) SOUTH, RANGE EIGHT (8) EAST OF THE THIRD PRINCIPAL MERIDIAN, WHITE COUNTY, ILLINOIS.

TRACT III:

THE SOUTH HALF OF THE SOUTH WEST QUARTER OF SECTION TWENTY-ONE (21), TOWNSHIP FIVE (5) SOUTH, RANGE EIGHT (8) EAST OF THE THIRD PRINCIPAL MERIDIAN, WHITE COUNTY, ILLINOIS.

TRACT IV:

THE NORTH HALF OF THE NORTHWEST QUARTER OF SECTION TWENTY-EIGHT (28), TOWNSHIP FIVE (5) SOUTH, RANGE EIGHT (8) EAST OF THE THIRD PRINCIPAL MERIDIAN, WHITE COUNTY, ILLINOIS.

TRACT V:

THE SOUTHEAST FOURTH (1/4) OF THE SOUTHWEST QUARTER OF SECTION TWENTY-TWO (22), TOWNSHIP FIVE (5) SOUTH, RANGE EIGHT (8) EAST OF THE THIRD PRINCIPAL MERIDIAN, WHITE COUNTY, ILLINOIS.

TRACT VI:

THE EAST HALF (E/2) OF THE SOUTHEAST QUARTER (SE/4) OF SECTION TWENTY-ONE (21); AND THE NORTH HALF (N/2) OF THE SOUTH HALF OF SECTION TWENTY-TWO (22), TOWNSHIP FIVE (5) SOUTH, RANGE EIGHT (8) EAST OF THE THIRD PRINCIPAL MERIDIAN, WHITE COUNTY, ILLINOIS.

TRACT VII:

THE SOUTHWEST OUARTER (SW/4) OF THE NORTHWEST OUARTER (NW/4) OF SECTION SIXTEEN (16), TOWNSHIP FIVE (5) SOUTH, RANGE EIGHT (8) EAST OF THE THIRD PRINCIPAL MERIDIAN, WHITE COUNTY, ILLINOIS, WHICH INCLUDES GOWDY ACRES AS SHOWN BY PLAT RECORDED IN DEED RECORD 269, PAGE 145 IN THE RECORDER'S OFFICE OF WHITE COUNTY, ILLINOIS, EXCEPT LOTS TWO (2), THREE (3), FOUR (4), FIVE (5), SIX (6) AND SEVEN (7) IN SAID GOWDY ACRES; AND EXCEPT A PART OF SAID SOUTHWEST QUARTER (SW/4) OF THE NORTHWEST OUARTER (NW/4) OF SECTION SIXTEEN (16), TOWNSHIP FIVE (5) SOUTH, RANGE EIGHT (8) EAST OF THE THIRD PRINCIPAL MERIDIAN, WHITE COUNTY, ILLINOIS, DESCRIBED AS FOLLOWS: COMMENCING AT THE SOUTHWEST CORNER OF THE SOUTHWEST QUARTER (SW/4) OF THE NORTHWEST QUARTER (NW/4) OF SAID SECTION SIXTEEN (16), THENCE NORTH ALONG THE WEST LINE OF THE SOUTHWEST QUARTER (SW/4) OF THE NORTHWEST OUARTER (NW/4) OF SAID SECTION 929.4 FEET TO THE POINT OF BEGINNING: THENCE NORTH TO THE NORTHWEST CORNER OF THE SOUTHWEST QUARTER (SW/4) OF THE NORTHWEST QUARTER (NW/4) OF SAID SECTION; THENCE EAST ALONG THE NORTH LINE OF THE SOUTHWEST QUARTER (SW/4) OF THE NORTHWEST QUARTER (NW/4) OF SAID SECTION A DISTANCE OF 420 FEET TO A POINT; THENCE SOUTH AND PARALLEL WITH THE WEST LINE OF THE SOUTHWEST OUARTER (SW/4) OF THE NORTHWEST OUARTER (NW/4) OF SAID SECTION TO A POINT WHICH LIES 929.4 FEET NORTH OF THE SOUTH LINE OF THE SOUTHWEST QUARTER (SW/4) OF THE NORTHWEST QUARTER (NW/4); THENCE WEST 420 FEET TO THE POINT OF BEGINNING.

TRACT VIII:

THE EAST HALF (E/2) OF THE NORTHWEST QUARTER (NW/4) OF THE NORTHEAST QUARTER (NE/4) OF SECTION THIRTY-THREE (33), TOWNSHIP FIVE (5) SOUTH, RANGE EIGHT (8) EAST OF THE THIRD PRINCIPAL MERIDIAN, IN WHITE COUNTY, ILLINOIS, EXCEPT TWENTY (20) FEET IN REGULAR FORM OFF THE EAST SIDE THEREOF, AND EXCEPT A TRACT DESCRIBED AS FOLLOWS: BEGINNING TWENTY (20) FEET WEST OF THE NORTHEAST CORNER OF SAID NORTHWEST QUARTER (NW/4) OF THE NORTHEAST QUARTER (NE/4); THENCE WEST 600 FEET; THENCE SOUTH 145 FEET; THENCE EAST 600 FEET; THENCE NORTH 145 FEET TO THE PLACE OF BEGINNING.

TRACT IX:

THE SOUTHEAST QUARTER (SE 1/4) OF THE SOUTHWEST QUARTER (SW 1/4) OF SECTION THIRTY-FOUR (34), TOWNSHIP FIVE (5) SOUTH, RANGE EIGHT (8) EAST OF THE THIRD PRINCIPAL MERIDIAN, WHITE COUNTY, ILLINOIS, EXCEPT THE FOLLOWING DESCRIBED

TRACT: BEGINNING AT THE SOUTHWEST CORNER OF THE SOUTH EAST FOURTH OF THE SOUTH WEST QUARTER OF SAID SECTION 34, THENCE EAST 500 FEET, THENCE NORTH 265 FEET, THENCE WEST 500 FEET, THENCE SOUTH 265 FEET TO THE PLACE OF BEGINNING.

TRACT X:

THE NORTHEAST QUARTER OF THE SOUTHWEST QUARTER OF SECTION THIRTY-FOUR (34), TOWNSHIP FIVE (5) SOUTH, RANGE EIGHT (8) EAST OF THE THIRD PRINCIPAL MERIDIAN, WHITE COUNTY, ILLINOIS.

TRACT XI:

THE SOUTH EAST FOURTH OF THE SOUTH EAST QUARTER OF SECTION SIXTEEN (16), TOWNSHIP FIVE (5) SOUTH, RANGE EIGHT (8) EAST OF THE THIRD PRINCIPAL MERIDIAN, CONTAINING 40 ACRES MORE OR LESS, SITUATED IN WHITE COUNTY, ILLINOIS.

TRACT XII:

THE EAST HALF SOUTHWEST QUARTER AND WEST HALF SOUTHEAST QUARTER, SECTION 15, TOWNSHIP 5 SOUTH, RANGE 8 EAST OF THE 3RD P.M., WHITE COUNTY, ILLINOIS; EXCEPT THE TRACT DESCRIBED AS BEGINNING AT AN IRON PIN, WHICH IS 460 FEET EAST AND 732 FEET NORTH OF THE SOUTHWEST CORNER OF THE SOUTHEAST QUARTER OF THE SOUTHWEST QUARTER OF SECTION 15, TOWNSHIP 5 SOUTH, RANGE 8 EAST OF THE THIRD PRINCIPAL MERIDIAN, SAID BEGINNING POINT BEING ON THE WEST SIDE OF AN ACCESS ROADWAY FROM THE STATE HIGHWAY TO THE TRACT HEREIN DESCRIBED; FROM SAID BEGINNING POINT RUN THENCE WEST 60 FEET TO AN IRON PIN; THENCE NORTH 13 DEGREES 08 MINUTES EAST 400 FEET TO AN IRON PIN ON THE WEST SIDE OF AN OLD ROADWAY; THENCE EAST 200 FEET TO AN IRON PIN; THENCE SOUTH 7 DEGREES 30 MINUTES EAST 350 FEET TO AN IRON PIN; THENCE WEST 280 FEET TO THE WEST SIDE OF THE ACCESS ROADWAY TO THE TRACT HEREIN DESCRIBED, THENCE SOUTH ON THE WEST SIDE OF SAID AN IRON PIN; BEING THE POINT OF BEGINNING, CONTAINING 2.21 ACRES, MORE OR LESS.

TRACT XIII:

THE SOUTHWEST QUARTER OF THE NORTHWEST QUARTER OF SECTION FOURTEEN (14), TOWNSHIP FIVE (5) SOUTH, RANGE EIGHT (8) EAST OF THE THIRD PRINCIPAL MERIDIAN, IN WHITE COUNTY, ILLINOIS, EXCEPT A PART THEREOF DESCRIBED AS FOLLOWS: BEGINNING AT A POINT 20 FEET EAST OF THE SOUTHWEST CORNER OF SAID SOUTHWEST QUARTER OF THE NORTHWEST QUARTER AND BEING ON THE EAST RIGHT-OF-WAY OF THE PUBLIC ROAD; THENCE NORTH 290 FEET ON THE EAST RIGHT-OF-WAY OF SAID ROAD TO AN IRON PIN; THENCE EAST 150.2 FEET TO A POINT, THENCE SOUTH 290 FEET TO THE SOUTH LINE OF SAID SOUTHWEST QUARTER OF THE NORTHWEST QUARTER, THENCE WEST 150.2 FEET TO THE PLACE OF BEGINNING, CONTAINING 1.0 ACRES, MORE OR LESS.

TRACT XIV:

THE NORTHWEST QUARTER OF THE NORTHEAST QUARTER AND A PART OF THE NORTHEAST QUARTER OF THE NORTHWEST QUARTER DESCRIBED AS FOLLOWS: BEGINNING AT THE NORTHEAST CORNER OF SAID NORTHEAST QUARTER OF THE NORTHWEST QUARTER, THENCE WEST 50 RODS, THENCE SOUTH 80 RODS, THENCE EAST 50 RODS, THENCE NORTH 80 RODS TO THE PLACE OF BEGINNING, ALL IN SECTION TWENTY-TWO (22), TOWNSHIP FIVE (5) SOUTH, RANGE EIGHT (8) EAST OF THE THIRD PRINCIPAL MERIDIAN, IN WHITE COUNTY, ILLINOIS.

TRACT XV:

THE NORTHWEST QUARTER OF THE NORTHWEST QUARTER; THE SOUTHWEST QUARTER OF THE NORTHWEST QUARTER; THIRTY (30) RODS EAST AND WEST IN REGULAR FORM OFF THE WEST SIDE OF THE NORTHEAST QUARTER OF THE NORTHWEST QUARTER EXCEPT THE FOLLOWING DESCRIBED REAL ESTATE: COMMENCING AT THE INTERSECTION OF THE WEST LINE OF SAID NORTHEAST QUARTER (NE/4) OF THE NORTHWEST QUARTER (NW/4) OF SECTION 22-5-8 AND THE SOUTH RIGHT-OF-WAY LINE OF ILLINOIS STATE HIGHWAY 14 AND THIS POINT BEING APPROXIMATELY SIXTY (60) FEET SOUTH OF THE CENTERLINE OF SAID ILLINOIS STATE HIGHWAY 14; THENCE IN AN EASTERLY DIRECTION ALONG SAID SOUTH RIGHT-OF-WAY LINE OF ILLINOIS STATE HIGHWAY 14 A DISTANCE OF 73.50 FEET TO A POINT AND THIS POINT BEING THE POINT OF BEGINNING; THENCE CONTINUING EASTERLY ALONG SAID SOUTH RIGHT-OF-WAY LINE OF ILLINOIS STATE HIGHWAY 14 A DISTANCE OF 466.50 FEET TO A POINT; THENCE IN A SOUTHERLY DIRECTION AND PARALLEL TO SAID WEST LINE OF THE NORTHEAST QUARTER (NE/4) OF THE NORTHWEST QUARTER (NW/4) OF SECTION 22-5-8 A DISTANCE OF 488.00 FEET TO A POINT; THENCE IN A WESTERLY DIRECTION AND PARALLEL TO SAID SOUTH RIGHT-OF-WAY LINE OF ILLINOIS STATE HIGHWAY 14 A DISTANCE OF 466.50 FEET TO A POINT ; THENCE IN A NORTHERLY DIRECTION AND PARALLEL TO SAID WEST LINE OF THE NORTHEAST QUARTER (NE/4) OF THE NORTHWEST QUARTER (NW/4) OF SECTION 22-5-8 A DISTANCE OF 488.00 FEET TO THE POINT OF BEGINNING, CONTAINING 5.00 ACRES, MORE OR LESS; AND THIRTY (30) RODS EAST AND WEST IN REGULAR FORM OFF THE WEST SIDE OF THE SOUTHEAST QUARTER OF THE NORTHWEST QUARTER, ALL IN SECTION TWENTY-TWO (22), TOWNSHIP FIVE (5) SOUTH, RANGE EIGHT (8) EAST OF THE THIRD PRINCIPAL MERIDIAN, IN WHITE COUNTY, ILLINOIS.

TRACT XVI:

THE EAST FIVE-EIGHTHS (5/8) OF THE SOUTHEAST FOURTH OF THE NORTHWEST QUARTER AND THE SOUTHWEST FOURTH OF THE NORTHEAST QUARTER, ALL IN SECTION TWENTY-TWO (22), TOWNSHIP FIVE (5) SOUTH, RANGE EIGHT (8) EAST OF THE THIRD PRINCIPAL MERIDIAN, IN WHITE COUNTY, ILLINOIS.

TRACT XVII:

THE NORTHWEST FOURTH OF THE SOUTHEAST QUARTER OF SECTION EIGHT (8), TOWNSHIP SIX (6) SOUTH, RANGE SEVEN (7) EAST OF THE THIRD PRINCIPAL MERIDIAN, HAMILTON COUNTY, ILLINOIS.

TRACT XVIII:

THE NORTHEAST QUARTER (NE 1/4) OF THE NORTHWEST QUARTER (NW 1/4) OF SECTION TEN (10), TOWNSHIP SIX (6) SOUTH, RANGE SEVEN (7) EAST O F THE THIRD PRINCIPAL MERIDIAN, EXCEPT 30 FEET OFF THE WEST SIDE THEREOF, CONTAINING 39 1/11TH ACRES, SITUATED IN HAMILTON COUNTY, ILLINOIS.

TRACT XIX:

A PART OF THE SOUTHEAST ONE-FOURTH (SE 1/4) OF THE NORTHWEST QUARTER (NW 1/4) OF SECTION TEN (10), TOWNSHIP SIX (6) SOUTH, RANGE SEVEN (7) EAST OF THE THIRD PRINCIPAL MERIDIAN, HAMILTON COUNTY, ILLINOIS, DESCRIBED BY METES AND BOUNDS AS FOLLOWS, TO-WIT: BEGINNING AT A STONE AT THE NORTHEAST CORNER (NE/C) OF THE SAID TRACT, THENCE WEST 70 RODS AND 5 LINKS TO A STONE, ON THE MCLEANSBORO AND SHAWNEETOWN ROAD AS NOW LOCATED AND SITUATED, THENCE SOUTH 22 DEGREES EAST 17 RODS AND 23 LINKS TO A STONE, THENCE NORTH 85 DEGREES EAST 67 RODS AND 22 LINKS TO THE STONE AT THE BEGINNING, CONTAINING FOUR ACRES, MORE OR LESS; EXCEPT THE FOLLOWING DESCRIBED TRACT: COMMENCING AT A WOODEN TIE-POST FOUND AT THE NORTHEAST CORNER OF SAID SOUTHEAST ONE-FOURTH OF THE NORTHWEST QUARTER OF SECTION 10-6-7; THENCE NORTH 90 DEGREES WEST ON AN ASSUMED BEARING ALONG THE NORTH LINE OF SAID SOUTHEAST ONE-FOURTH OF THE NORTHWEST QUARTER OF SECTION 10-6-7 A DISTANCE OF 647.72 FEET TO A 1/2 INCH DIAMETER REBAR SET AT THE NORTHEAST PROPERTY CORNER AND THIS POINT ALSO BEING THE POINT OF BEGINNING; THENCE CONTINUING NORTH 90 DEGREES WEST ALONG THE NORTH LINE OF SAID SOUTHEAST ONE-FOURTH OF THE NORTHWEST QUARTER OF SECTION 10-6-7 A DISTANCE OF 520.00 FEET TO A 1/2 INCH DIAMETER REBAR SET AT THE NORTHWEST PROPERTY CORNER IN THE CENTERLINE OF THE MCLEANSBORO AND SHAWNEETOWN ROAD AND THE CENTERLINE OF COUNTY ROAD 775 N; THENCE SOUTH 21 DEGREES 54 MINUTES 52 SECONDS EAST ALONG THE CENTERLINE OF SAID MCLEANSBORO AND SHAWNEETOWN ROAD A DISTANCE OF 283.92 FEET T O A 1/2 INCH DIAMETER REBAR SET AT THE SOUTHWEST PROPERTY CORNER IN THE CENTERLINE OF SAID MCLEANSBORO AND SHAWNEETOWN ROAD; THENCE NORTH 76 DEGREES 04 MINUTES 01 SECONDS EAST ALONG AN EXISTING FENCE LINE A DISTANCE OF 435.00 FEET TO A 1/2 INCH DIAMETER REBAR SET AT THE SOUTHEAST PROPERTY CORNER; THENCE NORTH 02

DEGREES 56 MINUTES 47 SECONDS WEST A DISTANCE OF 158.87 FEET TO THE POINT OF BEGINNING, CONTAINING 2.35 ACRES, MORE OR LESS.

TRACT XX:

THE SOUTHWEST QUARTER OF THE SOUTHEAST QUARTER OF SECTION 35, TOWNSHIP 5 SOUTH, RANGE 8 EAST OF THE THIRD PRINCIPAL MERIDIAN, WHITE COUNTY, ILLINOIS. ALSO, THE SOUTHEAST QUARTER OF THE SOUTHWEST QUARTER OF SAID SECTION 35, TOWNSHIP 5 SOUTH, RANGE 8 EAST OF THE THIRD PRINCIPAL MERIDIAN, IN WHITE COUNTY, ILLINOIS.

EXCEPT THE FOLLOWING:

A PART OF THE SOUTHEAST QUARTER OF THE SOUTHWEST QUARTER OF SECTION 35, TOWNSHIP 5 SOUTH, RANGE 8 EAST OF THE THIRD PRINCIPAL MERIDIAN, WHITE COUNTY, ILLINOIS, BEING MORE PARTICULARLY DESCRIBED AS FOLLOWS: COMMENCING AT THE SOUTHWEST CORNER OF SAID SOUTHEAST QUARTER OF THE SOUTHWEST QUARTER; THENCE EASTERLY ALONG THE SOUTH LINE OF SAID SOUTHEAST QUARTER OF THE SOUTHWEST QUARTER, A DISTANCE OF 726.0 FEET TO THE POINT OF BEGINNING; THENCE NORTH, A DISTANCE OF 259.0 FEET; THENCE EAST PARALLEL WITH THE SOUTH LINE OF SAID SOUTHEAST QUARTER OF THE SOUTHWEST QUARTER A DISTANCE OF 260 FEET; THENCE SOUTH A DISTANCE OF 259 FEET TO A POINT ON THE SOUTH LINE OF SAID SOUTHEAST QUARTER OF THE SOUTHWEST QUARTER THENCE WEST ALONG THE SOUTH LINE OF SAID SOUTHEAST QUARTER OF THE SOUTHWEST QUARTER A DISTANCE OF 260 FEET; THENCE SOUTH A DISTANCE OF 259 FEET TO A POINT ON THE SOUTH LINE OF SAID SOUTHEAST QUARTER OF THE SOUTHWEST QUARTER THENCE WEST ALONG THE SOUTH LINE OF SAID SOUTHEAST QUARTER OF THE SOUTHWEST QUARTER A DISTANCE OF 260 FEET TO THE POINT OF BEGINNING.

AND EXCEPTING: COMMENCING AT THE SOUTHWEST CORNER OF THE SOUTHEAST QUARTER OF THE SOUTHWEST QUARTER; THENCE EAST 540 FEET ALONG THE SOUTH LINE OF THE SOUTHEAST QUARTER OF THE SOUTHWEST QUARTER; THENCE NORTH 259 FEET; THENCE EAST 186 FEET; THENCE NORTH TO THE NORTH LINE OF THE SOUTHEAST QUARTER OF THE SOUTHWEST QUARTER; THENCE WEST ALONG THE NORTH LINE TO THE NORTHWEST CORNER OF THE SOUTHEAST QUARTER OF THE SOUTHWEST QUARTER; THENCE SOUTH ALONG THE WEST LINE OF THE SOUTHEAST QUARTER OF THE SOUTHWEST QUARTER, TO THE POINT OF BEGINNING, CONTAINING TWENTY-ONE (21) ACRES, MORE OR LESS, ALL SITUATED IN THE COUNTY OF WHITE, STATE OF ILLINOIS.

AND EXCEPTING: A PART OF THE SOUTHEAST QUARTER OF THE SOUTHWEST QUARTER OF SECTION 35, TOWNSHIP 5 SOUTH, RANGE 8 EAST OF THE THIRD PRINCIPAL MERIDIAN, WHITE COUNTY, ILLINOIS, BEING MORE PARTICULARLY DESCRIBED AS FOLLOWS: COMMENCING AT THE SOUTHWEST CORNER OF SAID SOUTHEAST QUARTER OF THE SOUTHWEST QUARTER; THENCE EASTERLY ALONG THE SOUTH LINE OF SAID SOUTHEAST QUARTER OF THE SOUTHWEST QUARTER, A DISTANCE OF 540 FEET TO THE POINT OF BEGINNING; THENCE NORTH, A DISTANCE 259 FEET; THENCE EAST PARALLEL WITH THE SOUTH LINE OF SAID SOUTHEAST QUARTER OF THE SOUTHWEST QUARTER A DISTANCE OF 186 FEET; THENCE SOUTH A DISTANCE OF 259 FEET TO A POINT ON THE SOUTH LINE OF SAID SOUTHEAST QUARTER OF THE SOUTHWEST QUARTER A DISTANCE OF 186 FEET; THENCE SOUTH A DISTANCE OF 259 FEET TO A POINT ON THE SOUTH LINE OF SAID SOUTHEAST QUARTER OF THE SOUTHWEST QUARTER A DISTANCE OF 186 FEET; THENCE WEST ALONG THE SOUTH LINE OF SAID SOUTHEAST QUARTER OF THE SOUTHWEST QUARTER A DISTANCE OF 186 FEET TO THE POINT OF BEGINNING.

TRACT XXI:

THE SOUTH EAST FOURTH OF THE NORTHEAST QUARTER OF SECTION TWO (2), SIX (6) SOUTH, RANGE EIGHT (8) EAST OF THE THIRD PRINCIPAL IN WHITE COUNTY, ILLINOIS.

THE WEST ONE-HALF OF THE NORTHEAST QUARTER OF SECTION 2, TOWNSHIP 6 SOUTH, RANGE 8 EAST OF THE THIRD PRINCIPAL MERIDIAN, WHITE COUNTY, ILLINOIS.

EXCEPT THE FOLLOWING:

A PART OF THE NORTHWEST QUARTER OF THE NORTHEAST QUARTER OF SECTION 2, TOWNSHIP 6 SOUTH, RANGE 8 EAST OF THE THIRD PRINCIPAL MERIDIAN, WHITE COUNTY,

ILLINOIS, BEING DESCRIBED AS FOLLOWS: COMMENCING AT THE SOUTHEAST CORNER OF THE SAID NORTHWEST QUARTER OF THE NORTHEAST QUARTER OF SECTION 2 ; THENCE NORTH 00 DEGREES 14 MINUTES 54 SECONDS EAST ON AN ASSUMED BEARING ALONG THE EAST LINE OF THE SAID NORTHWEST QUARTER OF THE NORTHEAST QUARTER A DISTANCE OF 8.61 FEET TO AN IRON PIN AND THE POINT OF BEGINNING; THENCE CONTINUING NORTH 00 DEGREES 14 MINUTES 54 SECONDS EAST A DISTANCE OF 277.39 FEET TO AN IRON PIN; THENCE SOUTH 89 DEGREES 52 MINUTES 04 SECONDS WEST PARALLEL WITH THE SOUTH LINE OF THE SAID NORTHWEST QUARTER OF THE NORTHEAST QUARTER A DISTANCE OF 435.00 FEET TO AN IRON PIN; THENCE SOUTH 00 DEGREES 14 MINUTES 54 SECONDS WEST PARALLEL WITH THE EAST LINE OF THE SAID NORTHWEST QUARTER OF THE NORTHEAST QUARTER A DISTANCE OF 277.39 FEET; THENCE NORTH 89 DEGREES 52 MINUTES 04 SECONDS EAST PARALLEL WITH THE SAID SOUTH LINE OF THE NORTHWEST QUARTER OF THE NORTHEAST QUARTER A DISTANCE OF 435.00 FEET TO THE POINT OF BEGINNING. SAID TRACT CONTAINING 2.77 ACRES, MORE OR LESS,

AND EXCEPTING; A PART OF THE NORTHWEST QUARTER OF THE NORTHEAST QUARTER OF SECTION 2, TOWNSHIP 6 SOUTH, RANGE 8 EAST OF THE THIRD PRINCIPAL MERIDIAN, WHITE COUNTY, ILLINOIS, BEING DESCRIBED AS FOLLOWS:

COMMENCING AT THE NORTHWEST CORNER OF THE SAID NORTHWEST QUARTER OF THE NORTHEAST QUARTER OF SECTION 2; THENCE EAST ALONG THE NORTH LINE OF THE SAID NORTHEAST QUARTER, 300 FEET TO THE POINT OF BEGINNING; THENCE CONTINUING EAST ALONG THE NORTH LINE OF THAT SAID NORTHEAST QUARTER, 30 FEET TO THE NORTHWEST CORNER OF A ONE ACRE TRACT OF LAND DESCRIBED IN DEED BOOK 317, PAGES 156 AND 157 OF THE WHITE COUNTY CLERK'S OFFICE; THENCE SOUTH ALONG THE WESTLINE OF SAID ONE ACRE TRACT, 209 FEET TO THE SOUTHWEST CORNER OF SAID TRACT; THENCE EAST ALONG THE SOUTH LINE OF SAID ONE ACRE TRACT, 209 FEET TO THE SOUTHEAST CORNER OF SAID TRACT; THENCE NORTH ALONG THE EAST LINE OF SAID ONE ACRE TRACT, 209 FEET TO THE NORTH LINE OF THE SAID NORTHEAST QUARTER; THENCE EAST ALONG THE SAID NORTH LINE OF THE NORTHEAST QUARTER, 25 FEET; THENCE SOUTH, PARALLEL WITH THE EAST LINE OF SAID ONE ACRE TRACT, 269 FEET THENCE WEST PARALLEL WITH THE SOUTH LINE OF SAID ONE ACRE TRACT, 264 FEET; THENCE NORTH PARALLEL WITH THE WEST LINE OF SAID ONE ACRE TRACT, 269 FEET TO THE POINT OF BEGINNING. SAID TRACT CONTAINING 0.63 ACRES MORE OR LESS.

AND EXCEPTING: A PART OF THE NORTHWEST FOURTH OF THE NORTHEAST QUARTER OF SECTION TWO (2), TOWNSHIP SIX (6) SOUTH, RANGE EIGHT (8) EAST OF THE THIRD PRINCIPAL MERIDIAN, IN WHITE COUNTY, ILLINOIS, DESCRIBED AS FOLLOWS: BEGINNING AT A POINT 330 FEET EAST OF THE NORTHWEST CORNER OF SAID NORTHWEST FOURTH OF THE NORTHEAST QUARTER OF SAID SECTION TWO (2), THENCE EAST 209 FEET, THENCE SOUTH 209 FEET, THENCE WEST 209 FEET, THENCE NORTH 209 FEET TO THE PLACE OF BEGINNING.

TRACT XXII:

THE SOUTHWEST QUARTER OF THE NORTHWEST QUARTER OF SECTION 1, TOWNSHIP 6 SOUTH, RANGE 8 EAST OF THE THIRD PRINCIPAL MERIDIAN, WHITE COUNTY, ILLINOIS;EXCEPT AS FOLLOWS: BEGINNING AT THE SOUTHEAST CORNER OF THE SOUTHWEST QUARTER OF THE NORTHWEST QUARTER OF SECTION 1; THENCE NORTH 700 FEET; THENCE WEST 400 FEET; THENCE SOUTH 700 FEET; THENCE EAST 400 FEET TO THE POINT OF BEGINNING.

TRACT XXIII:

THE SOUTHEAST QUARTER (SE/4) OF THE SOUTHEAST QUARTER (SE/4) OF SECTION FOUR (4), TOWNSHIP SIX (6) SOUTH, RANGE SEVEN (7) EAST OF THE THIRD PRINCIPAL MERIDIAN, HAMILTON COUNTY, ILLINOIS.

TRACT XXIV:

THE NORTH HALF (N/2) OF THE SOUTHWEST QUARTER (SW/4) OF THE SOUTHWEST QUARTER (SW/4) AND THE SOUTHEAST QUARTER (SE/4) OF THE SOUTHWEST QUARTER (SW/4), ALL IN

SECTION THREE (3) TOWNSHIP SIX (6) SOUTH, RANGE SEVEN (7) EAST OF THE THIRD PRINCIPAL MERIDIAN, HAMILTON COUNTY, ILLINOIS.

EXCEPTING THE FOLLOWING:

A PART OF THE SOUTHEAST QUARTER (SE/4) OF THE SOUTHWEST QUARTER (SW/4) OF SECTION THREE (3), TOWNSHIP SIX (6) SOUTH, RANGE SEVEN (7) EAST OF THE THIRD PRINCIPAL MERIDIAN, HAMILTON COUNTY, ILLINOIS, DESCRIBED AS FOLLOWS: COMMENCING AT THE INTERSECTION OF THE CENTERLINE OF COUNTY ROAD 4 AND THE CENTERLINE OF TOWNSHIP ROAD, 800N, THENCE EAST ALONG THE CENTERLINE OF COUNTY ROAD 800N APPROXIMATELY 730 FEET TO A POINT SOUTHWEST OF AN EXISTING WAYNE-WHITE ELECTRIC COOPERATIVE POLE, BEING THE POINT OF BEGINNING: FROM SAID POINT OF BEGINNING, THENCE APPROXIMATELY 177 FEET ALONG A LINE GENERALLY DESCRIBED AS NORTH 14 DEGREES EAST TO A STEEL ROD SET, WHICH STEEL ROD IS 12 FEET 8 INCHES FROM THE CORNER OF AN EXISTING 84' BY 84' MACHINE SHED TO THE NORTHWEST OF SAID ROD, AND WHICH ROD IS ALSO 12 FEET FROM THE CORNER OF AN EXISTING DOUBLE WIDE MANUFACTURED HOME TO THE SOUTHEAST OF SAID ROD, AND WHICH STEEL ROD IS APPROXIMATELY 169 FEET NORTH OF THE CENTERLINE OF COUNTY ROAD 800N THENCE 113 FEET 2 INCHES ALONG A LINE GENERALLY NORTH 77 DEGREES EAST TO A FENCE POST SET, WHICH IS APPROXIMATELY 151 FEET EAST AND 247 FEET NORTH OF THE ORIGINAL POINT OF BEGINNING; THENCE EAST 69 FEET 8 INCHES TO A FENCE POST SET; THENCE SOUTH 247 FEET TO THE CENTERLINE OF COUNTY ROAD 800N; THENCE WEST ALONG THE CENTERLINE OF COUNTY ROAD 800N APPROXIMATELY 220 FEET E INCHES TO THE POINT OF BEGINNING, SAID EXCEPTION CONTAINING 0.9998 OF AN ACRE, MORE OR LESS.

TRACT XXV:

THE SOUTH HALF (S/2) OF THE NORTHEAST QUARTER (NE/4) OF THE NORTHEAST QUARTER (NE/4) OF SECTION NINE (9), TOWNSHIP SIX (6) SOUTH, RANGE SEVEN (7) EAST OF THE THIRD PRINCIPAL MERIDIAN, HAMILTON COUNTY, ILLINOIS.

TRACT XXVI:

THE SOUTH HALF (S/2) OF THE SOUTHWEST QUARTER (SW/4) OF THE SOUTHWEST QUARTER (SW/4) SECTION THREE (3), TOWNSHIP SIX (6) SOUTH, RANGE SEVEN (7) EAST OF THE THIRD PRINCIPAL MERIDIAN, HAMILTON COUNTY, ILLINOIS.

EXCEPT THE FOLLOWING:

A PART OF THE SOUTH HALF OF THE SOUTHWEST QUARTER (SW/4) OF SECTION THREE (3), TOWNSHIP SIX (6) SOUTH, RANGE SEVEN (7) EAST OF THE THIRD PRINCIPAL MERIDIAN, HAMILTON COUNTY, ILLINOIS, DESCRIBED AS: BEGINNING AT THE INTERSECTION OF THE CENTERLINE OF THE NORTH/SOUTH COUNTY ROAD NO. 4 ON THE EAST SIDE OF THE SOUTHWEST QUARTER (SW/4) OF THE SOUTHWEST QUARTER (SW/4) AND THE CENTERLINE OF THE EAST/WEST TOWNSHIP ROAD LYING ALONG THE SOUTH LINE OF SECTION THREE (3), AS THE POINT OF BEGINNING: FROM SAID POINT OF BEGINNING, THENCE WEST 528 FEET TO AN IRON PIPE SET; THENCE NORTH 660 FEET TO AN IRON PIPE SET; THENCE EAST APPROXIMATELY 528 FEET TO THE CENTERLINE OF COUNTY ROAD NO. 4; THENCE SOUTH ALONG THE CENTERLINE OF COUNTY-ROAD NO. 4 APPROXIMATELY 660 FEET TO THE POINT OF BEGINNING, SAID EXCEPTION CONTAINING APPROXIMATELY 8 ACRES MORE OR LESS.

TRACT XXVII:

A PART OF THE SOUTH HALF OF THE SOUTHWEST QUARTER (SW/4) OF SECTION THREE (3), TOWNSHIP SIX (6) SOUTH, RANGE SEVEN (7) EAST OF THE THIRD PRINCIPAL MERIDIAN, HAMILTON COUNTY, ILLINOIS, DESCRIBED AS: BEGINNING AT THE INTERSECTION OF THE CENTERLINE OF THE NORTH/SOUTH COUNTY ROAD NO. 4 ON THE EAST SIDE OF THE SOUTHWEST QUARTER (SW/4) OF THE SOUTHWEST QUARTER (SW/4) AND THE CENTERLINE OF THE EAST/WEST TOWNSHIP ROAD LYING ALONG THE SOUTH LINE OF SECTION THREE (3), AS THE POINT OF BEGINNING: FROM SAID POINT OF BEGINNING, THENCE WEST 528 FEET TO AN IRON PIPE SET; THENCE NORTH 660 FEET TO AN IRON PIPE SET; THENCE EAST APPROXIMATELY 528 FEET TO THE CENTERLINE OF COUNTY ROAD NO. 4; THENCE SOUTH ALONG THE CENTERLINE OF COUNTY ROAD NO. 4 APPROXIMATELY 660 FEET TO THE POINT OF BEGINNING.

EXCEPT THE FOLLOWING:

A PART OF THE SOUTH HALF (S/2) OF THE SOUTHWEST QUARTER (SW/4) OF SECTION THREE (3), TOWNSHIP SIX (6) SOUTH, RANGE SEVEN (7) EAST OF THE THIRD PRINCIPAL MERIDIAN, HAMILTON COUNTY, ILLINOIS, DESCRIBED AS: COMMENCING AT THE INTERSECTION OF THE CENTERLINE OF THE NORTH/SOUTH COUNTY ROAD NO. 4 ON THE EAST SIDE OF THE SOUTHWEST QUARTER (SW/4) OF THE SOUTHWEST QUARTER (SW/4) AND THE CENTERLINE OF THE EAST/WEST TOWNSHIP ROAD 800N LYING ALONG THE SOUTH LINE OF SECTION THREE (3), THENCE NORTH ALONG THE CENTERLINE OF COUNTY ROAD 4 A DISTANCE OF APPROXIMATELY 660 FEET TO A POINT DUE EAST OF A WAYNE-WHITE ELECTRIC COOPERATIVE LINE POLE NORTH OF AN EXISTING MORTON BARN, BEING THE POINT OF BEGINNING: FROM SAID POINT OF BEGINNING, THENCE WEST, PASSING THROUGH SAID ELECTRIC POLE A DISTANCE OF 352 FEET TO A STEEL ROD SET FLUSH; THENCE SOUTH 247 FEET, PARALLEL WITH THE CENTERLINE OF COUNTY ROAD 4, TO A POINT; THENCE EAST 352 FEET MORE OR LESS TO THE CENTERLINE OF COUNTY ROAD 4; THENCE NORTH ALONG THE CENTERLINE OF COUNTY ROAD 4; THENCE NORTH ALONG THE CENTERLINE OF COUNTY ROAD 4; THENCE NORTH ALONG THE CENTERLINE OF COUNTY ROAD 4; THENCE NORTH ALONG THE CENTERLINE OF COUNTY ROAD 4; THENCE NORTH ALONG THE CENTERLINE OF COUNTY ROAD 4; THENCE NORTH ALONG THE CENTERLINE OF COUNTY ROAD 4; THENCE NORTH ALONG THE CENTERLINE OF COUNTY ROAD 4; THENCE NORTH ALONG THE CENTERLINE OF COUNTY ROAD 4; THENCE OF COUNTY ROAD 4; A DISTANCE OF 247 FEET, MORE OR LESS, TO THE POINT OF BEGINNING, SAID EXCEPTION CONTAINING 2 ACRES, MORE LESS.

TRACT XXVIII:

THE NORTH HALF (N/2) OF THE NORTHEAST QUARTER (NE/4) OF THE NORTHEAST QUARTER (NE/4) OF SECTION NONE (9), TOWNSHIP SIX (6) SOUTH, RANGE SEVEN (7) EAST OF THE THIRD PRINCIPAL MERIDIAN, HAMILTON COUNTY, ILLINOIS.

TRACT XXIX:

THE SOUTHWEST QUARTER (SW/4) OF THE SOUTHEAST QUARTER (SE/4) OF SECTION FOUR (4), TOWNSHIP SIX (6) SOUTH, RANGE SEVEN (7) EAST OF THE THIRD PRINCIPAL MERIDIAN, HAMILTON COUNTY, ILLINOIS.

TRACT XXX:

THE NORTHWEST QUARTER (NW/4) OF THE NORTHWEST QUARTER (NW/4) OF SECTION TEN (10), TOWNSHIP SIX (6) SOUTH, RANGE SEVEN (7) EAST OF THE THIRD PRINCIPAL MERIDIAN, HAMILTON COUNTY, ILLINOIS.

TRACT XXXI:

THE WEST PART OF THE NORTHEAST QUARTER (NE/4) OF THE NORTHWEST QUARTER (NW/4) OF SECTION TEN (10), TOWNSHIP SIX (6) SOUTH, RANGE SEVEN (7) EAST OF THE THIRD PRINCIPAL MERIDIAN, CONTAINING ONE (1) ACRE, MORE OR LESS, HAMILTON COUNTY, ILLINOIS.

TRACT XXXII:

THE NORTH NINE AND ONE-HALF (9.5) ACRES OF THE SOUTH NINETEEN (19) OF THE SOUTHWEST QUARTER (SW/4) OF THE SOUTHWEST QUARTER (SW/4) OF SECTION FOUR (4), TOWNSHIP SIX (6) SOUTH, RANGE SEVEN (7) EAST OF THE THIRD PRINCIPAL MERIDIAN, HAMILTON COUNTY, ILLINOIS.

TRACT XXXIII:

AN UNDIVIDED ONE-HALF INTEREST IN: THE SOUTHEAST QUARTER (SE/4) OF THE SOUTHWEST QUARTER (SW/4) OF SECTION FOUR (4), TOWNSHIP SIX (6) SOUTH, RANGE SEVEN (7) EAST OF THE THIRD PRINCIPAL MERIDIAN, HAMILTON COUNTY, ILLINOIS.

TRACT XXXIV:

THE NORTH NINE AND ONE-HALF (9.5) ACRES OF THE SOUTH TWENTY-EIGHT AND ONE-HALF (28.5) ACRES OF THE SOUTHWEST QUARTER (SW/4) OF THE SOUTHWEST QUARTER (SW/4) OF SECTION FOUR (4), TOWNSHIP SIX (6) SOUTH, RANGE SEVEN (7) EAST OF THE THIRD

PRINCIPAL MERIDIAN, HAMILTON COUNTY, ILLINOIS.

TRACT XXXV:

THE NORTHWEST QUARTER (NW/4) OF THE NORTHEAST QUARTER (NE/4) OF SECTION NINE (9), TOWNSHIP SIX (6) SOUTH, RANGE SEVEN (7) EAST OF THE THIRD PRINCIPAL MERIDIAN, HAMILTON COUNTY, ILLINOIS.

EXCEPT THE FOLLOWING:

A TRACT OF LAND DESCRIBED AS FOLLOWS; BEGINNING AT THE SOUTHWEST CORNER OF THE NORTHWEST QUARTER OF THE NORTHEAST QUARTER AS THE POINT OF BEGINNING, ALL IN SECTION 9, TOWNSHIP 6 SOUTH, RANGE 7 EAST OF THE THIRD PRINCIPAL MERIDIAN, HAMILTON COUNTY, ILLINOIS, THENCE EAST APPROXIMATELY 354 FEET TO A NOW-EXISTING DITCH THAT CROSSES THE EAST-WEST PUBLIC HIGHWAY AS NOW EXISTING; THENCE NORTH FOLLOWING THE CENTER OF A NORTH-SOUTH DITCH AND THE MEANDERINGS OF SAID DITCH A DISTANCE OF APPROXIMATELY 821 FEET, SAID POINT BEING AN INTERSECTION OF A NORTH-SOUTH DITCH, FLOWING INTO AN EAST-WEST DITCH, THENCE IN A NORTHWESTERLY DIRECTION, FOLLOWING THE CENTER OF A NOW-EXISTING DITCH AND THE MEANDERINGS OF SAID DITCH, TO THE NORTHWEST CORNER OF SAID NORTHWEST QUARTER OF THE NORTHEAST QUARTER; THENCE SOUTH TO THE POINT OF BEGINNING, SUBJECT TO THE RIGHT-OF-WAY FOR PUBLIC ROAD GRANT OF EASEMENT, SAID EXCEPTION CONTAINING APPROXIMATELY 8 ACRES, MORE OR LESS.

EXCEPTING FROM ALL PARCELS I THROUGH XXXV ANY INTEREST IN THE COAL, OIL, GAS AND OTHER MINERALS UNDERLYING THE LAND WHICH HAVE BEEN HERETOFORE CONVEYED OR RESERVED IN PRIOR CONVEYANCES, AND ALL RIGHTS AND EASEMENTS IN FAVOR OF THE ESTATE OF SAID COAL, OIL, GAS AND OTHER MINERALS, IF ANY.

THIS COMMITMENT IS VALID ONLY IF SCHEDULE B IS ATTACHED.

ALTA Commitment Schedule B

File No.: NCS-786782-MKE

If any document referenced herein contains a covenant, condition or restriction violative of 42USC 3604(c), such covenant, condition or restriction to the extent of such violation is hereby deleted.

REQUIREMENTS

The following requirements must be met:

- 1. Pay the agreed amounts for the interest in the land and/or the mortgage to be insured.
- 2. Pay us the premiums, fees and charges for the policy.
- 3. Documents satisfactory to us creating the interest in the land and/or the mortgage to be insured must be signed.
- 4. You must tell us in writing the name of anyone not referred to in this Commitment who will get an interest in the land or who will make a loan on the land. We may then make additional requirements or exception.
- 5. Disposition by foreclosure of mortgage for Real Estate Mortgage, Security Agreement, Assignment of Rents and Fixture Filing dated February 23, 2011 and recorded February 23, 2011 in Book 2011 Page 2278 in White County, Illinois, and recorded February 28, 2011 in Mortgage Record 190 Page 715 in Hamilton County, Illinois, made by The John W. Williams Revocable Trust under the Provisions of a Declaration of Trust dated 5-11-10, The Karen G. Williams Revocable Trust under the Provisions of a Declaration of Trust dated 5-11-10 and John M. Williams, to Harris N.A., to secure an indebtedness in the amount of \$4,383,000.00, and the terms and conditions thereof.

Modification Agreement dated March 2, 2012 made between The John W. Williams Revocable Trust, under provisions of a declaration of trust dated 5-11-10, The Karen G. Williams Revocable Trust, under provisions of a declaration of trust dated 5-11-10 and John M. Williams, and BMO Harris Bank N.A., successor by merger to Harris N.A., recorded May 4, 2012 in Book 2012 Page 5023 in White County, Illinois.

Amendment to Real Estate Mortgage, Security Agreement, Assignment of Rents and Fixture Filing dated February --, 2016 made between The John W. Williams Revocable Trust, under provisions of a declaration of trust dated 5-11-10, The Karen G. Williams Revocable Trust, under provisions of a declaration of trust dated 5-11-10 and John M. Williams, and BMO Harris Bank N.A., formerly known as Harris, N.A., recorded March 18, 2016 in Book 2016 Page 3172 in White County, Illinois and recorded March 9, 2016 as document 2016-00000361 in Hamilton County, Illinois.

Affects Tracts I to XXII

6. Disposition by foreclosure of mortgage for Real Estate Mortgage, Security Agreement and Assignment of Rents and Fixture Filing dated December 20, 2012 and recorded December 27, 2012 in Book 2012 Page 15939 in White County, Illinois, and recorded January 3, 2013 in Mortgage Record 2013-00000040 in Hamilton County, Illinois, made by The John W. Williams Revocable Trust under the provisions of a declaration of trust dated 5-11-10, The Karen G. Williams Revocable Trust under the provisions of a declaration of trust dated 5-11-10, and John M. Williams, to BMO Harris Bank, N.A., secure an indebtedness in the amount of \$1,854,000.00, and the terms and conditions thereof.

Affect Tracts I to XXII

7. Disposition by foreclosure of mortgage for Real Estate Mortgage, Security Agreement, Assignment of Rents and Fixture Filing dated December --, 2012 and recorded December 28, 2012 as document 2012-00007060 in Hamilton County, Illinois, made by The John W. Williams Revocable Trust under the Provisions of a Declaration of Trust dated 5-11-10, The Karen G. Williams Revocable Trust under the Provisions of a Declaration of Trust dated 5-11-10 and John M. Williams, to BMO Harris N.A., to secure an indebtedness in the amount of \$1,854,000.00, and the terms and conditions thereof.

Amendment to Real Estate Mortgage, Security Agreement, Assignment of Rents and Fixture Filing recorded March 9, 2016 as document 2016-00000360.

Affects Tracts XXIII to XXXV

8. Disposition by foreclosure of mortgage for UCC Financing Statement from The Karen G. Williams Revocable Trust, under provisions of a declaration of trust dated 5-11-10, Debtor, to Harris N.A., Secured Party, recorded February 23, 2011 in Book 2011 Page 2315 in White County, Illinois, and recorded February 28, 2011 in Mortgage Record 190 Page 752 in Hamilton County, Illinois.

Amendment recorded December 29, 2015 in Book 2015 Page 17961 in White County, Illinois and recorded December 29, 2015 as document 2015-009756 in Hamilton County, Illinois.

Continuation recorded October 15, 2020 in Book 2020, Page 11781 in White County, Illinois and recorded October 20, 2020 as document 2020-000017 in Hamilton County, Illinois.

Affects Tracts I to XXII

9. Disposition by foreclosure of mortgage for UCC Financing Statement from The John W. Williams Revocable Trust, under provisions of a declaration of trust dated 5-11-10, Debtor, to Harris N.A., Secured Party, recorded February 23, 2011 in Book 2011 Page 2326 in White County, Illinois, and recorded February 26, 2011 in Mortgage Record 190 Page 763 in Hamilton County, Illinois.

Amendment recorded December 29, 2015 in Book 2015 Page 17949 in White County, Illinois and recorded December 29, 2015 as document 2015-009755 in Hamilton County, Illinois.

Continuation recorded January 19, 2016 in Book 2016 Page 874 in White County, Illinois and recorded December 30, 2015 as document 2015-009758 in Hamilton County, Illinois.

Amendment recorded January 21, 2016 in Book 2016 Page 965 in White County, Illinois and recorded December 30, 2015 as document 2015-009759 in Hamilton County, Illinois.

Continuation recorded October 15, 2020 in Book 2020, Page 11738 in White County, Illinois.

Affects Tracts I to XXII

10. Disposition by foreclosure of mortgage for UCC Financing Statement from John Martin Williams, Debtor, to Harris N.A., Secured Party, recorded February 23, 2011 in Book 2011 Page 2337 in White County, Illinois, and recorded February 28, 2011 in Mortgage Record 190 Page 774 in Hamilton County, Illinois.

Amendment recorded December 29, 2015 in Book 2015 Page 17973 in White County, Illinois and recorded December 29, 2015 as document 2015-009757 in Hamilton County, Illinois.

Amendment recorded February 2, 2016 in Book 2016 Page 1326 in White County, Illinois.

Continuation recorded February 4, 2016 in Book 2016 Page 1401 in White County, Illinois and recorded February 16, 2016 as document 2016-009771 in Hamilton County, Illinois.

Affects Tracts I to XXII

11. Disposition by foreclosure of mortgage for UCC Financing Statement from The John W. Williams Revocable Trust Under the Provisions of a Declaration of Trust dated 5-11-10, Debtor, and BMO Harris Bank, N.A., Secured Party, recorded December 28, 2012 as document 2012-009668 in Hamilton County, Illinois.

Affects Tracts XXIII to XXXV

12. Disposition by foreclosure of mortgage for UCC Financing Statement from The Karen G. Williams Revocable Trust Under the Provisions of a Declaration of Trust dated 5-11-10, Debtor, and BMO Harris Bank, N.A., Secured Party, recorded December 28, 2012 as document 2012-009669 in Hamilton County, Illinois.

Affects Tracts XXIII to XXXV

13. Furnish evidence of correction for the legal description for Tract XXII as shown on Warranty Deed recorded February 23, 2011 in Book 2011 Page 2266, Quit Claim Deed recorded February 23, 2011 in Book 2011 Page 2272, Mortgage recorded December 28, 2011 in Book 2011 Page 2278, Mortgage recorded December 27, 2012 in Book 2012 Page 15939. Said legal description appears to be defective in that it is unclear as to what land was intended to be conveyed.

Affects Tract XXII

14. Furnish evidence of correction for the legal description for Tract XXXI as shown on Trust Grantor Deed recorded December 28, 2012 as document 2012-00007059 and Mortgage recorded December 28, 2012 as document 2012-00007060. Said legal description appears to be defective in that it is ambiguous as to the location of the one acre parcel in the Northeast Quarter of the Northeast Quarter of Section 10, Township 6 South, Range 7 East of the Third Principal Meridian, Hamilton County, Illinois.

Affects Tract XXXI

- 15. The proceeding in Case No. 17-CH-10 to foreclose the lien of Mortgages recorded in Book 2011 Page 2278 in White County, Illinois, and recorded February 28, 2011 in Mortgage Record 190 Page 715 in Hamilton County, Illinois; recorded in Book 2012 Page 15939 in White County, Illinois, and recorded January 3, 2013 in Mortgage Record 2013-00000040 in Hamilton County, Illinois; and recorded as document 2012-00007060 in Hamilton County, Illinois has been examined and the following is noted:
 - (a) Our Policy when issued will be made subject to direct attack upon the decrees and orders entered in the proceeding.
 - (b) Notice of Foreclosure recorded March 13, 2017 in in Book 2017 Page 2243 in the Recorder's Office of White County, Illinois, and recorded April 10, 2017 as document 2017-00000714 in Hamilton County, Illinois.
 - (c) Proper service of process should be had upon the following named parties defendant:

All Defendants

- (d) Defects, if any:
 - (1) Lois A. Williams, record owner of Tract VIII., is not named as a Defendant.

(2) Mortgage recorded in Book 2012 Page 15939 in White County, Illinois and Mortgage Record 2013-00000040 in Hamilton County, Illinois was not included in the Complaint for Foreclosure.

(3) The defects in the legal descriptions for Tract XXII and Tract XXXI, shown at Requirements 13 and 14, have not been cured.

Note: Attention is directed to the provisions in Section 2410 of the Federal Judicial Code requiring that any action to foreclose a mortgage naming the United States as a party under the Section must seek a judicial sale. In the event title is derived through the proceeding without such sale, the proceeding will have no effect on any rights in the land the United States may presently have or hereafter may acquire prior to expiration of the redemption period.

Note: The proceeding will not affect the exceptions noted herein at nos. 6, 13 and 14 of Schedule B Requirements; 1-6 Schedule B Part One; 1-54 Schedule B Part Two and our Policy when issued will be subject to said requirements or exceptions unless satisfactory disposition thereof is otherwise made.

16. Proceedings pending in the United States Bankruptcy Court, Southern District Illinois (Benton), Case No. 18-40394-lkg on a petition filed in re bankruptcy of John Martin Williams, Karen Gene Williams and John Walter Williams, bankrupt.

Note: Jointly administered with Case No. 18-40393-lkg.

Note: We should be furnished a certified copy of the petition and order authorizing the sale of the subject land or authorizing the mortgagor (bankrupt) to incur new indebtedness and to execute the mortgage we are asked to insure. The Company reserves the right to make further requirements and/or exceptions upon review of said documentation.

Note: We have not made a complete examination of said proceedings.

17. We find of record a Warranty Deed in Lieu of Foreclosure recorded October 22, 2020 in Book 2020, Page 12128 in White County, Illinois and recorded October 22, 2020 as document 2020-

00001673 in Hamilton County, Illinois. We should be furnished information as to the relationship between the grantor(s) and grantee on said Deeds.

The Company's agreement to issue a policy to the proposed insured will be based on the facts and circumstances which exist at the time the deed comes out of escrow. The facts and circumstances include, but are not limited to, the following:

1. Any existing or threatened litigation involving the borrower;

2. Any claims or litigation involving other creditors of the borrower;

3. Filing of bankruptcy by the borrower or any threat or knowledge that the borrower may file or be forced into bankruptcy;

4. Notice from or knowledge regarding borrower's intent with respect to the transaction;

5. Any change to existing statutory or case law that Would cause the Company to believe the transaction may not be upheld;

6. Modifications to the loan documents, forbearance agreements or any other agreements or documents between borrower and lender;

7. Value of the property at the time the deed comes out of escrow relative to the value of the property at the inception of the transaction;

8. The amount of the outstanding debt at the time the deed comes out of escrow relative to the value of the property; and

9. Knowledge of conflicting demands with respect to the deed coming out of escrow.

18. Furnish evidence of correction to Warranty Deed in Lieu of Foreclosure recorded 22, 2020 in Book 2020, Page 12128 in White County, Illinois, and recorded October 22, 2020 as document 2020-00001673 to correct the following:

(a) The legal description for Tract XXII. Said legal description appears to be defective in that it is unclear as to what land was intended to be conveyed.

(b) The legal description for Tract XXXI. Said legal description appears to be defective in that it is ambiguous as to the location of the one acre parcel in the Northeast Quarter of the Northeast Quarter of Section 10, Township 6 South, Range 7 East of the Third Principal Meridian, Hamilton County, Illinois.

(c) Grantor for Parcel XIV is not shown correctly; the deed shows "Parcel XI" twice.

(d) The interest of Lois A. Williams for a 1/2 interest in Parcel VIII was not conveyed.

19. Prior to closing, the Company must confirm whether the county recording office in which the Land is located has changed its access policies due to the COVID-19 outbreak. If recording has been restricted, specific underwriting approval is required; and, additional requirements or exceptions may be made.

ALTA Commitment Schedule B

File No.: NCS-786782-MKE

This commitment, and policy when issued, does not insure against loss or damage, and the Company will not pay costs, attorneys' fees, or expenses that arise by reason of:

EXCEPTIONS FROM COVERAGE

Part One:

- 1. Right or claims of parties in possession not shown by the public records.
- 2. Easements, or claims of easements, not shown by the public records.
- 3. Any encroachments, encumbrance, violation, variation or adverse circumstance affecting title that would be disclosed by an accurate and complete survey of the land pursuant to the "Minimum Standards of Practice," 68 Ill. Admin. Code, Sec. 1270.56(b)(6)(P) for residential property or the ALTA/NSPS land title survey standards for commercial/industrial property.
- 4. Any lien, or right to lien, for services, labor, or material heretofore or hereafter furnished, imposed by law and not shown by the public records.
- 5. Taxes, or special assessments, if any, not shown as existing liens by the public records.
- 6. Loss or damage by reason of there being recorded in the public records, any deeds, mortgages, lis pendens, liens or other title encumbrances subsequent to the Commitment date and prior to the effective date of the final Policy.

Part Two:

1. (A) General real estate taxes for the year(s) 2019, 2020 and subsequent years.

The 2018 taxes are paid.

Taxes for the year(s) 2019 and 2020 are not yet ascertainable or payable.

Note: If applicable, an original tax bill must be presented if taxes are to be paid at time of closing.

Permanent Index Numbers: (White Co., IL)

12-29-200-006 Affects part of Tract I, \$87.84 12-29-200-005 Affects remainder of Tract I, \$248.10 12-21-300-001 Affects Tract II, \$236.90 12-21-300-003 Affects Tract III, \$766.26 12-28-100-001 Affects Tract IV, \$919.40 12-22-300-005 Affects Tract V, \$264.72 12-21-400-002 Affects part of Tract VI, \$551.12 12-22-300-001 Affects part of Tract VI, \$1,504.16 12-22-400-001 Affects remainder of Tract VI, \$621.40 12-16-151-010 Affects part of Tract VII, \$201.74 12-33-200-007 Affects part of Tract VIII and other property, \$19.48 12-33-200-008 Affects remainder of Tract VIII and other property, \$113.96 12-16-151-007 Affects remainder of Tract VII, \$64.60 12-34-300-005 Affects Tract IX, \$278.18 12-34-300-002 Affects Tract X, \$356.18 12-16-400-004 Affects Tract XI, \$2,120.66 12-15-300-006 Affects part of Tract XII, \$658.06 12-15-400-001 Affects remainder of Tract XII, \$900.52 12-14-100-004 Affects Tract XIII, \$401.46 12-22-200-001 Affects part of Tract XIV, \$451.10 12-22-100-002 Affects remainder of Tract XIV, part of Tract XV and other property, \$5,652.28 12-22-100-001 Affects part of Tract XV, \$1,354.62 12-22-100-003 Affects remainder of Tract XV, \$62.78 12-22-100-004 Affects part of Tract XVI, \$240.46 12-22-200-002 Affects remainder of Tract XVI, \$443.06 12-35-400-002 Affects part of Tract XX, \$219.60 12-35-300-019 Affects remainder of Tract XX, \$117.30 17-02-200-004 Affects part of Tract XXI, \$294.82 17-02-200-008 Affects remainder of Tract XXI, \$700.40 17-01-100-003 Affects Tract XXII, \$220.30

(B) General real estate taxes for the year(s) 2019, 2020 and subsequent years.

The first installment of the 2019 taxes was due September 16, 2020 and is delinquent, subject to penalty and interest.

The final installment of the 2019 taxes was due October 16, 2020 and is delinquent, subject to penalty and interest.

Taxes for the year(s) 2019 and 2020 are not yet ascertainable or payable.

Note: If applicable, an original tax bill must be presented if taxes are to be paid at time of closing.

Permanent Index Numbers: (Hamilton Co., IL)

12-08-400-001 Affects Tract XVII First: \$292.15 not paid; Final: \$292.15 not paid

12-10-100-002 Affects Tracts XVIII and XIX First: \$252.00 not paid; Final: \$252.00 not paid

12-04-400-002 Affects Tracts XXIII and XXIX First: \$448.77 not paid; Final: \$448.77 not paid

12-03-300-011 Affects Tracts XXIV and XXVI First: \$1,009.54 not paid; Final \$1,009.54 not paid

12-09-200-002 Affects Tracts XXV, XXVIII and XXXV First: \$555.39 not paid; Final: \$555.39 not paid

12-03-300-009 Affects Tract XXVII First: \$21.58 not paid; Final: \$ 21.58 not paid

12-10-100-001 Affects Tracts XXX and XXXI First: \$265.15 not paid; Final: \$265.15 not paid

12-04-300-003 Affects Tracts XXXII and XXXIV First: \$42.96 not paid; Final: \$42.96 not paid

12-04-300-002 Affects Tract XXXIII First: \$333.11 not paid; Final: \$333.11 not paid

- 2. Dedication of Right of Way for Public Road Purposes dated September 12, 1923 from William T. Jordan and Nellie B. Jordan, his wife, Grantors to The State of Illinois, Grantee, recorded February 2, 1924 in Deed Record 109 Page 178 in White County, Illinois. Affects Tract XI.
- 3. Dedication of Right of Way for Public Road Purposes dated December 13, 1926 from Ralph W. Jordan and Florence R. Jordan, Grantors to the People of the State of Illinois, Grantee, recorded February 7, 1927 in Deed Record 109 Page 222 in White County, Illinois. Affects Tract VII.
- 4. Dedication of Right of Way for Public Road Purposes dated June 18, 1927 from Herman Frymire and Beulah Frymire, his wife, Grantors to the People of the State of Illinois, Grantee, recorded August 11, 1927 in Deed Record 117 Page 6 in White County, Illinois. Affects Tract IV.
- 5. Agreement Concerning Land for Borrow Pits dated August 11, 1927 between Herman and Beulah Frymire, husband wife, party of the first part and the State of Illinois, party of the second part, recorded August 23, 1927 in Deed Record 117 Page 42 in White County, Illinois. Affects Tract IV.
- 6. Dedication of Right of Way for Public Road Purposes dated August 8, 1927 from Illinois Midwest Joint Stock Land Bank of Edwardsville, Illinois, Grantor to the People of the State of Illinois, Grantee, recorded September 27, 1927 in Deed Record 117 Page 54 in White County, Illinois. Affects Tract II.

- 7. Dedication of Right of Way for Public Road Purposes dated August 11, 1927 from Herman Frymire, Guardian for Mary Eloise Frymire, Grantor to the People of the State of Illinois, Grantee, recorded August 23, 1927 in Deed Record 117 Page 41 in White County, Illinois. Affects Tract III.
- 8. Quit Claim Deed for Public Road Purposes dated November 5, 1928 from Ralph Jordan and Florence S. Jordan, Grantors to The Commissioner of Highways of Enfield Township, recorded November 7, 1928 in Deed Record 114 Page 137 in White County, Illinois. Affects Tract VII.
- 9. Right of Way from Herman Frymire and Beulah Frymire, his wife, Grantors to Illinois Pipe Line Co., Grantee, recorded July 10, 1940 in Deed Record 154 Page 295 in White County, Illinois. Affect Tracts III & IV.
- 10. Right of Way from S. M. Trousdale and Bertha M. Trousdale, husband and wife, Grantors to The Illinois Pipe Line Company, Grantee, recorded July 10, 1940 in Deed Record 154 Page 297 in White County, Illinois. Affect Tracts XIV and XV.
- 11. Right of Way dated July 31, 1940 from Eva Williams, Grantor to The Illinois Pipe Line Company, Grantee, recorded August 17, 1940 in Deed Record 156 Page 195 in White County, Illinois. Affects Tract VI.
- 12. Right of Way dated August 5, 1940 from W.T. Jordan and Nellie Jordan, his wife, Grantors to The Illinois Pipe Line Company, Grantee, recorded August 26, 1940 in Deed Record 156 Page 264 in White County, Illinois. Affects Tract XI.
- 13. Right of Way dated September 11, 1940 from Willard Allen and Gladys Allen, his wife, Grantors to R. Hal Compton Crude Oil Purchasing Co., Grantee, recorded January 2, 1943 in Deed Record 159 Page 566 in the Recorder's Office of White County, Illinois. Affects Tract X.
- 14. Dedication of Right of Way for Public Road Purposes dated June 28, 1952 from Joseph Z. Pierce and Catherine E. Pierce, husband and wife, Grantors to The State of Illinois, Grantee, recorded August 30, 1952 in Deed Record 138 Page 132 in White County, Illinois. Affects Tract XV.
- 15. Grant of Easement dated April 5, 1953 from J. Bert Gowdy and Ruby Gowdy, Grantors to C.F. Rebstock, Bertis B. Williams and Stanley S. Edmister, Grantees, recorded July 21, 1953 in Deed Record 199 Page 56 in White County, Illinois. Affects Tract VII.
- 16. Right of Way Easement dated July 20, 1959 from Herman F. Staley and Edith N. Staley, his wife, Grantors to Ashland Oil & Refining Co., Grantee recorded July 24, 1959 in Deed Record 216 Page 104 in White County, Illinois. Affects Tracts XX & XXI.
- 17. Assignment of Rights of Way dated December 16, 1959 from The Ohio Oil Company, Grantor to Marathon Pipe Line Company, Grantee, recorded February 22, 1960 in Deed Record 216 Page 380 in White County, Illinois. Assigns Right of Way recorded in Deed Record 156 Page 264 in White County, Illinois and Right of Way recorded in Deed Record 154 Page 297. Affects Tracts XI, XIV and XV.
- 18. Right of Way dated September 21, 1961 from Lucy Wilson and Rachel Newman, Grantors to General Telephone Company of Illinois, Grantee, recorded December 11, 1961 in Deed Record 220 Page 543 in White County, Illinois. Affects Tract XIII.
- 19. Right of Way dated February 1, 1971 from Hazel Williams, Grantor to General Telephone Company of Illinois, Grantee, recorded February 22, 1971 in Deed Record 243 Page 470 in White County, Illinois. Affects Tract VIII.

- 20. Right of Way dated February 23, 1971 from Joyce A. Frymire, Grantor to General Telephone Company, Grantee, recorded April 5, 1971 in Deed Record 243 Page 726 in White County, Illinois. Affects Tract IV.
- 21. Right of Way dated February 23, 1971 from Beluah Frymire, Grantor to General Telephone Company, Grantee, recorded April 5, 1971 in Deed Record 243 Page 727 in White County, Illinois. Affects Tracts II & III.
- 22. Right of Way dated February 25, 1971 from Harry A. Veatch and Myrtle M. Veatch, Grantors to General Telephone Company of Illinois, Grantee, recorded April 5, 1971 in Deed Record 243 Page 739 in White County, Illinois. Affects Tract VIII.
- 23. Right of Way dated May 1, 1971 from Clark Williams, Executor et al, Grantors to General Telephone Company of Illinois, Grantee, recorded June 4, 1971 in Deed Record 244 Page 479 in White County, Illinois. Affects Tract VI.
- 24. Easement dated January 10, 1978 from Willard Allen and Gladys Allen, Grantors to General Telephone Company of Illinois, Grantee, recorded February 2, 1978 in Deed Record 265 Page 15 in White County, Illinois. Affects Tract IX.
- 25. Easement dated November 28, 1978 from Ruby W. Gowdy, James Robert Gowdy and Mary Beth Gowdy, Grantors to Illinois Power Company, Grantee, recorded January 10, 1979 in Deed Record 268 Page 496 in White County, Illinois. Affects Tract VII.
- 26. Right of Way Grant dated November 9, 1978 from Ruby W. Gowdy, James Robert Gowdy and Mary Beth Gowdy, Grantors to Farm Bureau Oil Company, Inc., Grantee, recorded January 17, 1979 in Deed Record 268 Page 541 in White County, Illinois. Affects Tract VII.
- 27. Easement dated April 14, 1980 from Eva Williams Estate Trust #7, Grantor to General Telephone Company of Illinois, Grantee, recorded April 25, 1980 in Deed Record 272 Page 29 in White County, Illinois. Affects Tract VI.
- 28. Right of Way Easement dated January 12, 1983 from Gerald N. Healy and Ruth L. Healy, Grantors to General Telephone Company of Illinois, Grantee, recorded March 24, 1983 in Deed Record 279 Page 303 in White County, Illinois. Affects Tract XI.
- 29. Right of Way Easement dated February 4, 1985 from John W. Williams, Grantor to General Telephone Company of Illinois, Grantee, recorded March 11, 1985 in Deed Record 284 Page 179 in White County, Illinois. Affects Tract XIV.
- 30. Right of Way dated February 20, 1986 from Ruby Gowdy, Grantor to the Village of Enfield, Grantee, recorded March 12, 1986 in Deed Record 289 Page 151 in White County, Illinois. Affects Tract VII.
- 31. Right of Way Easement dated September 6, 1988 from Larry E. Staley and Mary Sue Staley, husband and wife, Grantors to Wayne White Counties Electric Cooperative, Grantee recorded October 6, 1988 in Deed Record 303 Page 222 in White County, Illinois. Affect Tract XXII.
- 32. Dedication for Right of Way for Public Road Purposes dated September 17, 1990 from Gerald K. Healy, signed Gerald N. Healy, Grantor to County of White, Grantee, recorded September 20, 1990 in Deed Record 317 Page 218 in White county, Illinois. Affects Tract XI.

- 33. Right-of-Way Easement dated May 20, 1991 and recorded December 5, 1991, in Misc. Book 175 Page 262 in Hamilton County, Illinois, in favor of Hamilton County Water District. Affects Tract XVII-XIX.
- 34. Right-of-Way Easement dated May 20, 1991 from Opal Mayberry, Grantor to Hamilton County Water District, Grantee, recorded April 7, 1992 in Misc. Record 176 Page 397 in Hamilton County, Illinois. Covers land in Pt. SWSW 3-6-7, Pt. NWNW 10-6-7 and Pt. N/2NE 9-6-7.
- 35. Reservations for water well, right of access and easement for utilities as disclosed in Warranty Deed dated May 20, 1988 from James Edward Bleeks and Mary Clo Bleeks, husband and wife, Grantors, to John W. Williams and Karen Williams, Grantees, recorded January 31, 1991 in Deed Book 320 Page 5. Affects Tract XII.
- 36. Right of Way dated May 28, 1991 from Ruby Gowdy, Grantor to GTE North Incorporated, Grantee, recorded July 1, 1991 in Deed Record 323 Page 11 in White County, Illinois. Affects Tract VII.
- 37. Assignment of Rights of Way and Easements dated December 1, 1993 from Ashland Oil, Inc., Assignor to Countrymark, Inc., Assignee, recorded March 30, 1994 in Deed Record 347 Page 185 in White County, Illinois; assigns Right of Way recorded September 11, 1940 in Deed Record 169 Page 566 and Right of Way recorded July 24, 1959 in Deed Record 216 Page 104. Affects Tracts X, XX and XXI.
- 38. Easement Grant dated September 30, 1996 made by Joyce Frymire, Grantor, to GTE North Incorporated, Grantee, recorded January 7, 1997 in Deed Record 370 Page 51 in White County, Illinois. Affects Tracts II and III.
- 39. Right of Way Easement dated December 27, 1996 from Willard A. Allen (deceased) and Gladys B. Allen and Gary Joe Allen and Diana L. Allen, Grantors to Brownsville Water Project Phase I, Grantee, recorded February 5, 1998 in Deed Record 379 Page 195 in White County, Illinois. Affects Tract IX.
- 40. Right of Way Easement dated December 27, 1996 from Gary Joe Allen and Diana L. Allen, Grantors to Brownsville Water Project Phase I, Grantee, recorded February 5, 1998 in Deed Record 379 Page 197 in White County, Illinois. Affects Tract IX.
- 41. Right of Way Easement dated January 8, 1997 from Edith N. Staley and Larry E. Staley, Grantors to Brownsville Water Project Phase I, Grantee recorded February 5, 1998 in Deed Record 379 Page 181 in White County, Illinois. Affects Tract XX.
- 42. Right of Way Easement dated January 8, 1997 from Mary Sue Staley, Grantor to Brownsville Water Project Phase I, Grantee recorded February 5, 1998 in Deed Record 379 Page 183 in White County Illinois. Affects Tract XX.
- 43. Right of Way Easement dated July 27, 2001 from Gary Joe Allen and Diana L. Allen, Grantors to Brownsville Water Project Phase II, Grantee, recorded October 15, 2001 in Misc. Record 128 Page 155 in White County, Illinois. Affects Tract IX.
- 44. Easement dated October 19, 2009 from John W. Williams and Karen G. Williams, husband and wife, Grantors to Illinois Power Company, Grantee, recorded October 19, 2009 in Book 2009 Page 11614 in White County, Illinois. See record for further particulars. Affects Tract XI.

- 45. Subject to an Easement and Right of Way Thirty (30) feet in regular form off the entire East side of the North East Fourth of the North West Quarter and Thirty (30) feet in regular form off the entire East side of the South East Fourth of the North West Quarter, all in Section Thirty-four (34), Township Five (5) South, Range Eight (8) East of the Third Principal Meridian, in White County, Illinois, recorded in Deed Record 301 Page 327 in White County, Illinois. Affects Tract X.
- 46. A 30 foot wide easement over, under and across a part of the Northwest Quarter of the Northeast Quarter of said Section 2 being described as follows: The East line of said easement being the East line of the said Northwest Quarter of the Northeast Quarter of Section 2: the West line of said easement being a line 30 feet distant measured perpendicular to and West of the said East line of the Northwest Quarter of the Northeast Quarter; the North line of said easement being the South right-of-way line of the existing East-West public road which lies along the North line of the said Northwest Quarter of the Northeast Quarter; the South line of said easement being a line 286.00 feet North of the South line of the said Northwest Quarter of the Northeast Quarter, and coinciding with the North line of the previously described 2.77 acre tract, as disclosed by Warranty Deed dated December 29, 2009 made by Larry Staley and Leona Staley, Grantors, and John and Karen Williams, Grantees, recorded February 23, 2011 in Book 2011 Page 2266. Affects Tract XXI.
- 47. Rights of way for railroads, switch tracks or spur tracks, if any, and right of the railroad company to the use, operation, maintenance and repair of same. Affects Tract XII.
- 48. Coal, oil, gas and other minerals are excepted from this Commitment, and our Policy, if issued, and no examination has been made of the title to minerals or leases of minerals underlying said premises.
- 49. Rights of the public, the State of Illinois, the county, the township and the municipality in and to that part of the premises in question taken, used, or dedicated for roads or highways.
- 50. Rights of way for drainage ditches, drain tiles, feeders, laterals, and underground pipes, if any.
- 51. The acreage indicated in the legal description is solely for the purpose of identifying the said tract and should not be construed as insuring the quantity of land.
- 52. Existing unrecorded leases, if any, and rights of all parties claiming thereunder.
- 53. Any lien, or right to a lien in favor of a property manager employed to manage the land.
- 54. Any lien or right to lien for services, labor, or materials heretofore or hereafter furnished for tenant improvements.

NOTE: The policy to be issued may contain an arbitration clause. When the Amount of Insurance is less than the certain dollar amount set forth in any applicable arbitration clause, all arbitrable matters shall be arbitrated at the option of either the Company or the Insured as the exclusive remedy of the parties. If you desire to review the terms of the policy, including any arbitration clause that may be included, contact the office that issued this Commitment or Report to obtain a sample of the policy jacket for the policy that is to be issued in connection with your transaction.

End of Schedule B

Order Number: NCS-786782-MKE Page Number: 26

Commitment For Title Insurance


issued by



First American Title Insurance Company

	• •			STATE OF ILLI T OF PUBLIC WOR DIVISION OF HIG Springfield, Il	KS AND BUILDINGS	W. Jordan - S.B.I.Route 14 ts. 440-71 - 453-94 Relocation
		D	EDICATION OF RI	GHT OF WAY FOR	PUBLIC ROAD PURI	POSES.
		DEDICATION OF RIGHT OF WAY FOR PUBLIC ROAD PURPOSES. THIS INDENTURE WITNESSETH That the Grantors, William T Jordan and				
					Nellie B.Jordan, h	18 wife-
		of the County of	Shite	State of	nois	r and in consideration of the sum 9-&-D0/100Dollars
	•	(s) in behalf, the receipt whereof is do	hand paid by the State of s hereby acknowledged, and resents, hereby grant, cont	Illinois acting by and the I the benefits resulting from wy and dedicate to the Pe	ough the Department of Publi om the maintenance of the p ople of the State of Illinois	le Works and Buildings, or on its ublic highway, herein referred to, for the purposes of a public high-
		ł			ie of Illinois, and described a	
		In general, the land	11 Questien 12 d	ecrited se bein	g situated in part	of Section 21 & 16
		T 5 S, R 8 E, of the	ord P.N., in the	founty of White	, and State of [11]	nois.
		The location of the	point of beginni	Te is described a	as follows:	
		Peet to a naint, the	.s. orner, Secti	on 21, T 5 8, R (8 E, of the 3rd P.M	.; thence South 11.7
	•••••••••••••••••••••••••••••••••••••••	feet to a point: the	ce North 88 degr	1008 4E' #081 20	feet to the point of	of beginning.
		The detail descrip	tion of the land	is as follows:	From said point cf	beginning South 30 Feet
		to a point; thence I	orth 88 degrees	49' "est 1323 fs	et to a point; the	ice North 60 fest to a
		point; thence South	88 degrees 48' 2	ast 1323 feet to	a point; thence So	outh 50 feet to the p
		point of beginning,	all in accordance	e with data show	n on Plat herewith,	and
		containing1.	82/100	acres more or les	3.	
		IN WITNESS WH	EREOF, The Granters	hatahereunto seithaj	ve any and all fences, encions fiften (15) doxs after the dat state, county, township or dit is and employees are hereby or other obstructions remainin e thereof the said Grantor.S.a. hard Band sealg	ures, buildings and other obstruc- e of this instrument, and the De- drict afficials having authority as authorized to enter into and take ng thereon, after the axpiration of greelo pay upon demand. this
		4/Septam			W4334- m	Jordan (SEAL)
						ordan
		(*************************************		[SEAL]		[SEAL]
				[SEAL]		
		STATE OF				
		County of	e.et.	, _		
			······································	1,JOSE Y that	94Hermon	a Notary Public in and
		4.44 <i>99-1441</i> 4884444444		Nell	ie B. Jordan h.e	- #±26
		############## ######################	personally known to :	ne to be the same person§.	whose name 8 CTB.	subscribed to the foregoing
		Joseph H. Harmon	#	tejore me this day in perso instrument as	on and acknowledged that heir	ary act, for the uses and purposes
		Notery Public	T GRANTER THE LOUND			
		White County Ill.	#		Joseph H. He	SeptemberA. D. 19.23
		₩₩₩₩₩₽₽₽₽₽₽₽₽₽₽₽₽₽₽₽₽₽₽₽₽₽₽₽₽₽₽₽₽₽₽₽₽	#			Notary Public.
	•	County of	× 41.	I.,		
		for said County and State, I	OO HEREBY CERTIF	Y that		a riotary Public in and
		- 198-barra 18 karan 1a am an anang aga 184 kara 18 abarta			-	and the second s
			and delivered the said	instrument as		iry aci, for the uses and purposes
						A. D. 19
	1	2				5.444
		Filed for Record this		day of		Notary Public. 34., at <u>8.14</u> o'clock <u>4</u> M
		•				ала, че
			the second s	<u>.</u>		104-178
A State of the sta	Since the same with	ى دى جەھىر ، بەرەر ئۇرۇش يەر بىش ، جان ،	1 4 4 A 4 A 4 A 4 A 4 A 4 A 4 A 4 A 4 A	والمحافظ والمحادث والمحادث والمحاد والمحاد والمحاد والمحاد والمحادث والمحادث والمحادث والمحاد والمحادث والمحاد		

	Springfield, 111.	AND BUILDINGS St. 22-66 - 35-63 AYS Eget Side.
	DICATION OF RIGHT OF WAY FOR PU	
THIS INDENTUR	E WITNESSETH That the Grantor	Jordan and his wife.
		Florence R. Jordan
of the Country of Annie	LEODIER and State of Turdie we	Bfor and in consideration of the su for and in consideration of the su Dolla
behalf, the receipt whereof is do	hand paid by the State of Illinois acting by and through hereby acknowledged, and the benefits resulting from it esents, hereby grant, convey and dedicate to the People in the County ofNhitAand State of	the Department of Public Works and Buildings, or on the maintenance of the public highway, herein referred to the state of
In general	the lund in question to deposite	
N. W. 1/4, Section of Illinois.	16. T 5 S, K 8 L, of the 3rd P. M.	a as being situated in part of , in the County of White, and State
	on of the point of beginning is de one at the S. W. Corner, Section 16 3 feet to a point; thence East 19.0	reat to the point of pedimung.
feet to a point th	description of the lend is as foll point of beginning East 11.0 feet t mone West 11.0 feet to a point; the in accordence with data shown on the	to a point; thence North 1297.0 feet
containing	/100 acres more or less. hown by the plat hereto attached and to be considered a ther, as a part of this dedication, agree to remove any tract and to completely waate the same, within fifteen d Buildings of the State of Illinois, or any other state, their representations, engineers, agents, contractors and f said tract, and any fences, enclosures, buildings or of removed by them or either of them and the expense ther REOF. The Contract them	part hereof. y and all fences, enclosures, buildings and other obstrue (15) days after the date of this instrument, and the D county, township or district officials having authority a
	The transformer and the the transformer and th	d employees are hereby authorized to enter into and tak her obstructions remaining thereon, after the expiration a eof the said Grahoragreeto pay upon demand.
ofDecember.	A. D. 1926.	hand S. and seal 5this 13
o/December.		Relph W. Jordan. [SFAL
of December. ************************************		Relph W. Jorden. [SEAL Florence R. Jorden. [SEAL [SEAL]
of December.		Relph W. Jorden. [SEAL Florence R. Jorden. [SEAL [SEAL]
of December ***********************************	A. D. 1926	Relph W. Jordan. [SEAL Florence R. Jordan. [SEAL [SEAL] [SEAL] [SEAL] [SEAL] [SEAL] [SEAL] [SEAL] [SEAL] [SEAL] [SEAL] [SEAL]
of December. ************ STATE OF INDIAN * YOARS DEBLI ********** Vanderborg County, State of Indians Personally appeared STATE OF Indiana	A. D. 1926 	Relph W. Jorden. [SEAL] Relph W. Jorden. [SEAL] Florence R. Jorden. [SEAL]
of December. ************************************	A. D. 1926s	Relph W. Jordan. [SEAL Florence R. Jordan. [SEAL [SEAL] [S
of December. ************************************	A. D. 1926s	hand B and seals this. 15 day Relph W. Jorden. [SEAL Florence R. Jorden. [SEAL [SEAL] [SEA
of December. ************************************	A. D. 1926. [OEAL] 	hand B. ard seals this. 15 da Relph W. Jordan. [SEAL Florence R. Jordan. [SEAL [SEAL] [SEA
of December. ************************************	A. D. 1926	hand B and seals this 13 day Relph W. Jordan. [SEAL Florence R. Jordan. [SEAL [SEAd] [SEAd
of December. ************************************	A. D. 1926	hand B. ard seals this 13 day Relph W. Jordan. [SEAL Florence R. Jordan. [SEAL [SEAL] [SEA
of December. ************************************	A. D. 1926	hand B and seals this 13 day Relph W. Jordan. [SEAL Florence R. Jordan. [SEAL [SEAL] [SEAL
of December. ************************************	A. D. 1926	hand B. and seals this. 13 day Relph W. Jordan. [SEAL Florence R. Jordan. [SEAL [SEAL] [SE
of December ***********************************	A. D. 1926	hand B and seals this. 13 day Relph W. Jorden. [SEAL Florence R. Jorden. [SEAL [SEAL] [SEA
of December. * * * * * * * * * * STATE OF INDIAN * Venderborg County, Stete of Indiana Percenally appeared STATE OF Indiana County of Vanderbarg for said County and State, DC * * * * * * * * * * * * STATE OF INDIANA * NOTARY FUBLIC * * * * * * * * * * * STATE OF County of	A. D. 1926	hand B and seals this. 13 day Relph W. Jordan. [SEAL Florence R. Jordan. [SEAL [SEAL] [SEA
of December. * * * * * * * * * * STATE OF INDIAN * Venderborg County, Stete of Indiana Percenally appeared STATE OF Indiana County of Vanderbarg for said County and State, DC * * * * * * * * * * * * STATE OF INDIANA * NOTARY FUBLIC * * * * * * * * * * * STATE OF County of	A. D. 1926	hand B and seals this 13 day Relph W. Jordan. [SEAL Florence R. Jordan. [SEAL [SEAL] [SEAL
of December. * * * * * * * * * * STATE OF INDIAN * Venderborg County, Stete of Indiana Percenally appeared STATE OF Indiana County of Vanderbarg for said County and State, DC * * * * * * * * * * * * STATE OF INDIANA * NOTARY FUBLIC * * * * * * * * * * * STATE OF County of	A. D. 1926	hand B and seals this 13 day Relph W. Jordan. [SEAL Florence R. Jordan. [SEAL [SEAL] [SEAL
of December. * * * * * * * * * * STATE OF INDIAN * Venderborg County, Stete of Indiana Percenally appeared STATE OF Indiana County of Vanderbarg for said County and State, DC * * * * * * * * * * * * STATE OF INDIANA * NOTARY FUBLIC * * * * * * * * * * * STATE OF County of	A. D. 1926s	hand B and seals this 13 day Re 1ph W. Jordan. [SEAL Florence R. Jordan. [SEAL [SEAL] [SEA
of	A. D. 1926s	hand B and seals this 13 day Relph W. Jordan. [SEAL Florence R. Jordan. [SEAL [SEAL] [SEAL
of	A. D. 1926	hand B and seals this 13 day Re 1ph W. Jordan. [SEAL Florence R. Jordan. [SEAL [SEAL] [SEA
of	A. D. 1926	hand B. ard seals this. 13 day Re 1ph W. Jordan. [SEAL Florence R. Jordan. [SEAL [SEAL] [S
of December. * * * * * * * * * * STATE OF INDIAN * Venderborg County, Stete of Indiana Percenally appeared STATE OF Indiana County of Vanderbarg for said County and State, DC * * * * * * * * * * * * STATE OF INDIANA * NOTARY FUBLIC * * * * * * * * * * * STATE OF County of	A. D. 1926	hand B. ard seals this. 13 da Re 1ph W. Jordan. [SEAL Florence R. Jordan. [SEAL [SEAL] [SE
of	A. D. 1926	hand B. ard seals this. 13 day Re 1ph W. Jordan. [SEAL Florence R. Jordan. [SEAL [SEAL] [S



STATE OF ILLINOIS DEPARTMENT OF PUBLIC WORKS AND BUILDINGS DIVISION OF HIGHWAYS Springfield, III. DEDICATION OF RIGHT OF WAY FOR PUBLIC ROAD PURPOSES UNDENTORE WITNESSETH That the Grontors, Hormon Prymire and Boulab Prymire him. 2 of the County of White and Stute of Illinois 18 1200 In hand paid by the State of Illinois acting by and through the Department of Public Works and Buildings, or on its bendf: the receipt where of is hereby acknowledged, and the benefits resulting from the maintenance of the public highway, herein referred to, by these presents, hereby grant, convey and dedicate to the People of the State of Illinois for the public highway, herein referred to, and State of Illinois, and described as follows: for and in consideration of the sum In general, the land in question is described as being situated in part of In general, the land in question is described as being situated in part of N.N.1/4. N.W.1/4. Section 28, T 5 S, R 8 R, of the 3rd P.M., in the Gounty of White. The location of the point of beginning is described as follows: From a stone at the S.W.Corner, Section 28, T 5 S, R 8 R, of the 3rd P.M.; thence West 7.3 feet to a point; thence North 3 degrees 10' West, 3942.0 feet to a point; The detail description of the land is as follows: From said point of beginning North 2 degrees 58' West, 550.0 feet to a point; thence North 3 degrees 19' West, 760.0 feet to a point; thence East 19.0 feet to a point; thence South 3 degrees 10' East, 1310.0 feet to a point; thence West 19.0 feet to the form of beginning, all in accordance with data shown on the plat herewith, and Saining <u>D4/100</u> <u>Acres more or less.</u> Said tract being also shown by the plat heresto atlached and to be considered a part hereof. And the Grantor E. Jurther, as a part of this dedication, agree to remove day and all fences, enclosures, buildings and other obstruc-trom the above described tract and to completely vacate the same, within fitten (15) days after the case of this instrument, and the Da-blic highways, and its or their representatives, englueors, agrets, contractors and emply fourniship or district officials having authority as and complete possession of said tract, and any fences, enclosures, buildings or lother obstructions remaining thereton, after the cast of the and the expense thereof the said Grantor agree to pay and the expense thereof the said Grantor agree to pay upon demand. IN WITNESS WHEREOF, The Grantor A ave the 27 And D to 27 _____54/100____[SZA7.7 Harman Franire SEAL Beulah Frymire -----[SEAL] (TEAI) 18845i ---..[884£] ____[SE4L] TATE OF Illinois my of___ White wind County and State DO HEREBY CERTIFY that Harman Erymire and Bealah Frymire, his wife. 1. s Notary Public in and G. H. BROWN * NOTARY PUBLIC * HITE COUNTY * personally known to me to be the same person. 8 whose name 8 278 TILL. * instrument, appeared before me this day in person and acknowledged that subscribed to the foregoing and delivered the said instrument as <u>the 1</u>r the 1r they signed, sealed -free and voluntary act, for the uses and purposes Given under my hand and notarial seal this ____ 18th ol... Jone, A. D. 19 27. C. H. Brown, Notary Public. TATE OF *I*... for said County and State, DO HEREBY CERTIFY that_ Notary Public in and personally known to me to be the same personally instrument, appeared before me the day and delivered the send instrument as a set forth. Given under my hand and notariable additions 10 and delivered the serie metros. therein set forth. 4.5.12 10 274 Filed for Record this 112h No Weller 1 alt

117-6

42	
1 1 1 1 1 1 1 1 1 1 1 1 1 1 1 1 1 1 1	
STATE OF ILLINGS	Herman Fry
DEPARTMENT OF PUBLIC ACRES AND BUILDINGS DIVISION OF HICHWAYS	S.B.I.Reato Sta.50-904 East Side.
Springfield, 111.	BOTTOW BLL
AGREEMENT CONCERNING LAND FOR BORROW PITS	
ENOW ALL MEN BY THESE PRESENTS. That Herman Frymire and Bealsh F: o: Enfield, in the County of White andState of Illinois, party of, the fir and agrees with the State of Illinois, acting by and through the Direc Fablic Works and Buildings, party of the second part, as follows:	tor of the Depert
The party of the first part hereby represents that he is the own tract of lend situated in the County of White and State of Illinois, a towait:	
In general, the lend in question is described as being situated Section 28. T 5 S. R 8 E, of the 3rd P. M., in the County of White, an Section 28. T 5 S. R 8 E, of the 3rd P. M., in the County of White, an The location of the point of beginning is described as follows: The location of the point of beginning is described as follows: From a stone at the S.W.Corner, S.W.1/4, Section 22, T 5 S. R 8 From a stone at the S.W.Corner, S.W.1/4, Section 22, T 5 S. R 8 thence West 7.5 feet to a point; thence North E degrees 10' West, 2042 East 40.0 feet to a point; thence North 3 degrees 10' West, 20.0 feet	E of the Side of the second
The detail description of the land is as follows: From said point of beginning North 3 degrees 10' West, 530.0 feet 105.0 feet to a point; thence South 3 degrees 10' Zast, 530.0 feet to feet to the point of beginning, all in accordance with date shown on containing 1 and 25/100 acres, more or less.	the clat nore dir.
The party of the first part hereby agrees with the party of the in consideration of the sum of Fifty Dollars (50.00) paid to them by part, or on behalf of said party, and the receipt of which is hereby party of the second part may and is hereby granted the right, essent upon the tract of lend described above and excavate and romove any an necessary for the purpose of making a fill along the highway adjacent	acknowledged, 14 nt and privilego d all material to paid profess
provided that the depth of Said excavation shall not exceed an average provided further, that wherever it is necessary that a fence be remove access to the proposed borrow pits, cald removel and replacement shal the first part; provided further that the side slopes of the borrow p the first part; provided further that the side slopes of the borrow p than one and one-half horizontal to one vertical, and that the right closer than two feet to the top of the slope of the borrow pits; prov party of the second part shall make suitable provision for the perman pits,	1 be made NATE: 1te shell thought of way line for ided further to ent arginage G
The said party of the first part hereby further agrees for and sum herein named to vaive all damages of every name and nature that n premises above decoribed because of said borrow pits, or because of a of material under this agreement.	ny excevel.0
To these covenants and this agreement, party of the first part heirs, executors and assigns forever.	
IN WIINESS WHEREOF. The party of the first part hereby signs, a instrument to the party of the second part this lith day of August,	seals and dell's
	rman Ervaliat
E. M. Veztch	
Witnesses.	PETLY KOT
Filed for Record this 23rd day of August, A. U. 1927, at 2:02 o'c	lock P. N.

17-42

f Well	STATE OF ILLINOIS DEPARTMENT OF PUBLIC WORKS AND BUILDINGS DIVISION OF HIGHWAYS Stat. 26-48-39-25
minoŷ	Springfield, III.
y of S in of S	DEDICATION OF RIGHT OF WAY FOR PUBLIC ROAD PURPOSES.
is 700 is 700 whio	MUNINDENTURE WITNESSETH That the Grantor. Illinois Midwest Joint Stock Land Bank of Wardsville, Illinois, by Frank Godfrey, Vice President.
the	
s soch warde:	Madison and Slute of Illinois for and in consideration of the sum
n orney, granta	One Dollars
stad a County	Dollars Dollars Dollars Dollars in hand paid by the State of Illinois noting by and through the Department of Public Works and Buildings, or on its public up where presents, hereby grant, convey and declinate to the People of the State of Illinois for the purposes of a public high- conditional situated in the County of
	In general, the land in question is described as being situated in part of $H_*W_*1/4$, Section 21, T 5 5, H 8 E, of the 3rd P. M., in the County of White, and State
	Totlocation of the point of beginning is described as follows: fom a stone at the S.W.Corner, Section 28, T 5 S, R 8 E, of the 3rd P. M.; thence Meet to a point; thence North 3 degrees 10' West-6567.0 feet-to-a-point; thence to feet to the point of beginning.
	Noteteil description of the land is as follows: homesid point of beginning North 3 degrees 10' West, 625.0 feet to a point; forth 2 degrees 32' West, 452.0 feet to a point; thence Bast 24.0 feet to a point; book 3 degrees 10! East, 1277.0 feet to a point; thence West 29.0 feet to the Manual Stagrees and the start of the second se
	acres more or less.
	The fifthing idio shown by the plat hereto attached and to be considered a part hereof. The stranger in the plat hereto attached and to be considered a part hereof. The stranger is in the part of this dedication, agreeto remove any and all fences, enclosures, buildings and other obstruc- tion of described track to completely waach the same, within fifteen (15) days after the date of this instrument, and the De- transfer described track and to completely waach the same, within fifteen (15) days after the date of this instrument, and the De- transfer described track and the date of liking authority as the state of the state of liking authority as the state of the state of liking authority as the provided of the state of liking a state of liking and the state county, to counsily or district of ficials hereing authorized to enter into and take and the provided in the state of the state of the and any four sets, and the state of the state state of the st
	ARRIEL AR to ST. hereunto set <u>his</u> hand and seal this Sth
	STOCK LAND BANK [SEAL] Illincis Midweet Joint Stock Land (SEAL)
1	SEAL] By Frank Godfrey. [SEAL]
	(SEAL) (SEAL) (SEAL)
	[SEAL]
	5 willinois
	Charly and Side, DO HEREBY CERTIFY that Frenk Godfrey, Vice President of Illinois Midwest
	Stock Land Bank of Edwardsville, Illinois, is
j ľ	EXERCISE BLATIAN [*] personally known to me to be the same person whose name <u>10</u> subscribed to the foregoing WEAR EDBLIC [*] instrument, appeared before me this day in person and aeknowledged that <u>h0</u> signed, sould
	1997. * and delivered the said instrument as his free and voluntary act, for the uses and purposes
	Given under my hand and notorial seal this 8th day of August. 4. D. 19. 27.
	Graco Sebestian,
	Notary Public.
	In which Couply and State DO WEREEV (Increasing of the second state of the second stat
	for said County and State, DO HEREBY CERTIFY that
	personally known to me to be the same person whose name
	and delivered the said instrument as tree and voluntary act for the assess and purposed therein set forth.
	Given under my hand and notariol seat this if g at prove the seat the s
	Teas for Record this27 thdop ofSeptember;27 27

117-54

۰.

iher fe 14D	SS. A second	- The second	and the second	the state of the s
		STATE OF		The same of the
-25-72	DEPAR	MENT OF PUBLIC 1	WORKS AND BUILDINGS	Lary C. Frymire,
SBR 6		DIVISION OF	HIGHWAYS	S.B.I.Route 140
- (<u>1</u>		Springfle		Sta. 39-25 -52-40
	DEDICATION C			- 13
the County		W RIGHT OF WAY	FOR PUBLIC ROAD PUR	
s with the orks and a	THIS INDENTORE WITNESSETH	That to Granto Herm	an Frynire, Guardian of	Hown Ploini D
	and a second sec			Mary Alcise Frymire
le of the	5 · · · · · · · · · · · · · · · · · · ·		and the second	
	A Povalu - 4	an and a second	111.4	an a
	As County of	and Sinte of	Illinoisfor	
3.1/4, incis.	25.00		Illinois. for Twenty-five	and in consideration of the sum
	25.00 Jin hand paid by the if, the receipt whereof is hereby acknown by these presents, hereby gravi- te tract of land situated in the County of	State c: Illinois acting by an ledged, and the benefits room	d through the Department of Public	Works and Building
nce West st 40 feet www.	a in receipt where of is hereby acknowl by these presents, hereby gravit is iracl of land situated in the County of	nt, convey and visdicate to th	he People of the State of Illingis for	blic highway, herein referred to,
10 - E4	,	and and	State of Illinois and decompany of	proce alga-
5.1	1/4, Section 21 7 5 9	nd in question is	described as heine sit	Couse Usted in part of S.W.1/4
thence West 111 e East 604			· · · · · ·	wind and other of
ith and the	From a stone at the From a stone at the Ace West 7.3 feet to a point Ace East 16.0 feet to the p	e point of beginning	ng is described as foll	078:
Sin State	ace West 7.3 feet to a point	at; thence North 3	101 28, T 5 3, R 8 3, 01 degrees 10' Mast 5050	the 3rd P. K.;
st for and e Becond	nce East 16.0 feet to the	point of beginning	• •	. I feet to a point;
the said	The detsil descript From said point of	ion of the land is	s es follows:	
				O feet to a point.
rty, ? plat	ace West 24.0 feet to a point for the point of the point	oint of beginning	all in accordance with	0.0 feet to a point:
r of ise				Cata showit on the
afford he partyle	4 72			- ·
be steever	* 1			
ell'not 5 that the f the				
f the	sing 75/100	actors more or l	ess.	
	And the Grantor further, us a part of	ereto unached and to be con.	sidered a part horses	
on of the purmer	And the Grantorfurther, us a part of rom the showe described tract and to com at of Public Works and Buildings of the to highways, and its or their represented a complete passession of and tract and	pletely racate the same, with	move any and all fences, enclosures, hin fifteen (15) days after the data of	buildings and other obstruc-
IT TEMOVES (Mil and	a sugarays, and its or their representat a complete possession of said tract and	ives, engineers, agents, contr	her state, county, township or district	officials having authority as
	rom the showe described iract and to con an ef Public Works and Buildings of the ic highways, and its or their represental a complete possession of said tract, and Alicen (15) days, may be removed by the N WITNESS WHEREOF, The Granics ADDING t.	em or ither of them and the	ings or other abstructions remaining	turized to enter into and take thereon, after the expiration
aself, hir	N WITNESS WHEREOF, The Granton AJEUST.	rka 2	his hand and seal	Igree. B. to pay upon demand.
	ATPUST. A			day
's this		······································	_	
			Herman Frymire	[25.44
			THE REAL PROPERTY AND A RE	[SEAL]
			THE REAL PROPERTY AND A RE	
(SEAD)			Eloise Frynire	
(SEAL)			Eloise Frynire	(\$345) [\$245]
{ SEAL); 	or Illinois		Eloise Frymire	(\$545)
(SEAL)	OFIllinois	[824/3] [824/3] [824/3] [824/3]	Eloise Frynire	(\$245) [\$245] [\$245] [\$245]
(SEAL)	OFIllinois	[824/3] [824/3] [824/3] [824/3]	Eloise Frynire	(\$245) [\$245] [\$245] [\$245]
(SEAL) first part County of for and County of the formation	OFIllinois /White Journiy and State, DO HEREBY CERTIN * * * * *	[\$24/; .[\$24/; .[\$24/; .[\$24/; 	Bloise Frymire Bloise Frymire G. H. Brown, ira, Guardian of Mary E.	(#BAE) [SEAE] [BBAB] [BEAE] a Notary Public in and hoise Frymire,
(SEAL) i ITATE first pit formid C f. C. B NOTAR VWHTE	OFIllinois Jourily and State, DO HEREBY CERTIN A State, DO HEREBY CERTIN A STATE OF Some State of the state o	[SE4/] [SE4/] [SE4/] [SE4/] [SE4/] [SE4/] ss. I. FY thui HOTORN Frym: o me to be the sume nerven	Bloise Frymire Bloise Frymire G. H. Brown, ire, Guardian of Mary E.	(\$BAE) [SEAL] [\$BAD] [\$EAE] [\$EAE] a Notary Public in and hoise Frymire.
(SEAL) i ITATE first par formal County of formal C G. B NOTAR VWHITE	OFILLinois Jouriy and State, DO HEREBY CERTIN A. BROAM MY FUBLIC * personally known t COUNTY, instrument, appear.	(SEA); (SEA); (SEA); (SEA); ss. FY thui HARDEN Frym: o me is bo the sume person. ed before me this day is	BLOISE Frynire BLOISE Frynire G. H. Brown ira, Guardian of Mary E. whose nameie	(#BAE) [SEAE] [BBAD] [BBAD] [BEAE] a Notary Public in and hoise Frymire, subscribed to the foregoing
(SEAL) i ITATE first par formal County of formal C G. B NOTAR VWHITE	OFIllinois	(SEA); (S	G. H. Brown, ira, Guardian of Mary E. whose name. is a chanoledged that be free and voluntary and	(#BAK) [SEAL] [#BAB] [#BAB] [#BAB] [#BAB] [#BAB] subscribed to the foregoing
(SEAL) i ITATE first par formal County of formal C G. B NOTAR VWHITE	OFIllinois	(SEA); (S	G. H. Brown, ira, Guardian of Mary E. whose name. is a chanoledged that be free and voluntary and	(#BAK) [SEAL] [#BAB] [#BAB] [#BAB] [#BAB] [#BAB] subscribed to the foregoing
(SEAL) i ITATE first par formal County of formal C G. B NOTAR VWHITE	OFIllinois	(SEA); (S	B. Brown. G. H. Brown. G. H. Brown. G. Guardian of Mars E. whose nonce. ire Guardian of Mars E. whose nonce. ison and acknowledged that. free and voluntary act, day of Abgast. 4.1	(#BAE) [SEAE] [BEAE] [BEAE] [S
(SEAL) first provide a start of the start o	OFILLINOIE SWhite Jounty and State, DO HEREBY CERTIN * * * * * TO PUBLIC * personally known t COUNTY, * instrument, appear ILL. * * and delivered the sa therein set forth. Given under my hand and no	(SEA); (S	G. H. Brown, ira, Guardian of Mary E. whose name. is a chaouledged that be free and voluntary and	(#BAE) [SEAE] [BEAE] [BEAE] [S
(SEAI) first pi County of for and C G. H NOTAR WHITE STATE O	OFILLinois Jounty and State, DO HEREBY CERTIN A ************************************	(SEA); [SEA]; [SEA]; [SEA]; [SEA]; ss. I. FY thui Harman Frym: o me to be the sume person, ed befure me this day in per id instrument asbi = plarial sul this	G. H. Brown, ire, Guardian of Mary E. whose nameis son and acknowledged thatbg free and voluntary act, day ofG. H. Br	(#BAE) [SEAL] [#BAB] [#
(SEAL) first provide a start of the start o	OFIllinois Soundy and State, DO HEREBY CERTIN * * * * * I. BROW * YOBLIC * personally known t COUNTY * instrument, appear. * * * * * and delivered the sa thorein set forth. Given under my hand and no	(SEA); (SEA); (SEA); (SEA); ss. I. FY thut HATDEN Frym; o me to bo the sume person, ed before me this day in per- rid instrument a	B. H. Brown. ira. Guardian of Mary E. woose nonie. 18 son and acknowledged that. bg free and voluntary act, day of August, 4.1 G. E. Dr	(#BAE) [SEAE] [BEAE] [BEAE] [S
(SEAI) first pi County of for and C G. H NOTAR WHITE STATE O	OFIllinois Soundy and State, DO HEREBY CERTIN * * * * * I. BROW * YOBLIC * personally known t COUNTY * instrument, appear. * * * * * and delivered the sa thorein set forth. Given under my hand and no	(SEA); (SEA); (SEA); (SEA); ss. I. FY thut HATDEN Frym; o me to bo the sume person, ed before me this day in per- rid instrument a	B. H. Brown. ira. Guardian of Mary E. woose nonie. 18 son and acknowledged that. bg free and voluntary act, day of August, 4.1 G. E. Dr	(#BAE) [SEAE] [BEAE] [BEAE] [S
(SEAI) first pi County of for and C G. H NOTAR WHITE STATE O	OFILLinois Jouniy and State, DO HEREBY CERTIN L. BROAM TY FUBLIC * personally known t COUNTY, instrument, appear. ILL. * instrument, appear. Given under my hand and no F for said County and State, DO HE	. [SE4/.] . [SE4/.] . [SE4/.] . [SE4/.] 	G. H. Brown. ire, Guardian of Mary E. whose name. ison and acknowledged that free and voluntary act, day of August, d. 1 G. E. Br	(#BAE) [SEAE] [#BAD] [#BAD] [#BAD] [#BAD] [#BAE] a Notary Public in and subscribed to the foregoing signed, sealed for the uses and purposes 0. 1927 OWN
(SEAI) first pi County of for and C G. H NOTAR WHITE STATE O	OFILL inois JWhith Jounty and State, DO HEREBY CERTIN * * * * * * I. BRORN WY FUBLIC * personally known t COUNTY, * instrument, appear. ILL. * instrument, appear. ILL. * and delivered the sa ikorsin set forth. Given under my hand and no F	. [SE4/.] . [SE4/.] . [SE4/.] . [SE4/.] 	G. H. Brown. ira, Guardian of Mary E: whose name. ira acknowledged that free and voluntary act, day of August, A. 1 G. E. Br	(#BAE) [#EAE] [#EAE] [#EAE] [#EAE] a Notary Public in and Roise Frymire, subscribed to the foregoing signed, sealed for the uses and purposes 0. 1927 QWD
(SEAI) first pi County of for and C G. H NOTAR WHITE STATE O	OFILL inois JWhith Jounty and State, DO HEREBY CERTIN * * * * * * I. BROAM WY FUBLIC * personally known t COUNTY, * instrument, appear. ILL. * and delivered the sa ikoroin set forth. Given under my hand and no F for said County and State, DO HI personally knawn to instrument, appeared	[SE1/i] [SE1/i] [SE2/i] [SE2/i] as. [SE2/i] befure me this day in per stid instrument ashle pharial sult this. se. [SE25] [SE7/PY that	G. H. Brown. ira, Guardian of Mary E. whose name. ira, Guardian of Mary E. whose name. is whose name. free and voluntary act, day of August. G. E. Br whose name. Statements of Mary E. Statements of Mary E. Son and acknowledged that free and voluntary act, day of August. G. E. Br	(#BAE) [#BAD] [#
(SEAI) first pi County of for and C G. H NOTAR WHITE STATE O	OFILL inois JWhith Jounty and State, DO HEREBY CERTIN * * * * * * I. BROAM WY FUBLIC * personally known t COUNTY, * instrument, appear. ILL. * and delivered the sa ikoroin set forth. Given under my hand and no F for said County and State, DO HI personally knawn to instrument, appeared	[SE1/i] [SE1/i] [SE2/i] [SE2/i] as. [SE2/i] befure me this day in per stid instrument ashle pharial sult this. se. [SE25] [SE7/PY that	G. H. Brown. ira, Guardian of Mary E. whose name. ira, Guardian of Mary E. whose name. is whose name. free and voluntary act, day of August. G. E. Br whose name. Statements of Mary E. Statements of Mary E. Son and acknowledged that free and voluntary act, day of August. G. E. Br	(#BAE) [#BAD] [#
(SEAI) first pi County of for and C G. H NOTAR WHITE STATE O	OFILL inois JWhith Jouniy and State, DO HEREBY CERTI. * * * * * * I. BRONN * TPIBLIC * personally known t COUNTY, * instrument, appear * COUNTY, * instrument, appear there in set for in. Given under my hand and no F for said County and State, DO HE personally known to instrument, appeared and delivered the sai there in set for in.	[SE1/i] [SE2/i] [SE2/i] [SE2/i] as. [SE2/i] as. [FY thui Harman Frym: o me to be the sume person	G. H. Brown. ira, Guardian of Mary E. whose name. ira, Guardian of Mary E. whose name. is on and acknowledged that. free and voluntary act, for whose name. and acknowledged that. free and voluntary act, for	(#BAE) [#BAD] [#
(SEAI) first pi County of for and C G. H NOTAR WHITE STATE O	OFILL inois JWhith Jounty and State, DO HEREBY CERTIN * * * * * * I. BROAM WY FUBLIC * personally known t COUNTY, * instrument, appear. ILL. * and delivered the sa ikoroin set forth. Given under my hand and no F for said County and State, DO HI personally knawn to instrument, appeared	[SE1/i] [SE2/i] [SE2/i] [SE2/i] as. [SE2/i] as. [FY thui Harman Frym: o me to be the sume person	G. H. Brown. Ira, Guardian of Mary E. whose name. ira, Guardian of Mary E. whose name. ison and acknowledged that. G. E. Dr G. E. Dr whose name. und acknowledged that free and voluntary act, for	(#BAE) [#BAD] [#
(SEAI) first pi County of for and C G. H NOTAR WHITE STATE O	OFILL inois JWhith Jouniy and State, DO HEREBY CERTI. * * * * * * I. BRONN * TPIBLIC * personally known t COUNTY, * instrument, appear * COUNTY, * instrument, appear there in set for in. Given under my hand and no F for said County and State, DO HE personally known to instrument, appeared and delivered the sai there in set for in.	[SE1/i] [SE2/i] [SE2/i] [SE2/i] as. [SE2/i] as. [FY thui Harman Frym: o me to be the sume person	G. H. Brown. ira, Guardian of Mary E. whose name. ira, Guardian of Mary E. whose name. is on and acknowledged that. free and voluntary act, for whose name. and acknowledged that. free and voluntary act, for	(#BAE) [SEAL] [BDAD] [BDAD] [BEAE] [BEAE]
(SEAI) first part formation for and C G. H NOTAR NOTAR STATE O. County of	OFIllinois Jouniy and State, DO HEREBY CERTIN L. BROAN MY FUBLIC * personally known t COUNTY, instrument, appear ILL. * instrument, appear instrument, appeared for said County and State, DO HI personally knawn to instrument, appeared and delivered the sai therein set for ih. Given under my hand and note	[SE4/] [SE5] [SE5] [SE5] [SE5] [SE5] [SE5] [SE5] [SE5] [SE5] [SE7]	BIOISE Frymire BIOISE Frymire B. H. Brown. ire. Guardian of Mary E. woose name. 18 son and acknowledged that. bg ires and voluntary act, day of Angust,	(#BAE) [#EAE] [#
(SEAI) first part formation for and C G. H NOTAR NOTAR STATE O. County of	OFIllinois Jouniy and State, DO HEREBY CERTIN L. BRORN MY FUBLIC * personally known t i COUNTY, instrument, appear. ILL. * instrument, appear. Civen under my hand and no F for said County and State, DO HI personally knawn to instrument, appeared and delivered the sai therein set for ih. Given under my hand and note	[SE1/i] [SE2/i] [SE2/i] [SE2/i] as. [SE2/i] as. [FY thui Harman Frym: o me to be the sume person	BIOISE Frymire BIOISE Frymire G. H. Brown. ire, Guardian of Mary E. whose nameie free and voluntary act, day of August,d G. E. Br whose name whose name und acknowledged that free and voluntary act, for day of day of whose name whose name whose name whose name whose name free and voluntary act, for day of day of Br	(#BAE) [SEAL] [#BAD] [#
(SEAI) first part formation for and C G. H NOTAR NOTAR STATE O. County of	OFIllinois Jouniy and State, DO HEREBY CERTIN L. BRORN MY FUBLIC * personally known t i COUNTY, instrument, appear. ILL. * instrument, appear. Civen under my hand and no F for said County and State, DO HI personally knawn to instrument, appeared and delivered the sai therein set for ih. Given under my hand and note	[SE4/] [SE5] [SE5] [SE5] [SE5] [SE5] [SE5] [SE5] [SE5] [SE5] [SE7]	BIOISE Frymire BIOISE Frymire B. H. Brown. ire. Guardian of Mary E. woose name. 18 son and acknowledged that. bg ires and voluntary act, day of Angust,	(#BAE) [SEAL] [#BAD] [#

----· · · · · · ·

QUIT-CLAIM DEED .-- STATUTORY FORM The Grantors, Ralph Jordan. Florences & Jacoban, his his wife, of the lity of Evanwille in the County of Tranderburgh and state of India for and in consideration of Jene (\$ 10.00) DOLLARS. CONVEY and OUIT-CLAIM Enfield, Sel., for the of the Lown of From Commissioner of Highways of Enfield Township _ to al-h of the Town of Enfield County of all interest in the following described Real Estate; to wit; of the a certain parcel of land described by meets and bounds as follows; Beginning at the northeast corner of the South- West quarter of the north- west quarter of Section no. 16 I 5 7 8 E of the third P.m. Gromstaid corners running due South Sixteen and one half (16 1/2) feet, thence West Eighty rods, thence north Sisteen and one half (16 1/2) feet, thence East Eighty Rode to the place of beginning, containing exactly one half acre, situated in the County of White, in the State of Illinois, hereby releasing and waiving all rights under and by virtue of the Homestead Exemption Laws of this State. Dated this 5. the day of successer A D. 192 8. Ralphe Jourda æ Signed, Sealed and Delivered in Presence of Flarrence & Jacoban. (IIII) STATE OF Vanderburgh County, 5 I. Elisina D. nata Gilliert. heriton in and for the said County, in the State aforesaid, DO HEREBY CERTIFY that Ralph Joudan and Elane tate of Indu nally known to me to beared before mo this 5.whose name 5 subscribed to the foregoing instrumo Public Nota person, and toknowledged that $\bar{\mathcal{D}}$ signed, sealed and delivered the said instrument a free and voluntary act, for the uses and purposes therein set forth, including the release and waiver of the right of homestead. Given under my hand and the. 5 H day of november A. D. 192.8..... Eill. Elina Ð. int. my Commission Expires notary Public Leb. 20, 1932. 1 - o'clock Q.M. 1 Rovemberg A. D. 198 8. at Filed for Record the No. 3647_ eand mosh ee. 114-137

STATE OF ILLINOIS jss. County of White I, Harold E. McCurdy, a Notary Public, do hereby certify that Roger J. Williams and Cora Williams, his wife, personally known to me to be the same persons whose names are subscribed to the foregoing instrument, appeared before me this day in person, and acknowledged that they signed, sealed and delivered the said instrument as their free and voluntary act, for the uses and purposes therein set forth, including the release and waiver of the right of homestead. Given under my hand and official seal, this 18th day of June A. D., 1940. My commission expires Feb. 1, 1944 HAROLD MCCURD NOTARY PUBLIC WHITE COUNTY IN CONSIDERATION OF (.......none.. as tenant on the land within described hereby consent to the within grapt and the laying, erecting, maintaining and removing of said lines as therein provided. Dated: asyme dol = 16 parge = 80 RICHT OF WAY #6602 See Misc#121, pg 280-285 HERMAN FRYMIRE & WF. TO Filed for record July 10, 1940, at 1:05 o'clock P. M. ILLINOIS PIPE LINE CO. Trank muches , Recorder RW-78-8 183 rods 103 ~ 7&8 F36 ABS FOR AND IN CONSIDERATION OF Ninety one and 50/100 Dollars, to us in hand paid, the receipt of which is hereby acknowledged, We, Herman Frymire and Beulah Frymire, his wife do hereby for ourselves our heirs, executors, administrators, successors and assigns, grant and release to THE ILLINOIS PIPE LINE COMPANY, its successors and assigns, the right of way to lay, maintain, operate and remove a pipe line, and erect, maintain, operate and remove telegraph and telephone lines, if the same shall be thought necessary by said grantee, over and through our lands in Township of Enfield, County of White, State of Lilinois, bounded and described as follows: Being the Nt NWt Sec. 28 & 5t SWt Sec. 21, T.5S., R.SE. including the waiver and release of right of homestead, and with ingress and egress to and from the same. The said Grantors to fully use and enjoy the said premises, except for the purposes hereinabove granted to the said THE ILLINOIS FIPE LINE COMPANY, which hereby agrees to pay to the then lawful owner(s) any damages caused by it to growing crops or fences by the laying, erecting, maintaining, operating or removing of said pipe, telegraph and telephone lines; said damages if not mutually agreed upon, to be ascertained and determined by three disinterested persons, one thereof to be appointed by the said Grantors heirs or assigns; one by the said THE ILLINOIS FIPE LINE COMPANY, its successors or assigns, and the third by the two so appointed as aforesaid, and 154-295

DEED RECORD No. 154

the award of such three persons shall be final and conclusive.

It is further understood and agreed, that the said THE ILLINOIS PIPE LINE COMPANY, its successors or assigns, may at any time or times lay an additional line or lines of pipe alongside the first line, as herein provided, upon the payment of a like consideration for each additional line when laid, and subject to the same rights and conditions. Said Company, its successors and assigns, shall also have the right at any time to change the size of its pipes, upon payment of the damages, if any, to growing crops or fences caused by making such changes.

Telephone line to be built along fence and property line. Fermission is granted to trim any trees necessary for the construction or maintenance of said line, with the exception of row of trees along creek and south property line.

All tile to be repaired with steel pipe under owers supervision.

IN WITNESS WHEREOF, we have hereunto set our hands and seals this 19th day of June, 1940. Signed, sealed and delivered

in the presence of:Herman Frymire......(SEAL)
....B B Williams......(SEAL)
....Beulah Frymire......(SEAL)
.....(SEAL)
.....(SEAL)

County of White

SS.

Job 812 119 rds

The coid Constant to full

I, Erva Franklin, a Notary Fublic, do hereby certify that Herman Frymire and Beulah Frymire, husband and wife personally known to me to be the same person_whose names are subscribed to the foregoing instrument, appeared before me this day in person, and acknowledged that they signed, sealed and delivered the said instrument as their free and voluntary act, for the uses end purposes therein set forth, including the release and waiver of the right of homestead.

Given under my hand and official seal, this 19th day of June, A. D., 1940.

My commission expires November 20, 1943.	(<u>ERVA FRANKLIN</u>) (NOTARY PUBLIC) (WHITE COUNTY, ILLINDIS)	^E rva Franklin Notary Fublic
• •	* * * * * * * * * * * *	*
JOHN M. FIELDS & WF.	RIGHT OF WAY #6603 } Asym. Dol = 16 Junge = 80	See Misc*121, pg 230-
то с	Filed for record July 10, 1940,	at 1:08 o'clock F. M.
THE ILL. FIFE LINE CO.	Jrank michh	, Recorder

103 - 9

T 36

ABS

for the nurnesses hereinshows

FOR AND IN CONSIDERATION OF Fifty nine and 50/100 Dollars, to us in hand paid, the receipt of which is hereby acknowledged, John M. Fields and Isabel Fields (husband and wife_do hereby for ourselves, our heirs, executors, administrators, successors and assigns, grant and release to THE ILLINOIS PIPE LINE COMPANY, its successors and assigns, the right of way to lay, maintain, operate and remove a pipe line, and erect, maintain, operate and remove telegraph and telephone lines, if the same shall be thought necessary by said grantee, over and through our lands in Township of Enfield, County of White, State of Illinois, bounded and described as follows:

The West half (W) of the Southeast Quarter (SE1) of Section Wenty one (21) township five (5) South Range Eight (8) East

including the waiver and release of right of homestead, and with ingress and egress to and from the same.

154-246

lawful owner(s) any damages caused by it to growing crops or fences by the laying, erecting, maintaining, operating or removing of said pipe, telegraph and telephone lines; said damages if not mutually agreed upon, to be assertained and determined by three disinterested persons, one thereof to be appointed by the said Grantors their heirs or assigns; one by the said THE ILLINOIS PIPE LINE COMPANY, its successors or assigns, and the third by the two so appointed as aforesaid, and the award of such three persons shall be final and conclusive.

It is further understood and agreed, that the said THE ILLINOIS FIFE LINE COMPANY, its successors or easign s, may at any time or times lay an additional line or lines of pipe alongside the first line, as herein provided, upon the payment of a like consideration for each additional line when laid, and subject to the same rights and conditions. Said Company, its successors and assigns, shall also have the right at any time to change the size of its pipes, upon payment of the damages, if any, to growing crops or fences caused by making such changes.

It is expressly agreed that the telephone and telegraph poles and lines shall follow the west and north fence or property line

IN WITNESS WHEREOF, we have hereunto set our hands and seals this 20th day of June, 1940. Signed, scaled and delivered

....John M. Fields.....(SEAL)

.....(SEAL)

Francisco Carlos

in the presence of: ...C. E. Richardson.....

/ss.

STATE OF ILLINOIS County of White

.....................

I. Harold E McCurdy, a Notary Futlic, do hereby certify that John M. Fields and Isabel Fields (husband & wife) personally known to me to be the same persons whose names are subscribed to the foregoing instrument, appeared before me this day in person, and acknowledged that they signed, seeled and delivered the said instrument as their free and voluntary act, for the uses and purposes therein set forth, including the release and waiver of the right of homestead.

Given under my hand and official seal, this 20th day of June, A. D. 1940.

My commission expires (HAROLD E. MCCURDY) (NOTARY FUBLIC) (WHITE COUNTY, ILL.)Harold E McCurdy..... Notary Fublic. 2-1-44 * * * * * * * RIGHT OF WAY #6604 Dee Misc #121, pg 280-285 angone 216 proge 350 S. M. TROUSDALE & WF. TO Filed for record July 10, 1940, at 1:10 c'clock P. M. THE ILL. FIFE LINE CO. Brank muller ___, Recorder R of W #13 Job 812 ok 5229 113 Hods 103-13 ABS

FOR AND IN CONSIDERATION OF Fifty six and 50/100 Dollars, to us in hand paid, the receipt of which is hereby acknowledged, S. M. Trousdale and Bertha M. Trousdale (husband and wife) do hereby for ourselves, our heirs, executors, administrators, successors and assigns, grant and release to THE ILLINGIS FIFE LINE COMFANY, its successors and assigns, the right of way to lay, maintain, operate and remove a pipe line, and erect, maintain, operate end remove telegraph and telephone lines, if the same shall be thought necessary by said grantes, over and through Our lands in Township of Enfield, Courty of White, State of Illinois, bounded and described as follows:

> the West half (Wg) of the Northwest quarter (NW1) and the West thirty (30) acres (thirty rods) of the East half (Ξ) of the Northwest quarter (NW1) of section twenty two (22) in township five (5) South Range eight (6) East

15-4-297

and the second secon

DEED RECORD No. 154

USER LAND

including the waiver and release of right of homestead, and with ingress and egress to and from
the same. F 36
The said Grantors to fully use and enjoy the said premises, except for the purposes hereinebove
granted to the said THE ILLINOIS PIPE LINE COMPANY, which hereby agrees to pay to the then
lawful owner(s) any damages caused by it to growing crops or fences by the laying, erecting,
maintaining, operating or removing of said pipe, talegraph and telephone lines;
It is further understood and agreed, that the said THE ILLINOIS FIFE LINE COMFANY, its
SUCCESSORS OF ASSIGNA. MAY At ANY time on time land and any time land the sale and
successors or assigns, may at any time or times lay an additional line or lines of pipe along-
side the first line, as herein provided, upon the payment of a like consideration for each
additional line when laid, and subject to the same rights and conditions. Said Company, its
successors and assigns, shall also have the right at any time to change the size of its pipes,
upon payment of the damages, if any, to growing crops or fences caused by making such changes.
It is expressly agreed that the telephone and telegraph poles and lines shall follow the
property or fence lines on the West and North side of said tract, and be set thereon.
IN WITNESS WHEREOF, we have hereunto set our hands and seals this 19th day of June, 1940.
Signed, sealed and delivered
in the presence of
Bertha M. Trousdale(SEAL)
(SEAL)
STATE OF ILLINOIS
County of White SS.
I, Stewart & Fearce, a Motary Fublic, do hereby certify that S. M. Trousdale and Bertha
M. Trousdele (husband and wife) personally known to me to be the same persons whose names are
subscribed to the foregoing instrument, appeared before me this day in person, and acknowledged
that they signed, sealed and delivered the said instrument as their free and voluntary ect, for
the uses and purposes therein set forth, including the release and waiver of the right of homestead.
Given under my hand and official seal, this 19th day of June, A. D., 1940.
Kr consistion surface

My commission expires Dec. 18, 1941.						- NC	TAF	iY .			PEAR P Ill	1787) 1C) 1S)			.St	;ewa	rt A Nota	. P Ty	earc ^E ubl	e ic.	 	
	*	*	*	*	*	*	*	*	*	*	*	ų.	*	*	*	*	*	*					
					-			,														· · ·	

,	
Given under my hand and official seal, this 31st day of July, A. D., 1940.	ł
My Commission ExpiresJohn M. Newman	•••••
(JOHN M. NEWMAN 0	
(NOTARY PUBLIC)	-
(<u>WHITE COUNTY, ILLINOIS</u>)	i i
* * * * * * * * * * * * * * * * * * * *	
	ŕ
RIGHT OF WAY #7312.	
EVA WILLIAMS) algm. Tot 2/6 Jage 300	5
TO Filed for record August 17, 1940 at 9:00 c'clock A. M	•
ILL, PIPE LINE CO.)	5
	•
FOR AND IN CONSIDERATION OF Ten and no/100 Dollars to me in hand paid, the receipt of whither as hereby asknowledged. I five Williams o wider to be the first state of the second state of	
hereby acknowledged, I, Eva Williams, a widow do hereby for myself, my heirs, executors,	
ministrators, successors and assigns, grant and release to THE ILLINOIS PIPE LINE COMPANY	
successors and assigns, the right, privilegs and authority to construct, operate, maintain	
remove its lines of Telephone and Telegraph, including the necessary poles, wires and first	
anchors, guy wires, brace poles, and to trim or out any trees along said lines to give cle	
to poles and wires thereon, with the right to permit the attachment of the wires of any of	
company, upon, over and across the property which I own, or in which I have any interest,	ī
upon and slong the roads, streets or highways adjoining the said property, described as fo	llows:
Eightý (80) acres more or less in East $\frac{1}{2}$ of S.E. $\frac{1}{2}$ of Section 21, Town 5 S., Range 6 E.	, i
County of White and State of Illinois, with the right of ingress and egress to and from th	6
same, hereby releasing and waiving the right of homestead.	
Said telephone and telegraph poles to follow the East property line just inside prop	erty
line.	
IN WITNESS WHEREOF, I have hereunto set my hand and seal this 31st day of July, 1940	1
Signed, Sealed and Delivered	
	EAL}
Richard P. Shuck	EAL)
	EAL)
STATE AP TILITATE)	And Print of
STATE OF Illinois)	
County of White)	
I, John M. Newman, a Notary Public, do hereby certify that Eva Williams, a widow per	
ally known to me to be the same person whose namesubscribed to the foregoing instrume	
appeared before me this day in person, and acknowledged that she signed, sealed and delive	
the said instrument as her free and voluntary act, for the uses and purposes therein set f	orth,
including the release and waiver of the right of homestead.	
Given under my hand and official seal, this 31st day of July, A. D. 1920.	and the
Ny Commission expires Aug. 24, 1940	-se . 99 - 79
and the second state of th	

156-195 Tract 6 Pt1

į

TN TTAKSS WHREFOR WE have here	unto set our hands and seals this 5th day of August	I
Signed, Sealed and Delivered	anto set our nands and sears this but day of August	, 1940
in the presence of:	Curtis South	(SEAL)
Richard P. Shuck	Laura South	(SEAL)
•••••	•••••••••••••••••••••••••••••••••••••••	(SEAL)
 STATE OF Illinois } County of White }SS.	· · ·	
I, C. T. Land, Notary Public, do	hereby certify that Curtis South and Laura South p	erson-
ally known to me to be the same persons	s whose names are subscribed to the foregoing instr	ument,
appeared before me this day in person,	and acknowledged that they signed, sealed and deli	vered
	voluntary act, for the uses and purposes therein se	t forth,
including the release and waiver of the	e right of homestead.	
Given under my hand and official	seal, this 5th day of August, A. D. 1940.	
(C. T. LAND) (NOTARY PUBLIC)	C. T. Land	
(WHITE CO. ILL.)	My Commission Expires Jan 28, 19.	43
 *****	* * * * * * * * * * * * * * * * * * * *	•••••••••••••••••••••••••••••••••••••••
i asgm	2. 2. 4 21 00000 380	
	RIGHT OF WAY #7430.	
W. T. JORDAN & Wf.)	Filed for record August 26, 1940 at 8:50 o'clock	А. И.
ILL. FIPE LINE CO.	- Orand melker , Reco.	rder.
Check 4679	Н 37 104 - :	
FOR AND IN CONSIDERATION OF Eleven and	no/100 Dollars to us in hand paid, the receipt of w	
	n and Nellie Jordan, his wife do hereby for oursely	
	uccessors and assigns, grant and release to THT ILI	
	ssigns, the right, privilege and authority to const	
	of Telephone and Telegraph, including the necessary	
	brace poles, and to trim or cut any trees except 1	
	earance to poles and wires thereon, with the right	
	by other company, upon over and across the property	
	t, and upon and along the roads, streets or highway	
joining the said property, described as		/8 ad-
		l l
8 S. and M.E. S., Range 8 J		
	with the right of ingress and egress to and from th	19
same, hereby releasing and waiving the p		
Anchors to be set in ditch or fend		
Poles to be set on East Property]		
Grantor to be consulted before lir		
	nto set our hands and seals this 5th day of August,	1940.
Signed, Sealed and Delivered in the presence of:		
Richard P. Shuck	Nellie Jordan(S	EAL)
••••••••	·····(S	EAL)
		d
	156-26	7

DEED RECO	RD No. 156
STATE OF Illinois)	
)36. County of White)	
I, John M. Newman, a Notary Public, do her	reby certify that W. T. Jordan and Nellie Jordan
his wife, personally known to me to be the same	
going instrument, appeared before me this day in	
scaled and delivered the said instrument as thei	
poses therein set forth, including the release a	
Given under my hand and official seal, thi	
Ly Commission expires	
August 24, 1940	Notary Public.
(John M. Men (Notary (White County, 1	ALAN)
**************************************	** * * * * * * * * * * * * *
asgon. Dal 216 Jung 38:	
5	WAY #7431.
TRUSTEES - WESLEY CHAFEL CHURCH)	AAL #(4)1.
	record August 26, 1940 at 8:55 o'clock A. M.
THE ILLINGIS PIPE LINE COMPANY)	Drank multher, Recorder.
Check 4680	H 37 (104 - 4 ¹ / ₂)
FOR AND IN CONSIDERATION OF Two and no/100 Dollar	
hereby acknowledged, we the undersigned Board of	
ourselves, our successors and assigns, grant and	release to THE ILLINGIS PIPE LINE COMPANY. its
successors and assigns, the right, privilege and	
remove its lines of Telephone and Telegraph, incl	luding the necessary poles, wires and fixtures.
and to trim any trees along said lines to give of	learance to poles and wires thereon, with the
right to permit the attachment of the wires of an	by other company, upon, over and across the pro-
perty which we own, or inwithich we have any inter	rost, and upon and along the roads, streets or
nighways_adjoining_the_said_property,_described_s	
One acre more or less in the S N.E.1 of the S.E.1, Town 5 S.,	
County of White and State of Illinois, with the r	right of ingress and egress to and from the same
ereby releasing and waiving the right of homeste	ad.
One pole to be set just North of the Bouth	-
	r hands and seals this 5th day of August, 1940.
Signed, Scaled and Delivered n the presence of:	John M. Fields(SEAL)
Richard P. Shuck	T. M. Jordan
	(SEAL)
TATE OF Illinois	
ounty of White }SS. I, C. T. Land a Not.	ary Public, do hereby certify that John M.
ields and T. M. Jordan personally known to me to	be the same persons whose names are subscribed
o the foregoing instrument, appeared before me ta	is day in person, and acknowledged that they
igned, sealed and delivered the said instrument :	is their free and voluntary act, for the uses
nd purposes therein set forth, including the relation of the set o	ease and walver of the right of homestead.
Given under my hand and official seal, this	5th dey of August, A. D., 1940.

All pipelines laid hereunder by the Grantee shall be buried to such a depth as not to interfere with the ordinary cultivation of said land insofar as said right-of-way may be cultivated so as not to interfere with the rights hereby granted.

TO HAVE AND TO HOLD said easements, rights and rights-of-way unto R. Hal Compton Crude Oil Purchasing Co., its successors and assigns, so long as the same shall be useful for the purposes desired by Grantee, and it is specifically understood that this agreement shall be binding upon the heirs, representatives, successors and assigns of the parties hereto.

WITNESS Our hands this 2nd day of July, 1940.

...H. M. Adams.....

C.C. Morriel, Recorder.

The State of Illinois,) County of White.

Before me, John Britton, a Notary Public in and for White County, Illinois, on this day personally appeared H. M. Adams and Nora O. Adams, his wife, known to me to be the persons whose names are subscribed to the foregoing instrument, and acknowledged to me that they executed the same for the purposes and consideration therein expressed.

Given under my hand and seal of office this 14th day of August, A. D. 1940.

My Commission expires: (JOHN BRITTON) (NOTARY FUBLIC) Nov 3, 1943. (WHITE CO., ILL.) Illinois.

See assynt. Vol. 185 page 168.

RIGHT OF WAY #8099

Filed for record January 2, 1943 at 8:42 o'clock A. M.

dee Deed Val. # 347 pg. 185-196

* * * * * * * * * * * * * * * *

WILLARD ALLEN & Wf.

R. HAL COMPTON CRUDE OIL FURCHASING COMPANY

The State of Illinois,) County of White.)

KNOW ALL MEN BY THESE FRESENTS: That the undersigned, Willard Allen and Gladys Allen, his wife, hereinafter called Grantor (whether one or more) for and in consideration of the sum of \$14,00 Rodage (& 4.75 Damages) DOLLARS, cash in hand paid by M. B. Smith (By Draft), the receipt of which is hereby acknowledged, hereby grant and convey unto R. Hal Compton Crude Oil Purchasing Co., hereinafter called Grantee, its successors and assigns, theright of way, from time to time, to lay, construct, reconstruct, replace, renew, maintain, prepare, operate, change the size of and remove pipes and pipe lines for the transportation of oil, petroleum, or any of its products, gas, water, salt water and other substances, or any of them, and/or the right to erect and maintain telephone, telegraph, power and electric lines on said right of way over said premises without additional cost, but in case more than one pipe line is laid under this grant, atany time the same consideration stated shall be paid for each line so laid, after the first line, over, through, upon, under and across all that certain land situated in White County, State of Illinois containing 40 acres, more or less, being.....of the..... Survey. Said tract of land is bounded on the North by land claimed by On the East by land claimed by On the South by land claimed by..... On the West by land claimed by..... and is further described as follows: The North-East Quarter (1/4) of the South-West Quarter (1/4)of 34 Township 5-South, Range 8-East.

169/566

The Grantor shall have the right to fully use and enjoy the above-described premises, except as to the rights given to Grantee herein, and the Grantee hereby agrees to pay any damages which may arise to crops, timber, fences or buildings of said Grantor from the exercise of the rights herein granted. The Grantee herein shall have the right to select the route of said pipelines and to do and have whatever may be requisite or useful for the enjoyment of the rights herein granted, including the right of ingress and egress to and from said land, for the purpose of laying, maintaining, repairing and restoring said pipelines and said telephone, telegraph, power and electric lines, and for removing the same when desired by the Grantee.

All pipelines laid hereunder by the Grantee shall beburied to such a depth as not to interfere with the ordinary cultivation of said land insofer as said right-of-way may be cultivated so as not to interfere with the rights hereby granted.

TO HAVE AND TO HOLD said easements, rights and rights-of-way unto R. Hal Compton Crude Oil Purchasing Co., its successors and assigns, so long as the same shall be useful for the purposes desired by Grantee, and it is specifically understood that this agreement shall be binding upon the heirs, representatives, successors and assigns of the parties hereto.

WITNESS Our hands this 11th day of Sept., 1940.

....Willard Allen.....

The State of Illinois, County of White

Before me, John Britton, a Notary Public in and for White County, Illinois, on this day personally appeared Willard Allen and Gladys Allen, his wife, known to me to be the persons whose names are subscribed to the foregoing instrument, and acknowledged to me that they executed the same for the purposes and consideration therein expressed.

Given under my hand and seal of office this 21st day of September A. D. 1940.

(JOHN BRITTON) (NOTARY PUBLIC) (WHITE CO., ILL.)

...John Britton..... Notary Public in and for White County, Illinois

See asigns. Vol. 185 page 168.

RIGHT OF WAY #8100 See Deed #349, Pg 185-196 Filed for record January 2, 1943 at 8:44 o'clock A. M.

V. C. HILLYARD & WIFE TO R HAL COMPTON OPTIME OF

C. Marsis, Recorder.

R. HAL COMPTON CRUDE OIL FURCHASING COMPANY The State of Illincis,)

County of White.

KNOW ALL MEN BY THESE PRESENTS: That the undersigned, V. C. Hillyard and Lenora Hillyard, his wife, hereinafter called Grantor (whether one or more) for and in consideration of the sum of \$1.00 per Rod DOLLARS, cash in hand paid by....., the receipt of which is hereby acknowledged, hereby grant, and convey unto R. Hal Compton Grude Oil Purchasing Co., hereinafter called Grantee, its successors and assigns, the right of way, from time to time, to lay, construct, reconstruct, replace, renew, maintain, prepare, operate, change the size of and remove pipes and pipe lines for the transportation of oil, petroleum, or any of its products, gas, water, salt water and other substances, or any of them, and/or the right to erect and maintain telephone, telegraph, power and electric lines on said right of way over said premises without additional cost, but in case more than one pipe line is laid under this grant, at any time, the same consideration stated shall be paid for each line so laid, after the first line, over, through, upon, under and across all that certain land situated in White County, State of Illinois, containing

STATE OF ILLINOIS DEPARTMENT OF PUBLIC WORKS AND BUILDINGS DIVISION OF HIGHWAYS Springfield, Ill.

(Joseph 4. Pierce (Name) (Route SBI 14, Sec. 11 (County White (Sta.422/51 To Sta.440/31 (South

DEDICATION OF RIGHT OF WAY FOR PUBLIC ROAD PURPOSES

THIS INDENTURE WITNESSETH, That the Grantor & Joseph Z. Pierce and Catherine J. Pierce, husband and wife,

of the County of 'Thite and State of Illinois for and in consideration of the sum of
in hand paid by the State of Illinois acting by and through the Department of Public Works and Buildings, or on its behalf, the receipt whereof is hereby acknowledged, and the benefits resulting from the maintenance of the public highway, herein referred to, do, by these presents, hereby grant, convey and dedicate to the People of the State of Illinois, for the purpose of a public highway, a tract of land situated in the County of and State of Illinois, and described as follows:
A tract of land located in the North (alf (\mathbb{F}_2^1) of the Northwest Quarter (NSI) of Section 22, T55, R83 of the Third Principal Verillan, more particularly described as follows:
 A tract of land adjacent to the Sout- right of way line of State Bond Issue Route 14, extending from a line 483 feet East of and parallel to the West line of the Northeast Quarter (NEL) of the Northwest Quarter (NWL) of Section 27, 755, RSE of the Third Principal Meridian to the East right of way line of a public road located along the Yest line of said Section 22, the North limit of said tract is the South right of way line of State Sond Issue Route 14. The South limit of said
tract is a line 50 feet South of and parallel to the center of existing pavement on State Bond Issue Route 14, together with a triangular tract of land, one side 25 feet in Length coinciding with the East right of way line of said mublic road, along the West side of said Route 14, another side 25 feet in length coinciding with a line 60 feet South of and parallel to the center of . existing pavement on said Route 14, orth tracts
Full right, power and authority is hereby granted, conveyed and dedicated to the grantes herein to blant, grow, cultivate and maintain trees, plants and shrubs or any of them and also to do and perform any other lawful acts of highwaylandscaning which may be considered proper by the grantee on the above described tract of land.
containing <u>1 and 23/100</u> acres, more or less.
Sub-contribution of the state o
And the GrantorS. further, as a part of this dedication, agree to remove any and all fences, enclosures, buildings and other obstructions from the above described tract and to completely vacate the same within fifteen (15) days after notice in writing from the Department of Public Works and Buildings of the State of Illinois, and the Department of Public Works and Buildings of the State of Illinois, or any other state, county, township or district officials having authority as to public highways, and its or their rep- resentatives, engineers, agents, contractors, and employees are hereby authorized to enter into and take full and complete possession of said tract, and any fences, enclosures, buildings or other obstructions remaining thereon, after the expiration of asid fifteen (15) days, may be removed by them or either of them and the expense thereof the said GrantorE agree to pay upon demand.
IN WITNESS WHEREOF, the Grantor <u>s</u> ha <u>r</u> is hereunto set <u>their</u> hand <u>s</u> and seal <u>s</u> . this <u>28</u>
day of A, D. 19_52
[SEAL] Josech Z. Pierce [SEAL]
[SEAL] Catherine E, Pierce [SEAL]
[SEAL]
[SEAL]
[SEAL][SEAL]
STATE OF]
County of White Ss Stewart A. Pearce Notory Dublic
in and for said County and State, DO HEREBY CERTIFY thatJoseph Z. Pierce and Catherine E. Pierce, his wife,
personally known to me to be the same person. 8 whose name 3 Are subscribed to the foregoing
(STEWART A. PEARCE) (NOTARY PUBLIC) Instrument, appeared before me this day in person and acknowledged that <u>they</u> signed, sealed (METE COUNTY, ILLINOIS) and delivered the said instrument as <u>their</u> free and voluntary act, for the uses and purposes therein set forth.
Given under my band and notarial seal this <u>28</u> day of <u>June</u> A, D, 19 <u>5</u> 2
Stewart A. Pearce
Notary Public.
STATE OF
County of a Notary Public,
in and for said County and State, DO HEREBY CERTIFY that
personally known to me to be the same person whose name subscribed to the foregoing
instrument, appeared before me this day in person and acknowledged that signed, sealed
and delivered the said instrument as free and voluntary set, for the uses and purposes therein set forth.
Given under my hand and notarial seal this day of A. D. 19
Notary Public.
Filed for Record this 30th day of August A. D. 184 52 at 2145 o'alock A. M.

bere is now actually due \$9400.00 is hereby assigned for value received to Netropolitan Life Insurance Company.

IN TESTIMONY WHEREOF. The said Mercantile Mortgage Company hath hereunto caused its corporate seal to be ffixed, and these presents to be signed by its Assistant Vice President, and attested by its Assistant Secretary, his 21st day of July, A. D. 1953.

Atomic

ttested:	MERCANTILE MORTGAGE CO	epan y
L. D. Henson Assistant Secretary	By H. R. Storme	
YERISTANE SECLERALY	(MERCANTILE MORTCAGE COMPANY)	Fresident
tate of Illinois.	(INCORPORATED 1926 DELAWARE)	•
) sg. ounty of Williamson)]	I. Carl M. Harvel, a Notary Public, in and for the	county and state aforesaid, do
	as Assistant Vice President, and L. E. Henson, as	
	nois, who are personally known to me to be the sam	
	ment, appeared before me in person and acknowledge	
	r free and voluntary act and as the free and volun	
	be said Company's Board of Directors for the purpos	
	al seal this 21st day of July. A. D. 1953.	
y commission expires: 9/21/53	(CARL M. HARVEL) (NOTARY PUBLIC) <u>Carl M. Harvel</u> (<u>WILLIAMSON COUNTY, ILL.</u>)	Notery Public

. HERT GOWDY & WIFE)	EASEMENT #9515	
) TO)	Filed for record July 21, 1953 at 1:15 o'clock	P. M.
) . F. REBSTOCK, et al)	The gate	, Recorder.
	GRANT OF MASEMENT	÷
This agreement is hereby made	this 5th of April, 1953. by and between J. Bert G	
	and C. F. Rebatock, Bertis B. Williams and Stanle	
eferred to as the grantee:		
Whereas the grantor is the ow	ner of the following described real estate:	
The Southwest quarter	of the Northwest guarter of Section Sixteen (16).	Town 5
South, Range 8 East of		. <u> </u>
	o obtain as easement from grantor across the afore fore in consideration of \$1.00 and other good and v	
	rantors hereby grant to grantees the full right an	
cross real estate described herei	nbefore and the right to maintain said water line	together with the right to go upon
	epairing and maintaining said water line, the case that grantors may tap onto said water line at a co	
or tapping onto said water line.	This grant and agreement is hereby binding on our S WHEREOF, we have hereunto set our hands and seel	heirs, administrators, executors,
tate of Illinois,)	J. Bert	Gowdy (SEAL)
ounty of White) SS.	<u>Ruby Gon</u> Gr	antors
andy Goway who are personally know	and for the County in the State aforesaid, do here n to me to be the same persons whose names are sub	scribed to the foregoing instrument.
heir free and voluntary act, for	son and acknowledged that they signed, sealed and the uses and purposes therein set forth.including	the release and waiver of the
(6. 2.	y hand and notarial seal this 5th day of April. A. LAND)C. T. Lan	
	Y PUELIC) 0., ILL_)	
na se	* * * * * * * * * * * * * * *	·
· · · · · · · · · · · · · · · · · · ·		
· •	199-56	
-		

initia anto anto anto anto anto anto a		B 216 104
GHT OF WAY. Filed for	Record July 24 19.59 at 1:50 O'clock P. M. A # 73	սագետաբարանում է անուսեր՝ հ. է ենսուսեր՝ հ. է է է է է է է է է է է է է է է է է է
we week rate for	Record JULY 24 19.59 at 1:50 O'clock P. M. # 73	Recorder.
	RIGHT OF WAY	
AND IN CONSIDER	TION OF CHE	DOLLARS
Bod/when such grout	CHE d Edith M. Staley, his wife paid, the receipt of which is hereby acknowledged, and the further consideration of <u>50</u> whall be used or occupied,	centa
Norris City, Ill.		
		, Grantors,
eby grant to <u>ASHLA</u>	NE OIL & REFINING GO., ASHLANE, KY, , grantee its successors or assigns,	
rom time to time lay, r	naintain, operate and remove pipe lines for the transporation of oil, undersect, variate and remove pipe lines for the transportation of oil, undersect, variate and remove pipe lines for the transport of oil, undersect, variate and remove pipe lines for the transport of oil, undersect, variate and remove pipe lines for the transport of oil, undersect, variate and remove pipe lines for the transport of oil, undersect, variate and remove pipe lines for the transport of oil, undersect, variate and variate an	PERTREDUCTION CONTRACTOR
nship, Range <u>5 S 8E /</u>	Ethesamershall bedound accessary over and through <u>their</u> lands, situated in Enfi <u>4 65. EE</u> . Section-2. <u>4.35.</u> White County, State of Illinois, bounded and desc	
ine to run along We:	st side of West 1/2 of the Northcost 1/4 of Sec. 0 and in communes of a	;
	1/4 CI 380 55, 52, 62 & 65, 65, Whate Co, 111,	74 OI 34
reement not revoki ;reement not revoki	2 - 65. 8E. an additional pipeline. ng Old agreement from Kingwood Oil Co. of year 1940. This Agreement for .	one pipeline only.
		-
	8. Mart #247 00 185-1912	
	See Deed #347 pg 185-196	
i ingress and egress to a nises, except for the pu	and from the same. The said grantor <u>s</u> , <u>their</u> heirs or assigns to fully use and rpose hereinbefore granted to the said grantee, which hereby agreesto pay any damages wh	l enjoy the said ich may arise to
is and lences from layin	ig, maintaining, operating and removing said pipe antidelegraphic delegroup lines; said ascertained and determined by three disinterested persons, one thereof to be appointed by the	damages if not
heir heirs or assign	s, one by the said grantee, its successors or assigns, and the third by the two so appointed s	hre hiezarote a
award of such persons s	hall be final and conclusive. And the said grantee, its successors or assigns, is further grante	ed the right from
ntee, the amount of whit	size of its pipes, the damages, if any, to crops and fences in making such change, to be p ch damages is to be ascertained as above provided. Any or all pipe lines covered by this gran	nt will be buried
ow plow depth upon requ	est of grantor. Should moneyheateone pipe line be laid under this grant the said grantee, i	ts successors or
for 3" <u>75</u> cent	grantors <u>their</u> heirs or assigns at the rate of <u>scorts per red for 27 50</u> is per rod for 4" and <u>scorts</u> cents per rod for for so laid.	cents per
The said grantor obtain	ned title to said land by from	
·····	dated, 1, recor	
re-Circuit-Cherkostotinos	at construct in Volume of at	page
WITNESS	hand - this 20 day of July A. D. 19	59
ed, sealed and delivered		(SEAL)
••••••••••••••••••••••••••••••••••••••	Edith N. Staley	
		· · · · ·
		· ·
TE OF ILLINOIS.	IKLINONSKERRMXREXACKNOWLEDGMENT	
NTY OF <u>White</u>	\$8.	
. <u>W. D. Farr</u>	wabash actin nar, a Notary Public in and for sai	Tran & for White Co.
aforesaid, to hereby c		V
•		~.
	personally known to me to be the same person S whose names are subscribed to	-
ARMER) PUBLIC)	instrument, appeared before me this day in person and acknowledged that <u>they</u> significant	
CUNTY, ILLENOIS)	free and voluntary act, for the uses and purposes therein set forth.	
	,	
	W, D. Farmer	
	N	otary Public.
andra andra andra a cara da ser esta de la serie d	ೆ ಎಲ್ಲಿ ಸ್ವಾಲಕ್ ಕಾರ್ಯಕ್ರಿ ಕಾರ್ಯಕ್ರಿ ಕಾರ್ಯಕ್ರಿ ಸಂಸಾಧ ಸಂಗತ್ತರವರು ಕುಟ್ಟು ಮುಂದು ಸಂಗ್ರಾಮಕ್ರಿ ಕ್ರಮಕ್ರಿ ಸ್ಥಾನವರ್ಷ ನಾಡುಗಳ ಸಂಪತಿಸುವಂದು ಸಂಸ್ಥೆ ಸಂಪತಿಸಿದ್ದರೆ.	անահում տուպիր ապարցություն էլը։ էլ է է է է է է է է է է է է է է է է է է
		· · · · · · · · · · · · · · · · · · ·

purposes as I might or could do if personally present, hereby ratifying all that my said Attorney shall lawfully do or cause to be done by virtue of these presents. The powers and authority hereby conferred upon my said Attorney shall be applicable to all real and personal property or interests therein now owned or hereafter acquired by me and wherever situate.

My said Attorney is empowered hereby to determine in his sole discretion the time when, purpose for and menner in which any power herein conferred upon him shall be exercised, and the conditions, provisions and covenants of any instrument or document which may be executed by him pursuant hereto; and in the accutation or disposition of real or personal property, my said Attorney shall have exclusive power to fix the terms thereof for cash, credit and/or property, and if on credit with or without security.

The undersigned, if a married woman, hereby further authorizes and empowers my said Attorney, as my duly, authorized agent, to join in my behalf, in the execution of any instrument by which any community real property or any interest therein, now owned or hereafter acquired by my spouse and myself, or either of ps, is sold, leased, encumbered, or conveyed.

When the context so requires, the masculine gender includes the feminine and/or neuter, and the singular number includes the plural.

Witness our hand this 12 day of FEBRUARY, 1960.

55.

Betty Jeans Thornton

BETTY JEANE THORNTON STATE OF CALIFORNIA)

COUNTY OF

SAN BERNARDINO

On FEBRUARI 12, 1960 before me, the undersigned, a Notary Public in and for said County and State, personally appeared FRITZY J. THORNTON BETTY JEANS THORNTON known to me to be the persons whose names subscribed to the within instrument and acknowledged that THEY executed the same.

WIINESS my hand and official seal My Commission Expires March 31, 1961

(NOTARY PUBLIC (SAN BERNARDING CO., CALIF.)

Fritzy

Fritzy J.

Thorn ton

Choraton

216-380

(Seal) Della May Wanamaker Notary Public in and for said County and State.

CHIO OIL COMPANY	assignment of rights of way # Lol2	•
то	Filed for Record Rebruary 22, 1960 at	8116 ørelock A.N.
MARATHON PIPE LINE COMPANY	Defillage forter Recorder.	
KNOW ALL MEN BY THESE PH	ESENTS :	

WHEREAS, under date of November 19, 1959, The Ohio Cil Company, an Ohio corporation (Assigner), entered into a written contract with Marathen Pipe Line Company, a Delaware corporation (Assignee), providing for the transfer, assignment and conveyance of all of Assignor's pipe line assets wherever located, including all right of way grants, to Assignee upon the terms and provisions contained in said contract;

NOW THEREFORE, in consideration of the foregoing, Assignor does hereby assign, transfer and convey to Assignce, its successors and assigns, effective January 1, 1960, all of Assignor's right, title and interest in and to the following right of way grants located in the County of White, State of Illinois, for a full description of which reference is hereby made to the respective book and page of the records of said county where said right of way grants are recorded, to wit:

BX 10	CUNTY, ILLINOIS			ł
<u>NO.</u>	GRANTOR	GRANTEE	DATE OF	RECRODED
2	Mary Ethel Brown, st con	The Illinois Pipe Line Co.	<u>INSTRUMENT</u> 5/27/40	BOOK PAGE
3] 4	Charles Lee, et al John P. Jones, et ux		6/17/10	154 130 154 321
6&7	Hattie Blackledge, et al	30	5/27/40 5/28/40	154 131
647	Mattie Blackledge, Gdn. of Jesse & Glendale Blackledge	ท	7/15/40	154 132 154 531
9&11 13&15	Maude M. Blacklidge, et con	11	5/29/40	156 324
16, 18	Gertrude Bixenstine	и	5/26/40	154 133
20 & 21 22 & 24	Suma R. Powell Elvis G. Potter, et ux	н	6/21/40	156 323
25	A. J. Elliott	8	5/30/40 6/26/40	154 134
25 27 & 28	A. J. Elliott Nerthe E. Short	ta İt	6/21/41	154 356 164 110
27&28 30	Martha E. Short	II .	6/26/40 6/21/41	154 357 164 109
)1	Bess Fload Williams, et con James Endicott, et al	R 41	6/18/40	151, 322
31&33 - 32&34	Cyril C. Endicott Mertie A. Postel	a Li	5/31/40 7/19/60	156 00
33 36	James M. Endicott. et al	11 12	6/1/40 5/31/40	154 136 154 235 154 137
37	Fred Wise, Sr., et ux Mary B. Griesbaum	9	5/29/40	154 235 154 137 154 138
38 & 39	Edward H. Coad, et ux	н К	6/3/40 5/29/40	154 138
BX 102	•		J/ 17/4V	154 139
2 & 24	Elvis G. Fotter. et ux	LL LL	_ /_ 4 _	
3 3 1	Mary A. Hanks, et al	17	9/7/40 9/9/40	157 121 157 120
6	Mrs. Caroline Hon, et con Andrew Elliott, et ux	18 11	6/28/40	154 360
1833	Mary A. Hanks Cyril C. Endicott	IF	9/7/40 6/28/40	157 119 154 359
2 & 34	Martie A. Postel	a tt	8/21/40 9/20/40	157 118
ex <u>103</u>	· .			157 236
E	- Loyd H. Price, et ux	u	6/JL/LO	154 243
	Leonard D. Apple, et ux Roger J. Williams, et ux	17	6/19/40	154 243 154 293
& 8	Herman Frymine, et ux John M. Fields, et ux	н	6/18/40 6/19/40	154 294 154 295
1	J. William Garrison	23 11	6/20/40	154 293 154 294 154 295 154 295 154 295 154 295 154 297 154 297 154 299 154 241
356	S. M. Trousdale, et ux Marion Bleeks, et ux	12 17	6/15/1+0 6/19/1+0	154 242 154 297
6	W. S. Hava, et ux	۲. ٤	6/19/40 6/15/40	154 299 154 241
9 1	B. J. Dining Lucy Wilson, et al	() 2	6/15/40	
2 3	W. M. Finney	- 9	6/21/40 6/15/40	154 301 154 240
<u>1</u>	Tessie Schremp J. P. Smith, et ux	51	6/27/40	
5	J. P. Smith, et ux Blanche M. Smith, et al	ti 	6/19/40 6/19/40	156 189 154 349
9	Frances E. Archer, et con	8	6/19/40	156 190
7 2 2	Victor A. Mitchell, et ux Rose Faust, et con	b	6/15/40 6/17/40	154 302 154 303
2	Hattie Ebrhardt	£t	6/15/L0 6/15/L0	154 239
å 37	Jesse O. Bryant, et ux Curtis E. Matz, et ux	" The Illinois Pipe Line Co.	6/25/40	154 347 156 189 155 190 155 190 154 302 154 303 154 239 154 238 154 305 154 305 154 305
3	Adam Lutz, et ux		6/19/40 6/15/40	154 305 154 305
	Elijah Hutchcraft, et con Kate Gates, et al	CT CT	6/19/40 6/19/40	154, 305 154, 306 154, 307 154, 532 154, 533 154, 308 V
) 	Katie Gates, Gdn. of Roy A. Gat S. R. Brown, et ux	85 I) II	7/15/40	154 532 154 533 154 308 V
& 46	Dora G. White, et con	a	6/17/40 6/17/40	151, 308 V 151, 309 V
	Mrs. Lizzie Rosselot, et al Duane C. Rosselot	64 12	6/19/40	
	Pauline Downen, at al Edward Downen, at al	n	7/2/40 6/17/40	154 350 154 353
	Pauline Downen, Conservator	Li M	6/25/40 11/18/40	154, 309 154, 351 154, 350 154, 353 154, 352 159, 382
2 4 41 2 4 40 4 4 40 1 4 51	of David R. Downen Estate Fred Winter, et ux	16		
	Charles Stocks, et uz	10	6/17/40 6/18/40	154 310 154 363 154 355
	William Sumpter, et al Helen P. Doerr, et al	n - 11	6/18/10 6/25/10 6/25/10	154, 310 154, 363 154, 355 154, 361 154, 311 154, 313 154, 314 163, 564, 154, 315
	Daniel Morrill, et ux Mayme Neu, et al		6/19/40 6/19/40	154 361 154 311
, 68 & 7	1 Arthur Schumaker, et uv	n	6/24/40 6/21/40	15h 313 15h 31h
, 68 & 71	1 Arthur Schumaker, et ux C. Y. Schanzle, et ux	ta 27	5/27/11	154 314 163 584
	Alvina Robley, et al	и	6/22/40	151 315
	Elizabeth Geuss, et al Martin Winter, et ux	21 21	6/27/40 6/29/40	154 425 154 423
	John J. Hertlein	er It	6/21/40 6/17/40	154 316 154 317
& 77	John G. Funkhouser, et ux Margaret P. Reynolds, et al	it D	6/18/40 7/3/40	154 125 154 428 154 316 154 317 155 317 156 50 154 320
& 77	Baylus Hargrave, et ux	н И	7/3/40 6/17/40	156 . 50-7

İ

BX <u>104</u>			· -				• •	200 200
1 2	Frank Walker	1J	9/25/40	157	267			
3	J. F. Dunn, et al Eva Taylor, et con	it D	7/31/40	<u> </u>	367 193			
4	-C. E. Murdach. et ux	61	7/31/60 - 8/1/40	156	194 196			
5 6	-John K. Fields, et al Helene Buss Menry, et al	BC	: 8/5/60	156	265			
7 12 & 13	"Eva Williams	N	9/3/40 7/31/40	158 156	413 195			1
14	W. T. Jordan, et ux Curtis South, et ux	t) IN	7/31/40 8/5/40 8/5/40	156	264	•		
15 22불	Marion Bleeks, et ux W. M. Finney	88 21	8/2/40	136	263 197		•	
28	Frances E. Archer, et con	53	7/26/40 7/26/40	156 156	120 121			
36	Katherine E. Stein Adam Lutz, et ux	ti 1)	7/25/40	156	100			
30 56	Elijah Hutchcraft, et ux John E. Behlsber, et ux	ir ti	7/24/40 8/19/40	156	100 369			
14 15 22 23 33 36 38 56 57 1 8 66	Senry Morrill, et ux		7/25/40 8/19/40	1 56 156	101			
71	Clyde P. Stone, et ux Arrena Hooker	n Ir	10/7/40	157	369 398			
76	Frank S. Barbre, et ux	IL III	9/10/40 9/11/40	157 157	117 116			
BX <u>121</u>				ſ				
182 179	Thomas F. Hanagan	Sohio Corporation, Inc.	11/26/40	159	242		•	•
183 & 186	Henry Hutchcraft, et ux Francis Dunn, et ux	" Sohio Cerporation	11/29/40 11/20/40	159 159	243 .			
184 187	W. C. Williams, et ux Loyd Price, et ux	a.	11/25/40	159	2140 2144			
BI 101	co UK	17	11/29/10	159	241			
5 & 7	Hattie Blackledge, et al		•					
·		The Illinois Pipe Line Co.	· 5/28/40	154	530			
hest mo		MENTARY STAMPS CANCELLED.)						
avotyuu • • • • • • • • •	agrees to assume all of the o	bligations of the Grantee na	amed in said ri	ght of way	grants	and to		
ALC BUG HOLD A:	signor darmiess from and again							
A		st any and all claims which	may arise out	of its own	erabip	or use (of	
sald grants from	and after January 1, 1960, the	e effective date of this Ass	signment.					1
sald grants from	and after January 1, 1960, the	e effective date of this Ass	signment.					[
ald grants from IN WITHE	a and after January 1, 1960, the SS WHEREOF, The Ohic Oil Compan	e effective date of this Ass my has caused this instrument	signment. It to be execute	od by ats				ļ
IN WITH IN WITH Officers and ite	and after January 1, 1960, the SS WHEREOF, The Ohio Oil Compan corporate seal to be hereunto	e effective date of this As: my has caused this instrument affixed, on this 16th day o	ilgnment. It to be execute I December, 195	od by ats				ļ
IN WITH IN WITH Officers and ite	a and after January 1, 1960, the SS WHEREOF, The Ohic Oil Compan	e effective date of this As: ny has caused this instrumer affixed, on this 16th day o THE OHIO OI	signment. at to be execute 2 December, 195 L COMPANY	od by ats				ļ
Said grants from IN WITNE officers and its	and after January 1, 1960, the SS WHEREOF, The Ohio Oil Compan corporate seal to be hereunto THE OHIO OIL COMPANY	e effective date of this As: my has caused this instrument affixed, on this 16th day of THE OKIO OI By <u>J. R.</u> Vi	signment. at to be execute of December, 195 L COMPANY Donnell ce-President	od by ats				ļ
IN WITHE IN WITHE officers and its (ttest: <u>R. H. Brown</u>	and after January 1, 1960, the SS WHEREOF, The Ohio Oil Compan corporate seal to be hereunto THE OHIO OIL COMPANY SEAL	e effective date of this Ass my has caused this instrumer affixed, on this 16th day o THE OMIO OI <u>By J. R.</u> J. R. DON	signment. At to be execute of December, 199 L COMPANY Donnell co-President NELL	od by ats				
IN WITHE IN WITHE officers and its ((ttest: <u>R. H. Brown</u> Assistant Sec	and after January 1, 1960, the SS WHEREOF, The Ohio Oil Compan corporate seal to be hereunto THE OHIO OIL COMPANY SEAL	e effective date of this As: my has caused this instrument affixed, on this 16th day of THE OKIO OI By <u>J. R.</u> Vi	signment. At to be execute of December, 199 L COMPANY Donnell co-President NELL	od by ats				
IN WITHE IN WITHE fficers and its ((ttest: <u>R. H. Brown</u> Assistant Sec	and after January 1, 1960, the SS WHEREOF, The Ohio Oil Compan corporate seal to be hereunto THE OHIO OIL COMPANY SEAL	e effective date of this Ass my has caused this instrument affixed, on this 16th day of THE OHIO OI By_J.R. J.R. DON (APPROVED AS T ""	signment. At to be execute of December, 199 L COMPANY Donnell co-President NELL	od by ats				•
IN WITNE IN WITNE fficers and its ((ttest: <u>R. H. Brown</u> Assistant Sec H. BROWN	and after January 1, 1960, the SS WHEREOF, The Ohio Oil Compan corporate seal to be hereunto THE OHIO OIL COMPANY SEAL	e effective date of this Ass my has caused this instrument affixed, on this 16th day of THE OHIO OI By J. R. DON (AFFROVED AS T	signment. At to be execute of December, 199 L COMPANY Donnell co-President NELL	od by ats				
IN WITHE IN WITHE fficers and its (ttest: <u>R. H. Brown</u> Assistant Sec H. EROWN ste of Ohio	and after January 1, 1960, the SS WHEREOF, The Ohio Oil Compan corporate seal to be hereunto THE OHIO OIL COMPANY SEAL	e effective date of this Ass my has caused this instrument affixed, on this 16th day of THE OHIO OI By_J.R. J.R. DON (APPROVED AS T ""	signment. At to be execute of December, 199 L COMPANY Donnell co-President NELL	od by ats				
IN WITHE IN WITHE fficers and ite ((ttest: R. H. Brown Assistant Sec H. BROWN ate of Ohio unty of Hancocl	<pre>i and after January 1, 1960, the SS WHEREOF, The Ohio Oil Compan corporate seal to be hereunto THE OHIO OIL COMPANY SEAL ; ; ; ; ;;;;;;;;;;;;;;;;;;;;;;;;;;;;;</pre>	e effective date of this Ass my has caused this instrument affixed, on this 16th day of THE OHIO OI By J. R. DON (AFFROVED AS T (ACKNOWLEDOMENT	signment. at to be execute of December, 199 L COMPANY <u>Donnell</u> co-President NELL C FORM	9	duly au	,		
IN WITHE IN WITHE fficers and its ((ttest: <u>R. H. Brown</u> Assistant Sec H. BROWN ate of Ohio unty of Hanced I, a not	and after January 1, 1960, the SS WHEREOF, The Ohio Oil Compan corporate seal to be hereunto THE OHIO OIL COMPANY SEAL SEAL SEAL SS.	e effective date of this Ass my has caused this instrumer affixed, on this 16th day o THE ONIO OI By <u>J. R.</u> J. R. DON (<u>APPROVED AS T</u> <u>ACKNOWLEDOMENT</u> and county aforesaid, do hu	signment. at to be execute at to be execute a December, 199 L COMPANY Donnell ce-President MELL D FORM)) ereby certify t	bat on the	duly au	thorized		
IN WITHE IN WITHE fficers and its ((test: R. H. Brown Assistant Sec H. BROWN ate of Ohio unty of Hancoel I, a not: cember, 1959, 2	A and after January 1, 1960, the SS WHEREOF, The Ohio Oil Company Corporate seal to be hereunto THE OHIO OIL COMPANY SEAL SEAL SEAL SEAL SEAL SEAL SEAL SEAL Any public in and for the state R. DONNELL and R. H. BROWN,	e effective date of this Ass my has caused this instrument affixed, on this 16th day of THE OHIO OF By J. R. DON (APPROVED AS T (ACKNOMIEDOMENT and county aforesaid, do he Vice President and Assistant	signment. at to be execute of December, 199 L COMPANY Donnell co-President NELL D FORM) Presby certify t t Secretary, re	bat on the	duly au ≱17th d	thorized		
IN WITHE IN WITHE fficers and its ((ttest: <u>R. H. Brown Assistant Sec</u> H. BROWN ate of Ohio unty of Hancoc! I, a not: cember, 1959, d 1 Company, an C	<pre>a and after January 1, 1960, the SS WHEREOF, The Ohio Oil Compan corporate seal to be hereunto THE OHIO OIL COMPANY SEAL) set ; ; ; ; ; ; ; ; ; ; ; ; ; ; ; ; ; ; ;</pre>	e effective date of this Ass my has caused this instrumer affixed, on this 16th day o THE OHIO OI <u>By J. R.</u> J. R. DON <u>(APPROVED AS T</u> <u>ACKNOWLEDOMENT</u> and county aforesaid, do how Vice President and Assistant peared before me and, being	signment. at to be execute of December, 195 L COMPANY Donnell co-President NELL C FORM)) ereby cortify t t Secretary, re- first duly second	hat on the spectively	duly au e 17th d 7, of Th	thorized e Ohio	1	
IN WITHE officers and its officers and its (ttest: <u>R. H. Brown</u> <u>Assistant Sec</u> H. BROWN tate of Ohio bunty of Hancock I, a nota scember, 1959, d 1 Company, an C knowledged that	<pre>a and after January 1, 1960, the SS WHEREOF, The Ohio Oil Compan corporate seal to be hereunto THE OHIO OIL COMPANY SEAL) sEAL) set) ss.) ss.) ss.) ss.) ss.) ss.) hio corporation, personally app ; they signed the foregoing doce</pre>	e effective date of this Ass my has caused this instrumer affixed, on this 16th day o THE OHIO OI <u>By J. R.</u> J. R. DON <u>(APPROVED AS T</u> <u>ACKNOWLEDOMENT</u> and county aforesaid, do how Vice President and Assistant peared before me and, being	signment. at to be execute of December, 195 L COMPANY Donnell co-President NELL C FORM)) ereby cortify t t Secretary, re- first duly second	hat on the spectively	duly au e 17th d 7, of Th	thorized e Ohio	1	
IN WITHE officers and its ((ttest: <u>R. H. Brown Assistant Sec</u> . H. BROWN tate of Ohio bunty of Hancoc! I, a not scember, 1959, d 11 Company, an C knowledged that af purposes here	<pre>and after January 1, 1960, the SS WHEREOF, The Ohio Oil Compan corporate seal to be hereunto THE OHIO OIL COMPANY SEAL) ss.)) ss.)]]]]]]]]]]]]]]]]]]</pre>	e effective date of this Ass my has caused this instrumer affixed, on this 16th day o THE ONIO OI <u>Sy_J.R.</u> J.R. DON <u>(APPROVED AS T</u> <u>ACKNOWLEDOMENT</u> and county aforesaid, do in Vice President and Assistant peared before me and, being ument in the respective cape	signment. at to be execute of December, 195 L COMPANY Donnell co-President NELL C FORM)) ereby cortify t t Secretary, re- first duly such actiles therein	bat on the spectively m by me, set forth	duly au = 17th d 7, of Th several: , for t	thorized e Ohio	1	
IN WITHE officers and its officers and its ((ttest: <u>R. H. Brown</u> Assistant Sec . H. BROWN tate of Ohio bunty of Hancoc! I, a not scember, 1959, a il Company, an C cknowledged that M purposes here	<pre>a and after January 1, 1960, the SS WHEREOF, The Ohio Oil Compan corporate seal to be hereunto THE OHIO OIL COMPANY SEAL) sEAL) set) ss.) ss.) ss.) ss.) ss.) ss.) hio corporation, personally app ; they signed the foregoing doce</pre>	e effective date of this Ass my has caused this instrumer affixed, on this 16th day o THE ONIO OI <u>Sy_J.R.</u> J.R. DON <u>(APPROVED AS T</u> <u>ACKNOWLEDOMENT</u> and county aforesaid, do in Vice President and Assistant peared before me and, being ument in the respective cape	signment. at to be execute of December, 195 L COMPANY Donnell co-President NELL C FORM)) ereby cortify t t Secretary, re- first duly such actiles therein	bat on the spectively m by me, set forth	duly au = 17th d 7, of Th several: , for t	thorized e Ohio	1	
IN WITHE officers and its (ttest: <u>R. H. Brown Assistant Sec</u> . K. BROWN tate of Ohio bunty of Hancoc) I, a not scember, 1959, d Company, an C knowledged that is purposes here In witness	and after January 1, 1960, the SS WHEREOF, The Ohio Oil Compan corporate seal to be hereunto THE OHIO OIL COMPANY SEAL SEAL SEAL SEAL SEAL SEAL SEAL SEAL	a effective date of this Ass my has caused this instrumer affixed, on this 16th day o THE ONIO OI By_J.R. J.R. DON (APPROVED AS T (signment. at to be execute of December, 195 L COMPANY Donnell co-President NELL C FORM)) ereby certify t t Secretary, re- first duly such ucities therein d the year befor Brown	bat on the spectively m by me, set forth	duly au = 17th d 7, of Th several: , for t	thorized e Ohio	1	
IN WITNE IN WITNE fficers and its ((ttest: <u>R. H. Brown</u> <u>Assistant Sec</u> H. BROWN Exte of Ohio with of Hancool I, a not; icember, 1959, J l Company, an C knowledged that d purposes here In witness commission exp BERT A. BROWN, FINDLAT. OHIO	<pre>and after January 1, 1960, the SS WHEREOF, The Ohio Oil Compan corporate seal to be hereunto THE OHIO OIL COMPANY SEAL) seary) seary public in and for the state . R. DONNELL and R. H. BROWN, which corporation, personally app : they signed the foregoing door in set forth. s whereof, I have hereunto set ires: NOTARY PUBLIC (NOTARY)</pre>	e effective date of this Ass my has caused this instrumer affixed, on this 16th day o THE ONIO OI <u>Sy_J.R.</u> J.R. DON <u>(APPROVED AS T</u> <u>ACKNOWLEDOMENT</u> ACKNOWLEDOMENT and county aforesaid, do in Vice President and Assistant peared before me and, being ument in the respective cape my hand and seal the day an <u>Robert A.</u> Notary	signment. at to be execute of December, 195 L COMPANY Donnell co-President NELL C FORM)) ereby certify t t Secretary, re- first duly such ucities therein d the year befor Brown	bat on the spectively m by me, set forth	duly au = 17th d 7, of Th several: , for t	thorized e Ohio	1	
IN WITNE IN WITNE fficers and its ((ttest: <u>R. H. Brown</u> <u>Assistant Sec</u> H. BROWN Exte of Ohio with of Hancool I, a not; icember, 1959, J l Company, an C knowledged that d purposes here In witness commission exp BERT A. BROWN, FINDLAT. OHIO	<pre>a and after January 1, 1960, the SS WHEREOF, The Ohio Oil Compan corporate seal to be hereunto THE OHIO OIL COMPANY SEAL) set) ss.) (ss.) ss.) (ss.) ss.) () () () () () () () () ()</pre>	a effective date of this Ass my has caused this instrumer affixed, on this 16th day o THE ONIO OI By_J.R. J.R. DON (APPROVED AS T (signment. at to be execute of December, 195 L COMPANY Donnell co-President NELL C FORM)) ereby certify t t Secretary, re- first duly such ucities therein d the year befor Brown	bat on the spectively m by me, set forth	duly au = 17th d 7, of Th several: , for t	thorized e Ohio	1	
IN WITHE IN WITHE officers and its ((ttest: <u>R. H. Brown</u> <u>Assistant Sec</u> H. BROWN tate of Ohic bunty of Hancech I, a not; scember, 1959, ; l Company, an C knowledged that d purposes here In withes BERT A. BROWN, ETADLAY. OHIC	<pre>and after January 1, 1960, the SS WHEREOF, The Ohio Oil Compan corporate seal to be hereunto THE OHIO OIL COMPANY SEAL) seary) seary public in and for the state . R. DONNELL and R. H. BROWN, which corporation, personally app : they signed the foregoing door in set forth. s whereof, I have hereunto set ires: NOTARY PUBLIC (NOTARY)</pre>	e effective date of this Ass my has caused this instrumer affixed, on this 16th day o THE ONIO OI <u>Sy_J.R.</u> J.R. DON <u>(APPROVED AS T</u> <u>ACKNOWLEDOMENT</u> ACKNOWLEDOMENT and county aforesaid, do in Vice President and Assistant peared before me and, being ument in the respective cape my hand and seal the day an <u>Robert A.</u> Notary	signment. at to be execute of December, 195 L COMPANY Donnell co-President NELL C FORM)) ereby certify t t Secretary, re- first duly such ucities therein d the year befor Brown	bat on the spectively m by me, set forth	duly au = 17th d 7, of Th several: , for t	thorized e Ohio	1	
IN WITHE IN WITHE officers and its ((ttest: <u>R. H. Brown</u> <u>Assistant Sec</u> H. BROWN tate of Ohic bunty of Hancech I, a not; scember, 1959, ; l Company, an C knowledged that d purposes here In withes BERT A. BROWN, ETADLAY. OHIC	A and after January 1, 1960, the SS WHEREOF, The Ohio Oil Company Corporate seal to be hereunto THE OHIO OIL COMPANY SEAL SEAL SEAL SEAL SEAL SEAL SEAL SEAL	e effective date of this Ass my has caused this instrumer affixed, on this 16th day o THE ONIO OI <u>Sy_J.R.</u> J.R. DON <u>(APPROVED AS T</u> <u>ACKNOWLEDOMENT</u> ACKNOWLEDOMENT and county aforesaid, do in Vice President and Assistant peared before me and, being ument in the respective cape my hand and seal the day an <u>Robert A.</u> Notary	signment. at to be execute of December, 195 L COMPANY Donnell co-President NELL C FORM)) ereby certify t t Secretary, re- first duly such ucities therein d the year befor Brown	bat on the spectively m by me, set forth	duly au = 17th d 7, of Th several: , for t	thorized e Ohio	1	
IN WITHE IN WITHE officers and its ((ttest: <u>R. H. Brown</u> Assistant Sec. H. BROWN tate of Ohic bunty of Hancech I, a not: scember, 1959, J Company, an C knowledged that if purposes here In withes EERT A. BROWN, ETADLAY. OHIC	A and after January 1, 1960, the SS WHEREOF, The Ohio Oil Company Corporate seal to be hereunto THE OHIO OIL COMPANY SEAL SEAL SEAL SEAL SEAL SEAL SEAL SEAL	e effective date of this Ass my has caused this instrumer affixed, on this 16th day o THE ONIO OI Sy_J.R. J. R. DON (APPROVED AS T (signment. at to be execute of December, 195 L COMPANY Donnell co-President NELL C FORM)) ereby certify t t Secretary, re- first duly such ucities therein d the year befor Brown	bat on the spectively m by me, set forth	duly au = 17th d 7, of Th several: , for t	thorized e Ohio	1	
IN WITHE IN WITHE officers and its ((ttest: <u>R. H. Brown</u> Assistant Sec. H. BROWN tate of Ohic bunty of Hancech I, a not: scember, 1959, J Company, an C knowledged that if purposes here In withes EERT A. BROWN, ETADLAY. OHIC	A and after January 1, 1960, the SS WHEREOF, The Ohio Oil Company Corporate seal to be hereunto THE OHIO OIL COMPANY SEAL SEAL SEAL SEAL SEAL SEAL SEAL SEAL	e effective date of this Ass my has caused this instrumer affixed, on this 16th day o THE ONIO OI Sy_J.R. J. R. DON (APPROVED AS T (signment. at to be execute of December, 195 L COMPANY Donnell co-President NELL C FORM)) ereby certify t t Secretary, re- first duly such ucities therein d the year befor Brown	bat on the spectively m by me, set forth	duly au = 17th d 7, of Th several: , for t	thorized e Ohio	1	
IN WITHE IN WITHE IN WITHE Ifficers and its ((ttest: <u>R. H. Brown</u> <u>Assistant Sec</u> H. BROWN tate of Ohio winty of Hancoci I, a not; scember, 1959, J Company, an C knowledged that d purposes here In withes Commission exp BERT A. BROWN, FINDLAY, OHIO	A and after January 1, 1960, the SS WHEREOF, The Ohio Oil Company Corporate seal to be hereunto THE OHIO OIL COMPANY SEAL SEAL SEAL SEAL SEAL SEAL SEAL SEAL	e effective date of this Ass my has caused this instrumer affixed, on this 16th day o THE ONIO OI Sy_J.R. J. R. DON (APPROVED AS T (signment. at to be execute of December, 195 L COMPANY Donnell co-President NELL C FORM)) ereby certify t t Secretary, re- first duly such ucities therein d the year befor Brown	bat on the spectively m by me, set forth	duly au = 17th d 7, of Th several: , for t	thorized e Ohio	1	
IN WITNE IN WITNE fficers and its ((ttest: <u>R. H. Brown</u> <u>Assistant Sec</u> H. BROWN Exte of Ohio with of Hancool I, a not; icember, 1959, J l Company, an C knowledged that d purposes here In witness commission exp BERT A. BROWN, FINDLAT. OHIO	A and after January 1, 1960, the SS WHEREOF, The Ohio Oil Company Corporate seal to be hereunto THE OHIO OIL COMPANY SEAL SEAL SEAL SEAL SEAL SEAL SEAL SEAL	e effective date of this Ass my has caused this instrumer affixed, on this 16th day o THE ONIO OI Sy_J.R. J. R. DON (APPROVED AS T (signment. at to be execute of December, 195 L COMPANY Donnell co-President NELL C FORM)) ereby certify t t Secretary, re- first duly such ucities therein d the year befor Brown	bat on the spectively m by me, set forth	duly au = 17th d 7, of Th several: , for t	thorized e Ohio	1	
IN WITHE IN WITHE fficers and its ((ttest: <u>R. H. Brown</u> <u>Assistant Sec</u> H. BROWN wate of Ohio with of Hancool I, a not; cember, 1959, d l Company, an C knowledged that of purposes here In withes Commission exp BERT A. BROWN, FINDLAY, OHIO	A and after January 1, 1960, the SS WHEREOF, The Ohio Oil Company Corporate seal to be hereunto THE OHIO OIL COMPANY SEAL SEAL SEAL SEAL SEAL SEAL SEAL SEAL	e effective date of this Ass my has caused this instrumer affixed, on this 16th day o THE ONIO OI Sy_J.R. J. R. DON (APPROVED AS T (signment. at to be execute of December, 195 L COMPANY Donnell co-President NELL C FORM)) ereby certify t t Secretary, re- first duly such ucities therein d the year befor Brown	bat on the spectively m by me, set forth	duly au = 17th d 7, of Th several: , for t	thorized e Ohio	1	

TN TTAKSS WHREFOR WE have here	unto set our hands and seals this 5th day of August	I
Signed, Sealed and Delivered	anto set our nands and sears this but day of August	, 1940
in the presence of:	Curtis South	(SEAL)
Richard P. Shuck	Laura South	(SEAL)
•••••	•••••••••••••••••••••••••••••••••••••••	(SEAL)
 STATE OF Illinois } County of White }SS.	· · ·	
I, C. T. Land, Notary Public, do	hereby certify that Curtis South and Laura South p	erson-
ally known to me to be the same persons	s whose names are subscribed to the foregoing instr	ument,
appeared before me this day in person,	and acknowledged that they signed, sealed and deli	vered
	voluntary act, for the uses and purposes therein se	t forth,
including the release and waiver of the	e right of homestead.	
Given under my hand and official	seal, this 5th day of August, A. D. 1940.	
(C. T. LAND) (NOTARY PUBLIC)	C. T. Land	
(WHITE CO. ILL.)	My Commission Expires Jan 28, 19.	43
 *****	* * * * * * * * * * * * * * * * * * * *	•••••••••••••••••••••••••••••••••••••••
i asgm	2. 2. 4 21 00000 380	
	RIGHT OF WAY #7430.	- ·
W. T. JORDAN & Wf.)	Filed for record August 26, 1940 at 8:50 o'clock	А. И.
ILL. FIPE LINE CO.	- Orand melker , Reco.	rder.
Check 4679	Н 37 104 - :	
FOR AND IN CONSIDERATION OF Eleven and	no/100 Dollars to us in hand paid, the receipt of w	
	n and Nellie Jordan, his wife do hereby for oursely	
	uccessors and assigns, grant and release to THT ILI	
	ssigns, the right, privilege and authority to const	
	of Telephone and Telegraph, including the necessary	
	brace poles, and to trim or cut any trees except 1	
	earance to poles and wires thereon, with the right	
	by other company, upon over and across the property	
	t, and upon and along the roads, streets or highway	
joining the said property, described as		/8 ad-
		l l
8 S. and M.E. S., Range 8 J		
	with the right of ingress and egress to and from th	19
same, hereby releasing and waiving the p		
Anchors to be set in ditch or fend		
Poles to be set on East Property]		
Grantor to be consulted before lir		
	nto set our hands and seals this 5th day of August,	1940.
Signed, Sealed and Delivered in the presence of:		
Richard P. Shuck	Nellie Jordan(S	EAL)
••••••••	·····(S	EAL)
		d
	156-26	7

DEED RECO	RD No. 156
STATE OF Illinois)	
)36. County of White)	
I, John M. Newman, a Notary Public, do her	reby certify that W. T. Jordan and Nellie Jordan
his wife, personally known to me to be the same	
going instrument, appeared before me this day in	
scaled and delivered the said instrument as thei	
poses therein set forth, including the release a	
Given under my hand and official seal, thi	
Ly Commission expires	
August 24, 1940	Notary Public.
(John M. Men (Notary (White County, 1	ALAN)
**************************************	** * * * * * * * * * * * * *
asgon. Dal 216 Jung 38:	
5	WAY #7431.
TRUSTEES - WESLEY CHAFEL CHURCH)	AAL #(4)1.
	record August 26, 1940 at 8:55 o'clock A. M.
THE ILLINGIS PIPE LINE COMPANY)	Drank multher, Recorder.
Check 4680	H 37 (104 - 4 ¹ / ₂)
FOR AND IN CONSIDERATION OF Two and no/100 Dollar	
hereby acknowledged, we the undersigned Board of	
ourselves, our successors and assigns, grant and	release to THE ILLINGIS PIPE LINE COMPANY. its
successors and assigns, the right, privilege and	
remove its lines of Telephone and Telegraph, incl	luding the necessary poles, wires and fixtures.
and to trim any trees along said lines to give of	learance to poles and wires thereon, with the
right to permit the attachment of the wires of an	by other company, upon, over and across the pro-
perty which we own, or inwithich we have any inter	rost, and upon and along the roads, streets or
nighways_adjoining_the_said_property,_described_s	
One acre more or less in the S N.E.1 of the S.E.1, Town 5 S.,	
County of White and State of Illinois, with the r	right of ingress and egress to and from the same
ereby releasing and waiving the right of homeste	ad.
One pole to be set just North of the Bouth	-
	r hands and seals this 5th day of August, 1940.
Signed, Scaled and Delivered n the presence of:	John M. Fields(SEAL)
Richard P. Shuck	T. M. Jordan
	(SEAL)
TATE OF Illinois	
ounty of White }SS. I, C. T. Land a Not.	ary Public, do hereby certify that John M.
ields and T. M. Jordan personally known to me to	be the same persons whose names are subscribed
o the foregoing instrument, appeared before me ta	is day in person, and acknowledged that they
igned, sealed and delivered the said instrument :	is their free and voluntary act, for the uses
nd purposes therein set forth, including the relation of the set o	ease and walver of the right of homestead.
Given under my hand and official seal, this	5th dey of August, A. D., 1940.

lawful owner(s) any damages caused by it to growing crops or fences by the laying, erecting, maintaining, operating or removing of said pipe, telegraph and telephone lines; said damages if not mutually agreed upon, to be assertained and determined by three disinterested persons, one thereof to be appointed by the said Grantors their heirs or assigns; one by the said THE ILLINOIS PIPE LINE COMPANY, its successors or assigns, and the third by the two so appointed as aforesaid, and the award of such three persons shall be final and conclusive.

It is further understood and agreed, that the said THE ILLINOIS FIFE LINE COMPANY, its successors or easign s, may at any time or times lay an additional line or lines of pipe alongside the first line, as herein provided, upon the payment of a like consideration for each additional line when laid, and subject to the same rights and conditions. Said Company, its successors and assigns, shall also have the right at any time to change the size of its pipes, upon payment of the damages, if any, to growing crops or fences caused by making such changes.

It is expressly agreed that the telephone and telegraph poles and lines shall follow the west and north fence or property line

IN WITNESS WHEREOF, we have hereunto set our hands and seals this 20th day of June, 1940. Signed, scaled and delivered

....John M. Fields.....(SEAL)

.....(SEAL)

Francisco Carlos

in the presence of: ...C. E. Richardson.....

/ss.

STATE OF ILLINOIS County of White

.....................

I. Harold E McCurdy, a Notary Futlic, do hereby certify that John M. Fields and Isabel Fields (husband & wife) personally known to me to be the same persons whose names are subscribed to the foregoing instrument, appeared before me this day in person, and acknowledged that they signed, seeled and delivered the said instrument as their free and voluntary act, for the uses and purposes therein set forth, including the release and waiver of the right of homestead.

Given under my hand and official seal, this 20th day of June, A. D. 1940.

My commission expires (HAROLD E. MCCURDY) (NOTARY FUBLIC) (WHITE COUNTY, ILL.)Harold E McCurdy..... Notary Fublic. 2-1-44 * * * * * * * RIGHT OF WAY #6604 Dee Misc #121, pg 280-285 angone 216 proge 350 S. M. TROUSDALE & WF. TO Filed for record July 10, 1940, at 1:10 c'clock P. M. THE ILL. FIFE LINE CO. Brank muller ___, Recorder R of W #13 Job 812 ok 5229 113 Hods 103-13 ABS

FOR AND IN CONSIDERATION OF Fifty six and 50/100 Dollars, to us in hand paid, the receipt of which is hereby acknowledged, S. M. Trousdale and Bertha M. Trousdale (husband and wife) do hereby for ourselves, our heirs, executors, administrators, successors and assigns, grant and release to THE ILLINGIS FIFE LINE COMFANY, its successors and assigns, the right of way to lay, maintain, operate and remove a pipe line, and erect, maintain, operate end remove telegraph and telephone lines, if the same shall be thought necessary by said grantes, over and through Our lands in Township of Enfield, Courty of White, State of Illinois, bounded and described as follows:

> the West half (Wg) of the Northwest quarter (NW1) and the West thirty (30) acres (thirty rods) of the East half (Ξ) of the Northwest quarter (NW1) of section twenty two (22) in township five (5) South Range eight (6) East

15-4-297

and the second second second second second second second second second second second second second second secon

DEED RECORD No. 154

USER LAND

including the waiver and release of right of homestead, and with ingress and egress to and from
the same. F 36
The said Grantors to fully use and enjoy the said premises, except for the purposes hereinebove
granted to the said THE ILLINOIS PIPE LINE COMPANY, which hereby agrees to pay to the then
lawful owner(s) any damages caused by it to growing crops or fences by the laying, erecting,
maintaining, operating or removing of said pipe, talegraph and telephone lines;
It is further understood and agreed, that the said THE ILLINOIS FIFE LINE COMFANY, its
SUCCESSORS OF ASSIGNA. MAY At ANY time on time land and any time land the sale and
successors or assigns, may at any time or times lay an additional line or lines of pipe along-
side the first line, as herein provided, upon the payment of a like consideration for each
additional line when laid, and subject to the same rights and conditions. Said Company, its
successors and assigns, shall also have the right at any time to change the size of its pipes,
upon payment of the damages, if any, to growing crops or fences caused by making such changes.
It is expressly agreed that the telephone and telegraph poles and lines shall follow the
property or fence lines on the West and North side of said tract, and be set thereon.
IN WITNESS WHEREOF, we have hereunto set our hands and seals this 19th day of June, 1940.
Signed, sealed and delivered
in the presence of
Bertha M. Trousdale(SEAL)
(SEAL)
STATE OF ILLINOIS
County of White SS.
I, Stewart & Fearce, a Motary Fublic, do hereby certify that S. M. Trousdale and Bertha
M. Trousdele (husband and wife) personally known to me to be the same persons whose names are
subscribed to the foregoing instrument, appeared before me this day in person, and acknowledged
that they signed, sealed and delivered the said instrument as their free and voluntary ect, for
the uses and purposes therein set forth, including the release and waiver of the right of homestead.
Given under my hand and official seal, this 19th day of June, A. D., 1940.
Kr consistion surface

My commission expires Dec. 18, 1941.						- NC	TAT	iY .			PEAR P Ill	1787) 1C) 1S)			.St	;ewa	rt A Nota	. P Ty	earc ^E ubl	e ic.	 		
	*	*	*	*	*	*	*	*	*	*	*	ų.	*	*	*	*	*	*						
					-			,														· · ·	·	

LUCY WILSON, ET AL	RIGHT OF WAY # 2877
072	Filed for Record December 11, 1961
CENERAL TELEPHONE COMPANY OF ILLINOIS	file be shighing B
EXCHANGE Enfield, Illinois	
B160101 SERIAL NO. 61-1297	DATE 9-21-61
Received of the General Telephone Company of	f Illinois, \$1.00 in consideration of which
administrators, executors and assigns ment	unto said company, its successors and assis
easement and authority to construct enough	and satu company, 128 successors and assis
OD, OVEL, under, serves and slame the bit	e and maintain its lines of telephone and te
the moments which an an a stong the Alging	ay indicated in the sketch below, which is c
	Township 5 S; Range 6 E; County of White;
We also grant the right to trim now	and hereafter any trees along said lines so
cleared at least 30 inches.	
WITNESS Frank R. Stollhans Frank R. Stollhans	Lucy Wilson
WITNESS Frank R. Stellhans	Lucy Wilson
LOCATION SKETCH: (Not to be shown)	<u>Pachel Newman</u> Pachel Newman
9 	章母 华 静 章 章 章 章 章 章 章 章 章 章 章 章
PARRY MYERS, ET AL	RIGHT OF WAY # 2878
TO	Filed for Record December 11, 1961 a
GENERAL TELEPHONE COMPANY OF ILLINOIS	An and An Andrew Becorder
EXCHANGE Enfield, Illinois	and the second s
E160101 SERIAL NO. 61-1298	∴ATE 8-2-61
Received of the General Telephone Company of	
 edministrators, greating and and an	illinois, \$1.00 in consideration of which a
edministrators, executors and assigns grant a	unto said company, its successors and assign
essement and authority to construct, operate	and maintain its lines of telephone and tel
on, over, under, across and along the highway	y indicated in the skatch below, which is on
the property which we own in Section 11 SW_{4}^{1} ;	Township 5 S; Range 8 B; County of White; S
We also grant the right to trim now s	ind hereafter any trees along said lines so
cleared at least 30 inches.	
WITNESS Herman Gunter	Harry Myers (BRA
Herman Gunter	Harry Myers (8BA
LOCATION SKETCH: (Not to be shown)	Blanche Myers (SEA
LOCATION SKETCH: (Not to be shown)	Blanche Myers
***	* * * * * * * * * * * * * * * *
J. P. SMITH, ET AL	* * * * * * * * * * * * * * * * * * *
J. P. SMITH, ET AL	

22 0- 543

λß 243 470 حمدةنج el illinois, One Beller (\$1,00), in consider rivilage, excement and authority to conr r, wires, conduirs, spitcing bazes, surface ote rold and oppurate nd, to **e**. ٠ in d byyond the lands dter daari of c right to trim and hereafter all break and treas along the vold lines as may 12.0 eperation to be continuously in. TCBEOG TELEPI te of said lines. The p of the undersigned ever which this gront is given and Q:e num or the uncontrighter over which this grant is given and the leading of the 5.5 ACRES OF NWK4 OF NEX4 07.38(33 2. riked as follows: 1 BRD, P, 1 オイド THE TELEPHONE LIMES TO BE PLACED ON THE FIRST ROD AND PARALLEL TOTHE BOUTH ROAD RIGHT OF WAY LINE GENERAL TELEPHONE COMPANY ACRES TOBE RESPONSIBI OR DAMAGES CAUSED BY CONSTRUCTION OF MAINTENAN S SAID COMPANYS FACILITIES. GENERAL RESPONSIBLE 0 MEE TELL and they been the Zl STATE OF ILLINOIS COUNTY OF BICHLE н. BUILLE わえにい to me I to the longerry interviewed as a selected sect this interviewed as ABA interviewed the and selected sect this interviewed as a selected sect the 33 n sur førih. 0. 176.7.5. 2.5.0 STATE OF ILLINOIS) at No. 2.4.14 man filed for second Д. R j. • • ż. 5 ۰. . . Ś. 4 ٢. •••• . • : · .

Grat. VTLI 11-22/302 an 243 - 726 Norson W TI-24 305 Farm 690 Received of General Telephone Company of Illinois, One Dollar (\$1.00), in consideration of which the undersigned hereby grant unto sold Company, its successors and assigns, the right, privilege, easement and awiharity to construct, operate, patrol and malifatin its communication lines including the necessary underground cables, wires, conduits, splicing baxes, surface terminals, markers and appurduances upon, over and across the land hereinafter specifically described, to form a part of a commenication system to be awned and operated by the solid Campany, its successors and assigns, extending from the lands owned by the said Company and the structures therean in \sim WHITE . County, Illinois, to other lands and structures localed beyond the lands hereinalter described, and upon, plany, under and cross the roads. streets, County, Illinois, to other lands and structures localed beyond the lands hereinalter described, and upon, along, under and excess the roads, stress, or highways on or adjaining sold land hereinalter described, logother with the right of access to the sold land, with the right to permit the ottachment of the wires or any other company and the right to trim naw and hereinalter all brush and here along the sold lines as may be necessary for the installation, experiments and mointenance of sold lines. The property of the underlight over which this grant is given and the location of the installation, experiments are described as follows: HW V4 OF LWV4 OF SEC. 28 755, RBE OF THE SED. RMOME LINES TO BE PLACED WITHING THE THE TRETT ROD EAST OF AMO PARADULEL TO THE EAST RIGHT-OF-WAY WARE OF US, RT. 5. GENERALTELEPHONE COMPANY AGREES TO BE RESPONSIBLE FOR DAMAGES CAUSED BY CONSTRUCTION OR MAINTENANCE OF SAID COMPANY'S FACILITIES, IF TILE TO BARPIT IS DAMAGED THEY ARE TO COMPANY'S FACILITIES, BEREPLACED to BARPIT IS ARMAGED OT LAA YOHT Binnesses D. 19472.X...* ssand heral the. STATE OF ILLINOIS ne, db Mareby certify While name 13. COUNTY OF BUSHLEMAD. the state of the second second and the second secon a Notary Public in and sold County and -t far subscribed to the foregoing instrument, oppeared before me this day in person and ocknewledged that The ma person , realed and abuvered ... A. D. 1961. STATE OF ILLINOIS } SIN No.2.7.7.3 This instrument was filed for record Bill D. D. l ina Inte. misc243-726

45.164271 71-29200

2

Received of General Telephone Company of Illinois, One Dolfar (\$1.00), in consideration of which the undersigned hereby grant unto said Company, its successors and assigns, the right, privilege, easement and authority to construct, operate, patrol and maintain its communication lines including the necessary underground cables, wires, conduits, splicing baxes, surface terminals, markers and appurtenances upon, over and acress the land hereinafter specifically described, to form a part of a communication system to be owned and operated by the said Compony, lis County, illinole, to other lands and structures located beyond the lands hereinofter described, and upon, along, under and across the roads, streets, or highways on or adjoining sold land bereinafter described, logether with the right of access to the sold land, with the right to permit the atlactment or argumage on or accounting some materimeter descended, highlines with the right of decess to the sold land, with the right to permit the attachment of the wires or any other Company and the right to term now and hereofter all brush and trees along the sold lines as may be necessary for the installation, appendion and maintenance at sold lines. The property of the undersigned over which this grant is given and the location of the line or lines to be constructed thereon are described as follows: $W \times 207 SW \times 07 SEC(21) T53' RBE OF$ THE SEC(21) T53' RBE OF

Form 690

...!

THE JRDIAN THE TELEPHONE LINES TO BE PLACED WITHIN THE FIRST ROD EAST OF AND PARALLEL TO THE EAST RIGHT-OF-WAY LINE OF US. RT. 95 GENERAL TELEPHONE CONVENY AGREES TO BE RESPONSIBLE FOR DAMAGES CAUSED BY CONSTRUCTION OR MAINTENANCE OF JAID COMPANY'S FACILITIES. ASTOC. WITH-24301

Person and the parady	
Witness HER hand and soot this ZERD	day of
	Beulah HAyman issay
	JAAL CLE The Jack of J
STATE OF ILLINOIS	
) 65-	
COUNTY OF RICHLAND	- (SEAL)
The second	a Notary Public in and for said County and State, do hereby contify:
ther BRULAH TRY MARE	personally known to me and to be some perion whose name they
subscribed to the foregoing instrument, appeared before me this day in	person and asknewledged that
the sold instrument as	uses and purposes therein set form.
Given under my hand and netorial seal this	day of A. D. 192.1.
NOTARY PUBLIC STATE OF ILLINOIS	O LUC M

STATE OF ILLINOIS | 55. No. 7.7.74

This instrument was filed for record the 1. day of agreed 197 record (0. 4. J. o'clock A. M., and recorded in Vol2 4. J. ot. Hula. Page 7.2.7... Bill D. Dester Cousty Clerk and Recorder White County, III,

BOOK 243 N. 727

· · · · · · · · · · · · · · · · · · ·	++++++++++++++++++++++++++++++++++++++			÷.,	:
	لله بي من من من من من من من من من من من من من		· · · · · · · · · · · · · · · · · · ·		••
· ·			•	•	
	1.1	i ·	•		
			- · ·	- N	
· · · · ·		4	· · · · ·	• •	
ENT.169271					<u>-</u> .
			71-29 30	Laver Adri	1
Give including the accusery under		d oetherlly is satisfied, oper	ated and lotted star	is its communication	
ecress the land handnufter specifically successes and designs, extending from County, Illineis, in other lands and ob					
er kigherers en er odjelning und land	himistrifet described, teesthes will	haralaafter described, and upo	m, olong, under and ann	ns the reads, streets,	
installation, operation and maintenance the or lines to be constructed thereon it $TSS' R B C W T T T T$	and the property of				•
THE TELEPHONE			ALC: YANDAR S	ates diament	ļ
TOWNSHIP ROAD.	W 10 TILE DOUR	N 70 THBIR I	Next Private 0	4 3 42	1
Tomuship Road. Banacus Chuse Company's Facing	D BY CONSTEL	907 CBEITH	an area offe	102 4 404. 102 4 404.	
Witness Tille B. hand and	and the	ten		Mundi et	ľ
	and the strength of the streng	, Frand	G11	199 - A. A. A. A. A. A. A. A. A. A. A. A. A.	
STATE OF ILLINOIS		Im. HI.		804	
9 1 1863 J	ING TO FLY	- Illy Kick	e III Ulla	Chy mu "	1
ther MARTA A COURSE WAY TO	sensed before my still a	personally known to use and to	be the come period		ľ
the said laterated as INELIA	free and veluciony ad, for the	person data activerisidged the	torth.	when and suffrared	1
Jose a service secure any band and esta					
NOT A		1. 1. 1. 1. 1. 1. 1. 1. 1. 1. 1. 1. 1. 1	m -	A D. 198.73.	
NOT A		1. 1. 1. 1. 1. 1. 1. 1. 1. 1. 1. 1. 1. 1			
NOT A	Y PUBLIC STATE OF ILLINGES . SSNIM EXPINES DEC. 2. 1974 EU ILLINGIS NOTARY ASSOCIATION	1. 1. 1. 1. 1. 1. 1. 1. 1. 1. 1. 1. 1. 1	A.Z.	. A. D. 194.74	
NOT A		1. 1. 1. 1. 1. 1. 1. 1. 1. 1. 1. 1. 1. 1	A.Z.	. A D. 198,24.	-
NOT A		1. 1. 1. 1. 1. 1. 1. 1. 1. 1. 1. 1. 1. 1	A.Z.		-
NOT A		1. 1. 1. 1. 1. 1. 1. 1. 1. 1. 1. 1. 1. 1	A.Z.	19, 71.	-
NOT A		1. 1. 1. 1. 1. 1. 1. 1. 1. 1. 1. 1. 1. 1	A.Z.	· • • • 194.74.	
NOT A		1. 1. 1. 1. 1. 1. 1. 1. 1. 1. 1. 1. 1. 1	A.Z.		
NOT A	Y PUBLIC STATE OF ILLINGES . SSAIN EXPINES DAY 2, 1974 U ILLINGIS NOTARY ASSOCIATION	- East	And And And And And And And And And And	0. 19, 71.	
NOT A	Y PUBLIC STATE OF ILLINGTS - SSAIN EXPINES DEC. 2. 1974 U ILLINGIS HOTARY ASSOCIATION U ILLINGIS HOTARY ASSOCIATION STATE OF White C	ILLINOIS R. No. R. Z.	And And And And And And And And And And	, A D. 194,714.	
NOT A	Y PUBLIC STATE OF ILLINGTS - SSAIN EXPINES DEC. 2. 1974 U ILLINGIS NOTARY ASSOCIATION STATE OF White C This Inner Uneder (/	ILLINOIS & Es No. 7.20 county, unstate yes filed for record of	And And And And And And And And And And		
NOT A	Y PUBLIC STATE OF ILLINGTS - SSAIN EXPINES DEC. 2. 1974 U ILLINGIS NOTARY ASSOCIATION STATE OF White C This Inner Uneder (/	ILLINOIS ; EL No. 7. 20 owner, unterst ups filed for record of	And And And And And And And And And And	, A D. 194, 74.	
NOT A	W PUBLIC STATE OF ILLINGTS . SSAIN EAPINES DEC. 2. 1976 U ILLINGIS NOTARY ASSOCIATION White C This Inner Une of the official inner Une of the official inner Vol 2 J. 200 Not 2 J. 200 Court	ILLINOIS & Es No. 7.20 owner, unstate yes filed for record of	And And And And And And And And And And	19, 71.	
NOT A	W PUBLIC STATE OF ILLINGTS . SSAIN EAPINES DEC. 2. 1976 U ILLINGIS NOTARY ASSOCIATION White C This Inner Une of the official inner Une of the official inner Vol 2 J. 200 Not 2 J. 200 Court	ILLINOIS & Es No. 7. 20 duranty, and the dor record of Jone 197. 1. at the dor record in Million Page 7. 7. 9. D. Dorshum the Charles and Broader	And And And And And And And And And And	19, 71.	
NOT A	W PUBLIC STATE OF ILLINGTS . SSAIN EAPINES DEC. 2. 1976 U ILLINGIS NOTARY ASSOCIATION White C This Inner Une of the official inner Une of the official inner Vol 2 J. 200 Not 2 J. 200 Court	ILLINOIS & Es No. 7. 20 duranty, and the dor record of Jone 197. 1. at the dor record in Million Page 7. 7. 9. D. Dorshum the Charles and Broader	And And And And And And And And And And		
NOT A	W PUBLIC STATE OF ILLINGTS . SSAIN EAPINES DEC. 2. 1976 U ILLINGIS NOTARY ASSOCIATION White C This Inner Une of the official inner Une of the official inner Not 2 f 3 of Not 2 f 3 of Course	ILLINOIS & Es No. 7. 20 duranty, and the dor record of Jone 197. 1. at the dor record in Million Page 7. 7. 9. D. Dorshum the Charles and Broader	And And And And And And And And And And		
NOT A	W PUBLIC STATE OF ILLINGTS . SSAIN EAPINES DEC. 2. 1976 U ILLINGIS NOTARY ASSOCIATION White C This Inner Une of the official inner Une of the official inner Not 2 f 3 of Not 2 f 3 of Course	ILLINOIS & Es No. 7. 20 duranty, and the dor record of Jone 197. 1. at the dor record in Million Page 7. 7. 9. D. Dorshum the Charles and Broader	And And And And And And And And And And	19, 71.	
NOT A	W PUBLIC STATE OF ILLINGTS . SSAIN EAPINES DEC. 2. 1976 U ILLINGIS NOTARY ASSOCIATION White C This Inner Une of the official inner Une of the official inner Not 2 f 3 of Not 2 f 3 of Course	ILLINOIS & Es No. 7. 20 duranty, and the dor record of Jone 197. 1. at the dor record in Million Page 7. 7. 9. D. Dorshum the Charles and Broader	And And And And And And And And And And		
NOT A	W PUBLIC STATE OF ILLINGTS . SSAIN EAPINES DEC. 2. 1976 U ILLINGIS NOTARY ASSOCIATION White C This Inner Une of the official inner Une of the official inner Not 2 f 3 of Not 2 f 3 of Course	ILLINOIS & Es No. 7. 20 duranty, and the dor record of Jone 197. 1. at the dor record in Million Page 7. 7. 9. D. Dorshum the Charles and Broader	And And And And And And And And And And		
NOT A	STATE OF ILLINOIS . SSAIN EXPINES DEC. 2. 1974 IN ILLINOIS NOTARY ASSOCIATION White C This Inser Use	ILLINOIS ; Es No. 7. 21 owner, unerst gas filed for record of	And And And And And And And And And And		
NOT A	STATE OF ILLINOIS . SSAIN EXPINES DEC. 2. 1974 IN ILLINOIS NOTARY ASSOCIATION White C This Inser Use	ILLINOIS & Es No. 7. 20 duranty, and the dor record of Jone 197. 1. at the dor record in Million Page 7. 7. 9. D. Dorshum the Charles and Broader	And And And And And And And And And And		
NOT A	STATE OF ILLINOIS . SSAIN EXPINES DEC. 2. 1974 IN ILLINOIS NOTARY ASSOCIATION White C This Inser Use	ILLINOIS ; Es No. 7. 21 owner, unerst gas filed for record of	And And And And And And And And And And		
NOT A	STATE OF ILLINOIS . SSAIN EXPINES DEC. 2. 1974 IN ILLINOIS NOTARY ASSOCIATION White C This Inser Use	ILLINOIS ; Es No. 7. 21 owner, unerst gas filed for record of	And And And And And And And And And And		
NOT A	STATE OF ILLINOIS . SSAIN EXPINES DEC. 2. 1974 IN ILLINOIS NOTARY ASSOCIATION White C This Inser Use	ILLINOIS ; Es No. 7. 21 owner, unerst gas filed for record of	And And And And And And And And And And		
NOT A	STATE OF ILLINOIS . SSAIN EXPINES DEC. 2. 1974 IN ILLINOIS NOTARY ASSOCIATION White C This Inser Use	ILLINOIS ; Es No. 7. 21 owner, unerst gas filed for record of	And And And And And And And And And And		
NOT A	STATE OF ILLINOIS . SSAIN EXPINES DEC. 2. 1974 IN ILLINOIS NOTARY ASSOCIATION White C This Inser Use	ILLINOIS ; Es No. 7. 21 owner, unerst gas filed for record of	Andrew Public	, A 0. 194, 74.	

Article J. (647) Article J. (647) The hold of the deal for the way of the big, on him filled, to ender the of the endered him in the man of the hold have a start of the deal for the way of the start of the deal of the deal of the deal of the deal of the deal of the deal of the deal of the deal of the deal the deal of the deal			. ,
Beetved of General Telephone Coopers of Lifendy, One Caller [11:06], in combination of which by management the second of the second process of the second of the second process of the second of the second process of the second of the second process of the second o			
Beetved of General Telephone Coopers of Lifendy, One Caller [11:06], in combination of which by a stationage from the links where conducting of the links of the constrained by the station of the links of the constrained by the station of the links of the constrained by the station of the links of the constrained by the station of the links of the constrained by the station of the constrained by the constrained by the station of the station of the station of the station of the constrained by the station of			a stranger and a stranger at
Beetved of General Telephone Coopers of Lifendy, One Caller [11:06], in combination of which by a stationage from the links where conducting of the links of the constrained by the station of the links of the constrained by the station of the links of the constrained by the station of the links of the constrained by the station of the links of the constrained by the station of the constrained by the constrained by the station of the station of the station of the station of the constrained by the station of			the second strates with some second
Beetved of General Telephone Coopers of Lifendy, One Caller [11:06], in combination of which by a stationage from the links where conducting of the links of the constrained by the station of the links of the constrained by the station of the links of the constrained by the station of the links of the constrained by the station of the links of the constrained by the station of the constrained by the constrained by the station of the station of the station of the station of the constrained by the station of		,	· · · · · ·
Beetved of General Telephone Coopers of Lifendy, One Caller [11:06], in combination of which by a stationage from the links where conducting of the links of the constrained by the station of the links of the constrained by the station of the links of the constrained by the station of the links of the constrained by the station of the links of the constrained by the station of the constrained by the constrained by the station of the station of the station of the station of the constrained by the station of			
Beetverd af Omment Relations of Company at 110000, One Coller [11:000, In combination of which by a stationaged heads, gund note coll of the control of			•
Restred of Omard Balance Campung of Hillerly, One Online [11:66], in combination of which for proceedings threads, your and easily and the state of the second process of the second or originated and the state of the second process of the second or originated and the state of the second originated and the state of the second originated and the state of the second originated and the state of the second originated and the state of the second originated and the state of the second originated and the state of the state of the second originated and the state of the state of the second originated and the state of th		• • ,	
Resched ef General belaphare Company of Hiller, One Online (Hildlin, in combination of which her barrenspin three shall be interesting three shall be in		•••	
Resched ef General belaphare Company of Hiller, One Online (Hildlin, in combination of which her barrenspin three shall be interesting three shall be in			
Basherd at General Markane Company of USAN, One Online (11148), to combarding at which her interactions, plant and column (1114), which and markane in each of the interaction of the interacti			· • •
Resched ef General belaphare Company of Hiller, One Online (Hildlin, in combination of which her barrenspin three shall be interesting three shall be in			
Restred of Omard Balance Campung of Hillerly, One Online [11:66], in combination of which for proceedings threads, your and easily and the state of the second process of the second or originated and the state of the second process of the second or originated and the state of the second originated and the state of the second originated and the state of the second originated and the state of the second originated and the state of the second originated and the state of the second originated and the state of the state of the second originated and the state of the state of the second originated and the state of th		(
Leeberd of General Balayhane Campany of Ullerin, One Online (11168), in combination of which for interactions (which is the section of an end of the interaction of the section of the sec			
Leenheed of Ommand Halphare Company of Liferely, One Aulter [11:68], to combination of which by a stationary provide by the second provide by the company has and a control of the second by the company has a station of the stat		· ·	
Bestred et Omment Bakyhare Company et liferet, One Aulter [11:06], in eministerie et aktig be interester and eutlien, the date parties en enterester entereste partie and enterester e			
These have been basenery unique provide services and and excluding is excluded, service, private and molatole the second molecular is the hand hardwalter spatiality described, since have been and a service be and and service be and a service be and b	Aufield "164271	• · · ·	7-2-4690
Then imposing the interrupt only grand when when and and exhering is exercise, where and maintain the semanahadian the semanahadian the interrupt of the interr	Reteived of General Johrphane Company of UScale, One Collar	r;(\$1.00), in comidenation of which is	T 1 2
ereste in bod kerninder gesattiche derethet in hern und under gesattiche fraktigt erefter in ade opperiment upon, eres end eresten ere establistic eresten and eresten upon, eres end eresten			
see by, Illicit, to other hand and statistics is the last bandledgery and has cheered in	screets the hand hereinplier specifically described, to from a man of a re-	ipitting berts, terfate ferminalt, martie	is and appartenances upon, ever and
The Registery on an adjustice states of the last heritable and spin adde put adde to serve the state in the residence of the reside of the reside of the reside of the residence of the reside of the residence			
Institution, spectrum and maintenance of and fine. The paraging of the underlynd over which the part is be constructed there are the file. Institution of the paraging of the underlynd over which the part is by or add the issue issue is by or add the issue issue is by or add the issue is by or add the issue issue is by or add the issue issue issue is by or add the issue issue issue issue is by or add the issue issue issue is by or add the issue issue is by or add the issue issue issue is by or add the issue issue issue issue is by or add the issue issue issue issue is by or add the issue issue issue is	or highways on ar adjoining said long hereinsites described masthes will	hereinative described, and upon, alan	a, under and access the rands, streets,
in as firm to be constructed theres as decided as follows the added and when a firm the bears and the bears at the red source of the second and see the second as the second and source and the bears at the red source of the second and the second as the second and when a second and source to and the bears at the red source of the second and the second as the second and when a second and source to and the second as the source of the second and source as an associated as the second as the second as a second as a second at a se			
The televisions lines to be chiefed on the first rod youth of and probled to the south of the first rod youth of and probled to the south fright of the set of the set of and probled to the south problem to the south of the set of t			
A. C. 1971. A. C. 197	Srd	a and yes of section S	il, T-y.; is-de of the .
A. C. 1971. A. C. 1974. A. C. 1971. A. C. 197	The telephone lines to be chaced on the f.	ingt rod south of and	available to the south
Under 1 delectione Company of Illinate aproved to puty area. Such as a surface price and and a set the set area of the set are	The is a straight of the is a straight in Re-	And the reat of and po	(1-11-11 IN 205 PART -
Winner Mary hand and seal DAS 2 to 2 to 2 the seal of the dest of the dest of the seal of	Velleral Jeleubare Commune of the	-4	IL BURKOE STICKS GOOD
BANK OF PERSONNE Files and and cost this for a Welling and for and for the formation of the series and the serie	a state full tor dimagn to growing br	Bus.	
BAHE OF PERSONNE THE AND AND LOSS (DAS	· · · · · · · · · · · · · · · · · · ·		• • •
STANS OF FERSIONS Therein and the set of the	Whom Mary hand and seat this	ma gune	
COUNTY by the set of t			
Court of Differences and and not cont che and the source of the source o	The second second second second second second second second second second second second second second second se	Alefficano a	In Silling and
Biology of DRANGEL and root the set of the day of MAIL or States and set of the set of t		Williams of	In Silling and
the cost justifiency and interfered within and the day in personal detared day of the formation of the day of the formation of the day of the formation of the day of the formation of the day of the formation of the day of the formation of the day of the formation of the day of the formation of the day of the formation of the day of the formation of the day of the formation of the day of the formation of the day of the formation of the day of the formation of the day of the formation of the day of the formation of the day of the formation of the day of the	COUNTY DESIT		Williams (HAL)
COUNTY OF DECAMPTER and and sort atta and provide the state of the formation with the sort of the state of the stat	COUNTY ON STATES MANY Campacer	'o Netary Fublic in and for sold C	BEALS
Millions IIII IIII IIIII IIIII IIIIIIIIIIIIII	COUNTY Des Contractor and the company of the compan	O Netary Public In and for sold C	BEALS
Mineres	COUNTY Des History County Coun	O Netary Public In and for sold C	BEALS
Witness	COUNTY Des his in the set of the	O Netary Public In and for sold C	BEALS
FLA: SHALE OF MALLANDY COUNTY OF ORANGE (1987) COUNTY COUNTY OF ORANGE (1987) COUNTY COUNTY OF ORANGE (1987) COUNTY COUNTY COUNTY OF ORANGE (1987) COUNTY COUNTY COUNTY (1987) COUNTY COUNTY COUNTY COUNTY (1987) COUNTY COUNTY COUNTY COUNTY (1987) COUNTY COUNTY COUNTY (1987) COUNTY COUNTY COUNTY COUNTY COUNTY (1987) COUNTY COUNTY COUNTY COUNTY (1987) COUNTY COUNTY COUNTY COUNTY COUNTY COUNTY (1987) COUNTY COUNTY	COUNTY Des his in the set of the	"O Netary Public in and for sold a personally known is an and to be the a person and extraveledged their lises and perpessively therefore the and perpessively therefore and perpessive the sold forth.	BEALS State Marker (SEALS State da Auretry seality unse person where name with the termin signed, sealed and activered
SALE OF MALLON OF DELLAND IN THE ALL ALL ALL ALL ALL ALL ALL ALL ALL AL	COUNTY Des his in the set of the	"O Netary Public in and for sold a personally known is an and to be the a person and extraveledged their lises and perpessively therefore the and perpessively therefore and perpessive the sold forth.	BEALS State Marker (SEALS State da Auretry seality unse person where name with the termin signed, sealed and activered
COUNTY OF	COUNTY Des http:// State	"O Netary Public in and for sold a personally known is an and to be the a person and extraveledged their lises and perpessively therefore the and perpessively therefore and perpessive the sold forth.	BEALS State Markey (SEALS State, da Aurety seality unes person where name with tomain signed, sealed and arthurord markey a. 0. 15fl.
then <u>Chestfer</u> <u>4</u> <u>FREd</u> <u>4</u> <u>100 rd</u>	COUNTY Des Hirds - 18. County Des Hirds - Charmphaces there is an index of the content of the	"O Netary Public in and for sold a personally known is an and to be the a person and extraveledged their lises and perpessively therefore the and perpessively therefore and perpessive the sold forth.	BEALS State Marker (SEALS State da Auretry seality unse person where name with the termin signed, sealed and activered
then <u>Chelter</u> <u>+</u> <u>FREdat</u> <u>La 19</u> personally basen has de the sold ENDry and Sints, de hereby certify exterribed to the foregoing instrument, appeared before me fills day is parson und extended that <u>La 19</u> , signed, statistic in and the sold instrument of <u>the sold control of noteded seal</u> the <u>control </u>	COUNTY ON LITTLE II. COUNTY ON LITTLE II. Control of the second of the day in the second below one this day in the other under only for the and nebulat seal this Control of the second of the second below one this day in the other under only for and nebulat seal this Control of the second of the second below one this day in the second of the se	"O Netary Public in and for sold a personally known is an and to be the a person and extraveledged their lises and perpessively therefore the and perpessively therefore and perpessive the sold forth.	BEALS Willica with States soundy and States, da Auryby settly sound portan whose name there:
exbiritised to the faregoing instrument, appeared before me fills day in basen and to be the same period. where name the cold instrument at free and vehicptory act, for the user and purposes therein and forth for the user and purposes therein and purpose therein and purposes therein and purposes therein and purp	COUNTY DES LATER - 12. Construction of the second second below and the day in the addition of the second second below and the second	"O Netary Public in and for sold a personally known is an and to be the a person and extraveledged their lises and perpessively therefore the and perpessively therefore and perpessive the sold forth.	Millica with States (SEAL) sounty and States, da harster certify some person whose name with the sound of the sound and advertiged A. D. 1987
Given under my band and notected seel this day ofday of day of	COUNTY OF LATE	* Netary Public in and for sold of severally known to an and acknowledged that	BLALS BL
esist 244 x 479 Notary Function elements in 11 479	COUNTY OF II II Completes the first in the forget of the county of the day in the state of the forget of the county of the day in the state of the county of the county of the day in the state of the county of the county of the day (APCE) IN THE COUNTY OF THE CO	Devicery Public in and for sold in severally known to an and acknowledged that	BLALS BL
Bill 244 3 410 My commission eligibus July 1, 167 OA Bonded by Tratesinestes Insufance Ob.	COUNTY OF band and sort the base on the day to basebase base asebase basebase basebase base	O Netary Public in and for sold of series and acknowledged that	BLALS BL
E:01 244 3: 41/5 My commission eligibles July 11, 1671 OA Bonded by Tratesinerics Insurance Ob.	COUNTY OF	O Netary Public in and for sold of series and acknowledged that	BLALS BL
	COUNTY of the target of the cold formation of the cold intermeted and the cold of the cold and the cold the co	O Netery Public in and far sold of series and acknowledged that	Middle a Mid (SEAL) SEAL) sentry and State, da hardry certify unes person whose name with the sealed and delivered A. D. 1091 Midden 2, 1974 Midden 2, 1974 (SEAL) SEAL) Staty and State, do hereby certify some person where name A. J. 1987 (SEAL) Staty and State, do hereby certify some person where name A. J. 1987 (SEAL) Staty and State, do hereby certify some person where name A. J. 1987 (SEAL) Staty and State, do hereby certify some person where name A. J. 1987 (SEAL)
Trad	Country best the sending instrument, expressed below me this day in the solid factoring and the standard even the day in the add instrument of the solid vession of the solid vession (APCE) IN THE SOLUTION OF THE SOLID ST. (APCE) IN THE SOLID ST. (APCE) IN THE SOLID ST. (APCE) IN THE SOLID ST. (APCE) IN THE SOLID ST. (APCE) IN THE SOLID ST. (APCE) IN THE SOLID ST. (APCE) IN THE SOLID ST. (APCE) IN THE SOLID ST. (APCE) IN THE SOLID ST. (APCE) IN THE ST.	B Nestery Public in and for sold operanally known is an and to be the porton and extravited and the wire and purposes, therefore set forth 	Middle a Mid (SEAL) SEAL) Seally and State, de Aarsty reality unse person whose name with the sealed and delivered A. D. 1091 Middel 2, 1374 Middel
Trad	Country best the formation of the control of the control of the formation	B Nestery Public in and for sold operanally known is an and to be the porton and extravited and the wire and purposes, therefore set forth 	Middle a Mid (SEAL) SEAL) Seally and State, de Aarty really unse person whose name with town usered sealed and delivered A. D. 1974 Middeh 2, 1974 Middeh 2, 1974 Middeh 2, 1974 (SEAL) Middeh 2, 1974 (SEAL) (SEA
Trad	Country best the formation of the control of the control of the formation	B Nestery Public in and for sold operanally known is an and to be the porton and extravited and the wire and purposes, therefore set forth 	Middle a Mid (SEAL) SEAL) Seally and State, de Aarty really unse person whose name with town usered sealed and delivered A. D. 1974 Middeh 2, 1974 Middeh 2, 1974 Middeh 2, 1974 (SEAL) Middeh 2, 1974 (SEAL) (SEA
Trad	Country best the formation of the control of the control of the formation	B Nestery Public in and for sold operanally known is an and to be the porton and extravited and the wire and purposes, therefore set forth 	Middle a Mid (SEAL) SEAL) Seally and State, de Aarty really unse person whose name with town usered sealed and delivered A. D. 1974 Middeh 2, 1974 Middeh 2, 1974 Middeh 2, 1974 (SEAL) Middeh 2, 1974 (SEAL) (SEA
Trad	COUNTY of the target of the control of the control of the there are the the there are the the there are the the the the the the the the the th	B Nestery Public in and for sold operanally known is an and to be the person and extravited and the wire and perpeter facelo set forth 	Middle a MAR (SEAL) Seally and State, de Aarster seality unse person where name where A. D. 1991
Trad	COUNTY of the target of the control of the control of the there are the the there are the the there are the the the the the the the the the th	B Nestery Public in and for sold operanally known is an and to be the person and extravited and the wire and perpeter facelo set forth 	Middle a Mid (SEAL) SEAL) Seally and State, de Aarty really unse person whose name with town usered sealed and delivered A. D. 1974 Middeh 2, 1974 Middeh 2, 1974 Middeh 2, 1974 (SEAL) Middeh 2, 1974 (SEAL) (SEA
Trad	COUNTY OF States of the sold of sol city of the sold intermeted of the foregoing based and sold city of the sold intermeted and sold city of the sold intermeted and sold city of the sold city o	B Nestery Public in and for sold operanally known is an and to be the person and extravited and the wire and perpeter facelo set forth 	Middle a MAR (SEAL) Seally and State, de Aarster seality unse person where name where A. D. 1991
Trad	COUNTY OF States of the sold and and root cits	B Nestery Public in and for sold operanally known is an and to be the person and extravited and the wire and perpeter facelo set forth 	Image: State (SEAL) semity and State, da Anythy senity (SEAL) Miller 2, 1974 (SEAL) Staty and State, da Anythy senity (SEAL)
Trad	COUNTY ON A Constraint of the constraint of the	B Nestery Public in and for sold operanally known is an and to be the person and extravited and the wire and perpeter facelo set forth 	Middleca wind State, da darrity cents semiy and State, da darrity cently unse pertan whyse name wire A. D. 1071 Midden 2, 1974 Midden 2, 1974 Midd
Pt	COUNTY ON A Constraint of the constraint of the	B Nestery Public in and for sold operanally known is an and to be the person and extravited and the wire and perpeter facelo set forth 	Middleca wind State, da darrity cents semiy and State, da darrity cently unse pertan whyse name wire A. D. 1071 Midden 2, 1974 Midden 2, 1974 Midd
	COUNTY ON A Constraint of the constraint of the	B Nestery Public in and for sold operanally known is an and to be the person and extravited and the wire and perpeter facelo set forth 	Middleca wind State, da darrity cents semiy and State, da darrity cently unse pertan whyse name wire A. D. 1071 Midden 2, 1974 Midden 2, 1974 Midd
	COUNTY Or Characteristic Country Country of the sold instrument and and root all the country of	B Nestery Public in and for sold operanally known is an and to be the person and extravited and the wire and perpeter facelo set forth 	Middleca wind ERALS Senity and State, da darsty cellty unse person where name wirr. A. D. 1581 Middleca 2, 1974 Middlen 2, 1974 Middlen 2, 1974 Middlen 2, 1974 Middlen 2, 1974 Middlen 2, 1974 Middleca 2, 1974 Middl
	COUNTY Or Characteristic Country Country of the sold instrument and and root all the country of	B Nestery Public in and for sold operanally known is an and to be the person and extravited and the wire and perpeter facelo set forth 	Middleca wind ERALS Senity and State, da darsty cellty unse person where name wirr. A. D. 1581 Middleca 2, 1974 Middlen 2, 1974 Middlen 2, 1974 Middlen 2, 1974 Middlen 2, 1974 Middlen 2, 1974 Middleca 2, 1974 Middl
	COUNTY Or Characteristic Country Country of the sold instrument and and root all the country of	B Nestery Public in and for sold operanally known is an and to be the person and extravited and the wire and perpeter facelo set forth 	Middleca wind ERALS Senity and State, da darsty cellty unse person where name wirr. A. D. 1581 Middleca 2, 1974 Middlen 2, 1974 Middlen 2, 1974 Middlen 2, 1974 Middlen 2, 1974 Middlen 2, 1974 Middleca 2, 1974 Middl

Mi par 244 an 480 Quillip COUNTY OF MA Public In and In-100 m Elme UL 186 71. ht): l STATE OF UNDIS TO OF White Sta Edua Witting .. (STAL) y cealify delivered cou do hereby M County ny Public in and for to me and a ----od to the foregoing indu She and de ion act. to wer and purposes therein so **Z**.L. STATE OF ILLINOIS | ... No. 26 + 12 and Stan and recorded in go f : 100 100 1011 Bill A. D .../\ist^ij STATE OF HUNOIS COUNTY OF (55A1) nly and SI centify for ١, te me and d to the fore uct, for - · · · 17 A.

ENField: 460343 Received of General Telephane Company Olillinols, One Dollar (\$1.00), in consideration of which the undersigned hereity grant FORM 690 Received el General Telephone Company Of Illinois, One Dollar (S1.00), in consideration of which the undersigned hereby grant who and Company, its successors and assigns, the right, privilege, examined and outbarity to construct, operate, patral and name their its communication here an elevision were an example, and the solution of the solution term of a solution of the solution

	The General Telephone Campony shall be responsible for damage done to crops, tiles and fances caused by the placing, future plac-
	Ing and maintenance affaaid lacilities.
	Wirness Thursday and seel this 10 4 day of Turany A. D. 197
	STATE OF ILLINOIS) Stall and allen (SEAL)
	COUNTY OF (Lithland) " + Hladys all (SEAL)
	castify that William & Marting a Marting Poblic is and for said County and Store, is terriby that William & Marting a William personality known to me and to be the same person what's more & William and to be the same person what's more & William and to be the same person what's more & William and to be the same personality known to me and to be the same personality in the same of the same personality in the same personality in the same personality in the same personality in the same personality in the same of the same personality in the same personalit
	subscribed to the foregoing instrument, approach before me this day to person and acknewledged that
	and delivered the seld instrument on
RR!	Biven under = y hand and notoriol soul this
-	Notory Public

vol 265 🗃 15

(TENS DESTITION TO TARACTED BY) Robert E. Rannes, 205 14 Chestant St. Olary, Linuis 62450

433

- Anna an Anna an Anta

Deed Vol # 265 Page 15

Form 153-

.

Ëå ENT

The undersigned Granters, for Five Dollars (\$5.00) and other good and valuable considerations, receipt whereal is hereby acknowledged, do hereby grant to ILLINOIS POWER COMPANY, on Illinois corporation, its successors, assigns, and lessees, the perpetual right and easement to construct, operate, repair, maintain, patrol, remove, relocate and reconstruct electric transmission, distribution and communication lines or systems, including poles, anchors, stubs, guys, crasserms, insulators, conductors and other equipment appurtement thereto on, over and across certain land owned by the Grantors in the County of ______White and described as follows:

That part of the Southwest one-fourth (%) of the Northwest Quarter B the center lines of which are described as follows:

The center line of Strip A is described as being one foot North of and parallel with the North right of way line of the public road extending East and West along the South side of said quarter quarter section;

the center line of Strip B is described as beginning in the center line of said Strip A at a point 205 feet East of the Easterly right of way line of U. S. Route 45; thence Northerly parallel with said Easterly right of way line 930 feet, more or less, to a point of termination EXCEPT that part of said Strip B lying within a parcel of land conveyed by the Grantors herein to the Carmi Community Unit School District Number 5. White County, Illinois by Warranty Deed dated September 30, 1978 and recorded in Book 267 at Page 351 in the Recorder's Office of White County.

vol 268 氯496

Foll

This conveyonce shall include the right (i) to use adjacent roads, strepts and alleys for such purposes, (ii) to have access to sold eosement for the purposes aforesaid over adjoining lands of the Grantars, and (iii) to cut down and remove, prune and keep pruned, spray and otherwise control the grawth of any trees, strubs, or soplings that interfere or threaten to interfere with any facilities or equipment installed on sold posement or that create hezardous conditions.

Grantors reserve the right to make other uses of the land within said easement provided that such uses shall not interfere with the rights and easements hereinbefore granted to Grantee and shall not create hazardous conditions and Grantors shall not plant trees thereon. Grantors hereby release and wolve all rights under and by virtue of the Homestead Exemption Laws of this State. Any damages to the property of the Grantors caused by the erection, reconstruction, operation, renewal and removal of said line, if the repair thereof or the amount of damages is mutually agreed upon, shall be promptly repaired or poid for by Grantee.

28 th day of AFREELBER DATED this . 1978_ LASEAL) (SEAL) ert Gowdy (SEAL) (SEAL) ACCEPTED: ILLINOIS POWER COMPANY Assistant Real Estate Agent

The undersigned, tenant in possession of the land described in the foregoing instrument, in consideration of the payments to Lessors of the sum first stated therein, hereby adapts and joins in the execution of same and consents to the enjoyment by the Grantee therein of the rights therein vested in Lessee.

Deed Val # 268: page 496-497 Prepared by Illinois Power Company, 500 S. 27th Street, Decotur, Illinois 62525 Mt. U.58-12/21/78-2

STATE OF THE WOY				-			
STATE OF ILLINOIS) SS.						
COUNTY OF WHITE.	•)						
l, <u>the under</u> oforesaid, do hereby cer		, d	Notory Publ	ic in and f	or the said Co	unty in the Sto	le
Ruby R	. Gowdy, James Robe	ert Gow	dy and Mar	y Beth Go	wdy		
personally known to me	to be the some person	whose	nomes	are	subscribed	to the foregoin	ng ·
sold instrument as	fore me this day in perso heirfree and volunt	on and ac ary act fo	knowledged t or the uses o	hot_Dhey_s ind purposes	igned, sealed i therein set fo	and delivered the rth. including the	
release and waiver of th	e right of homestead,	÷	_		$ I^* / u$	1100 .	
Given under my l	and and Notaria) Seal this	<u>. 287</u>	doy of it	Joven	2/2012, A.D.;	97801	
•	•					م معرف المحاصل المحاصل المحاصل المحاصل المحاصل المحاصل المحاصل المحاصل المحاصل المحاصل المحاصل المحاصل المحاصل ا	
My Commission Expires	1-16-82		·	Anna	L. L. Z.	anna anna anna anna anna anna anna ann	_
				1	Notary Publi	c .	•
	· ·						
STATE OF) .	VOL	268 🐷	497			
COUNTY OF) SS.	YUL		,		•	
:						_	
oforesaid, do hereby cer	tily that	, a	Notory Publi	ic in and fo	n the sold Cou	in the Star	e
release and waiver of the	right of homestead.		or the uses a	,	ľ	•	÷
Given under my h	and and Notarial Sect this	، <u>م</u> سیم	day of	\	, A.C	•	•
	and and Notarial Seal this State of Ikinois Whith County This instrument was file	787.	day of _ 	\ 	, A.C	•	- -
Given under my h	and and Notarial Seal this State of Itlinois } ss No. Whith County } ss No. This instrument was file the 10 day of Jens 9 9 orders M. Mar	787. 1979. 1979.	day of a a 	\ 	ľ	•	- ·
Given under my h My Commission Expires .	and and Notarial Seal this State of Itänois } 35 NO. Whith County This instrument was file tha. 10 day of Jense 9 9 orders M. Mar Vol. 26 8 of Jense 0 0 0 0 0	787. 1979. 1970. 1970. 1970. 1970. 1970. 1970. 1970. 1970. 1970. 1970. 1	day of	\ 	, A.C	•	-
Given under my h My Commission Expires . STATE OF	and and Notarial Seal this State of Itänois } 35 No. White County } 35 No. This instrument was file that / 0 asy of fease 249 octock / Mar Vol. 268 of Lease 1 Rey Q. Ch	1979 1979 1979 1979 1979 1979 1979 1979	day of	\ 	, A.C	•	• - ·
Given under my h My Commission Expires .	and and Notarial Sool this State of Itänois } ss No. White County } ss No. This instrument was file the / a fire of lease 9 19 ordical / Mar Vol. 26 8 of Lease 1 Pack 0 55. County Glerk and I White County	4 tor 1800 197 2 197	day of _ 3 4 4 1 1 1 1 2 7 7	Not	ry Public	., 19	- - ·
Given under my h My Commission Expires . STATE OF	and and Notarial Seal this State of Itänois } ss No. White County } ss No. This instrument was file the / asy of dees 9 49 orders / Mar Val. 268 of Jack 1 Park 0, 0 M Park 0, 0 M County Glerk and I White County	d for (2007) 1979	day of _ d d at 197 Notory Public	Not Not	ry Public	19 the State of ore	• - ·
Given under my h My Commission Expires STATE OF COUNTY OF I, said, do hereby certify th	and and Notarial Seal this State of Illinois } 55 NO. This instrument was file the 10 day of Jess 990 oclock M Mar Vol. 268 of Date 1 Pay Q. Or Say Q. Or Say Q. Or Say Q. Or Say Q. Or Vol. 268 of Date 1 Vol. 268 of	d tor 1979. 197	day of _ 3 at at 77 Notary Public	Note	ry Public)., 19 the State ofore	- - ·
Given under my h My Commission Expires STATE OF COUNTY OF I, said, do hereby certify th and the same persons who Secretary of	and and Notarial Seal this State of Illinois } 35 NO This instrument was file the day of Jess 9 9 ordock // Mar Vol. 26 8 of Jess Vol. 26 8 of Jess County Glerk and I White County The Sound State Not See names are, respectiv	2 2 2 2 2 2 2 2 2 2 2 2 2 2 2 2 2 2 2	day of d d d d d d d d d d d d d d d d	Note Note	said County in personally k dent and	the State afore	
Given under my h My Commission Expires STATE OF COUNTY OF I, said, do hereby certify th and the same persons who Secretary of subscribed to the forego	and and Notarial Seal this State of Illinois } 35 NO Whith County This instrument was file the for day of Jess 9 9 ordock M ar Val. 26 8 of Jess Val. 26 8 of Jess County Glert and I White County The County The County Sea names are, respectiv ing instrument, appeared b	d tor (equ) 197 2 d recorder 197 4 197 2 197 2 1	day of d d d d d d d d d d d d d d d d	Note Note	said County in personally k dent and personally k	the State of ore	- ·
Given under my h My Commission Expires , STATE OF COUNTY OF I, said, do hereby certify th and some persons who Secretary of subscribed to the forego being thereunto duly outh and voluntary act of said	and and Notarial Seal this State of Illinois } 35 NO This instrument was file the day of Jess 9 9 ordock // Mar Vol. 26 8 of Jess Vol. 26 8 of Jess County Glerk and I White County The Sound State Not See names are, respectiv	787. d for (exp) 1972 d recorded Page 42 Fail Recorder , III.	day of a at at a y y y Notory Public company, a coi this day in p prorate sect,	Note Note	said County in personally k dent and personally acknow d the said inst	the State of ore nown to me to be ledged that they ument as the fre	- ·
Given under my h My Commission Expires , STATE OF COUNTY OF i, said, do hereby certify th and the same persons who Secretary of subscribed to the forego being thereword duly outh and valuntary act of said set forth.	and and Notarial Seal this State of Illinois } 35 NO Whith County This instrument was file the day of Jess 9 9 ordock // Mar Vol. 26 8 of Jess Vol. 26 8 of Jess Vol. 26 8 of Jess County Greet and I White County The county The county of the county white County the county the county of the county of the county the county of the count	d tor text 197 2 d recorded Page 42 Fall Recorder , III. , a 1 	Notary Public mpany, a coi this day in p porate seal, and voluntary	Note Note : in and for poration of t erson and set and delivera act, for the	said County in personally k dent and personally acknow d the said inst	the State of ore nown to me to be ledged that they ument as the fre ses therein	- ·
Given under my h My Commission Expires , STATE OF COUNTY OF i, said, do hereby certify th and the same persons who Secretary of subscribed to the forego being thereword duly outh and valuntary act of said set forth.	and and Notarial Seal this State of Ikinois } ss No. Ihis instrument was file Provide County of Area State of Ikinois } ss No. Ihis instrument, appeared b torized, signed, sealed with corporation and as their of and and Notariol Seal this	tor recorded 197 9 197 9 10	Notary Public mpany, a coi this day in p porate seal, and voluntary	Note Note : in and for poration of t erson and se and delivera act, for the	said County in personally k dent and personally k dent and the state of sarolly acknow the said instr uses and purpo	the State of ore nown to me to be ledged that they ument as the fre ses therein	- ·
Given under my h My Commission Expires , STATE OF COUNTY OF i,	and and Notarial Seal this State of Itänois } ss No. Ihis instrument was file Provide County of Arms State of Using of Arms State of Carry of Arms State of Carry of Arms State of Carry of Arms State of Carry of Arms County Great and Arms White Counts State names are, respective ing instrument, appeared b sortzed, signed, sealed wi I corporation and as their of and and Notariol Seal this	tor recorded 197 9 197 9 10	Notary Public mpany, a coi this day in p porate seal, and voluntary	Note Note : in and for poration of t erson and set and delivers act, for the lay of	said County in personally k dent and personally k dent and the state of sarolly acknow the said instr uses and purpo	the State of ore nown to me to be ledged that they ument as the fre ses therein	- ·
Given under my h My Commission Expires , STATE OF COUNTY OF i,	and and Notarial Seal this State of Itänois } ss No. Ihis instrument was file Provide County of Arms State of Using of Arms State of Carry of Arms State of Carry of Arms State of Carry of Arms State of Carry of Arms County Great and Arms White Counts State names are, respective ing instrument, appeared b sortzed, signed, sealed wi I corporation and as their of and and Notariol Seal this	tor recorded 197 9 197 9 10	Notary Public mpany, a coi this day in p porate seal, and voluntary	Note Note : in and for poration of t erson and set and delivers act, for the lay of	said County in personally ki dent and rerolly acknow the said instr uses and purpo	the State of ore nown to me to be ledged that they ument as the fre ses therein	- ·
Given under my h My Commission Expires , STATE OF COUNTY OF i,	and and Notarial Seal this State of Itänois } ss No. Ihis instrument was file Provide County of Arms State of Using of Arms State of Carry of Arms State of Carry of Arms State of Carry of Arms State of Carry of Arms County Great and Arms White Counts State names are, respective ing instrument, appeared b sortzed, signed, sealed wi I corporation and as their of and and Notariol Seal this	tor recorded 197 9 197 9 10	Notary Public mpany, a coi this day in p porate seal, and voluntary	Note Note : in and for poration of t erson and set and delivers act, for the lay of	said County in personally ki dent and rerolly acknow the said instr uses and purpo	the State of ore nown to me to be ledged that they ument as the fre ses therein	- ·
Given under my h My Commission Expires , STATE OF COUNTY OF i,	and and Notarial Seal this State of Itänois } ss No. Ihis instrument was file Provide County of Arms State of Using of Arms State of Carry of Arms State of Carry of Arms State of Carry of Arms State of Carry of Arms County Great and Arms White Counts State names are, respective ing instrument, appeared b sortzed, signed, sealed wi I corporation and as their of and and Notariol Seal this	tor recorded 197 9 197 9 10	Notary Public mpany, a coi this day in p porate seal, and voluntary	Note Note : in and for poration of t erson and set and delivers act, for the lay of	said County in personally ki dent and rerolly acknow the said instr uses and purpo	the State of ore nown to me to be ledged that they ument as the fre ses therein	- ·
Given under my h My Commission Expires , STATE OF COUNTY OF i,	and and Notarial Seal this State of Itänois } ss No. Ihis instrument was file Provide County of Arms State of Using of Arms State of Carry of Arms State of Carry of Arms State of Carry of Arms State of Carry of Arms County Great and Arms White Counts State names are, respective ing instrument, appeared b sortzed, signed, sealed wi I corporation and as their of and and Notariol Seal this	tor recorded 197 9 197 9 10	Notary Public mpany, a coi this day in p porate seal, and voluntary	Note Note : in and for poration of t erson and set and delivers act, for the lay of	said County in personally ki dent and rerolly acknow the said instr uses and purpo	the State of ore nown to me to be ledged that they ument as the fre ses therein	- ·
Given under my h My Commission Expires , STATE OF COUNTY OF i,	and and Notarial Seal this State of Itänois } ss No. Ihis instrument was file Provide County of Arms State of Using of Arms State of Carry of Arms State of Carry of Arms State of Carry of Arms State of Carry of Arms County Great and Arms White Counts State names are, respective ing instrument, appeared b sortzed, signed, sealed wi I corporation and as their of and and Notariol Seal this	tor recorded 197 9 197 9 10	Notary Public mpany, a coi this day in p porate seal, and voluntary	Note Note : in and for poration of t erson and set and delivers act, for the lay of	said County in personally ki dent and rerolly acknow the said instr uses and purpo	the State of ore nown to me to be ledged that they ument as the fre ses therein	- ·
Given under my h My Commission Expires , STATE OF COUNTY OF i,	and and Notarial Seal this State of Itänois } ss No. Ihis instrument was file Provide County of Arms State of Using of Arms State of Carry of Arms State of Carry of Arms State of Carry of Arms State of Carry of Arms County Great and Arms White Counts State names are, respective ing instrument, appeared b sortzed, signed, sealed wi I corporation and as their of and and Notariol Seal this	tor recorded 197 9 197 9 10	Notary Public mpany, a coi this day in p porate seal, and voluntary	Note Note : in and for poration of t erson and set and delivers act, for the lay of	said County in personally ki dent and verolly acknow d the said instr uses and purpo	the State of ore nown to me to be ledged that they ument as the fre ses therein _, 19	- ·
Given under my h My Commission Expires , STATE OF COUNTY OF i,	and and Notarial Seal this State of Itänois } ss No. Ihis instrument was file Provide County of Arms State of Using of Arms State of Carry of Arms State of Carry of Arms State of Carry of Arms State of Carry of Arms County Great and Arms White Counts State names are, respective ing instrument, appeared b sortzed, signed, sealed wi I corporation and as their of and and Notariol Seal this	tor recorded 197 9 197 9 10	Notary Public mpany, a coi this day in p porate seal, and voluntary	Note Note : in and for poration of t erson and set and delivers act, for the lay of	A.C ry Public said County in personally k dent and he State of yerally acknow d the said instr uses and purpo Public RETURN	the State afore nown to me to be ledged that they ument as the fre ses therein _, 19 TO: 	
Given under my h My Commission Expires , STATE OF COUNTY OF i,	and and Notarial Seal this State of Itänois } ss No. Ihis instrument was fill the for any of the state (1) or and fill (1) or and fill (tor recorded 197 9 197 9 10	Notary Public mpany, a coi this day in p porate seal, and voluntary	Note Note : in and for poration of t erson and set and delivers act, for the lay of	A.C ry Public said County in personally k dent and he State of yerally acknow d the said instr uses and purpo Public RETURN	the State of ore nown to me to be ledged that they ument as the fre ses therein _, 19 TO: POWER COI 1714 27th STR	MPANY EET

RIGHT OF WAY GRANT

FOR AND IN CONSIDERATION of the sum of ONE DOLLAR, receipt of which is hereby acknowledged,

and the agreement to pay them Two Dollars & Fifty CENTS (\$2.50 UNDERSIGNED PARTIES (hereinafter called CRANTORS, hereby grant and warrant to FARM BUREAU OIL COMPANY, INC., and to its successors and assigns (hereinafter referred to as "FBO") the right to lay, operate, inspect, repair, renew, enlarge and remove pipe lines for the transportation of oil, water and other substances, and such equipment as may be necessary for such transportation; over and through the following described real estate, to-wit:

". H. H. The Southwest Quarter of the Northwest Quarter of Section 16, Township 5 South, Range's Bast; EXCEPT, a part of the Southwest Fourth of the Northwest Quarter of Section 16; Township 5 South, Range 8 East, of the Third Principal Meridian, White Countyy, Illinois, described as follows: Beginning at an iron pipe, which is 30 feet East and 640 feet South of the Northwest corner of the Southwest Fourth of the Northwest Quarter of said Section 16 and being on the East right-of-way line of State Highway No. 45, and run thence East 205 feet, thence South 132 feet, which thence West 205 feet to said right-of-way line, thence North 132 feet to the point of beginning, containing 0.62 of an acre, more or less.

vo: 268 3541

containing.

AS A FURTHER CONSIDERATION OF THIS GRANT FARM BURGON O.Z. C. INC. AGREES TO LAY THE PIPELINE IN AN EAST-WEST DIRECTION ALONG THE SOUTH EDGE OF THE ABOVE DESCRIBED REAL ESTATE NO MORE THAN 16 FEET NORTH OF THE BAR DITCH RUNNING ALONG THE SOUTH EDGE OF THE MOVE DESULIBED REAL ESTATE.

This Instrument was Prepared Lying in Norman L. WHDE

.....

Said grant shall include the right to change the size of any line, or to lay more than one line in the same ditch, without the payment of additional consideration. Said grant shall continue in effect until same is exer-cised, and so long thereafter as any equipment installed on said premises shall remain.

1

County

FBO shall pay to GRANTORS reasonable damages to growing crops, fences and improvements caused by its exercise of this grant; and if the amount of such damages cannot be agreed upon, it shall be determined conclusively, in writing, by three persons, one appointed by GRANTORS, one by FBO, and the third by the

two so appointed. FBO shall bury pipelines 60 # inches

GRANTORS hereby represent that they own, between them, <u>ALL</u> ... of the surface interest in

the above described real estate, and that the tenant on said land is entitled to receive... N.H. .of the damages provided above.

GRANTORS hereby surrender and release all rights of dower and homestead, insofar as they pertain to this grant. This grant may be executed in several copies, and each copy shall constitute an original. This grant shall be binding upon each signer from the time of signature. This grant contains all of the agree-ments of the parties relative to the payment for and exercise of the rights granted herein.

IN WITNESS WHEREOF, we hereby execute	this grant(Date)
WITNESSED BY:	SIGNED:
(SEAL)	Ruby m. Gowdy (SEAL)
(SEAL)	(SEAL)
	(SEAL)
	James R. Gowdy (SEAL)
(SEAL)	Wary Beth Lo
Dece Vac # 268 day	- a +1-54/2

(A, I)

11:14

ACKNOWLEDGMENT Delinois) White STATE OF **\$**\$. COUNTY OF Lane 2. I. A. M. J. a Notary Public, in and for said Country, in the State appressial, do hereby certify that it, appeared before me this free and voluntary act for the Jouremlie) 19 71 Þ Land M Notary F ary Public SIVION \mathbb{P}^{1} STATE OF INDINO COUNTY OF VANDER BURGH } · ACKNOWLEDGMENT ŞS. 11. 1 KKY BETH GOWDY ry Public, is and for said County, in the State aforesaid, do hereby certify that 1177 MARY ally Im we to the to be the same person. se name_15. ng instrument, appeared before me thir free and voluntary act for the 19<mark>78</mark> Notary Public. STATE OF ;;} ss. • 、 COUNTY OF з ., a Notary Public, in and for said County, in the State sforesaid, do hereby certify that I. . n to me to be the same person... whose name. sally k ...rubscribed to the foregoing instrument, appeared before me this free and voluntary act for the 19 My commission expires Notary Public. This instrument way find for record the <u>17</u> day dy <u>201</u> 107 et <u>1639</u> O'cork <u>A</u> M and recorded in <u>GORDANE THE CONSTANT</u> i algo STATE OF Rey O Ditel 54 of Rey O Ditel 54 of County Fublic, in and for said County, in the State aforesaid, do hereby certify that County Clark and Recorder White County III -), ss. COUNTY OF ... τ_ and also known to me as the person whose name is affixed to the foregoing instrument, appear ent, sppcared before me this day in person and ack his signing, scaling and delivering the said instrument as the tree and voluntary act of said. name of corporation)_____, for the authorized to execute the same by the Board of Directors of said corporation. , for the consideration and purpe oses therein set forth, and that he was duly IN WITNESS WHEREOF, I have set my hand and seal hereto this day of 19 My commission evalues. Notary Public. ÷ ì WAY GRANT Recorder Ц ND ß records of this office. This instrument was field for record on the FARM BUREAU OIL COMPANY, Farm Bureau (h) Compa When Recorded Return to Box 271 Vernon, Indiana DT DT Ē FROM Township. Ö ŝ Ğ Wť, ç IGHT COUNTY OF STATE OF. State of day of... Section No. of ă ١,

	<u> </u>	l .
•		
	·	
	Enfield 462810 5419 L 1205 80-3	(C & -+ 1t - Farm \$10.)
	Beceived of General Talophene Company of Illevis, One Dation (\$1.00), in consideration of whi	the undersystemed eventry grant units said
1	Company, in successors and antight, the right, printings, economic and authority to continue, append lines including the recessory underground author, when, conducts, spring barros, sydnes-bombars, s	a beaute take and table at example, and a set of the second se
	corress the land hereinstrar specifically described, to form a part of a commutativitien system is be annea sustancess and assigns, extending fram the lands avoid by the sold Company and the shochase thereas b	and operated by the sold Company, Bu White
	County, Illbook, in other lands and structures located beyond the lands' bevelvetive described, and upon, or highways an or adjoining sold land herebetter described, logather with the right of access is the sold i	along, andge and varies the rabits streets,
	of the about of any other Company and the eight to Irim pair and hereafter all brock and ince along	the said fixed as may be concentry for the
	Installation, sparsition and maintainmours of sold times. The property of the undersigned over which it times as installed in the test in the second difference of the solution of the second difference of the second diffe	he South-West Quarter (SN1)
	Section (22), Rownship 5 South, Range (8) East of the 3rd P. M.	
	The telephone buried line to be placed slong read right-of-way	and along the North edge
	of above property to serve the residence and outbuilding on abo	
	General Telephone Company of Illinois will be responsible for a farmer caused by the placement and maintenance of its facility.	heat crop damage to tenant
	Winness	
	STATE OF ALLINOIS HAVE OF TALLASS AND A BELLING STATE OF ALLING STATE OF ALLING A Second State Belling A.	(lal Am)
	h	and County and State, do baraby cartily
	subwrited in the foregoing instrument, opposited before the thir day is promon and acknowledged that	500 states and tailed and delivered
	The sold instrument as $har respectively and the set of set of the set of property therein and the set of the$	anth.
	215 E. Main Ruberto Cal	Cames Million 1
	215 E. Main Calut Calut Calut	alony Public
	• • • • • • • • •	· ·
	• • • •	
	979	2 🖬 29
	VOL 2.72	
		•
	· · · · · · · · · · · · · · · · · · ·	· .
	(THIS INSTRUMENT PREPARED BY) Robert E. Beamus, 225 E. Cherimut St.	
	Olney, Illinois 62450	
-	•	Statu of Illinois } ss No. 23.2/
		This Instantiant was filed for mound the 28 day of 26 at
		11:15 octions A M and recorded in Val 2 Te of Dece page 29
		O D Am
	· . ·	Buy G. Other
		County Clark and Flacordar White County, It.
	Deed Val # 272 Page 29	•
•	heren a	•
	A part of General Triankane & Flactronics	• •
	·	
		•
		Tract 6 Pt. 2
	· · · · · ·	nua o tr
		-,

.

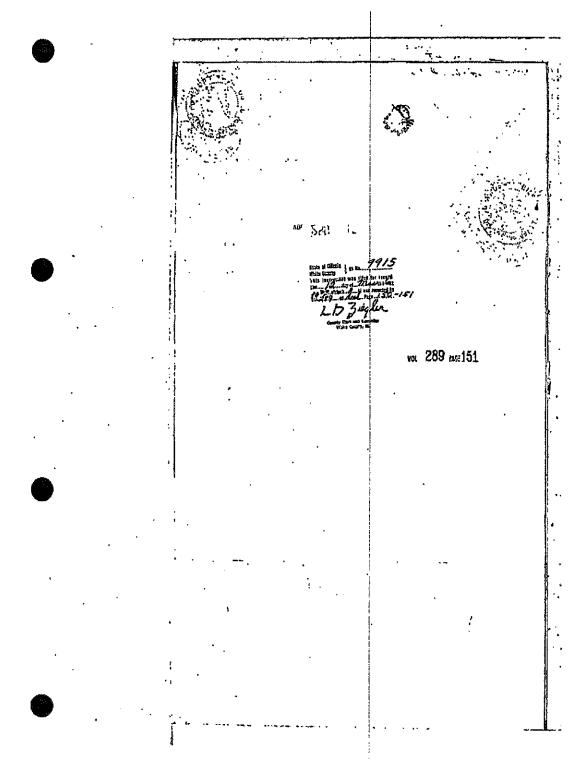
	anana (ana) ang ang ang ang ang ang ang ang ang ang	· · · · · · · · · · · · · · · · · · ·
Exchange No. 5251 Instrument Prepared An. 1526	Sames 1 RRTZ	Easement No. 83-37010
Order No. 16 2052 By Name and Address: Fruiterisc	ADBLC ANDBLC AY EASEMENT	Less No. <u>2-7R-520</u>
Received of General Telephone Company of Illinois, One D. unto said Company, its successors and assigns, the right, p maintain its communication lines including the necessary under markers and appurtenances upon, over, under and across the is the public highway, to form a part of a communication system assigns, extending from the lands owned by the said Compan other lands and structures located beyond the lands hereinaft roads, streets, or highways on or adjoining said land hereinaft the right to permit the attachment of the wires of any other or along the said lines as may be necessary for the installation undersigned over which this grant is given and the location of	Invitege, easement and abundity to c erground cables, wires, condults, split and hereinafter specifically described, to be owned and operated by the said y and the structures thereon in <u>Mark</u> ter described, and <u>upon</u> , over, along, <u>ar described</u> , together with the right of impany and the right to trim now and in, operation and maintenance of sai the line or lines to be constructed the	Sing boxes, surface terminal which said land is included Company, its successors an ∠
 A PART OF (SK) OF SOUTHER SOUTHEAST ONE SOUTHER (Five South - RIANDE EIGHT ER	AST ONE GUNKIEK SEWI OK SECTION	(SEX) OF 16 TOWNSHI
FIVE SOUTH - RHAFE EIGHT EN	ST. (/_2·3-K-12	
THIS CABLE WILL BE PLACED	D. ON ROAD = RIGH	IT - OF - WAY
میں ہے۔ میں میں اور اور اور اور اور اور اور اور اور اور	· · · · · · · · · · · · · · · · · · ·	
	ан ан ан ал адаа анады кыл а у түр түрө түрө анан анан ан анданда аланда жалар ан ан а	
مېرىيى مىرى ئەرىيە ئەرىپىيە ئەرىيە br>ئەرىيە ئەرىيە		······································
		· · · · · · · · · · · · · · · · · · ·
	trate of filiants 1 an 1715	
	White County	
	100	
	Vel. 279 of Day Prov. 10.3	
an an an an an an an an an an an an an a	-1-1	
aliteration in the second second second second second second second second second second second second second s	County Clark and Recorday	
	White County, He	
1		
Still Car		
This easement is granted with the provision that General T upon the kind of crop at the current sealed or market price a Witness	at the time of the damage.	or actual crop damage base
Linguit n: Rleyty SEAL		SEA
The state		
(Feith a. Healy SEAL		SEA
RUTA L. HEALY		SEA
STATE OF ILLINOIS		65 4
COUNTY OF RICHLAND		SEA
1. JAmes L ANORNEN, e Notary Public in and for s personally known to me and to be the same person whose name 1.5 scknowledged that 1187, signed, seeled and delivered the said instrume Given under my hard and notorial scal this 122 day of 1	ald County and State, do hereby certify that	ERALDS RUTH HEA
personally known to me and to be the same person whose name	to school and the standard metalitation and the standard stand	uses and purposes therein set for
	\sim	
		aler
Toma Enfander Ulf zip cons 6283	Noticy P	ublic Form 492 03 G.I. 174
dead	Juse # -1/1-0-	
		279-303

and the second

· • •

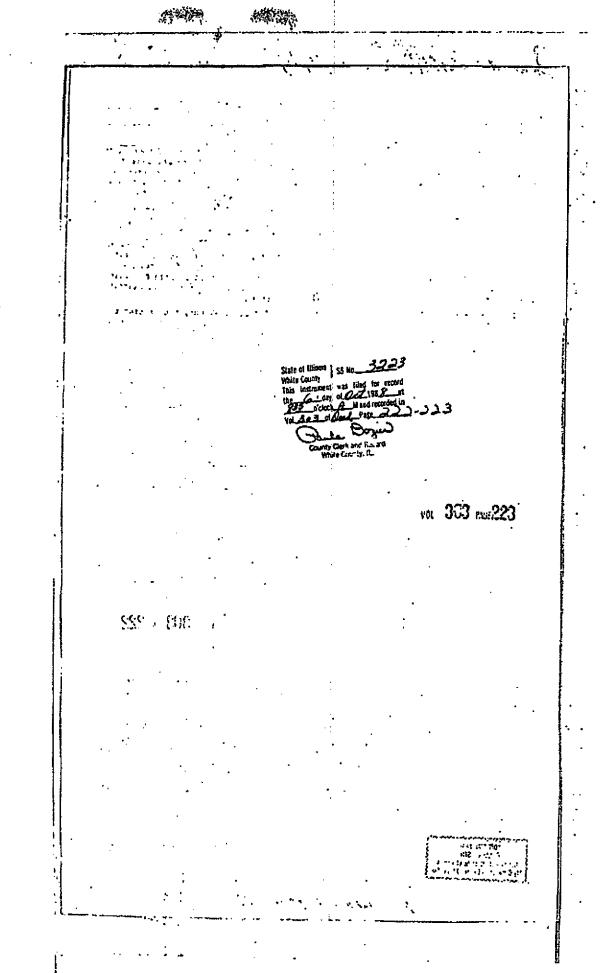
÷., Å :57 2 5 - -3 :-ł ę ۰. ant No. 85-37003 5419. ge Na. " Chamasan REAL COM SCORES M NO. TR:520.1 No. 162126 Orde of of General Telephone Company of Illinois, One Dollar (\$1.00), in consideration of which the undersigned hereby grant Receive Received of General Telephone Company of Illinois, One Dollar (\$1.00), in consideration of which the undersigned hereby grant unto said Company, its successors and assigns, the right, privilege, easement and euthority to construct, operate, patrol and maintain its communication lines including the necessary underground cables, wires, conduits, splicing boxes, surface terminals, markers and appuntenances upon, over, under and across the land hareinafter specifically described, which said land is included in the public highway, to form a part of a communication system to be owned and operated by the said Company, its successors and assigns, extending from the lands owned by the said Company and the structures thereon in *Locate*. County, Illinois, to other lands and structures located beyond the lands hereinafter described, and upon; over, along, under and across the public roads, streats, or highways on or adjoining said land hereinafter described, together with the right of access to the said land, with the right to permit the attachment of the wires of any other company and the right to trim new and hereafter all bruch and trees along the said lines as may be necessary for the installation, operation and maintenance of said lines. The property of the undersigned over which this grant is given and the tocation of the lines to be constructed thereon are described as follows: Part of the North West One Quarter (NW. 4) of Naitheast One Quarter (N.E.S.) and North East On arter (N.E. 4) of the Northwest One Quarter (N.W. Northwest One Quarter (N.W. 4) of the North One Quarter (N.W. 4) of Section (22) Townshi Seuth Range Cight Cast, (TSS, RRE) A Part of North More More or 1055 CV.W. (r) and vest. File Actes nge (. [C125.J. The Facilities. North Kight of Way ics will AD placed Road on to the Trown. a cent p.coperty The about <u>e</u>1 9,10,**92**1, the of Illinois 1 at the 36-5-9 State County BOOX 0284 PME179 teis taijomant mat file tit neept nini b 7.7.9 **FUC** 3. あ -----This easement is granted with the provision that General Telephone Company of Illinois will pay for actual crop damage based upon the kind of crop at the current sealed or market price at the time of the damage. Witness <u>His</u> hand and seal this <u>HIM</u> day of <u>Febuary</u>, A.D. 19 85 Febracy i day Quara) ill . . ·. · . 1 :6 SEAL SEAL JOIN WILLIS niiffea e . . -1 FR SO SEAL SEAL - -. ۰. Ū 4 Ŷ SÉ : 2 SEAL STATE OF ILLINOIS COUNTY OF _____RICHLOWNO James L โลมมี ANDEKSON `'wi , **n** N uy F lic in and for 5 olucitary A.D. 19 Address Att 2 Capilo 2 TIP Code 6 28.3 Form 4920 CLL 174 Ru A 4. A # 284 179 **.**... • . Ϊ, ٩, . ς. 漢

٠. • . Form Field 442-20 (9-28-83) WITED STATES BEPAAINENT OF AGRICULTURE RIGHT-OF-WAY EASENERT KNOW ALL MEN BY TRESE PRESENTS. Bau in consideration of the Occas (\$1.00) and Other COLD and VALUARLE CONSIDERATION MAID TO All by Lincedy and All an water Line East side of road sight of way of state Roat 45 BUE COMINECTANTON HERETANDONE ACCITED SMALL CONSTITUTE PAYAENT NI FULL FOR ANY DALLESS ID THE LAD UP THE GRAZIDE, ITS SUCCESSED AND ASSIDIS, SF REASEN DE THE LASSILLTEN, OPENING, AND MAINTERMAR DE THE STRATES DE THEMPLEMENTE RELEASE TO HERETAN, VAL GRAZIE EVENANTS TO MAINTAIN THE CASPOLIT IN GRAD REPART TO THEMPLEMENTE RELEASE TO HERETAN, VAL GRAZIE EVENANTS TO MAINTAIN THE CASPOLIT IN GRAD REVELESSES AND ASSIGNS. Les grant and deux previsions of dere cascicus small conststute a contrart running Ing benefit of the CRAHIEE, its successor and astemp. ≺iju tag IN VITAESE WILLEGT, THE GRAVITARE HAVE EXECUTED THIS INSTRUMENT THIS IS ALL. ALA DAY OF day-Smart val 289 m 150 ACRINOVLEDGRENT State of Junshors County of " . a Markey Public, to measur custory the 4 SUNVERTIES TO THE SUPERDIAN INTY SUBJED, SCALED AND DELIVE POMPOSES SHITLE SY PORTH. FOR INE 141. -----AND ACANDA AF1. FOR " "Ť 204 0 aditi Pula ι'n ¢., 1000 corner 200 21_1912 Red U 1 # 289 - pro- 150-151



.

Dee Val # 2010, pg 10,077 (Assa) RIGHT-OF-WAY EASEMENT Ne 0 KNOW ALL MEN BY THESE PRESENTS, THAT THE UNDERSTORED Stalu Sue 0 οœ's GRITE COUNTIES ELECTRIC ARANT UNTO WAYNE ASSIGNS, THE RIQ ILLINOIS, CACISC UPON THE LANDS OF THÊ NSKLP. IN THE 31704700 163 COUNTY OF AN Litz STATE OF FOLLOWS Pic South Mast Mainter ILL MEDIS NOAC PI ANO SCALOCO J. H A Hant 6.5ams in the Chat Brace of Section And PERIONALL Dir Swith Barge C. BEING A THACE OF LAND APPROXIMATEL (1994) & AFRES IN ARGA, L' PROM THE TOVE OF ASSIS CITY RECOGATE AND REPLACE THEREON JAND IN OR UPON ALL STREETS, I 1 Section And Tim the Po + Part of the 3rd P.m. T, OPERATE, REPAIR, HAINTAIN TRUE AND REPLACE THEREONIAND IN OR UPON ALL STREETS, ROADS OR HIGHWAYS ADUTTING SAID LANDS AN CLEETRIC TRANSMISSION OR DISTRIBUTION LINE OR SYSTEM, AND TO CUT AND TRIM TREES AND SHRUDBERY TO THE EXTENT NECESSARY TO KEEP THEM CLEAR OF SAID ELECTRIC LINE OR SYSTEM AND TO CUT DOWN FROM TIME TO THE ALL DEAD, WEAK, LEANING OR DANGEROUS TREES THAT ARE TALL EMOUGH TO STRIKE THE WIRES IN FALLING. IN GRENTING THIS EASCHENT IT IS UNDERSTOOD THAT AT POLE LOGATIONS, DHLY A SINGLE Pole and Appurtenances will be used, and that the logation of the poles will be such as to form the least possible interference to farm operations, so lowe as it does not materially increase the cost of construction, THE UNDERSIGNED AGREES THAT ALL POLES, WIRES, HETERS AND OTHER FACILITIES, INCLUD-THE ANY MAIN SERVICE ENTRANCE EQUIPMENT, INSTALLED ON THE ABOVE DESERIBED LANDS AT THE COOPERATIVE'S EXPENSE SHALL REMAIN THE PROFERTY OF THE GOOPERATIVE, REMOVABLE AT THE DETION OF THE COOPERATIVE UPON TERMINATION OF SERVICE TO, OR OH, SAID LANDS. THE UNDERSIGNED COVENANTS THAT HE IS THE OWNER OF THE ABOVE DESGRIBGO LANDS AND THAT THE SAID LANDS ARE FREE AND CLEAR OF ENCUMBRANCES AND LIENS OF WHATEVER CHARACTER EXCEPT THOSE HELD BY THE FOLLOWING PERSONS: IT IS FURTHER UNDERSTORD THAT, WHENEVER NECESSARY, WORDS USED IN THIS INSTRUMENT The Singular shall be construed to read in the plural and that words used in the MASCULINE GENOER SHALL BE CONSTRUED TO READ IN THE FEMIMENE. THE UNDERSIGNED HEREBY WAIVE AND DELEASE ALL RIGHT OF HONESTEAD IN THE ADDYE DE-Serices Lands Subgraf as said right of Homestead hav in any manner affect the purposes for which this instrument is hade. IN WITNESS WHEREOF, THE UNDERSIGNED BET HIS HAND AND SEAL THIS I.H. DAY OF yotem lin 19<u>.88</u>-VAL 303 PMS/222 CKNOL COONENT STATE OF ILLINOIS Slus May PUBLIC. 13410, 00₀468687 GERTIFT TARY ALT FOR THE BIGHT OF HUNESTEAD. A CHNOWLEDGED THAT DAY IN PERS f THEREIN SET FORTH, INCLUDING ,DAY OF _____ 5H GIVEN UNDER MY HAND AND BEAU, THIS tember A.D. 19<u>88</u>. Ny Consission Expines: i NTICH SEN." 1 e dutai stitti Pattic, State el Girale mission Espires (1/20/99 ĩ natio 6 So. Range 8 Cost Section / -Received A 303 - prog. لالاو- درد 1 ł,

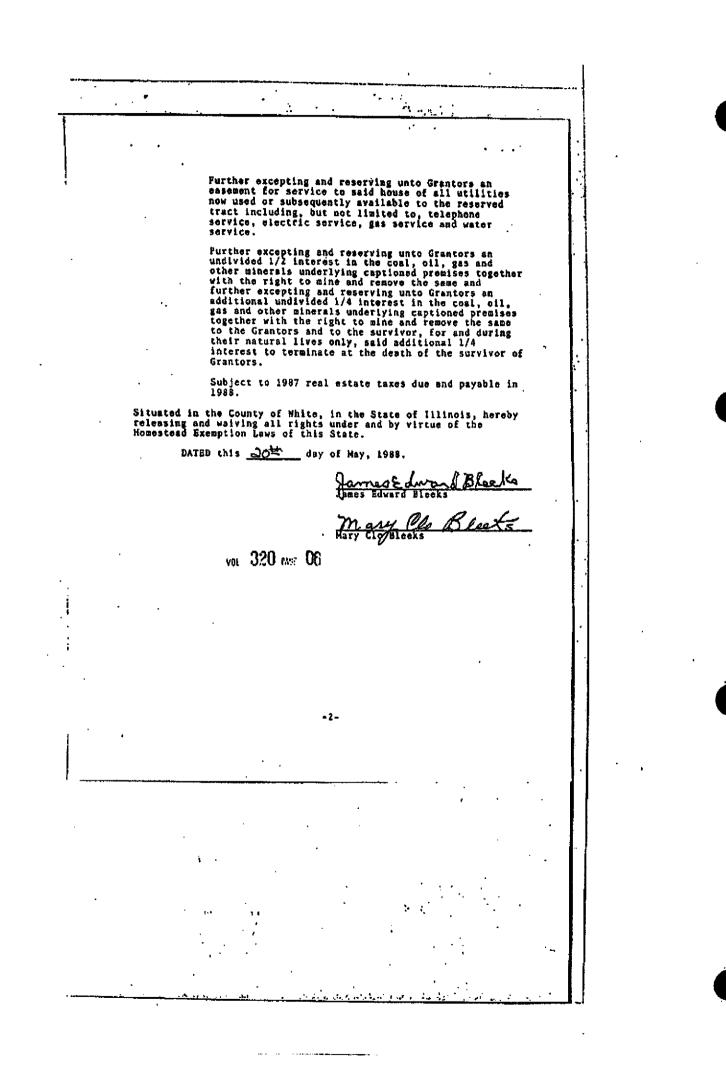


. Section 90-04121-00-BR White County, Illinois DEDICATION OF BIGHT OF WAY FOE PUBLIC BOAD PURPOSES. THIS Instrument WITNESSETH, That the Grantor Carald K. Healy of the County of Matta, and State of Illinois, for and in consideration of the sum of for the purpose of constructing a public road or highway, a strip or parcel of land situated in the A part of the Southeest Quarter of the Southeest Quarter of Section 16, Township 5 South, Range 8 East of the Third Principal Meridian, White County, Illinois, being described as follows: Ä Commencing at the Northeast corner of the said Southeast Quarter of the Southeast Quarter of Section 16; thence North 90 degrees 00 minutes 00 seconds West on an assumed baaring along the North line of the baid Southeast Quarter of the Southeast Quarter a distance of 20.00 feet to the existing right-of-way line and the point of beginning; thence continuing North 90 degrees 00 minutes 00 seconds West a distance of 20.00 feet to a point being 40.00 fest distant measured perpend-icular to the centerline of the proposed improvement; thence South 00 degrees 00 minutes 00 seconds East parallel with the said centerline a distance of 19.00 feet; thence North 90 degrees 00 minutes 06 seconds East a distance of 19.00 fest thence South 03 degrees 00 minutes 46 seconds East a distance of 19.20 fest thence South 03 degrees 00 minutes 46 seconds East a distance of 19.26 fest the existing right-of-way line; thence North 00 degrees 00 minutes 00 acconds East along asid existing right-of-way line a distance of 209,00 fest to the point of beginning. All as shown on the accompanying plat. VOL 317 ME218 <u>2434</u> 1920 and recorded in aao ರಿಞ -7 Dudy 2 # 3 17. page 218-220

... STATE OF ILLINOIS. COUNTY OF While I I. Just Th. DAN York ... a Notary Public in and for said County and State, do hereby certify that ... Gerald. K. Healy ----puposes therein set forth. (Seal) ł OFFICIAL SEAL JUDITH ANN YORK ; NOTATY PUBLIC STATE OF RELIVITY WT COMMISSION LAPINES V4:13 |. va 817 ma 219 Sec.

+ Ì P08 • 1N90°00'W PROPOSED R. J. W.J. ļ NE/C SE/9 SE/4 2: SEC. 16 T. 55., R.85., WHITE CO, TLLINDIS (NOT PROVEN) N90 2 500 00'E õč 20. 1 18 ! . Į ļ ļ a copy of a survey based on the centerline of the switcing road to show the relationship of the extering fight-of-way to the proposed fight-of-way, and to the best of ay knowledge is true and: correct. ł This plat was prepared on September 12, 1990 and is PROFOSED R.O.W.-7 ł ļ MAD & Grand L. L. Schrift No. 2169 l : GERALD K. HEALY CONTAINING 0.0305 ACRES, NDRE OR LESS T N 00 00' 00' E 200.00' EAST HALF OF THE SE/4 OF SECTION 16 T. 5 S., R. 8 E., OF THE 3RD P.M. C EXISTING R.O.W. SURVEYORS CERTIFICATIONS: WHITE COUNTY, ILLINOIS A PLAT OF PART OF THE ŀ 130. 2¢ CENTERLINE PROPOSED IMPROVEMENT AND CENTERLINE OF EXISTING ROAD į S 03°0;'4e" € : LAND GURVEYOR REGITERE 2 01 11 0.800 Į ł SCALE: 1"- 20" NOTE: BEAGINGS ARE BASED ON ASSUMED MOTH 11 ļ į SECTION 90-04121-00-BR 317 mar 220 VOL N I RIGHT-OF-WAY PLAT ١ , ļ 1

	• •		• •	
		WARRANTY_D	EED	
	husband and consideratio consideratio and KAREN WI of Enfield, Estate, to-w	wife, of Enfield, White (on of Ten Dollars (\$10) an on in hand paid, Convey as "LEIAMS, as joint tenants White County, Illinois, t it:	EEKS and MARY CLO BLEEKS, county, Illinois, for and in d other good and valuable d Warrant to JOHN W. WILLIAM and not as tenents in common. he following described Real	5
	E72 White State of Minois 55 No. 0296	e County, Illinois,	n 15, T5S, R8E of 3rd P.M.,	
	White County This Individent was filled for record the Individent was filled for record the Strategy Mand records in Vel. 320 of Mand Page 5-2 County Clerk and Record White County, IL White County Real Estate Transfer Tax 63-25	feet East and 732 feet N of the Southeast Quarter Section 15, Township 5 S Third Principal Meridian on the West side of an a Highway to the tract her beginning point run then pin; thence North 130 OB pln on the West side of 200 feet to an iron pin, 350 feet to an iron pin, West side of the access described, thence South	t an iron pin, which is 460 orth of the Southwest corner of the Southwest Quarter of outh, Range 8 East of the , said beginning point being ccess roadway from the State ein described; from said ce West 60 feet to an iron an old roadway; thence East thence South 70 30' East thence West 280 feet to the roadway to the tract herein on the West side of said	1
	$ \begin{array}{c} \text{ILINOIS} \\ \hline \text{ICO}_{7-31-91} \\ \hline \text{ID} 4662 \\ \hline \text{ILINOIS} \\ \hline \text{ILLINOIS} \\ \hline \text{ILLINOIS} \\ \hline \text{ILLINOIS } \\ \hline \ \text{ILLINOIS } \\ \hline \ \text{ILLINOIS } \\ \hline \ \text{ILLINOIS } \\ \hline \ \text{ILLINOIS } \\ \hline \ \ \ \ \ \ \ \ \ \ \ \ \ \ \ \ \ \ $	beginning, containing 2. Further excepting and re- certain water well and a together with the right replace, and modify said appurtenances thereto, a for said waterline and t connection therewith and water well, which is loc- feet from the Northeast described, thence North- water well.	VOL O/CU MASS (U) serving unto Grantors a ppurtenances thereto, to service, maintain, water well and the nd reserving the right of way he powerline used in the right of access to said ated South 7° 30' East 90 corner of the tract herein 15° East 34 feet to said	
		This tract, the use and a to be shared equally bet	serving unto Granters a cess across the existing forth to the South side of saintenance of said roadway seen Grantors and Grantees.	
		······································	320 AJ 5-7	
	۱.			ŀ
		, .	+	
}.				
ŕ-	د. بو و وبا وحد اوست د مند د سرد سرست محد	• ••• • • •		



۲. • ٠ . موجود که . Tax Statement Should Be Mailed To: John'W, Williams R, R, #2 Enfield, Ellinois 62835 . STATE OF ILLINOIS SS. COUNTY OF WHITE I, the undersigned a Notary Public in and for said County, in the State aforesaid, do hereby certify that James Edward Bleeks and Mary Clo Bleeks, husband and wife, personally known to me to be the same persons whose names are subscribed to the foregoing instrument, as having executed the same, appeared before me this day in person, and acknowledged that they signed, scaled and delivered the said instrument as their free and voluntary act, for the uses and purposes therein set forth, including the release and waiver of the right of homestead. Given under my hand and notarial seal this _____ day .,**g**,É 2 **Hanna** My Conmission Expires: Que 19, 1989 <u>52739</u> VOL 320 AV 97 This instrument was prepared by Terry R. Black, 1007 1/2 Broadway, P. O. Drawer C, Mt. Vernon, Illinois 62864 . -3ł

CONPARY STATEMENT PROVIDED 91-37136 ni Ne. Form 4829 (11482) G I 174 Right of Way Easement Lead No. 550.00 / Cr accost Cell y & Cr accost Cell y & W. in consideration and authority to c Received of GTE Horth Intronoration, Que Stell and Stall, in consideration of which the undersigned hereby grant units said corporation, ds successors and assigns, the right, privilege, easement and authomy to construct, operate, patrol and mentain its communication times including the necessary undergoined cables, west, conduits, splicing poles. Litrace termulats, markers and appurtmences upon, over, under and actors the fand here value appointed cables, west, conduits, splicing poles. Litrace termulats, markers and appurtmences upon, over, under and actors the fand here value appointed by the said exception of the single and assigns, estencing from the fands owned by the said corporation and the structures thereon in <u>WETT</u>. County, Ultrace, the public roads, streets, or trighways on or actioning the lands hereinative described, and upon, over, along, under and across the public roads, streets, or trighways on or actioning the lands hereinative described, and upon, over, along, under and across the public roads, streets, or trighways on or actioning the lands hereinative described, and upon, over, along, under and across the public roads, streets, or trighways on or action of any other lands thereinative described, and upon, over, along, under and land, with the right to permit the attachment of the view of any come can any and these there now and hereafter all brush and trees along the tail permit the attachment of the view of any come can any and there. The property of the undersigned over which this grant is given and the location of the line or lines to be constructed thereon are described as follows: Received of G7E Month Inve ~1 m ? 0 Mić Corpora Diffutietetion be constructed thereon are described as follows: JZ.53 AC PT SWI INI THE-BURIED FACILITIES SHALL-BE PLACED ON PRIVATE RIGHT OF WAY ADJACENT TO AND PARALLEL TO THE VEST ROPERTY LINE AND PARALLEL TO THE EAST RIGHT OF WAY LINE OF U.S. HIGHWAY RO. 45.0F THE ABOVE DESCRIBED PROPERTY. ALL-DAMAGED_AREAS_SHALL .. BE .. RESTORED_INCLUDING_THE REPAIR OF LAVINS AND FEWERS -323-+** 11 <u>197</u> ----This essense it is greated with the provision that GTE North Acord I pa 1 Dractual chop damage on the Lind of Cr 20.43 ht sealed or market crime at the time of the d <u>28</u> []b Witness his/her/their hand and seal this A.D. 18 91, . SEAL WTINE S.S SEAL CAANIOA J. SERT GONDY DES _ SEAL SEAL WINESS GA. Ruis SEAL 644 TON RUBY GONDY STATE OF RUNDIS SEAL GRU 63. COUNTY OF _________ I. Androw K. Kitchell. . a Notary Public in and for said County personally know to me and to be the same person whose name is <u>after</u> with day in person and accommindiged that <u>after</u> signed, sealed and delivered the uses and purposes therein sat torth. Given under my hand and natorial seal this <u>2876</u> cay of uty man Tr Fulls - In Ruby, Gowdy, H/ reby o ntes <u>Entrin</u> ionited to the long n free and voluntary ect, for 2ETH any of H Graniors P.O. Box 184, Enfield, IL 62835 /Street 1Cdyl OFFICIAL SEAL ANDRELY W. MITCHELL NOTARY AND STATE OF ALMON COUNTY OF ARECOMMENDED COUNT IN C Instrument Prepared By: taine Latine 1-17-11 Name Andrew W.- HItchell 1811 Industrial i Marion, 3L 62959 Park D Aud dal #323- for 11-12

• . . A STREET AND A STREET AND A STREET AND A STREET <u>h</u>te <u>an an shi bar</u>ar 5 : т, ja 4 -3 . In the of Way Earmonth رقار فالواري والمستحد المستعد مستحد : . . A i , WALL FUR THE STREET : · · · · · a suitt dour longe bi Sauth Suite franke, a State and an sauth ÷ 11 ---- (St) -----. ... į La Ligan de Lia gr County Clerk and Rec While County, iL - - - -- -------. : ····· . . · · · · . . nau Borria patienti officere avoluetti. Tri occuratione organizzatione o 5 B.C المريحين فالمعار بالمراجع والمحافظ فالمحاص والمحاص والمحاص - 2 14 July long tradition and approxim ï 2.5 **N**. . . 28 N. JV 20 _ ; 1420 man galaras in first in provision Se 101. # ; . 3"145 LA 10 21417 . ÷ مر 19 دی. در ۲۰۰۰ میر ۲۰۰۰ کر ۱۹۹ می در ۲۰۰۰ می ; . ,) . **.**.. Total Little ÷ 1-13-25 ļ میں ۔ AB BHILLING KREENING It it is an and a search and an فاللغ بتجر للبية لهن ليهوتون إلابة الله Lediter of the general 11 12 1 ۰. ۶. ì ŧ, ; ; • , : 1

۰.

;

ASSIGNMENT OF RIGHTS OF WAY AND EASEMENTS

KNOW ALL MEN BY THESE PRESENTS:

THAT, for and in consideration of the sum of One Dollar (\$1.00), and other good and valuable consideration, the receipt and sufficiency of which is hereby acknowledged, Ashland Oil, Inc., a Kentucky corporation, whose principal office is at 2000 Ashland Drive, Russell, Kentucky 41169, (hereinafter referred to as "Assignor"), does hereby grant, bargain, sell, transfer, assign and convey, without warranty of title, express or implied, unto Countrymark, Inc., an Ohio corporation, whose principal office is at 1200 Refinery Road, Mt. Vernon, Indiana 47620-9225, (hereinafter referred to as "Assignee"), all its right, title and interest in and to the rights of way, easements, licenses, permits and other easement instruments ("Easements") described at Exhibit A, attached hereto and incorporated herein as part of this Assignment.

The conveyance set forth under this instrument is pursuant to a certain Asset Sale and Purchase Agreement dated November 23, 1993 between Assignor and Assignee. Vol. 347 Page 385

By acceptance of this Assignment, Assignee covenants for itself, and its successors and assigns, that it will comply with and perform all the covenants, terms, conditions and provisions of said Easements.

Assignce hereby waives any prior breaches, defaults, failures of performance or obligations under the Easements occurring prior to this Assignment and hereby expressly waives any right to proceed against Assignor for said defaults, breaches, failures of performance or obligations.

This Assignment shall be binding upon, and inure to the benefit of Assignor and Assignee, and their respective successors and assigns.

State of Illinois | SS ito <u>659</u> Whate County Eas Instancest ways liked for records the <u>30</u> day of <u>122a</u> 187<u>2</u> at <u>125</u> of <u>char</u> A Man eccorded in <u>125</u> of <u>char</u> A Man eccorded in <u>125</u> of <u>char</u> and <u>Pacord</u> <u>125</u> Oracle Dogue County Clerk and <u>Pacord</u> <u>Whate County</u> IL

Qued- dal #347. pop- 185- 196

.

.

IN WITNESS WHEREOF, this Assignment is executed and shall be effective this 1st day of December, 1993. WITNESSES: ASHLAND OIL, INC. By: Σ Ap D. Duane Gilli Title: Attorney-in-Fact ATTEST: By: PAUL & MEYER Amistons Secente Title: STATE OF KENTUCKY ýss) vol: 347 mage 186 COUNTY OF GREENUP 30th Movember, The foregoing instrument was acknowledged before me this 1st-day of December, 1993 by D. Duane Gilliam, the Attorney-in-Fact of Ashland Oil, Inc., a Kentucky corporation, on behalf of the corporation. eti. Hotary Public JEAN ANN MEETMER COMMISSION SUDIES FORMAN [seal 8, 1994 10 My Commission Expires: My This instrument prepared by: Michael F. Jordan Attorney . 2000 Ashland Drive Russell, Kentucky 41169 ł 1 j.

ł

<page-header><text><section-header></section-header></text></page-header>	į		•	·····		• •
<section-header><section-header><section-header><section-header><section-header><section-header><text><text></text></text></section-header></section-header></section-header></section-header></section-header></section-header>	1					
<section-header><section-header><section-header><section-header><section-header><section-header><section-header></section-header></section-header></section-header></section-header></section-header></section-header></section-header>	1 AQF030					Page 1
Andrew Construction Construction Construction Construction 1111000000000000000000000000000000000			exhibit A			
Anizari 11:11:12:07:05 11:11:11:07:05 11:11:12:07:05 11:11:12:07:05 11:11:12:07:05 11:11:12:07:05 11:11:12:07:05 11:11:12:07:05 11:11:12:07:05 11:11:12:07:05 11:11:12:07:05 11:11:12:07:05 11:11:12:07:05 11:11:12:07:05 11:11:12:07:05 11:11:11:12:07:05 11:11:11:12:07:05 11:11:11:11:12:07:05 11:11:11:11:11:11:11:11:11:11:11:11:11:		•				
Aniand Tills 100 078 Construit Construit <thconstruit< th=""></thconstruit<>		White Cour	nty, Düncis Gathering System			
Anthond District District District Bit No. Part 112 110 0753 Aborg, Ruty S. Acod, Navy, Ruty S. Ashard CM, Ruty S. Science CM, Ruty	ļ	The following instruments app	ity to properties located in White Cou			
File No. Granted Dirate (I) Grantes Dirate Dirate <thdirate< th=""> <thd< td=""><td>Ashtand</td><td></td><td></td><td></td><td></td><td></td></thd<></thdirate<>	Ashtand					
112:113:0783 Accri, Kory, J., Widow, et al. Hene Cli Company 02:24-0 15: 107. 112:113:0783 Accri, Kory, J., Widow, et al. Kingwood Cli Perb, Co. 08:25-40 17: 103. 112:113:078 Accri, K. J., Widow, et al. R. Hai Comption C. Di Perb, Co. 08:25-40 17: 103. 112:113:078 Actar, H. J. & Elma Anthan Cli J. Refering Company 06:16-42 197. 288. 112:113:078 Adar, M. J. & Elma Anthan Cli J. Refering Company 06:16-42 17: 289. 112:113:078 Adar, M. J. & Bibas R. Anthan Cli J. Refering Company 06:06-22 17: 335. 112:113:078 Adar, J. Berker, C. S. Anthan Cli J. Refering Company 06:06-22 17: 335. 112:113:078 Adar, Lewran L. & Mary B. Kraywood D. Company 06:06-22 17: 335. 112:113:078 Adar, Lewran L. & Mary B. Kraywood D. Company 06:06-22 17: 335. 112:113:078 Adar, Lewran L. & Mary B. Kraywood D. Company 06:06-22 17: 335. 112:113:078 Adar, Lewran L. & Mary B. Kraywood D. Company 06:06-22 <td>File No.</td> <td></td> <td></td> <td>Date</td> <td>Vol.</td> <td>Doc.</td>	File No.			Date	Vol.	Doc.
112:143:0783 Adard, Chi & Malka E. R. Hai Compton C. Ol Prob. Co. 07:24-00 169 565. 112:143:0783 Adare, H. J. & Elma Asthand Oli & Reining Company 051-62 197 588. 112:143:0783 Adare, M. M. & Kara Asthand Oli & Reining Company 113:8461 223 581. 112:143:0783 Amm. Willing & Glaipy R. Hai Compton C. Oli Prob. Co. 061-642 113 586. 112:143:0784 Amm. Willing & Glaipy R. Hai Compton C. Oli Prob. Co. 061-642 113 586. 112:143:0784 Adare, R. & Merry Chran Pips Line Company 060-642 113 586. 112:143:0784 Adare, R. & Mary, B. Antano Oli, R. Reining Company 061-642 115 525. 112:143:0784 Adare, I. & Mary, B. Kingwood Ol Company 062-67 115 525. 112:143:0784 Adare, I. & Mary, B. Kingwood Ol Company 062-74 151 525. 112:143:0784 Adare, I. & Mary, B. Scho Coppany 062-74 151 525. 112:143:0785 Both, Chau, B. & Mary, B. Scho Coppany 110-144 116 525.	112-193-0783	Acord, Mary J., Widow, et al	Home Oll Company		154	
112-103-0780 Adars, H. M. & Nova R. Hail Compton Cr. Ol Prot. Co. 076-29 195 65 112-103-0780 Adar, Raymond & Viala Ashad Ol & Relining Company 113-81 220 661 112-103-0780 Adar, Raymond & Viala Ashad Ol & Relining Company 113-81 220 561 112-103-0780 Adar, All & Brain Allaka Ol & Relining Company 100-04-22 113 335- 112-103-0780 Adar, All & Merry Christ Place Company 100-04-22 113 335- 112-103-0784 Adal, Relining Company 100-04-22 113 335- 112-103-0784 Adal, Relining Company 100-04-22 113 335- 112-103-0784 Adal, Leise Christ Place Company 100-04-22 113 335- 112-103-0784 Adal, Leise Christ Place Company 100-04-22 113 335- 112-103-0784 Adal, Leise Adaria Christ Place Company 100-04-22 113 335- 112-103-0784 Adal, Leise Adaria Adal, March Leise Company 100-04-22 113 335- 112-103-0785 Bachanno L & Many B. Relining Company						
112:18:0783 Adex, R., Yuckurd & Vola Asthand CB & Reining Company 05:1-62 197 288 561 112:18:0783 Amer, Wilkurd & Glasye R. Hall Compton Cr. Ol Prch. Co. 05:1-61 120 565 112:18:0784 Aust, A. B. & Marry R. Asthand CB & Reining Company 106:3-62 173 335- 112:18:0784 Aust, A. B. & Marry R. Asthand CB & Reining Company 06:1-52 173 335- 112:18:0784 Aust, A. B. & Marry R. Asthand CB & Reining Company 06:1-52 126 137 335- 112:18:0784 Aust, Lewman L & Mary R. School Company 06:1-52 167 167 167 175 355- 112:18:0784 Austin, Lewman L & Mary R. Kingwood CB Company 07:2-41 155 255- 175 167 167 167 175 350- 175 176	112-193-0783	Adams, H. M. & Nora				
112:10:0780 Amer, Wilzud & Glasope R. Full Compton Cr. Cl. Peth. Co., 09:1-09 195 565 112:10:0784 Aud, A. B. & Menry Anstand O.H. Pre., 10:00:00:00:00:00:00:00:00:00:00:00:00:0			Ashland OB & Refining Company	05-14-52	197	288 ~
112-1130764 Aud. A. B. Metory Aud. A. B. Metory Cantral Pipe Line Company 10-04-62 213 345- 112-1130764 Aud. J. Be Chrital Pipe Line Company 10-04-62 213 335- 112-1130764 Aud. J. Bei Chrital Pipe Line Company 10-04-62 216 125-41 233 355- 112-1130764 Aud. J. Ellie Chrital Pipe Line Company 06-04-62 216 126 126 127 335- 112-1130764 Aud. J. Ellie Anban Oli & Relining Company 06-14-62 216 126 126 127 135 450-74 131 131-74 131 450-74<	112-193 0783					566
112:103.0764 Aud, Jake Andra Gara Central Floe Live Company 109-542 203 335- 112:103.0764 Aud, Atelia Anband Oli & Relining Company 069-542 216 225 112:103.0764 Ausin, C. S. Anband Oli & Relining Company 069-14-20 156 467- 112:103.0764 Ausin, Lewman L. & Mary B. Kingwood Oli Company 109-74-11 155 255 - 112:103.0764 Ausin, Lewman L. & Mary B. Schio Coppany 109-74-11 155 255 - 112:103.0764 Ausin, Lewman L. & Mary B. Schio Coppany 119-74-11 157 119 112:103.0774 Ausin, Lewman L. & Mary B. Schio Coppany 119-74-11 158 257 112:103.0775 Baitr, Ana, Cone Schio Coppany 119-74-11 158 510 112:103.0775 Baitr, Ana, Cone Schio Coppany 119-74-11 158 510 112:103.0775 Baitr, Chan, B. & Kary B. Schio Coppany 119-14 119 119 112:103.0775 Baitr, Ana, Cone Anthano Oli & Relining Company 07-01-98 119 121-24 113:10			Ashland Oil, Inc.	12-03-84	283	599 ·
112:193.0784 Aut, Ixelie Central Pipe Live Company 10:0-420 12:8 325. 112:193.0784 Ausin, Lemman L & Mary B. Anthand Oli & Relining Company 01:0-420 158 480 - 112:193.0784 Ausin, Lemman L & Mary B. Kraywood Oli Company 02:24-40 151 490 - 112:193.0784 Ausin, Lemman L & Mary B. Anhand Oli & Relining Company 10:27-41 155 235 112:193.0784 Ausin, Lemman L & Mary B. Schie Orgie Line Company 11:27-41 155 715 159 319. 112:193.0784 Ausin, Lemman L & Mary B. Schie Orgie Line Company 11:27-41 155 716 159 319. 112:193.0785 Baidr, Chask M. & Sarah Arrie Schie Orgie Line Company 11:13-44 159 319. 112:193.0785 Baidr, Chask M. & Sarah Arrie Schie Orgie Line Company 11:13-44 153 57 112:193.0785 Baidr, Chask M. & Sarah Arrie Farm Burina Uli Company, Fc. 02:0-64 189 21:4- 112:193.0785 Baidre, Chask E. Farm Burina Uli Company, Fc. 02:0-64 189 21:4- 112:193.0785		Aud, George & Inez				
112:103.0784 Austin, Lewman L & Mary B. Arshand Chi & Relining Company 102-102 151 450 - 112:103.0784 Austin, Lewman L & Mory B. Kraywood CH & Relining Company 102-141 155 450 - 112:103.0784 Austin, Lewman L & Mory B. Schie Pips Line Company 112-453 159 319. 112:103.0784 Austin, Lewman L & Mory B. Schie Pips Line Company 112-453 159 319. 112:103.0784 Austin, Lewman L & Mory B. Schie Pips Line Company 112-443 159 319. 112:103.0785 Baler, Anna & Sarah Arete Schie Pips Line Company 112-134 153 557 112:103.0785 Baler, Anna & Oove Fam Buriau Oli Company, Inc. 054-04 119 112 112:103.0785 Baler, Catue E. Fam Buriau Oli Company, Inc. 054-04 119 112 112:103.0785 Baher, Ana & Abane Auhand Oli & Relining Company, Inc. 054-04 119 114 113:103.0785 Baher, Anat & A One Auhand Oli & Relining Company, Inc. 054-04 119 114 113:103.0785 Baher, Anat & A One Auhand Oli & Relining Company, Inc.		Aud, Jake	Central Pipe Line Company	10-05-42	173	335.
112-113-0784 Austin, Lewman L, & Mary B. Kraywood Oil Company 102-24 157 400-74 122-103-0784 Austin, Lewman L, & Mary B. Arshand Oil & Relining Company 102-24 155 317 122-103-0784 Austin, Lewman L, & Mary B. Schio Copposation 002-75 250 500						
112-1950784 Ausin, Lewman L. & Margi B. Schio Conparty 0807-09 159 319 112-1950784 Ausin, Lewman L. & Mary B. Schio Conparty 11-13-44 175 150 175 112-1950784 Ausin, Lewman L. & Mary B. Schio Conparty 11-13-44 175 175 175 175 175 176	112-193-0784	Austin, Lewman L. & Mary B.	Kingwood Oil Company	02-24-40	151	490 -
112-193 0784 Ausin, Lewman, L. & Mary B. Schio Fipe Line Company 11-13-4 176 150 16 112-193 0785 Baidt, Chuca, K. & Sarah Avrie Schio Fipe Line Company 02-02-78 120 150 160 112-193 0785 Baidt, Chuca, K. & Sarah Avrie Schio Fipe Line Company 02-02-78 120 160 162 160 162 160 162 163 164 161 163 164 163 164 163 165 164 163 164 163 164 163 164 163 164 163 164 163 163 164 163 163 164 163 164 163 164 163 163 164 163						
112:190.0785 Bachnan, Navy C. 112:190.0785 Bachnan, May K. 112:190.0785 Bachnan, Chark E. & Oma 112:190.0785 Bachnan, Chark E. & Nary 112:190.0785 Bachnan, Chark E. & Nary 112:190.0785 Bachnan, Chark E. & Nary 112:190.0785 Bachnan, Chark K. & Mary C. 112:190.0785 Bachnan, Chark K. & Mahary 112:190.0785 Bachnan, Chark K. & Mahary 112:190.0785 Bachnan, Chark K. & Mahary 112:190.0785 Bachnan, C	112-193 0784	Austin, Lewman L. & Mary B.	Sohio Corporation	08-07-40	159	16.
112:193.0785 Baird, Chus, M. & Sarba Année Anthand Cli & Relining Company 102:05:53 105 205. 112:193.0785 Baker, Asciaud E. Farm Bureau Cli Company, Inc. 05:09:49 118:3 567 112:193.0785 Baker, Jast E. Farm Bureau Cli Company, Inc. 05:09:49 118:9 212. 112:193.0785 Bartner, Frank E. & Ona Ashland Cli & Relining Company, 07:01:58 212 133.1 112:193.0785 Bartner, Frank E. & Ona Ashland Cli & Relining Company, 07:01:58 212 130.1 112:193.0785 Bartner, John E. & Mary Ashland Cli & Relining Company, 07:01:58 222 100.1 112:193.0785 Barnes, Ella Ashland Cli & Relining Company, 07:21:50 102 488 112:193.0785 Barnes, Lizzie Ashland Cli & Relining Company, 07:21:50 102 488 112:193.0785 Barnes, Lizzie Ashland Cli & Relining Company, 07:21:50 102 488 112:193.0785 Barnes, Lizzie Ashland Cli & Relining Company, 07:21:50 102 488 112:193.0785 Bartor, Anthy & Matrice, et al Ashland Cli & Relining Company, 01:21:70 241 249 112:193.0786						510 .
112-193-0755 Baker, Anna, widow Ashiand Oli & Reining Company, Inc. 050-94 119 212 112-193-0755 Baker, Jas E. Farm Bureau Oli Company, Inc. 05-10-49 189 214 112-193-0755 Barter, Frank E. & Oma Ashiano Oli & Reining Company 07-01-58 212 100 113 112-193-0755 Barter, Frank E. & Oma Ashiano Oli & Reining Company 07-01-58 212 100 113 112-193-0755 Barter, John E. & Mary Ashiano Oli & Reining Company 07-02-58 212 100 114 112-193-0755 Barnes, Lizzie Ashiano Oli & Reining Company 07-02-58 202 70 112-193-0755 Barnes, Lizzie Ashiano Oli & Reining Company 07-02-22 70 112-193-0758 Balance, Oler & Mary Lozie Ashiano Oli & Reining Company 07-21-50 241 243 71 112-193-0758 Balance, Oler & Mary Lozie Ashiano Oli & Reining Company 06-27-82 284 187 112-193-0758 Balance, Oler & Mary Lozie Ashiano Oli & Reining Company 07-21-50 211 220 511 112-193-0758 Biograt	112-193-0785	Baird, Chus. M. & Sarah Annie	Ashland Oli & Relining Company	12-09-53	199	2484
112:193-0785 Baker, Jos E. Farm Bureau Oil Company, Inc. 09-09-49 189 214 - 112:193-0785 Barter, Frank E. & Oma Asthano Oil & Retining Company 09-09-38 212 103.1 112:193-0785 Barter, John E. & Mary Asthano Oil & Retining Company 09-09-38 212 109.1 112:193-0785 Barter, John E. & Mary Wabash Pipe Line Co. 02-224-41 118.1 136.5 112:193-0785 Barnes, Lizzie Asthano Oil & Retining Company 09-07-32 222 70 - 112:193-0785 Barnes, Lizzie Asthano Oil & Retining Company 07-21.20 241 229 112:193-0785 Barnes, Lizzie Asthano Oil & Retining Company 09-07-62 222 70 - 112:193-0786 Bastance, Clark W. & Mabel L. Asthano Oil & Retining Company 09-07-62 222 70 - 112:193-0786 Boedser, Arbane G. J. & Retining Company 09-07-62 222 70 - 112:193-0786 Boedser, Arbane G. J. & Retining Company 09-07-62 222 70 - 112:193-0786 Boedser, Arbane G. J. & Retining Company 09-15-65 206.156 206.156 206.156<						
112-193-0785 Barber, Frank E. & Oma Ashland Oli & Retining Company 07-01-58 212 133.1 112-193-0785 Barber, John E. & Mary Malabad Oli & Retining Company 09-09-58 212 190 r) 112-193-0785 Barber, John E. & Mary Wabash Pipe Line Co. 0225-41 161 135 s 112-193-0785 Barter, John E. & Mary Ashland Oli & Retining Company 06-05-58 209 554 * 112-193-0785 Barter, John E. & Mary Ashland Oli & Retining Company 06-07-82 222 70 + 112-193-0785 Barter, Carl W. & Malabel L Ashland Oli & Retining Company 06-07-82 222 70 + 112-193-0785 Barter, Carl W. & Malabel L Ashland Oli & Retining Company 06-07-82 222 70 + 112-193-0785 Batance, Ciler & Albary Louise Ashland Oli & Retining Company 06-12-55 206 154 : 112-193-0785 Batance, Ciler & Bertha Ashland Oli & Retining Company 06-12-65 206 is 154 : 112-193-0786 Bilgerstaft, Vianua R. Holi Compton Cr. Oli Prot, Cc. 07-04-40 159 is 561 : 112-193-0786 Biladodor, Peter & Bertha	112-193-0785	Baker, Glaud E.	Farm Bureau Oil Company, Inc.	05-09-49	189	212 4
112:193-0785 Barbre, John E, & May Abriand Gil & Reifning Company 09-09-58 212 190 1) 112:183-0785 Barbre, John E, & May Abriand Gil & Reifning Company 02-09-58 212 190 1) 112:183-0785 Barbre, John E, & May Astiand Gil & Reifning Company 07-21-50 192 498 - 112:183-0785 Barnes, Lizzie Astiand Oil & Reifning Company 07-21-50 192 498 - 112:183-0785 Batter, Andres, et al Astiand Oil & Reifning Company 01-21-70 241 249 ** 112:183-0785 Batter, Archie & Dolle A Astiand Oil & Reifning Company 01-21-70 241 249 ** 112:183-0785 Batter, Archie & Dolle A Astiand Oil & Reifning Company 01-21-70 241 249 ** 112:183-0786 Becker, Archie & Dolle A Astiand Oil & Reifning Company 01-21-61 220 311. 112:183-0786 Bigerstail, Nime B Astiand Cil & Reifning Company 01-21-61 220 311. 112:183-0786 Bigerstail, Nime B Astiand Oil & Reifning Company 07-24-40 159 561 ** 112:183-0786 Bohtelse, Minne B Astiand Oil &	• • • • • • • • • • • • • • • • • • • •			05-10-49		
112-193-0785 Barbre, John E & Mary Ashtand Oil & Retining Company 06:30-58 209 554 - 112-193-0785 Barnes, Ella Ashtand Oil & Retining Company 06:30-58 209 554 - 112-193-0785 Barnes, Ella Ashtand Oil & Retining Company 07:21-50 192 498 - 112-193-0785 Barton, Ruby & Maurica, et al Ashtand Oil & Retining Company 06:07-22 222 70 + 112-193-0785 Barton, Ruby & Maurica, et al Ashtand Oil & Retining Company 06:17-70 241 249 -^ 112-193-0785 Barton, Ruby & Maurica, et al Ashtand Oil & Retining Company 06:16:55 205 154: 112-193-0785 Backer, Arhie & Delle A Ashtand Oil & Retining Company 06:16:55 205 154: 112-193-0786 Becker, Arhie & Bertu Ashtand Oil & Retining Company 06:16:65 205 154: 112-193-0786 Blogerstaff, Vianua R. Hai Compton Cr. Oil Proh, Co. 07:04-40 169 561:- 112-193-0786 Boelack, J. L & Noba Ashtand Oil & Retining Company 07:04-63 222 532:- 112-193-0786 Boelack, J. L & Noba R. Hail						
112:193-0785 Barnes, Ella Ashtand Oli & Retining Company, 07-21-50 192 498 112:193-0785 Barton, Ruby & Msurice, et al. Ashtand Oli & Retining Company, 07-21-50 192 498 112:193-0785 Barton, Ruby & Msurice, et al. Ashtand Oli & Retining Company, 01-21-70 241 249 112:193-0785 Batton, Carl W. & Mattel L. Ashtand Oli & Retining Company, 01-21-10 241 249 112:193-0785 Board, Carl W. & Mattel L. Ashtand Oli & Retining Company, 01-21-61 200 555 205 154: 112:193-0786 Becker, Anthe & Dolie A. Ashtand Oli & Retining Company, 01-21-61 200 311: 112:193-0786 Bloetdord, Peter & Bertha Ashtand Oli & Retining Company, 01-22-40 159 581- 112:193-0786 Bloetdord, Peter & Bertha Ashtand Oli & Retining Company, 07-19-51 194 271- 112:193-0786 Boardord, Jetter & Bertha Ashtand Oli & Retining Company, 07-19-51 194 271- 112:193-0786 Boardord, Peter & Bertha Ashtand Oli & Retining Company, 07-19-51 194 222 532- 112:193-0786 Boardo, J. J. & Nota R. Hail Compton Cr. Oli Prot. Co. 09-25-40<			Wabash Pipe Line Co.	02-25-41	181	136 🗸
112-193-0725 Barton, Ruby & Maurice, et al Ashland Oli & Rellining Company 01-21-70 241 249 112-193-0725 Barton, Ruby & Maurice, et al Ashland Oli & Rellining Company 01-21-70 241 249 112-193-0726 Beatarce, Otta & Mary Louise Ashland Oli & Rellining Company 01-21-70 241 249 112-193-0726 Beatarce, Otta & Otta & Rellining Company 01-21-70 241 249 112-193-0726 Beatarce, Tubi & Dollie A Ashland Oli & Rellining Company 06-15-55 205 154: 112-193-0726 Beatarce, Otta & Dollie A Ashland Oli & Rellining Company 01-21-61 220 311. 112-193-0726 Blacktord, Peter & Bentha Ashland Oli & Rellining Company 01-21-61 220 311. 112-193-0726 Blacktord, Peter & Bentha Ashland Oli & Rellining Company 06-23-48 187 141- 112-193-0728 Blacktord, Peter & Bentha Ashland Oli & Rellining Company 07-19-61 194 271- 112-193-0728 Bohlaber, Minnie B. Ashland Oli & Rellining Company 04-04-63 222-84 170 101, 112-193-0728 Bohlaber, Minni						
112-193-0785 Ballance, Gen & Mary Louise Ashland Oil, Inc. 02-05-85 284 187- 187-183-0786 112-193-0786 Beckr, Archie & Dollie A. Ashland Oil & Refining Company 06-15-55 205 154: 112-193-0786 Biogerstall, Vianua Ashland Oil & Refining Company 06-15-55 205 154: 112-193-0786 Biogerstall, Vianua R. Hal Compton Cr. Oil Proh. Co. 07-04-40 159 561:- 112-193-0786 Blackdori, Peter & Bertha Ashland Oil & Refining Company 06-28-43 187 141:- 112-193-0786 Blackdori, Peter & Bertha Ashland Oil & Refining Company 06-28-43 187 141:- 112-193-0786 Bohlaber, Minnle B. Ashland Oil & Refining Company 04-04-63 222 532:- 112-193-0786 Bohlaber, John J. & Jemina Ashland Oil & Refining Company 04-04-63 222 532:- 112-193-0786 Bond, John J. & Jemina Ashland Oil & Refining Company 04-04-63 222 532:- 112-193-0786 Bond, John J. & Jemina Ashland Oil & Refining Company 03-28-41 162			Ashland Oil & Retining Company	05-07-62	222	70 +
112:193-0786 Beard, Carl W. & Mabel L. Astland Oil & Relining Company 06:15:55 205 134: 112:193-0786 Becker, Archie & Dollie A. Astland Oil & Relining Company 01:21:61 220 311. 112:193-0786 Bigerstall, Viana R. Hai Compton Cr. Oil Prot. Co. 07:04-00 169 561:- 112:103-0786 Blackford, Peter & Bertha Astland Oil & Relining Company 06:28-48 187 141- 112:103-0786 Blackford, Peter & Bertha Astland Oil & Relining Company 07:19-51 194 271- 112:103-0786 Bohtepack, Minnie B. Ashland Oil & Relining Company 07:49-63 222 632: 112:103-0786 Bohtepack, Minnie B. Ashland Oil & Relining Company 07:46-63 222 632: 112:103-0786 Bond, John J. & Jemina Wabash Pipe Line Co. 09:25-40 170 101, 112:19:0786 Bond, John J. & Jemina Astland Oil & Relining Company 03:29-41 182 456 - 112:19:30786 Bond, John J. & Jemina Astland Oil & Relining Company 03:29-41 182 456 - </th <th></th> <th></th> <th></th> <th></th> <th></th> <th></th>						
112-193-0788 Biggerstaff, Vianna R. Hai Compton Cr. Di Prch. Co. 07-04-00 159 561 ** 112-193-0788 Biackdord, Peter & Bertha Ashland Oil & Refining Company 06-28-48 187 141 * 112-193-0786 Biackdord, Peter & Bertha Ashland Oil & Refining Company 07-04-40 159 561 ** 112-193-0786 Biackdord, Peter & Bertha Ashland Oil & Refining Company 07-04-40 159 511 ** 112-193-0786 Bohleber, Minnie B. Ashland Oil & Refining Company 07-04-40 159 521 ** 112-193-0786 Bohleber, Minnie B. Ashland Oil & Refining Company 07-04-40 100 222 532 ** 112-193-0786 Bond, John J, & Jemina Wabash Pipe Line Co. 09-25-40 170 101 /* 112-193-0786 Bond, John J, & Jemina Ashland Oil & Refining Company 03-29-41 182 465 ** 112-193-0786 Bond, John J, & Jemina Ashland Oil & Refining Company 03-29-41 182 465 **	112-193-0788	Beard, Carl W. & Mabel L	Ashland Oil & Relining Company	06-15-55	206	154 :
112-193-0786 Blackford, Peter & Bertha Ashland Oil & Retining Company 06-28-48 187 141 - 112-193-0786 Blackford, Peter & Bertha Ashland Oil & Retining Company 07-19-51 194 271 - 112-193-0786 Bohlebar, Minnie B. Ashland Oil & Retining Company 04-04-63 222 532 - 112-193-0786 Bohlebar, Minnie B. Ashland Oil & Retining Company 04-04-63 222 532 - 112-193-0786 Bond, John J. & Jemina R. Hail Compton Cr. Oil Perch. Co. 09-25-40 170 101 / 112-193-0786 Bond, John J. & Jemina R. Hail Compton Cr. Oil Perch. Co. 09-25-40 170 101 / 112-193-0786 Bond, John J. & Jemina Ashland Oil & Retining Company 03-29-41 181 126 112-193-0786 Bond, John J. & Jemina Ashland Oil & Retining Company 03-29-41 182 486 - 112-193-0786 Bond, John J. & Jemina Ashland Oil & Retining Company 03-29-41 182 486 -						
112-183-0786 Bolteber, Minnie B. Ashland OB & Refining Company 04-04-63 222 532+ 112-193-0786 Bolerjack, J. L. & Nola R. Hai Compton Cr. OB Prch. Co. 09-25-40 170 101, 112-193-0786 Bond, John J. & Jemina Wabssh Pipe Line Co. 09-25-40 170 101, 112-193-0786 Bond, John J. & Jemina Wabssh Pipe Line Co. 02-18-11 181 125 112-193-0786 Bond, John J. & Jemina Ashland OB & Refining Company 03-23-41 162 455 - 112-193-0786 Bond, John J. & Jemina Ashland OB & Refining Company 03-23-41 162 455 -	112-193-0786	Blackford, Peter & Bertha	Ashland Oil & Retining Company			
112-103-0788 Boterjack, J. L. & Nola R. Hall Compton Cr. Ot Prch. Co. 09-25-40 170 101 / 101 / 112-103-0785 112-103-0785 Bond, John J. & Jemina Wabash Pipe Line Co. 02-18-41 181 126 112-103-0785 Bond, John J. & Jemina Ashland QU & Refining Company 03-28-41 182 466 -			Ashiand Oil & Refining Company Ashiand Oil & Refining Company			
112-193-0786 Bond, John J. & Jemina Ashland Qi & Refining Company 03-29-41 192 456	112-193-0788	Bolerjack, J. L. & Nola	R. Hal Compton Cr. Oil Ptch. Co.			
			· · · · · · · · · · · · · · · · · · ·			
	÷ .				•	
				•		
· ·	}				-	
						•
	l.					
	1					
			•	'n		
· ·	1			•		

· ·

• •

. .

.

•

					1		
					•		
30				Page 2	•		:
· .	Exhibit A			·••·			
	Asements)						
White County,	Illinois Gathering System		. '			-	
The following instruments apply to	o properties located in White Cou	nty, Rinois.			• •		
	VOL	347 ani)	88				•
ntand NoGranton(a)	Grantee	instr,	Bk./	Pg./	[·		
93-0788 Bond, John J. & Jemina 🕺 🗛	Ishland Oil & Relining Company	<u>Date</u> 10-25-45	Y.el. 160	200.1 153 -	· ·		
	Ashland Oll & Retining Company	08-17-41	164	135 -			
	Netna Oli Company, Inc. Nabash Pige Line Co.	05-18-43 03-27-41	162	111 -	ŀ		
93-0786 Boultinghouse, T. E. & Vermillion A	Ashland Qil & Retining Company	11-06-40	159	169,			
	Ashland Oil & Refining Company Ashland Oil & Refining Company	11-29-45 11-29-45	180 180	253 - 154 **	1		
93 0789 Coke, Thomas & Patsy A	Ashland Oit, Inc.	00.01-93	341	194 · 148 ·	1		
	Ashland Oil, Inc. Ashland Oil, Inc.	05-27-93	341	145 -	l		
93-0795 Karch, John W, Atty-In-Fact /	kshland Oil, Inc.	03-15-93 11-02-90	318	243 -			
for H. J. Karch 93-0801 Hucker, David & Teresa /	Ashland Oil, Inc.	06-22-93	342	74			
90-0802 Ramsey, James & Flora /	Ashland Dit, Inc.	01-27-93	337	267 🜱			
	Ashland Oil, inc. Ashland Oil & Relining Company	04-18-90 07-18-42	315 168	311 ~ 604 —			
93 0767 Bray, Farvile & Raymond /	Asistand Oil & Ruining Company	00 26 58	212	145 -			
	Ashland Oil & Relining Company Ashland Oil & Relining Company	07-14-59 11-24-52	216 197	101-1 441			
93-9767 Brockett, Janie Belle N	Kingwood Oil Company	11-18-41	185	318 -			
	Wabash Pipe Line Co.	02-26-41	181	138 ~	1 .		
	Ashland Oil & Relining Company Ashland Oil & Relining Company	12-03-41 02-10-58	167 209	22 ~ 457,	1		
93-0787 Brown, Ona, widow /	Ashland Oil & Retining Company	06-28-58	212	145 -			
	Ashland Oil, Inc. Wabash Pipe Line Co.	09-25-79 02-25-41	271 181	\$1 135	1		
93-0787 Bryant, Charles A. & Auth V.	Ashland Oil & Refining Company	07-02-58	212	137 -	1 1		
	Sohio Corporation Kingwood Oli Company	07-30-40 02-24-40	150 151	14' 495	•		
93-0788 Calvin, Gillison P. & Cecil, et al	Ashland Oil & Relining Company	11-15-40	159	187	.		
	Wabash Pipe Line Co. Ashland Oil & Relining Company	02-19-41 10-12-54	161 203	129 _{2.} 114-2			
93-0788 Callin, Otto & Stella /	Ashland Oil & Relining Company	09-23-68	237	522	ļ.		
	Sohio Corporation Sohio Corporation	01-01-41 07-29-40	161 159	99 - 12-7	1		
93-0789 Charles, G. V. & Etta	Ashland QJ & Relining Company	03-17-44	176	123 -		•	
	Frontier Transportation Corp. Ashiand Oil & Relining Company	04+18-50 07-12-48	192 197	151 _ 165	2		•
93-0789 Cleveland, Averil & Mary Etta I	Kingwood Oil Company	01-04-43	178	65 ~			
193-0789 Cieveland, L. G. & Dorothy / 193-0789 Cieveland, Minnie /	Ashland Oil & Relining Company Ashland Oil & Relining Company	11-05-44 05-29-58	178 212	523 229	1 N 1		
	Ashland Oil & Relining Company	05-10-43	173	275-			
					Ιġ		
		.,	•				
					Î Î		
					Ĭ.		
•					14 14		
3					1		
					and the second second		
				•			
					- T		
		•_					

·

.

•

•			·····		
ACH 030					Page 3
		Cohibit A			
	-	(EASEMENTS)			
	White Count	ty, Illinois Gathering System			
	The following instruments apply	y to properties located in White Co	unty, Illinois.		
			val 347	3189	J
Ashland ESe No	6	C	instr.	Bk./	Pg./
<u>F89 No.</u> 112-193-0789	Grantor(s) Clow, John A. & Tavia D.	Grantes Kingurod CS Company	Date	<u>Vol.</u>	Doc. 4
112 193 0789	Cox, W. E. & Elizabeth	Kingwood Oli Company Ashland Oli & Refining Company	05-29-41 03-04-41	163	56.
112-193-0789	Cutchin, Neal & Lona	Ashiand Oil & Refining Company		162 203	465 275
112-193-0790	Dabney, J. M. & Anna	Sohio Corporation	07-29-40	159	2/3
112-193-0790	Dabney, Joe M.	Ashland Oil & Refining Company		165	23
112-193-0790	Daly, T. H., Trustee, et al	R. Hal Compton Cr. Ol Prch. Co.		169	573
112-193-0790	Booth, Walter S., Estate	Wabash Pipe Line Co.	06-13-41	164	34
112-193-0790	Dame, B. B. & Dora	Ashtand Oil & Relining Company	03-08-54	199	32
112-193-0790	Daniels, H. O.	Ashiand Oil & Refining Company	06-25-48	187	14
112-193-0790	dearing, Fred & Ella	R. Hal Compton Cr. Oil Prch. Co.	. 07-02-40	169	55
112-193-0790	Doemer, C. F. & Ada A	Kingwood Oil Company	05-31-41	163	57
112-193-0790	Doen, Joe & Laura	Ashland Oil & Relining Company		212	14
112-193-0790	Draper, Dana, widower	Ashland Oil & Relining Company		216	10
112-193-0790	Draper, Jr., H.G. & Mary A., et al.			216	10
112-193-0790	Driggers, A. M. Duras, J. E. J. T. J. et al.	Ashland OF & Relining Company		194	5
112-193-0790	Ourn, J. F. & T. J., et al Edwards, William 5	R. Hal Compton Cr. Oil Pron. Co. Watharth Ring Line Co.		169	56
112-193-0791	Edwards, William F. Elliott, Elizabeth & Georgia	Wabash Pipe Line Co. Ashiond Oli & Reficion Company	02-13-41	181	12
112-193-0791	Endicoli, Cyril C. & Madge, et al	Ashland Q8 & Relining Company Ashland Q8 & Relining Company		160	2
112-193-0791	Envin, Annabel & H. G.	Ashland Oil & Refining Company Sobia Composition		215	10) 201
112 193 0791	Farris, Herschel L. & Berniece	Sohio Corporation Ashland Oit & Relining Company	09-25-40 06-17-41	159 199	22 52
112-193-0791	Fechler, Henry & Maude	Ashland Oil & Relining Company		199	52 46
112-193-0791	Fechtig, Brian & Barbara	Ashland Qil, Inc.	10-02-46	182 271	46 8
112-193-0791	Fields, Edmund R. & Sertha	Ashland Oil & Relining Company		216	с 9
112-193-0791	Finney, W, M.	Ashland Oil & Relining Company		215	ð 2
112-193-0791	Fitzgerald, Lucille	Ashland Oil & Relining Company		160	
112 193 0791	Flotz, Emle	Ashland Oil & Relining Company	12-18-53	199	25
112-193-0791	Ford, Chas. & L. R.	Ashiand Qi & Relining Company	01-12-43	170	15
112-193-0791	Ford, H. C.	Ashtand Oil & Refining Company		170	15
112-193-0791	Four Stoty Reality, Inc., et al	Ashland Oil & Relining Company	07-14-59	215	9
112-193-0791	Four Sixty Really, Inc., et al	Ashland Oil, Inc.	09-13-79	271	8
112-193-0791	Frymire, Marian & Mary E.	Ashland Oil & Relining Company	10-15-48	182	49
112 193 0791	Fechug, H. Wayne & Elizabeth A.	Ashland Oil, Inc.	04-19-85	284	70
112-193-0791	Fechlig, H. Wayne & Elizabeth A.	Ashland Qil, Inc.	04-19-85	64	49
112 193 0792	Gamer, Charles C. & Vella	Ashland Oil & Refining Company		209	54
112-193-0792	Gamer, Henry J. & Stella M.	Wabosh Pipe Line Co.	03-05-41	161	14
112-193-0792	Gamer, Henry	Ashland Oil & Relining Company		169	58
112-193-0792	Gamer, Henry & Stella M.	Kingwood Oil Company	01-04-43	176	6
112-193-0792	Garrison, Alice & Wilson	Ashiand Oil & Relining Company		180	25
112-193-0792	General American Life ins.	Kingwood Di Company	09-17-41	164	7:
114" INC 1/1 INC	Gidorumo, C. F. & Europe	Ashland Oil & Relining Company	01-13-61	220	

.

ļ .

. .

·· · -· · · ··

.

.. . ..







.







<text><section-header><text><section-header></section-header></text></section-header></text>			· · · · · · · · · · · · · · · · · · ·			• •	
Andrew Filt Exercise Bissing Discretise Andrew Filt Discretise Discretise Discretise			•				1 :
<section-header><section-header><section-header><section-header><section-header></section-header></section-header></section-header></section-header></section-header>	NO1-030	-		. '		Page 4	
<section-header><section-header><section-header><section-header><section-header></section-header></section-header></section-header></section-header></section-header>							
Junitical Status Junitical Status Junitical Status 12193072 Tomp, W.N. C. S. Daly M. Tompool Company Octavity 12244-1188 Top Status 12193072 Tomp, W.N. C. S. Daly M. Tompool Company Octavity 12244-1188 Top Status 12193072 Tomp, W.N. C. S. Daly M. Tompool Company Octavity 12244-1188 Top Status 12193072 Tomp, W.N. C. S. Daly M. Top Status Company Octavity 12244-1188 Top St							
Name Number Numer Numer Numer			•		•	• •	· ·
Ashland File No. Text No. 102 (a) 12:1030702 Constraints/ Boundy, Win, C. & Dasy M. Gray, Burlis & Allen, et al. Gray, Burlis & Allen, et al. Gray, Burlis & Frances Gray, W. N., C. Mustes, et al. Gray, Burlis & Frances Gray, W. N., Charash, et al. (A) 14:1030702 Constraints/ (a) 16:1030702 Desc. 10:10 (a) 16:1030702 Burlis & Gray, Burlis & Allen, et al. (A) 14:1030702 Burlis & Gray, Burlis & Allen, et al. (A) 14:1030702 Burlis & Gray, Burlis & States (a) 16:10 (a) 16:1030702 Burlis & Gray, Burli							
Ashland Instr. Bastr.		The following instruments epply					
112-103-0702 Govedy, Wm, C, & Dusty, M. Kingwood, Oli Company, Distance, H, M. Kingwood, Oli Company, Distance, Di					-	Pg./	
112:163-0702 Gray, W.W., Truste, et al. Websch Pipe Line Company 122:21-11 115:16 112:163-0702 Gray, Eran & Frances Schlo Pipe Line Company 09:22-11 115:16 115:16 112:163-0702 Gray, Fran & Frances Schlo Pipe Line Company 09:22-11 115:16 116:16 116:16 116:16 116:16 116:16 116:16 116:16 116:16 116:							
112:13:0702 Gray, Fark & Fances Schö Pie Lire Company 06:26:40 159 112:13:0702 Green, M. C. Kingwood Oil Company 06:22:41 153 66:11 112:13:0702 Green, Laura L. Kingwood Oil Company 06:22:41 153 66:11 112:13:0702 Green, Laura L. Kingwood Oil Company 06:31:43 153 56:0 112:13:0702 Green, Laura L. Kingwood Oil Company 06:31:33 190 131 112:13:0702 Gwalney, J. T. & Helen Ashtand Oil, Inc. 10:16:70 270 53: 112:13:0702 Gwalney, J. T. & Helen Ashtand Oil, Inc. 10:16:70 271 75 112:13:0702 Gwalney, J. T. & Helen Ashtand Oil, Inc. 12:03:26 63 330 112:13:0703 Helia, Brenda A. & Glavard E. Ashtand Oil, Inc. 12:03:26 63 330 112:13:0703 Helia, Elicon Fam Bureau Oil Company, Inc. 06:24:41 180 218 112:13:0703 Helia, Elicon Fam Bureau Oil Company, Inc. 06:24:41 189 225 112:13:0703 Helia, Elicon Fam Bureau Oil							1
112:15:0792 Green, M. C. Worksoft Oli Company 02:2741 103 561 112:15:0792 Green, Laura L. Worksoft Oli Company 02:3741 103 561 112:15:0792 Green, Laura L. Kingwood Oli Company 02:3741 103 561 112:15:0792 Green, Laura L. Ashland Oli, Inc. 10:16:79 270 636 112:15:0792 Gwaliney, J. T. & Helen Ashland Oli, Inc. 10:16:79 271 91 112:15:0792 Gwaliney, J. T. & Helen Ashland Oli, Inc. 10:16:79 271 91 112:15:0792 Gwaliney, J. T. & Helen Ashland Oli, Inc. 10:16:79 271 75 112:15:0793 Hala, Centa A. & Glenard E. Ashland Oli, Inc. 12:03:46 300 112:15:0793 Hala, J. Deeph Gie A. Ella Kingwood Oli Company, Inc. 06:26:41 10:8 21:9 112:15:0793 Hards, Joseph Gie A. Ella Fam Bursau Oli Company, Inc. 06:26:41 199 225 112:15:0793 Hards, More B. & O'fl C. et alla Fam Bursau Oli Company, Inc. 06:26:41 199 225 112:15:0793 Hala, K.			Ashiand Oil & Relining Company		208	159	
112-113-0792 Green, W. I. Wabash Pipe Line Co., 02-21-41 181 301 112-113-0792 Green, Laura L. Ashtand Oil & Refining Company 653-14-41 183 569 112-113-0792 Green, Laura L. Ashtand Oil & Refining Company 653-14-41 183 569 112-113-0792 Green, Laura L. Ashtand Oil & Refining Company 653-14-11 183 569 112-113-0792 Green, Laura L. Ashtand Oil, Inc. 10-16-76 270 634 112-113-0792 Green, Laura L. Ashtand Oil, Inc. 10-16-76 271 91 112-113-0793 Hells, Brends A. & Glerard E. Ashtand Oil, Inc. 12-03-84 63 330 112-113-0793 Hells, D. P. & Ella Khind Oil, Roc. 12-03-441 183 569 112-113-0793 Hellam, Loresto E. & None Fam Bureau Oil Company, Inc. 62-26-41 189 225 112-113-0793 Hellam, Loresto E. & Achtand Oil, Roc. 12-03-61 189 277 573 112-113-0793 Hellam, Loresto E. & Achtand Oil, Roc. 12-03-61 189 275 112-113-0793 Helake							ľ
112-113-0702 Greer, Laura L. Kingwood Oli Company 66-31-43 163 569 112-113-0702 Gwatney, Evareti H. & Oma H. Ashtand Oli, Inc. 10-18-79 270 534 112-113-0702 Gwatney, J. T. & Helen Ashtand Oli, Inc. 10-18-79 271 51 112-113-0702 Gwatney, J. T. & Helen Ashtand Oli, Inc. 10-16-70 271 51 112-113-0702 Gwatney, J. T. & Helen Ashtand Oli, Inc. 12-03-84 63 330 112-113-0703 Hale, Brends A. & Glenard E. Ashtand Oli, Inc. 12-03-84 63 330 112-113-0703 Hale, D. Pretto, E. & Nota Kingwood Oli Company 06-25-64 180 215 112-113-0703 Halk, D. Pretto, E. & Nota Ashtand Oli & Reithing Company 07-21-59 216 99 112-113-0703 Hanks, Scoph Glen & Ela Farm Bureau Oli Company, Inc. 04-28-49 189 225 112-113-0703 Hanks, Octaph Kine, Bank M. Halloni R. (et al. Farm Bureau Oli Company, Inc. 04-28-49 189 225 112-113-0703 Hanks, Octaph Glen & Ela Farm Bureau Oli Company, Inc. 04-28-49 18							
112-193-0792 Gwatney, J. T. & Helen Ashard Oi, Inc. 10-18-79 270 531 112-193-0792 Gwatney, J. T. & Helen Ashard Oi, Inc. 10-18-79 270 531 112-193-0792 Gwatney, J. T. & Helen Ashard Oi, Inc. 10-18-79 270 531 112-193-0792 Gwatney, J. T. & Helen Ashard Oi, Inc. 10-18-79 271 91 112-193-0792 Gwatney, J. T. & Helen Ashard Oi, Inc. 12-03-84 63 330 112-193-0793 Haio, Enrota A. & Grenard E. Ashard Oil, Inc. 12-03-94 63 330 112-193-0794 Haio, Dereto E. Mora Ashard Oil, Inc. 12-03-84 63 330 112-193-0793 Harks, Joseph Glen & Ella Kingwood Oil Company, Inc. 64-28-49 189 219 112-193-0793 Harks, Cora B. & Cyrll C., et al Farm Bureau Oil Company, Inc. 64-28-49 189 217 112-193-0793 Heatoer, G. R. & Bernell Ashard Oil & Rotining Company 07-04-04 169 573 112-193-0793 Heatoer, M. Ruba, Adow Ashard Oil & Rotining Company 07-04-04 169 574 <							
112:193.0732 Gwatarey, J. T. & Helan Ashtard Oi, Inc. 10-16-73 270 634 112:193.0732 Gwatarey, J. T. & Helan Ashtard Oi, Inc. 10-16-73 271 91 112:193.0732 Gwatarey, J. T. & Helan Ashtard Oi, Inc. 10-16-73 271 91 112:193.0732 Gwatarey, J. T. & Helan Ashtard Oi, Inc. 12-03-34 63 330 112:193.0733 Hale, Brends A. & Gloravit E. Ashtard Oi, Inc. 12-03-34 63 330 112:193.0735 Halan, Durento E. & Non Ashtard Oil & Rotiling Company, Unc. 64-28-49 189 215 112:193.0735 Harks, Cord B. & Cyrl C., et al Farm Bureau Oil Company, Inc. 64-28-49 189 217 112:193.0735 Harks, Cord B. & Cyrl C., et al Farm Bureau Oil Company, Inc. 64-28-49 189 217 112:193.0735 Harks, Cord B. & Cyrl C., et al Farm Bureau Oil Company, Inc. 64-28-49 189 217 112:193.0735 Harks, Cord B. & Cyrl C., et al Farm Bureau Oil Company, Inc. 64-28-49 189 217 112:193.0735 Harks, Cord Mary R. Hal Compton Cr. Oil Prch. Ca. 0						131	
112-193-0732 Gualandy, J. T. & Helen Ashland Oli, Inc. 10-15-76 271 91 112-193-0732 Gualandy, J. T. & Helen Ashland Oli, Inc. 10-16-76 271 91 112-193-0732 Gualandy, J. T. & Helen Ashland Oli, Inc. 12-03-84 63 330 112-193-0735 Hale, Brends A. & Glenard E. Ashland Oli, Inc. 12-03-84 263 597 112-193-0736 Hale, D. P. & Ella Kingwood Oli Company, Inc. 62-26-41 153 519 112-193-0737 Halks, Joseph Glen & Ella Kingwood Oli Company, Inc. 62-26-49 159 225 112-193-0738 Harks, Joseph Glen & Ella Farm Bureau Oli Company, Inc. 64-28-49 159 225 112-193-0735 Harks, Coral B. & Cyll C., et all R. Hai Compton C. Oli Prch. Co. 07-10-40 169 568 112-193-0735 Heady, C. & Bernell R. Hai Compton C. Oli Prch. Co. 07-10-40 169 562 112-193-0735 Heady, M. Kai, widow Ashland Oli & Reining Company 06-19-61 200 312 112-193-0735 Heady, Heals, K. Coral B. & Cyll C., et all R. Hai Compton C. Oli Prch. Co. <							
112-153-0772 Gwahney, J., T. & Helen Ashland Oli, Inc. 10-18-76 221 75 112-153-0750 Hale, Brends A. & Glavard E. Ashland Oli, Inc. 12-03-84 63 330 112-153-0750 Hale, D. P. & Ella Kingwood Oli Company. 05-26-41 153 519 112-153-0750 Halan, Lorenzo E. & Nora Ashland Oli, Inc. 12-03-94 265 597 112-153-0750 Halan, Sceph Glen A. Ella Kingwood Oli Company. Inc. 06-22-49 159 219 112-153-0753 Harks, Joceph Glen A. Ella Farm Bureau Oli Company. Inc. 04-29-49 159 219 112-153-0753 Harks, Cora B. & Oyril C., et all R. Hal Compton Cr. Oli Prich. Co. 07-10-40 169 573 112-153-0753 Hacher, O. R. & Bernell Ashland Oli & Refining Company. 01-30-53 157 541 112-153-0753 Hacher, O. R. & Bernell Ashland Oli & Refining Company. 07-01-58 212 134 112-153-0753 Hacher, O. R. & Bernell Ashland Oli & Refining Company. 07-01-58 212 134 112-153-0754 Henderson, Ruh P. & Finday C. Ashland Oli & Refining Company. 07-21-58 210 131 </td <td></td> <td></td> <td></td> <td></td> <td></td> <td></td> <td></td>							
112:130:0735 Hole, Brenda A. & Glenard E. Ashland Oli, Inc. 12:030-074 12:030-074 203:64 263:567 112:190:0735 Hole, D. P. & Ella Kingwood Oli Company, US-256-11 153:519 519 112:190:0735 Hallam, Lorenzo E. & Nora Ashland Oli & Railing Company, US-256-14 153:519 519 112:190:0735 Hanks, Joseph Glen & Ella Farm Bureau Oli Company, Inc. 06:25-49 169:219 112:190:0735 Hanks, Joseph Glen & Ella Farm Bureau Oli Company, Inc. 06:25-49 169:219 112:190:0735 Hanks, Joseph Glen & Ella Ashland Oli & Reining Company, US-05-33 157:54 112:190:0735 Hanks, May Ashland Oli & Reining Company, US-05-33 157:54 112:190:0735 Henderson, Ruth P, & Findlay C. Ashland Oli & Reining Company, US-05-33 157:54 112:190:0735 Henderson, Ruth P, & Findlay C. Ashland Oli & Reining Company, US-05-33 157:54 112:190:0735 Henderson, Ruth P, & Findlay C. Ashland Oli & Reining Company, US-05-34 169:568 112:190:0735 Henderson, Nuth E, of al Widn'th Fine I ber Ga. 07:10-43 109:573 112:193:0736 Henderson, R. Hal Compton C. Oli C		Gważney, J. T. & Helen				-	
112:1930783 Halls, D. P. & Ella Kingwood Oli Company, M. 0526-41 163 519 112:1930783 Hanks, Lorenzo E & Nora Ashtand Oli & Reishing Company, M. 0525-40 163 99 112:1930783 Hanks, Joseph Gen & Ella Farm Bureau Oli Company, Inc. 0625-40 189 219 112:1930783 Hanks, Core B, & Cyn C, et al Farm Bureau Oli Company, Inc. 06-29-49 189 217 112:1930783 Hanks, Core B, & Synth R. Hal Compton Cr, Oli Prch, Co. 07-10-40 169 573 112:1930783 Halther, C. & Blandin R. R. Hal Compton Cr, Oli Prch, Co. 07-03-40 169 568 112:1930783 Henderson, Ruth P. & Findlay C. Asthand Oli & Reiking Company 09-91-91 202 312 112:1930793 Henderson, Ruth P. & Findlay C. Asthand Oli & Reiking Company 07-10-40 169 568 112:1930793 Henderson, Ruth P. & Findlay C. Asthand Oli & Reiking Company 07-10-41 169 568 112:1930793 Hell, Wan, U. & Elon Iteme Asthand Oli & Reiking Company 07-10-40 169 567 112:1930794 Hell, Wan, C. & Elonata <							1
112:1930-753 Hallan, Lorenzo E, & Nora Ashano Oil & Raiting Company 07:21:59 216 99 112:1930-753 Hanks, Core B, & Oyl C, et al Farm Burcaso Oil Company, Inc. 04:28:49 189 219 112:1930-753 Hanks, Core B, & Oyl C, et al Farm Burcaso Oil Company, Inc. 04:28:49 189 217 112:1930-753 Hatrix, Core B, & Demeil Ashano Oil & Rothing Company, Inc. 04:28:49 189 217 112:1930-753 Hatrix, Core B, & Bernell Ashano Oil & Rothing Company 01:30:53 197 541 112:1930-753 Henderson, Ruth P, & Findlay C. Ashano Oil & Rothing Company 01:30:53 197 541 112:1930-753 Henderson, Ruth P, & Findlay C. Ashano Oil & Rothing Company 09:19:61 220 312 112:1930-753 Henderson, Murdus H, et al Kingwood Oil Company 07:01:56 212 34 112:1930-753 Henderson, Murdus H, et al Kingwood Oil Company 07:01:56 212 34 112:1930-754 Hill, Munc A, Estata Kingwood Oil Company 07:01:58 212 34 112:1930-754 Hill, Uno A, Ashano Oil & Rothing				-			
112:183.0783 Hanks, Ellison Farm Bureau Oil Company, Inc. 04:25:49 189 219 112:183.0783 Hanks, Joceph Glen & Ella Farm Bureau Oil Company, Inc. 04:25:49 189 219 112:183.0783 Hanks, Joceph Glen & Ella Farm Bureau Oil Company, Inc. 04:25:49 189 225 112:183.0783 Hanks, Cora B, & Cyrll C, et al Farm Bureau Oil Company, Inc. 04:25:49 189 225 112:183.0783 Hanks, Cora B, & Cyrll C, et al Farm Bureau Oil Company, Inc. 04:25:49 189 225 112:183.0783 Heatrin, Meta, widow Ashiand Oil & Refning Company 07:03:64 169 568 112:183.0783 Heatrin, Meta, widow Ashiand Oil & Refning Company 07:01:80 212 134 112:193.0703 Hell, Win, C, & Estata R. Hail Compton C, Oil Prot. Co. 07:04:40 169 567 112:193.0783 Hillyard, V, C, & Estata Kingwood O8 Company 05:25:41 163 618 112:193.0784 Holms, Rubot J, & Peard Ashiand Oil, Inc. 11:24:82 276 706 112:193.0784 Holms, R. M. Alaggaet C, Ashiand Oil & Relining Company<					-		
112:1930/783 Harks, Joceph Glen & Ella Farm Bureau Oil Company, Inc. 04:28-49 189 225 112:1930/783 Harks, Con B. & Cyrll C., et al. Farm Bureau Oil Company, Inc. 04:28-49 189 217 112:1930/783 Harks, Con B. & Cyrll C., et al. Farm Bureau Oil Company, Inc. 04:28-49 189 217 112:1930/783 Hatcher, O. R. & Bernell Ashland Oil & Rolining Company, Oil-05:3 187 541 112:1930/783 Henderson, Ruth P. & Findlay C. Ashland Oil & Relining Company, O8:19-61 220 312 112:1930/783 Henderson, Ruth P. & Findlay C. Ashland Oil & Relining Company, O6:28-41 161 179 112:1930/783 Helle, Castout U. & Elden terre Ashland Oil & Relining Company, O6:28-41 163 688 112:1930/783 Hillyard, V. C. & Levoro R. Hal Compton C. Oil Prch. Co. 07:04-40 169 567 112:1930/784 Holks, Urban A. Ashland Oil, Inc. 11:24:82 278 708 112:1930/794 Holimag, Urban A. Ashland Oil & Relining Company 07:22:68 237 286 112:1930/794 Holimag, Gaorge & Peant Farm Bureau Oil Congany 07:24:24							· ·
112:193-0783 Harrawood, Mary R. Hal Compton CY, Oliver, Co. 07:10-40 669 573 112:193-0783 Hatcher, O. R. & Bernell Ashland Cil & Refining Company 01-30-53 197 541 112:193-0793 Henderson, Ruth P. & Findlay C. Ashland Cil & Refining Company 08-19-61 220 312 112:193-0793 Henderson, Ruth P. & Findlay C. Ashland Cil & Refining Company 08-19-61 220 312 112:193-0793 Henderson, Ruth P. & Findlay C. Ashland Cil & Refining Company 08-19-61 220 312 112:193-0793 Henderson, Ruth P. & Findlay C. Ashland Cil & Refining Company 06:21-41 101 179 112:193-0793 Hill, Win, C. & Estella Kingwood OB Company 06:22-441 163 618 112:193-0794 Holinso, Urban A. Ashland Cil, Inc. 11:24-62 276 708 112:193-0794 Holmso, Urban A. Ashland Oil & Refining Company, Inc. 07:22-68 237 266 112:193-0794 Hoinso, Urban A. Ashland Oil & Refining Company, Inc. 07:22-68 237 266 112:193-0794 Hoin, F. M. Marguest C. Ashland Oil &							•
112-193-0793 Hatcher, O. R. & Bernell Ashland Oli & Refining Company 01:30-33 107 541 112-193-0793 Heady, E. C. & Bladys Mae R. Hall Compton Cr. Oli Prch. Co., 07:03:40 169 568 112-193-0793 Hendlerson, Ruth P. S. Findlay C. Ashland Oli & Refining Company 07:01:58 212 134 112-193-0793 Hentein, Meta, widow Ashland Oli & Refining Company 07:01:58 212 134 112-193-0793 Hill, Win, C. & Estella Ashland Oli & Refining Company 07:01:41 101 179 112-193-0793 Hill, Win, C. & Estella Kingwood Oli Company 06:25:44 163 618 112-193-0793 Hill, Win, C. & Estella Kingwood Oli Company 07:04:40 169 567 112-193-0794 Holmes, Urbon A. Ashland Oli Inc. 11:24:82 276 708 112-193-0794 Holmes, Urbon A. Ashland Oli & Relining Company 07:22:68 237 256 112-193-0794 Holkapple, George & Pearl Ashland Oli & Relining Company 01:22:41 167 21 112-193-0794 Hon, F. M. Ashland Oli & Relining Company 01:22:40 <td< td=""><td></td><td></td><td></td><td>• •</td><td></td><td>-</td><td></td></td<>				• •		-	
112-183-0793 Heatly, E. C. & Gladys Mas R. Hal Compton Cr. Oil Prch. Co. 07-03-40 169 566 112-183-0793 Henderson, Ruth P. & Findlay C. Ashtand Oil & Refining Company 09-19-61 200 312 112-183-0793 Henderson, Ruth P. & Findlay C. Ashtand Oil & Refining Company 07-03-40 169 566 112-183-0793 Huyleraan, Muellan E., et al. Multersh Plan Law Co. 02-10-41 101 179 112-183-0793 Hilly Mr. C. & Elstella Kingwood Oil Company 05-26-41 163 618 112-183-0793 Hollyard, V. C. & Lavoro R. Hal Compton Cr. Oil Prch. Co. 07-04-40 169 567 112-183-0794 Holmos, Urbon A. Ashtand Oil, Inc. 11-24-82 276 706 112-183-0794 Holmos, Urbon A. Ashtand Oil, Inc. 01-87-24 111 112-183-0794 Holmos, Urbon A. Ashtand Oil, Refining Company 07-22-63 237 266 112-183-0794 Holmos, Urbon A. Ashtand Oil, B. Refining Company 07-22-63 237 266 112-183-0794 Hom, F. M. & Margaret C. Ashtand Oil & Refining Company 01-154 121							
112-193-0733 Henderson, Ruth P. & Findlay C. Ashland Oli & Refining Company 09-19-61 220 312 112-103-0733 Hentlein, Meta, widow Ashland Oli & Refining Company 07-01-58 212 134 112-103-0733 Hentlein, Meta, widow Ashland Oli & Refining Company 07-01-58 212 134 112-103-0703 Hill, Gatant U. & Etkin trene Ashland Oli & Refining Company 05-25-41 163 518 112-103-0703 Hill, Win, C. & Estatia Kingwood Oli Company 05-25-41 163 518 112-103-0703 Holiward, V. C. & Levoro R. Hal Compton Cr. Oli Prch. Ce. 07-04-40 169 527 112-103-0794 Holimos, Urban A. Ashland Oli, Inc. 11-24-82 276 706 112-193-0794 Holimos, Urban A. Ashland Oli, & Refining Company 07-25-63 237 286 112-193-0794 Hom, F. M. Margaret C. Ashland Oli & Refining Company 01-24-9 189 220 112-193-0794 Hom, F. M. Margaret C. Ashland Oli & Refining Company 01-24-55 121 121 112-193-0794 Hom, F. M. Ashland Oli & R							
117-103 0703 Hityleran, Mullarti, et al. Wath II Pipe Ling Co., D2 19 41 101 179 112-193 0703 Hitty Wn. C. & Estenta Kingwood OB Company 02 19 41 101 179 112-193 0703 Hitty Wn. C. & Estenta Kingwood OB Company 05-254-41 163 618 112-193 0703 Hankn, hubort J. & Pearl Ashtand OB, Inc. 02-18-72 247 111 112-193 0794 Holimes, Urban A. Ashtand OB, Inc. 02-18-72 247 111 112-193 0794 Holimes, Urban A. Ashtand OB, Inc. 02-18-72 247 111 112-193 0794 Holimes, Urban A. Ashtand OB, Inc. 02-18-72 247 111 112-193 0794 Hon, F. M. Ashtand OB, Relining Company 11-22-69 189 220 112-193 0794 Hon, F. M. Ashtand OI & Relining Company 11-22-49 189 220 112-193 0794 Hon, F. M. Ashtand OI & Relining Company 01-19-45 178 212 112-193 0794 Hon, F. M. Ashtand OI & Relining Company 02-15-55 203 273 112-193 0794 Hon, Carrine S.		Henderson, Ruth P. & Findlay C.		-			• •
112 193 0700 Hill, Otsburt U. & Etken frame Autrand Oil & Rothung Company 12 17-53 160 202 112 193 0780 Hill, Win. C. & Estella Kingwood Oil Company 06 25-41 163 618 112 193 0783 Hanku, Hubort J. & Pearl Ashland Oil, Inc. 07-04-40 169 587 112 193 0793 Hanku, Hubort J. & Pearl Ashland Oil, Inc. 07-04-40 169 587 112 193 0794 Holimes, Urbon A. Ashland Oil, Inc. 07-22 63 237 266 112 193 0794 Holimes, Urbon A. Ashland Oil & Relining Company 07-22 63 237 266 112 193 0794 Hours, F. M. Ashland Oil & Relining Company 07-22 63 237 266 112 193 0794 Hour, F. M. Ashland Oil & Relining Company 11-20-40 159 190 112 193 0794 Hour, F. M. & Margaret C. Ashland Oil & Relining Company 11-20-40 159 190 112 193 0794 Hours (Charles L. Ashland Oil & Relining Company 10-27-41 165 233 273 112 193 0794 Hubele, Charles L. Ashland Oil & Relining Company 10-07-41 165<							
112-193-0780 Hill, Win, C. & Estulia Kingwood Oti Company 05/25/41 163 618 112-193-0763 Hulkyard, V. C. & Levoro R. Hai Compton C. Oli Prch. Co. 07/04/40 169 567 112-193-0763 Honku, Hubort J. & Pearl Ashland Oli, Inc. 11/24/82 276 708 112-193-0794 Holmes, Urbon A. Ashland Oli, Inc. 02/18/72 247 111 112-193-0794 Holkapple, George & Pearl Farm Bureau Oli Company, Inc. 04/29-49 189 220 112-193-0794 Hon, F. M. A Margaret C. Ashland Oli & Relining Company 11/20-40 159 190 112-193-0794 Hon, F. M. & Margaret C. Ashland Oli & Relining Company 01/19-45 173 212 112-193-0794 Hon, Howard L. & SyMa G. Ashland Oli & Relining Company 01/19-45 173 212 112-193-0794 Hubele, Charles L. Ashland Oli & Relining Company 02/15-55 203 273 112-193-0794 Hubele, Charles L. Ashland Oli & Relining Company 00/1-11-68 209 463 112-193-0794 Hubele, Charles L. Ashland Oli & Relining Company							
112-193-0793 Hanka, Hubort J. & Pearl Ashland Ol, Inc. 11-24-82 276 708 112-193-0794 Holmos, Urban A. Ashland Ol, Inc. 02-19-72 247 111 112-193-0794 Holmos, Urban A. Ashland Ol, Inc. 02-19-72 247 111 112-193-0794 Holmos, Urban A. Ashland Ol, Inc. 02-19-72 247 111 112-193-0794 Holmos, Urban A. Ashland Ol, Is Relining Company 07-22-68 237 266 112-193-0794 Hon, F. M. Ashland Ol, Is Relining Company 11-22-41 167 21 112-193-0794 Hon, F. M. Margaret C. Ashland Oli & Relining Company 11-22-40 159 100 112-193-0794 Hon, Howerd L. Sylvia G. Ashland Oli & Relining Company 01-19-55 203 273 112-193-0794 Hubele, Charles L. Ashland Oli & Relining Company 02-15-55 203 273 112-193-0794 Hubele, Charles L. Ashland Oli & Relining Company 00-7-41 165 238 112-193-0794 Hubele, Charles L. Ashland Oli & Relining Company 10-7-41 165 2		Hill, Wm. C. & Estella					
112-193 0794 Holmos, Urban A. Ashizurd Oli, Iwc. 02-19-72 247 111 112-193 0794 Holmos, Urban A. Ashizurd Oli, Iwc. 02-19-72 247 111 112-193 0794 Holmos, Urban A. Ashizurd Oli, Iwc. 02-19-72 247 111 112-193 0794 Hoisapple, George & Pearl Farm Burcau Oli Company. Inc. 04-29-49 189 220 112-193 0794 Hom, F. M. & Margaret C. Ashizurd Oli & Refining Company. 11-20-40 159 100 112-193 0794 Hon, F. M. & Margaret C. Ashizurd Oli & Refining Company. 01-19-45 178 212 112-193 0794 Hont, Howard L. & Sylvia G. Ashizurd Oli & Refining Company. 02-15-55 203 273 112-193 0794 Holtzclaw, Clarence O. & Nota Ashizurd Oli & Refining Company. 02-15-55 203 273 112-193 0794 Hubele, Charles L. Ashizurd Oli & Refining Company. 02-15-55 203 273 112-193 0794 Hubele, Withelmsta, widow Ashizurd Oli & Refining Company. 10-07-41 105 239 112-193 0794 Hubele, Withelmsta, widow Ashizurd Oli & Refining Company.							
112-193-0794 HolfRea, Urban A, Ashtand Oli & Rellining Company, 07-22 68 237 266 112-193-0794 Hoksapple, George & Pearl Farm Bureau Oil Company, Inc. 04-29-49 189 220 112-193-0794 Hom, F, M, Ashtand Oil & Relining Company 11-22-41 167 21 112-193-0794 Hom, F, M, Margaret C, Ashtand Oil & Relining Company 11-22-41 167 21 112-193-0794 Hom, F, M, Margaret C, Ashland Oil & Relining Company 11-22-41 167 21 112-193-0794 Hon, Howard L, & Sylvia G, Ashland Oil & Relining Company 01-19-45 179 212 112-193-0794 Hobele, Charles L, Ashland Oil & Relining Company 02-15-55 203 273 112-193-0794 Hubele, Charles L, Ashland Oil & Relining Company 02-15-55 203 273 112-193-0794 Hubele, Charles L, Ashland Oil & Relining Company 02-15-55 203 273 112-193-0794 Hubele, Charles L, Ashland Oil & Relining Company 01-11-58 209 463 112-193-0794 Hubele, Wilhelmsha, widow Ashland Oil & Relining Compan							1 I
112-183-0794 Holsapple, George & Pearl Farm Bureau Oil Company, Inc. 04-29-49 189 220 112-183-0794 Hon, F. M. Margaret C. Ashland Oil & Relining Company 11-22-41 167 21 112-183-0794 Hon, F. M. Margaret C. Ashland Oil & Relining Company 11-20-40 159 100 112-183-0794 Hon, Howard L. & Sylvia G. Ashland Oil & Relining Company 01-19-45 178 212 112-183-0794 Hobizclaw, Clarence O. & Nots Ashland Oil & Relining Company 02-15-55 203 273 112-193-0794 Hubele, Charles L. Ashland Oil & Relining Company 02-15-55 203 273 112-193-0794 Hubele, Charles L. Ashland Oil & Relining Company 05-29-41 183 604 112-193-0794 Hubele, Wilhelmina, widow Ashland Oil & Relining Company 00-7-41 165 238 112-193-0794 Hubele, Carles L. Ashland Oil & Relining Company 00-7-41 169 191 112-193-0794 Hubele, Carles L. Ashland Oil & Relining Company 00-7-41 169 191 112-183-0794 Hubele, Carles B S							
112-193-0794 Hom, F. M. & Margaret C. Ashland Oli & Relining Company 11-20-60 159 100 112-193-0794 Hoh, Howard L. & Sylvia G. Ashland Oli & Relining Company 01-19-45 178 212 112-193-0794 Holtzclaw, Clarence O. & Nota Ashland Oli & Relining Company 02-15-55 203 273 112-193-0794 Hobizclaw, Clarence O. & Nota Ashland Oli & Relining Company 02-15-55 203 273 112-193-0794 Hubele, Charles L. Ashland Oli & Relining Company 02-15-55 203 273 112-193-0794 Hubele, Charles L. Ashland Oli & Relining Company 05-29-41 165 238 112-193-0794 Hubele, Wilhelmsha, widow Ashland Oli & Relining Company 01-07-41 105 238 112-193-0794 Hubele, Wilhelmsha, widow Ashland Oli & Relining Company 01-11-58 209 433 112-193-0794 Hubele, Wilhelmsha, widow Ashland Oli & Relining Company 06-26-58 212 147 112-193-0794 Hubele, Charles M. Ashland Oli & Relining Company 06-26-58 212 147 112-193-0794 Hubele, George 7 Bette Sohlo Corporation 07-29-40 159 13			Farm Bureau Oil Company, Inc.			220	
112-193-0794 Hon, Howard L. & Sylvia G. Ashland Oli & Refining Company 01-19-45 178 212 112-193-0794 Holtzclaw, Clarence O. & Nota Ashland Oli & Refining Company 02-15-55 203 273 112-193-0794 Hubele, Charles L. Ashland Oli & Refining Company 05-29-41 183 604 112-193-0794 Hubele, Charles L. Ashland Oli & Refining Company 05-29-41 183 604 112-193-0794 Hubele, Charles L. Ashland Oli & Refining Company 05-29-41 183 604 112-193-0794 Hubele, Charles L. Ashland Oli & Refining Company 05-29-41 183 604 112-193-0794 Hubele, Charles L. Ashland Oli & Refining Company 01-11-58 209 463 112-193-0794 Hubele, Wilhelmina, widow Ashland Oli & Refining Company 01-11-58 209 463 112-193-0794 Hughes, Carrie M. Achland Oli & Refining Company 06-26-58 212 147 112-193-0794 Hudeit, George 7 Betle Sohlo Corporation 07-29-40 159 13 112-193-0794 Hudeit, George 7 Betle Sohlo Corporation 07-29-40 <td></td> <td></td> <td></td> <td></td> <td></td> <td></td> <td></td>							
112: 193-0794 Holtzclaw, Clarence O. & Nota Ashland Oli & Retining Company 02:15:55 203 273 112: 193-0794 Hubele, Charles L. Ashland Oli & Retining Company 05:29:41 183 604 112: 193-0794 Hubele, Charles L. Ashland Oli & Retining Company 05:29:41 183 604 112: 193-0794 Hubele, Charles L. Ashland Oli & Retining Company 10:07:41 165 238 112: 193-0794 Hubele, Wilhelmsta, widow Ashland Oli & Retining Company 10:07:41 165 238 112: 193-0794 Hubele, Wilhelmsta, widow Ashland Oli & Retining Company 10:11:58 209 463 112: 193-0794 Hughes, C. C., widower Ashland Oli & Retining Company 11:27:40 159 191 112: 193-0794 Hughes, Carrie M. Ashland Oli & Retining Company 06:25:58 212 147 112: 193-0794 Hudett, George 7 Bette Sohto Corporation 07:29:40 159 13 112: 193-0794 Hutett, George 7 Bette Sohto Corporation 07:29:40 159 13							•
112-133-0794 Hubele, Charles L. Ashland Oil & Refining Company 05-29-41 163 604 112-193-0794 Hubele, Charles L. Ashland Oil & Refining Company 10-07-41 165 238 112-193-0794 Hubele, Wilhelmäna, widow Ashland Oil & Refining Company 10-07-41 165 238 112-193-0794 Hubele, Wilhelmäna, widow Ashland Oil & Refining Company 10-07-41 165 238 112-193-0794 Hubele, Wilhelmäna, widow Ashland Oil & Refining Company 11-11-58 209 463 112-193-0794 Hughes, C. C., widower Ashland Oil & Refining Company 11-27-40 159 191 112-193-0794 Hughes, Carrie M. Ashland Oil & Refining Company 06-25-58 212 147 112-193-0794 Hughes, George 7 Bette Sohto Corporation 07-29-40 159 13 112-193-0794 Hufett, George 7 Bette Sohto Corporation 07-29-40 159 13	112-193-0794		Ashland Oil & Retining Company				
112-193-0794 Hubele, Withelmsna, widow Ashland Oil & Refining Company 01-11-58 209 483 112-193-0794 Hughes, C. C., widower Ashland Oil & Refining Company 11-27-40 169 191 112-193-0794 Hughes, C. C., widower Ashland Oil & Refining Company 01-27-40 169 191 112-193-0794 Hughes, Carrie M. Ashland Oil & Refining Company 06-26-58 212 147 112-193-0794 Hughes, George 7 Bette Sohlo Corporation 07-29-40 159 13					183		
112-183-0794 Hughes, C. C., widower Achland Oil & Relining Company 11-27-40 159 191 112-183-0794 Hughes, Carrie M, Ashland Oil & Relining Company 06-25-59 212 147 112-183-0794 Hughes, Carrie M, Ashland Oil & Relining Company 06-25-59 212 147 112-183-0794 Hulett, George 7 Bette Sohto Corporation 07-29-40 159 13							•
112-193-0794 Hughes, Carrie M. Achiland Oli & Refining Company 06-25-58 212 147 112-193-0794 Hulett, George 7 Bette Sohio Corporation 07-29-40 159 13							
		Hughes, Carrie M.					1
	112-193-0794	Hulett, George 7 Betla	Sohio Corporation			13	1
							•
							:
			• .			•	
							.,
							2.57
1 3	١						
						•	3

ì

:

: | :

; ;

į

L

s Francisca dar

; ;

•

الارجيان أوالا فيراف فيرجد للتاريخ

-

فالعبين

· ·

ACH030					
					Page 5
		Exhibit A		•	
	e	(EASEMENTS)			
	White Court	ty, Illinois Cathering System			
	The following instruments app	ly to properties located in White Col	unty, Illinois.		
Ashiaod		vol 3	47_2.11	1.	De 1
_Elle No	Grantor(s)	Grantee	Date	Yel.	Pg./ Doc. #
112-193-0794	Hom, Bill & Janice	Ashland Oil, Inc.	07-15-85	286	250 45
	E Dept of Huys, (Rt, 141) E Dept of Huys, (Rt, 141)	Ashiand Oil, Inc. Ashiand Oil I. Refining Company	01-23-84	•	•
112-193 0795	L Dopt, of Hwys. (1, 3 & 5)	Wabash Pipe Line Co.	03-12-40	:	
112-193 0795	L Dept. of Hwys. (Rt. 1)	Ashland Oil & Refining Company	05-29-44	•	•
112-103-0795				•	•
112-193 0795	L Cept. of Hwys.	Wabash Pipe Line Co.	02-26-41	:	:
112-193-0795	IN Dept. of Conservation	Toronto Pipe Line Company	05-14-41	•	•
112-193-0795		Ashland Oil & Relining Company	09-10-65	210	562
112-103-0795	L Div. of Waterways	Toronto Pipe Line Company	05-23-41		-
	Johnson, Besse	Ashland Oil & Relining Company	04-23-48	185	458
112-193 0798					72 122
112-193-0795	Johnson, Ralph R. & Bernlece	Ashland Oil & Relining Company	09-20-68	237	533
	Johnson, Raymond A. & Ethel	Kingwood Oil Company	05-26-41	163	479
					397
112-193-0796	Johnson, J. H. & Benna F.		08-02-48	187	139 166
	Johnson, J. H. & Benha F.	Ashland Oil & Refining Company	04-28-48	187	44
					129
112-193-0796		Ashland Oil & Refining Company			289 230
112-193-0796	Koontz, Lena M. & Herman T,	Ashland Oil & Refining Company	01-31-61	220	307
		Ashland Oil & Relining Company	10-15-46	182	462
					260 641
112-193-0798	Xershaw, Poter 8. & Judith	Ashland Oil, Inc.	10-25-85	587	300
		Ashiana Oil, Inc.	03-16-82	277	158
				208	158
112-193-0797	Lashbrook, Lloyd & Marie H.				76 559
112-193-0797	Lawrence, J. T. & Dollie J.	Home Oil Company	02-07-40	154	110
			02-24-40	151	491
112-193-0797	Loathers, Edgar & Nelle J.	Ashland Oil & Religing Company			449 404
112-193-0797	Legier, Louise & Marsley	Ashland Oil & Relining Company	09-04-57	209	468
		Wabash Pipe Line Co.	02-17-41	161	124
112-193-0797		Wabash Pipe Line Co. Ashiood Oil & Belleton Company			137 69
	,,,_				~
		·- ·			-
	•				
		•			
					•
			5		
	•				
	112-103-0794 112-103-0794 112-103-0795 112-103-0795 112-103-0795 112-103-0795 112-103-0795 112-103-0795 112-103-0795 112-103-0795 112-103-0795 112-103-0795 112-103-0796 112-103-0797 11	Ashiand Granton(s) 112-103-0794 Hutchorat, Norman & Nois 112-103-0795 E. Dept. of Hwys, (Rt, 141) 112-103-0795 E. Dept. of Hwys, (Rt, 144) 112-103-0795 E. Dept. of Hwys, (Rt, 144) 112-103-0795 B. Oept. of Hwys, (Rt, 144) 112-103-0795 D. Opt. of Hwys, (Rt, 144) 112-103-0795 Johnson, Barcia & Methel 112-103-0795 Johnson, Mary A., widow 112-103-0796 Johnson, Mary A., widow 112-103-0796 Johnson, Nary A., widow 112-103-0796 Johnson, J. H. & Bertha F. 112-103-0796 Johnson, J. H. & Bertha F. 112-103-0796 Johnson, J. H. & Bertha F. 112-103-0796 Kershaw, Gordon & Augusta 112-103-0796 Kershaw, S. J. 112-103-0796 </td <td>Ashland Cranted S Cannot S 112:103.0764 Michorad, Nomicin & Naki Harn, Bill & Janko B. Dept. of Hwys, (Rt. 141 112:103.0764 Michorad, Nomicin & Naki Harn, Bill & Janko B. Dept. of Hwys, (Rt. 141 112:103.0765 L. Dept. of Hwys, (Rt. 141 Schard Oli, Inc. 112:103.0765 L. Dept. of Hwys, (Rt. 141 Schard Oli, Inc. 112:103.0765 L. Dept. of Hwys, (Rt. 141 Schard Oli, Inc. 112:103.0765 L. Dept. of Hwys, (Rt. 141 Schard Oli, Inc. 112:103.0765 L. Dept. of Hwys, (Rt. 141 Schard Oli, Inc. 112:103.0766 L. Dept. of Hwys, (Rt. 141 Schard Oli, Inc. 112:103.0766 L. Dept. of Hwys, (Rt. 141 Schard Oli, Inc. 112:103.0766 L. Dept. of Hwys, (Rt. 141 Schard Oli, Inc. 112:103.0766 L. Devt. of Watterways Johnson, Raiph R. & Bentha F. 112:103.0766 Johnson, Raiph R. & Bentha F. Schard Oli, Inc. 112:103.0766 Johnson, J. H. & Bentha F. Schard Oli, Inc. 112:103.0766 Johnson, R. Schard, C. Anhand Oli, Inc. 112:103.0767 Johnson, R. Schard, S. Schard Oli, Inc.</td> <td>Bits Ne. Oranitad (a) Oranise Date 113:103 076 Hachoroft, Normon & Nake Astiand Oli, A. Relining Company 11:24:83 112:103 076 L. Dept. O Hwys, (R. 141) Astiand Oli, Inc. 01:23:44 112:103 076 L. Dept. O Hwys, (R. 141) Astiand Oli, Inc. 01:23:44 112:103 076 L. Dept. O Hwys, (R. 144 & 460) Astiand Oli & Relining Company 02:24:44 112:103 076 L. Dept. O Hwys, (R. 144 & 460) Astiand Oli & Relining Company 02:26:44 112:103 076 L. Dept. O Hwys, (R. 113 141) Astiand Oli & Relining Company 02:26:44 112:103 076 L. Dept. O Hwys, (R. 113 141) Astiand Oli & Relining Company 02:26:44 112:103 076 L Dept. O Hwys, (R. 113 141) Astiand Oli & Relining Company 02:26:44 112:103 076 J. Drixon, Mary A., widow Sohk Corporation 02:16:40 112:103 076 J. Drixon, Mary A., widow Sohk Corporation 02:26:41 112:103 076 J. Drixon, Mary A., widow Sohk Corporation 02:26:41 112:103 076 J. Drixon, Mary A., Marking A. Astrand Oli & Relining Company 02:26</td> <td>Ashland Tis-180 0764 Cantods) Torus 18, 180 0764 Cantods) Torus 18, 180 0764 Cantods 18, 1841 Torus 18, 180 0765 Cantods 18, 1843 Torus 18, 180 0765 Cantods 18, 184, 1843 Torus 18, 1843 0765 Cantods 18, 184, 1843 Torus 18, 1843 0765 Cantods 18, 184, 1843 Torus 18, 1843 0765 Cantods 18, 184, 1843 Torus 18, 1843 0765 Cantods 18, 184, 1843 Torus 1843 0765 Cantods 18, 184, 1843 Torus 1843 0765 Cantods 18, 184, 1843 Torus 184, 1843 0765 Cantods 18, 184, 1843 Torus 1843 0765 Cantods 18, 184, 1843 Torus 1843 0765 Cantods 18, 184, 1843 Torus 1843 0765 Cantods 18, 184, 1843 Torus 1843 0765 Cantods 18, 184, 1843 Torus 1843 0765 Cantods 18, 184, 1843 Torus 1843 0765 Cantods 18, 184, 1843 Torus 1843 0765 Cantods 18, 184, 1843 Torus 1843 0765 Cantods 18, 184, 1843 Torus 1843 0765 <thcanool 18,="" 184,<="" td=""></thcanool></td>	Ashland Cranted S Cannot S 112:103.0764 Michorad, Nomicin & Naki Harn, Bill & Janko B. Dept. of Hwys, (Rt. 141 112:103.0764 Michorad, Nomicin & Naki Harn, Bill & Janko B. Dept. of Hwys, (Rt. 141 112:103.0765 L. Dept. of Hwys, (Rt. 141 Schard Oli, Inc. 112:103.0765 L. Dept. of Hwys, (Rt. 141 Schard Oli, Inc. 112:103.0765 L. Dept. of Hwys, (Rt. 141 Schard Oli, Inc. 112:103.0765 L. Dept. of Hwys, (Rt. 141 Schard Oli, Inc. 112:103.0765 L. Dept. of Hwys, (Rt. 141 Schard Oli, Inc. 112:103.0766 L. Dept. of Hwys, (Rt. 141 Schard Oli, Inc. 112:103.0766 L. Dept. of Hwys, (Rt. 141 Schard Oli, Inc. 112:103.0766 L. Dept. of Hwys, (Rt. 141 Schard Oli, Inc. 112:103.0766 L. Devt. of Watterways Johnson, Raiph R. & Bentha F. 112:103.0766 Johnson, Raiph R. & Bentha F. Schard Oli, Inc. 112:103.0766 Johnson, J. H. & Bentha F. Schard Oli, Inc. 112:103.0766 Johnson, R. Schard, C. Anhand Oli, Inc. 112:103.0767 Johnson, R. Schard, S. Schard Oli, Inc.	Bits Ne. Oranitad (a) Oranise Date 113:103 076 Hachoroft, Normon & Nake Astiand Oli, A. Relining Company 11:24:83 112:103 076 L. Dept. O Hwys, (R. 141) Astiand Oli, Inc. 01:23:44 112:103 076 L. Dept. O Hwys, (R. 141) Astiand Oli, Inc. 01:23:44 112:103 076 L. Dept. O Hwys, (R. 144 & 460) Astiand Oli & Relining Company 02:24:44 112:103 076 L. Dept. O Hwys, (R. 144 & 460) Astiand Oli & Relining Company 02:26:44 112:103 076 L. Dept. O Hwys, (R. 113 141) Astiand Oli & Relining Company 02:26:44 112:103 076 L. Dept. O Hwys, (R. 113 141) Astiand Oli & Relining Company 02:26:44 112:103 076 L Dept. O Hwys, (R. 113 141) Astiand Oli & Relining Company 02:26:44 112:103 076 J. Drixon, Mary A., widow Sohk Corporation 02:16:40 112:103 076 J. Drixon, Mary A., widow Sohk Corporation 02:26:41 112:103 076 J. Drixon, Mary A., widow Sohk Corporation 02:26:41 112:103 076 J. Drixon, Mary A., Marking A. Astrand Oli & Relining Company 02:26	Ashland Tis-180 0764 Cantods) Torus 18, 180 0764 Cantods) Torus 18, 180 0764 Cantods 18, 1841 Torus 18, 180 0765 Cantods 18, 1843 Torus 18, 180 0765 Cantods 18, 184, 1843 Torus 18, 1843 0765 Cantods 18, 184, 1843 Torus 18, 1843 0765 Cantods 18, 184, 1843 Torus 18, 1843 0765 Cantods 18, 184, 1843 Torus 18, 1843 0765 Cantods 18, 184, 1843 Torus 1843 0765 Cantods 18, 184, 1843 Torus 1843 0765 Cantods 18, 184, 1843 Torus 184, 1843 0765 Cantods 18, 184, 1843 Torus 1843 0765 Cantods 18, 184, 1843 Torus 1843 0765 Cantods 18, 184, 1843 Torus 1843 0765 Cantods 18, 184, 1843 Torus 1843 0765 Cantods 18, 184, 1843 Torus 1843 0765 Cantods 18, 184, 1843 Torus 1843 0765 Cantods 18, 184, 1843 Torus 1843 0765 Cantods 18, 184, 1843 Torus 1843 0765 Cantods 18, 184, 1843 Torus 1843 0765 <thcanool 18,="" 184,<="" td=""></thcanool>

.

······································	••			~		
				·		
ACH030				Page	•	
		Echibit &			1	
		(EASEMENTS)				
	White Count	ly, illinois Cathering System				
	The following instruments appt	y to properties located in White Cou	nty, (ilinois.	-	•	
Ashiand		VƏL	347 mai 19		l l	
File No.	Grantor(s)	Grantee	instr. Dato	Sk./ Pg./ Yel. Dec.		
112-193-0797 112-193-0797	McArthy, Keith L. & Anna May McGhee, George	Astriand Oil, Ing. Frontier Transportation Corp.	02-13-80	271 58	2	
112-193-0797	McGill, Ann	Ashiand Oil & Relining Company	12-19-49 11-20-54	169 48 203 11		
112-193-0797 112-193-0797	McGill, John R. & Dalsy A. McKenzie, Charlie & Bortha C	Ashland Oil & Refining Company	09-16-54	203 11	3	
112-193-0797	McKenzie, Charlie & Bertha C. McKenzie, Kenneth & Gali, et el	Kingwood Oil Company Ashland Oil, Inc.	05-26-41 07-11-83	163 62 280 12		
112-193-0798	Marlin, Henderson & Dora E.	Kingwood Ofl Company	11-25-41	165 48	in l	
112-193-0798 112-193-0798	Marlin, Neil, widow Marlin, Paul	Ashland Oil & Refining Company Ashland Oil & Refining Company	01-13-61 06-18-41	220 30 199 26		
112-193-0798	Marlin, Raymond L. & Maude O.	R. Hal Compton Cr. Oll Prch. Co.	09-25-40	170 10	72 ·	
112-193-0798 112-193-0798	Maiz, Lawrence Maiz, Norbert & Dorothy	Ashland Oil & Refining Company Ashland Oil & Refining Company	06-30-58 07-08-58	212 13 212 13		
112-193-0798	Meeks, Ella, et al	Ashland Oil & Relining Company	09-03-57	209 46		
1 12-193-0798 1 12-193-0798	Miller, Arthur F. & Laure Miller, Frank C. & Pearl M.	Ashland Oil & Relining Company Ashland Oil & Relining Company	01-12-61	220 31		
112-193-0798	Miller, W. L. & Victor	Ashland Oil & Retining Company Ashland Oil & Retining Company	06-08-55 06-27-58		53 11	
112-193-0798 112-193-0798	Mäler, W. L., Executor, et al Mätchell, Charles & Netis	Ashland Olt & Retining Company	06-27-58	212 14	12	
112-193-0758	Mitchell, Eimer L. & Bertha M.	Kingwood Oil Company Ashland Oil & Refining Company	06-02-41 01-06-54	163 56 199 26		
112-193-0798	Mitchell, Marion W., et al	Ashland Oil & Relining Company	05-19-54	199 52	26	
112-193-0798 112-193-0798	Mobley, A. F. & Fem Mobley, George W. & Helen	Kingwood Oil Company Ashland Oil & Refining Company	05-26-41 08-31-53	163 56 199 13	50 172	
112-193-0798	Mobley, George W. & Helen	Ashland Oil & Retining Company	09-23-68	237 54	29	
112-193-0798 112-193-0798	Moore, J. E. & Mary C. Moore, Lemuel & Sarah E.	Kingwood Oil Company Ashland Oil & Refining Company	05-26-41 10-15-48	163 51 182 49		
112-193-0798	Morris, Hallie F. & Emle	Ashland Oil & Relining Company	06-05-55	206 23	38	
112-193-0798 112-193-0798	Mouni, John M. & Virginia Murphy, Thomas H.	Ashland Oil & Refining Company Ashland Oil & Refining Company	01-05-68 05-26-48	235 54 187 14	18 28	
112-193-0798	Murphy, Louise H.	Ashland Oil, Inc.	07-15-71	244 63	39	
112-193-0798 112-193-0799	Myers, Kenneth Naas, Robert Eugene & Barbara	Ashland Oil & Refining Company Ashland Oil, Inc.	06-26-58 01-04-84	212 14	48	
112-193-0799	Nash, Etza S. & Avna A.	Ashland Oil & Relining Company	01-12-61	220 30	5	
112-193-0799 112-193-0799	Naal, James M. Newman, Edward & Helen	Kingwood Oli Company Ashland Oli, Inc.	11-25-41 09-20-79	165 45 270 63	59	
112-193-0799	Newman, William S. & W. Fay	Ashland Oil, Inc.	09-21-78	271 7	19 ,	
1 12-193-0799 1 12-193-0799	Norris City State Bank Oeiheim, O. P. & Ethel	R. Hai Compton Cr. Oil Prch. Co. Ashland Oil & Refining Company	07-26-40 03-03-52	169 57 197 29		
112-193-0799	Organ, Elizabeth, widow	Ashiand Oil & Refining Company	06-27-58	212 14		
112-193-0800 112-193-0800	Parsons, Garlield & Etta Pasonali, Alice V. & Joe E.	Wabash Pipe Line Co. Ashland Oil, Inc.	02-21-41 10-29-80	181 13 271 35		
112-153-0600 112-193-0800	Pearce, Stewart A., Estate	Ashland Oil, Inc.	09-27-79	270 83	38	
116-130-2000	Field, John Chris & Della I.	Ashland Oit, Inc.	11-12-79	271 21		
			, . .			
		•				
					l š	
	•					
1			•			
	,					
	; •		'.			
		,		. •		
			C			

۰.

. .

.

i ACH-030					Page
•		EXHIBIT A			•
:		(EASEMENTS)			
1	White Cour	nty, Elinola Gathering System			
2	The following instruments app	ply to properties located in White Co.	••	- 0-	
		Vi	-	м.:193	
Antian File No		Grantee	instr. _Date	8k./ Yol	Pg./ Doc. /
112-193 C	300 Pearson, Aaron & Luia, et el	Wabash Pipe Line Co.	02-17-41	161	125
112-193-0		 R. Hai Compton Cr. Oil Proh. Co. R. Hai Compton Cr. Oil Proh. Co. 	07-23-40 10-12-40	169 169	57 S70
112 103 0	00 Petijohn, Gene & Jula Fern	Ashtand Oil, Inc.	02-07-80	271	574
112-193 0		Ashland O8 & Refining Company Ashland O8 & Refining Company	08-19-50 12-30-41	192 167	402 311
112-193 0		Ashland Oil & Refining Company	07-22-68	237	254
112-193-0	•••	Ashland Oil & Refining Company	07-22-68	238	707
112-193 0 112-193-0		Ashland Oil, Inc. Ashland Oil, Inc.	09-26-79 09-26-79	270 270	644 646
112-193-0	01 Pollavd, Theima, et al	Ashiand Oil, Inc.	09-26-79	270	54
112-193-0		Ashiand Oil, Inc.	09-27-79	270	65 0
112-193 0 112-193 0		Ashland Oil, Inc. Ashland Oil & Refining Company	09-27-79 01-30-55	270 208	654 590
112-193-0	01 Pool, Mary Wilson	Kingwood Oil Company	02-24-40	169	555
112-190-0 112-193-0		Sohio Corporation Arbitrari Oil & Refinition Commany	02-15-40	159 104	107
112-190-0		Ashland Oil & Relining Company Home Oil Company	07-10-51 02-08-40	194 154	27(
112-193 0		Kingwood Oil Company	11-25-41	165	463
112-193 0 112-193-0		Farm Bureau Oil Company, Inc. Ashland Oil & Refining Company	05-02-49 08-07-61	189 220	223 407
112-193 0			02-19-41	161	127
112-193-0		Ashland Oil & Retining Company	09-20-58	237	53
112-193-0 112-193-0		Ashland Oil, Inc. Wabash Pipe Line Co.	09-26-79 02-21-41	270 161	63 13
112-193 (iot Pyle, Eliza, widow	Kingwood Oil Company	02-26-40	151	49
112-193-0	,	Kingwood Oil Company	08-10-46	182	17
112-193-0		Kingwood Oil Company R. Hal Compton Cr. Oil Prch. Co.	02-26-40 07-16-40	151 169	490 571
112-193-0	01 Pyle, Vernus N. & Ruth, et al	Ashland Oil & Refining Company	01-22-70	241	24
112-193-0 112-193-0		Wabash Pipe Line Co.	02-25-41	161	13
112 193 0		Farm Bureau Oil Company, Inc. Ashland Oil & Refining Company	05-09-49 08-19-50	189 192	23 40
112-193-0	102 Ravinson, Francis R. & Mabel	Toronto Pipe Line Company	11-22-43	174	13
112-193-0		Wabash Pipe Line Co.	02-12-41	161	12
112-193-0		Home Oil Company Kingwood Oil Company	02-08-40 02-06-40	154 151	10 49
112-193-0	Ridenour, Wm. Frank & Virginia		02-26-40	160	- 44
112-193-0		Farm Bureau Oil Company, Inc. Farm Bureau Oil Company, Inc.	04-30-49	169	22
112-193-0	802 Rister, Floyd & Theims L.	Astuand Oil, Inc.	05-02-49 12-03-79	189 271	21 35
112-193-0	902 Rister, Floyd & Theima L.	Achiend Oil, Inc.	10-24-79	270	61
. .					
	• • •			•	
	•				
	•				
			2		
			•		

.

•

•

•

-

٠

			•				
 				<u> </u>		-1	
					••	1	
AQ1-030					Dees 8		
		EXHIBIT A		•	Page 6		
		(EASEMENTS)					•
	WIND COURS	, Whols Gethering System					
	The following instruments apply	to properties located in White Co.	nty, Ilânoia.			1	
tabland			VDL 347	na194		Ţ	
Ashiand Elle_No	Q(sinter(a)	Grantee	bistr, Date	Bik./ Yol.	Pg./ Doc. #		
112-193-0802 112-193-0802	Robinson, Chesrown & Flay Robinson, Herman C., Trustee	Ashland Oil & Refining Company Ashland Oil & Refining Company	10-18-48 08-10-48	187 187	396		
112-193-0802	Robinson, Thos. E. & Netlie	Kingwood O# Company	06-06-48	182	293 149	ŀ	
112-153-0802 112-193-0803	Roser, Lowell E. & Carolyn Sue Sanders, Horace & Ellen	Ashland Oil, Inc. Ashland Oil & Retining Company	09-25-79 06-11-43	271 173	77 278		
112-193-0803	Sanders, W. F. & Sarah	Wabash Pipe Line Co.	02-26-41	181	140		
112-193-0803	Sanders, W. F. & Sarah Satterfield, Gilbert & Burnett	Ashland Oil & Refining Company Ashland Oil & Refining Company	08-24-50 09-20-68	192 237	401 535		
112-193-0803 112-193-0603	Savage, Rufus & Eisle Schmidt, H. J. & C. W.	Ashland Olf & Refining Company	12-05-61	220	563		
112-193-0603	Sewall, Lorena R. & Edward	Ashland Oil & Refining Company Aetha Oil Company, Inc.	08-25-48 05-27-43	187	142	ł	
112-193-0803 112-193-0803	Shain, D. L. & Onia Shaver, Nona, et al	Sohlo Corporation Ashland Oil, Inc.	04-28-41 10-25-80	164 270	158 628	· ·	
112-193-0803 112-193-0803	Shepard, McPherson Shepk, Harlas & Marcha M	Ashland Oil & Refining Company	01-28-58	209	547	1	
112-193-0803	Shook, Herlan & Mariha H. Simmons, Ruth & E. C.	Kingwood OJ Company Ashland Oil & Relining Company	05-02-41 07-20-59	163 216	583 102		
112-193-0803 112-193-0803	Skiles, William L. & Anna E. Skiles, William L. & Anna E.	Ashland Oil & Retining Company Ashland Oil & Retining Company	12-15-45	180	382		
112-193-6863	Slankard, Albert E. & Theima	Wabash Pipe Line Co.	12-15-45 02-22-41	59 161	326 132		
112-193-0803 112-193-0803	Smith, E. P., Heirs, et al Smith, John A. & James W., et al	Ashiand Oil & Refining Company Ashiand Oil, Inc.	02-11-48 11-07-79	187 271	534 206		
112-193-0803 112-193-0803	Smith, John H. & Andrew H.	Ashland Oil, Inc.	11-19-79	271	212		
112-183-0803	Spence, Obert & Delia Spence, Delia, widow	Ashland Oil & Relining Company Ashland Oil & Relining Company	01-06-54 09-20-68	199 23 7	267 537		
112-193-0803 112-193-0803	Spencer, Grover & Amanda Spilman, Cecil	Wabash Pipe Line Co. Ashland Oil & Relining Company	02-14-41 10-11-45 -	181 180	122 139		
112-193-0803 112-193-0803	Spliman, Cecil & Fiors	Ashtand Oil & Relining Company	02-04-55	203	276		
112-193-0803	Shanholtzer, Max E. & Phyllis C. Shanholtzer, Max E. & Phyllis C.	Ashland Oil, Inc. Ashland Oil, Inc.	09-26-83 09-26-63	280 59	758 343	· ·	
112-193-0803 112-193-0804	Shelton, Lois 7 Carl Stahl, Harold E. & Marnaret	Ashland Oll, Inc. Ashland Oil, Inc.	09-09-88 10-09-79	292 270	319 621	1.	
112-193-0804	Staley, Herman F. & Edith N.	Ashland Oil & Refining Company	07-20-59	216	104	•	
1 12-193-0804 1 12-193-0804	Stein, Alvin G. & Faire, et al Stein, Chas, & Lena	Ashland Oil & Refining Company R. Hal Compton Cr. Oil Proh. Co.	12-07-50 07-04-40	220 169	76 563		•
112-193-0804 112-193-0804	Stein, Charles F. Stein, George E. & Alvin, et al	Ashland Oil & Relining Company	06-26-58	212	140		
112-193-0804	Stein, J. Fred & Bertha Johnson	Ashland Oil & Refining Company Ashland Oil & Refining Company	07-23-51 08-21-50	194 192	272 400		
112-193-0804 112-193-0804	Stephens, Henry & J. A. Stinson, Robert & Win., et gi	Ashiand Oil & Relining Company Aetha Oil Company, Inc.	12-06-61 10-07-42	220 197	562 331		
112-193-0804	Alexander, Mary S. Stocke, Albert & Norma	Astna Oil Company, Inc. Ashland Oil, Inc.	10-07-42 10-09-79	197 270	331 622		
112-193-0804	Stokes, Arthur O. & Grace	Ashland Oil & Refining Company	09-03-57	209	485	1	
						1 ·.	
						1	
		••			•		
						1	
						1.	
F -							
				•	-	13	
					•	11	
						1	
			1				
			1			T T	

···· · · · · · ·

AQ1-030					Page 9
1					
	Water Count	(EASEMENTS) y, minols Gathering System			
	()	1			
	The following instruments apply	y to properties located in White Co.		a::195	
Ashiand	6		instr.	8k./	Pg./
File No. 112-193-0604	Grantor(s) Stokes, Clarence M. Nettle, et al	Grantee Ashland Oil & Retining Company	<u>Date</u> 09-03-57	<u>Vol.</u> 209	464
112-193-0604 - 112-193-0604	Storey, Ethel & Wallam, et al Storey, Ethel & Wallam, et al	Ashland Oil & Relining Company Ashland Oil & Relining Company	07-20-59 07-31-59	216 218	103 125
112-193-0604	Sturm, Bernard R. & Juanta Sturm, Bernard R. & Juanta	Ashland Oil & Relining Company	08-24-50	192	398
112-193-0604	Sturm, B. H. & Annie	Ashiand Oil & Refining Company Wabash Pipe Line Co.	12-07-60 02-12-41	220 181	77 119
112-193-0504 112-193-0504	Surm, Edgar, I. & Lena Surm, Lenard & Georganna, et al	Ashland Oil & Retining Company	08-24-50	192	399
112-193-0804	Sution, James & Myrtle & Mabel	Ashland Oil, Inc.	11-24-82 03-20-60	278 272	710 12
112-193-0604 112-193-0605	Starm, Gemard H. Tast, Arny & Warren D,	Ashtand Oil, Inc. Ashtand Oil & Refining Company	03-15-85 01-29-53	284 197	302 539
112-193-0805	Talley, Beryl & Elizabeth	Ashtand Oil, Inc.	02-08-60	271	578
112-193-0805 112-193-0805	Tally, Eddle & Isabel A. Tallman, L. R.	Ashland Oil & Relining Company Ashland Oil & Relining Company	01-20-70 07-12-48	241 187	247 139
112-193-0806 112-193-0805	Triple AAA Ranch, Inc.	Ashland Qil, Inc.	09-26-79	270	626
112-193-0505	Trouscule, Jess C. & Roxie Upton, Herbert E. & Ance S.	Ashland Oil & Relining Company Ashland Oil, Inc.	07-19-54 10-08-79	199 271	560 87
112-153-0805 112-153-0805	Upton, Herschel T. & Ruby B. Upton, Herschel T. & Ruby B.	Ashland Oil, Inc. Ashland Oil, Inc.	10-08-79	271	73
112-193-0805	Upton, Madge B., et al	Ashland Oil, Inc.	10-08-79 10-08-79	271 271	89 210
112-193-0805 112-193-0805	Thomas, Curtis & Linda Sutton, Roger L. & Nancy K., et al	Ashland Oil, Inc. Ashland Oil, Inc.	03-21-88 02-20-88	290 289	144 . 163
112-193-0805	Sution, Charles R. & Tarti Sue	Ashland Qil, Inc.	05 08 86	291	009
112-193-0605	Vaught, Harriet A. Vickers, Mary I., widow	Ashiand Oil & Relining Company R. Hai Compton Cr. Oil Prch. Co.	07-03-52 07-02-40	197 169	335 564
112-193-0505	Wagner, Andrew & Opat i,	Ashland OII & Relining Company	10-15-46	182	495
112-193-0605	Waker, Frank Walkins, Ben W. & Clara	R. Hai Compton Cr. Oil Prch. Co. Ashland Oil & Relining Company	07-05-40 02-10-55	159 203	558 · 274 ·
112-193-0805	Weirauch, W. D. & Viola	Kingwood Oil Company	08-28-44	176	345
112-193-0805	Weitauch, W. D. & Viola. Weich, John A.	Kingwood Oil Company Ashland Oil & Relining Company	11-26-41 10-04-54	155 203	\$12 39
112-193-0805	Welch, Lawrence	Ashland Oil & Refining Company	10-04-54	203	38
112-193-0805 112-193-0806	Westall, Roseina White Co. Dept. of Hwy.	Ashland Oil & Refining Company - Wabash Pipe Une Co.	09-16-43 02-12-41	174	60
112-193-0905	(Burnt Praire) White Co. Dept. of Hwy.	Wabash Pipe Line Co.	02-20-41	•	•
112-193-0808	(Fox River Drain Dist.) White Co. Dept. of Hwy.	Wabash Pipe Une Co.	02-20-41		
112-193-0805	(Fox River Drain Dist.) White Co. Dept. of Hwy,	Wabash Pipe Line Co.	02-21-41		
	(Philips Twp.)			•	
ľ	·	• •	·		
<u>.</u>			2		1
			•		i
					•

					<u> </u>
ACH030	, ,				Page 19
	White Court	(EASEMENTS) ty, Minole Gathering Bystem	•		
			•	• •	
	The following instruments appl	ly to properties located in White Co. vi	unty. Brock.	na 196	
Ashtend File No 112-193-0805	Grantor(s) White Co, Dept. Comm. (Randolph Drainage Dist.)	Grantee Wabash Pipe Line Co.	Instr. Date 03-06-41	BiL/ Yol	Pg./ Dog <u>. f</u> .
112-193-0606 112-193-0605	White Co. Bd. of Supervisors White Co: Dept. of Hwy.	Wabash Pipe Line Co. Central Pipe Line Company	04-11-41 10-05-42	•	•
112-190-0805	(Heraid Prairie) White Co. Dept. of Hwy,	Ashland Oli & Refining Company	10-05-45	•	
112-193-0806 112-193-0806 112-193-0806 112-193-0806 112-193-0805	(Emma Twp.) White Co. Dept. of Hwy. (Rt. 2) White Co. Dept. of Hwy. (Rt. 8) White Co. Dept. of Hwy. (Rt. 3) White Co. Dept. of Hwy.	Ashland Oil & Refining Company Central Pipe Line Company Ashland Oil & Refining Company R. Hal Compton Cr. Oil Proh. Co.	04-10-48 09-18-47 01-08-51 09-11-40		•
112-193-0805	(Enfield Twp.) White Co. Dept. of Hwy.	Ashiand Oli & Refining Company	-		٠
112-193-0807 112-193-0807 112-193-0807 112-193-0807 112-193-0807 112-193-0807 112-193-0807	(Gray Twp.) Widlok, Effect B., et al Wiley, Fried D., et al Williams, Floyd & Marilyn Williams, Norman W. Williams, Norman W. Williams, Roger & Cora E. Winter, Ernost E. & Alma	Sohlo Corporation Ashland Oil & Refining Company Ashland Oil, Inc. Wabash Pipe Line Co. R, Hal Compton Cr. Oil Proh. Co. Ashland Oil & Refining Company	09-25-40 03-25-55 10-17-79 02-25-41 07-10-40 06-30-58	159 203 270 161 169 212	230 256 624 133 556 135
112-193-0807 112-193-0807 112-193-0807 112-193-0807 112-193-0807 112-193-0807	Winter, Mary L. Wilson, Fay M. & Emma Wilson, Raligh C. & Julia F. Williams, Floyd & Marilyn Zieren, James J., Yrustee	Ashland Oil & Refining Company Ashland Oil & Refining Company Ashland Oil & Refining Company Ashland Oil, Inc. Ashland Oil, Inc.	06-26-58	212 167 216 274 283	1319 308 97 575 780
			•		
White 18					
	- •	· ·		•	
		· · · ·			
		· ·			
\$ ·	•	•			
_					
•	î •			•	

·

· · ····· ...

.

٠ ,

•

.

• . • ·

. • All pipelines laid hereunder by the Grantee shall be buried to such a depth as not to interfere with the ordinary cultivation of said land insofar as said right-of-way may be cultivated so as not to interfere with the rights hereby granted.

TO HAVE AND TO HOLD said easements, rights and rights-of-way unto R. Hal Compton Crude Oil Purchasing Co., its successors and assigns, so long as the same shall be useful for the purposes desired by Grantee, and it is specifically understood that this agreement shall be binding upon the heirs, representatives, successors and assigns of the parties hereto.

WITNESS Our hands this 2nd day of July, 1940.

...H. M. Adams.....

C.C. Morriel, Recorder.

The State of Illinois,) County of White.

Before me, John Britton, a Notary Public in and for White County, Illinois, on this day personally appeared H. M. Adams and Nora O. Adams, his wife, known to me to be the persons whose names are subscribed to the foregoing instrument, and acknowledged to me that they executed the same for the purposes and consideration therein expressed.

Given under my hand and seal of office this 14th day of August, A. D. 1940.

My Commission expires: (JOHN BRITTON) (NOTARY FUBLIC) Nov 3, 1943. (WHITE CO., ILL.) Illinois.

See assynt. Vol. 185 page 168.

RIGHT OF WAY #8099

Filed for record January 2, 1943 at 8:42 o'clock A. M.

dee Deed Val. # 347 pg. 185-196

* * * * * * * * * * * * * * * *

WILLARD ALLEN & Wf.

R. HAL COMPTON CRUDE OIL FURCHASING COMPANY

The State of Illinois,) County of White.)

KNOW ALL MEN BY THESE FRESENTS: That the undersigned, Willard Allen and Gladys Allen, his wife, hereinafter called Grantor (whether one or more) for and in consideration of the sum of \$14,00 Rodage (& 4.75 Damages) DOLLARS, cash in hand paid by M. B. Smith (By Draft), the receipt of which is hereby acknowledged, hereby grant and convey unto R. Hal Compton Crude Oil Purchasing Co., hereinafter called Grantee, its successors and assigns, theright of way, from time to time, to lay, construct, reconstruct, replace, renew, maintain, prepare, operate, change the size of and remove pipes and pipe lines for the transportation of oil, petroleum, or any of its products, gas, water, salt water and other substances, or any of them, and/or the right to erect and maintain telephone, telegraph, power and electric lines on said right of way over said premises without additional cost, but in case more than one pipe line is laid under this grant, atany time the same consideration stated shall be paid for each line so laid, after the first line, over, through, upon, under and across all that certain land situated in White County, State of Illinois containing 40 acres, more or less, being.....of the..... Survey. Said tract of land is bounded on the North by land claimed by On the East by land claimed by On the South by land claimed by..... On the West by land claimed by..... and is further described as follows: The North-East Quarter (1/4) of the South-West Quarter (1/4)of 34 Township 5-South, Range 8-East.

169/566

The Grantor shall have the right to fully use and enjoy the above-described premises, except as to the rights given to Grantee herein, and the Grantee hereby agrees to pay any damages which may arise to crops, timber, fences or buildings of said Grantor from the exercise of the rights herein granted. The Grantee herein shall have the right to select the route of said pipelines and to do and have whatever may be requisite or useful for the enjoyment of the rights herein granted, including the right of ingress and egress to and from said land, for the purpose of laying, maintaining, repairing and restoring said pipelines and said telephone, telegraph, power and electric lines, and for removing the same when desired by the Grantee.

All pipelines laid hereunder by the Grantee shall beburied to such a depth as not to interfere with the ordinary cultivation of said land insofer as said right-of-way may be cultivated so as not to interfere with the rights hereby granted.

TO HAVE AND TO HOLD said easements, rights and rights-of-way unto R. Hal Compton Crude Oil Purchasing Co., its successors and assigns, so long as the same shall be useful for the purposes desired by Grantee, and it is specifically understood that this agreement shall be binding upon the heirs, representatives, successors and assigns of the parties hereto.

WITNESS Our hands this 11th day of Sept., 1940.

....Willard Allen.....

The State of Illinois, County of White

Before me, John Britton, a Notary Public in and for White County, Illinois, on this day personally appeared Willard Allen and Gladys Allen, his wife, known to me to be the persons whose names are subscribed to the foregoing instrument, and acknowledged to me that they executed the same for the purposes and consideration therein expressed.

Given under my hand and seal of office this 21st day of September A. D. 1940.

(JOHN BRITTON) (NOTARY PUBLIC) (WHITE CO., ILL.)

...John Britton..... Notary Public in and for White County, Illinois

See asigns. Vol. 185 page 168.

RIGHT OF WAY #8100 See Deed #349, Pg 185-196 Filed for record January 2, 1943 at 8:44 o'clock A. M.

V. C. HILLYARD & WIFE TO R HAL COMPTON OPTIME OF

C. Marsis, Recorder.

R. HAL COMPTON CRUDE OIL FURCHASING COMPANY The State of Illincis,)

County of White.

KNOW ALL MEN BY THESE PRESENTS: That the undersigned, V. C. Hillyard and Lenora Hillyard, his wife, hereinafter called Grantor (whether one or more) for and in consideration of the sum of \$1.00 per Rod DOLLARS, cash in hand paid by....., the receipt of which is hereby acknowledged, hereby grant, and convey unto R. Hal Compton Grude Oil Purchasing Co., hereinafter called Grantee, its successors and assigns, the right of way, from time to time, to lay, construct, reconstruct, replace, renew, maintain, prepare, operate, change the size of and remove pipes and pipe lines for the transportation of oil, petroleum, or any of its products, gas, water, salt water and other substances, or any of them, and/or the right to erect and maintain telephone, telegraph, power and electric lines on said right of way over said premises without additional cost, but in case more than one pipe line is laid under this grant, at any time, the same consideration stated shall be paid for each line so laid, after the first line, over, through, upon, under and across all that certain land situated in White County, State of Illinois, containing

initia anto anto anto anto anto anto a		B 216 104
GHT OF WAY. Filed for	Record July 24 19.59 at 1:50 O'clock P. M. A # 73	սազերթադահուման առուրման է
we week rate for	Record JULY 24 19.59 at 1:50 O'clock P. M. # 73	Recorder.
	RIGHT OF WAY	
AND IN CONSIDER	TION OF CHE	DOLLARS
Bod when such grout	CHE d Edith M. Staley, his wife paid, the receipt of which is hereby acknowledged, and the further consideration of <u>50</u> whall be used or occupied,	centa
Norris City, Ill.		
		, Grantors,
eby grant to <u>ASHLA</u>	NE OIL & REFINING GO., ASHLANE, KY, , grantee its successors or assigns,	
rom time to time lay, r	naintain, operate and remove pipe lines for the transporation of oil, undersect, variation, operate	PERTREDUCTION CONTRACTOR
nship, Range <u>5 S 8E /</u>	Ethesamershall bedound access approver and through <u>their</u> lands, situated in Enfi <u>4 65. EE</u> . Section-2. <u>4.35.</u> White County, State of Illinois, bounded and desc	
ine to run along We:	st side of West 1/2 of the Northoast 1/4 of Sec. 0 and in communes of a	;
	1/4 CI 380 55, 52, 62 & 65, 65, Whate Co, 111,	74 OI 34
reement not revoki ;reement not revoki	2 - 65. 8E. an additional pipeline. ng Old agreement from Kingwood Oil Co. of year 1940. This Agreement for .	one pipeline only.
		-
	8. Mart #247 00 185-1912	
	See Deed #347 pg 185-196	
i ingress and egress to a nises, except for the pu	and from the same. The said grantor <u>s</u> , <u>their</u> heirs or assigns to fully use and rpose hereinbefore granted to the said grantee, which hereby agreesto pay any damages wh	l enjoy the said ich may arise to
is and lences from layin	ig, maintaining, operating and removing said pipe antidelegraphic delegroup lines; said ascertained and determined by three disinterested persons, one thereof to be appointed by the	damages if not
heir heirs or assign	s, one by the said grantee, its successors or assigns, and the third by the two so appointed s	hne hiezeroje za
award of such persons s	hall be final and conclusive. And the said grantee, its successors or assigns, is further grante	ed the right from
ntee, the amount of whit	size of its pipes, the damages, if any, to crops and fences in making such change, to be p ch damages is to be ascertained as above provided. Any or all pipe lines covered by this gran	nt will be buried
ow plow depth upon requ	est of grantor. Should moneyheateone pipe line be laid under this grant the said grantee, i	ts successors or
for 3" <u>75</u> cent	grantors <u>their</u> heirs or assigns at the rate of <u>scorts per red for 27 50</u> is per rod for 4" and <u>scorts</u> cents per rod for for so laid.	cents per
The said grantor obtain	ned title to said land by from	
·····	dated, 1, recor	
re-Circuit-Cherkostotinos	at construct in Volume of at	page
WITNESS	hand - this 20 day of July A. D. 19	59
ed, sealed and delivered		(SEAL)
••••	Edith N. Staley	
		· · · · ·
		· ·
TE OF ILLINOIS.	IKLINONSKERRMXREXACKNOWLEDGMENT	
NTY OF <u>White</u>	\$8.	
. <u>W. D. Farr</u>	wabash actin nar, a Notary Public in and for sai	Tran & for White Co.
aforesaid, to hereby c		V
•		~.
	personally known to me to be the same person S whose names are subscribed to	-
ARMER) PUBLIC)	instrument, appeared before me this day in person and acknowledged that <u>they</u> significant	
CUNTY, ILLENOIS)	free and voluntary act, for the uses and purposes therein set forth.	
	,	
	W, D. Farmer	
	N	otary Public.
andra andra andra a cara da ser esta de la serie de la serie de la serie de la serie de la serie de la serie d	ೆ ಎಲ್ಲಿ ಸ್ವಾಲಕ್ ಕಾರ್ಯಕ್ರಿ ಕಾರ್ಯಕ್ರಿ ಕಾರ್ಯಕ್ರಿ ಸಂಸಾಧ ಸಂಗತ್ತರವರು ಕುಟ್ಟು ಮುಂದು ಸಂಗ್ರಾಮಕ್ರಿ ಕ್ರಮಕ್ರಿ ಸ್ಥಾನವರ್ಷ ನಾಡುಗಳ ಸಂಪತಿಸುವಂದು ಸಂಸ್ಥೆ ಸಂಪತಿಸಿದ್ದರೆ.	անահում տուպիր ապարցություն էլը։ էլ է է է է է է է է է է է է է է է է է է
		· · · · · · · · · · · · · · · · · · ·

Easement No. <u>96-346-42</u> Exchange No. 5419 Exchange No. 5419 Order No. 3F001AC Located Private X Highway Acct. Code 2423-20 Linear Length <u>2640:</u> Ft. Co. Statement Date <u>0/26/96</u>

State of Illinois SS NO. 050 White County SS NO. 050 This instrument was filed for record the 7 day of 0.4419 7241 (0:42 o'clock A.M. and recorded in Wi.3712 of Act Page 51-52

.

white Courty, IL

Instrument Prepared By: AC Preparen oy: Andrew W Mitchell 208 W Union Marion IL 62959 Address Tel. No. 618/997/0248

After Recording: Return To: Right of Way Administrator GTE North Incorporated 1312 E. Empire Street Bloomington, IL 61701

EASEMENT GRANT

• ... • • • • •

.

For good and valuable consideration.

For good and valuable consideration. JOYCE FRYNIRE Grantor (s), hereby grants, conveys, and warrants unto GTE North incorporated, Grantee, its successors and assigns the prepetual right, privilege, easement and authority to construct, operate, patrol and maintain its communication lines, including the necessary underground cables, wires, conduits, markers and appurtenances upon, over, under and across the land hereinafter described, some of which said land may be included in the public highway, to form a part of a communication system to be owned and operated by said corporation, its successors right to trim now and hereafter all brush and trees along the said land and the property of the undersigned over which this easement is granted and the location of the lines to be constructed thereon are described as follows: THE REPORT OF A JOYCE FRYMIRE

WHITE SECTION 21/TOWNSP	County, 11 linois. TP 5 SOUTH/RANGE 8 EAST	PARCEL #	EN1-035-12 EN1-035-13	0270	051
NWI SWI. 40 AC M/	& SWE SWE 40 AC M/L				
THE BURIED FACTLE	TIES SHALL BE PLACED ON WIDTH ADJACENT TO & PARA	PRIVATE RIG	HI OF WAY WITHI	N A SIXILEN	TUNE-
	OF WAY LINE OF SI RIE D	45		LINE AND PAR	ALCEL

UNHAGE CLAUSE SHALL APPLT TO THE INITIAL CONSTRUCTION AND ANY MAINTENANCE THERE-AFTER


THE UNNERSTENANTS AND/UR EMPLOYEES SHALL NUT BE HELD LIABLE FUR ACCIDENTAL DMAAGE TO SATO FACILITIES

Page 1 of 2

Deed Vol. # 370, pg. 57 - 52

This Easement Grant includes the perpetual right to place, replace, operate, and main-tain additional communication lines and appurtenances, subsequent to those initally installed. Grantee shall not place such additional communication lines and appurte-nances until after Grantor has been consulted with, and duly notified. Grantee will reimburse Grantor for crops damaged at the current sealed or market prices. Grantee will be responsible for restoration of damaged drainage tiles, land-scape, and any other items of property damaged by Grantee. Witness his/her/ their hand and seal this 30% day of September A.O. 19⁹⁶ lo_{u} - Xb SEAL Witness GRANTOR JOYCE FRYMLRE SEAL Witness GRANTOR Grantor's BOX 4 Address RR#2/ENFIELD (L 62835 Tel. No. (Street) (City) (Zip Code) State of Illinois 052 0270 - County of White Andrew W Mitchell "a Notary Public in for said County and State, A.D. 19_96 Given under my hand and notorial seal this 30H day of September Notary Public 6 0 10 "OFFICIAL SEAL" David L. Stanley Notary Public, State of Illinois My Commission Expires 6/22/97 Notary Stamp received via U.S.Mail: Yes Date 19_ No XX Page 2 of 2

ļ



••

,

RIGHT-OF-WAY EASEMENT

NO 291

• • •

KNOW ALL MEN BY THESE PRESENTS:

TRANSPER, AND CONVEY UNTO THE GRANTEE ITS SUCCESSOR AND ASSIGNS, A PERFETUAL BASEMENT WITH THE RIGHT TO ERECT, CONSTRUCT, INSTALL, AND LAY, AND THEREAFTER USE, OPERATE, INSPECT, REPAR, MAINTAIN, REPLACE, AND REMOVE A ______RURAL WATER SUCH Y SYSTEM ______OVER, ACROSS, AND THROUGH THE LAND OF THE GRANTER STRUATED

IN______UIDTE_____COUNTY, STATE OF HLENOIS, SAID LAND BEING DESCRIBED AS FOLLOWS: _______A SKEES IN Societies Charge of the Sections of Society 35, Township 5 Societ, Ranse 5 Ease, of the Third Prioritial Meridian, While County Linds, ______TOODTHER WITH THE RIGHT OF DIGRESS AND EGRESS OVER THE ADJACENT LANDS OF THIS ORANTOR, ITS SUCCESSORS AND ASSIGNS, FOR THE PURPOSE OF THIS EASEMENT.

THE SIDE LINES OF SAID EASEMENT ARE DESCRIBED AS FOLLOWS:

VEL 0379PLE195

The South line of mid assumes being the South line of the add Southeast Quester of the Southwast Quester of Southeast A. and the Orantor's South line. The Murch line of and examines being a line 20 feet distant measured properties and North of the North right-of-way line of the soluting Run-West police road which line along the South line of the mid Southeast Quester of La Southeast Quester of Southeast A. The line line of old examines being the Run line of the add Southeast Quester of the solution 34, and the Grantor's East line. The West line of mid examines being a line SOO fost East of the West line of the mid Southeast Quester of Southeast Quester of Southeast The West line. Also, a 10 feet wide temporery construction measured bying adjacent to and North of the provincely described preparationses.

Granter shall pay Granter resonable orap decays reading than bying, installing, construction, evaning, or universation of wid water like(s). Granter within a reasonable time, dual remove wid provines to its smallfield at it was prior to the stepmenessing of Granter's operations to key, leadil, according, and, or emission the said water like(s) on mid provines.

Deed Dee # 379, 99-195-196

THE CONSIDERATION HEREMAROVE RECITED SHALL CONSTITUTE PAYMENT IN FULL FOR ANY DAMAGES TO THE LAND OF THE GRAVICE, ITS SUCCESSORS AND ASSIGNS, BY REASON OF THE DISTALLATION, OPERATION, AND MAINTENANCE OF THE STRUCTURES OR INFROVEMENTS REFERRED TO HEREIN. THE GRAVITEE COVENANTS TO MAINTAIN THE EASEMENT IN GOOD REPAIR SO THAT NO UNREASONABLE DAMAGE WILL RESULT FROM ITS USE TO THE ADJACENT LAND OF THE GRANTOR, ITS SUCCESSORS AND ASSIGNS. THE GRANT AND OTHER PROVISIONS OF YHIS EASEMENT SHALL CONSTITUTE A COVENANT SUMMING WITH THE LAND FOR

THE BENEFIT OF THE GRANTER, ITS SUCCESSORS AND ASSIGNS.

IN WITNESS WHEREOF, THE GRANTORS HAVE EXECUTED THIS INSTRUMENT THIS 27 DAY OF ______ 1+96.

Bladys B. Cillen ISEAN, by: Damy J. Cillen P.O.A. Mary J. allen (SEAL) Diana L. allen SEAL) (SEAL)

ACIONOWLEDGMENT

STATE OF ILLINUIS

۰,

COUNTY OF WHITE

L JOHN E. HUGH

)) 55:

L. JEHNE E. HUGHET ANOTARY PUBLIC, DO HEREEY CERTIFY THAT GLADYS B. ALLEN AND GARY J. ALLEN - D. ANNA LALLEN PERSONALLY RIVEY TO BE THE SAME PERSONS WHOSE NAMES ARE

 \leq

SUBSCRIBED TO THE FOREOODIO INSTRUMENT, APPEALED BEFORE HE THIS DAY IN PEASON AND ACKNOWLEDGED THAT THEY SIGNED, SEALED AND DELIVERED THE SAID INSTRUMENT AS THEIR FREE AND VOLUNTARY ACT. FOR THE USES AND FURPOSES THEREIN SET FORTH


GIVEN UNDER MY HAND AND OFFICIAL SEAL THIS 27 DAY OF DEC. 1996 NOTAN BRUBLIC

NY COMMISSION EXPIRES: 11/12/96

WCL 0379PASE 196

OFFICIAL SEAL JOHN E HUGHES y Public, State of Illings minister Expires 11/12/2/7/5

,



RIGHT-OF-WAY EASEMENT

NO 292

;

15 0.5

KNOW ALL MEN BY THESE PRESENTS:

THAT IN CONSIDERATION OF ONE DOLLAR (\$1.00) AND OTHER GOOD AND VALUABLE CONSIDERATION PAID TO GARY ADE ALLEN AND DIANA L ALLEN BEREDIAFTER REFERED TO AS GRANTOR, BY

BROWNSVELLE WATER PROJECT PHASE 1_HEREINAPTER REPERAED TO AS GRANTEE, THE RECEIPT OF WHICH IS HEREBY

ACKNOWLEDGED, THE GRANTOR DOES HEREBY GRANT, BARGAIN, SELL, TRANSFER, AND CONVEY UNTO THE GRANTER ITS SUCCESSOR AND ASSIGNS, A PERFETUAL EASEMENT WITH THE RIGHT TO ERECT, CONSTRUCT, INSTALL, AND LAY, AND THEREAFTER USE, OPERATE, INSPECT, REFAIR, MAINTAIN, REPLACE, AND REMOVE A <u>RUBAL WATER SUPPLY SYSTEM</u> OVER, ACROSS, AND THROUGH THE LAND OF THE GRANTOR SITUATED IN<u>STITUE</u>, COUNTY, STATE OF ILLINDIS, SAID LAND BEING DESCRIBED AS FOLLOWS:

A new of the Southern of the Southern Owner of Southern D. Towners of South Report Level of the Third Principal Modeline. White Courty Illiumi _______TOOETACR WITH THE REALT OF INGRESS AND ECRESS OVER THE ADJACENT LANDS OF THE GRANTOR, I'M SUCCESSORS AND ASSIGNS, FOR THE FURDOSE OF THIS EASEMENT.

THE SIDE LINES OF SAID EASEMENT ARE DESCRIBED AS FOLLOWS:

VOL 0379PACE 197

The South-line of and examinet losing the South line of the and Southward Querter of the Southward Querter of Section 34, and the Grenter's South line. The North line of and examinet losing a line 20 fest distant measured perpendicular to and North of the North right-of-way line of the mixing Run-West public road which lice along the South line of the sold Southward Querter of the Southward Querter of Section 34. The West line of the mixing Run-West the West line of the mixi Southward Querter of the Southward Querter of Section 34, and the Grenter's South line. The South of and document losing a line 300 feet Sect of the West line of the Southward Querter of Southward Querter of Southon 34, and the Grenter's East line. Also, a 10 feet wide temporery construction measured lying of present to and North of the previously described perpendicul estimated.

Oranies shall pay Grantee reasonable copy damages consisting from loying, installing, construction, eventing, or assistenance of mid water time(s). Gracies within a reasonable time, shall reasons mid prantime to be excision as it was prior to the consense examt of Canatarie operations to key, install, construit, area, or maintains the unit water line(s) do and preaches

Live is to be layed 10' from the dikh at need and any damages canned to basement or driveway by the house it to be repaired at no our to the land a homeowner. Aga. Dola. a. P. H. Stay as close to reading & dich as pumble. Dead Ud. # 379, 18 193-

THE CONSIDERATION HEREINABOWS RECITED SHALL CONSTITUTE PAYAGINT IN FULL FOR ANY DAMAGES TO THE LAND OF THE GRANTOR, IFS SUCCESSORS AND ASSIGNS, BY REASON OF THE INSTALLATION, OPERATION, AND MAINTENANCE OF THE STRUCTURES OR IMPROVEMENTS REFERRED TO HEREIN. THE GRANTEE COVENANTS TO MADITAIN THE EASEMENT IN GOOD REPAIR SO THAT NO UNREASONABLE DAMAGE WILL RESULT FROM ITS USE TO THE ADJACENT LAND OF THE GRAMTOR, ITS SUCCESSORS AND ASSIGNS. THE GRANT AND OTHER PROVISIONS OF THIS EASEMENT SHALL CONSTITUTE A COVENANT RUNNING WITH THE LAND FOR

THE BENEFIT OF THE GRANTER, IT'S SUCCESSORS AND ASSIGNS.

bess whereof, the grantors have executed this distribution this 27 day of \underline{Dec} . $\hat{\boldsymbol{\mathcal{L}}}$ <u>a.</u> (SEAL) a. C C (SEAL)

)

ACIONOWLEDGMENT

Diana L. allen

STATE OF ILLINOIS

ŕ

) \$**s**: COUNTY OF WHITE >

L. JOHN E. HUGHES ANOTARY PURLIC, DO HEREBY CERTIFY THAT GARY SOE ALLEN AND DIAND L ALLEN PERSONALLY KNOWN TO ME TO BE THE SAME PERSONS WHOSE NAMES ARE SUBSCRIBED TO THE FOREGOING INSTRUMENT, AFFEARED BEFORE ME THIS DAY IN FERSON AND ACKNOWLEDGED THAT THEY SIGNED, SEALED AND DELIVERED THE SAID INSTRUMENT AS THEIR FREE AND VOLUNTARY ACT, FOR THE USES AND PURPOSES THEREIN SET FORTH,

Dec GIVEN UNDER MY HAND AND OFFICIAL SEAL THIS 27 DAY OF

MY CONDUSSION EXAMPLES . 11/12/2000

OFFICIAL SEAL JOHN E. HUGHES Notery Public, State of Wincis Sty Commission Extrem: 11/12/2000

<u>19 9 6.</u>

8.4

TARY P

(SEAL)

1976.


(SEAL)

INTERIO

VEL 0379PAGE198

0

0



RIGHT-OF-WAY EASEMENT

NO. 284

KNOW ALL MEN BY THESE PRESENTS:

THAT IN CONSIDERATION OF ONE DOLLAR (\$1.00) AND OTHER GOOD AND VALUABLE CONNIDERATION PAID TO EDITH N. STALEY ANYACANKY EDITH STALEY AND LARRY E. STALEY _____ NOREMAFTER REFERED TO AS GRANTOR, BY BROWNSVILLE WATER PROJECT PHASE I__HEREINAFTER REFERRED TO AS GRANTER. THE RECEIPT OF WHICH IS HEREINY

ACKNOWLEDGED, THE GRANTOR DOES HEREBY GRANT, BARGAIN, SILL, TRANSFER, AND CONVEY UNTO THE GRAVIEE ITS SUCCESSOR AND ASSIGNS, A PERPETUAL BASEMENT WITH THE RIGHT TO BRECT, CONSTRUCT, INSTALL, AND LAY, AND THEREAFTER USE, OPERATE, INSPECT, REPAIR, MAINTAIN, REPLACE, AND REMOVE A ________ RURAL WATER SUPPLY SYSTEM _______ OVER, ACROSS, AND THROUGH THE LAND OF THE ORANTOR SITUATED IN _______ WHITE ______ COUNTY, STATE OF HILDINGS, SAID LAND BEDIG DESCRIBED AS FOLLOWS:

Land Bears Deer Need as fullows: ...A BELOINE Southers Quester of the Southers Quester with Southers Querter of the Southers Querter of Session 31. Tourship 5 South East, of the This load Priorical Meridian, White Creaty, Illinois..., TUGETHER WITH THE AUGHT OF DIGRESS AND BORESS OVER THE ADJACENT LANDS OF THE GRANTOR, ITS SUCCESSORS AND ASSIGNS, FOR THE PURPOSE OF THIS EASEMENT. nahin 3 South, Renor 8

THE SIDE LIVES OF SAID EASEMONT ARE DESCRIBED AS FOLLOWS:

VOL 0379PACE181

.

.....

The South line of mid comment being the South line of the mid Southware Quarter of the Southwart Quarter and the Southwart Quarter of the Southwart Quarter of Southeas Quarter is South line. The North line of mid commisse being a line 30 feet diamet measured perpendicular to and North of the North right-of-way line of the extension games public cool which line along the South line of the and Southwart Quarter of Southwart Quarter of Southwart Quarter of the Southwart Quarter of the Southwart Quarter of the Southwart Quarter of Southwart Quarter of Southwart Quarter of Southwart Quarter of Southwart Quarter of Southwart Quarter of Southwart Quarter of the Southwart Quarter of Southwart Quarter of Southwart Quarter of Southwart Quarter of Southwart Quarter of Southwart Quarter of the Southwart Quarter of Southwart of Southwart Quarter of Southwart Quarter of Southwart Quarter of Southwart of Southwart of Southwart of Southwart of Southwart of Southwart Quarter of Southwart Quarter of Southwart of Southwart Quarter of Southwart Quarter of Southwart of So

ed as 2x

· · · · · · · · · · · · · · · ·

rent, an exercise venture as sources. The South line of mid exercise being the Earth line of the and Southeast Querter of the Southeast Querter of Section 3.5, and the Gramor's South line. The North line of mid exercises being a line 20 first distant summand perpendicular to and North of the North right-of-way line of the cointing East West public read which line slong the South line of the tuid Southeast Querter of the Southeast Querter of Section 3.8. The West Rep of and examines being

Deed Ud. # 379, 19-181-182-

the West live of the said South at Quarter of the Southwest Quarter of the of Section 15, and the Grantor's West line. The East line of mid a being a line \$40 Sect East of the West Line of the mid Southeast Quarter of the Southeast Quarter of Section 35, and the Oranzo's East line. Also, a 10 feet wide supportery economication encount bying adjacets to and North of the previously described perpetual encount HH.

Ormose shall pay Ormstor reasonable error damages reacting from laying, installing, accessmation, erroring, or mainsenance of acid water Europy, Ormstee within a reasonable time, shall restore said premises to its correlation as it was prior to the encrosecences of Greater's operations to lay, install, ure, event or engintain the said water listic) of said premium.

THE CONSIDERATION REPENABOVE RECITED SHALL CONSTITUTE PAYMENT IN FULL FOR ANY DAMAGES TO THE LAND OF THE GRANTOR, ITS SUCCESSORS AND ASSIGNS, BY REASON OF THE INSTALLATION, OPERATION, AND MAINTENANCE OF THE STRUCTURES OR IMPROVEMENTS REFERRED TO HEREIN. THE GRANTLE COVENANTS TO MAINTAIN THE EASEMENT IN GOOD REPAIR SO THAY NO UNREASONABLE DAMAGE WILL RESULT FROM ITS USE TO THE ADJACENT LAND OF THE GRANTOR. ITS SUCCESSORS AND ASSIGNS. THE GRANT AND OTHER PROVISIONS OF THIS EASEMENT SHALL CONSTITUTE A COVENANT RUNNING WITH THE LAND FOR

THE BENEFIT OF THE GRANTEE, IT'S SUCCESSORS AND ASSIGNS.

IN WITNESS WHEREOF, THE GRANTORS HAVE EXECUTED THIS INSTRUMENT THIS 8 DAY OF JAN 1997

EDITH N. STAlon (SEAL)

ACKNOWLEDGMENT

STATE OF ILLINOIS 2

) SS:

Vol. 0379 PAGE 182

JOHN E. HUGHES A NOTARY PUBLIC DO NEREBY CERTIFY THAT LARRY E. STALEY

AND EDITH N STALEY PERSONALLY KNOWN TO ME TO BE THE SAME PERSONS WHOSE NAMES ARE SUBSCRUBED TO THE POREGOING INSTRUMENT, APPEARED BÉFORE ME THIS DAY IN VERSION AND ACKNOWLEDGED THAT THEY SIGNED, SEALED AND DELIVERED THE SAID INSTRUMENT AS THEIR FARE AND VOLUNTARY ACT. FOR THE USES AND PURPOSES THEREIN SET FORTH,


OTVEN UNDER MY HAND AND OFFICIAL FEAL THIS _____ DAY OF _JAN

1097 E.14 \sim TARY PUBLIC

MY CONDUCTION EXPRESS 11/12/2000

OFFICIAL SEAL" JOHN E. HUGHES ary Public, State of Illinois commissionExpires: 11/12/2000

(SEAL)



NOHT-OF-WAY EASEMENT

NO. 283

- -

KNOW ALL MEN BY THESE PRESENTS:

THAT IN CONSIDERATION OF ONE DOLLAR (31.00) AND OTHER GOOD AND VALUABLE CONSIDERATION AND TO MARY SUE STALEY AWA SUBSTALEY. SAM S IEREDNATTER REFERRED TO AS GRANTOR, BY

BROWNSVILLE WATER PROJECT PLIASE I___HEREINAFTER REFERRED TO AS GRANTEE. THE RECEIPT OF WHICH IS HEREBY

ACROWLEDGED, THE GRANTOR DOES HEREBY GRANT, BARGAD, SELL, TRANSPER, AND CONVEY UNTO THE GRANTER ITS SUCCESSOR AND ASSIGNS, A PERPETUAL EASEMENT WITH THE RIGHT TO FRECT, CONSTRUCT, INSTALL, AND LAY, AND THEREAFTER USE, OPERATE, INSPECT, REPAIR, MADITAIN, REPLACE, AND REMOVE A <u>RIRAL WATER SUPPLY SYSTEM</u> OVER, ACROSS, AND THROUGH THE LAND OF THE GRANTOR SITUATED IN<u>WHITE</u> COUNTY, STATE OF ILLINOIS, SAID LAND BEING DESCRIBED AS FOLLOWS:

A set of the Species Course of the Segment Course of Seeing M. Temping 5 South Henry 5 East of the Dird Principal Mendius, White Course Manna, TOOETHER WITH THE RIGHT OF INGRESS AND EGRESS OVER THE ADJACENT LANDS OF THE GRANTOR, ITS SUCCESSORS AND ASSIGNS, FOR THE PURPOSE OF THIS EASEMENT.

THE SIDE LINES OF SAID EASEMENT ARE DESCRIBED AS FOLLOWS:

VEL 0379 PAGE 183

÷ .

The South line of noid eccentrate being the South line of the mid Southeast Quarter of the Southwest Quarter of Southeast 33, and the Grazzar's South line. The North Line of mid eccentrate being a line 20 feet distant means of performance we and North of the North right of way line of the existing Ban-West public road which line along the South lare of the mid Southeast Quarter of the Southwest Quarter of Southeast 35. The West line of the and the existing Ban-West June 540 feet East of the West line of the mid Southeast Quarter of the Southwest Quarter of Southeast 34, and the Grazzar's West line. The Hand Line of and searchers being a Line 726 feet East of the West line of the southeast Quarter of the Routhwast Quarter of Southeast 55, and the Grazzar's Bane Line.

Also, a 10 foot wide temporary construction examinant fying adjacents to and North of the previously described perpetual ensurement.

Ornesse shall pay Genetor resonable arop danages reaching from laying, installing, sonsouncies, arouting, for analyterance of sold water line(c). Grantes within a resonable time, deal restore sold pressions to its sonchiton as it was prior to the sonsonson of Grantes's operations to key, install, extenses, even or an intelle the unit water line(c) as mid provides.

Deed Ud. # 379, 18- 183-184

LO NOT DAWAGE TREES M&& YP.H.

THE CONSIDERATION HEREINABOVE RECITED SHALL CONSTITUTE PAYMENT IN FULL FOR ANY DAMAGES TO THE LAND OF THE GRANTOR, ITS SUCCESSORS AND ASSIGNS, BY REAGON OF THE INSTALLATION, OVERATION, AND MAINTENANCE OF THE STRUCTURES OR INFRIOVEMENTS REFERRED TO HEREIN. THE GRANTEE COVENANTS TO MAINTAIN THE EAREMENT IN GOOD REFAIR SO THAT NO UNREASONABLE DAMAGE WILL RESULT FROM ITS USE TO THE ADJACENT LAND OF THE GRANTOR, ITS SUCCESSORS AND ASSIGNS. THE GRANT AND OTHER PROVISIONS OF THIS EASEMENT SHALL CONSTITUTE A COVEMANT RUNNING WITH THE LAND FOR

THE BENEFIT OF THE GRANTEE, IT'S SUCCESSORS AND ASSIGNS.

IN WITNESS WHEREOF, THE GRANTORS HAVE EXECUTED THIS INSTRUMENT THIS _28 DAY OF __ DEC. 194

Mary Den Statig (SEAL) "(SEAL)

ACKNOWLEDOMENT

STATE OF ILLINOIS

1

) \$5 COUNTY OF CULLINE)

>

John E. Hugher A NOTARY MUBLIC, DO HEREBY CENTIFY THAT MARY SUE STALEY

NO PERSONALLY KNOWN TO ME TO BE THE SAME PERSONS WHOSE NAMES ARE SUBSCRIBED TO THE FOREOGING INSTRUMENT, APPEARED BEFORE ME THIS DAY IN PERSON AND ACKNOWLEDGED THAT THEY SIGNED, SEALED AND DELIVERED THE SAID INSTRUMENT AS THEIR FREE AND VOLUNTARY ACT, FOR THE USES AND FURPOSES THEREIN SET FORTH,

Ο

GIVEN UNDER MY HAND AND OFFICIAL SEAL THIS ______ DAY OF____ D VC 1996

MY COMMISSION EXPINES: 11/12/2004

"OFFICIAL SEAL' JOHN E. HUGHES ry Public, State of Illinois remission Expirem: 11/12/2000 My Co

NOTASO PUBLIC

(SEAL)

2.4

ver 0379paci 184

. *.*• ٠ State of Mincis White County SS NO. 1778 Was filled for record 1 M and reco Sided in 75% 1 RIGHT-OF-WAY EASEMENT No. 34-5-8F VOL. 128 MME 155 KNOW ALL MEN BY THESE PRESENTS: OVER, A PARI of the Southeast Quarter of the Southeast Quarter of Society 14. Trivership 5 South, Barne & East, of the Third Principal Metricina, White Count Blags__TOGETHER WITH THE RIGHT OF INCRESS AND EGRESS OVER THE ADJACENT LANDS OF THE GRANTOR, ITS SUCCESSORS idite. White County. AND ASSIGNS. FOR THE PURPOSE OF THIS EASEMENT. THE SIDE LINES OF SAID EASEMENT ARE DESCRIBED AS FOLLOWS: The South line of said essentent being the South line of the axid Southeast Quarter of the Southwest Quarter of Section 34 and the Grantor's South line. The North line of said essentent being a line 20 leet dynam measured perpendicular to and North of the North high of-way line of the existing Even-Wast public road which line stong the South line of the said Southeast Quarter of Southwest Quarter of Section 34. The Even line of said essentent being the Even Tank of the said Southeast Quarter of the Southwest Quarter of Section 34 and the Grantor's East line. The West Nae of said essentent being the West line of the said Southeast Quarter of the Southwest Quarter of Section 34 and the Grantor's East line. Also, a 10 foot wide temperary construction examines being South of and adjoining the proviously described perpetual essences. Grantee shall pay Grantee reasonable crop damages scientifing from bying, installing, construction, execting, or realmostance of said water limits). Grantee within a reasonable time, shall reason and promises to be consistent as it was prior to the commencement of Grantee's operations to key, in communit, even or maintain the task were limits) on said promises. Mise. Yel *128, Ag. 155-156 ï

STRUCTURE OR SERVICY PROPERTY AND THE SERVICE OF A STRUCTURE OF A STRUCTURE AND A STRUCTURE AND A STRUCTURE OF	BL CONSTITUTE PAYMENT IN FULL FOR ANY DAMAGES TO THE LAND OF THE BOW OF THE DETAILATION, OPERATION, AND MARTENANCE OF THE DEEK, THE GRAVITEL COMMANYS TO MARTENANCE TO MARTENANCE L, MERLIT FROM 775 USE TO THE ADJACENT LAND OF THE GRAVIOR, 173	
THE GRAMT AND OTHER PROVIDENTS OF THIS EAST BENEFIT OF THE GRANTER, IT'S SUCCESSORS AND ,	EMENT BAALL CONSTITUTE A COVENANT BUINDER WITH THE LAND FOR THE ABLENS.	
IN WITHESS WHEELEOF THE ORANTORS HAVE EXH	CUTED THE INSTRUMENT THE TO DAY OF 3" 4 201	
(R	in Mary J. Aller 1800	
·····	w Driana I. allen 15000	
GRANTOR'S MARINO ADDRESS		
332 Co. Rd. 1100 d.		
Nonais City	phone 6/8-923-2578	
	ACENOWLEDGHENT	
STATE OF BLOKO(\$)) 35:		
COUNTY OF)	VOL 128 PAGE 15.8	
SUBSCRIBED TO THE POLEODERO INSTILUMENT, AF	AT PURAC, OD NEREBY CERTIFY THAT <u>GAR Y S</u> <u>ALCEN</u> AND ALLY KNOWN TO MI TO BI THE SAME PEASONS WHERE RAMES ARE MARED REFORE HE THE DAY IN PERSON AND ACKNOWLEDGED THAT THEY MEDT AI THEIR FIELS AND VOLUNTARY ACT. FOR THE USES AND PURPOSES	
GIVEN UNDER MY HAND AND DIVINIAL SEAL TH	5 27 DAY OF JULY 2001	
	John E. Hugh	
	U NOTART PUBLIC	
HY CONSIGNION EXPRESS	U NOTARY VORICE ISEALI	
HY CONGRESSION EXPRESS	JOHN E HUGHES	
The verticities prepared by: Mark R. Scaler, America	OFFICIAL SEAL	
The verticities prepared by: Mark R. Scaler, America	Visiter OFFICIAL SEAL	
The verticities prepared by: Mark R. Scaler, America	Visiter OFFICIAL SEAL	

.

White Co., Illinois - S.S. by Paula Dozier, Clerk & Recorder Book: 2009 Page: 11614 Receipt #: 7893 Total Fees: \$20.09 Dock: 9-2510 Pages Recorded: 2 Date Recorded: 10/19/2009 1:40:51 PM

Easement (OH/UG Electric) 3/05

• ~

EASEMENT (OVERHEAD AND UNDERGROUND ELECTRIC)

KNOW ALL MEN BY THESE PRESENTS.

that John W. Williams and Karen G. Williams, husband and wife, their heirs, successors and assigns hereinafter referred to as Grantor, whether one or more and whether an individual, individuals, corporation or other legal entity, for and in consideration of the sum of One and no/100^{ths} Dollar (\$1.00) and other valuable consideration, the receipt and sufficiency of which is hereby acknowledged, does hereby grant unto ILLINOIS POWER COMPANY d/b/a AmerenIP, an Illinois corporation, its successors, assigns, licensees, agents, lessees, contractors, sub-contractors and tenants (hereinafter referred to as "Grantee"), the perpetual right and easement to install, rebuild, use, operate, add to the number of, maintain and patrol overhead and underground electric and communication line or lines, consisting of poles, guys, anchors, wires, cables, fixtures, appliances, and equipment appurtenant thereto, including above ground transformers, cabinets and pedestals, over, under, on and through the following described land, in Section 16, Township 5 South, Range 8 East, of the 3rd P.M., White County, Illinois, to-wit:

Property Description:

The Southeast Quarter of the Southeast Quarter of Section 16, Township 5 South, Range 8 East of the Third Principal Meridian, White County, Illinois.

Easement Description:

The said overhead electric facilities shall be located on or within a 15 foot wide easement strip, the centerline of which is described as follows: Beginning at a point 261 feet East of the Southwest corner thereof; thence extend North 503 feet to a point; thence underground electric facilities shall extend from said point North 280 feet to the point of termination.

together with all rights reasonably implied by and incidental to the exercise and enjoyment of said easement rights, including without limitation the right of ingress and egress to and over the above described easement area and premises of Grantor adjoining the same, for all purposes herein stated; together with the right to remove at any time and from time to time, any and all brush, bushes, trees, roots undergrowth, rock or other obstructions upon, over or under the surface of said easement area and of the premises of Grantor adjoining the same deemed by Grantee to interfere with the construction, maintenance or use of, or endanger the safety of, said line or lines; and the right to license, permit or otherwise agree to the use or occupancy of said line or lines by any other person, association or corporation for electric and communication purposes; and with the further right to remove at any time any or all of the said line or lines, and appurtenances thereto erected upon, over or under said land by virtue hereof.

Grantee shall be responsible for actual damages occurring on the herein described property as a result of the construction, operation, maintenance or repair of Grantee's facilities and shall reimburse the owner thereof for such loss or damages.

Grantor, for themselves, their heirs, successors and assigns, does hereby warrant and covenant unto Grantee (1) that it is the owner of the above described land and has full right and authority validly to grant this easement, (2) that Grantee may quietly enjoy the premises for the purposes herein stated, and (3) that Grantor will not create or permit any building or other obstruction of any kind or character that will interfere with the Grantee's exercise and enjoyment of the easement rights hereinabove conveyed.

The undersigned hereby waive and release any and all homestead and other marital rights they may have pursuant to state law.

IN.WITNESS WHEREOF, the Grantor has hereunto set its hand and seal this _____ day of _______, 2009.

Vame: John W. Williams

Karen J. Williams

STATE OF ILLINOIS SS COUNTY OF White This instrument was acknowledged before me on <u>October 19th</u>, 2009, by John and Karlen Williams Diborch A. Rohinson, Notary Public MOTANY OFFICIAL SEAL" NOTANY DEBORAH A ROBINSON SINTE OF DEBORAH A ROBINSON *****

Prepared by: Deborah Love

Return to: [

Deborah Love, Ameren Illinois Utilities, P.O. Box 460, Marion, IL 62959

	×,		FOR OFFICE USE ONLY				
SEC	TWP	RGE	QTR-QTR	QTR	PM	FACILITY NAME	
16	55	θE	SE 1/4	SE 1/4	3'd	IPM\$061612 OH/UG Elec Enfield Two	

•-- 4

WARRANTY DEED

THIS INDENTURE WITNESSETH, That the Grantons, WILLARD A. ALLEN and GLADYS B. ALLEN, individually and as hunband and wife, Route 42, Norris City, Illinois, for and in consideration of One Dollar (S1.00) and other good and valuable consideration in hand paid, CONVEY AND WARRANT to MARSHA HEALY and RAYMOND HEALY, wife and husband, not as tenants in common, but as Joint Tenants with accompanying rights of survivorship, whose address is Norris City, Illinois, 62869, the following described real estate, to-wit: WDI 301 mMi327

The North East Fourth of the South West Quarter of Section Thirty-four (34), Township Pive (5) South, Range Eight (8) East of the Third Principal Meridian, in White County, Illinois.

Grantors also convey herein all right, title and interest in the coal, oil, gas and other minerals lying in and under said real estate.

Also conveyed is an Easement and Right of Way, in common with others, for purposes of ingress, egress and regress over and across the following described real estare:

Thirty (30) Feet in regular form off the entire East side of the Northeast Fourth of the Northwest Quarter and Thirty (30) feet in regular form off the entire East side of the Southeast Fourth of the Northwest Quarter, all in Section Thirty-four (34), Township Flve (5) South, Range Eight (8) East of the Third Principal Meridian, in White County, Illinois.

SUBJECT TO existing roadways, right of ways and easements.

EXCEPT, Grantors reserve unto themselves the exclusive use, possession, enjoyment and all of the income from the above described real estate for and during the term of their natural lifetime only, including the right to receive all rents, royaltise, bonuses, advance royalties and all other income from same without regard to the Illinois Principal and Income Act for and during their natural lifetime. Also, Grantors reserve the right to execute Oil and Gas Leases, Coal Leases, Division Orders, Transfer Orders and any and all other documents pertaining to said real estate during their lifetime without the necessity of Grantees, their heirs, successors and assigns having to Consent to same and having to sign or execute same even though same may extend for a period of time beyond the lifetime of any or all parties to this conveyance.

Grantors shall pay all real estate taxes on the lands herein conveyed during the term of their life estate.

Que Voco 301 Page 327-328

terment under proviniene of persepreptiv. Announce factions de banternen Tropplan den forstan Tropplan den forstan Fill (D. F. Spindung)

....

situated in White County, Illinois, hereby releasing and waiving all rights under and by virtue of the Homestead Exemption Laws of the State of Illinois.

۰.

Dated this 10th day of June, 1988.

•

.

vol. 301 mar 328

STATE OF ILLINOIS

٠.

ł.

۰.

÷.,

COUNTY OF White SS.

I, the undersigned, a Notary Public, in and for said County and State aforesaid, DO HEREBY CERTIFY that Willard A. Allen and Gladys B. Allen, individually and as husband and wife, personally known to me to be the same persons whose names are subscribed to the foregoing instrument, as having executed the same, appeared before me this day in person and acknowledged that they signed, scaled and delivered the said instrument as their free and voluntary act for the uses and purposes therein set forth, including the release and waiver of the right of homestead.

Given under my hand and Notarial Seal this 10^{42} day of June, 1988,

E. Ryan Public Mary

My Commission Expires:

THIS INSTRUMENT PREPARED BY: STANLEY LAW OFFICE P.O. BOX 3; 114 SOUTH WALNUT STREET CARMI, IL. 62821 PH: (618) 382-7388 While County


This instrument was liked for second the 10 and officer 188 al dist officer Madd recorded in Vol. 301 of Decar Patr. 327:328 Hundle Control Second White to the term

۰.

.. . .

.......

ł.



THE GRANTORS, LARRY STALEY AND LEONA STALEY, of the County of Wayne and State of Illinois; for and in consideration of the sum of TEN DOLLARS AND OTHER GOOD AND VALUABLE CONSIDERATION, in hand paid, CONVEY and WARRANT to the GRANTEES, JOHN AND KAREN WILLIAMS, of the County of WHITE, State of Illinois, the following described real estate to wit:

TRACT 1:

The Southwest Quarter of the Southeast Quarter of Section 35, Township 5 South Range 8 East of the Third Principal Meridian, White County, Illinois. Also, the Southeast Quarter of the Southwest Quarter of said Section 35, Township 5 South, Range 8 East.

EXCEPT the following:

A part of the Southeast Quarter of the Southwest Quarter of Section 35, Township 5 South, Range 8 East of the Third Principal Meridian, White County, Illinois, being more particularly described as follows: Commencing at the Southwest corner of said Southeast Quarter of the Southwest Quarter; thence Easterly along the South line of said Southeast Quarter of the Southwest Quarter, a distance of 726.0 feet to the point of beginning: thence North. a distance of 259.0 feet; thence East parallel with the South line of said Southeast Quarter of the Southwest Quarter a distance of 260 feet; thence South a distance of 259 feet to a point on the South line of said Southeast Quarter of the Southwest Quarter; thence West along the South line of said Southeast Quarter of the Southwest Quarter a distance of 260 feet to the point of beginning.





AND EXCEPTING: Commencing at the Southwest Corner of the Southeast Quarter of the Southwest Quarter; thence East 540 feet along the South Line of the Southeast Quarter of the Southwest Quarter; thence North 259 feet; thence East 186 feet; thence North to the North line of the Southeast Quarter of the Southwest Quarter; thence West along the North line to the Northwest Corner of the Southeast Quarter of the Southwest Quarter; thence South along the West line of the Southeast Quarter of the Southwest Quarter; thence South along the West line of the Southeast Quarter of the Southwest Quarter, to the point of beginning, containing twenty-one (21) acres, more or less,

AND EXCEPTING: AND EXCEPTING: A part of the Southeast Quarter of the Southwest Quarter of Section 35, Township 5 South, Range 8 East of the Third Principal Meridian, White County, Illinois, being more particularly described as follows: Commencing at the Southwest corner of said Southeast Quarter of the Southwest Quarter; thence easterly along the South line of said Southeast Quarter of the Southwest Quarter, a distance of 540 feet to the point of beginning; thence North, a distance of 259 feet; thence East parallel with the South line of said Southeast Quarter of the Southwest Quarter a distance of 186 feet; thence South a distance of 259 feet to a point on the south line of said Southeast Quarter of the South line of said Southeast Quarter of the south line of said Southeast Quarter of the south line of said Southeast Quarter of the south line of said Southeast Quarter of the south line of said Southeast Quarter of the south line of said Southeast Quarter of the south line of said Southeast Quarter of the south line of said Southeast Quarter of the south line of said Southeast Quarter of the south line of said Southeast Quarter of the south line of said Southeast Quarter of the Southwest Quarter; thence west along the south line of said Southeast Quarter of the Southwest Quarter a distance of 186 feet to the point of beginning.

All situated in the County of White, State of Illinois.

TRACT 2:

The South East Fourth of the North East Quarter of Section Two (2), Township Six (6) South, Range Eight (8) East of the Third Principal Meridian, in White County, Illinois.

The West One-Half of the Northeast Quarter of Section 2, Township 6 South, Range 8 East of the Third Principal Meridian, White County, Illinois;

EXCEPT the following:

A part of the Northwest Quarter of the Northeast Quarter of Section 2, Township 6 South, Range 8 East of the Third Principal Meridian, White County, Illinois, being described as follows:

Commencing at the Southeast corner of the said Northwest Quarter of the Northeast Quarter of Section 2; thence North 00 degrees 14 minutes 54 seconds East on an assumed bearing along the East line of the said Northwest Quarter of the Northeast Quarter a distance of 8.61 feet to an iron pin and the point of beginning; thence continuing North 00 degrees 14 minutes 54 seconds East a distance of 277.39 feet to an iron pin; thence South 89 degrees 52 minutes 04 seconds West parallel with the South line of the said Northwest Quarter of the Northeast Quarter a distance of 435.00 feet to an iron pin; thence South 00 degrees 14 minutes 54 seconds West parallel with the East line of the said Northwest Quarter of the Northeast Quarter a distance of 277.39 feet; thence North 89 degrees 52 minutes 04 seconds East parallel with the said South line of the Northwest Quarter of the Northeast Quarter a distance of 435.00 Feet to the point of beginning. Said tract containing 2.77 acres, more or less, in accord with the plat attached hereto and made a part hereof.

AND Subject to:

A 30 foot wide easement over, under and across a part of the Northwest Quarter of the Northeast Quarter of said Section 2 being described as follows:

The East line of said easement being the East line of the said Northwest Quarter of the Northeast Quarter of Section 2; the West line of said easement being a line 30 feet Distant measured perpendicular to and West of the said East line of the Northwest Quarter of the Northeast Quarter; the North line of said easement being the South right-of-way line of the existing East-West public road which lies along the North line of the said Northwest Quarter of the Northwest Quarter of the Northwest Quarter of the Northeast Quarter of the Northeast Quarter; the South line of said easement being a line 286.00 feet North of the South line of the said Northwest Quarter of the Northeast Quarter, and coinciding with the North line of the previously described 2.77 acre tract.

AND EXCEPTING ; A part of the Northwest Quarter of the Northeast Quarter of Section 2, Township 6 South, Range 8 East of the Third Principal Meridian, White County, Illinois, being described as follows:

Commencing at the Northwest corner of the said Northwest Quarter of the Northeast Quarter of Section 2; thence East along the North line of the said Northeast Quarter, 300 feet to the point of beginning; thence continuing East along the North line of that said Northeast Quarter, 30 feet to the Northwest corner of a one acre tract of land described in Deed Book 317, pages 156 and 157 of the White County Clerk's Office; Thence South along the West line of said one acre tract, 209 feet to the Southwest corner of said tract; thence East along the South line of said one acre tract, 209 feet To the Southeast corner of said tract; thence North along the East line of said one acre tract, 209 feet to the North line of the said Northeast Quarter; thence East along the said North line of the Northeast Quarter, 25 feet; thence South, parallel with the East line of said one acre tract, 269 feet; thence West parallel with the South line of said one acre tract, 264 feet; thence North parallel with the West line of said one acre tract, 269 feet to the point of beginning.

Said tract containing 0.63 acres more or less.

AND EXCEPTING: A part of the Northwest Fourth of the North East Quarter of Section Two (2), Township Six (6) South, Range Eight (8) East of the Third Principal Meridian, in White County, Illinois, described as follows: Beginning at a point 330 feet East of the Northwest corner of said Northwest Fourth of the Northeast Quarter of said Section Two (2), thence East 209 Feet, thence South 209 Feet, thence West 209 Feet, thence North 209 Feet to the place of beginning.

Also, Subject to an easement to use a water well situated on lands owned by Grantor being approximately 220 feet West and 50 feet North of the Southeast corner of the

North West Fourth of the Northeast Quarter of said Section Two (2), together with an easement to use said water and an easement to lay, construct, maintain, and repair a water line from the existing well to the above described land herein conveyed. Said water line easement shall be 25 feet in width and shall extend for a period of time as long as grantee and grantee's heirs, successors and assigns are using said water well or said water line. This easement is granted to grantee and grantee's heirs, successors and assigns and shall be a covenant-running-with-the-land as recorded in the office of the recorder of White County, Illinois in Volume 17 of Deeds, Page 156-157.

TRACT 3:

The Southwest Quarter of the Northwest Quarter of Section 1, Township 6 South, Range 8 East of the Third Principal Meridian, White County, Illinois;

EXCEPT AS FOLLOWS:

The Southwest Quarter of the Northwest Quarter of Section 1, Township 6 South, Range 8 East, except beginning at the Southeast corner of the Southwest Quarter of the Northwest Quarter of Section 1; thence North 700 feet; thence West 400 feet ; thence South 700 feet; thence East 400 feet to the point of beginning, except a square in the Southeast corner thereof 300 feet by 300 feet.

ALL OF THE ABOVE SITUATED IN THE COUNTY OF WHITE, STATE OF ILLINOIS.

Grantors shall pay the 2009 Real Estate Taxes payable in 2010. Grantees shall pay the Real Estate Taxes for 2010 payable in 2011 and subsequent years.

This deed is executed pursuant to a Contract for Deed dated the 29th day of December, 2019.

Together with all appurtenances thereto and the improvements thereon in their now existing condition, but subject to: (a) all public and private roads and easements; (b) covenants, conditions and restrictions of record; (c) oil, gas, coal and other mineral reservations, conveyances and rights severed by leases of record; (d) taxes and assessments, and any liens therefore; (e) matters which would be disclosed by a survey; and (f) zoning laws, regulations and ordinances affecting said property;

GRANTEES ADDRESS RR2, Box 189 Enfield, IL 62835

• •

. . .

DATED this 29th day of December ____, 200<u>9</u>.

.

Zzz LARRY STALEY

LEONA STALEY

STATE OF ILLINOIS COUNTY OF Weyne

))

I, the undersigned, a Notary Public in and for the County and State aforesaid, do hereby certify that LARRY STALEY, personally known to me to be the same person whose name is subscribed to the foregoing instrument, appeared before me this day in person and acknowledged that he signed and delivered said instrument as his free and voluntary act and deed for the uses and purposes therein set forth.

Given under my har	nd and seal this 🐊	gt day of December , 2009
		Maniore Zunliene
STATE OF ILLINOIS)	Notary Public
COUNTY OF 1 June)	MARISSA ZURLIENE Notary Public, State of Illinois My Commission Expires: 10/09/2011

I, the undersigned, a Notary Public in and for the County and State aforesaid, do hereby certify that LEONA STALEY, personally known to me to be the same person whose name is subscribed to the foregoing instrument, appeared before me this day in person and acknowledged that he signed and delivered said instrument as his free and voluntary act and deed for the uses and purposes therein set forth.

Given under my hand and seal this 2 day of ______, 2001.

Prepared by: Richard L. Kline LAW OFFICE OF RICHARD L. KLINE RR 2, Box 280A Fairfield, IL 62837 Telephone: 618-842-2200 Fax: 618-842-2230

OFFICIAL SEAL

Marioa Kuliene

MARISSA ZURLIENE Notary Public, State of Illinois My Commission Expires: 10/09/2011