

### = Tuesday, June 22nd · 6pm | Creek County, Oklahoma =



#### Offered in 21 Tracts or Combinations, with Minerals!

- Immaculate Spring Fed Lake 10± Acres
- Numerous Secluded Settings
- MINERALS INCLUDED!
- Well Maintained Pastures Cross Fenced
- Extensive Paved Road Frontage Route 66 & Milfay Road
- Less Than 1 Hour from Downtown Tulsa & OKC
- Excellent Hunting, Wildlife Habitat & Established Food Plots
- Outstanding Fishing!





### - - Auction Held at Creek County Fairgrounds | Kellyville, OK



800.451.2709 www.SchraderAuction.com



#### **DISCLAIMER:**

This information booklet includes information obtained or derived from third-party sources. Although believed to be accurate and from reliable sources, such information is subject to verification and is not intended as a substitute for a prospective buyer's independent review and investigation of the property. Prospective buyers are responsible for completing their own due diligence.

THIS PROPERTY IS OFFERED "AS IS, WHERE IS". NO WARRANTY OR REPRESENTATION, STATED OR IMPLIED, IS MADE CONCERNING THE PROPERTY. Without limiting the foregoing, Owner and Auction Company and their respective agents and representatives, assume no liability for (and disclaim any and all promises, representations and warranties with respect to) the information and reports contained herein.



Real Estate and Auction Company, Inc.

SCHRADER REAL ESTATE & AUCTION CO., INC. 950 N. Liberty Dr., Columbia City, IN 46725 260-244-7606 or 800-451-2709 SchraderAuction.com

#### **TERMS & CONDITIONS:**

**PROCEDURE:** Tracts 1 through 21 will be offered in individual tracts, in any combination of these tracts, or as a total unit per auction date and time. There will be open bidding on all tracts and combinations during the auctions as determined by the Auctioneer. Bids on tracts, tract combinations and the total property may compete. The property will be sold in the manner resulting in the highest total sale price.

**BUYER'S PREMIUM:** The contract purchase price will include a Buyer's Premium equal to 5% of the bid amount.

**DOWN PAYMENT:** 10% of the total contract purchase price will be due as a down payment on the day of auction, with the balance due in cash at closing. The down payment may be made in the form of cashier's check, personal check, or corporate check. YOUR BIDDING IS NOT CONDITIONAL UPON FINANCING, SO BE SURE YOU HAVE ARRANGED FINANCING, IF NEEDED, AND ARE CAPABLE OF PAYING CASH AT CLOSING.

**APPROVAL OF BID PRICES:** All successful bidders will be required to enter into purchase agreements at the auction site immediately following the close of the auction. The auction bids are subject to the acceptance or rejection by the Seller.

**DEED:** Seller shall be obligated only to convey a merchantable title by Warranty Deed.

EVIDENCE OF TITLE: Seller agrees to make available to bidder a

preliminary title insurance commitment to review prior to auction. The cost of title insurance, if the buyer(s) elects to purchase the title insurance policy, will be the responsibility of the buyer(s). Seller agrees to provide merchantable title to the property subject to matters of record, general conditions of title, and similar related matters. All tracts sold "AS-IS".

**CLOSING:** The closing shall take place 45 days after the auction or as soon thereafter as applicable closing documents are completed by Seller.

#### **POSSESSION:** Possession shall be at closing.

**REAL ESTATE TAXES:** Real Estate taxes shall be prorated to the date of closing.

MINERALS: The sale of the Tracts 1-21 will include the minerals currently owned by Seller. However, no promise, warranty or representation will be made as to the existence or value of minerals or the nature or extent of Seller's interest therein.

ACREAGE AND TRACTS: All acreages, dimensions and square footages are approximate and have been estimated based on current legal descriptions, property tax records and/or aerial photos. Any corrections, additions, or deletions will be made known prior to the auction.

**AGENCY:** Schrader Real Estate and Auction Company, Inc. and their representatives are exclusive agents of the Seller.

DISCLAIMER AND ABSENCE OF WARRANTIES: All information contained in this brochure and all related materials are subject to the terms and conditions outlined in the Purchase Agreement. The property is being sold on an "AS IS, WHERE IS" basis, and no warranty or representation, either expressed or implied, concerning the property is made by the Seller or the Auction Company. All sketches and dimensions in the brochure are approximate. Each potential bidder is responsible for conducting his or her own independent inspections, investigations, inquiries, and due diligence concerning the property. The information contained in this brochure is subject to verification by all parties relying on it. No liability for its accuracy, errors, or omissions is assumed by the Seller or the Auction Company. Conduct of the auction and increments of bidding are at the direction and discretion of the Auctioneer. The Seller and Selling Agents reserve the right to preclude any person from bidding if there is any question as to the person's credentials, fitness, etc. All decisions of the Auctioneer are final. ANY ANNOUNCEMENTS MADE THE DAY OF THE SALE TAKE PRECEDENCE OVER PRINTED MATERIAL OR ANY OTHER ORAL STATEMENTS MADE.

**NEW DATE, CORRECTIONS AND CHANGES:** Please arrive prior to scheduled auction time to inspect any changes or additions to the property information.

## **BOOKLET INDEX**

- BIDDER REGISTRATION FORMS
- TRACT MAP & DESCRIPTIONS
- LOCATION MAPS & DIRECTIONS
- SOILS MAP
- TOPOGRAPHY MAP
- FLOOD PLAIN MAP
- TAX STATEMENTS
- PHOTOS





### - Tuesday, June 22nd . 6pm | Creek County, Oklahoma



Offered in 21 Tracts or Combinations, with Minerals!

- Immaculate Spring Fed Lake 10± Acres
- Numerous Secluded Settings
- MINERALS INCLUDED!
- Well Maintained Pastures Cross Fenced
- Extensive Paved Road Frontage Route 66 & Milfay Road
- Less Than 1 Hour from Downtown Tulsa & OKC
- Excellent Hunting, Wildlife Habitat & Established Food Plots
- Outstanding Fishing!

## **REGISTRATION FORMS**

-- Auction Held at Creek County Fairgrounds | Kellyville, OK



800.451.2709 www.SchraderAuction.com



<b>BIDDER PRE-REGISTRATION FORM</b> TUESDAY, JUNE 22, 2021 1278 ACRES – KELLYVILLE, OKLAHOMA							
For pre-registration, this form must be received at Schrader Real Esta P.O. Box 508, Columbia City, IN, 46725 Email to <u>auctions@schraderauction.com</u> , no later than Tue Otherwise, registration available onsite prior to th	, sday, June 15, 2021.						
<b>BIDDER INFORMATION</b>	(FOR OFFICE USE ONLY)						
Name	Bidder #						
Address							
City/State/Zip							
Telephone: (Res) (Office)							
My Interest is in Tract or Tracts #							
<b>BANKING INFORMATION</b>							
Check to be drawn on: (Bank Name)							
City, State, Zip:							
Contact: Phone No:							
HOW DID YOU HEAR ABOUT THIS A	UCTION?						
□ Brochure □ Newspaper □ Signs □ Internet □ Radio							
WOULD YOU LIKE TO BE NOTIFIED OF FUT	<b>URE AUCTIONS?</b>						
□ Regular Mail □ E-Mail E-Mail address:							
□ Tillable □ Pasture □ Ranch □ Timber □ Recreation	onal 🛛 Building Sites						
What states are you interested in?							
Note: If you will be bidding for a partnership, corporation or other entity, y with you to the auction which authorizes you to bid and sign a Purchase Ag							
I hereby agree to comply with terms of this sale including, but not limited to, p premiums, and signing and performing in accordance with the contract if I am Real Estate and Auction Company, Inc. represents the Seller in this transaction	the successful bidder. Schrader						
Signature: Data	ate:						

### Online Auction Bidder Registration 1278± Acres • Creek County, Oklahoma Tuesday, June 22, 2021

This form and deposit are only required if you cannot attend the auction and wish to bid remotely through our online bidding system.

This registration form is for the auction listed above only. The person signing this form is personally responsible for any bids placed on the auction site, whether bidding on behalf of their personal account or on behalf of a corporation or other third party. If you are bidding on behalf of a third party, you are responsible for obtaining the necessary documentation authorizing you to bid on behalf of the third party. Schrader Real Estate and Auction Co., Inc. will look to the herein registered bidder for performance on any bid placed on this auction if you are the successful high bidder.

As the registered bidder, I hereby agree to the following statements:

1. My name and physical address is as follows:

My phone number is:

- 2. I have received the Real Estate Bidder's Package for the auction being held on Tuesday, June 22, 2021 at 6:00 PM.
- 3. I have read the information contained in the Real Estate Bidder's Package as mailed to me or by reading the documents on the website (www.schraderauction.com) and understand what I have read.
- 4. I hereby agree to comply with all terms of this sale, including paying all applicable buyer's premiums, and signing and performing in accordance with the Real Estate Purchase Agreement if I am the successful bidder.
- 5. I understand that Schrader Real Estate and Auction Co., Inc. represent the Seller in this transaction.
- 6. I am placing a deposit with Schrader Real Estate and Auction Co., Inc. Escrow in the amount of \$\_\_\_\_\_\_\_. I understand that the maximum bid or combination of bids I place may not exceed an amount equal to ten times the amount of my deposit. My deposit is being conveyed herewith in the form of a cashier's check payable to Schrader Real Estate and Auction, Co., Inc. Escrow or via wire transfer to the escrow account of Schrader Real Estate and Auction, Co., Inc. per the instructions below. I understand that my deposit money will be returned in full via wire transfer on the next business day if I am not the successful high bidder on any tract or combination of tracts.

Schrader Real Estate & Auction Company, Inc. 950 North Liberty Drive / P.O. Box 508, Columbia City, IN 46725 Phone 260-244-7606; email: auctions@schraderauction.com

For wire instructions please call 1-800-451-2709.

- 7. My bank routing number is \_\_\_\_\_\_ and bank account number is \_\_\_\_\_\_. (This for return of your deposit money). My bank name, address and phone number is:
- 8. **TECHNOLOGY DISCLAIMER:** Schrader Real Estate and Auction Co., Inc., its affiliates, partners and vendors, make no warranty or guarantee that the online bidding system will function as designed on the day of sale. Technical problems can and sometimes do occur. If a technical problem occurs and you are not able to place your bid during the live auction, Schrader Real Estate and Auction Co., Inc., its affiliates, partners and vendors will not be held liable or responsible for any claim of loss, whether actual or potential, as a result of the technical failure. I acknowledge that I am accepting this offer to place bids during a live outcry auction over the Internet *in lieu of actually attending the auction* as a personal convenience to me.
- 9. This document and your deposit money must be received in the office of Schrader Real Estate & Auction Co., Inc. by **4:00 PM**, **Tuesday**, **June 15**, **2021**. Send your deposit and return this form via email to: auctions@schraderauction.com or brent@schraderauction.com.

I understand and agree to the above statements.

Registered Bidder's signature

Date

Printed Name

This document must be completed in full.

Upon receipt of this completed form and your deposit money, you will be sent a bidder number and password via e-mail. Please confirm your e-mail address below:

E-mail address of registered bidder:

Thank you for your cooperation. We hope your online bidding experience is satisfying and convenient. If you have any comments or suggestions, please send them to: kevin@schraderauction.com or call Kevin Jordan at 260-244-7606.



### - Tuesday, June 22nd · 6pm | Creek County, Oklahoma



Offered in 21 Tracts or Combinations, with Minerals!

- Immaculate Spring Fed Lake 10± Acres
- Numerous Secluded Settings
- MINERALS INCLUDED!
- Well Maintained Pastures Cross Fenced
- Extensive Paved Road Frontage Route 66 & Milfay Road
- Less Than 1 Hour from Downtown Tulsa & OKC
- Excellent Hunting, Wildlife Habitat & Established Food Plots
- Outstanding Fishing!

# TRACT MAP & DESCRIPTIONS

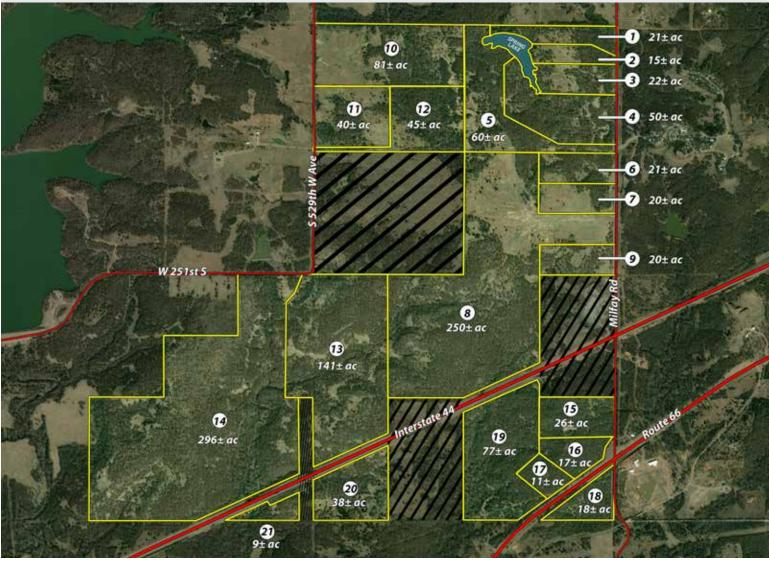




800.451.2709 www.SchraderAuction.com



### **TRACT MAP & DESCRIPTIONS**



Tract 1: 21± acres which border Spring Lake, a stunning tract!
Tract 2: 15± acres which also borders Spring Lake, another stunning potential building site.

- *Tract 3: 22± acres* bordering Spring Lake, mixture of open pasture and hardwoods.
- *Tract 4: 50± acres* bordering Spring Lake, includes stunning creek which feeds the lake and frontage on Milfay Road.
- *Tract 5: 60± acres* which encompasses the back side of Spring Lake. A truly incredible setting with all the privacy one could ask for in such a location.
- Tract 6: 21± acres along Milfay Road, great potential building site.
- *Tract 7: 20± acres* along Milfay Road, excellent mixture of woods and open pasture.
- *Tract 8: 250± acres* fronting Milfay Road, excellent combination of pasture and woods for recreation!
- *Tract 9: 20± acres* fronting Milfay Road, another excellent potential building site.
- *Tract 10: 81± acres* on the north end of the property. Established food plots, open pasture and a nice creek bottom make this a super neat tract!
- *Tract 11: 40± acres* with a well established food plot and balance in woods and pasture.
- Tract 12: 45± acres that is mostly wooded, has a good road for access and a nice creek.

- *Tract 13: 141± acres* that would make an outstanding hunting retreat or recreational property. Heavily wooded and lots of seclusion here.
- *Tract 14: 296± acres* which is another outstanding recreational tract. Woods, creek bottom, open land for food plots and lots of potential in a bigger tract!
- *Tract 15: 26± acres* with a beautiful field in the center of the property, balance is dense forest. Excellent potential building site.
- *Tract 16: 17± acres* fronting Route 66, easily accessible and another excellent potential building site.
- Tract 17: 11± acres fronting Route 66, gorgeous little tract!
- *Tract 18: 18± acres* with frontage on Route 66 and Milfay Road, great corner tract with lots of access!
- *Tract 19: 77± acres* fronting Route 66, excellent combination of dense forest and easy access off the highway.
- *Tract 20: 38± acres* of mostly woods and pasture. This tract does not currently have an access road, the southern boundary of the parcel is a Section Line which provides potential Section Line Road access.
- *Tract 21: 9± acres* of mostly woods. This tract does not currently have an access road, the southern boundary of the parcel is a Section Line which provides potential Section Line Road access.



### - Tuesday, June 22nd · 6pm | Creek County, Oklahoma



Offered in 21 Tracts or Combinations, with Minerals!

- Immaculate Spring Fed Lake 10± Acres
- Numerous Secluded Settings
- MINERALS INCLUDED!
- Well Maintained Pastures Cross Fenced
- Extensive Paved Road Frontage Route 66 & Milfay Road
- Less Than 1 Hour from Downtown Tulsa & OKC
- Excellent Hunting, Wildlife Habitat & Established Food Plots
- Outstanding Fishing!

## **LOCATION MAPS**

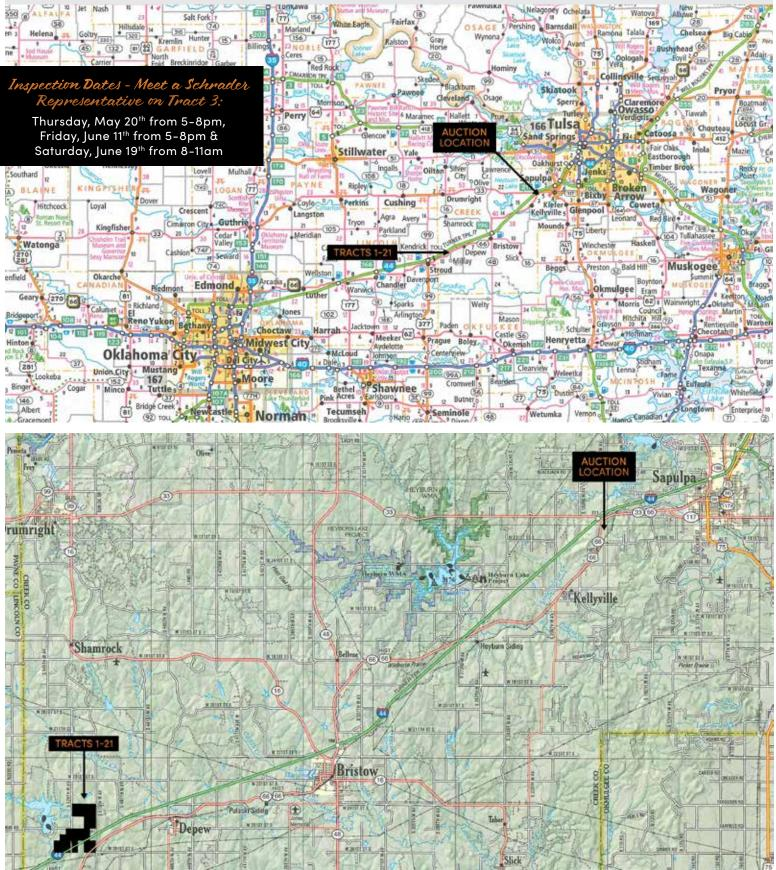
-- Auction Held at Creek County Fairgrounds | Kellyville, OK .



800.451.2709 www.SchraderAuction.com



## LOCATION MAPS & DIRECTIONS



Auction Location: Creek County Fairgrounds • 17808 W U.S. Rte 66 Kellyville, OK 74039 Property Location: Located between Depew and Stroud along the famous Route 66. If coming from Tulsa, take Bristow Exit and follow Route 66 West for 12 miles to Milfay Road. If coming from OKC, take the Stroud Exit and follow Route 66 East for 7 miles to Milfay Road. Watch for signs.



### - Tuesday, June 22nd · 6pm | Creek County, Oklahoma



Offered in 21 Tracts or Combinations, with Minerals!

- Immaculate Spring Fed Lake 10± Acres
- Numerous Secluded Settings
- MINERALS INCLUDED!
- Well Maintained Pastures Cross Fenced
- Extensive Paved Road Frontage Route 66 & Milfay Road
- Less Than 1 Hour from Downtown Tulsa & OKC
- Excellent Hunting, Wildlife Habitat & Established Food Plots
- Outstanding Fishing!

## SOILS MAP

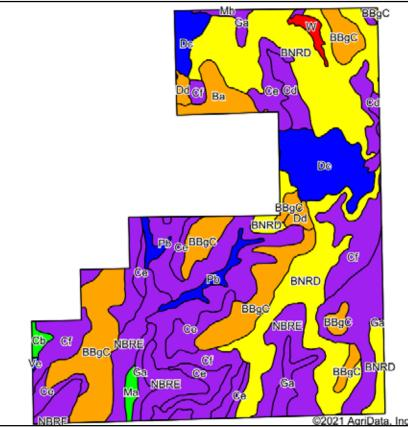


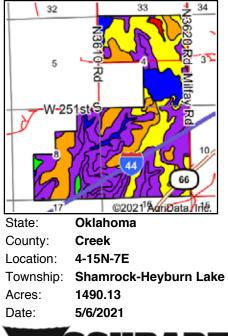


800.451.2709 www.SchraderAuction.com



### SOILS MAP









© AgriData, Inc

Soils data provided by USDA and NRCS.

Area S	ymbol: OK037,	Soil Area	Version:	16											
Code	Soil Description	Acres	Percent of field	Non-Irr Class Legend	Non- Irr Class *c	Alfalfa hay	Caucasian bluestem	Corn	Cotton lint	Grain sorghum	Improved bermudagrass	Introduced bluestem	Peanuts	Soybeans	Tall fescue
BNRD	Bigheart- Niotaze-Rock outcrop complex, 1 to 8 percent slopes	371.24	24.9%		IVe						2				
Cf	Collinsville and Talihina soils, 12 to 20 percent slopes	288.22	19.3%		VIIs										
BBgC	Bartlesville- Bigheart complex, 1 to 5 percent slopes, very rocky	217.74	14.6%		llle			2		2	3			1	
NBRE	Niotaze- Bigheart-Rock outcrop complex, 3 to 15 percent slopes, very stony	213.10	14.3%		Vle						2				
Dc	Dennis and Okemah silt Ioams, 1 to 3 percent slopes	104.69	7.0%		lle										
Ce	Collinsville and Talihina soils, 5 to 12 percent slopes	102.75	6.9%		VIIs										

Soils Map

### SOILS MAP



	-		w	eighted Ave	erage	0.1	0.4	0.5	6.7	2.7	1.8	0.3	31.2	0.5	C
Mb	Dale silt loam, 0 to 1 percent slopes, rarely flooded	0.13	0.0%		lw	6			475	69	9		1615	29	
NBRF	Niotaze- Bigheart-Rock outcrop complex, 15 to 25 percent slopes, extremely stony	0.44	0.0%		VIIe						2				
Ve	Port silt loam, 0 to 1 percent slopes, occasionally flooded	1.01	0.1%		llw	5			13	49	9		48		
Cb	Choteau very fine sandy loam, 0 to 1 percent slopes	5.90	0.4%		ls	5		64		70	8			35	
Ma	Dale clay loam, 0 to 1 percent slopes, rarely flooded	8.23	0.6%		lw	6			65	68	9		1479	26	
W	loams, 3 to 5 percent slopes Water	9.30	0.6%		VIII										
Dd	Dennis and Okemah silt	13.51	0.9%		llle										
FSLE	Foraker- Shidler-Lucien complex, 3 to 12 percent slopes, very rocky	16.12	1.1%		Vle					1	4				
Pb	Pulaski fine sandy loam, 0 to 1 percent slopes, occasionally flooded	25.04	1.7%		lle	4	7		376	48	7	5	1360	2	
Ва	Coyle fine sandy loam, 1 to 3 percent slopes	31.12	2.1%		IIIs					41	5				
Cd	Collinsville and Coweta soils, 1 to 3 percent slopes	37.71	2.5%		VIs										
Ga	Ashport silt loam, 0 to 1 percent slopes, frequently flooded	43.88	2.9%		Vw		10				9	8			

\*n: The aggregation method is "Weighted Average using all components" \*c: Using Capabilities Class Dominant Condition Aggregation Method Soils data provided by USDA and NRCS.



### - Tuesday, June 22nd · 6pm | Creek County, Oklahoma



Offered in 21 Tracts or Combinations, with Minerals!

- Immaculate Spring Fed Lake 10± Acres
- Numerous Secluded Settings
- MINERALS INCLUDED!
- Well Maintained Pastures Cross Fenced
- Extensive Paved Road Frontage Route 66 & Milfay Road
- Less Than 1 Hour from Downtown Tulsa & OKC
- Excellent Hunting, Wildlife Habitat & Established Food Plots
- Outstanding Fishing!

## TOPOGRAPHY MAP

- - Auction Held at Creek County Fairgrounds | Kellyville, OK

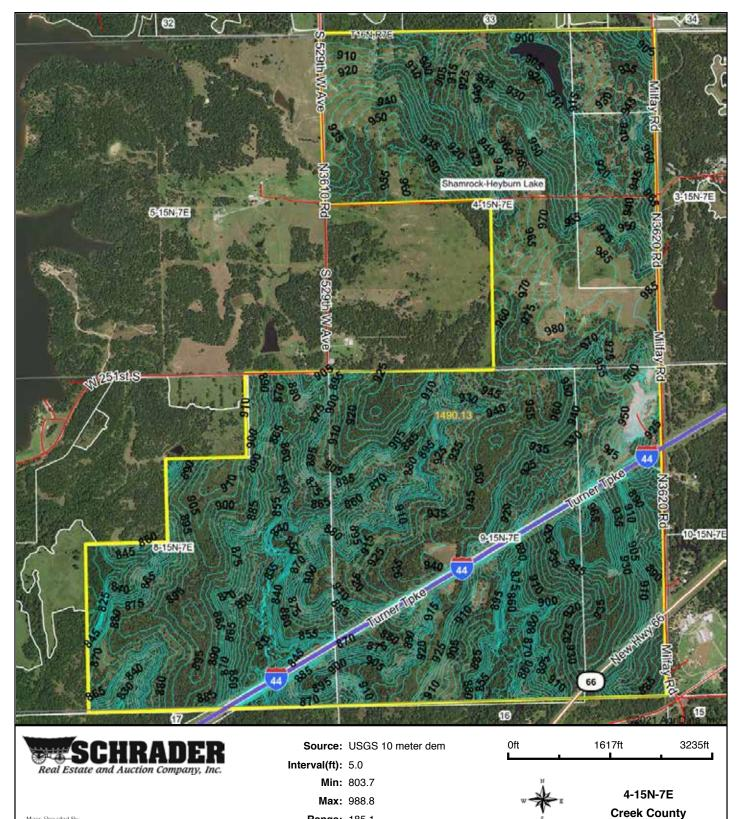


800.451.2709 www.SchraderAuction.com In Cooperation With G7 RANCHES



## **TOPOGRAPHY MAP**

#### **Topography Contours**



Range: 185.1

Average: 915.5

Standard Deviation: 37.96 ft



5/6/2021

Map Center: 35° 47' 56.03, -96° 34' 52.27

Oklahoma



### - Tuesday, June 22nd · 6pm | Creek County, Oklahoma



Offered in 21 Tracts or Combinations, with Minerals!

- Immaculate Spring Fed Lake 10± Acres
- Numerous Secluded Settings
- MINERALS INCLUDED!
- Well Maintained Pastures Cross Fenced
- Extensive Paved Road Frontage Route 66 & Milfay Road
- Less Than 1 Hour from Downtown Tulsa & OKC
- Excellent Hunting, Wildlife Habitat & Established Food Plots
- Outstanding Fishing!

## FLOOD PLAIN MAP

- - Auction Held at Creek County Fairgrounds | Kellyville, OK

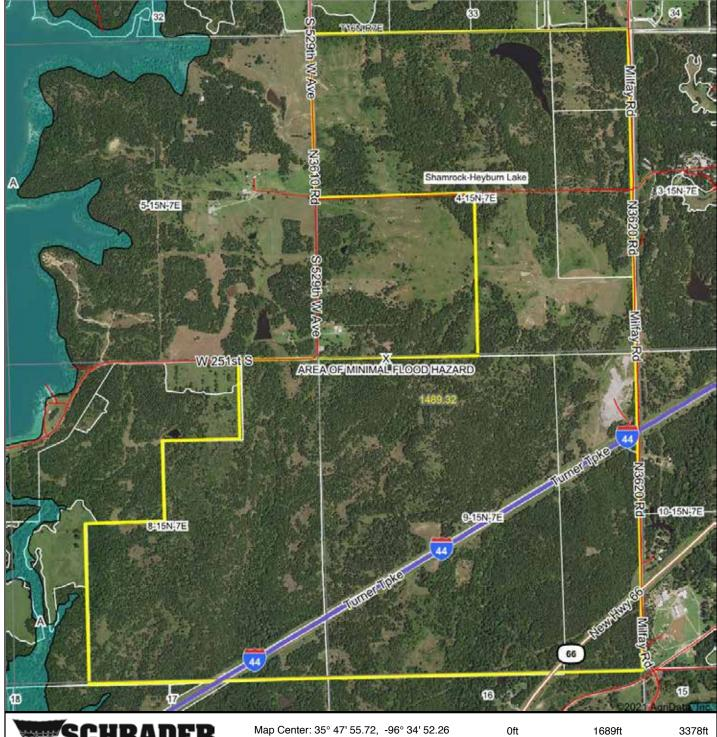


800.451.2709 www.SchraderAuction.com



## **FLOOD PLAIN MAP**

### **Aerial Map**



H E ī Real Estate and Auction Company, Inc. Map Center: 35° 47' 55.72, -96° 34' 52.26

1689ft

3378ft



4-15N-7E **Creek County** Oklahoma





### - Tuesday, June 22nd · 6pm | Creek County, Oklahoma



Offered in 21 Tracts or Combinations, with Minerals!

- Immaculate Spring Fed Lake 10± Acres
- Numerous Secluded Settings
- MINERALS INCLUDED!
- Well Maintained Pastures Cross Fenced
- Extensive Paved Road Frontage Route 66 & Milfay Road
- Less Than 1 Hour from Downtown Tulsa & OKC
- Excellent Hunting, Wildlife Habitat & Established Food Plots
- Outstanding Fishing!

## TAX STATEMENTS

- - Auction Held at Creek County Fairgrounds | Kellyville, OK .



800.451.2709 www.SchraderAuction.com



## TAX STATEMENTS

### **Tax Roll Inquiry**

**Creek County Treasurer** 

Don Engle, Treasurer Collins Bldg - 317 East Lee, Room 201 Sapulpa, OK 74066 Phone: 918-224-4501 Fax: 918-227-6397 E-Mail: dengle@creekcountyonline.com



₽

Owner Name and Address

THE QUADRANT REVOCABLE TRUST 2121 S YORKTOWN AVE #202 TULSA OK 74114-0000

Taxroll Information							
Tax Year :	2020						
Property ID :	0000-08-015-007-0-001-00						
Location :							
School District :	21R DEPEW	Mills : 87.74					
Type of Tax :	Real Estate						
Tax ID :	1816						

Legal Description and Other Information:

8-15-7 E NE & SW NE 8-15-7 W144 AC OF SE LESS 10.22 AC FOR TURNPIKE & LESS 1.39 FOR T P 8-15-7 E SW 8-15-7 TR 250 WIDE OFF E SIDE OF SE LESS 6.85 AC FOR T.P. LYING N OF T.P. 339.24 Acres

01/07/2021	40528 Check Taxes 497.00 THE				THE QUADRANT REVOCABLE TRU	ST->Check# 2042
Date	Receipt	Paid With	Payment For	Amount		Paid By
					Total Due	0.00
					Total Paid	497.00
					Payments	497.00
Net Asses	sed		5	659	Fees	0.00
Improvem	nents			0	Penalty	0.00
Land			5	659	Base Tax	497.00
Assessed Valuations			Amo	Amount Tax Values		

Login (build: 1352:20210323.4)

© 2020 All Rights Reserved. Powered by TM Consulting, Inc.

### **TAX STATEMENTS**

### **Tax Roll Inquiry**

**Creek County Treasurer** 

Don Engle, Treasurer Collins Bldg - 317 East Lee, Room 201 Sapulpa, OK 74066 Phone: 918-224-4501 Fax: 918-227-6397 E-Mail: dengle@creekcountyonline.com



**Taxroll Information** 

₽

#### **Owner Name and Address**

THE QUADRANT REVOCABLE TRUST **2121 S YORKTOWN AVE #202** TULSA OK 74114-0000

_					
	Tax Year :	2020			
	Property ID :	0000-09-015-007-0-004-00			
	Location :				
	School District :	21R DEPEW	Mills : 87.74		
	Type of Tax :	Real Estate			
	Tax ID :	1836			

Legal Description and Other Information:

9-15-7 W NE LESS 5 AC T.P. LESS .04 AC TO T P 9-15-7 NW 9-15-7 SE LESS T.P. 9-15-7 W SW LESS T.P. 449.95 Acres

Assessed Valuations			Amo	ount	Tax Values	Amount	
Land				4312	Base Tax	378.00	
Improvem	nents			0	Penalty	0.00	
Net Asses	sed			4312	Fees	0.00	
					Payments	378.00	
					Total Paid	378.00	
					Total Due	0.00	
Date	Receipt	Paid With	Payment For	Amount		Paid By	
01/07/2021	40529	Check	Taxes	378.00	0 THE QUADRANT REVOCABLE TRUST->Check# 2042		

Login (build: 1352:20210323.4) © 2020 All Rights Reserved. Powered by TM Consulting, Inc.

### **TAX STATEMENTS**

### **Tax Roll Inquiry**

**Creek County Treasurer** 

Don Engle, Treasurer Collins Bldg - 317 East Lee, Room 201 Sapulpa, OK 74066 Phone: 918-224-4501 Fax: 918-227-6397 E-Mail: dengle@creekcountyonline.com



**Taxroll Information** 

₽

#### **Owner Name and Address**

THE QUADRANT REVOCABLE TRUST **2121 S YORKTOWN AVE #202** TULSA OK 74114-0000

Tax Year :	2020	
Property ID :	0000-04-015-007-0-00	1-00
Location :		
School District :	21R DEPEW	Mills: 87.74
Type of Tax :	Real Estate	
Tax ID :	1798	

Legal Description and Other Information:

4-15-7 S NE & LTS 1 & 2 4-15-7 S NW & LTS 3 & 4 4-15-7 SE 489.46 Acres

Assessed Valuations			Amo	ount	Tax Values	Amount	
Land			6	696	Base Tax	588.00	
Improvem	nents			0	Penalty	0.00	
Net Assessed			6	696	Fees	0.00	
					Payments	588.00	
					Total Paid	588.00	
					Total Due	0.00	
Date	Receipt	Paid With	Payment For	Amount		Paid By	
01/07/2021	40527	Check	Taxes	588.00	0 THE QUADRANT REVOCABLE TRUST->Check# 2042		

Login (build: 1352:20210323.4) © 2020 All Rights Reserved. Powered by TM Consulting, Inc.



### - Tuesday, June 22nd · 6pm | Creek County, Oklahoma



Offered in 21 Tracts or Combinations, with Minerals!

- Immaculate Spring Fed Lake 10± Acres
- Numerous Secluded Settings
- MINERALS INCLUDED!
- Well Maintained Pastures Cross Fenced
- Extensive Paved Road Frontage Route 66 & Milfay Road
- Less Than 1 Hour from Downtown Tulsa & OKC
- Excellent Hunting, Wildlife Habitat & Established Food Plots
- Outstanding Fishing!

## PHOTOS

- - Auction Held at Creek County Fairgrounds | Kellyville, OK



800.451.2709 www.SchraderAuction.com


















































### SCHRADER AT A GLANCE

- Established in 1944.
- Located in Columbia City, IN, in 10,000 square feet of office space and heated garage/shop for auction equipment.
- Salaried staff (21) averages over 14 years experience, and the Schrader marketing team includes (4) graphic designers and a professional photographer.
- Sales representatives (36) in six states, including Oklahoma and Florida.
- Joint venture offices in Michigan, Virginia and Washington and a joint venture office in Indianapolis, Indiana.
- Licensed in 26 states and have ability to secure proper licensing in any state.
- Real estate auctions conducted in 40 states.
- Over 400 years of combined experience.
- Seven staff members and managers with master's degrees-president having a Masters Degree in Agricultural Economics.
- 200 to 250 auctions conducted annually.
- Annual real estate auction sales volume has exceeded \$250,000,000.
- Annual acreage sold has exceeded 100,000 acres plus residential and commercial properties.
- Traditional real estate sales and Section 1031 tax deferred exchanges are a sector of Schrader business.
- Conducted the first online multi-tract auction on the internet simultaneously with the live auction on March 27, 2000.





SCHRADER REAL ESTATE & AUCTION CO., INC. 950 N. Liberty Dr., Columbia City, IN 46725 260-244-7606 or 800-451-2709 SchraderAuction.com

