REAL ESTATE FOR SALE

Grant County, Wisconsin



LISTING PRICE: \$417,050







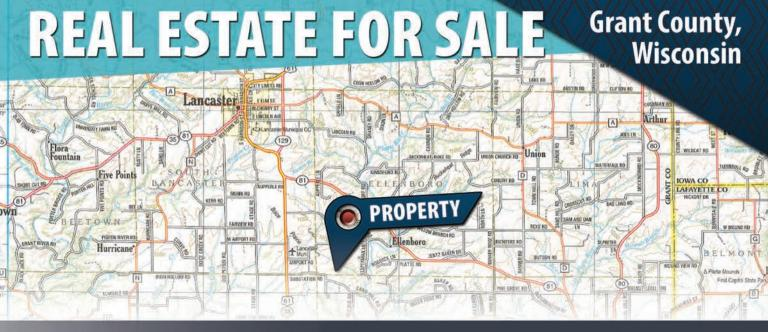


The information on this sheet is subject to verification & no liability for errors or omissions is assumed by the Schrader Agency

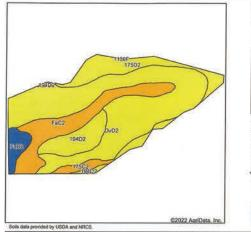
5 Arrows • CH04G-WI




800.451.2709 SchraderAuction.com CONTACT: Chris Hoffman • 608.885.0005 chris@schraderauction.com



PROPERTY LOCATION: Located off of Highway 61 between Lancaster and Potosi just 11 miles from Platteville, WI.





										surety -				
Soils 6	lata provided by U	ISDA an	d NRCS				©202	2 Agril	Data, In	C.	0 AgriCata, 1	CURTOMIZED ONLINE	AgriCatatre cons	1
	ymbol: WI043,	-		: 16										- 59
Code	Soil Description	Acres	Percent of field	Non-Irr Class Legend	Non- irr Class	Alfalfa hay Tons	Bluegrass white clover Tons	Corn	Com sitage Tons	Oats Bu	Orchardgrass atsike Tons	Orchardgrass red clover Tons	Soybeans Bu	Timothy assice Tons
DvD2	Dubuque soils, deep, 10 to 15 percent slopes, moderately eroded	20.18	.52.9%		íVe	3.1	2	90	-14	40	3	3	30	2.6
FaC2	Fayette sitt toam, 6 to 12 percent slopes, moderately eroded	6.61	17.3%		Hie									
17502	Palsgrove sitt loam, 12 to 20 percent slopes, moderately eroded	5.23	13.7%		IVe									
194D2	Newgiarus sitt foam, moderately deep, 12 to 20 percent slopes, moderately eroded	3.78	9,0%		IVe									
FaB2	Fayette sitt loam, 2 to 6 percent slopes, moderately eroded	1,43	3.8%		lle									
175C2	Paingrove sitt loam, 6 to 12 percent slopes, moderately eroded	0.89	2.3%		Ille									
Weighted Average					3,73	1.6	1.5	47.6	7,4	21.2	1.6	1.6	15.9	1.4

This smaller acreage is a great opportunity for a farmer to expand their current operation or an investor to make a small addition to their land portfolio.





The information on this sheet is subject to verification & no liability for errors or omissions is assumed by the Schrader Agency

5 Arrows • CH04G-WI