



4% Buyer's Premium

SchraderAuction.com 405.332.5505 | 800.451.2709

DISCLAIMER:

This information booklet includes information obtained or derived from third-party sources. Although believed to be accurate and from reliable sources, such information is subject to verification and is not intended as a substitute for a prospective buyer's independent review and investigation of the property. Prospective buyers are responsible for completing their own due diligence.

THIS PROPERTY IS OFFERED "AS IS, WHERE IS". NO WARRANTY OR REPRESENTATION, STATED OR IMPLIED, IS MADE CONCERNING THE PROPERTY. Without limiting the foregoing, Owner and Auction Company and their respective agents and representatives, assume no liability for (and disclaim any and all promises, representations and warranties with respect to) the information and reports contained herein.

AUCTION COMPANY: Schrader Real Estate and Auction Company, Inc.

Charles Brent Wellings, 98772



SCHRADER REAL ESTATE & AUCTION CO., INC. 950 N. Liberty Dr., Columbia City, IN 46725 260-244-7606 or 800-451-2709 SchraderAuction.com

TERMS AND CONDITIONS: BIDDING PROCEDURE: The property will be offered via a Sealed Bid Auction with bidding procedures more specifically outlined in the Sealed Bid Packet. The final bids are subject to

PURCHASE CONTRACT: With the submission of a Bid(s), each Buyer is required to sign the purchase contract documents in the forms provided in the Sealed Bid Packet. All statements and information in the marketing materials are subject to the terms and conditions of the purchase contract documents. Seller shall not be bound by any statement, promise or inducement that is not contained in the purchase contract documents. **BUYER'S PREMIUM:** The purchase price will be

the bid amount plus a 4% buyer's premium. **DOWN PAYMENT:** 10% of the total contract purchase price will be due as a down payment on the day of auction, with the balance due in cash at closing. The down payment may be made in the form of cashier's check, personal check, or corporate check. YOUR BIDDING IS NOT CONDITIONAL UPON FINANCING, SO BE SURE YOU HAVE ARRANGED FINANCING, IF NEEDED, AND ARE CAPABLE OF PAYING CASH AT CLOSING. **DEED:** Seller shall be obligated only to convey a merchantable title by Trustees Special Warranty Deed

EVIDENCE OF TITLE: Seller agrees to make available to bidder a preliminary title insurance commitment to review prior to auction. The

cost of title insurance, if the buyer(s) elects to purchase the title insurance policy, will be the responsibility of the buyer(s). Seller agrees to provide merchantable title to the property subject to matters of record, general conditions of title, and similar related matters. All tracts sold "AS-IS". **CLOSING:** The closing shall take place 45 days after the auction or as soon thereafter as applicable closing documents are completed by Seller.

POSSESSION: Possession shall be at closing, subject to rights of current tenants.

Support to rights of current tenants. SURVEY: A new survey will be obtained only in necessary to record the conveyance or if otherwise deemed appropriate in the Seller's sole discretion. If a new survey is obtained, the survey cost will be shared equally by Seller and Buyer. TRACT MAPS; ACRES: Tract maps and charting accessors approximations based on

advertised acres are approximations based on existing tax parcel data, legal descriptions &/ or aerial mapping data and are not provided as survey products. **REAL ESTATE TAXES:** Real Estate taxes shall be

prorated to the date of closing. **MINERALS:** The sale of the Property will include the minerals currently owned by Seller (if any). However, no promise, warranty or representation will be made as to the existence or value of any minerals or the nature or extent of Sellers interest thereir

CONDUCT OF AUCTION: The conduct of the Sealed Bid Auction will be at the direction and discretion of the Auction Company, Seller and its agents reserve the right to preclude any person from bidding if there is any questions as to the person's identity, credentials, fitness, etc. **AGENCY:** Schrader Real Estate and Auction Company, Inc. and their representatives are person's a scheme as the Schler

exclusive agents of the Seller. **DISCLAIMER AND ABSENCE OF WARRANTIES:** ALL PROPERTY IS OFFERED "AS IS, WHERE IS". NO WARRANTY OR REPRESENTATION, STATED OR IMPLIED, IS MADE BY SELLER OR AUCTION COMPANY CONCERNING THE PROPERTY. Prospective bidders are responsible for conducting their own independent inspections, investigations, inquiries and due diligence concerning the property. The information contained in the marketing materials is provided in order to facilitate (and not as a substitute for) a prospective bidder's pre-auction due diligence. All marketing materials are subject to a prospective bidder's independent verification. Seller and Auction Company assume no liability for any inaccuracies, errors or omissions in such materials. All sketches and dimensions are approximate. **CHANGES:** Please regularly

regularly check www. changes: Please regularly check www. schraderauction.com to review any changes and/or additional information. THE PURCHASE CONTRACT DOCUMENTS WILL SUPERSEDE THE MARKETING MATERIALS AND ANY OTHER PRIOR STATEMENTS.

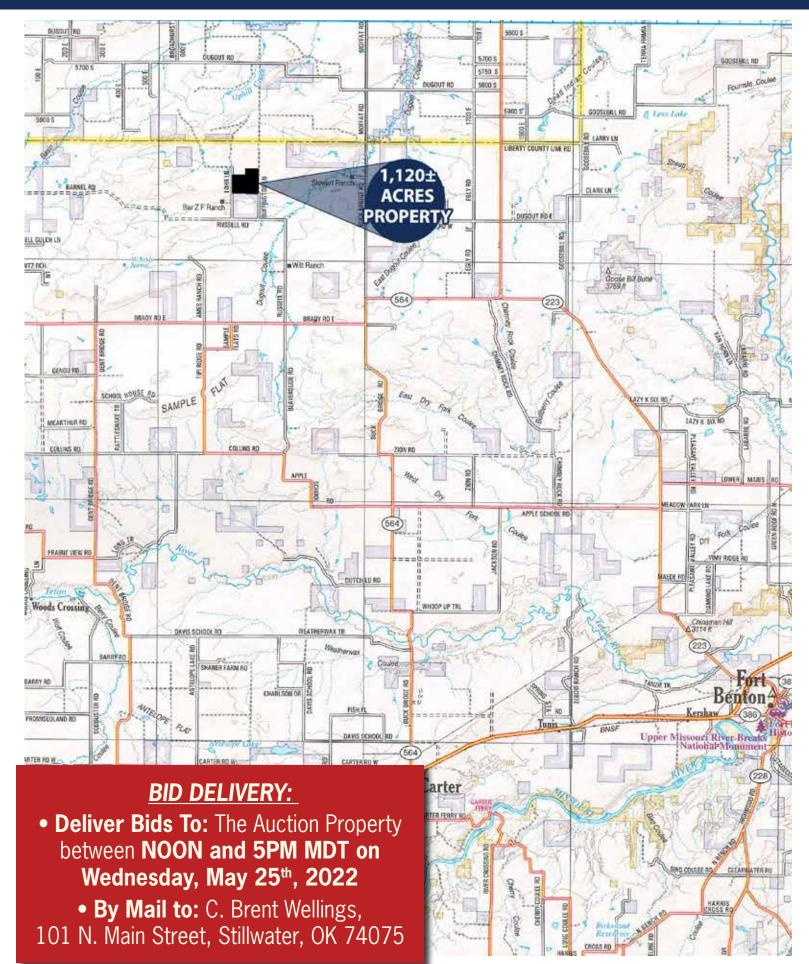
BOOKLET INDEX

- LOCATION MAP & AERIAL TRACT MAP
- SOIL INFORMATION (Tillable Soils, Topography Maps)
- TAX/PARCEL INFORMATION
- FSA INFORMATION
- EXPIRED CRP CONTRACT
- PHOTOS

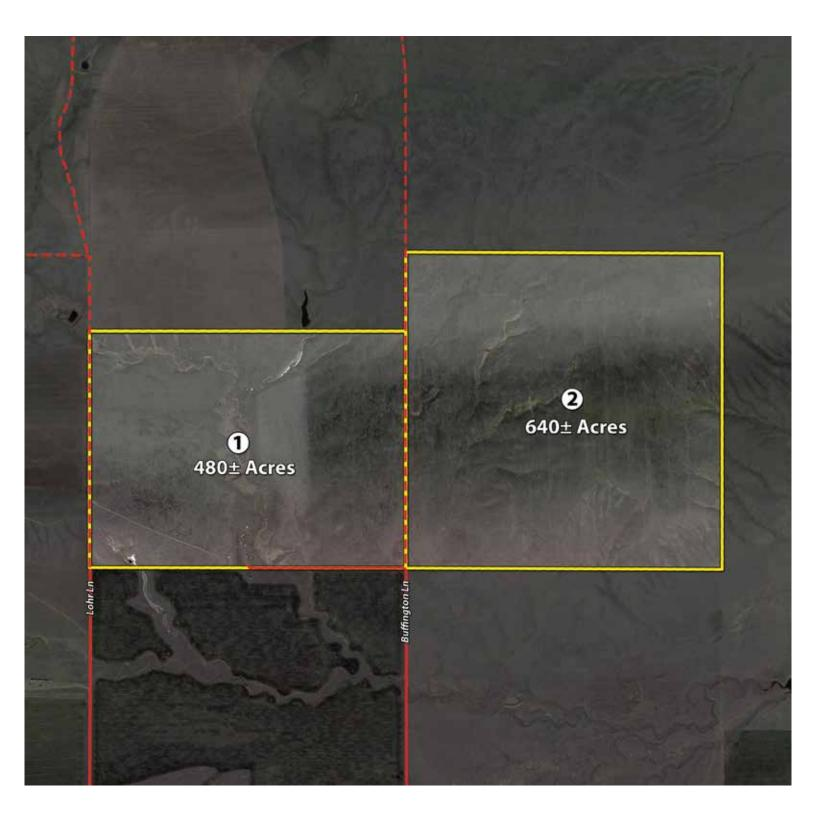
Tract 1 - Northeast Corner

LOCATION & AERIAL TRACT MAPS

LOCATION MAP

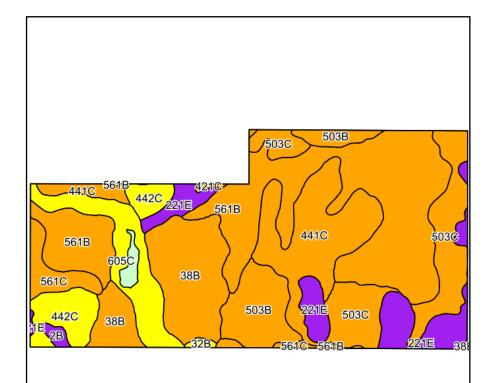


AERIAL TRACT MAP

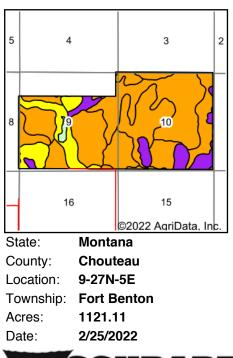


SOIL INFORMATION

TILLABLE SOIL MAP



©2022 AgriData, Inc.



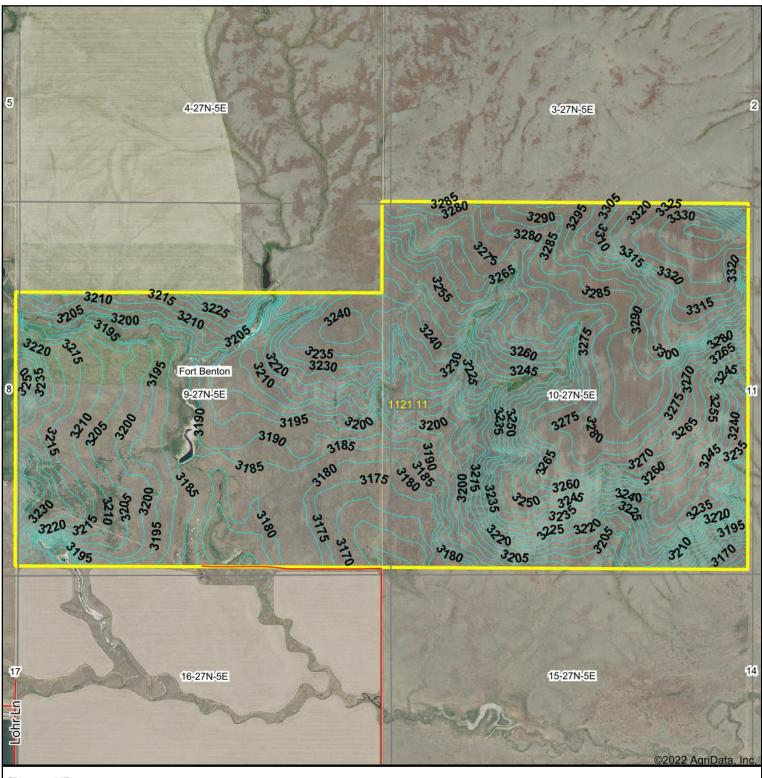


Soils data provided by USDA and NRCS.

Area	Symbol: MT615, Soil Area Ve	ersion: 18	3								
Code	Soil Description	Acres	Percent of field	Non-Irr Class Legend	Non-Irr Class	lrr Class	Safflower Tons	*n NCCPI Overall	*n NCCPI Corn	*n NCCPI Small Grains	*n NCCPI Soybeans
561B	Scobey-Kevin clay loams, 0 to 4 percent slopes	341.70	30.5%		llle	lle		14		14	5
441C	Kevin-Hillon clay loams, 2 to 8 percent slopes	147.99	13.2%		llle	llle		14		14	5
38B	Ethridge silty clay loam, 0 to 4 percent slopes	142.09	12.7%		llle	llle		17	2	17	11
503C	Telstad-Joplin loams, 2 to 8 percent slopes	136.00	12.1%		llle	llle		15		15	6
221E	Hillon-Kevin clay loams, 8 to 25 percent slopes	88.87	7.9%		Vle			12		12	4
503B	Telstad-Joplin loams, 0 to 4 percent slopes	78.78	7.0%		llle	llle		15		15	6
605C	Yamacall-Havre loams, 0 to 8 percent slopes	73.78	6.6%		IVe	llle		16	3	16	11
442C	Kevin-Elloam complex, 2 to 8 percent slopes	58.20	5.2%		IVe	IVe		13		13	4
561C	Scobey-Kevin clay loams, 2 to 8 percent slopes	34.41	3.1%		Ille	llle		15		15	5
W	Water	8.18	0.7%								
2B	Marcott-Bigsandy complex, 0 to 4 percent slopes	5.39	0.5%		Vlw		45	20	6	14	20
32B	Kobase silty clay loam, 0 to 4 percent slopes	3.22	0.3%		IVe	IVe		14	2	14	10
421C	Joplin-Hillon loams, 2 to 8 percent slopes	2.50	0.2%		llle	llle		14		14	6
			Wei	ghted Average	3.35	2.48	0.2	*n 14.5	*n 0.5	*n 14.4	*n 6.3

*n: The aggregation method is "Weighted Average using all components" Soils data provided by USDA and NRCS.

TOPO CONTOURS MAP



Real Estate and Auction Company, Inc.



 Source:
 USGS 10 meter dem

 Interval(ft):
 5.0

 Min:
 3,150.4

 Max:
 3,335.7

 Range:
 185.3

 Average:
 3,231.8

 Standard Deviation:
 41.86 ft



1565ft

3131ft

₩₩ 2/25/2022

9-27N-5E Chouteau County Montana

Map Center: 48° 6' 41.14, -111° 5' 8.22

TAX/PARCEL INFORMATION

TAX/PARCEL INFORMATION

2021 REAL Property Tax Statement

Chouteau County Treasurer

FC Box 459

Fort Benton, MT 59442

10/13/21

Тах Рауек		perty Description		Tax Payer	23	322
OKE NA DBA BANK OF OKLAHOMA CK FIACE SOUTNERN HILLS 1727 S LEWIS AVE STE 80D 1018A CK 74105-7149	S2N2, S2	ct 27N/05E /09 ct 27N/05E /1C 0.06		Caxable V	strict 1 Value 2863-09-3-34-34	
Tax Description ist Half	2nd Half	Total Pax	Voted?	% of Tax Tax	Amount Mill	Levy
1.839.35 D9 6 DEPROVEDENTS 59.47 D0TFAU COUNTY SOIL & W 9.35	1,639.33 69.46 9.35	3,672,68 138,53 18,70	STATE SCHOOL I School Distillt ELEMENTARY GEN ELEMENTARY TRA ELEMENTARY COL	Digleibation RRAL 13.99 % MSPO 1.25 %	\$621.30 \$536.57 \$47.81 \$9.74	95.000 02.000 7.310 1.490
nt Half Due (11/30/21) 1.918.17 ad Half Due (05/31/22) atal Bill	1,913,14	3,836.31	ELEMENTARY JU ELEMENTARY AND ELEMENTARY TWO ELEMENTARY BU H. S. GENERAL	HNDL 0.51 % 1DIN 7.51 % 9.44 %	\$0.12 \$19.15 \$19.59 \$19.59 \$19.59 \$19.59	1530 1530 1530 1550 1550 160 160 160 160 160 160
EAST SEE OTHER SIDE FOR IMPORTANT TOREDIT CARD FAMMENT** Credit card fine with fee OR call 1-800-272-94 ter Jurindiction Code 3618. Chose proaver number, which requested in the payment. or do callne at wear-of- calt card fee.	29. chose pro- type of prope	perty tax. rtv. enter ontinue	R S. THANSPOR R S. PTS DEPR H S. ADUIT EL H. S. TECHNOL TOTAL SCHOOL DIS STATE LVY - L CODMIYNIDE EDU	ECTA 3.09 % ECTA 3.09 % MCAT 0.08 % MSY 0.33 % TRICT 33.41 %	\$110.37 \$110.31 \$12.56 \$12.56 \$12.26\$\$12.26\$	10.760 10.760 1.460 1.920 195.950 6.000 6.000
eccipt Validation for 1st Balf: Panalty: Interest:	1,918.17		Total School County General Fond * Spad	56.49 % 11.07 % 10.24 %	\$2,243.6) \$424.83 \$394.76	3¢3.060 6¢.960 6¢.363
Total: Ceapt Validation for 2nd Balf; Penalty; Interest; Total;	1,918,14	-	General Fand Second Serry Wood Control County Fair Airport District County Comprehensive	0.19 % 0.19 % 0.52 %	591.55 524 07 \$9.03 \$6.74 520.03 558.01	60.361 12.470 7.680 1.360 1.030 3.070 6.270
		5 8 M B	County Fianci County Flancin Sector Citizer Extension Serv PERS	1.39 4 30 0.07 4 38 0.30 1 31098 0.44 1 1.56 4	\$53.37 \$2.68 \$11.44 \$16.81 \$49.71	6,810 8,160 0,610 1,750 2,570 9,130
			Group Health : Permissive Het Fort Denton Mu C.C. Soil & Wh Fort Beaton Cr C.C. Rospital C.C. Hospital Fotal Count	nsura 0.96 % Loai 2-59 % Loai 2 0.91 % Ator # 0.51 % L 80 % 2.95 % L Vote 1.61 %	236 69 335 37 335 37 335 37 34 96 518 70 518 07 513 07 513 07 513 07 513 07 513 07 513 07 513 07 513 07 51 592 70	9:130 5:610 14:592 5:339 10:560 10:560 3:470 3:470 2:60:673
			sofar coau	-1 arroa e	A-1 AAF5 . A	

Total if both halves paid: 3,\$36.33 Total if both halves paid: 3,836.33 BORF NA BBA BANK OF OKLAHOMA BOKS NA DEA BANK OF OKLASOMA Same Name BOR PLACE SOUTHERN HELDS MOR PLACE SOUTHERN WILLS 2322 2322 2,918.14 05/31/22 Oue 1,918.17 11/30/21 5toe Return this stub with payment to: Record this stub with payment has Chocteau County Dreasurer Chosteau County Treasuses PG BOX 459 PO Rox 459 Fort Bentus, MV 59642 Fort Menton, MD 59442



United States Department of Chouteau County, Montana Agriculture



Rangeland

Wetland Determination Identifiers

- Restricted Use
- V Limited Restrictions
- Exempt from Conservation 8
- **Compliance Provisions**

Tract Cropland Total: 857.13 acres


United States Department of Agriculture (USDA) Farm Service Agency (FSA) maps are for FSA Program administration only. This map does not represent a legal survey or reflect actual ownership; rather it depicts the information provided directly from the producer and/or National Agricultural Imagery Program (NAIP) imagery. The producer accepts the data 'as is' and assumes all risks associated with its use. USDA-FSA assumes no responsibility for actual or consequential damage incurred as a result of any user's reliance on this data outside FSA Programs. Wetland identifiers do not represent the size, shape, or specific determination of the area. Refer to your original determination (CPA-026 and attached maps) for exact boundaries and determinations or contact USDA Natural Resources Conservation Service (NRCS).

Map Created August 30, 2021 2019/2020 NAIP

Farm 7526 Tract 14239 10-27N-5E



United States Department of Chouteau County, Montana Agriculture



Tract Boundary Cropland

- Rangeland
- Wetland Determination Identifiers
- Restricted Use
- ∇ Limited Restrictions
- Exempt from Conservation 83
- Compliance Provisions

Map Created August 30, 2021 2019/2020 NAIP

Farm 7526 Tract 14239 9-27N-5E

Tract Cropland Total: 857.13 acres

United States Department of Agriculture (USDA) Farm Service Agency (FSA) maps are for FSA Program administration only. This map does not represent a legal survey or reflect actual ownership; rather it deplots the information provided directly from the producer and/or National Agricultural Imagery Program (NAIP) Imagery. The producer accepts the data as is' and assumes all risks associated with its use. USDA-FSA assumes no responsibility for actual or consequential damage incurred as a result of any user's reliance on this data outside FSA Programs. Wetland identifiers do not represent the size, shape, or specific determination of the area. Refer to your original determination (CPA-026 and attached maps) for exact boundaries and determinations or contact USDA Natural Resources Conservation Service (NRCS).



United States Department of Chouteau County, Montana Agriculture



Common Land Unit Tract Boundary

Cropland

Rangeland

Wetland Determination Identifiers

- Restricted Use
- V Limited Restrictions
- Exempt from Conservation 8
- **Compliance Provisions**

Tract Cropland Total: 39.55 acres

United States Department of Agriculture (USDA) Farm Service Agency (FSA) maps are for FSA Program administration only. This map does not represent a legal survey or reflect actual ownership; rather it depicts the information provided directly from the producer and/or National Agricultural Imagery Program (NAIP) imagery. The producer accepts the data 'as is' and assumes all risks associated with its use. USDA-FSA assumes no responsibility for actual or consequential damage incurred as a result of any user's reliance on this data outside FSA Programs. Watland identifiers do not represent the size, shape, or specific determination of the area. Refer to your original determination (CPA-026 and attached maps) for exact boundaries and determinations or contact USDA Natural Resources Conservation Service (NRCS).

2022 Program Year Map Created September 01, 2021 2019/2020 NAIP

> Farm 9165 Tract 2375 9-27N-5E

MONTANA CHOUTEAU Form: FSA-156E See Page 2 for non-d		nerits.	SUA F	arm Service Age	partment of Agricu ency rm Record	ilture	Pr		1 65 14/22 12:19 Pl 22	
Operator Name Farms Associate CRP Contract Nu Recon ID Transferred Fron ARCPLC G/I/F EI	d with Operator mber(s) n	: ROBERT K : 30-015-9165 : None : 30-015-2021 : None : Eligible		E						
				Farm Land	Data					
Farmland	Cropland	DCP Cropland	WBP	WRP	CRP	GRP	Sugarcane	Farm Statu	Number Of Tracts	
81.73	39.55	39,55	0.00	0.00	0.00	0.00	0.00	Active	1	
State Conservation	State Other Effective DCP			le Cropped	MPL	Acre Election	EWP	DCP Ag.Re Activity	H. Broken From Native Sod	
0.00	0.00	39.55		0.00	0.00		0.00	0.00	0.00	
				Orea Election	Chatas					
	ARC Individual			Crop Election			Deine L			
	None			ARC County None			Price Loss Coverage WHEAT, BARLY			
				Hone				AT, DARLT		
				DCP Crop	Data					
Crop Name		Ba	se Acres		Data CRP Reduction Acres	PL	C Yield	1.00	HIP	
Crop Name		Ba	se Acres		CRP Reduction Acres	PL	C Yield		HIP	
Fract Number Description FSA Physical Loc		5 9-27-5 NTANA/CHOUTE/	.U	CCC-505	CRP Reduction Acres	PL	C Yield		HIP	
Tract Number Description FSA Physical Loc ANSI Physical Loc ANSI Physical Loc ANSI Physical Loc BIA Unit Range N HEL Status Vetland Status Wetland Status VL Violations Dwners Dther Producers	: F7 cation : MOI cation : MOI umber : : HEL : Wet : Non	5 9-27-5 NTANA/CHOUTE/ TANA/CHOUTE/ field on tract.Con and determination e DIE L EMANUEL, e	AU AU servation sys	tem being actively	y applied	PL	C Yield		HIP	
Fract Number Description FSA Physical Loc ANSI Physical Loc ANSI Physical Loc BIA Unit Range N HEL Status Vetland Status Vetland Status VL Violations Dwners Dther Producers Recon ID	: F7 cation : MOI cation : MOI umber : : HEL : Wet : Non : BYR : Non : Non	5 9-27-5 NTANA/CHOUTE/ TANA/CHOUTE/ field on tract.Con and determination e DIE L EMANUEL, e a	AU AU servation sys s not comple ROBERT K	CCC-505 NOTES tem being actively te GISH ESTATE Tract Land	CRP Reduction Acres				HIP	
Fract Number Description FSA Physical Loc ANSI Physical Loc ANSI Physical Loc BIA Unit Range N HEL Status Vetland Status Vetland Status VL Violations Dwners Dother Producers Recon ID Farm Land	: F7 cation : MOI umber : : HEL : Wet : Non : BYR : Non : Non : Non	5 9-27-5 NTANA/CHOUTE/ NTANA/CHOUTE/ field on tract.Con and determination e DIE L EMANUEL, e e	AU AU servation sys s not comple ROBERT K	tem being actively te GISH ESTATE Tract Land WBP	CRP Reduction Acres	CR	P	GRP	Sugarcane	
Tract Number Description FSA Physical Loc ANSI Physical Loc BIA Unit Range N HEL Status Wetland Status WL Violations Dwners Dther Producers Recon ID Farm Land 81.73	: F7 cation : MOI cation : MOI umber : : HEL : Wet : Non : BYR : Non : Non : Non : Non : Non	5 9-27-5 NTANA/CHOUTE/ NTANA/CHOUTE/ field on tract.Con and determination e DIE L EMANUEL, e a DIE L EMANUEL, g a Effective D/	AU AU Servation sys s not comple ROBERT K Popland 55	CCC-505 NOTES tem being actively te GISH ESTATE Tract Land	y applied Data WRP 0.00		P 0 p DC	GRP 0.00 P Ag. Rel Activity		
Tract Number Description FSA Physical Loc ANSI Physical Loc BIA Unit Range N HEL Status Wetland Status WL Violations Dwners Dther Producers Recon ID Farm Land 81.73	: F7 ation : MOI umber : : HEL : Wet : Non : BYR : Non : Non : Non : Non : Non : Oropland 39.55 o Other	5 9-27-5 NTANA/CHOUTE/ NTANA/CHOUTE/ field on tract.Con and determination e DIE L EMANUEL, e a DIE L EMANUEL, e a DIE L EMANUEL, e a Effective DO	AU AU Servation sys s not comple ROBERT K Popland 55	CCC-505 NOTES tem being actively te GISH ESTATE Tract Land WBP 0.00	y applied Data WRP 0.00	CRI 0.0	P 0 P DC	0.00 P Ag. Rel	Sugarcane 0.00 Broken From	
Fract Number Description FSA Physical Loc ANSI Physical Loc ANSI Physical Loc BIA Unit Range N HEL Status Wetland Status Wetland Status Wetland Status Wetland Status Owners Other Producers Recon ID Farm Land 81.73 State Conservatio	: F7 cation : MOI cation : MOI umber : : HEL : Wet : Non : BYR : Non : Non : Non : Non : Non : Non : Non : Other Conservation	5 9-27-5 NTANA/CHOUTE/ NTANA/CHOUTE/ field on tract.Con and determination e DIE L EMANUEL, e a DIE L EMANUEL, e a DIE L EMANUEL, e a Effective DO	NU NU Servation sys is not comple ROBERT K ROBERT K S5 S F Cropland 55	CCC-505 NOTES NOTES Item being actively te GISH ESTATE Tract Land WBP 0.00 Double Croppe 0.00	CRP Reduction Acres S S y applied Data WRP 0.00 d MPL	CR 0.0 EW	P 0 P DC	0.00 P Ag. Rel Activity	Sugarcane 0.00 Broken From Native Sod	
Tract Number Description FSA Physical Loc ANSI Physical Loc ANSI Physical Loc BIA Unit Range N HEL Status Wetland Status WL Violations Owners Other Producers Recon ID Farm Land 81.73 State Conservatio	: F7 cation : MOI cation : MOI umber : : HEL : Wet : Non : BYR : Non : Non : Non : Non : Non : Non : Non : Other Conservation	5 9-27-5 NTANA/CHOUTE/ NTANA/CHOUTE/ field on tract.Con and determination e DIE L EMANUEL, e a DIE L EMANUEL, e a DIE L EMANUEL, e a Effective DO	NU NU Servation sys is not comple ROBERT K ROBERT K S5 S F Cropland 55	tem being actively te GISH ESTATE Tract Land WBP 0.00 Double Croppe 0.00 Crop Data	CRP Reduction Acres S S y applied Data WRP 0.00 d MPL	CR 0.0 EW 0.0	P 0 P DC	0.00 P Ag. Rel Activity 0.00	Sugarcane 0.00 Broken From Native Sod	

CHOUTEAU Form: FSA-156EZ See Page 2 for non-dis		- M	SDA F	nited States Depar arm Service Agence iated 156 Farm	ey .	ulture	Pr	ARM : 752 epared : 4/14/ p Year : 2022	22 12:20 PM	
Operator Name Farms Associated CRP Contract Nun Recon ID Transferred From ARCPLC G/I/F Elig	with Operator nber(s)	: BYRDIE L EM : 30-015-7526 : None : 30-015-2015- : None : Eligible							1070¥	
No.				Farm Land D	Data		122			
Farmland	Cropland	DCP Cropland	WBP	WRP	CRP	GRP	Sugarcane	Farm Status	Number Of Tracts	
1,029.43	857.13	857.13	0.00	0.00	0.00	0.00	0.00	Active	1	
State Conservation	Other Conservation	Effective DCP Cropland	Double Cropped		MPL	Acre Election	EWP	DCP Ag.Rel. Activity	Broken From Nativ Sod	
0.00	0.00	857.13		0.00	0.00		0.00	0.00	0.00	
				Crop Election (Choice	-				
A	RC Individual		ARC County				Price Loss Coverage			
	None		None				BARLY			
				DCP Crop D	ata					
Crop Name		Ba	se Acres	CCC-505 C	RP Reduction	PI	C Yield	ŀ	IP	
Barley		003	37.10 0.00			52				
TOTAL			37.10		0.00					
TOTAL			57.10		0.00					
				NOTES						
			_						_	
							_	_	_	
Tract Number	: 142	239								
DENO REACCORT	N 201	2 39 9 & 10-27-5								
Description	: F7		.U							
Description FSA Physical Loc	: F7 ation : MO	9 & 10-27-5 NTANA/CHOUTEA	1.1							
Description FSA Physical Loc ANSI Physical Loc	: F7 ation : MO cation : MO	9 & 10-27-5 NTANA/CHOUTEA	1.1							
Description FSA Physical Loc ANSI Physical Loc BIA Unit Range N	: F7 ation : MO cation : MO umber :	9 & 10-27-5 NTANA/CHOUTEA NTANA/CHOUTEA	.u	item being actively	applied					
Description FSA Physical Loc ANSI Physical Loc BIA Unit Range No HEL Status Wetland Status	: F7 ation : MO cation : MO umber : : HEL	9 & 10-27-5 NTANA/CHOUTEA NTANA/CHOUTEA	U servation sys		applied					
Description FSA Physical Loc ANSI Physical Loc BIA Unit Range No HEL Status Wetland Status WL Violations	: F7 ation : MOI cation : MOI umber : : HEL : Trac : Non	9 & 10-27-5 NTANA/CHOUTE/ NTANA/CHOUTE/ . field on tract.Con ct contains a wetlan	NU servation sys nd or farmed	wetland	applied					
Description FSA Physical Loc ANSI Physical Loc BIA Unit Range No HEL Status Wetland Status WL Violations Owners	: F7 ation : MOI cation : MOI umber : : HEL : Trac : Non : ROI	9 & 10-27-5 NTANA/CHOUTE/ NTANA/CHOUTE/ Tield on tract.Con ct contains a wetlan e BERT K GISH EST	NU servation sys nd or farmed	wetland	applied					
Tract Number Description FSA Physical Loc ANSI Physical Loc BIA Unit Range Nu HEL Status Wetland Status WL Violations Owners Other Producers	: F7 ation : MO cation : MO umber : : HEL : Trac : Non : RO : Non	9 & 10-27-5 NTANA/CHOUTE/ NTANA/CHOUTE/ . field on tract.Com ct contains a wetlan te BERT K GISH EST te	NU servation sys nd or farmed	wetland	applied					
Description FSA Physical Loc ANSI Physical Loc BIA Unit Range Nu HEL Status Wetland Status WL Violations Owners Other Producers	: F7 ation : MOI cation : MOI umber : : HEL : Trac : Non : ROI	9 & 10-27-5 NTANA/CHOUTE/ NTANA/CHOUTE/ . field on tract.Com ct contains a wetlan te BERT K GISH EST te	NU servation sys nd or farmed	wetland	applied					
Description FSA Physical Loc ANSI Physical Loc BIA Unit Range Nu HEL Status Wetland Status WL Violations Owners Other Producers Recon ID	: F7 ation : MO cation : MO umber : : HEL : Trac : Non : RO : Non	9 & 10-27-5 NTANA/CHOUTE/ NTANA/CHOUTE/ . field on tract.Com ct contains a wetlan te BERT K GISH EST te	NU servation sys nd or farmed	wetland						
Description FSA Physical Loc ANSI Physical Loc BIA Unit Range Nu HEL Status Wetland Status WL Violations Owners Other Producers Recon ID Farm Land	: F7 ation : MO cation : MO umber : : HEL : Trac : Non : Non : Non : Non	9 & 10-27-5 NTANA/CHOUTE/ NTANA/CHOUTE/ Tield on tract.Con ct contains a wetlan BERT K GISH EST BERT K GISH EST ie ie	NU servation sys nd or farmed ATE, BYRD	Wetland IE L EMANUEL Tract Land [WBP	Data WRP		Rb.	GRP	Sugarcane	
Description FSA Physical Loc ANSI Physical Loc BIA Unit Range Nu HEL Status Wetland Status WL Violations Owners Other Producers Recon ID	: F7 ation : MOI cation : MOI umber : : HEL : Trat : Non : ROI : Non : Non : Non : Non : Son	9 & 10-27-5 NTANA/CHOUTE/ NTANA/CHOUTE/ Tield on tract.Con ct contains a wetlan BERT K GISH EST BERT K GISH EST ie ie	NU servation sys nd or farmed ATE, BYRD	wetland IE L EMANUEL Tract Land [Data		00	0.00	0.00	
Description FSA Physical Loc ANSI Physical Loc BIA Unit Range Nu HEL Status Wetland Status WL Violations Owners Other Producers Recon ID Farm Land 1,029.43	: F7 ation : MO cation : MO umber : : HEL : Trac : Non : Non : Non Croplanc 857.13	9 & 10-27-5 NTANA/CHOUTE/ NTANA/CHOUTE/ Table on tract.Con- ct contains a wetlane BERT K GISH EST ine ine ine ine ine ine ine ine ine ine	ATE, BYRD	Wetland IE L EMANUEL Tract Land [WBP	Data WRP 0.00	0.		0.00	0.00	
Description FSA Physical Loc ANSI Physical Loc BIA Unit Range Nu HEL Status Wetland Status WL Violations Owners Other Producers Recon ID Farm Land 1,029.43	: F7 ation : MO cation : MO umber : : HEL : Trac : Non : Non : Non : Non : Non : Non : Son : Son	9 & 10-27-5 NTANA/CHOUTE/ NTANA/CHOUTE/ Tield on tract.Con ct contains a wetlan BERT K GISH EST BERT K GISH EST BERT K GISH EST DCP Ci BERT C BERT BERT C BERT C	ATE, BYRD	Wetland IE L EMANUEL Tract Land I WBP 0.00	Data WRP 0.00	0. EV		0.00	0.00 Broken From	
Description FSA Physical Loc ANSI Physical Loc BIA Unit Range Nu HEL Status Wetland Status WL Violations Owners Other Producers Recon ID Farm Land 1,029.43 State Conservatio	: F7 ation : MO cation : MO umber : : HEL : Trac : Non : No	9 & 10-27-5 NTANA/CHOUTE/ NTANA/CHOUTE/ Tield on tract.Con ct contains a wetlan BERT K GISH EST BERT K GISH EST BERT K GISH EST DCP Ci BERT C BERT BERT C BERT C	ATE, BYRD	Wetland IE L EMANUEL Tract Land I WBP 0.00 Double Cropped 0.00	Data WRP 0.00 MPL	0. EV	00 VP DC	0.00 P Ag. Rel Activity	0.00 Broken From Native Sod	
Description FSA Physical Loc ANSI Physical Loc BIA Unit Range Nu HEL Status Wetland Status WL Violations Owners Other Producers Recon ID Farm Land 1,029.43 State Conservatio	: F7 ation : MO cation : MO umber : : HEL : Trac : Non : No	9 & 10-27-5 NTANA/CHOUTE/ NTANA/CHOUTE/ Tield on tract.Con ct contains a wetlan BERT K GISH EST BERT K GISH EST BERT K GISH EST DCP Ci BERT C BERT BERT C BERT C	ATE, BYRD	Wetland	Data WRP 0.00 MPL 0.00	0. EV 0.	00 VP DC	0.00 P Ag. Rel Activity	0.00 Broken From Native Sod	
Description FSA Physical Loc ANSI Physical Loc BIA Unit Range Nu HEL Status Wetland Status WL Violations Owners Other Producers Recon ID Farm Land 1,029.43 State Conservatio	: F7 ation : MO cation : MO umber : : HEL : Trac : Non : No	9 & 10-27-5 NTANA/CHOUTE/ NTANA/CHOUTE/ Tield on tract.Con ct contains a wetlan BERT K GISH EST BERT K GISH EST BERT K GISH EST DCP Ci BERT C BERT BERT C BERT C	ATE, BYRD	Wetland	Data WRP 0.00 MPL	0. EV 0.	00 VP DC	0.00 P Ag. Rel I Activity 0.00	0.00 Broken From Native Sod	

EXPIRED CRP CONTRACT

EXPIRED CRP CONTRACT

	2. SIGN-UP NUMBER		
	35		
3. CONTRACT NUMBER 22250			
7. CONTRACT PERIC	D		
FROM: (MM-DD-YYYY) 10-01-2007	TO: (MM-DD-YYYY 09-30-2017		
Continuous			
ed Appendix to CRP-1, C y of the Appendix/Appen he CRP-1 Appendix and S: CRP-1; CRP-1 Append 2 for additional space	ndices for the any addendum dix and any		
	E. Total Estimate		
e No. D. Acres	Cost-Share \$ 0.00		
ATIONSHIP OF THE L SIGNING IN THE MATIVE CAPACITY	(5) DATE (MM-DD-YYYY)		
(4) TITLE/RELATIONSHIP OF THE INDIVIDUAL SIGNING IN THE REPRESENTATIVE CAPACITY			
L SIGNING IN THE	(5) DATE (MM-DD-YYYY)		
	B. DATE (MM-DD-YYYY)		
	AL SIGNING IN THE		

and civil fraud, privacy, and other statutes may be applicable to the information provided. RETURN THIS COMPLETED FORM TO YOUR COUNTY FSA OFFICE. In accordance with Federal civil rights law and U.S. Department of Agriculture (USDA) civil rights regulations and policies, the USDA, its Agencies, offices, and employees, and institutions participating in or administering USDA programs are prohibited from discriminating based on race, color, national origin, religion, sex, gender identity (including gender expression), sexual orientation, disability, age, martial status, family/parental status, income derived from a public assistance program, political beliefs, or reprisal or retaliation for prior civil rights activity, in any program or activity conducted or funded by USDA (not all bases apply to all programs). Remedies and complaint filing deadlines vary by program or incident.

Persons with disabilities who require alternative means of communication for program information (e.g., Braille, large print, audiotape, American Sign Language, etc.) should contact the responsible Agency or USDA's TARGET Center at (202) 720-2600 (voice and TTY) or contact USDA through the Federal Relay Service at (800) 877-8339. Additionally, program information may be made available in languages other than English.

To file a program discrimination complaint, complete the USDA Program Discrimination Complaint Form, AD-3027, found online at http://www.ascr.usda.gov/complaint-filing_cust.html and at any USDA office or write a letter addressed to USDA and provide in the letter all of the information requested in the form. To request a copy of the complaint form, call (866) 632-9992. Submit your completed form or letter to USDA by: (1) mail: U.S. Department of Agriculture Office of the Assistant Secretary for Civil Rights 1400 Independence Avenue, SW Washington, D.C. 20250-9410; (2) fax: (202) 690-7442; or (3) email: program.intake@usda.gov. USDA is an equal opportunity provider, employer, and lender.






































SCHRADER REAL ESTATE & AUCTION CO., INC. 950 N. Liberty Dr., Columbia City, IN 46725 260-244-7606 or 800-451-2709 SchraderAuction.com

