
#### Omaha/Lincoln Area

## FARMLAND AUCTION

Auction Held at the Waverly Community Center - Waverly, NE






Farm Equipment Will Sell the Next Day on December 16 at 11:00am!

Thursday, December 15.6pm

- 138.5 Tillable Acres Per FSA
- Potential Building Sites
- Power on Tract 2
- Tracts Ranging from 16-130± Acres
- 30 Miles from Omaha & Lincoln





800.451.2709 • www.SchraderAuction.com

Offered in 3 Tracts

Cass County

Elmwood, Nebraska

or Combinations

#### **DISCLAIMER:**

This information booklet includes information obtained or derived from third-party sources. Although believed to be accurate and from reliable sources, such information is subject to verification and is not intended as a substitute for a prospective buyer's independent review and investigation of the property. Prospective buyers are responsible for completing their own due diligence.

THIS PROPERTY IS OFFERED "AS IS, WHERE IS". NO WARRANTY OR REPRESENTATION, STATED OR IMPLIED, IS MADE CONCERNING THE PROPERTY. Without limiting the foregoing, Owner and Auction Company and their respective agents and representatives, assume no liability for (and disclaim any and all promises, representations and warranties with respect to) the information and reports contained herein.



#### SCHRADER REAL ESTATE & AUCTION CO., INC.

950 N. Liberty Dr., Columbia City, IN 46725 260-244-7606 or 800-451-2709 SchraderAuction.com

**PROCEDURE:** The property will be offered in 3 individual tracts & any combination of tracts, or as a whole 163± acre unit. There will be open bidding on all tracts & combinations during the auction as determined by the Auctioneer. Bids on tracts & tract combinations may compete.

**DOWN PAYMENT:** 10% of the total contract purchase price will be due as a down payment on the day of auction, w/ the balance due in cash at closing. The down payment may be made in the form of cashiers check, personal check, or corporate check. Your bidding is not conditional upon financing, so be sure you have arranged financing, if needed, & are capable of paying cash at closing.

**APPROVAL OF BID PRICES:** All successful bidders will be required to enter into purchase agreements at the auction site immediately following the close of the auction. The auction bids are subject to the acceptance or rejection by the Seller.

**DEED:** Seller shall provide Warranty Deed(s).

**EVIDENCE OF TITLE:** The Seller agrees to furnish an Owners Policy of Title Insurance in the amount of the purchase price. Cost of the Title Insurance to be split 50:50 between Buyer & Seller. Any lenders Title Insurance & endorsements will be paid by the Buyer.

**CLOSING:** The closing shall take place by January 31, 2023 or as soon thereafter as applicable closing documents are completed by Seller. Seller & Buver shall share 50:50 the cost of closing.

POSSESSION: Possession shall be delivered at closing.

**REAL ESTATE TAXES:** The Seller shall be responsible for the 2022 calendar year taxes & the Buyer shall be responsible for the taxes due for 2023 calendar year & thereafter.

**SURVEY:** The Seller shall provide a new survey where there is no existing legal description or where new boundaries are created by the tract divisions in this auction. Any need for a new survey shall be determined solely by the Seller. Seller & successful bidder shall each pay half (50:50) of the cost of the survey. The type of survey performed shall be at the Sellers option & sufficient for providing title insurance. Closing prices shall be adjusted to reflect any difference between advertised & surveyed acres, if a new survey is determined to be necessary by the Seller.

**ACREAGE & TRACTS:** All acreages are approximate & have been estimated based on current legal descriptions and/or aerial photos. Any corrections, additions, or deletions will be made known prior to the auction.

AGENCY: Schrader Real Estate & Auction Company, Inc., & their represen-

tatives are exclusive agents of the Seller.

**DISCLAIMER & ABSENCE OF WARRANTIES:** All information contained in this brochure & all related materials are subject to the terms & conditions outlined in the Purchase Agreement. The property is being sold on AS IS, WHERE IS basis, & no warranty or representation, either expressed or implied, concerning the property is made by the Seller or the Auction Company. All sketches & dimensions in the brochure are approximate. Each potential bidder is responsible for conducting his or her own independent inspections, investigations, inquiries, & due diligence concerning the property. The information contained in this brochure is subject to verification by all parties relying on it. No liability for its accuracy, errors, or omissions is assumed by the Seller or the Auction Company. Conduct of the auction & increments of bidding are at the direction & discretion of the Auctioneer. The Seller & Selling Agents reserve the right to preclude any person from bidding if there is any question as to the persons credentials, fitness, etc. All decisions of the Auctioneer are final. ANY ANNOUNCEMENTS MADE THE DAY OF THE SALE TAKE PRECEDENCE OVER PRINTED MATE-RIAL OR ANY OTHER ORAL STATEMENTS MADE.

# **BOOKLET INDEX**

AUCTION REGISTRATION FORMS	PAGE 4
LOCATION & TRACT MAPS	PAGE 9
MAPS	PAGE 13
FSA INFORMATION	PAGE 17
COUNTY TAX INFORMATION	PAGE 21
PRELIMINARY TITLE	PAGE 25
PHOTOS	PAGE 39



# **REGISTRATION FORMS**

#### **BIDDER PRE-REGISTRATION FORM**

#### THURSDAY, DECEMBER 15, 2022 163.5± ACRES – ELMWOOD, NEBRASKA

For pre-registration, this form must be received at Schrader Real Estate and Auction Company, Inc., P.O. Box 508, Columbia City, IN, 46725,

Email to <u>auctions@schraderauction.com</u> or fax to 260-244-4431, no later than Thursday, December 8, 2022. Otherwise, registration available onsite prior to the auction.

BIDDER INFORMATION					
	(FOR OFFICE USE ONLY)				
Name	Bidder #				
Address					
City/State/Zip					
Telephone: (Res) (Office)					
My Interest is in Tract or Tracts #					
BANKING INFORMATION					
Check to be drawn on: (Bank Name)					
City, State, Zip:					
Contact: Phone No:					
HOW DID YOU HEAR ABOUT THIS A	AUCTION?				
$\square$ Brochure $\square$ Newspaper $\square$ Signs $\square$ Internet $\square$ Radi	io 🗆 TV 🗆 Friend				
☐ Other					
WOULD YOU LIKE TO BE NOTIFIED OF FUTURE AUCTIONS?					
☐ Regular Mail ☐ E-Mail	<del>-</del>				
☐ Tillable ☐ Pasture ☐ Ranch ☐ Timber ☐ Recreati	ional				
What states are you interested in?					
Note: If you will be bidding for a partnership, corporation or other entity, with you to the auction which authorizes you to bid and sign a Purchase Ag					
I hereby agree to comply with terms of this sale including, but not limited to, premiums, and signing and performing in accordance with the contract if I ar Real Estate and Auction Company, Inc. represents the Seller in this transaction	n the successful bidder. Schrader				
Signature: D	Date:				

#### Online Auction Bidder Registration 163.5± Acres • Cass County, Nebraska Thursday, December 15, 2022

This form and deposit are only required if you cannot attend the auction and wish to bid remotely through our online bidding system.

This registration form is for the auction listed above only. The person signing this form is personally responsible for any bids placed on the auction site, whether bidding on behalf of their personal account or on behalf of a corporation or other third party. If you are bidding on behalf of a third party, you are responsible for obtaining the necessary documentation authorizing you to bid on behalf of the third party. Schrader Real Estate and Auction Co., Inc. will look to the herein registered bidder for performance on any bid placed on this auction if you are the successful high bidder.

As the registered bidder, I hereby agree to the following statements:

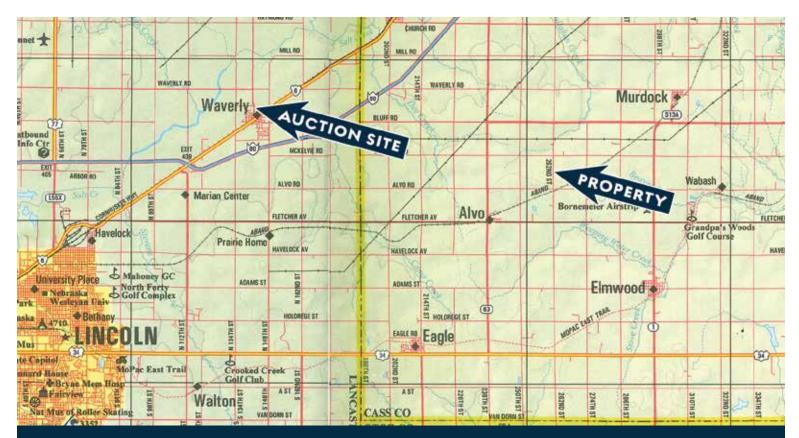
1.	My name and physical address is as follows:
	My phone number is:
2.	I have received the Real Estate Bidder's Package for the auction being held on Thursday, December 15, 2022 at 6:00 PM. (CST)
3.	I have read the information contained in the Real Estate Bidder's Package as mailed to me or by reading the documents on the website (www.schraderauction.com) and understand what I have read.
4.	I hereby agree to comply with all terms of this sale, including paying all applicable buyer's premiums, and signing and performing in accordance with the Real Estate Purchase Agreement if I am the successful bidder.
5.	I understand that Schrader Real Estate and Auction Co., Inc. represent the Seller in this transaction.
6.	I am placing a deposit with Schrader Real Estate and Auction Co., Inc. Escrow in the amount of \$ I understand that the maximum bid or combination of bids I place may not exceed an amount equal to ten times the amount of my deposit. My deposit is being conveyed herewith in the form of a cashier's check payable to Schrader Real Estate and Auction, Co., Inc. Escrow or via wire transfer to the escrow account of Schrader Real Estate and Auction, Co., Inc. per the instructions below. I understand that my deposit money will be returned in full via wire transfer on the next business day if I am not the successful high bidder on any tract or combination of tracts.
	Schrader Real Estate & Auction Company, Inc.  950 North Liberty Drive / P.O. Box 508, Columbia City, IN 46725  Phone 260-244-7606: Fax 260-244-4431: email: auctions@schraderauction.com

For wire instructions please call 1-800-451-2709.

7.	(This for return of your deposit money). My bank name, address and phone number is:							
8.	<b>TECHNOLOGY DISCLAIMER:</b> Schrader Real Estate and Auction Co., Inc., its affiliates, partners and vendors, make no warranty or guarantee that the online bidding system will function as designed on the day of sale. Technical problems can and sometimes do occur. If a technical problem occurs and you are not able to place your bid during the live auction, Schrader Real Estate and Auction Co., Inc., its affiliates, partners and vendors will not be held liable or responsible for any claim of loss, whether actual or potential, as a result of the technical failure. I acknowledge that I am accepting this offer to place bids during a live outcry auction over the Internet <i>in lieu of actually attending the auction</i> as a personal convenience to me.							
9.	This document and your deposit money must be received in the office of Schrader Real Estate & Auction Co., Inc. by <b>4:00 PM, Thursday, December 8, 2022</b> . Send your deposit and return this form via fax or email to: <b>260-244-4431 or auctions@schraderauction.com.</b>							
I unde	rstand and agree to the above statements.							
Regist	ered Bidder's signature Date							
Printed	d Name							
This d	ocument must be completed in full.							
_	receipt of this completed form and your deposit money, you will be sent a bidder number assword via e-mail. Please confirm your e-mail address below:							
E-mail	address of registered bidder:							
convei	you for your cooperation. We hope your online bidding experience is satisfying and nient. If you have any comments or suggestions, please send them to:  © schraderauction.com or call Kevin Jordan at 260-244-7606.							


# LOCATION & TRACT MAPS

## **LOCATION & TRACT MAPS**



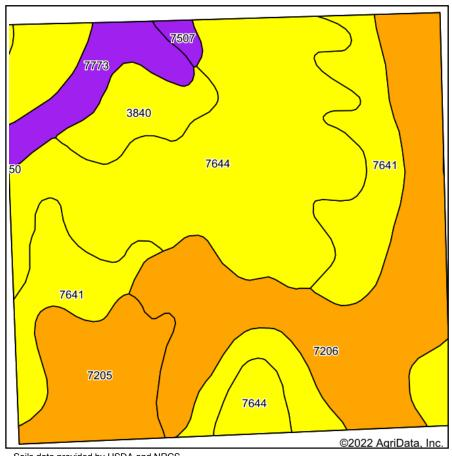
**AUCTION LOCATION:** Waverly Community Center, 11120 N 141st St, Waverly, NE 68462 • From I-80, take exit 409 onto US Hwy 6 east towards Waverly for 2.5 miles. Turn left onto N 141st St for 0.3 miles and the Waverly Community Foundation Building will be on the right side of the road. **DIRECTIONS TO PROPERTY:** From I-80, take exit 420 onto US Hwy 63/238th St south for 5.8 miles. Turn east on Alvo Rd for 2 miles then turn left onto 262nd St for 0.4 miles. Property will be on the east side of the road.

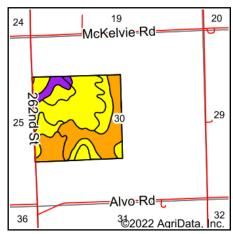
# **LOCATION & TRACT MAPS** McKelvie Rd 15.5± acres 130± acres Alvo Rd 111



# **MAPS**

## **SURETY SOILS MAP**





State: Nebraska County: **Cass** 

30-11N-10E Location: Township: **Elmwood** Acres: 166.87

10/28/2022 Date:





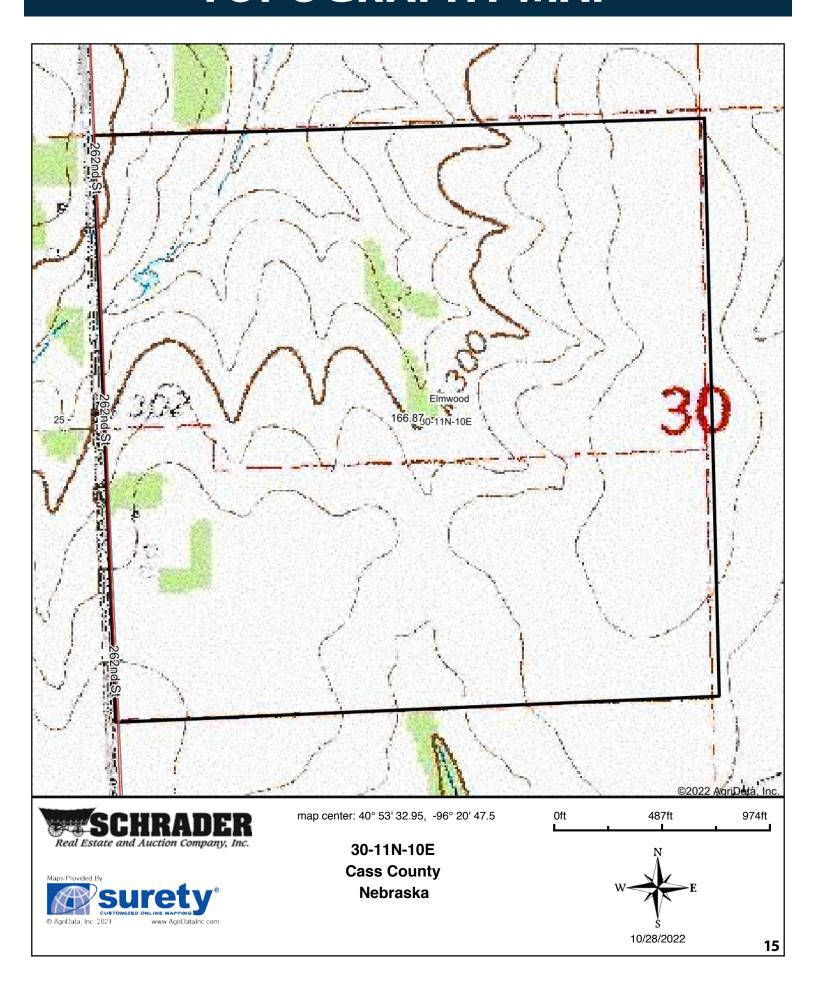



Soils data provided by USDA and NRCS.

30115	uala provided by 03Di	A and in	103.											3
Area :	Symbol: NE025, Soi	il Area \	Version: 21											
Code	Soil Description	Acres	Percent of field	SRPG Legend	Non-Irr Class	Irr Class	SRPG	Alfalfa hay Tons	Corn Bu	Corn Irrigated Bu	Grain sorghum Bu	Soybeans Bu	Soybeans Irrigated Bu	Winter wheat Bu
7644	Yutan silty clay loam, 6 to 11 percent slopes, eroded	58.79	35.2%		IIIe	IVe	65	3	77	94	68	26	29	27
7206	Aksarben silty clay loam, 2 to 6 percent slopes	42.22	25.3%		lle	IIIe	71	4						
7641	Yutan silty clay loam, 2 to 6 percent slopes, eroded	33.31	20.0%		lle	IIIe	69	3	77	94	68	26	29	27
7205	Aksarben silty clay loam, 0 to 2 percent slopes	15.22	9.1%		lw	lw	73							
7773	Colo-Nodaway complex, frequently flooded	8.29	5.0%		IIIw		55	5	84		81	30		35
3840	Geary silty clay loam, 7 to 11 percent slopes, eroded	7.92	4.7%		IVe	IVe	69							
7507	Pawnee clay loam, 6 to 11 percent slopes, eroded	1.12	0.7%		IVe		58							
			Weighte	d Average	2.42	*-	67.7	2.9	46.7	51.9	41.6	15.8	16	16.6

<sup>\*-</sup> Irr Class weighted average cannot be calculated on the current soils data due to missing data. Soils data provided by USDA and NRCS.

## **TOPOGRAPHY MAP**





# **FSA INFORMATION**

## **FSA INFORMATION**

**FARM: 7778** 

Nebraska

U.S. Department of Agriculture

Prepared: 5/10/22 12:35 PM

Cass

Farm Service Agency

Crop Year: 2022

Report ID: FSA-156EZ

**Abbreviated 156 Farm Record** 

Page: 3 of 4

DISCLAIMER: This is data extracted from the web farm database. Because of potential messaging failures in MIDAS, this data is not guaranteed to be an accurate and complete representation of data contained in the MIDAS system, which is the system of record for Farm Records.

Tract Number: 2126

Description D7 S2NW4 & N2SW4 30-11-10

FSA Physical Location:

ANSI Physical Location: Cass, NE

**BIA Range Unit Number:** 

HEL Status: HEL: conservation system is being actively applied

Wetland Status: Tract contains a wetland or farmed wetland

Cass, NE

WL Violations: None

Farmland	Cropland	DCP Cropland	WBP	WRP	EWP	CRP Cropland	GRP
165.7	138.51	138.51	0.0	0.0	0.0	0.0	0.0
State Conservation	Other Conservation	Effective DCP Cropland		ouble opped	MPL/FWP	Native Sod	
0.0	0.0	138.51		0.0	0.0	0.0	
	Base			CCC-505			

Crop	Base Acreage	PLC Yield	CCC-505 CRP Reduction
CORN	65.27	117	0.00
GRAIN SORGHUM	0.73	72	0.00
SOYBEANS	62.05	36	0.00
Total Base Acres:	128.05		

Owners: HOWE FAMILY FARMS LLC


Other Producers: None

## **FSA INFORMATION**



United States Department of Agriculture

Cass County, Nebraska



Common Land Unit
Non-Cropland
Cropland

Tract Boundary PLSS

2020 NAIP Ortho Imagery

2022 Program Year
Map Created April 04, 2022

Farm **7778**Tract **2126** 


Wetland Determination Identifiers

- Restricted Use
- Limited Restrictions
- Exempt from Wetland Provisions

Tract Cropland Total: 138.51 acres

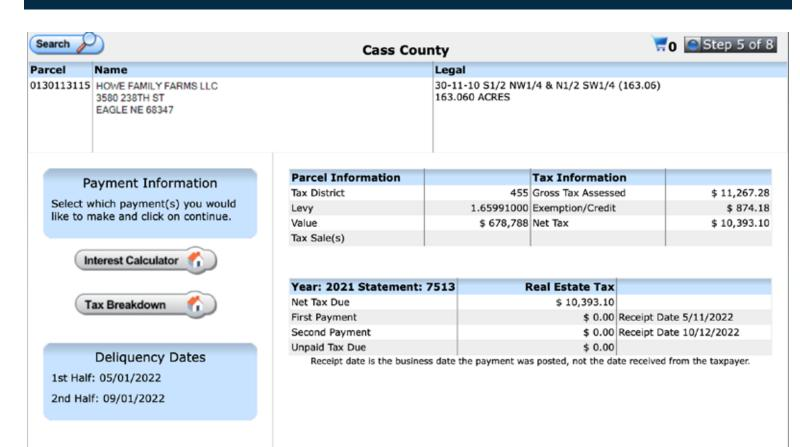
Crop-Type-Intended Use is as listed unless noted on map. Com/Yellow/Grain; SB/COM/Grain; Grass/Bro/LS; All NI

United States Department of Agriculture (USDA) Farm Service Agency (FSA) maps are for FSA Program administration only. This map does not represent a legal survey or reflect actual ownership rather it depicts the information provided directly from the producer and/or National Agricultural Imagery Program (NAIP) imagery. The producer accepts the data 'as is' and assumes all risks associated with its use. USDA-FSA assumes no responsibility for actual or consequential damage incurred as a result of any user's reliance on this data outside FSA Programs. Wetland identifiers do not represent the size, shape, or specific determination of the area. Refer to your original determination (CPA-026 and attached maps) for exact boundaries and determinations or contact USDA Natural Resources Conservation Service (NRCS).



# COUNTY TAX INFORMATION

## **COUNTY TAX INFORMATION**



## **COUNTY TAX INFORMATION**

Taxes Due Served by WEBSERVER-2 Cass County Step Number

Submit Query0

Parcel Name Legal

0130113115 30-11-10 S1/2 NW1/4 & N1/2 SW1/4 (163.06)

30-11-10 S1/2 NW1/4 & N1/2 SW1/4 (163.06)

163.060 ACRES

Parcel Name/Legal Description

 Parcel
 Name/Legal Description

 0130113115
 30-11-10 S1/2 NW1/4 & N1/2 SW1/4 (163.06)

 163.060 ACRES
 163.060 ACRES

Payment Information

Select which payment(s) you would like to make and click on continue.

#### Interest Calculator

Tax Breakdown

Deliquency Dates

1st Half: 05/01/2022 2nd Half: 09/01/2022

Parcel Information	Tax Information	
Tax District	455 Gross Tax Assessed	\$ 11,267.28
Levy	1.65991000 Exemption/Credit	\$ 874.18
Value	\$ 678,788 Net Tax	\$ 10,393.10
Tax Sale(s)		
Tax Information		
Statement Number		2021-7513 (RE)
Tax District		455
Levy		1.65991000
Value		\$ 678,788
Gross Tax Assessed		\$ 11,267.28
Exemption/Credit		\$ 874.18
Net Tax		\$ 10,393.10
Tax Sale(s)		
Year: 2021 Statement: 7513	Real Estate Tax	
Net Tax Due	\$ 10,393.10	
First Payment	\$ 0.00 Receipt Date 5/11/2022	
Second Payment	\$ 0.00 Receipt Date 10/12/2022	
Unpaid Tax Due	\$ 0.00	
Payment Information		
Net Tax Due	\$ 10,393.10	
First Payment	\$ 0.00 Receipt Date 5/11/2022	
Second Payment	\$ 0.00 Receipt Date 10/12/2022	
Unneid Tax Due	\$0.00	


Receipt date is the business date the payment was posted, not the date received from the taxpayer.

The information provided in this site is the most recent and most accurate data available. All information contained herein is for informational purposes only. MIPS Inc does not warrant that such information is accurate and error free. This information is provided on an "as is" basis without warranties of any kind, either expressed or implied, including, but not limited to, the implied warranties of merchantability or fitness for a particular purpose. MIPS Inc shall not be liable for any direct, indirect, incidental, special or consequential damages arising out of the use of such information or the inability to use such information. MIPS also is not, nor shall be party to or subject to any warranty or any breach of any kind. The User acknowledges and agrees that the use of such information is at the sole risk of the User

Copyright © 2004 Nebraska Association of County Officials. All rights reserved.

Levy Breakdown close icon

Description	Levy	Tax
COUNTY (100)	0.32910100	2,060.58
SD 145 WAVERLY GEN	1.03802300	6,499.31
SD 145 BOND 16B 9-12	0.00676700	42.37
SD 145 BOND 16 A K-8	0.02908300	182.10
SD 145 QCPF 2012	0.00721400	45.17
SD 145 QCPF 2013	0.01636900	102.49
SD 145 BOND 2015	0.02515600	157.51
SD 145 BOND 2016	0.01774600	111.11
ESU #6 (6915)	0.01563000	97.86
COMM COL (7100)	0.09370000	586.68
NRD (7300)	0.02722400	170.46
FIRE MURDOCK	0.04633100	290.09
AG (9200)	0.00756600	47.37



Midwest Title Inc. 10410 South 144th Street Omaha, NE 68138 Phone: (402)493-6200 Fax: (402)896-0466 www.midwesttitle.com

team@midwesttitle.com



Date: November 18, 2022

RE: No Situs Address, Alvo, NE 68304

To Whom it May Concern:

Thank you for choosing Midwest Title Inc. for your Title Insurance Policy. Attached you will find the following documents.

- 1. Insured Closing Protection Letter
- 2. Title Insurance Commitment
- 3. Invoice with the Title Insurance Premium(s) and if required, costs for Endorsements to the Title Insurance Policy.
- 4. Chain of Title (24 Months)
- 5. Privacy Statement
- 6. Wire Instructions

Please Note: The Trustee for the Deed of Trust should not be Midwest Title Inc.. If we are required to be named trustee please use Old Republic National Title Insurance Company, 14323 S. Outer 40 Rd., Suite 200-S, Chesterfield, MO 63017.

Also, when requesting Midwest Title Inc. to record Documents for your closing, please make the check for the recording fees to Midwest Title Inc.. We choose to electronically record documents where available. The charge for this service is \$5.00 per document.

We appreciate your business, please, if you have any questions or need any revision to the commitment contact us at the phone number or email listed above.

Warm Regards,

Jerry Niebur Midwest Title Inc.

7/2020

*****  *OLD REPUBLIC TITL  ****	<u>E</u>
FACTS	WHAT DOES OLD REPUBLIC TITLE DO WITH YOUR PERSONAL INFORMATION?

Why?	Financial companies choose how they share your personal information. Federal law gives consumers the right to limit some but not all sharing. Federal law also requires us to tell you how we collect, share, and protect your personal information. Please read this notice carefully to understand what we do.
What?	<ul> <li>The types of personal information we collect and share depend on the product or service you have with us. This information can include:</li> <li>Social Security number and employment information</li> <li>Mortgage rates and payments and account balances</li> <li>Checking account information and wire transfer instructions</li> <li>When you are <i>no longer</i> our customer, we continue to share your information as described in this notice.</li> </ul>
How?	All financial companies need to share customers' personal information to run their everyday business. In the section below, we list the reasons financial companies can share their customers' personal information; the reasons Old Republic Title chooses to share; and whether you can limit this sharing.

Reasons we can share your personal information	Does Old Republic Title Share?	Can you limit this sharing?
For our everyday business purposes - such as to process your transactions, maintain your account(s), or respond to court orders and legal investigations, or report to credit bureaus	Yes	No
For our marketing purposes - to offer our products and services to you	No	We don't share
For joint marketing with other financial companies	No	We don't share
For our affiliates' everyday business purposes - information about your transactions and experiences	Yes	No
For our affiliates' everyday business purposes - information about your creditworthiness	No	We don't share
For our affiliates to market to you	No	We don't share
For non-affiliates to market to you	No	We don't share

Go to www.oldrepublic.com (Contact Us)

**27** 

Privacy Policy 22-10-36464

#### Page 2

28

Who we are				
Who is providing this notice?	Companies with an Old Republic Title name and other affiliates. Please see below for a list of affiliates.			
What we do				
How does Old Republic Title protect my personal information?	To protect your personal information from unauthorized access and use, we use security measures that comply with federal law. These measures include computer safeguards and secured files and buildings. For more information, visit <a href="https://www.oldrepublictitle.com/privacy-policy">https://www.oldrepublictitle.com/privacy-policy</a> .			
How does Old Republic Title collect my personal information?	<ul> <li>We collect your personal information, for example, when you:</li> <li>Give us your contact information or show your driver's license</li> <li>Show your government-issued ID or provide your mortgage information</li> <li>Make a wire transfer</li> <li>We also collect your personal information from others, such as credit bureaus, affiliates, or other companies.</li> </ul>			
Why can't I limit all sharing?	<ul> <li>Federal law gives you the right to limit only:</li> <li>Sharing for affiliates' everyday business purposes - information about your creditworthiness</li> <li>Affiliates from using your information to market to you</li> <li>Sharing for non-affiliates to market to you</li> <li>State laws and individual companies may give you additional rights to limit sharing. See the State Privacy Rights section location at <a href="https://www.oldrepublictitle.com/privacy-policy">https://www.oldrepublictitle.com/privacy-policy</a> for your rights under state law</li> </ul>			
Definitions				
Affiliates	Companies related by common ownership or control. They can be financial and nonfinancial companies.  • Our affiliates include companies with an Old Republic Title name, and financial companies such as Attorneys' Title Fund Services, LLC, Lex Terrae National Title Services, Inc., Mississippi Valley Title Services Company, and The Title Company of North Carolina.			
Non-affiliates	Companies not related by common ownership or control. They can be financial and non-financial companies.  • Old Republic Title does not share with non-affiliates so they can market to you			
Joint marketing	A formal agreement between non-affiliated financial companies that together market financial products or services to you.  • Old Republic Title doesn't jointly market.			

Privacy Policy 22-10-36464

#### Page 3

Affiliates Who May b	e Delivering This No	tice		
American First Title & Trust Company	American Guaranty Title Insurance Company	Attorneys' Title Fund Services, LLC	Compass Abstract, Inc.	eRecording Partners Network, LLC
Genesis Abstract, LLC	Guardian Consumer Services, Inc.	iMarc, Inc.	Kansas City Management Group, LLC	L.T. Service Corp.
Lenders Inspection Company	Lex Terrae National Title Services, Inc.	Lex Terrae, Ltd.	Mississippi Valley Title Services Company	National Title Agent's Services Company
Old Republic Branch Information Services, Inc.	Old Republic Diversified Services, Inc.	Old Republic Escrow of Vancouver, Inc.	Old Republic Exchange Company	Old Republic National Ancillary Services, Inc.
Old Republic National Commercial Title Services, Inc.	Old Republic Title and Escrow of Hawaii, Ltd.	Old Republic National Title Insurance Company	Old Republic Title Company	Old Republic Title Companies, Inc.
Old Republic Title Company of Conroe	Old Republic Title Company of Indiana	Old Republic Title Company of Nevada	Old Republic Title Company of Oklahoma	Old Republic Title Company of Oregon
Old Republic Title Company of St. Louis	Old Republic Title Company of Tennessee	Old Republic Title Information Concepts	Old Republic Title Insurance Agency, Inc.	Old Republic Title, Ltd.
RamQuest Software, Inc.	Republic Abstract & Settlement , LLC	Sentry Abstract Company	Surety Title Agency, Inc.	The Title Company of North Carolina
Trident Land Transfer Company, LLC				

Privacy Policy 22-10-36464

29

Remit payment to:		Invoice
Billed to:	Invoice number: Invoice date: Please pay before: Our file number:	
Property: No Situs Address Alvo, NE 68304 Cass County		

Subtotal:

**AMOUNT** 

Invoice total:

Less payments received:

Balance due:

**DESCRIPTION** 



## SCHEDULE A ALTA COMMITMENT

1. Commitment Date: October 25, 2022 at 08:00 AM

2. Policy to be issued:

(a) ALTA Owners Policy (06/17/06) Amount: \$0.00

Premium: \$0.00

Insured Closing Protection Letter: \$0.00

Total: \$0.00

Proposed Insured:

**TBD** 

(b) ALTA Loan Policy (06/17/06) Amount: \$0.00

Premium: \$0.00

Insured Closing Protection Letter: \$0.00

Total: \$0.00

Proposed Insured:

To Be Determined, its successors and/or assigns as their respective interests may appear.

- 3. The estate or interest in the Land described or referred to in this Commitment is Fee Simple.
- 4. The Title is, at the Commitment Date, vested in:

Howe Family Farms, LLC, a Nebraska Limited Liability Company

5. The Land is described as follows:

The South Half of the Northwest Quarter and the North Half of the Southwest Quarter of Section 30, Township 11 North, Range 10 East of the 6th P.M., Cass County, Nebraska

#### **SCHEDULE A**

(Continued)

#### SCHEDULE B-I ALTA COMMITMENT

#### Requirements

All of the following Requirements must be met:

- 1. The Proposed Insured must notify the Company in writing of the name of any party not referred to in this Commitment who will obtain an interest in the Land or who will make a loan on the Land. The Company may then make additional Requirements or Exceptions.
- 2. Pay the agreed amount for the estate or interest to be insured.
- 3. Pay the premiums, fees, and charges for the Policy to the Company.
- 4. ORDER VERBAL UPDATE FROM TITLE COMPANY PRIOR TO CLOSING TO DETECT ANY MATTERS APPEARING OF RECORD AFTER EFFECTIVE DATE OF THIS COMMITMENT IN ORDER TO DELETE EXCEPTION "1" UNDER SCHEDULE B-II.
- 5. Owner's Affidavit be executed and returned to this company in order to issue final policy.
- 6. NOTE: If any additional endorsements are required by the lender, they must be ordered prior to closing. Any endorsements ordered after closing will be billed directly to the lender.
- 7. Documents satisfactory to the Company that convey the Title or create the Mortgage to be insured, or both, must be properly authorized, executed, delivered, and recorded in the Public Records.
  - a. Warranty Deed executed by Howe Family Farms, LLC, a Nebraska Limited Liability Company to TBD, conveying subject property.
  - b. Deed of Trust executed by TBD to the Trustee for To Be Determined, securing the principal amount of \$0.00 to be filed in the Cass County Register of Deeds Office.
- 8. REQUIRE Howe Family Farms, LLC, a Nebraska Limited Liability Company to provide to Midwest Title a complete copy of the Articles of Organization and Operating Agreement and all amendments to said Articles of Organization and Operating Agreement in addition to a Resolution executed by all managers and/or members authorizing the proposed transaction. Midwest Title reserves the right to make such additional requirements as it may deem necessary upon review of said Articles of Organization and Operating Agreement and amendments.
- 9. REQUIRE Reconveyance of Deed of Trust filed in Book 140 at Page 892.

### SCHEDULE B-II ALTA COMMITMENT

#### Exceptions

THIS COMMITMENT DOES NOT REPUBLISH ANY COVENANT, CONDITION, RESTRICTION, OR LIMITATION CONTAINED IN ANY DOCUMENT REFERRED TO IN THIS COMMITMENT TO THE EXTENT THAT THE SPECIFIC COVENANT, CONDITION, RESTRICTION, OR LIMITATION VIOLATES STATE OR FEDERAL LAW BASED ON RACE, COLOR, RELIGION, SEX, SEXUAL ORIENTATION, GENDER IDENTITY, HANDICAP, FAMILIAL STATUS, OR NATIONAL ORIGIN.

The Policy will not insure against loss or damage resulting from the terms and provisions of any lease or easement identified in Schedule A, and will include the following Exceptions unless cleared to the satisfaction of the Company:

 Any defect, lien, encumbrance, adverse claim, or other matter that appears for the first time in the Public Records or is created, attaches, or is disclosed between the Commitment Date and the date on which all of the Schedule B, Part I—Requirements are met.

#### Standard Exceptions

- (a) Rights or claims of parties in possession not shown by the public records.
  - (b) Easements, or claims of easements, not shown by the public records.
  - (c) Encroachments, overlaps, boundary line disputes, or other matters which would be disclosed by an accurate survey.
  - (d) Any lien, or right to a lien, for services, labor or material heretofore, or hereafter furnished, imposed by law and not shown by the public records.

#### Special Exceptions

2021 County Taxes, assessments or any other governmental charges which become due and payable or constitutes a lien in the year 2022 after the date of the policy and any subsequent years.

Parcel/Key Number: 0130113115

2021 County Taxes: \$10,393.10, Paid in Full 2020 and all Prior Years: Paid in Full

SID Number: n/a

Taxable Value: \$678,788.00

Property Address: No Situs Address, Alvo, NE, 68304

NOTE: 2021 First Half Taxes are due on or before April 30, 2022 and are considered delinquent as of May 1, 2022; 2021 Second Half Taxes are due on or before August 31, 2022 and are considered delinquent as of September 1, 2022. Any taxes that are delinquent will accrue interest on a daily basis.

- Easement, Dated April 17, 1985, Recorded July 18, 1985, Book 31, Page 714, Miscellaneous Recorded, Cass County, Nebraska, wherein a permanent easement is hereby granted to Omaha Public Power District, its successors and assigns, to construct, operate and maintain its facilities, together with rights of

This page is only part of a 2016 ALTA Commitment for Title Insurance. This Commitment is not valid without the Notice; the Commitment to Issue Policy; the Commitment Conditions; Schedule B, Part I – Requirements; and Schedule B, Part II – Exceptions.

ORT Form 4690 NE B II 8-1-16 Schedule B II ALTA Commitment for Title Insurance 22-10-36464

#### **SCHEDULE B-II**

(Continued)

ingress and egress, upon, over, along and under a strip of land 10 feet in width to provide for the installation of customer service in the Northwest Quarter of the Southwest Quarter of Section 30, Township 11 North, Range 10 East of the 6th P.M., Cass County, Nebraska.

#### 6. 24 Month Chain of Title:

Howe Family Farms, LLC, a Nebraska Limited Liability Company by Warranty Deed dated September 30, 2015 filed October 1, 2015 in Book 77 at Page 219 of the Cass County Register of Deeds Office.

#### **OWNER'S AFFIDAVIT**

STATE OF NEBRASKA	)	)
	)	SS.
COUNTY OF DOUGLAS	j	)

The undersigned, hereinafter referred to as Affiant (whether one or more), of lawful age, being first duly sworn upon oath, in order to induce Midwest Title Inc. to issue its policies of title insurance, in accordance with Commitment Number 22-10-36464 on the property legally described as follows:

The South Half of the Northwest Quarter and the North Half of the Southwest Quarter of Section 30, Township 11 North, Range 10 East of the 6th P.M., Cass County, Nebraska

Commonly known as: No Situs Address, Alvo, NE 68304

I/WE hereby state and declare:

THAT there are no persons in possession of any portion of the premises other than pursuant to a recorded document, except as stated herein.

THAT Affiant has owned the premises and improvement continuously and exclusively for six months.

THAT there are no unpaid obligations, dues or assessments payable to any homeowners association, condominium regime or other such organization at date hereof.

THAT there are no unrecorded contracts, leases, easements, or other agreements, documents or interests relating to the premises except as stated herein.

THAT there are no unpaid bills or claims for labor or services performed or materials furnished or delivered during the last twelve months for alterations, repair work, or new construction on the premises for which payment has not been made.

THAT there are not chattel mortgages, security agreements, financing statements or personal property leases affecting any fixtures, appliances or equipment which are now installed in or upon the premises.

THAT there are no easement grants, including joint drive or party wall, affecting subject premises other than those recorded and shown in the above referenced Commitment.

THAT there are no public improvement in the vicinity of the premises under construction, completed but not assessed, or contemplated, which could be a basis for any special assessment being levied after closing against the premises. All current assessments have been paid.

THAT there are no encroachments of any improvements; including fences, driveways, stoops, decks, eaves; onto adjoining property; including streets; or onto easement grants; not from adjoining property on subject premises. And there have been no disputes with neighbors or others over the location of any improvement or boundary lines.

THAT there are no unsatisfied judgment of record, or tax liens, against Affiant, nor any actions pending in any court, State or Federal, which could affect subject premises, except as shown in the Commitment.

THAT Affiant represents that there are smoke detectors located in said premises, or that prior to closing Affiant will install approved smoke detectors, as required by law at his expense.

THAT there have been no bankruptcy, divorce or dissolution of marriage proceedings involving Affiant during the time Affiant has had any interest in the premises, except as shown in the Commitment.


THAT there is no other name under which Affiant has operated or been known; including maiden name, previous married name or professional name; which could result or has resulted in the attachment of a lien or judgment to subject premises.

Affiant makes the above representations, except as modified herein and hereby indemnifies and agrees to hold harmless Midwest Title Inc. and Old Republic National Title Insurance Company from any loss or damage they may suffer, including, but not limited to, legal fees, court costs, expenses, closing costs, and losses suffered as a result of any claim against the premises based upon facts contrary to the above representations.

This instrument is being executed and delivered to purchaser, lender and title company to induce them to consummate the transaction contemplated thereby, and forms a complete agreement by itself. All parties to this transaction may rely upon the representations jointly and severally.

Dated:	
Howe Family Farms, LLC, a Nebraska Limited Liability Company	
BY: Nathan Howe	
STATE OF NEBRASKA	
COUNTY OF DOUGLAS	
The foregoing instrument was acknowledged before me this, by Nathan, by Nathan Howe, as of Howe Family Farms, LLC, a Nebraska Limited Liability Company, on behalf of said entity after being authorized so to do.	ng
Notary Public:	

Owners Affidavit 22-10-36464































### SCHRADER REAL ESTATE & AUCTION CO., INC.

950 N. Liberty Dr., Columbia City, IN 46725 260-244-7606 or 800-451-2709 SchraderAuction.com





