SIERRA TITLE INSURANCE GUARANTY COMPANY, INC.

SCHEDULE A

Effective Date: September 20, 2023 GF No.: 2023-1848

Commitment No. 2023-1848, issued September 28, 2023, 08:00 AM

1. The policy or policies to be issued are:

a. OWNER'S POLICY OF TITLE INSURANCE (Form T-1)

(Not applicable for improved one-to-four family residential real estate)

Policy Amount: \$0.00

PROPOSED INSURED: To Be Determined

b. TEXAS RESIDENTIAL OWNER'S POLICY OF TITLE INSURANCE

ONE-TO-FOUR FAMILY RESIDENCES (Form T-1R)

Policy Amount:

PROPOSED INSURED:

c. LOAN POLICY OF TITLE INSURANCE (Form T-2)

Policy Amount:

PROPOSED INSURED:

Proposed Borrower:

d. TEXAS SHORT FORM RESIDENTIAL LOAN POLICY OF TITLE INSURANCE (Form T-2R)

Policy Amount:

PROPOSED INSURED:

Proposed Borrower:

e. LOAN TITLE POLICY BINDER ON INTERIM CONSTRUCTION LOAN (Form T-13)

Binder Amount:

PROPOSED INSURED:

Proposed Borrower:

f. OTHER

Policy Amount:

PROPOSED INSURED:

2. The interest in the land covered by this Commitment is:

Fee Simple

3. Record title to the land on the Effective Date appears to be vested in:

Sumner Family Partnership, Ltd

SCHEDULE A

(Continued)

4. Legal description of land:

All of Block 401 of the E.S. Hunt et al Subdivision of Share 31 and other shares, Espiritu Santo Grant, Cameron County, Texas; Said Block containing 100.6 acres of land more or less. Save and Except that portion of land as described in the Declaration of Taking styled United States of America vs. Sumner Family Partnership, LTD etal, recorded in Volume 15932, Page 81, Official Records, Cameron County, Texas and in Amendment to Declaration of Taking recorded in Volume 17586, Page 198, Official Records, Cameron County, Texas.

Note: The Company is prohibited from insuring the area or quantity of land described herein. Any statement in the above legal description is not a representation that such area or quantity is correct, but is made only for informational and/or identification purposes and does not override or alter the insuring provisions of Item two [2] of Schedule "B" hereof.

SCHEDULE B

Commitment No.: 2023-1848 GF No.: 2023-1848

EXCEPTIONS FROM COVERAGE

In addition to the Exclusions and Conditions and Stipulations, your Policy will not cover loss, costs, attorney's fees, and expenses resulting from:

- 1. The following restrictive covenants of record itemized below:
- 2. Any discrepancies, conflicts, or shortages in area or boundary lines, or any encroachments or protrusions, or any overlapping of improvements.
- 3. Homestead or community property or survivorship rights, if any of any spouse of any insured. (Applies to the Owner's Policy only.)
- 4. Any titles or rights asserted by anyone, including, but not limited to, persons, the public, corporations, governments or other entities,
 - a. to tidelands, or lands comprising the shores or beds of navigable or perennial rivers and streams, lakes, bays, gulfs or oceans, or
 - b. to lands beyond the line of the harbor or bulkhead lines as established or changed by any government, or
 - c. to filled-in lands, or artificial islands, or
 - d. to statutory water rights, including riparian rights, or
 - e. to the area extending from the line of mean low tide to the line of vegetation, or the rights of access to that area or easement along and across that area.

(Applies to the Owner's Policy only.)

- 5. Standby fees, taxes and assessments by any taxing authority for the year 2023, and subsequent years; and subsequent taxes and assessments by any taxing authority for prior years due to change in land usage or ownership, but not those taxes or assessments for prior years because of an exemption granted to a previous owner of the property under Section 11.13, Texas Tax Code, or because of improvements not assessed for a previous tax year. (If Texas Short form Residential Loan Policy (T-2R) is issued, that policy will substitute "which become due and payable subsequent to Date of Policy" in lieu of "for the year 2023, and subsequent years.")
- 6. The terms and conditions of the documents creating your interest in the land.
- Materials furnished or labor performed in connection with planned construction before signing and delivering the lien document described in Schedule A, if the land is part of the homestead of the owner. (Applies to the Loan Title Policy Binder on Interim Construction Loan only, and may be deleted if satisfactory evidence is furnished to us before a binder is issued.)
- 8. Liens and leases that affect the title to the land, but that are subordinate to the lien of the insured mortgage. (Applies to Loan Policy (T-2) only.)

SCHEDULE B

(Continued)

- 9. The Exceptions from Coverage and Express Insurance in Schedule B of the Texas Short Form Residential Loan Policy of Title Insurance (T-2R). (Applies to Texas Short Form Residential Loan Policy of Title Insurance (T-2R) only.) Separate exceptions 1 through 8 of this Schedule B do not apply to the Texas Short Form Residential Loan Policy of Title Insurance (T-2R).
- 10. The following matters and all terms of the documents creating or offering evidence of the matters:
 - a. Rights of Parties in Possession. (APPLIES TO OWNER'S POLICY ONLY)
 - b. Mineral interest, together with all rights relative thereto, express or implied, as described in that certain instrument executed by Winsted Corporation to Southland life Insurance Company, dated November 20, 1944, filed for record in the Office of the County Clerk of Cameron County, Texas in Volume 7, Page 171, Oil and Gas Lease Records Cameron County, Texas, reference to which instrument is made for all intents and purposes. Title to said interest not checked subsequent to the date of the aforesaid instrument.
 - c. Mineral interest, together with all rights relative thereto, express or implied, as described in that certain instrument executed by Southland Life Insurance Company to C. J. Delespine and wife, Imogene Delespine, dated April 5, 1943, filed for record in the Office of the County Clerk of Cameron County, Texas in Volume 325, Page 103, Deed Records, Cameron County, Texas, reference to which instrument is made for all intents and purposes. Title to said interest not checked subsequent to the date of the aforesaid instrument.
 - d. Mineral interest, together with all rights relative thereto, express or implied, as described in that certain instrument executed by Jessie Ida Rusteberg, Individually and as Independent Executrix of the Estate of Fred H. Rusteberg, Jr., to Laverne Sumner and wife, Thelma Mae Sumner, dated April 1, 1969, filed for record in the Office of the County Clerk of Cameron County, Texas in Volume 870, Page 63, Deed Records, Cameron County, Texas, reference to which instrument is made for all intents and purposes. Title to said interest not checked subsequent to the date of the aforesaid instrument.
 - e. Easements, rights, rules and regulations in favor of Cameron County Drainage District No. 1.
 - f. Easement granted to County of Cameron, Texas, by Winsted Corporation, dated August 11, 1943, filed for record in the Office of the County Clerk of Cameron County, Texas in Volume 326, Page 50, Deed Records, Cameron County, Texas.
 - g. Easement granted to County of Cameron, Texas, by Fred Rusteberg, Jr. and wife, Jesse Rusteberg, dated August 5, 1943, filed for record in the Office of the County Clerk of Cameron County, Texas in Volume 326, Page 52, Deed Records, Cameron County, Texas.
 - h. Easement granted to United States of America, by Cameron County, Texas, dated August 19, 1943 [ack], filed for record in the Office of the County Clerk of Cameron County, Texas in Volume 326, Page 53, Deed Records, Cameron County, Texas.
 - Easement granted to Fred Rusteberg, Jr., by Pearl T. Singer, dated September 22, 1959, filed for record in the Office of the County Clerk of Cameron County, Texas in Volume 682, Page 157, Deed Records, Cameron County, Texas.
 - j. Easement granted to Fred Rusteberg, Jr., by Pearl T. Singer, dated September 22, 1959, filed for record in the Office of the County Clerk of Cameron County, Texas in Volume 682, Page 159, Deed Records, Cameron County, Texas.

SCHEDULE B

(Continued)

- k. Utility Easement granted to Brownsville Public Utilities Board of the City of Brownsville, by Sumner Family Partnership, Ltd., dated October 31, 2003, filed for record in the Office of the County Clerk of Cameron County, Texas in Volume 9608, Page 79, Official Records, Cameron County, Texas.
- Easement for Right of Way granted to AEP Texas Central Company, a Texas Corporation, by The Secretary of the Department of Homeland Security, dated October 4, 2011, filed for record in the Office of the County Clerk of Cameron County, Texas in Volume 18117, Page 47, Official Records, Cameron County, Texas.
- Right of Way Easement granted to Cameron County, by Fred Rusteberg, Jr., dated August 16,
 1946, filed for record in the Office of the County Clerk of Cameron County, Texas in Volume 396,
 Page 459, Deed Records, Cameron County, Texas.
- n. Right of Way Easement granted to Cameron County, by Fred Rusteberg, Jr. and wife, Jessie C. Rusteberg, dated October 2, 1951, filed for record in the Office of the County Clerk of Cameron County, Texas in Volume 524, Page 276, Deed Records, Cameron County, Texas.
- o. Right of Way Easement granted to El Jardin Water Supply, by Brownsville P.U.B., dated May 4, 2006, filed for record in the Office of the County Clerk of Cameron County, Texas in Volume 13669, Page 233, Official Records, Cameron County, Texas.
- p. Order Granting Petitions of Landowners for Inclusion in the Brownsville Irrigation District dated July 8, 2011, recorded in Volume 17829, Page 216, Official Records, Cameron County, Texas.
- q. Conveyance of Water Rights dated July 14, 2011 from Sumner Family Partnership, Ltd. to Brownsville Irrigation District, recorded in Volume 18608, Page 230, Official Records, Cameron County, Texas.
- r. Easements or claims of easements which are not a part of the public record.
- s. Prescriptive rights for roads, public or private, ditches, canals and/or utilities which are not a part of the public record, but visible from an inspection of the proposed insured land(s) or revealed by a proper survey.
- t. Any unrecorded leases or rental agreements, written or oral, together with the rights of any tenant thereunder or tenant at will.
- u. Any encroachment, encumbrance, violation, variation, or adverse circumstance affecting the title that would be disclosed by an accurate and complete land survey of the land.
 (Note: Upon receipt of a survey acceptable to Company, this exception will be deleted. Company reserves the right to add additional exceptions per its examination of said survey.)

SCHEDULE C

Commitment No.: 2023-1848 GF No.: 2023-1848

Your Policy will not cover loss, costs, attorney's fees, and expenses resulting from the following requirements that will appear as Exceptions in Schedule B of the Policy, unless you dispose of these matters to our satisfaction, before the date the Policy is issued:

- Documents creating your title or interest must be approved by us and must be signed, notarized and filed for record.
- 2. Satisfactory evidence must be provided that:
 - a. no person occupying the land claims any interest in that land against the persons named in paragraph 3 of Schedule A,
 - b. all standby fees, taxes, assessments and charges against the property have been paid,
 - c. all improvements or repairs to the property are completed and accepted by the owner, and that all contractors, sub-contractors, laborers and suppliers have been fully paid, and that no mechanic's, laborer's or materialmen's liens have attached to the property,
 - d. there is legal right of access to and from the land,
 - e. (on a Loan Policy only) restrictions have not been and will not be violated that affect the validity and priority of the insured mortgage.
- 3. You must pay the seller or borrower the agreed amount for your property or interest.
- 4. Any defect, lien or other matter that may affect title to the land or interest insured, that arises or is filed after the effective date of this Commitment.
- 5. With respect to Sumner Family Partnership, a limited partnership, the Title Company will require:
 - a) A copy of the Limited Partnership Agreement, together with all amendments thereto, if any, to determine the authority of the party(ies) to act on behalf of the limited partnership.
 - b) Satisfactory evidence that the Certificate of Limited Partnership or the Statement of Foreign Qualifications of a Foreign Limited Partnership has been filed with the office of the Secretary of State to verify that the limited partnership has qualified as such and to identify all of the general partners.
- 6. Subject to checking Buyer(s) name.
- 7. Title Company reserves the right to revise any proposed insuring provision herein or make additional requirements upon its review of any additional documentation or information, including but not limited to a qualified approved survey.
- 8. The Earnest Money Contract you entered into to purchase the land, may provide that the standard title policy contains an exception as to discrepancies, conflicts, shortages in area or boundary lines, encroachments or protrusions, or overlapping improvements, and that Parties, at Parties expense, may have the exception amended to read, shortages in area, thereby giving you coverage for those matters. The Texas Title Insurance Information portion of the Commitment for Title Insurance advises that an Owner's Policy will insure against loss because of discrepancies or conflicts in boundary lines, encroachments or protrusions, or overlapping improvements if an additional premium for the coverage. Any Owner's Policy issued in connection with the closing of the proposed transaction will contain this coverage and an additional premium will be charged unless on or before the date of closing the Company is advised in writing that this coverage is rejected.

SCHEDULE C

(Continued)

- 9. Beginning January 1, 2004, all deeds, mortgages, and deeds of trust must include the following Notice on the front of the documents: NOTICE OF CONFIDENTIALITY RIGHTS: IF YOU ARE A NATURAL PERSON, YOU MAY REMOVE OR STRIKE ANY OF THE FOLLOWING INFORMATION FROM THIS INSTRUMENT BEFORE IT IS FILED FOR RECORD IN THE PUBLIC RECORDS: YOUR SOCIAL SECURITY NUMBER OR YOUR DRIVERS LICENSE NUMBER.
- 10. In accordance with Procedural Rule P-30 (Guaranty Assessment Recoupment Charge), a Policy Guaranty Fee of \$2.00 for each Owner's Policy and Loan Policy issued must be collected at time of closing and remitted by the Title Company on all transactions closed on or after May 1, 2019. The Policy Guaranty Fee will be disclosed on the Closing Disclosure and/or the Texas Disclosure Form (Form T-64) as appropriate.

SCHEDULE D

Commitment No.: 2023-1848 GF No.: 2023-1848

Pursuant to the requirements of Rule P-21, Basic Manual of Rules, Rates and Forms for the writing of Title Insurance in the State of Texas, the following disclosures are made:

A-1. The following individuals are Directors and/or Officers of **SIERRA TITLE INSURANCE GUARANTY COMPANY, INC.**:

<u>DIRECTORS</u> <u>OFFICERS</u>

John Robert King John Robert King President

Peter Murphy Jordan King Treasurer

Jordan R. King William D. Moschel Neel Fulghum III

A-2. The following individuals and entities are shareholders owning or controlling, directly or indirectly, ten percent (10%) or more of the shares of **SIERRA TITLE INSURANCE GUARANTY COMPANY, INC.**

John R. and Elizabeth King; Sierra Title Company, Inc.; Sierra Title of Hidalgo County, Inc.; Sierra Title Company of Cameron, Willacy & Kenedy Counties, Inc.

A-3. Individuals, firms, partnerships, associations, corporations, trusts or other entities owning ten percent (10%) or more of those entities referred to in item no. A-2 herein above as of the last day of the year preceding the date hereinabove set forth are as follows:

John King; Elizabeth King; W. D. Moschel; James M. Moffitt.

- 2. As to Sierra Title Company of Cameron, Willacy & Kenedy Counties, Inc. (Title Insurance Agent), the following disclosures are made:
- B-1. Shareholders, owners, partners or other persons having, owning or controlling 1% or more of Title Insurance Agent are as follows:

John and Elizabeth King Connie De La Garza Estate of Bob and Bea Blaylock

Faith Realty Virginia Cherrington Robin Moore

Cameron County Tax Service Robert Field Estate of Tom Mason
Edwin Neel Fulghum, III Homer and Gladys Hopkins Estate of David Windham

W.D. Moschell, Trustee Qualified Intermediary, Inc.

B-2. Shareholders, owners, partners, or other persons having, owning or controlling 10% or more of any entity that has, owns, or controls 1% or more of Title Insurance Agent are as follows:

John and Elizabeth King

B-3. If Title Insurance Agent is a corporation, the following is a list of the members of the Board of Directors:

Conrado De La Garza Steve Robinson John King

Dottie Rich Elizabeth King
Neel Fulghum, III William D. Moschel

B-4. If Title Insurance Agent is a corporation, the following is a list of its officers:

SCHEDULE D

(Continued)

John King C.E.O. Victoria Trevino Vice President, Operations Neel Fulghum, III President Elizabeth King Secretary

3. You are entitled to receive advance disclosure of settlement charges in connection with the proposed transaction to which this commitment relates. Upon your request, such disclosure will be made to you. Additionally, the name of any person, firm or corporation receiving any sum from the settlement of this transaction will be disclosed on the closing or settlement statement.

You are further advised that the estimated title premium* is:

Total \$ 0.00

Of this total amount: 15% will be paid to the policy issuing Title Insurance Company; <u>85</u>% will be retained by the issuing Title Insurance Agent; and the remainder of the estimated premium will be paid to other parties as follows:

Amount	To Whom	For Services
%		Services Rendered

^{*}The estimated premium is based upon information furnished to us as of the date of this Commitment for Title Insurance. Final determination of the amount of the premium will be made at closing in accordance with the Rules and Regulations adopted by the Commissioner of Insurance.

This commitment is invalid unless the insuring provisions and Schedules A, B, and C are attached.

#15822 MINERAL DEED WINSTED CORPORATION

THE STATE OF TEXAS
COUNTY OF DALLAS

I

TO

SOUTHLAND LIFE INSURANCE COMPANY

KNOW ALL MEN BY THESE PRESENTS: That the WINSTED CORPORATION, of the County of Dallas, State of Texas, for and in consideration of the sum of One and no/100 (\$1.00) Dollars, and other good and valuable consideration, to it in hand paid by the SOUTHLAND LIFE INSURANCE COMPANY, of Dallas, Texas, has Granted, Sold and Conveyed, and by these presents does Grant, Sell and Convey, unto the SOUTHLAND LIFE INSURANCE COMPANY, a Corporation, of the County of Dallas, State of Texas, an undivided one-sixteenth (1/16th) non-participating interest in and to all of the cil, gas and other minerals in and under, and that may be produced from, the following described tract of land, situated in the County of Cameron State of Texas, to-wit:

BEING all of Block No. 401, containing 100.6 acres of land, according to the map or plat of said property recorded in Book 1, pages 26-27 of the Plat or Map Records of Cameron County, Texas; said property being out of the E. S. Hunt et al Subdivision of Share 31 of the Espiritu Santo Grant in said Cameron County, Texas.

TO HAVE AND TO HOLD the above described premises, together with all and singular, the

rights and appurtenances thereto in any wise belonging unto the said SOUTHLAND LIFE INSURANCE COMPANY, its successors and assigns forever; and the WINSTED CORPORATION does hereby bind itself, its successors and assigns, to Warrant and Forever Defend, all and singular the said premises unto the said SOUTHLAND LIFE INSURANCE COMPANY, its successors and assigns, against every person whomsoever lawfully claiming, or to claim, the same, or any part thereof.

EXECUTED at Dallas, Texas, this 20 day of November A. D. 1944.

ATTEST: (Seal)

WINSTED CORPORATION

S. C. Hurst, Secretary.

By W. F. Watt, President

THE STATE OF TEXAS

COUNTY OF DALLAS

BEFORE ME, the undersigned authority, a Notary Public in and for Dallas County, Texas, on this day personally appeared W. F. WATT President of WINSTED CORPORATION, known to me to be the person whose name is subscribed to the foregoing instrument, and acknowledged to me that he executed the same for the purposes and consideration therein expressed, in the capacity therein stated, and as the act and deed of WINSTED CORPORATION.

GIVEN UNDER MY HAND AND SEAL OF OFFICE, this the 20 day of November 1944

(L. S.)

Twilight Dalton, Notary Public,
Dallas County, Texas.

Filed for record at 12:10 o'clock P. M. Dec. 1, 1944 and duly recorded at 10:05 o'clock

A. M. Jan. 6, 1945 H. D. Seago County Clerk, Cameron County, Texas By Isabel Lopez Deputy

#4421 WARRANTY DEED V/L SOUTHLAND LIFE INSURANCE COMPANY

T

C. J. DELESPINE ET. UX

325/103 DR

THE STATE OF TEXAS I COUNTY OF BEXAR

ENCY ALL MEN BY THESE PRESENTS: That SOUTHLAND LIFE INSURANCE COMPANY a corporation of the Gounty of Dallas, State of Texas, for and in consideration of the sum of Six Thousand and no/100 (\$6,000.00) Dollars to it in hand paid, and secured to be paid, by G. J. Delespine and wife, Imogene Delespine as follows, to wit: (1) the sum of Six Hundred and No/100 (\$600.00) Dollars, cash in hand paid, the receipt whereof is hereby scknowledged; (2) the execution and delivery by the said G. J. Delespine and wife Imogene Delespine of their promiseory note of even date herewith in the principal sum of Five Thousane Four Hundred and no/100 (\$5,800.00) Dollars, payable to the order of Southland Life Insurance Company, bearing interest at the rate of six (65) per cent per annum, payable semi-annually as it accrues the principal being repayable in ten equal annual installments of Five Hundred Forty and no/100 (\$540.00) Dollars each, the first due on or before one year after date, and

a like installment due on or before a like date in each and every succeeding year thereafter until said note shall have been fully paid; said note contains the usual and oustomary clauses, stipulating penalty interest, accelerated maturity, and attorney's fees, and is further described in and secured by a deed of trust of even date herewith from U. J. Deleapine and wife,

Imagene Deleapine to W. Ray Montgomery, Trustee: has GRANTED, SOLD and CONVEYED and by these presents does GRANT, SELL and CONVEY unto the said C. J. Delempine and wife Imogene Delempine of the County of Bexar State of Texas all that certain real estate located in Cameron County, Texas and described as follows, to wit: BEIRG all of Block No. 401, containing 100.6 acres of land more or less, according to the map or plat of said property recorded in Book 1, pages 26-27 of the Plat or Map Records of Cameron County, Texas; said property being out of the E. S. Hunt et al. Subdivision of Share 31 of the Espiritu Santo Grant in said Gameron County, Texas.

(There is excepted herefrom and not conveyed hereby an undivided, nonparticipating one-sixteenth (1/16) interest in the oil, gas and minerals in, on, and under the aforesaid realty, which has heretofore been conveyed by Southland Life Insurance Company to Winsted Corporation.)

(Said land being under an agricultural lease expiring August 31, 1943, all rights of the Grantor in and to said lease are hereby assigned to the Grantees.)

TO HAVE AND TO HOLD the above described premises, together with all and singular the rights and appurtenances thereto in anywise belonging unto the said C. J. Delespine and wife, Imogene Delespine, their heirs and assigns, forever, and it does hereby bind itself, its successors, to Warrant and Forever Defend all and singular the said premises unto the said G. J. Delespine and wife, Imogene Delespine, their heirs and assigns, against every person whomsoever lawfully claiming, or to claim the same or any part thereof.

But it is expressly agreed and stipulated that the Vendor's Lien is retained against the above described property, premises and improvements, until the above described purchase money indebtedness and all interest thereon is fully paid, according to the terms thereof above set out, when this deed shall become absolute.

Grantees assume the payment of all taxes against said realty for the

year 1943.

Executed This April 5, 1943.

SOUTHLAND LIFE INSURANCE COMPANY

(Seal)

My W. C. MoCord

Attest: W. L. Donaler

President

A. Secretary

(1-\$5.00 -1-\$1.00 -1-50¢ & 1-10¢ Doo. Rev. Stamps)
(Duly Gampelled)

THE STATE OF TEXAS I

COUNTY OF DALLAS

BEFORE ME the undersigned authority, on this day personally appeared W. C. McGord known to me to be a President of Southland Life Insurance Company a corporation and known to me to be the person whose name is subscribed to the foregoing instrument, and acknowledged the same to be the corporate act and deed of said corporation, executed by him in the aspacity therein stated, and for the purposes and consideration therein expressed.

Given under my hand and seel of office this April 5, 1943.

(L. S.)

Lita Mitchell

Motery Public Dalles County, Texas.

Filed for record at 9:50 o'clock a. m. April 27, 1943 and duly recorded at 11:50 o'clock a. : May 7, 1943. H. D. SEAGO COUNTY CLERK. By Isabel Lopez, Deputy.

AECORDS

5057

EVOL 870 TAGE 63

THE STATE OF TEXAS
COUNTY OF CAMERON

KNOW ALL MEN BY THESE PRESENTS:

THAT I, Jessie Ida Rusteberg, a widow, of Cameron County, Texas, individually and as Independent Executrix of the Estate of Fred H. Rusteberg, Jr., Deceased, for and in consideration of the sum of TEN AND NO/100ths (\$10.00) DOLLARS, and other good and valuable consideration to me in hand paid by the Grantees hereinafter named; and the further consideration of the execution and delivery to me of their one certain promissory vendor's lien note, of even date herewith, executed by the Grantees herein and payable to the order of the Grantor herein, in the sum of FORTY EIGHT THOUSAND AND NO/100ths (\$48,000.00) DOLLARS, with interest thereon at the rate of seven (7%) per cent. per annum, interest payable at the same time as the principal installments are due: the principal being payable in five (5) consecutive equal annual installments of NINE THOUSAND SIX HUNDRED AND NO/100ths (\$9,600.00) DOLLARS each; the first installment to be due and payable April 1, 1970, and a like installment on April 1 of the years 1971, 1972, 1973, and 1974; said note being additionally secured by a deed of trust of even date to C. S. Eidman, Jr., Trustee; HAVE GRANTED, SOLD, AND CONVEYED, and by these presents do GRANT, SELL, AND CONVEY unto Laverne Sumner and wife, Thelma Mae Summer, of Rush Spring, Grady County, Oklahoma, their heirs and assigns, the following described property in Cameron County, Texas, to-wit:

All of Block 401 of the E. S. Hunt et al. Subdivision of Share 31 and other Shares, Espiritu Santo Grant, Cameron County, Texas; said Block containing 100.6 acres of land, more or less, and being the identical property conveyed by C. J. and Imogene Delesnine to Fred Rusteberg, Jr., by warranty deed dated July 26, 1943, of record in Volume 334, Pages 30-31, of the Deed Records of Cameron County, Texas; reference to which is hereby made for greater accuracy of description; and,

85.6 acres of land out of Longoreno Banco No. 3, Cameron County, Texas, being the same property conveyed by the Estate of J. W. Davis, Deceased, to Fred Rusteberg, Jr., by deed dated June 1, 1939, of record in Volume 288, Pages 536-538, Deed Records of Cameron County, Texas; reference to which is here made for greater accuracy of description of said property.

(...

THERE IS ALSO HEREBY CONVEYED all accretions, if any, subject to any reliction to the aforesaid tracts;

TOGETHER with a right-of-way approximately 20 feet in width; all as described in a certain easement dated September 22, 1959, executed by Pearl T. Singer, of record in Volume 682, Pages 159-160, of the Deed Records of Cameron County, Texas; and,

A certain easement for irrigation canal, described in an easement dated September 22, 1959, from Pearl T. Singer, recorded in Volume 682, Pages 157-158, of the Deed Records of Cameron County, Texas.

This conveyance as to Block 401 above described, is subject to a one-sixteenth (1/16th) non-participating royalty interest, as described in an instrument from Winstead Corporation to Southland Life Insurance Company, dated November 20, 1944, recorded in Volume 7, Page 171, of the Oil and Gas Lease Records in the office of the County Clerk of Cameron County, Texas.

THERE IS HEREBY RESERVED in favor of the Grantor, her heirs, assigns, and legal representatives, an undivided one-half (1/2) interest in and to all oil, gas, and other minerals in and under or that may be produced from Tract Number two above described, known as "Longoreno Banco No. 3", together with one-half of all bonuses, rentals, and delay rentals paid on any mineral leases executed on Blook 401 and Longoreno Banco No. 3, it being the intent hereof to convey to Grantees, their heirs and assigns and legal representatives not only an undivided one-half interest in all oil, gas, and other minerals in and under both of the above described two tracts of land, together with one-half of all bonuses, rentals, and delay rentals paid on any lease, but as to Block 401, to also convey to Grantees an undivided one-half interest in all royalties received from production thereon.

This conveyance is further subject to easements of record, if any,

TO HAVE AND TO HOLD the above described premises, together with all and singular, the rights and appurtenances thereto in anywise belonging, unto the said Laverne Sumner and wife, Thelma Mae Sumner, their heirs and assigns, forever; except for the taxes for the year 1969, which have been prorated between the parties hereto and assumed by the Grantees; AND FURTHER SUBJECT to the oil, gas, and mineral reservations hereinabove described, and easements of record, if any.

And Grantor does hereby bind herself, her heirs, executors and assigns, to WARRANT AND FOREVER DEFEND all and singular the said premises unto said Grantees, their heirs and assigns, against every person whomsoever lawfully claiming or to claim the same, or any part thereof, except as above stated.

But a vendor's lien is expressly reserved to secure the payment of the above described note, according to its tenor, reading, and effect, together with all interest due thereon, upon the payment of all of which, this deed shall become absolute.

WITNESS MY HAND this the lat day of April, A. D. 1969.

Individually and as independent Executrix of the Estate of Fred H. Rusteberg, Jr., Deceased

THE STATE OF TEXAS COUNTY OF CAMERON

BEFORE ME, the undersigned authority, on this day personally appeared Jessie Ida Rusteberg, a widow, known to me to be the person whose name is subscribed to the foregoing instrument, and acknowledged to me that she executed the same for the purposes and consideration expressed therein, and in the capacities therein

GIVEN UNDER MY HAND and seal of office, this the 25 /6 day of April, A. D. 1968.

> anis dernade Notary Public, Cameron County, Texas

EVOL 870 TAGE 66

		 			
ACRES, RESPECTIVELY IN THE ESPIRITU SANTO GRANT, IN CAMERON COUNTY, TEXAS	JESSIE IDA RUSTEBERG, INDIVIDUALLY AND AS INDEPENDENT EXECUTRIX AND SOLE DEVISEE OF THE ESTATE OF FRED H.	LAVERNE SUMNER ET UX. Rush Springs Oklings	WARRANTY DEED WITH VENDOR'S LIEN RESERVED FILED EOR RECORD	A. H. DILTZ J. H. DILTZ J. G. Comp. Top. T. Comp. Top. T. Comp. Comp. Top.	G. S. Efficial JR. Attorner of the State of
4					<i>ール</i> カリンと・

STATE OF THE SAME OF THE SAME

14

326/50 DR

#9364 EASEMENT VINSTED CORPORATION

CAMERON COUNTY

STATE OF TEXAS

COUNTY OF DALLAS

KNOW ALL MEM BY THESE PRESENTS: THAT We, the Winsted Corporation, a corporation organized and existing under and by virtue of the laws of the State of Texas, with its main office and place of business in the city of Dallas, Dallas County, Texas, acting herein by and through its President, he being hereunto duly authorized, of Dellas County, Texas, for and in

consideration of the sum of One (\$1.00) Dollar and other good and valuable considerations to it in hand paid by the County of Cameron Texas, the receipt of which is hereby acknowledged and confessed, HAVE GRANTED, SOLD, AND CONVEYED, and by these presents DO HEREBY GRANT, SELL, AND CONVEY unto the County of Cameron, Texas, its successors and assigns, the perpetual right and easement to enter and re-enter in and upon the lands and premises hereinafter described for the purpose of constructing, operating, and maintaining suitable levees, together with the right to use so much of said land for borrow in connection therewith, and the right to construct and maintain thereon suitable rondways, fences, gates, cattle guards, telephone lines, ramps, and road crossings, or other structures in connection with the operation and maintenance of said levees, as Grantee and its assigns may from time to time deem necessary; such lands being described as follows, to-wit:

Being a tract of land containing. 12.57 acres in Share No. 31 of the Espiritu Santo Grant, Cameron County, Texas, out of and a part of Block No. 401 of the E. S. Hunt et al. Subdivision as shown on map recorded in Volume 1, pages 26-27 of the Map Records of Cameron County, Texas, said Block No. 401 being conveyed to C. J. Delespine and wife, Imagens Delespine by deed from Southland Life Insurance Company, recorded in Volume 325, pages 103-104 of the Deed Records of Cameron County, Texas. Said 12.57 acres being more particularly described by metes and bounds with reference to said map as follows:

River Levee! Beginning at the southwest corner of said Block No. 401; thence Morth 68° 03' 30" East, 703.7 feet; thence North 63° 26' 30" East, 651.0 feet to a point on the east line of said Block No. 401, said point being South 0° 22' 30" East, 1494.6 fest from an iron pipe at the northwest corner of what is commonly known as Southmost Plantation 970 acre tract, said corner being also the northwest corner of a 36 acre tract conveyed to Mrs. Frances Hexamer Ray by deed from Southmost Plantation, Incorporated, recorded in Volume 320, pages 100-103 of the Deed Records of Cemeron County, Texas; thence along the east line of said Block No. 401, South 0° 22' 30" East, 344.4 feet to the southeast corner of said Block No. 401, said corner being North 83° 35' 02" West, 4774.4 feet from IBC RP No. 46; thence along the south line of said Block No. 401, South 76° 37' 30" West, 999.9 feet, South 23°07' 30" West, 154.3 feet and North 52° 34' West, 588.2 feet to the point of beginning, containing 12.57 acres, more or less. · ·

TO HAVE AND TO HOLD the rights of way and easements above described unto the County of Cameron, Texas, its successors and assigns, in trust for flood control purposes forever-And as a part of the consideration aforesaid, the Grantor does hereby remise and forever release and discharge the Grantee, and its assigns, of and from any and all manner of claims, demands, liabilities, acts, and payments for or by reason of any damages to the real estate of said Grantor adjoining the above described land which Grantor has or may or could at any time have on or against the Grantee and its assigns, by reason of the use of the rights of way and easements herein conveyed for the proposed improvement of the Lower Rio Grande Flood Control system, and such release and waiver shall be a covenant running with the land.

. In Witness Whereof, the Winsted Corporation has caused these presents to be executed in its name and its corporate seal to be hereunto affixed this the 11th day of August, A. D. 1943.

(BEAL)

1

0

0

ATTEST:

Curtis White

Its Secretary THE STATE OF TEXAS

COUNTY OF DALLAS

WINSTED CORPORATION

BY: William Lipscomb

Its President

Before me, the undereigned authority on this day personally appeared William Lips-comb, President of WINSTED CORPORATION a corporation, known to me to be the person whose name is subscribed to the foregoing instrument and acknowledged to me that he executed the same as the free act and deed of said corporation as President thereof, and for the purpose and consideration therein expressed.

GIVEN under my hand and seal of office this 11 day of August 1943.

(L.S.) (Notary Public) (County of Dallas, Texas)

Notary Public in and for

L. Ray

County,

Filed for record at 1:25 o'clock P.W. August 20, 1943, and duly recorded at 9:05 o'clock A.W., August 21, 1943. H. D. Beago, County Clerk. By I. Zarate, Deputy.

LOgget.

TO

CAMERON COUNTY

BTATE OF TEXAS
COUNTY OF CAMERON

326/52 DR

KNOW ALL MEN BY THESE PRESENTS: THAT We, Fred Rusteberg Jr. and wife Jesse Rusteberg, of Cameron County, Texas, for and in consideration of the sum of One (\$1.00) Dollar and other good and valuable considerations to us in hand paid by the County of Cameron, Texas, the receipt of which is hereby acknowledged and confessed, HAVE GRANTED, SOLD, AND CONVEYED, and by these presents DC HEREBY GRANT, SELL, AND CONVEY unto the County of Cameron, Texas, its successors and assigns, the perpetual right and easement to enter and re-enter in and upon the lands and premises hereinafter described for the purpose of constructing, operating, and maintaining suitable levees, together with the right to use so much of said land for borrow in connection therewith, and the right to construct and maintain thereon suitable roadways, fences, gates, cattle guards, telephone lines, ramps, and road crossings, or other structures in connection with the operation and maintenance of said levees, as Grantee and its assigns may from time to time deem necessary; such lands being described as follows, to-wit:

Being a tract of land containing 12.57 acres in Share No. 31 of the Espiritu Santo Grant, Cameron County, Texas, out of and a part of Block No. 401 of the E. S. Hunt et al. Subdivision as shown on map recorded in Volume 1, pages 26-27 of the Map Records of Cameron County, Texas, said Block No. 401 being conveyed to C. J. Delespine and wife, Imagene Delespine by deed from Southland Life Insurance Company, recorded in Volume 325, pages 103-104 of the Deed Records of Cameron County, Texas. Said 12.57 acres being more particularly described by metes and bounds with reference to said map as follows:

River Levee: Beginning at the southwest corner of said Mock No. 401; thence North 50° 03' 30" East, 703.7 feet; thence North 53° 26' 30" East, 551.0 feet to a point on the east line of said Block No. 401, said point being South 0° 22' 30" East, 1494.6 feet from an iron pipe at the northwest corner of what is commonly known as Southmost Plantation 970 acre tract, said corner being also the northwest corner of a 35 acre tract conveyed to Mrs. Frances Hexamer Ray by deed from Southmost Plantation, Incorporated, recorded in Volume 320, pages 100-103 of the Deed Records of Cameron County, Texas; thence along the east line of said Block No. 401, South 0° 22' 30" East, 344.4 feet to the southeast corner of said Block No. 401, said corner being North 53° 35' 02" West, 4774.4 feet from IBC NP No. 48; thence along the south line of said Block No. 401, South 76° 37' 30" West, 999.9 feet, South 23° 07' 30" West, 154.3 feet and North 52° 34" West, 565.2 feet to the point of beginning, containing 12.57 acres, more or less.

TO HAVE AND TO HOLD the rights of way and easements above described unto the County

of Gameron, Texas, its successors and assigns, in trust for flood control purposes forever. And as a part of the consideration aforesaid, the Grantors do hereby remise and forever release and discharge the Grantee, and its assigns, of and from any and all manner of claims, demands, liabilities, acts, and payments for or by reason of any damages to the real estate of said Grantors adjoining the above described land which Grantors have or may or could at any time have on or against the Grantee and its assigns, by reason of the use of the rights of way and ensements herein conveyed for the proposed improvement of the Lower Rio Grande Flood Control system, and such release and waiver shall be a covenant running with the land.

WITNESS our hands this 5th day of August 1943.

Fred Rusteberg Jr.
Jesse Rusteberg

THE STATE OF TEXAS

0

0

Before me, the undersigned suthority on this day personally appeared Fred Rusteberg, Jr. and Jesse Rusteberg his wife, known to me to be the persons whose names are subscribed to the foregoing instrument, and the said Fred Rusteberg, Jr. acknowledged to me that he executed the same for the purposes and consideration therein expressed. And the said Jesse Rusteberg wife of the said Fred Rusteberg, Jr., having been examined by me privily and apart from her husband, and having the same fully explained to her, she, the said Jesse Rusteberg, acknowledged such instrument to be her act and deed, and declared that she had willingly signed the same for the purposes and consideration therein expressed, and that she did not wish to retract it.

Given under my hand and seal of office this 5th day of August, 1943.

Garnett Reed

Notary Public in and for

(L.S.) . Cameron County, Texas

Filed for record at 1:25 o'clock P.H. August 20, 1943, and duly recorded at 9:50 o'clock A.M. August 21, 1943. H. D. Seago, County Clerk. By I. Zarate, Deputy.

AND DESCRIPTION OF PARTY OF PA

CAMERON COUNTY

TO

O

UNITED STATES OF AMERICA.

STATE OF TEXAS CCUNTY OF CAMERON

THAT Cameron County, Texas, acting herein by and through its County Judge, in pursuance of and hereunto duly authorized by resolution of the Commissioners' Court of said County and the Acts of 1934, 43rd Legislature of Texas, Fourth Called Session, page 71, Chapter 29, for and in consideration of the sum of One (\$1.00) Dollar to it in hand paid, receipt of which is hereby acknowledged and confessed, and the works projected by the United States of America on the Lower Rio Grande, as authorized by the Act of the Seventy-fourth Congress, Public No. 286, approved August 19, 1935, (49 Stat. 660) and Acts emendatory thereof and supplementary thereto, HAS GRANTED, SOLD AND CONVEYED, and by these presents DOES HERESY GRANT, SELL, AND CONVEY unto the United States of America, and its assigns, the perpetual right and easement-to enter-and re-enter in and upon the lands and premises hereinafter described for the purpose of constructing, operating, and maintaining suitable levees, together with the right to use so much of said land for borrow in connection therewith, and the right to construct and maintain thereon suitable roadways, fences, gates, cattle guards, telephone lines, ramps and road crossings or other structures in connection with the operation and maintenance of said levees, as Grantee, and its assigns may from time to time deem necessary, on the res

pective tracts hereinafter described as follows, to-wit:

Being a tract of land containing 12.57 acres in Share No. 31 of the Espiritu Santo Grant, Cameron County, Texas, cut of and a part of Block No. 401 and the E. S. Hunt et al. Subdivision as shown on map recorded in Volume 1, pages 26-27 of the Map Records of Cameron County, Texas, said Block No. 401 being conveyed to C. J. Delespine and wife, Imagene Delespine by deed from Southland Life Insurance Company, recorded in Volume 325, pages 103-104 of the Deed Records of Cameron County, Texas. Said 12.57 acres being more particularly described by metes and bounds with reference to said map as follows:

River Leves: Beginning at the southwest corner of said Block No. 401; thence North 68° 03' 30° East, 703.7 feet; thence North 83° 26' 30° East, 551.0 feet to a point on the east line of said Block No. 401, said point being South 0° 22' 30° East, 1494.6 feet from an iron pipe at the northwest corner of what is commonly known as Southmost Plantation 970 acre tract, said corner being also the northwest corner of a 35 acre tract conveyed to Mrs. Frances Hexamer Ray by deed from Southmost Plantation, Incorporated, recorded in Volume 320, pages 100-103 of the Deed Records of Cameron County, Texas; thence along the east line of said. Block No. 401, South 0° 22' 30° East, 344.4 feet to the southeast corner of said Block No. 401, said corner being North 83° 35' 02° West, 4774.4 feet from IBC NP No. 48; thence along the south line of said Block No. 401, South 76° 37' 30° West, 999.9 feet, South 23° 07' 30° West, 154.3 feet and North 52° 34' West, 588.2 feet to the point of beginning, containing 12.57 scree, more or less.

TO HAVE AND TO HOLD said rights of way and easement above described unto the United States of America, and its assigns, for the purposes aforesaid, forever.

And Grantor further covenants that it has the full right and power to convey the estate herein granted; that the same is free from all liens and encumbrances; and that Grantor further warrants quiet and pesceable possession of the estate herein granted, and will defend the title thereto against any and all claimants.

IN TESTIMONY WHEREOF, Cameron County, Texas, has caused its name to be hereunto subscribed by its County Judge, as aforesaid, and its seal hereto affixed this the _____day

Gameron County, Texas

By: Oscar G. Dancy

Gounty Judge

(SEAL)

ATTEST:

H. D. Seago

County Clerk

THE STATE OF TEXAS

COUNTY OF CAMERON

Before me, the undersigned authority, A Notary Public in and for Cameron County, Texas, on this day personally spheared Oscar C. Dancy, County Judge of Cameron County, Texas, known to me to be the person whose name is subscribed to the foregoing instrument, and acknowledged to me that he executed the same as the free act and deed of said county for the purposes and consideration therein expressed.

Given under my hand and seel of office, this 19 day of August, A. D. 1943.

Garnett Reed

(L.S.)

A Hotary Public in and for Cameron County, Texas

Filed for record at 1:25 o'clock P.M. August 20, 1943, and duly recorded at 11:15 o'clock A.M August 21, 1943. H. D. Seago, County Clerk. By I. Zarate, Deputy.

Η

157

19902

STATE OF TEXAS
COUNTY OF CAMERON

**

KNOW ALL MEN BY THESE PRESENTS:

WHEREAS, Pearl T. Singer, a widow, also known as Mrs. O. W. Singer, is the owner of all of Block 400 of the E. S. Hunt, et al. Subdivision, in Cameron County, Texas, together with all accretions thereto, and Fred Rusteberg, is the owner of all of Block 401 of the E. S. Hunt, et al. Subdivision, Share 31, Espiritu Santo Grant, Cameron County, Texas, which adjoins said Block 400 on the north and said Block 400 being between Block 401 and the Rio Grande River, and

WHEREAS, said Fred Rusteberg, Jr. for many years has maintained and operated a pump on the bank of the Rio Grande River near the northwest corner of Block 400, and a canal running from such pumpsite in a general easterly direction to Block 401, and by the use of said pump and canal takes water from the Rio Grande River across the property of Pearl T. Singer and distributes it and uses it for domestic purposes and for irrigation of crops on Block 401

NOW, THEREFORE, I Pearl T. Singer, for and in consideration of the sum of the Boltar (\$1.00) to me in hand paid by Fred Rusteberg, Jr., the receipt of which is hereby acknowledged, have granted and conveyed, and by these presents do hereby grant and convey to Fred Rusteberg, Jr., and to future owners of Block 401 above described, a perpetual right to maintain an irrigation pump on the bank of the Rio Grande River at or near the present location of said pump at the northwest corner of Block 400, and to maintain and operate an irrigation canal from said pump in an easterly direction across Block 490 to the south line of Block 40! aforesaid, and also the right of such ingress and egress across my land as may be necessary to maintain and operate the canal and pump aforesald. The easement herein granted is limited to Fred Rusteberg, ir, and to future owners of said Block 401, whether by descent and distribution, or by purchase, and is non-assignable, shall run with the land, and shall never be used for the purpose of carrying water through said canal to any land other than Block 401, nor to anyone other than the owners of said Block 401, and any attempt by the grantee herein to assign or to transport water through said canal to any premises other than Block 401 or to any person other than the owners of Block 401, shall immediately cause this easement to terminate and to revert to grantor herein.

The granting of this essement shall never be construed as to unduly interfere with the use and development of Block 400, and grantee will comply with any reasonable requirements from the owners of Black 400 to the maintenance and operation of such pump and canal.

> day of September, A. D. 1959. WITNESS my hand this

> > T. Singer

STATE OF TEXAS

COUNTY OF CAVERON

appeared Pearl T. Singer, a widow, known to me to be the person whose name is subscribed to the foregoing instrument and acknowledged to me that she executed the same for the purposes and consideration therein accessed.

GIVEN under my hand and seat of office this ______ day of September, A. D. 1959.

R. G. Ransome

FILED FOR REC SEP 23 1956 S. E MEB N T COUNTY OF CAMERON RANSOME AN STATE OF TEXAS

19903

STATE OF TEXAS

KNOW ALL MEN BY THESE PRESENTS:

is the owner of ell of Block 400 of the E. S. Hunt et al. Subdivision, in Cameron County, Texas, together with all accretions thereto, and Fred Rusteberg, Jr. is the owner of the Longoreno Banco, being Banco No. 3, Cameron County, Texas, which adjoins said Block 400 on the south and east, and Fred Rusteberg, Jr. is also the owner of all of Block 401, of the E. S. Hunt, et al. Subdivision, Share 51, Espiritu Santo Grant, Cameron County, Texas, which adjoins said Block 400 on the north, said Block 400 being between the Banco property above described and said Block 401, and also being between said Block 401 and the Rio Grande River, and

MHEREAS, said Fred Rusteberg, Jr. has no means of access to the Banco property except by using the present Farm Road of Pearl T. Singer running from the north line of Block 400 in a southerly direction down to the west line of Longoreno Banco, and said Fred Rusteberg, Jr. desires a permanent easement over said Block 400, so that there will never be any question about his right of ingress and egress to said Banco with vehicles, livestock, farm equipment, etc.

NOW, THEREFORE, I, Pearl T. Singer, for and in consideration of the sum of One Dollar (\$1.00) to me in hand paid by Fred Rusteberg, Ir., the receipt of which is hereby acknowledged, have granted and conveyed, and by these presents do grant and convey, unto the said Fred Rusteberg, Ir., his heirs and assigns, the free and uninterrupted use, liberty, privilege and easement of passing in and along a certain way commencing at a point in the south line of Block 401 and running thence in a generally southerly direction

over and across Block 400 to a point on the west line of Banco Longoreno No. 3, said way being approximately twenty feet (20) in width and being changed from time to time according to the crops grown and the changes in the Rio Grande River, together with free ingress and egress to and for the said Fred Rusteberg, Jr. his heirs and assigns, and his tenants, lessees, automobiles, trucks, farm implements and other vehicles or livestock as by him or them shall be necessary or convenient at all times and seasons forever,

in, along, upon and out of said way, in common with me the said Pearl T. Singer, my heirs and assigns and my and their tenants.

TO HAVE AND TO HOLD all and singular the rights and privileges aforesaid to him the said Fred Rusteberg, Jr., his heirs and assigns, to their proper use and behoof, in common with me, the said Pearl T. Singer, my heirs and assigns and my and their tenants.

The grantor agrees not to place any fences or other obstructions across said roadway, but does not obligate herself to maintain said roadway in a passable condition at any and all times, and the grantee shall have the right to make any repairs on improvements in said roadway that he deems necessary from time to time, at his own expense.

September, A. D. 1959.

STATE OF TEXAS COUNTY OF CAMERON

GEFORE ME, the undersigned authority, on this day personally appeared Paarl T. Singer, a widow, known to me to be the person whose name is subscribed to the foregoing instrument and acknowledged to me that she executed the some for the purposes and consideration therein corpressed.

GIVEN under my hand and seal of office this ______ day of GIVEN under m September, A. D. 1959.

R. G. Ransone Notary Public in and for Cameron

County, Texas

SEP 23 1961 A S E M E N . STATE OF

UTILITY EASEMENT

That <u>Summer Family Partnership</u>. <u>LTD</u>. ("Landowners," whether one or more), for valuable consideration, the sufficiency of which is acknowledged, GRANTS to the Brownsville Public Utilities Board of the City of Brownsville, Texas ("BPUB"), an exclusive, perpetual easement in, over and through the following described property of Landowner:

A Lift Station Site and A 20 Ft. Utility Easement containing 0.077 acre (3,340 Square Feet) of land out 100.6 Acre Tract Recorded in Volume 3075, Page 138 Cameron County Official Records out of Block 401, El Jardin Re-Subdivision Volume 4, Page 48 Cameron County Map Records Share 31, Espiritu Santo Grant, of Cameron County, Texas. Said 0.077-acre tract being more particularly described and located in Exhibit "A".

The Easement may be used for any purpose related to utilities including, but not limited to, constructing, reconstructing, re-aligning, inspecting, patrolling, maintaining, operating, altering, servicing, repairing, adding, removing and replacing electric, water and wastewater utility facilities and appurtenances together with:

- (i) The right of ingress and egress over the Easement;
- (ii) The right to relocate such electric, water and wastewater utility facilities within the Easement; and
- (iii) The right to remove from the Easement all trees, shrubs, or other obstructions.

Landowners will not, not allow others, to install or erect any structure or obstruction or to excavate or fill within the Easement.

Landowners WARRANT and FOREVER DEFEND the Easement and the rights granted to BPUB for the purposes set out above, against every person claiming any right in the Property.

This Utility Easement runs with the land described in **EXHIBIT "A"** and inures to the benefit of and is binding upon Landowners and BPUB and their respective successors and assigns.

EXECUTED this 3/5t day of Databel 2003

"LANDOWNERS"

Öwner

100 PK 950

Mailing Address of Landow P.O. Box 710 Raymon 0	mers: 78580				
Mailing address of BPUB: Brownsville Public Utilities City of Brownsville, Texas c/o Right-of-Way Agent P. O. Box 3270 Brownsville, Texas 78520-3					
STATE OF TEXAS	§				
COUNTY OF CAMERON	§				
This instrument w	as acknowledged before	me on	this <u>3</u>	day	of

Notary Public, State of Texas

ERMELINDA C. CAPETILLO Notory Public, State of Texas My Commission Expires September 02, 2005

After recording, please return to:
Brownsville Public Utilities Board of
the City of Brownsville, Texas
Right-of-Way Agent
P. O. Box 3270
Brownsville, Texas 78520-3270

BROWNSVILLE PUBL	IC UTILITIES BOARD
5	2
John S. Bruciak, Ge	neral Manager & CEO

Mailing address of BPUB: Brownsville Public Utilities City of Brownsville, Texas c/o Right-of-Way Agent P. O. Box 3270 Brownsville, Texas 78520-33			
STATE OF TEXAS	§		
COUNTY OF CAMERON	§		

NOPIAL SANCHEZ
INCOMP PUBLIC STATE OF TEXAS
IN COMMISSION EXPIRES \$-24-2007

Mailing Address of Landowners:

[SEAL]

Doc 00062401 OR

October 28, 2003 Project No. 1481

Apparent Owner: Sumner Family Partnership, Ltd.

Ambiotec
Civil EngineeringGroup, Inc.
5420 Paredes Line Road
Brownsville, Texas 78526
(956) 548-9333 Fax (956) 548-9399

Exhibit "A" METES AND BOUNDS 0.077 ACRE TRACT LIFT STATION SITE "E"

NOT A BOUNDARY SURVEY

BEING 0.077 ACRE (3,340 SQ. FT.) OF LAND, MORE OR LESS, OUT OF 100.6 ACRE TRACT RECORDED IN VOLUME 3075, PAGE 138 CAMERON COUNTY OFFICIAL RECORDS, SAME BEING ALL OF BLOCK 401, EL JARDIN RE-SUBDIVISION, VOLUME 4, PAGE 48, CAMERON COUNTY MAP RECORDS, SHARE 31, ESPIRITU SANTO GRANT; SAID 0.077 ACRE TRACT BEING MORE PARTICULARLY LOCATED AND DESCRIBED AS FOLLOWS;

COMMENCING AT A POINT BEING THE INTERSECTION OF THE SOUTH RIGHT-OF-WAY LINE OF SOUTHMOST ROAD (F.M. 1419) (80 FT. R.O.W.) AND THE WEST LINE OF SOUTHPOINT TOWNSITE, RECORDED IN VOLUME 4, PAGE 60, CAMERON COUNTY MAP RECORDS, THENCE, ALONG THE SAID SOUTH RIGHT-OF-WAY LINE OF SOUTHMOST RD. (F.M. 1419), NORTH 81 DEG. 20 MIN. WEST, A DISTANCE OF 46.64 FT. TO THE NORTHEAST CORNER AND POINT OF BEGINNING OF THIS TRACT;

THENCE, LEAVING SAID SOUTH RIGHT-OF-WAY LINE OF SOUTHMOST ROAD (F.M. 1419), SOUTH, A DISTANCE OF 90.46 FT. FOR THE SOUTHEAST CORNER OF THIS TRACT;

THENCE, WEST, A DISTANCE OF 50.00 FT. FOR THE SOUTHWEST CORNER OF THIS TRACT;

THENCE, NORTH, A DISTANCE OF 50.00 FT. FOR A CORNER OF THIS TRACT;

THENCE, EAST, A DISTANCE OF 30.00 FT. FOR A CORNER OF THIS TRACT;

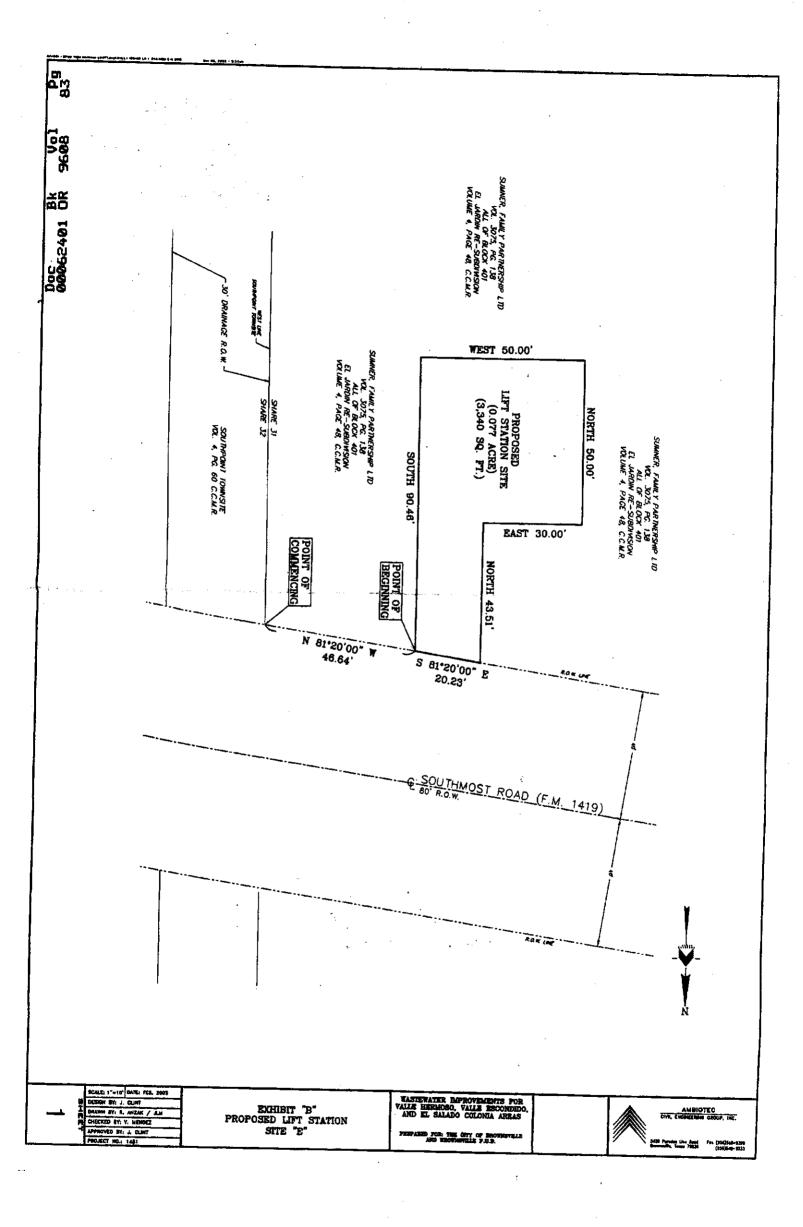
THENCE, NORTH, A DISTANCE OF 43.51 FT. TO A POINT ON THE SOUTH RIGHT-OF-WAY LINE OF SAID SOUTHMOST ROAD (F.M. 1419), FOR THE NORTHWEST CORNER OF THIS TRACT;

THENCE, ALONG THE SOUTH RIGHT-OF-WAY LINE OF SAID SOUTHMOST ROAD (F.M. 1419), SOUTH 81 DEG. 20 MIN. EAST, A DISTANCE OF 20.23 FT. TO THE POINT OF BEGINNING.

CONTAINING 0.077 ACRES (3,340 SQ. FT.) OF LAND, MORE OR LESS.

VICENTE MENDEZ, REGISTERED PROFESSIONAL LAND SURVEYOR NO. 5301





Doc Bk Vol Pg 00052401 DR 9608 84

> FILED AND RECORDED OFFICIAL PUBLIC RECORDS On: Nov 14,2003 at 03:45P

Document Number:

80052401

By Rosemary Vasquez Joe 6 Rivera, County Clerk Cameron County



Cameron County Joe G Rivera **County Clerk** Brownsville, TX 78520

Instrument Number: 2011-00043739

Recorded On: November 10, 2011

Real Property

Parties:

To

Billable Pages: 12

Number of Pages: 13

Comment:

(Parties listed above are for Clerks reference only)

** Examined and Charged as Follows: **

Real Property

60.00

Total Recording:

60.00

Any provision herein which restricts the Sale, Rental or use of the described REAL PROPERTY because of color or race is invalid and unenforceable under federal law.

File Information:

Document Number: 2011-00043739

Receipt Number: 578113

Recorded Date/Time: November 10, 2011 11:57:34A

Book-Vol/Pg: BK-OR VL-18117 PG-47

User / Station: M Pena - Cash Station #6

Record and Return To:

AEP DISTRIBUTION ROW

P O BOX 2121

C/O DISTRIBUTION ROW **CORPUS CHRISTI TX 78403**

I hereby certify that this instrument was filed on the date and time stamped hereon and was duty recorded in the Official Public Records in Cameron County, Texas



Joe G. Riveru
Cameron County Clerk

GATES O-21_6A, 6B, 7A, & 7B EASEMENT NO. DACW63-2-11-0703

DEPARTMENT OF HOMELAND SECURITY

EASEMENT FOR RIGHT OF WAY

LOCATED IN

CAMERON COUNTY, TEXAS

THE SECRETARY OF THE DEPARTMENT OF HOMELAND SECURITY, UNITED STATES OF AMERICA ("Grantor"), under and by virtue of the authority of Title 40, United States Code, Section 1314, having found that the granting of an easement will not be adverse to the interests of the United States, hereby grants to AEP TEXAS CENTRAL COMPANY, A Texas Corporation, ("Grantee"), a nonexclusive easement ("Easement") across property of the United States located in BROWNSVILLE, CAMERON COUNTY, TEXAS ("Property") to construct, operate and maintain underground power line or lines, and necessary appurtenances attached thereto, ("Facilities"), in order to provide electrical services to Property of Grantor. The area covered by this Easement consists of a strip of land approximately ten (10') feet in width on the Property as described and depicted in EXHIBIT A and EXHIBIT B attached hereto and made a part hereof ("Easement Area"). This Easement is made subject to existing easements within and upon the Property described in Exhibits A and B and reserves to Grantor and its assigns all such rights and privileges as may be used without interfering with or abridging the rights and the Easement hereby acquired.

THE EASEMENT is granted subject to the following terms and conditions:

1. TERM

ŝ

The Easement is hereby granted in perpetuity subject to the full terms set forth herein.

2. CONSIDERATION

Consideration for the Easement is the benefits and services to be derived by Grantor from the placement of the Facilities within the Easement Area by Grantee, and other consideration, if any as provided herein.

3. NOTICES

Any notice required or permitted to be given pursuant to this Easement shall be deemed given and received on the earlier of (i) actual receipt by mail, Federal Express or other overnight delivery service, facsimile, e-mail, or hand delivery, or (ii) three business days after being sent

by United States mail, postage prepaid, certified mail, return receipt requested, addressed to Grantor or Grantee, as the case may be, at the respective addresses set out below:

If to Grantee, to:

AEP TEXAS CENTRAL COMPANY ATTN: ROW DEPARTMENT P.O. BOX 2121 CORPUS CHRISTI, TEXAS 78403

And if to Grantor, to:

U.S. ARMY CORPS OF ENGINEERS ATTN: CESWF-RE-I P.O. BOX 17300 FORT WORTH, TEXAS 76102

AND

U.S. CUSTOMS AND BORDER PROTECTION ATTN: REAL ESTATE – BPFTI PMO, FM&E 1301 CONSTITUTION AVE NW, B-155 WASHINGTON, DC 20004

4. AUTHORIZED REPRESENTATIVES

Except as otherwise specifically provided, any reference herein to "United States," "Secretary" or "Grantor" shall include their duly authorized representatives. Any reference to the "Grantee" shall include assignees, transferees and their duly authorized representatives.

5. APPLICABLE LAWS AND REGULATIONS

Grantee shall comply with all applicable federal, state, county and municipal laws, ordinances and regulations wherein the Easement Area is located.

6. CONDITION OF EASEMENT AREA

Grantee and Grantor acknowledge that the Facilities include an underground utility line. Grantee acknowledges that it has inspected the Easement Area, knows the conditions, and understands that this Easement is granted without any representation or warranties whatsoever and without any obligation on the part of Grantor to make alterations, repairs, improvements, or corrections to defects whether patent or latent to the Easement Area.

7. INSPECTION AND REPAIRS

Grantee shall inspect the Facilities at reasonable intervals and repair within a reasonable time any defects found by such inspection or when required by Grantor to repair any such defects.

Except in the event of an emergency or other exigent circumstances, Grantee shall provide notice to Grantor before constructing, operating or maintaining power lines and the Facilities within the Easement Area.

8. PROTECTION OF GOVERNMENT PROPERTY

Grantee shall be responsible for any damage that may be caused to the property of Grantor by the activities of Grantee associated with the Easement and shall exercise due diligence in the protection of all property located on and within the Easement Area against subsidence, erosion, and all other causes attributable to the Facilities. Any property of the United States damaged or destroyed by Grantee incident to the exercise of the privileges herein granted shall be promptly repaired or replaced by Grantee to a condition satisfactory to Grantor, or at the election of Grantor, reimbursement made therefore by Grantee in an amount necessary to restore or replace the property to a condition satisfactory to Grantor.

9. RIGHT TO ENTER

The right is reserved to Grantor, its officers, agents, and employees to enter upon the Easement Area at any time and for any purpose necessary or convenient in connection with government purposes, to make inspections, to remove timber or other material, except property of Grantee, and to make any other use of the lands as may be necessary in connection with government purposes, provided such use does not materially interfere with the rights herein granted to Grantee.

10. TRANSFERS AND ASSIGNMENTS

Without prior written approval from Grantor, Grantee shall neither transfer nor assign the Easement or any part thereof nor grant any interest, privilege or license whatsoever in connection with the Easement. Notwithstanding the foregoing, Grantee and its successors and assigns may, without the consent of Grantor, assign or transfer this Easement to its parent, affiliates, subsidiaries of its parent or to any entity that acquires all or substantially all of Grantee's and its successor's and assign's assets by reason of a merger, acquisition or other business reorganization. Grantee, or its successors and assigns, also may, without Grantor's consent, assign, pledge, mortgage or transfer as collateral the rights and privileges under the Easement to any lender of Grantee and its successors and assigns. The terms and conditions of the Easement shall be a covenant running with the land and shall be binding upon the Grantee, its heirs, executors, administrators, successors, and assigns.

11. INDEMNITY

Grantor shall not be responsible for damages to property or injuries to persons which may arise from or be incident to the exercise of the privileges herein granted, or for damages to the property or injuries to the person of Grantee's officers, agents, or employees or others who may be on the Easement Area at their invitation or the invitation of any one of them, and Grantee shall indemnify and hold Grantor harmless from any and all such claims not including damages due to the fault or negligence of Grantor or any officer or employee thereof.

12. SOIL AND WATER CONSERVATION

Grantee shall protect, in a manner satisfactory to Grantor, all soil and water conservation structures that may be in existence upon the Easement Area at the beginning of or that may be constructed by Grantor during the term of the Easement, and Grantee shall take appropriate measures to prevent or control soil erosion within the Easement Area herein granted. Any soil erosion occurring outside the Easement Area resulting from the activities of Grantee shall be corrected by Grantee as directed by Grantor.

13. ENVIRONMENTAL PROTECTION

- a. Grantee shall promptly comply with any laws, regulations, conditions or instructions affecting the activity hereby authorized if and when issued by the Environmental Protection Agency, or any federal, state, interstate or local governmental agency having jurisdiction to abate or prevent pollution. The disposal of any toxic or hazardous materials within the Easement Area is strictly prohibited. Such regulations, conditions, or instructions in effect or prescribed by the Environmental Protection Agency or any federal, state, interstate or local governmental agency are hereby made a condition of the Easement. Grantee shall not discharge waste or effluent from the Easement Area in such a manner that the discharge will contaminate streams or other bodies of water or otherwise become a public nuisance.
- b. The use of any pesticides or herbicides within the Easement Area shall be in conformance with all applicable federal, state and local laws and regulations.
- c. Grantee will use all reasonable means available to protect the environment and natural resources, and where damage nonetheless occurs arising from Grantee's activities, Grantee shall restore the damaged resources.

14. HISTORIC PRESERVATION

Grantee shall not remove or disturb, or cause or permit to be removed or disturbed, any historical, archaeological, architectural or other cultural artifacts, relics, remains or objects of antiquity. In the event such items are discovered within the Easement Area, Grantee shall immediately notify Grantor and protect the site and material from further disturbance until Grantor gives clearance to proceed.

15. NON-DISCRIMINATION

Grantee shall not discriminate against any person or persons because of race, color, age, sex, handicap, national origin, or religion.

16. RESTORATION

In the event of termination or voluntary cessation of use of the Facilities, Grantee shall restore the surface of the Easement Area to as near the condition existing prior to the original installation thereof as reasonably practical.

17. RESERVATION

The Easement is nonexclusive and Grantor reserves the right to use the Easement Area and to grant other nonexclusive easements or licenses at the same location and within the Easement Area so long as such uses do not materially interfere with the rights herein granted to Grantee.

18. TERMINATION

Grantor may terminate the Easement at any time if the Secretary shall determine that the Easement hereby granted interferes with the future use or disposal of said land by Grantor; or at any time in the event of a national emergency as declared by the President or Congress; or in the interest of national defense; or for failure of Grantee to comply with any material conditions of the Easement; or for non-use for a consecutive period of two years, excepting events of force majeure, or upon abandonment. Grantor will provide written notice of termination to Grantee. Upon termination or voluntary cessation of use by Grantee, Grantee shall be entitled to remove its Facilities within one hundred eighty (180) days following termination or voluntary cessation. If not so removed during that time period, Grantor may remove such Facilities at Grantee's sole cost.

19. DISCLAIMER

The Easement is effective only insofar as the rights of the Grantor in the property are concerned, and Grantee shall obtain such permission as may be required on account of any other existing rights. It is understood that the granting of the Easement does not eliminate the necessity of obtaining any permit or license which may be required by Federal, State or local statute or regulation in connection with use of the Easement Area.

20. AVAILABILITY OF FUNDS

The obligations of Grantor, if any, shall be subject to the availability of appropriated funds. No appropriated funds are obligated by the Easement.

21. AMENDMENTS

The Easement may only be modified or amended by written agreement between Grantor and Grantee, duly signed by their authorized representatives.

22. ENTIRE AGREEMENT

It is expressly understood and agreed that this Easement embodies the entire agreement between Grantor and Grantee regarding the use of the Easement Area by Grantee and there are no understandings or agreements, verbal or otherwise, between Grantor and Grantee except as expressly set forth herein.

October	REOF, this Easement is executed effective as of the 4th day of , 2011.
	THE UNITED STATES OFAMERICA,
	Department of Homeland Security.
	BY: Wicher &
1	Richard Espinoza Deputy Director for Real Property
DIRECTOR FOR REAL P	DC. § D.C. § I authority, on this day personally appeared Qienard Expinoza. ASSISTANT ROPERTY, U.S. DEPARTMENT OF HOMELAND SECURITY, known to me to be the
executed the same for the p	cribed to the foregoing instrument, and upon his oath acknowledged to me that he ourposes and consideration therein expressed.
GIVEN UNDER MY HAN	ID AND SEAL OF OFFICE THIS L DAY OF Detober , 2011.
(SEAL)	TRAIT D
	NOTARY PUBLIC
My Commission Expires:	May 14, 2015, COUNTY OF Washington D.C. STATE OF
wonington D.L.	
IN WITNESS	WHEREOF, the Easement is also executed by Grantee thisday of, 2011.
	AEP TEXAS CENTRAL COMPANY, A Texas Corporation
RICHARD (NOTARY State of	PUBLIC Texas DV. Juid Hoope Im
Comm. Exp. 1	DAVID HOOPER
	Vice President, Distribution Region Operations
Distribution Region Operat instrument, and upon his oa	authority, on this day personally appeared AUID HOOPEIC Vice President, ions, known to me to be the person whose name is subscribed to the foregoing th acknowledged to me that he executed the same for the purposes and consideration ID AND SEAL OF OFFICE THIS 177 DAY OF 0.2011.
, ,	Kill Holl
My Commission Expires: _	, COUNTY OF, STATE OF

EXHIBIT A LEGAL DESCRIPTION

RGV SEGMENT O-21 FENCE POWER LINE EASEMENT GATES O-21_6A AND O-21_6B

A 10 feet wide (measured at right angles) power line easement across tract FTB-1022 containing 0.53 acres more or less, Cameron County, Texas. Said easement is southerly and parallel to the following line described:

Beginning at a 5/8 iron rod with cap labeled "TRANSYSTEMS CORP" on the easterly end of line to be described having a coordinate of N-16,474,219.5 E-1,346,770.7 in the Texas State Plane Coordinate System, South Zone;

Thence, S88° 32' 48"W a distance of 52.96 feet to a 5/8 iron rod with plastic cap stamped "TRANSYSTEMS CORP";

Thence, N86° 34' 38"W a distance of 111.78 feet to a 5/8 iron rod with plastic cap stamped "TRANSYSTEMS CORP";

Thence, N81° 31' 11"W a distance of 482.86 feet to a 5/8 iron rod with plastic cap stamped "TRANSYSTEMS CORP";

Thence, N82° 02' 01"W a distance of 423.66 feet to a 5/8 iron rod with plastic cap stamped "TRANSYSTEMS CORP";

Thence, N85° 56' 09"W a distance of 128.44 feet to a 5/8 iron rod with plastic cap stamped "TRANSYSTEMS CORP" for the beginning of curvature to the left;

Thence, 231.96 feet southwesterly along arc of said curve (Central Angle =14° 22' 55"; Radius=942.10 feet; Chord Bearing and Distance=S81° 55' 51"W, 231.35 feet) to a 5/8 rod with cap labeled "TRANSYSTEMS CORP" for the end of said curve;

Thence, S69° 12' 10"W a distance of 98.47 feet to a 5/8 iron rod with plastic cap stamped "TRANSYSTEMS CORP";

Thence, S75° 36' 33"W a distance of 86.90 feet to a 5/8 iron rod with plastic cap stamped "TRANSYSTEMS CORP";

Thence, S81° 34' 42"W a distance of 101.63 feet to a 5/8 iron rod with plastic cap stamped "TRANSYSTEMS CORP";

Thence, S84° 28' 51"W a distance of 85.17 feet to a 5/8 iron rod with plastic cap stamped "TRANSYSTEMS CORP";

Thence, S87° 20' 35"W a distance of 329.50 feet to a 5/8 iron rod with plastic cap stamped "TRANSYSTEMS CORP" for the beginning of curvature to the right;

Thence, 590.96 feet northwesterly along arc of said curve (Central Angle =98° 51' 17"; Radius=342.52 feet; Chord Bearing and Distance=N43° 53' 57"W, 520.34 feet) to a 5/8 rod with cap labeled "TRANSYSTEMS CORP" for the end of said curve;

Thence, S82° 33' 36"E a distance of 64.92 feet to a 5/8 iron rod with plastic cap stamped "TRANSYSTEMS CORP";

Thence, N07° 26' 24"W a distance of 80.00 feet to the point of termination on the most westerly end of said northerly easement line, containing 0.66 acres or 28,690 square feet.

RGV SEGMENT O-21 FENCE POWER LINE EASEMENT GATES O-21_7A AND O-21_7B

A power line easement containing 0.107 acres across tracts FTB-1023 and FTB-1024, Cameron County, Texas described as follows:

Beginning at a point in the westerly corner of herein described tract having coordinate of N-16,474,261.86 E-1,346,797.41 in the Texas State Plane, South Central Zone Coordinate System,

Thence, S32° 14' 18"W a distance of 62.00 feet to the southwest corner of said 0.107 acres,

Thence, N75° 00' 00"E a distance of 113.00 feet to the southeast corner of said 0.107 acres,


Thence, N08° 00' 00"W a distance of 50.00 feet to the northeast corner of said 0.107 acres,

Thence, S75° 00' 00"W a distance of 31.00 feet to a corner of said 0.107 acres,

Thence, N08° 00' 00"W a distance of 36.48 feet to 5/8 iron rod with cap labeled "TRANSYSTEM CORP" for the northwest corner of said 0.107 acres,

Thence, S07° 58' 27"W a distance of 19.56 feet to the point of beginning, containing 0.107 acres or 4,563 square feet.

EXHIBIT B EASEMENT AREA



Page 11 of 11

Doc 8k Vol P9 00043739 0R 18117 59

> FILED AND RECORDED OFFICIAL PUBLIC RECORDS On: Nov 10,2011 at 11:57A

Document Number:

00043739

By Massie Pena Joe G Rivera, County Clerk Cameron County

15131

RIGHT OF WAY EASEMENT

396/459 DR

THE STATE OF TEXAS

KNOW ALL MEN BY THESE PRESENTS:

THAT I. Fred Rusteberg, Jr., not joined by my wife because no part of the property herein is claimed as a homestead.

of Cameron County. Texas, for and in consideration of the sum of One Dollar, and other good and valuable consideration to me in hand paid by Cameron County, a political substitution of the State of Texas, acting by and through its Commissioners' Court, receipt of which is hereby acknowledged, have this day sold, and do by these presents grant, bargain, sell and convey unto the County of Cameron, the free and uninterrupted use, liberty and privilege of passage in, along, upon and across the following lands in Cameron County, Texas, owned by me and being particularly described as follows, to-wit:

A tract of land located in the Southwest corner of Block 401 of the E. S. Hunt, et al, Subdivision of a portion of Share 24 of the Espiritu Santo Grant in Cameron County.

Beginning at a point in the South line of the I.B.C. Levee R.C.W., said point bearing N. 230 071 308 E. 12 feet from I.B.C. monument on the common property line of Fred Rusteberg, Jr., and G. C. Singer, for a place of beginning;

Thence N. 230 071 308 E. 51.9 feet to a point in the S. E. Levee R.O.W. line for a corner;

Thence N. 510 061 308 W. 418.2 feet to a point in center line of Levee for a corner;

Thence S. 680 031 308 W. 29.1 feet to a point in center line of Levee and in center line of this road R.O.W.;

Thence S. 750 581 308 W. 31.3 feet to a point in centerline of Levee for a corner;

Thence S. 510 061 308 E. 466.2 feet to the place of beginning;

Containing 0.506 acres, more or less: save and except an easement in favor of United States of America, recorded in Volume 336 of the Deed Records of Cameron County, Texas.

For the purpose of opening, constructing and maintaining a permanent Highway, in, along, upon and across the said premises, with the right and privilege at all times of the grantes herein, his or its agents, employees, workmen and representatives having ingress, egress and regress in, along, upon and across said premises for the purpose of making additions to, improvements on and repairs to the said highway, or any part thereof.

TO HAVE AND TO HOLD unto the said Camezon County as aforesaid, for the purposes aforesaid, the premises above described.

WITHESS my Hand, this the 16 day of August. A. D. 1946.

Fred Prustiberg gr

SMW-Rd.-#51

Rt. #2, Box 660, B'ville, Tex.

524/276

RIGHT OF WAY EASEMENT

THE STATE OF TEXAS I

451

KNOW ALL MEN BY THESE PRESENTS:

15601

TEAT Fred Rusteberg, Jr., joined by his wife, Jessie C. Rusteberg

for and in consideration of the sum of One Dollar and other good and valuable consideration, to me in hand paid by Cameron County, a political subdivision of the State of Texas, acting by and through its Commissioners' Court, receipt of which is hereby acknowledged, have this day sold, and by these presents do grant, bargain, sell and convey unto the Courty of Cameron, the free and uninterrupted use. Liberty, and privilege of passage in, along, upon and econose the following lands in Cameron County, Texas, owned by me, and being more particularly described as follows, to-wit:

A strip of land, approximately 11.2 feet wide, for road right of way purposes out of Block 401 of the E. S. Hunt, Et. Al. Subdivision in Share 31 of the Espiritu Santo Grant of land in Cameron County, Texas; being more fully described as follows:

Said strip of land, of slight variable width, is that part out of Block 401, R. S. Hunt, et al. Subdivision adjoining the South right of way line of a 60 foot County Road, the Southmost Road. The Southern edge of said strip being parallel to and 120 feet from the centerline of the M.P.R.R. (Southmost Spur); containing 0.25 Acres of land, more or less.

For the purpose of opening, constructing and maintaining a permanent highway in; along, upon and across said premises, with the right and privilege or all times of the grantes herein, his or its agents, employees; worked and representatives having agrees, ingress, and regrees, in, along, upon and across rail premises for the purpose of making additions to; improvements on and repairs to the said highway or any part thereof.

D/R VOI. 520

Full power is hereby granted to said County to convey said easement to the State of Texas.

TO HAVE AND TO HOLD unto the said Cameron County as aforesaid for the purposes aforesaid the premises above described.

W ITNESS sur hand this the 2 day of Oclober 1950.1.

Fred Pustiling Jr guis C. Rusteberg

THE STATE OF TEXAS COUNTY OF CAMERON

BEFORE ME, the undersigned authority, on this day personally appeared Fred Rusteberg Jr., and Jessie C. Rusteberg, his wife, known to me to be the persons whose names are subscribed to the foregoing instrument, and the said Fred Rusteberg Jr., acknowledged to me that he executed the same for the purposes and consideration therein expressed. And the said Jessie C. Rusteberg, wife of the said Fred Rusteberg, Jr., having been examined by me privily and apart from her husband, and having the same fully explained to her, she, the said Jessie C. Rusteberg, acknowledged such instrument to be her act and deed, and declared that she had willingly signed the same for the purposes and consideration therein expressed, and that she did not wish to retract it.

iven under my hand and seal of office this 2 day of

Notary Public

fred Musteberg Jr. Bt.

Ogmeron County, Texas.

FILEDFORRECORD . 66453H51

I certify that the toregoing instrument



Cameron County Joe G Rivera County Clerk Brownsville, TX 78520

Instrument Number: 2007-00017708

As

Recorded On: April 04, 2007

Real Property

Parties:

Billable Pages: 3

To

Number of Pages: 4

Comment:

(Parties listed above are for Clerks reference only)

** Examined and Charged as Follows: **

Real Property

24.00

Total Recording:

24.00

Any provision herein which restricts the Sale, Rental or use of the described REAL PROPERTY because of color or race is invalid and unenforceable under federal law.

File Information:

Record and Return To:

Document Number: 2007-00017708

Receipt Number: 375394

Recorded Date/Time: April 04, 2007 11:24:40A

Book-Vol/Pg: BK-OR VL-13669 PG-233

User / Station: Y Hernandez - Cash Station #6

EL JARDIN WATER SUPPLY CORPORATION

PO BOX 3491

BROWNSVILLE TX 78523

I hereby certify that this instrument was filed on the date and time stamped hereon and was duly recorded in the Official Public Records in Cameron County, Texas



Joe G. Rivera Cameron County Clerk

RIGHT OF WAY EASEMENT - II

EL JARDIN WATER SUPPLY CORPORATION

KNOW ALL MEN BY THOSE PRESENTS BROWNSVILLE P.U.B.

(here in after <u>called</u> "Grantors" whether one or more <u>persons</u> are named), in consideration of one dollar (\$1.00) and other good and valuable consideration paid by <u>El Jardin Water Supply</u>, (hereinafter called "Grantee"), the receipt and sufficiency of which is hereby acknowledged, does hereby grant, bargain, sell, transfer, and convey to said Grantee, its successors, and assigns, a perpetual and exclusive easement with the right to erect, construct, install and lay and thereafter use, operate, inspect, repair, maintain, replace, and remove water distribution lines and appurtenances over and across <u>0.077</u> acres of land, more particularly described as follows.

DOC 62401, BK OR, VOL 9608, PGS 79-82

Together with the right of ingress and egress over Grantor's adjacent lands for the purpose for which the above-mentioned rights are granted. The easement hereby granted shall not exceed 15' in width, and grantee is hereby authorized to designate the course of the easement herein conveyed except that when the pipeline(s) is installed, the easement herein granted shall be limited to a strip of land 15' in width, the center line thereof being the pipeline installed, generally adjacent to the public road.

In the event the easement hereby granted abuts on a public road and the county or state hereafter widens or relocates the public road so as to require the relocation of this water line as installed, Grantor further grants to Grantee an additional easement over and across the land described above for the purpose of laterally relocating said water line as may be necessary to clear the road improvements, which easement hereby granted shall be limited to a strip of land 15' in width, generally adjacent to the public road and the center line thereof being the pipeline as relocated.

The consideration recited herein shall constitute payment in full for all damages sustained by Grantors by reason of the installation of the structures referred to herein and the Grantee will maintain such easement in a state of good repair and efficiency so that no unreasonable damages will result from its use to Grantor's premises. This agreement together with other provisions of this grant shall constitute a covenant running with the land for the benefit of the Grantee, its successors, and assigns. The Grantors covenant and warrant that they are the owners of the above-described lands and that said lands are free and clear of all encumbrances and liens except the following:

The easement conveyed herein was obtained or improved through Federal financial assistance. This easement is subject to the provisions of Title VI of the Civil Rights Act of 1964 and the regulations issued pursuant thereto for so long as the easement continues to be used for the same or similar purpose for which financial assistance was extended or for so long as the Grantee owns it, whichever is longer.

Day of MAY	the said Grantor have executed this instrument this4
	Jame R. Calan
	10050 SOUTHMOST RD
	ACKNOWLEDGEMENT
STATE OF TEXAS	§
COUNTY OF CAMERON	§
on this day personally appearance to be the person(s) whos	indersigned, a Notary Public in and for said County and State, aredJAVIER_R_GALVAN known to e name(s) subscribed to the foregoing instrument, and (she) (they) executed the same for the purpose and sed.
on this day personally appearance to be the person(s) whose acknowledged to me that he consideration therein express	red JAVIER R GALVAN known to e name(s) subscribed to the foregoing instrument, and (she) (they) executed the same for the purpose and
on this day personally appeared to be the person(s) whose acknowledged to me that he consideration therein expressions of the consideration that the consideration there is not considerated as the consideration that the consideration the consideration the consideration that the consideration the consideration the consideration that the consideration that the consideration the consideration that the conside	redJAVIER R GALVAN known to e name(s) subscribed to the foregoing instrument, and (she) (they) executed the same for the purpose and sed. Y HAND AND SEAL OF OFFICE THIS THE4
on this day personally appeared to be the person(s) whose acknowledged to me that he consideration therein expressionally appeared to the person of the consideration of the consideration therein expressionally appeared to the consideration of the consideration	redJAVIER_R_GALVANknown to e name(s) subscribed to the foregoing instrument, and (she) (they) executed the same for the purpose and sed. THAND AND SEAL OF OFFICE THIS THE4

P.O. BOX 3491 BRO. TEXAS 78523

Doc 8k 13669 236

FILED AND RECORDED OFFICIAL PUBLIC RECORDS On: APC 04,2007 at 11:24A

Document Humber:

00017708

By Mancy Gutierrez Joe 6 Rivera, County Clerk Comeron County



Cameron County
Joe G Rivera
County Clerk
Brownsville, TX 78520

Instrument Number: 2011-00026464

As

Recorded On: July 13, 2011

Real Property

Parties:

To

Billable Pages: 5

Number of Pages: 6

Comment:

(Parties listed above are for Clerks reference only)

** Examined and Charged as Follows: **

Real Property

32.00

Total Recording:

32,00

******* DO NOT REMOVE. THIS PAGE IS PART OF THE INSTRUMENT **********

Any provision herein which restricts the Sale, Rental or use of the described REAL PROPERTY because of color or race is invalid and unenforceable under federal law.

File Information:

Document Number: 2011-00026464

Receipt Number: 563738

Recorded Date/Time: July 13, 2011 09:17:53A

Book-Vol/Pg: BK-OR VL-17829 PG-216 User / Station: H Perez - Cash Station #4 Record and Return To:

BROWNSVILLE IRRIGATION DISTRICT

6925 COFFEEPORT RD ATTN: JOE A. BARRERA BROWNSVILLE TX 78521

I hereby certify that this instrument was filed on the date and time stamped hereon and was duly recorded in the Official Public Records in Cameron County, Texas



Joe G. Rivera Cameron County Clerk

ORDER GRANTING PETITIONS OF LANDOWNERS FOR INCLUSION IN THE BROWNSVILLE IRRIGATION DISTRICT

WHEREAS, Section 49.301 of the Texas Water Code provides the owners of land may file with the Board of Directors of the District a Petition requesting their land be included in the District; and

WHEREAS, SUMNER FAMILY PARTNERSHIP LTD, a General Partnership, has filed such a Petition, the original of said Petition being attached hereto as Exhibit "L" and incorporated herein for all purposes requesting that their 84.91 acres be included in the District; and

WHEREAS, on the 4th day of February 2011, the Board of Directors did at a regular scheduled and posted meeting consider said Petition and is of the opinion the Petition should be granted and inclusion of the property described in the Petition will be to the advantage of the District and District system is sufficient to supply the added land without injuring land already in the District.

NOW, IT IS THEREFORE ORDERED AS FOLLOWS:

- 1) The Petition of SUMNER FAMILY PARTNERSHIP LTD is approved and granted and the land therein described is hereby included in the District for all purposes subject to the transfer of 75 acres of Class "B" water rights to the District.
- 2) This order shall be entered in the Minutes of the District and a certified copy of this Order along with the Petitions attached thereto shall be recorded in the Office of the Cameron County Clerk.

SIGNED this 8th day of July 2011.

ATTEST:

BROWNSVILLE IRRIGATION DISTRICT

LEONARD LOOP, SECRETARY

TOMAS PEREZ, VICE-PRESIDENT

STATE OF TEXAS

3

COUNTY OF CAMERON

δ

This instrument was acknowledged before me on the 8th day of July, 2011, by Tomas Perez and Leonard Loop. Vice-President and Secretary of the Board of Directors of Brownsville Irrigation District, a political subdivision of the State of Texas, on behalf of said political subdivision.

PETITION REQUESTING ANNEXATION BY LANDOWNER FOR INCLUSION IN THE BROWNSVILLE IRRIGATION DISTRICT

TO: THE BOARD OF DIRECTORS OF BROWNSVILLE IRRIGATION DISTRICT, CAMERON COUNTY, TEXAS

The undersigned Owner, hereinafter called "PETITIONER" of the hereinafter described tract of land, hereby petitions to your honorable Board to include in the Brownsville Irrigation District as part of the District the following described property, to-wit:

Being an 84.91 Acre Tract out of a 100.00 acre tract, Block 401, EL JARDIN RE-SUBDIVISION, Share 31, ESPIRITU SANTO GRANT, Cameron County, Texas, said 84.91 acre tract being depicted on the Survey attached as Exhibit "A" and by metes and bounds in Exhibit "B" attached hereto and made a part hereof for all purposes; together with 75 acre feet of Class "B" Water Rights out of Account No. 0175-000 of the Texas Commission of Environmental Quality.

PETITIONER will convey the above-described 75 acre feet of Class "B" Water Rights to the District upon annexation into the District.

PETITIONER'S land is adjacent to the District and PETITIONER will provide any easements necessary to the District for the delivery of irrigation water upon their property.

PETITIONER prays that the Board hear and consider this Petition and add to the District the land described herein if it is feasible, practical and to the advantage of the District and if the District system and other improvements of the District are sufficient or will be sufficient to supply the added land without injuring land already in the District.

Respected submitted,

SUMNER FAMILY PARTNERSHIP, LTD. a Texas Partnership

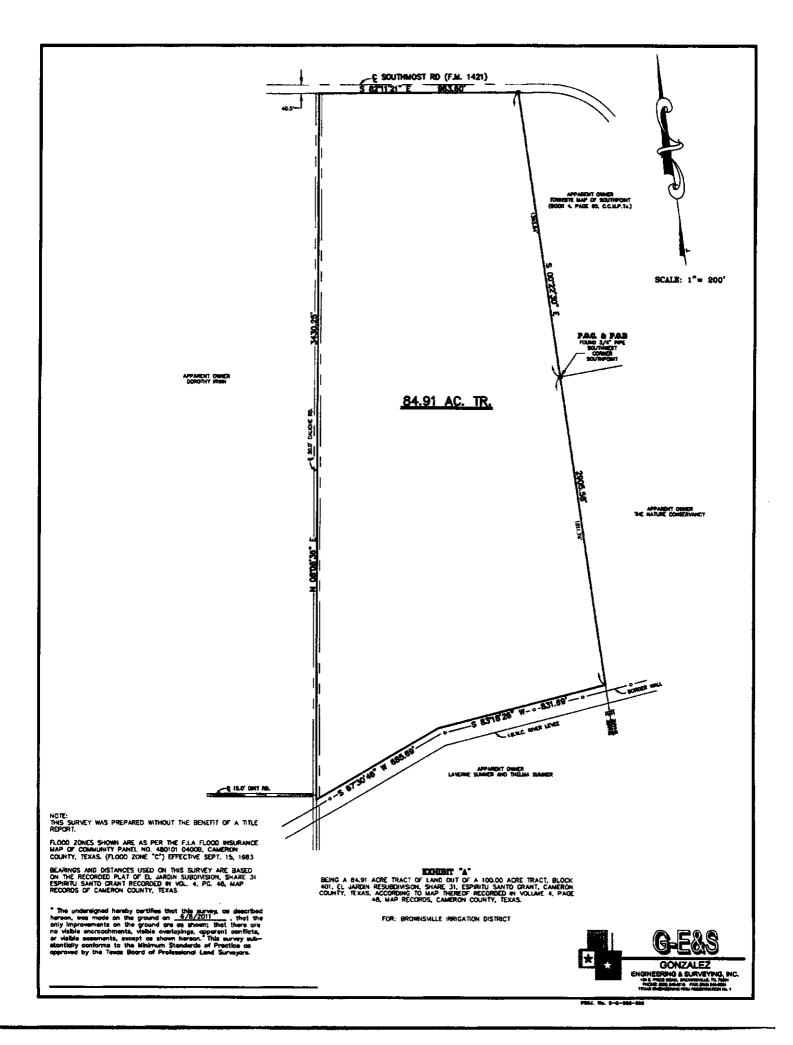
By: Jan dienne Maher JANE SUMNER MAHER, MANAGING PARTNER


Notary Public for State of Oklahoma

THE STATE OF OKLAHOMA § COUNTY OF COUNTY OF

This instrument was acknowledged before me on this day of JUNE. 2011 by JANE SUMNER MAHER, Managing Partner of the SUMNER FAMILY PARTNERSHIP, LTD., a Texas Partnership, on behalf of said SUMNER FAMILY PARTNERSHIP, LTD., & Texas Partnership.

Phyllis Stark Notary Public Grady County Oklahoma My Commission Expires 10-1-14 Commission # 02015546







GONZALEZ ENGINEERING & SURVEYING, INC.

June 10, 2011 G-E&S # 5-G-008-000

EXHIBIT "8" METES AND BOUNDS DESCRIPTION 84.91 Acre Tract

BEING a 84.91 acre tract of land out of a 100.00 acre tract Block 401 El Jardin Re-Subdivision, Share 31 Espiritu Santo Grant Cameron County, Texas as Recorded in Volume 4, Page 48 of the Cameron County Map Records and said 84.91 acre tract being more particularly located and described as follows; Commencing at a % iron pipe' found at the Southwest Corner of Townsile map of South Point as recorded in Book 4, Page 60 of the Cameron County Map Records, Cameron County, Texas, for a point of this tract and PLACE OF BEGINNING.

Thence; South 00°- 22'- 30" East a distance of 1511.74 feet for the Southeast Corner of this tract.

Thence; South 83"- 18'- 26" West a distance of 831.69 feet for a Corner of this tract.

Thence; South 67"- 30'-45" West a distance of 685.69 feet for the Southwest Corner of this tract.

Thenos; North 06"-06"-36" East a distance of 3430.25 feet for the Northwest Corner of this tract.

Thence; South 82"- 11'- 21" East a distance of 963.60 feet to a ½" iron rod found for the Northeast Corner of this tract.

Thence: South 00°- 22'-30° East a distance of 1393.84 feet to the PLACE OF BEGINNING and containing 84.91 acres of land more or less.

جے 29

Edmundo R. Gonzalez, Jr.

Registered Professional Land Surveyof #3732

* Office: 153 East Price Road Brownsville, Texas 78521 * Phone: (956) 546-5518 * Fax: (956) 546-2804 * Mailing: P.O. Box 3104 Brownsville, Texas 78523-3104 * E-mail: edemando@gorzzalezengineering.com * *Texas Engineering Firm Registration No.F-1 *

00026464 OR 17829 221

FILED AND RECORDED OF ICIAL PUBLIC RECORDS On: Jul 13,2011 at 09:17A

Document Number:

00026464

ğı Hilda Perez Joe 6 Rivera, County Clerk Cameron County



Cameron County Joe G Rivera County Clerk Brownsville, TX 78520

Instrument Number: 2012-00024291

As

Recorded On: June 25, 2012

Real Property

Parties:

To

Billable Pages: 3

Number of Pages: 4

Comment:

(Parties listed above are for Clerks reference only)

** Examined and Charged as Follows: **

Real Property

24.00

Total Recording:

24.00

******** DO NOT REMOVE. THIS PAGE IS PART OF THE INSTRUMENT **********

Any provision herein which restricts the Sale, Rental or use of the described REAL PROPERTY because of color or race is invalid and unenforceable under federal law.

File Information:

Document Number: 2012-00024291

Receipt Number: 604953

Recorded Date/Time: June 25, 2012 11:42:50A

Book-Vol/Pg: BK-OR VL-18608 PG-230 User / Station: M Pena - Cash Station #6

Record and Return To:

BROWNSVILLE IRRIGATION DISTRICT

6925 COFFEEPORT RD ATTN: JOE A. BARRERA BROWNSVILLE TX 78521

I hereby certify that this instrument was filed on the date and time stamped hereon and was duly recorded in the Official Public Records in Comeron County, Texas



Joe G. Rivera Cameron County Clerk

NOTICE OF CONFIDENTIALITY RIGHTS: IF YOU ARE A NATURAL PERSON, YOU MAY REMOVE OR STRIKE ANY OR ALL OF THE FOLLOWING INFORMATION FROM ANY INSTRUMENT THAT TRANSFERS AN INTEREST IN REAL PROPERTY BEFORE IT IS FILED FOR RECORD IN THE PUBLIC RECORDS: YOUR SOCIAL SECURITY NUMBER OR YOUR DRIVER'S LICENSE NUMBER.

CONVEYANCE OF WATER RIGHTS

STATE OF TEXAS KNOW ALL MEN BY THESE PRESENTS: COUNTY OF CAMERON

That SUMNER FAMILY PARTNERSHIP, LTD., (hereinafter referred to as "GRANTOR") for and in consideration of the sum of Ten U.S. Dollars (\$10.00) and other good and valuable consideration paid by BROWNSVILLE IRRIGATION DISTRICT (referred to as "GRANTEE"), the receipt and sufficiency for which are acknowledged by Grantors, has GRANTED, TRANSFERRED, ASSIGNED, SOLD and CONVEYED, and by these presents does GRANT, TRANSFER, ASSIGN, SELL and CONVEY to GRANTEE all those certain water rights described as follows which exist and are authorized pursuant to the following Texas Commission on Environmental Quality Certificate of Adjudication (hereinafter collectively called the "Water Rights");

Seventy-Five (75) acre feet of Class "B" Water Rights out of Certificate of Adjudication No. 0175-000 of the Texas Commission of Environmental Quality (1) INDUSTRIBUTE CLD

This conveyance of the Water Rights by Grantor out of the above described Certificate of Adjudication shall be further subject to the agreement that Grantor and Grantee shall cooperate with and, if necessary, join with the other in any necessary applications to the Texas Commission on Environmental Quality to approve the conveyance of the Water Rights hereunder, to change the place of use from Grantor's service area to Grantee's service area or other place of use and to change the place of diversion to the point(s) selected by Grantee.

TO HAVE AND TO HOLD THE WATER RIGHTS, together with all and singular the rights and appurtenances belonging in any way to the Water Rights, subject to the provisions stated above, unto Grantee, its successors and assigns, forever, and Grantor binds itself, its successors and assigns to warrant and defend all and singular the Water Rights unto Grantee and its successors and assigns, against every person lawfully claiming or to claim all or any part of EXECUTED this 4 day of JULY , 2011. the Water Rights.

production of the contrast to reposit, Earth SUMNER PAMILY PARTNERSHIP, LTD. 2010 Light (12) of a light of Clother Albert a Texas Partnership of the Villege For the Contrast of the Contrast

THE STATE OF OKLAHOMA SCOUNTY OF CHICKASHA §

This instrument was acknowledged before me on this 14 day of 17(14, 2011 by JANE SUMNER MAHER, Managing Partner of the SUMNER FAMILY PARTNERSHIP, LTD., a Texas Partnership, on behalf of said SUMNER FAMILY PARTNERSHIP, LTD., a Texas Partnership

Phyllis Stark
Notary Public
Grady County Oklahoma
My Commission Expires 10-1-14
Commission # 02015546

Public for State of Oklahoma

MAILING ADDRESS OF GRANTEE:

BROWNSVILLE IRRIGATION DISTRICT 6925 COFFEB PORT ROAD BROWNSVILLE, TEXAS 78521 the second of the first of the control of the second of th AND THE RESERVE AND A PROPERTY OF THE RESERVE AND The result of the control of the second of t

2009年 2月25日 第2008日 2007年2月 - 2017年4月2日 2017日 2

Millione State of the second o

111 والرابي والمستعوب المستعوب 9:

• •

Doc 8k Vol Ps 00024291 0R 18608 233

egy objects of a destriction of the control of the

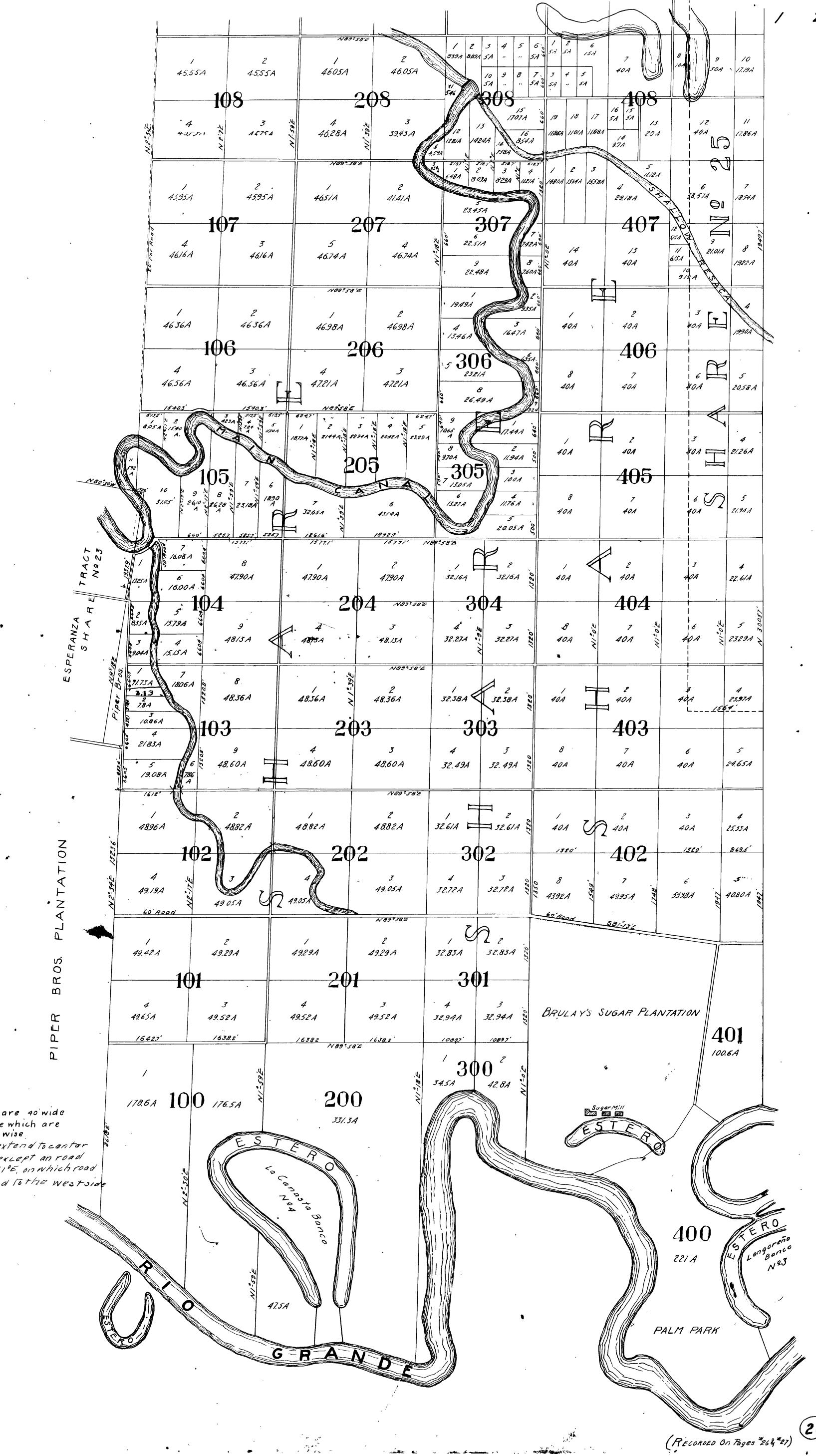
Document Number:

00024291

By Hassie Pena Joe & Rivera, County Clerk Cameron County

and the second s

a present the confirmation of the confirmation



Note: All roads are 40'wide except those which are

shown otherwise Distances extend to conter of roads except an road bearing NIE, on which road they extend to the west side

MAP SHOWING SUBDIVISION LOMA ALTA LAKE 51.7A PROPERTY BELONGING TO E.S.HUNT, FRANK RABB, OSCAR HART, E.C. SHIREMAN & THE INDIANA-TEXAS LAND & IRR. CO. ESPIRITU SANTO GRANT CAMERON CO TEXAS 2925A SCALE 1 - 1000' 41.90A 4190A 42.10A 29.36A 2936 A 42.11A 42.11A The State of Texas, County of Cameron, 1393.8 ingly cameron.

I.W.W Winslow, Civil Engr. and Surveyor do hereby certify that the plat upon which this is endorced is a full true, and correct plat of the trace of fond decribed in the following dedication and as surveyed and 7.26A 5A subdivided by me. Witness my nand at Brownsville Texas, this 7th day of April, AD 1909. 14 15 4235A Civil Engr. and Surveyor Hunts NLina 22 7.46A 5A 26.48A 4 The State of Texas,
County of Comeran,
Be fore me the undersigned authority, on this day personally appeared
W.W. Winslow Known to me to be the person whose name is subscribed to the fore-29.58A 26 27 28 29 30 3/ 32 42.58A 42.58A 7.56A 5A . 5A going instrument and acknowleded to me that he executed the same for the purposes and considerations therein set forth and expressed.

Witness my hand and o-ficial seal this queday or sprice A.D. 1909. 42.8/A 4/8/A 29.6/A 115 171.62 A 42.33 A 39.40A 29.81A 29.8/A The State of Texas, County of Comeron, durity of Comeron,

Know ali men by these presents that we ES. Hunt Frank Robb, Oscar

Hart, EC. Shireman and The Indiana Texas Land and Irrigation Co. have

Laused to be surveyed subdivided into places and platted, at ract at land of

13048 acres in one body, out of the Espiritu Sonto Grant, in Comeron Co. Tex. belonging

tous, and have caused this map and plat there of to be made by W.W.W.inslaw Civil Engineer and Surveyor. The roadways shown on soid more and plat are hereby dedicated to the use of the public as roadways only - it being specifically understood that we reserve right of ways olong, through, over or undersaid roadways for the construction and operation of steam railways, electric railways, telephone lines & etc. cands and drained ditches, and of other appurtanences necessary for a complete system of irrivation and draines. 43.27A 2992A 2992 A of irrigation and drainage. E.S. Hunt E.C. Shireman, Frank Rabb Oscar Harr. 3 43.50A 43.50A 30.03A 1320 N89º58'E The Indiand-Texas Land& Irr. Co. 5157A 51.57A William N. Ricken Prest Nicholas Noy Stuty 6482 A 30.14A 43.73A 30/4A 43.73A 168.32 A 413 The State of Missouri
County of Clay
Beforeme, the undersigned authority, on this day personally appeared E.S. Hunt, Known to me to be the person whose name is subscribed to the fore going instrument and acknowledged to me that he executed the same for the purposes and consideration tharaig set forth and expressed.
Witness my hand and seal of office this 30 day of Word A.D 1909. 43.97A 43.97A 30.25A 30.25A 40A 51.08A My commessar expires Martin E. Lawson Notary Public in and for 6 log bounty Ma N89-58'E 1320 376.8 2 The State of Texas, 43.93A 44.20A 44.20A 30.37A 30.37A 40A 40A County of Comeron 1176A 4393A Before me the undersigned authority, on this day personally appeared Frank Rabb, Known to me to be the person whose name is subscribed to the toregoing dedication and acknowledged tome that he executed the same for the purposes and consideration therein expressed.

Witness my hand and official seal This 26 day of Mand A \$ 1909. 312 412 2 Ribbreager.
Notary Public in and for Corperan, Co Tex. 3 44.43A 44.43A 30 48A 40A 40A 40A 30.48A 12.44 44.13 A N89-58E 23.01A 1036A 7.88A 8.04A The State of Indiana 2 3 4 5 6 12 Before me the undersigned authority on this day personally appeared budiana - Ich as Land - In. Co. By We A Picken Quandus & Nichelas Wor. Ret. E.C. Shimmen and alser Heart
Known to me to be the persons whose names are subscribed to the foregoing dedication and they each acknowledged to me that they executed the same for the purposes and consideration therein expressed.

Witness my hand and seal of office this 22 day of April A.D. 1909. 557A SA 44.66A 44.66A 13111 5,63A 5A My commission expire Trank M. Hueber. otarion Co. 1552A 1525A 13 14 15 16 17 18 977A BOZA 819A SA " SA 7.95A 8.57A 8/9A 12.75A 44.89A 40A 40A 40A 13.79 A 6 699A 44,89A 9.4A 5A 5A 11.26A 9.91A 850A 85/A 8.05A 1564 875 A 2 1068A 40A 40A 110 78.16 A 9 Filed for record at 4, o'closer Pm. april 7 th a s. 1909 410 210 8 and duly recorner at 2 30 or clock on april 1400, 5.62A 3851A 40A 1515A 45.36A 45.36A 20,96A 9,98A 10.42A 1051A 700 N89º 58E 5 6.0A 5A 5A 45.14A 2 109 45/4 45.59A 45.59A 10 9 8 15.83 A 40A 6.06A 5A 6/3A 5A 4 3 Resoca 45.82 A 45.82 A 1651A 4535A 6.19A 5A (Recorded on Pages *268 *27) 27

