

### DISCLAIMER:

This information booklet includes information obtained or derived from third-party sources. Although believed to be accurate and from reliable sources, such information is subject to verification and is not intended as a substitute for a prospective buyer's independent review and investigation of the property. Prospective buyers are responsible for completing their own due diligence.

THIS PROPERTY IS OFFERED "AS IS, WHERE IS". NO WARRANTY OR REPRESENTATION, STATED OR IMPLIED, IS MADE CONCERNING THE PROPERTY. Without limiting the foregoing, Owner and Auction Company and their respective agents and representatives, assume no liability for (and disclaim any and all promises, representations and warranties with respect to) the information and reports contained herein.

### OWNER: Keith L. Gilbert Estate AUCTION COMPANY: Schrader Real Estate and Auction Company, Inc.

AI Pfister, AU09200264 Schrader Real Estate and Auction Company Inc. , AC63001504



Real Estate and Auction Company, Inc.

SCHRADER REAL ESTATE & AUCTION CO., INC. 950 N. Liberty Dr., Columbia City, IN 46725 260-244-7606 or 800-451-2709 SchraderAuction.com

### AUCTION TERMS & CONDITIONS:

**PROCEDURE:** The property will be offered in 4 individual tracts, any combination of tracts and as a total  $67.5\pm$  acre unit. There will be open bidding on all tracts and combinations during the auction as determined by the Auctioneer. Bids on tracts, tract combinations and the total property may compete. **BUYER'S PREMIUM:** A 2% Buyer's Premium will be added to the final bid price and included in the contract purchase price.

**DOWN PAYMENT:** 10% down payment on the day of auction for individual tracts or combinations of tracts. The down payment may be made in the form of cashier's check, personal check, or corporate check. **YOUR BIDDING IS NOT CONDITIONAL UPON FI-NANCING**, so be sure you have arranged financing, if needed, and are capable of paying cash at closing. **ACCEPTANCE OF BID PRICES:** All successful bidders will be required to enter into Purchase Agreements at the auction site immediately following the close of

at the auction site immediately following the close of the auction. All final bid prices are subject to the Sellers' acceptance or rejection.

**EVIDENCE OF TITLE:** Seller shall provide an owner's title insurance policy in the amount of the purchase price.

**DEED:** Seller shall provide Warranty Deed(s). **CLOSING:** The targeted closing date will be approximately 30 days after the auction. **POSSESSION:** Possession is at Closing.

**REAL ESTATE TAXES:** Real estate taxes will be prorated at the Closing and the responsibility of the Buyer(s) and thereafter.

**PROPERTY INSPECTION:** Each potential Bidder is responsible for conducting, at their own risk, their own independent inspections, investigations, inquiries and due diligence concerning the property. Inspection dates have been scheduled and will be staffed with auction personnel. Further, Seller disclaims any and all responsibility for Bidder's safety during any physical inspection of the property. No party shall be deemed an invitee of the property by virtue of the offering of the property for sale.

**ACREAGE:** All tract acreages, dimensions, and proposed boundaries are approximate and have been estimated based on current legal descriptions and/ or aerial photos.

**SURVEY:** The Seller shall provide a new survey where there is no existing legal description or where new boundaries are created by the tract divisions in this auction. Any need for a new survey shall be determined solely by the Seller. Seller and successful bidder shall each pay half (50:50) of the cost of the survey. The type of survey performed shall be at the Seller's option and sufficient for providing title insurance. Combination purchases will receive a perimeter survey only.

**AGENCY:** Schrader Real Estate and Auction Company, Inc. and its representatives are exclusive agents of the Seller.

DISCLAIMER AND ABSENCE OF WARRANTIES: All information contained in this brochure and all related materials are subject to the terms and conditions outlined in the Purchase Agreement. The property is being sold on an "AS IS, WHERE IS" basis, and no warranty or representation, either expressed or implied, concerning the property is made by the Seller or the Auction Company. All sketches and dimensions in the brochure are approximate. Each potential bidder is responsible for conducting his or her own independent inspections, investigations, inquiries, and due diligence concerning the property. The information contained in this brochure is subject to verification by all parties relying on it. No liability for its accuracy, errors, or omissions is assumed by the Seller or the Auction Company. Conduct of the auction and increments of bidding are at the direction and discretion of the Auctioneer. The Seller and Selling Agents reserve the right to preclude any person from bidding if there is any question as to the person's credentials, fitness, etc. All decisions of the Auctioneer are final. ANY ANNOUNCEMENTS MADE THE DAY OF THE SALE TAKE PRECEDENCE OVER PRINTED MATE-**RIAL OR ANY OTHER ORAL STATEMENTS MADE.** 

# **BOOKLET INDEX**

<ul> <li>BIDDER PRE-REGISTRATION FORM</li> </ul>	Page 5
ONLINE BIDDING REGISTRATION FORM	Page 7-8
<ul> <li>LOCATION MAP &amp; AERIAL TRACT MAP</li> </ul>	Page 9-11
<ul> <li>SOIL INFORMATION (Surety Soils, Topography Maps &amp; Fall Tillage &amp; Fertilizer Application)</li> </ul>	Page 13-16
COUNTY TAX INFORMATION	Page 17-55
PRELIMINARY TITLE	Page 57-72
PROPERTY PHOTOS	Page 73-80

### For Information Call Auction Manager: Al Pfister, 260-760-8922



# **REGISTRATION FORMS**

<b>BIDDER PRE-REGISTRATION FORM</b> TUESDAY, FEBRUARY 13, 2024 67.5± ACRES – MARKLE, INDIANA					
For pre-registration, this form must be received at Schrader Real Est P.O. Box 508, Columbia City, IN, 46725 Email to <u>auctions@schraderauction.com</u> or fax to 260-244-4431, no lat Otherwise, registration available onsite prior to t	5, er than Tuesday, February 6, 2024.				
<b>BIDDER INFORMATION</b>	(FOR OFFICE USE ONLY)				
Name	Bidder #				
Address					
City/State/Zip					
Telephone: (Res) (Office)					
My Interest is in Tract or Tracts #					
<b>BANKING INFORMATION</b>					
Check to be drawn on: (Bank Name)					
City, State, Zip:					
Contact: Phone No:					
HOW DID YOU HEAR ABOUT THIS A	AUCTION?				
□ Brochure □ Newspaper □ Signs □ Internet □ Radi					
WOULD YOU LIKE TO BE NOTIFIED OF FUTURE AUCTIONS?					
□ Regular Mail □ E-Mail E-Mail address:					
□ Tillable □ Pasture □ Ranch □ Timber □ Recreati	onal 🛛 Building Sites				
What states are you interested in?					
Note: If you will be bidding for a partnership, corporation or other entity, y with you to the auction which authorizes you to bid and sign a Purchase Ag					
I hereby agree to comply with terms of this sale including, but not limited to, premiums, and signing and performing in accordance with the contract if I an Real Estate and Auction Company, Inc. represents the Seller in this transaction	n the successful bidder. Schrader				
Signature: D	Pate:				

### Online Auction Bidder Registration 67.5± Acres • Wells County, Indiana Tuesday, February 13, 2024

This form and deposit are only required if you cannot attend the auction and wish to bid remotely through our online bidding system.

This registration form is for the auction listed above only. The person signing this form is personally responsible for any bids placed on the auction site, whether bidding on behalf of their personal account or on behalf of a corporation or other third party. If you are bidding on behalf of a third party, you are responsible for obtaining the necessary documentation authorizing you to bid on behalf of the third party. Schrader Real Estate and Auction Co., Inc. will look to the herein registered bidder for performance on any bid placed on this auction if you are the successful high bidder.

As the registered bidder, I hereby agree to the following statements:

1. My name and physical address is as follows:

My phone number is:

- 2. I have received the Real Estate Bidder's Package for the auction being held on Tuesday, February 13, 2024 at 6:00 PM (EST).
- 3. I have read the information contained in the Real Estate Bidder's Package as mailed to me or by reading the documents on the website (www.schraderauction.com) and understand what I have read.
- 4. I hereby agree to comply with all terms of this sale, including paying all applicable buyer's premiums, and signing and performing in accordance with the Real Estate Purchase Agreement if I am the successful bidder.
- 5. I understand that Schrader Real Estate and Auction Co., Inc. represent the Seller in this transaction.
- 6. I am placing a deposit with Schrader Real Estate and Auction Co., Inc. Escrow in the amount of \$\_\_\_\_\_\_. I understand that the maximum bid or combination of bids I place may not exceed an amount equal to ten times the amount of my deposit. My deposit is being conveyed herewith in the form of a cashier's check payable to Schrader Real Estate and Auction, Co., Inc. Escrow or via wire transfer to the escrow account of Schrader Real Estate and Auction, Co., Inc. per the instructions below. I understand that my deposit money will be returned in full via wire transfer on the next business day if I am not the successful high bidder on any tract or combination of tracts.

Schrader Real Estate & Auction Company, Inc. 950 North Liberty Drive / P.O. Box 508, Columbia City, IN 46725 Phone 260-244-7606; Fax 260-244-4431; email: auctions@schraderauction.com

For wire instructions please call 1-800-451-2709.

- 7. My bank routing number is \_\_\_\_\_\_ and bank account number is \_\_\_\_\_\_ (This for return of your deposit money). My bank name, address and phone number is:
- 8. **TECHNOLOGY DISCLAIMER:** Schrader Real Estate and Auction Co., Inc., its affiliates, partners and vendors, make no warranty or guarantee that the online bidding system will function as designed on the day of sale. Technical problems can and sometimes do occur. If a technical problem occurs and you are not able to place your bid during the live auction, Schrader Real Estate and Auction Co., Inc., its affiliates, partners and vendors will not be held liable or responsible for any claim of loss, whether actual or potential, as a result of the technical failure. I acknowledge that I am accepting this offer to place bids during a live outcry auction over the Internet *in lieu of actually attending the auction* as a personal convenience to me.
- 9. This document and your deposit money must be received in the office of Schrader Real Estate & Auction Co., Inc. by **4:00 PM**, **Tuesday**, **February 6**, **2024**. Send your deposit and return this form via fax or email to: 260-244-4431 or auctions@schraderauction.com.

I understand and agree to the above statements.

Registered Bidder's signature

Date

Printed Name

This document must be completed in full.

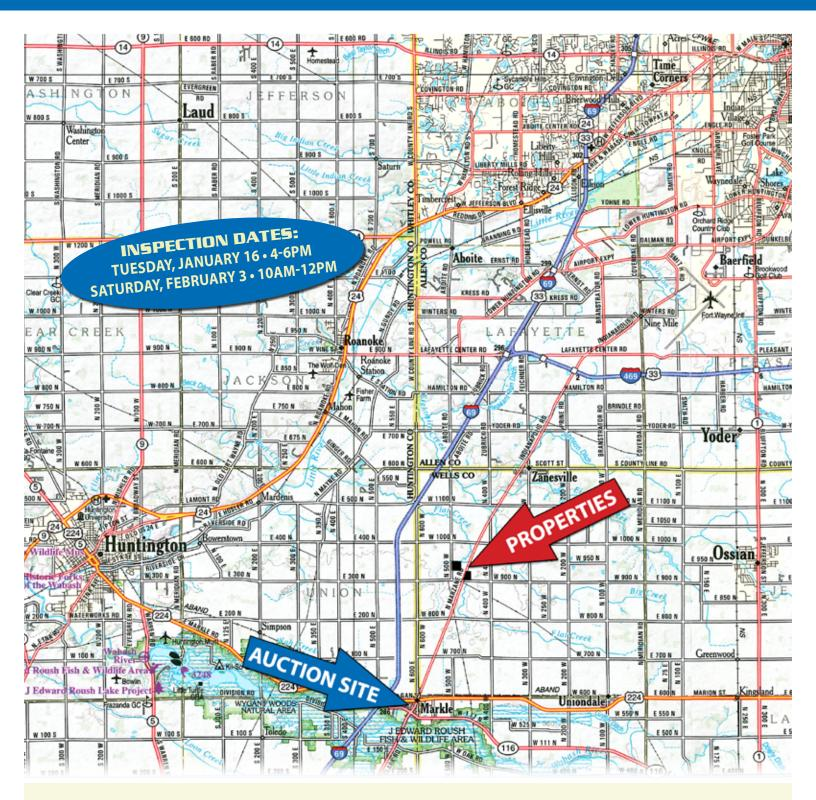
Upon receipt of this completed form and your deposit money, you will be sent a bidder number and password via e-mail. Please confirm your e-mail address below:

E-mail address of registered bidder:

Thank you for your cooperation. We hope your online bidding experience is satisfying and convenient. If you have any comments or suggestions, please send them to: kevin@schraderauction.com or call Kevin Jordan at 260-244-7606.

# LOCATION & AERIAL TRACT MAPS

### **LOCATION MAP**



**AUCTION LOCATION:** Markle Volunteer Fire Department, 150 W. Sparks St., Markle, IN 46770.

**PROPERTY DIRECTIONS:** From the town of Markle, travel northeast on Marzane Road 4 miles to the property.

### **AERIAL TRACT MAP**



### **TRACT DESCRIPTIONS:**

(All Tracts have Road Access)

**TRACT #1: 18± ACRES** with 16.44± acres tillable. Soils are mainly Glynwood & Blount-Del Rey. **TRACT #2: 9.5± ACRES** with 7.26± acres tillable.

Soils are mainly Saranac & Glynwood.

TRACT #3: 20± ACRES, mostly tillable. Soils are mainly Glynwood & Pewamo.

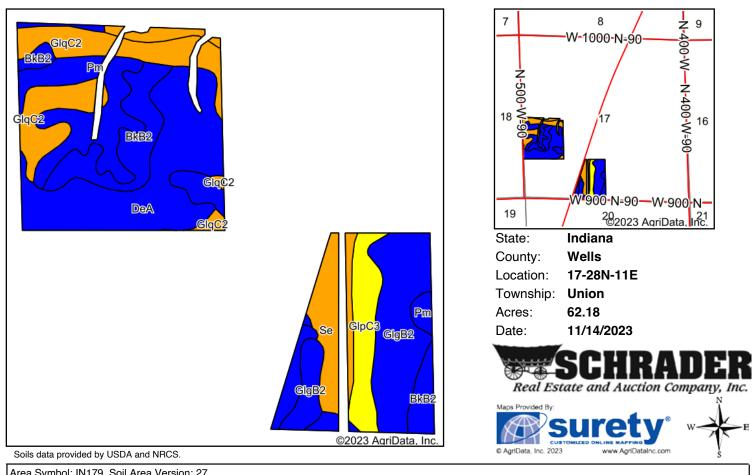
**TRACT #4: 20± ACRES,** mostly tillable. Soils are mainly Blount & Pewamo.

\*\*Fall Tillage & Fertilizer have been done. Call Al Pfister with Questions.\*\*



# **SOIL INFORMATION**

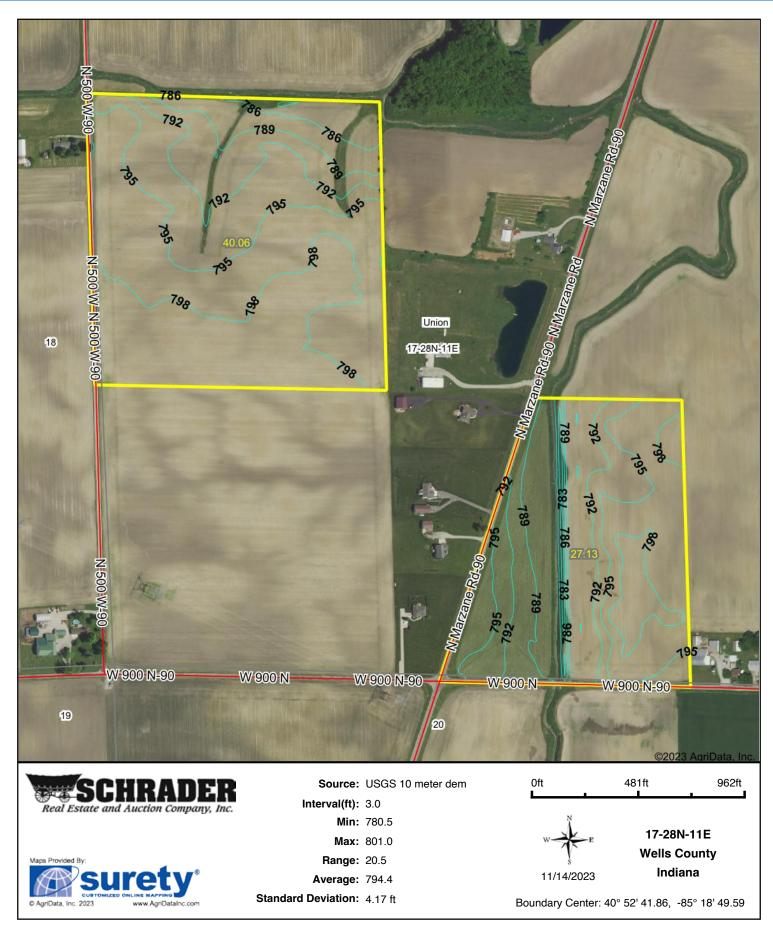
### **SOIL MAP**



Area S	ymbol: IN179, Soil Area Version:	27									
Code	Soil Description	Acres	Percent of field	Non-Irr Class Legend	Non-Irr Class	Corn Bu	Grass legume hay Tons	Grass legume pasture AUM	Pasture AUM	Soybeans Bu	Winter wheat Bu
DeA	Del Rey-Blount silt loams, 0 to 1 percent slopes	14.13	22.7%		llw	126	5		8	41	57
GlgB2	Glynwood silt loam, ground moraine, 1 to 4 percent slopes, eroded	10.66	17.1%		lle	123	4	8		42	55
Pm	Pewamo silty clay loam, 0 to 1 percent slopes	9.87	15.9%		llw	157	5	11		47	64
GlqC2	Glynwood clay loam, ground moraine, 6 to 12 percent slopes, eroded	8.93	14.4%		llle	120	4	8		30	54
BkB2	Blount-Del Rey silt loams, 1 to 4 percent slopes, eroded	8.66	13.9%		lle	122	5		8	40	55
Se	Saranac silty clay loam, 0 to 2 percent slopes, frequently flooded	5.49	8.8%		IIIw	128	4	8		45	6
GlpC3	Glynwood clay loam, 6 to 12 percent slopes, severely eroded	4.44	7.1%		IVe	112	4	7		29	49
	Weighted Average				2.37	128.2	4.5	5.5	2.9	39.9	52

Soils data provided by USDA and NRCS.

### **TOPOGRAPHY MAP**



### **FALL TILLAGE & FERTILIZER APPLICATION**

### **CHISEL PLOWING WEST 40 ACRES**

### **DESCRIPTION:**

11-52-0 MAP 0-0-60 POTASH SULFUR 90PCT 2000LB GPS DRY FERT APPLICATION

### Wells County, IN

### **Tax Statements**

Tax Statements are a duplicate copy of the original mailing. This statement does not update with payments or corrections. 2023 Tax Statement (PDF) 2021 Tax Statement (PDF) 2020 Tax Statement (PDF) 2020 Tax Statement (PDF)

### **Pay Taxes Online**

To make a payment by check or use a credit or debit card payment online, please click here

90-03-17-300-003.000-019

(Note: Not to be used on legal documents)

AGRICULTURAL - VACANT LAND

977974 - Adv. Tax Rate

65 - Agricultural

009-06196-00

900 N Markle, IN, 46770

Union

N/A

Pay Taxes Online

There is a 2.55% fee for credit card service and a flat fee of \$4.00 for any debit card. Please print or record your transaction number for future reference. Electronic check payments will incur a \$2.00 flat rate fee.

#### Summary

Parcel ID Bill ID Reference # Property Address

Markle, IN, 46770 Brief Legal Description 17-28-11 27.59A PT E.S.W.

Class Tax District Tax Rate Code Property Type Mortgage Co Last Change Date

Owners

Deeded Owner Gilbert, Keith L 1327 Lakeland Cove Fort Wayne, IN 46825

#### **Taxing District**

County:	Wells
Township:	UNION TOWNSHIP
State District	019 UNION TOWNSHIP
Local District:	019
School Corp:	NORTHERN WELLS COMMUNITY
Neighborhood:	900716-019 UNION TOWNSHIP PAVED 019

### **Site Description**

 Topography:
 Flat

 Public Utilities:
 Electricity

 Street or Road:
 Paved

 Area Quality:
 Parcel Acreage:

 Parcet Acreage:
 27.59

 Refer to Brief Tax Description for Parcel Acreage.

#### Land

Land	Soil	Act	Eff.			Adj.	Ext.		
Туре	ID	Front.	Depth	Size	Rate	Rate	Value	Infl. %	Value
Tillable Cropland	BKB2	0	0	3.66	\$1,900.00	\$1,691.00	\$6,189.06	\$0.00	\$6,190.00
Tillable Cropland	GNB2	0	0	11	\$1,900.00	\$1,463.00	\$16,093.00	\$0.00	\$16,090.00
Tillable Cropland	MXC3	0	0	4.26	\$1,900.00	\$1,140.00	\$4,856.40	\$0.00	\$4,860.00
Tillable Cropland	PM	0	0	1.12	\$1,900.00	\$2,109.00	\$2,362.08	\$0.00	\$2,360.00
Tillable Cropland	SE	0	0	3.92	\$1,900.00	\$2,014.00	\$7,894.88	\$0.00	\$7,890.00
Legal Ditch	SE	0	0	2.25	\$1,900.00	\$2,014.00	\$4,531.50	(\$100.00)	\$0.00
Road Right of Way	SE	0	0	1.38	\$1,900.00	\$2,014.00	\$2,779.32	(\$100.00)	\$0.00

### Transfers

Date	New Owner	Doc ID	Book/Page	Sale Price
4/19/2016	Gilbert, Keith L	203488	156/4	\$0.00
7/2/2008	GILBERT, BARBARA A	162510	147/286	\$0.00
4/28/1983	2.32A TO MARSHALL, ANDREW I/ANGELA M	0		\$0.00
	TO BARBARA GILBERT			\$0.00



### Click here to access the digital deed records for Wells County

### **Transfer History**

Date	Transfer From	Instrument	Book	Page	Doc Nbr
4/19/2016	Gilbert, Barbara A	Warranty	156	4	203488
10/20/2015			72	995	201179
12/2/2011			150	849	180663
9/8/2010					
7/2/2008	Gilbert, Barbara A		147	286	

### Valuation

Assessment Year	2023	2022	2021	2020	2019
Reason	Annual Adjustment				
As Of Date	3/15/2023	4/7/2022	3/2/2021	3/6/2020	3/15/2019
Land	\$37,400	\$29,500	\$25,400	\$25,200	\$30,700
Land Res (1)	\$0	\$0	\$0	\$0	\$0
Land Non Res (2)	\$37,400	\$29,500	\$25,400	\$25,200	\$30,700
Land Non Res (3)	\$0	\$0	\$0	\$0	\$0
Improvement	\$0	\$0	\$0	\$0	\$0
Imp Res (1)	\$0	\$0	\$0	\$0	\$O
Imp Non Res (2)	\$0	\$0	\$0	\$0	\$0
Imp Non Res (3)	\$0	\$0	\$O	\$0	\$0
Total	\$37,400	\$29,500	\$25,400	\$25,200	\$30,700
Total Res (1)	\$0	\$0	\$0	\$0	\$0
Total Non Res (2)	\$37,400	\$29,500	\$25,400	\$25,200	\$30,700
Total Non Res (3)	\$0	\$0	\$0	\$0	\$0

### **Tax History**

Any taxes paid after November 13 will show up as being paid in the next tax year.

Anything paid after November 13, is a 5% penalty. Anything paid after December 13, is a 10% (total) penalty.

	2022 Pay 2023	2021 Pay 2022	2020 Pay 2021	2019 Pay 2020	2018 Pay 2019
+ Spring Tax	\$180.28	\$161.95	\$158.92	\$189.52	\$194.72
+ Spring Penalty	\$0.00	\$16.20	\$0.00	\$0.00	\$0.00
+ Spring Annual	\$0.00	\$0.00	\$0.00	\$0.00	\$0.00
+ Fall Tax	\$180.28	\$161.95	\$158.92	\$189.52	\$194.72
+ Fall Penalty	\$0.00	\$16.20	\$0.00	\$0.00	\$0.00
+ Fall Annual	\$0.00	\$0.00	\$0.00	\$0.00	\$0.00
+ Delq NTS Tax	\$161.95	\$0.00	\$0.00	\$0.00	\$0.00
+ Delq NTS Pen	\$16.20	\$0.00	\$0.00	\$0.00	\$0.00
+ Delq TS Tax	\$161.95	\$0.00	\$0.00	\$0.00	\$0.00
+ Delq TS Pen	\$16.20	\$0.00	\$0.00	\$0.00	\$0.00
+ Other Assess	\$21.00	\$11.00	\$10.00	\$10.00	\$44.48
+ Advert Fee	\$0.00	\$0.00	\$0.00	\$0.00	\$0.00
+ Tax Sale Fee	\$0.00	\$0.00	\$0.00	\$0.00	\$0.00
+ NSF Fee	\$0.00	\$0.00	\$0.00	\$0.00	\$0.00
PTRC	\$0.00	\$0.00	\$0.00	\$0.00	\$0.00
HMST Credit	\$0.00	\$0.00	\$0.00	\$0.00	\$0.00
Circuit Breaker	\$0.00	\$0.00	\$0.00	\$0.00	\$0.00
Over 65 CB	\$0.00	\$0.00	\$0.00	\$0.00	\$0.00
= Charges	\$737.86	\$367.30	\$327.84	\$389.04	\$433.92
- Surplus Transfer	\$0.00	\$0.00	\$0.00	\$0.00	\$0.00

		2022 Pay 2023	2021 Pay 2022	2020 Pay 2021	2019 Pay	2020	2018 Pay 2019
- Credits		(\$737.86)		(\$327.84)	(\$38	9.04)	(\$433.92)
= Total Due		\$0.00	\$367.30	\$0.00	:	\$0.00	\$0.00
ther Assessments							
Tax Year	Number	Nam	e Acreage	Rate Code	Rate/Acre	Minimum	Amount
2022 Pay 2023	1167285	570 LITTLE RIVE	R 27.59	ADV Rate	0.3	5	C
2022 Pay 2023	1167185	548 FLAT CRK TR	B 3.87	ADV Rate	1	10	21
2022 Pay 2023	1167127	515 FLATCREE	К 27.59	ADV Rate	1.25	12.5	C
2021 Pay 2022	1167285	570 LITTLE RIVE	R 27.59	ADV Rate	0.3	5	C
2021 Pay 2022	1167185	548 FLAT CRK TRI	B 3.87	ADV Rate	1	10	11
2021 Pay 2022	1167127	515 FLATCREE	К 27.59	ADV Rate	1.25	12.5	C
2020 Pay 2021	1167285	570 LITTLE RIVE	R 27.59	ADV Rate	0.3	5	C
2020 Pay 2021	1167185	548 FLAT CRK TRI	B 3.87	ADV Rate	1	10	10
2020 Pay 2021	1167127	515 FLATCREE	К 27.59	ADV Rate	1.25	12.5	C
2019 Pay 2020	1167285	570 LITTLE RIVE	R 27.59	ADV Rate	0.3	5	C
2019 Pay 2020	1167185	548 FLAT CRK TRI	B 3.87	ADV Rate	1	10	10
2019 Pay 2020	1167127	515 FLATCREE	К 27.59	ADV Rate	1.25	12.5	C
2018 Pay 2019	1167285	570 LITTLE RIVE	R 27.59	ADV Rate	0.3	5	C
2018 Pay 2019	1167185	548 FLAT CRK TRI	B 3.87	ADV Rate	1	10	10
2018 Pay 2019	1167127	515 FLATCREE	K 27.59	ADV Rate	1.25	12.5	34.48

### **Property Record Card**

90-03-17-300-003.000-019 (PDF)

### Form 11

To receive and view your Form 11 online please visit enotices on line.com

| <u>User Privacy Policy</u> | <u>GDPR Privacy Notice</u> Last Data Upload: 11/13/2023, 11:28:59 PM You can log in to an account you already created or create a new account to view or print

your Form 11 anytime for free.

Once the budgets for local units are certified, anyone interested in estimating their property tax bill may do so using the DLGF's online property tax calculator at <u>www.in.gov/dlgf</u> (<u>4932.htm</u>. Individuals will need their property's assessed value, deductions, and taxing district to use the tool. The ESTIMATES provided are PROJECTIONS ONLY and SHOULD NOT be taken as a statement of true tax liability, which is determined by the county.

No data available for the following modules: Residential Dwellings, Improvements, Deductions, Photos, Sketches.

Neither Wells County Government nor any of its employees makes any representation or any warranty, neither expressed or implied, or assumes any legal liability or responsibility for the accuracy, completeness, or usefulness of any information, nor claims it as a legal information source

Contact Us



### Wells County, IN

#### **Tax Statements**

Tax Statements are a duplicate copy of the original mailing. This statement does not update with payments or corrections. 2023 Tax Statement (PDF) 2021 Tax Statement (PDF) 2020 Tax Statement (PDF)

### **Pay Taxes Online**

To make a payment by check or use a credit or debit card payment online, please click here

Pay Taxes Online

There is a 2.55% fee for credit card service and a flat fee of \$4.00 for any debit card. Please print or record your transaction number for future reference. Electronic check payments will incur a \$2.00 flat rate fee.

#### Summary

Parcel ID	90-03-17-300-004.000-019
Bill ID	009-06196-01
Reference #	
Property Address	500 W
	Markle, IN, 46770
Brief Legal Description	17-28-11 40.122 NWSW
	(Note: Not to be used on legal documents)
Class	AGRICULTURAL - VACANT LAND
Tax District	Union
Tax Rate Code	977974 - Adv. Tax Rate
Property Type	65 - Agricultural
Mortgage Co	N/A
Last Change Date	

#### Owners

Deeded Owner Gilbert, Keith L 1327 Lakeland Cove Fort Wayne, IN 46825

#### **Taxing District**

County:	Wells
Township:	UNION TOWNSHIP
State District	019 UNION TOWNSHIP
Local District:	019
School Corp:	NORTHERN WELLS COMMUNITY
Neighborhood:	900616-019 UNION TOWNSHIP UNPAVED

### **Site Description**

 Topography:
 Flat

 Public Utilities:
 Electricity

 Street or Road:
 Unpaved

 Area Quality:
 Parcel Acreage:

 Parcet to Brief Tax Description for Parcel Acreage.

#### Land

Land	Soil	Act	Eff.			Adj.	Ext.		
Туре	ID	Front.	Depth	Size	Rate	Rate	Value	Infl. %	Value
Legal Ditch		0	0	.460	\$1,900.00	\$1,900.00	\$874.00	(\$100.00)	\$0.00
Road Right of Way	BKB2	0	0	.760	\$1,900.00	\$1,691.00	\$1,285.16	(\$100.00)	\$0.00
Tillable Cropland	BKB2	0	0	5.630	\$1,900.00	\$1,691.00	\$9,520.33	\$0.00	\$9,520.00
Tillable Cropland	DEA	0	0	12.762	\$1,900.00	\$1,691.00	\$21,580.54	\$0.00	\$21,580.00
Tillable Cropland	MVC2	0	0	9.530	\$1,900.00	\$1,292.00	\$12,312.76	\$0.00	\$12,310.00
Tillable Cropland	PM	0	0	9.200	\$1,900.00	\$2,109.00	\$19,402.80	\$0.00	\$19,400.00
Tillable Cropland	SE	0	0	1.850	\$1,900.00	\$2,014.00	\$3,725.90	\$0.00	\$3,730.00

### Transfers

Date	New Owner	Doc ID	Book/Page	Sale Price
4/19/2016	Gilbert, Keith L	203488	156/4	\$0.00
1/31/2000	GILBERT, BARBARA A	0	136/723-25	\$0.00
	AC ADJ TO CLEAR UP OVERLAP			\$0.00

### doxpop

### Click here to access the digital deed records for Wells County

### **Transfer History**

Date	Transfer From	Instrument	Book	Page	Doc Nbr
4/19/2016	Gilbert, Barbara A	Warranty	156	4	203488

#### Valuation

Assessment Year	2023	2022	2021	2020	2019
Reason	Annual Adjustment				
As Of Date	3/15/2023	4/7/2022	3/2/2021	3/6/2020	3/15/2019
Land	\$66,500	\$52,500	\$45,200	\$44,800	\$54,600
Land Res (1)	\$O	\$0	\$0	\$0	\$0
Land Non Res (2)	\$66,500	\$52,500	\$45,200	\$44,800	\$54,600
Land Non Res (3)	\$0	\$0	\$0	\$0	\$0
Improvement	\$0	\$0	\$0	\$0	\$0
Imp Res (1)	\$0	\$0	\$0	\$0	\$0
Imp Non Res (2)	\$O	\$0	\$0	\$0	\$0
Imp Non Res (3)	\$0	\$0	\$0	\$0	\$0
Total	\$66,500	\$52,500	\$45,200	\$44,800	\$54,600
Total Res (1)	\$O	\$0	\$0	\$0	\$0
Total Non Res (2)	\$66,500	\$52,500	\$45,200	\$44,800	\$54,600
Total Non Res (3)	\$0	\$0	\$0	\$0	\$0

### Tax History

#### Any taxes paid after November 13 will show up as being paid in the next tax year.

Anything paid after November 13, is a 5% penalty. Anything paid after December 13, is a 10% (total) penalty.

	2022 Pay 2023	2021 Pay 2022	2020 Pay 2021	2019 Pay 2020	2018 Pay 2019
+ Spring Tax	\$320.83	\$288.20	\$282.53	\$337.08	\$346.44
+ Spring Penalty	\$0.00	\$28.82	\$0.00	\$0.00	\$0.00
+ Spring Annual	\$0.00	\$0.00	\$0.00	\$0.00	\$0.00
+ Fall Tax	\$320.83	\$288.20	\$282.53	\$337.08	\$346.44
+ Fall Penalty	\$0.00	\$28.82	\$0.00	\$0.00	\$0.00
+ Fall Annual	\$0.00	\$0.00	\$0.00	\$0.00	\$0.00
+ Delq NTS Tax	\$288.20	\$0.00	\$0.00	\$0.00	\$0.00
+ Delq NTS Pen	\$28.82	\$0.00	\$0.00	\$0.00	\$0.00
+ Delq TS Tax	\$288.20	\$0.00	\$0.00	\$0.00	\$0.00
+ Delq TS Pen	\$28.82	\$0.00	\$0.00	\$0.00	\$0.00
+ Other Assess	\$58.60	\$30.70	\$27.90	\$27.90	\$78.14
+ Advert Fee	\$0.00	\$0.00	\$0.00	\$0.00	\$0.00
+ Tax Sale Fee	\$0.00	\$0.00	\$0.00	\$0.00	\$0.00
+ NSF Fee	\$0.00	\$0.00	\$0.00	\$0.00	\$0.00
PTRC	\$0.00	\$0.00	\$0.00	\$0.00	\$0.00
HMST Credit	\$0.00	\$0.00	\$0.00	\$0.00	\$0.00
Circuit Breaker	\$0.00	\$0.00	\$0.00	\$0.00	\$0.00
Over 65 CB	\$0.00	\$0.00	\$0.00	\$0.00	\$0.00
= Charges	\$1,334.30	\$664.74	\$592.96	\$702.06	\$771.02
- Surplus Transfer	\$0.00	\$0.00	\$0.00	\$0.00	\$0.00
- Credits	(\$1,334.30)		(\$592.96)	(\$702.06)	(\$771.02)
= Total Due	\$0.00	\$664.74	\$0.00	\$0.00	\$0.00

### **Other Assessments**

Tax Year

-	•

Number

Rate/Acre

Tax Year	Number	Name	Acreage	Rate Code	Rate/Acre	Minimum	Amount
2022 Pay 2023	1167285	570 LITTLE RIVER	12	ADV Rate	0.3	5	0
2022 Pay 2023	1167185	548 FLAT CRK TRIB	27.9	ADV Rate	1	10	58.6
2022 Pay 2023	1167127	515 FLATCREEK	40.19	ADV Rate	1.25	12.5	0
2021 Pay 2022	1167285	570 LITTLE RIVER	12	ADV Rate	0.3	5	0
2021 Pay 2022	1167185	548 FLAT CRK TRIB	27.9	ADV Rate	1	10	30.7
2021 Pay 2022	1167127	515 FLATCREEK	40.19	ADV Rate	1.25	12.5	0
2020 Pay 2021	1167285	570 LITTLE RIVER	12	ADV Rate	0.3	5	0
2020 Pay 2021	1167185	548 FLAT CRK TRIB	27.9	ADV Rate	1	10	27.9
2020 Pay 2021	1167127	515 FLATCREEK	40.19	ADV Rate	1.25	12.5	0
2019 Pay 2020	1167285	570 LITTLE RIVER	12	ADV Rate	0.3	5	0
2019 Pay 2020	1167185	548 FLAT CRK TRIB	27.9	ADV Rate	1	10	27.9
2019 Pay 2020	1167127	515 FLATCREEK	40.19	ADV Rate	1.25	12.5	0
2018 Pay 2019	1167285	570 LITTLE RIVER	12	ADV Rate	0.3	5	0
2018 Pay 2019	1167185	548 FLAT CRK TRIB	27.9	ADV Rate	1	10	27.9
2018 Pay 2019	1167127	515 FLATCREEK	40.19	ADV Rate	1.25	12.5	50.24

### **Property Record Card**

90-03-17-300-004.000-019 (PDF)

### Form 11

To receive and view your Form 11 online please visit

enoticesonline.com

You can log in to an account you already created or create a new account to view or print

Contact Us

your Form 11 anytime for free.

Once the budgets for local units are certified, anyone interested in estimating their property tax bill may do so using the DLGF's online property tax calculator at <a href="http://www.in.gov/dlgf">www.in.gov/dlgf</a> (<u>4932.htm</u>. Individuals will need their property's assessed value, deductions, and taxing district to use the tool. The ESTIMATES provided are PROJECTIONS ONLY and SHOULD NOT be taken as a statement of true tax liability, which is determined by the county.

No data available for the following modules: Residential Dwellings, Improvements, Deductions, Photos, Sketches.

Neither Wells County Government nor any of its employees makes any representation or any warranty, neither expressed or implied, or assumes any legal liability or responsibility for the accuracy, completeness, or usefulness of any information, nor claims it as a legal information source

| <u>User Privacy Policy</u> | <u>GDPR Privacy Notice</u> Last Data Upload: 11/13/2023, 11:28:59 PM Developed by

Late Payment Penalty:           after May 11, 2020, if 1	TAX YEAR 2019 Payable 2020	UNTY / DUPLICATE) NUMBER 1602902	UNTY: 90 - Wells CEL NUMBER 0-03-17-300-003.000-019
delinquent amount; 10% previous delinquency or is made after June 10	E.S.W.	AL DESCRIPTION 7-28-11 27.59A PT	NG UNIT NAME Union
	TOTAL AMOUNT DUI by May 11, 2020		
824-6512	Phone: (260)82		
t: www.wellscounty.org	Pay online at:	AUTOALL FOR AADC 467	13271*50**G50**1.21**1/8***** GILBERT, KEITH L
ent and Make Check Payabl	Remit Payme		1327 LAKELAND CV FORT WAYNE IN 46825-357
	Wells County	البار البالبال إيرا بالبار إي	անությունը հերթերությունը։
1 0 1 004			
	102 W Market, Bluffton IN 46		UNTY: 90 - Wells
46714 STALLMENT REMITTANC Late Payment Penalty:	Bluffton IN 40	UNTY / DUPLICATE) NUMBER	CEL NUMBER 0-03-17-300-003.000-019
46714	Bluffton IN 40	UNTY / DUPLICATE) NUMBER 1602902 TAL DESCRIPTION	CEL NUMBER
46714 STALLMENT REMITTANC Late Payment Penalty: after November 10, 2020, i delinquent amount; 10% previous delinquency or if made after December 1 UE	Bluffton IN 40 FALL INST TAX YEAR 2019 Payable 2020	UNTY / DUPLICATE) NUMBER 1602902 TAL DESCRIPTION	EEL NUMBER 0-03-17-300-003.000-019 NG UNIT NAME
46714 STALLMENT REMITTANC Late Payment Penalty: after November 10, 2020, i delinquent amount; 10% previous delinquency or if made after December 1 UE 20: \$18 1824-6512	Bluffton IN 40 FALL INST TAX YEAR 2019 Payable 2020 E.S.W. TOTAL AMOUNT DUI by November 10, 2020 Phone: (260)82	UNTY / DUPLICATE) NUMBER 1602902 TAL DESCRIPTION	EEL NUMBER 0-03-17-300-003.000-019 NG UNIT NAME
46714 STALLMENT REMITTANC Late Payment Penalty: after November 10, 2020, i delinquent amount; 10% previous delinquency or if made after December 1 UE 20: \$18	Bluffton IN 40 FALL INST TAX YEAR 2019 Payable 2020 E.S.W. TOTAL AMOUNT DUI by November 10, 2020 Phone: (260)82	UNTY / DUPLICATE) NUMBER 1602902 TAL DESCRIPTION	EEL NUMBER 0-03-17-300-003.000-019 NG UNIT NAME

### COUNTY: 90 - Wells

### TAXPAYER'S COPY - KEEP FOR YOUR RECORDS

COUNTY: 90 - Wells		IAXPAYE	к'S СОРУ - КЕЕР ГОК	YOUR RECORDS
PARCEL NUMBER 90-03-17-300-003.000-019 TAXING UNIT NAME	LEGAL DESCRIPTION	TAX YEAR 2019 Payable 2020	SPRING - May	,
Union	17-28-11 27.59A P	T E.S.W.	FALL - Novem	iber 10, 2020
PROPERTY ADDRESS 900	) N	DATE OF STATEMENT: TOTAL CHARGES	03/23/2020 SPRING TOTAL	FALL TOTAL
PROPERTY TYPE Real ACRES 27.5900	TOWNSHIP Union BILL CODE	Tax Other Assessment(OA) Delinquent Tax Delinquent Penalty	\$189.52 \$10.00 \$0.00 \$0.00	\$189.52 \$0.00 \$0.00 \$0.00
LIT 1% Rate LIT Res Rate 24.464100 10.463700		Delinquent OA Tax Delinquent OA Penalty	\$0.00 \$0.00 \$0.00	\$0.00 \$0.00 \$0.00
GILBERT, KEITH L 1327 LAKELAND CV FORT WAYNE IN 46825-3	573	Fees Tax Adjustments OA Adjustments Payment Made	\$0.00 \$0.00 \$0.00 (\$0.00)	\$0.00 \$0.00 \$0.00 (\$0.00)
		<b>Total Amount Due</b>	\$199.52	\$189.52



### **PAYMENT OPTIONS:**

Pay in person: Bring property tax bill to the Treasurer's office - Hours 8 AM to 4:30 PM Monday-Friday.

Pay by mail: Send property tax bill with your payment to Wells County Treasurer, 102 W. Market St., Suite 204, Bluffton, IN 46714. If a receipt is requested, enclose a self-addressed, stamped envelope.

Pay at the following local banks: First Bank of Berne, Ossian State Bank, First Merchants Bank or 1<sup>st</sup> Source Bank.

Pay Online: Visit www.wellscounty.org for electronic billing. Fees will apply.

Pay by Phone: Call toll-free 1-(877) 690-3729 and use Jurisdiction Code: 2438

**IMPORTANT NOTICE:** If your property tax is not escrowed or you paid off your mortgage, pay from this bill!

### WHO DO I CONTACT WITH OUESTIONS

Tax Payments	Treasurer	(260) 824-6512
Exemptions & Rates, Address Changes	Auditor	(260) 824-6470
Assessments	Assessor	(260) 824-6476

Payment is considered on time when postmarked on or before the installment due date by the U.S. Post Office. Failure to receive a tax statement does not relieve taxpayer of the responsibility for payments and penalties when delinquent.

**NOTICE:** This tax bill is the only notice you will receive for payment of both installments for your 2019 pay 2020 taxes.

FOR YOUR RECORDS FIRST INSTALLMENT Check Date Amount Number Sent SECOND INSTALLMENT Check Date Amount Number Sent

	SPECIAI	L MESSAG	E TO PRO	PERTY OW	<b>NER</b>	
Property taxes are cons	stitutionally capped	at 1% of property	values for homeste	ads (owner-occupie	ed), 2% for other 1	residential p
and farmland, and 3%			-	-		
www.budgetnotices.in.g			•		d online at <u>www.in</u>	.gov/dlgf/85
			PROPERTY INF			
<u>Taxpayer Na</u> Gilbert, Keitl	ame h I	Address 900 N	Date of Noti 03/23/2020		<u>Number</u> 0-003.000-019	Taxing Dist
1327 Lakeland	Cove	Markle IN 46770	03/23/2020	90-03-17-30	0-003.000-019	019 Unio
Fort Wayne IN	46825		Duplicate Nu	<u>imber Tax I</u>	D Number	
Legal Descripti	ion Bille	ed Mortgage Company	1602902	2 009-	06196-00	Property T
17-28-11 27.59A .W.	PT E.S	a wongage company				Real
Spring installme	nt due on or befo	ore May 11, 202				nber 10, 20
		TABLE 1: SUN	AMARY OF YOU	R TAXES		
ASSESSED VALUE AND TA					2018 Pay 2019	2019 Pay
1a. Gross assessed           1b. Gross assessed		1 1 2	d farmland		\$0	\$0
1c. Gross assessed					\$31,700	\$30,70
2. Equals total gross			personal property		\$0 \$31,700	\$0 \$30,7
2a. Minus deduction					\$31,700	\$30,7
3. Equals subtotal of	· · · · · · · · · · · · · · · · · · ·	/			\$31,700	\$30,7
3a. Multiplied by yo	our local tax rate				1.2285	1.234
4. Equals gross tax li		3 below)			\$389.44	\$379.
4a. Minus local pro					(\$0.00)	(\$0.0
4b. Minus savings of			nd footnotes below	v)	(\$0.00)	(\$0.0
4c. Minus savings d 5. Total property tax			n total amount du	a)	(\$0.00) <b>\$389.44</b>	(\$0.0
5. Total property tax		ttance coupon io	r total amount uu	el		
	1	Please see Table 4 for a s			\$307.44	\$379.
			summary of other charge	s to this property.	\$307 <b>.44</b>	5379.
Property tax cap (1%,	ТА	BLE 2: PROPER	summary of other charge RTY TAX CAP IN	s to this property. FORMATION		
Property tax cap (1%, Upward adjustment du	TA 2%, or 3% depend	BLE 2: PROPER	summary of other charge RTY TAX CAP IN ation of property ty	s to this property. FORMATION pes) <sup>1</sup>	\$634.00 \$34.90	\$614.0
Upward adjustment du Maximum tax that m	TA 2%, or 3% depend ue to voter-approve nay be imposed un	BLE 2: PROPER ing upon combina d projects and cha der cap	summary of other charge RTY TAX CAP IN tion of property ty arges (e.g., reference	s to this property. FORMATION pes) <sup>1</sup> lum) <sup>2</sup>	\$634.00 \$34.90 <b>\$668.90</b>	\$614.0 \$33.4 <b>\$647.</b> 4
Upward adjustment du Maximum tax that m	TA 2%, or 3% depend ue to voter-approve	BLE 2: PROPER ing upon combina d projects and cha der cap	summary of other charge RTY TAX CAP IN tion of property ty arges (e.g., reference	s to this property. FORMATION pes) <sup>1</sup> lum) <sup>2</sup>	\$634.00 \$34.90 <b>\$668.90</b> JE TO THIS PRO	\$614.( \$33.4 <b>\$647.4</b> <b>DPERTY</b>
Upward adjustment du Maximum tax that m TABLE 3: G	TA 2%, or 3% depend ue to voter-approve nay be imposed un ROSS PROPERT	BLE 2: PROPER ing upon combina d projects and cha der cap Y TAX DISTRIE	summary of other charge RTY TAX CAP IN tion of property ty arges (e.g., reference	s to this property. FORMATION pes) <sup>1</sup> tum) <sup>2</sup> ITS APPLICABI	\$634.00 \$34.90 <b>\$668.90</b>	PERCE
Upward adjustment du Maximum tax that m TABLE 3: G TAXING AUTHORITY	TA 2%, or 3% depend ue to voter-approve nay be imposed un	BLE 2: PROPER ing upon combina d projects and cha der cap	summary of other charge RTY TAX CAP IN tion of property ty arges (e.g., reference BUTION AMOUN	s to this property. FORMATION pes) <sup>1</sup> lum) <sup>2</sup>	\$634.00 \$34.90 \$668.90 E TO THIS PR( TAX DIFFERENCE	\$614.( \$33.4 \$647.4 OPERTY PERCE DIFFERE
Upward adjustment du Maximum tax that m TABLE 3: G TAXING AUTHORITY COUNTY	TA 2%, or 3% depend ue to voter-approve nay be imposed un ROSS PROPERT TAX RATE 2019	BLE 2: PROPER ing upon combina d projects and cha der cap Y TAX DISTRIE TAX RATE 2020	summary of other charge <b>RTY TAX CAP IN</b> tion of property ty arges (e.g., reference <b>BUTION AMOUN</b> TAX AMOUNT 2019	s to this property. FORMATION pes) <sup>1</sup> lum) <sup>2</sup> ITS APPLICABI TAX AMOUNT 2020	\$634.00 \$34.90 <b>\$668.90</b> JE TO THIS PR( TAX DIFFERENCE 2019 - 2020	\$614.( \$33.4 \$647 <b>DPERTY</b> PERCE DIFFERE (4.37)
Upward adjustment du Maximum tax that m TABLE 3: G TAXING AUTHORITY COUNTY LIBRARY SCHOOL	TA 2%, or 3% depend ue to voter-approve hay be imposed un ROSS PROPERT TAX RATE 2019 0.2498	BLE 2: PROPER ing upon combina d projects and cha der cap Y TAX DISTRIE TAX RATE 2020 0.2467 0.0754 0.8462	summary of other charge <b>RTY TAX CAP IN</b> ttion of property ty arges (e.g., reference <b>BUTION AMOUN</b> TAX AMOUNT 2019 \$79.19 \$24.88 \$273.86	s to this property. FORMATION pes) <sup>1</sup> tum) <sup>2</sup> TTS APPLICABI TAX AMOUNT 2020 \$75.73 \$23.15 \$259.78	\$634.00 \$34.90 <b>\$668.90</b> <b>JE TO THIS PR(</b> <b>TAX DIFFERENCE</b> <b>2019 - 2020</b> (\$3.46) (\$1.73) (\$14.08)	\$614.( \$33.4 \$647 <b>DPERTY</b> <b>PERCE</b> DIFFERI (4.37' (6.95' (5.14'
Upward adjustment du Maximum tax that m TABLE 3: G TAXING AUTHORITY COUNTY LIBRARY SCHOOL SOLID WASTE	TA           2%, or 3% depend           ue to voter-approve           hay be imposed un           ROSS PROPERT           TAX RATE 2019           0.2498           0.0785           0.8639           0.0075	BLE 2: PROPER ing upon combina d projects and cha der cap Y TAX DISTRIE TAX RATE 2020 0.2467 0.0754 0.8462 0.0075	summary of other charge <b>RTY TAX CAP IN</b> ttion of property ty arges (e.g., reference <b>BUTION AMOUN</b> TAX AMOUNT 2019 \$79.19 \$24.88 \$273.86 \$2.38	s to this property. FORMATION pes) <sup>1</sup> tum) <sup>2</sup> TAX AMOUNT 2020 \$75.73 \$23.15 \$259.78 \$2.30	\$634.00 \$34.90 <b>\$668.90</b> <b>JE TO THIS PRO</b> <b>TAX DIFFERENCE</b> 2019 - 2020 (\$3.46) (\$1.73) (\$14.08) (\$0.08)	\$614. \$33.4 \$647. <b>DPERTY</b> <b>PERCY</b> <b>DIFFER</b> (4.37' (6.95' (5.14' (3.36)
Upward adjustment du Maximum tax that m TABLE 3: G TAXING AUTHORITY COUNTY LIBRARY SCHOOL	TA 2%, or 3% depend ue to voter-approve nay be imposed un ROSS PROPERT TAX RATE 2019 0.2498 0.0785 0.8639	BLE 2: PROPER ing upon combina d projects and cha der cap Y TAX DISTRIE TAX RATE 2020 0.2467 0.0754 0.8462	summary of other charge <b>RTY TAX CAP IN</b> ttion of property ty arges (e.g., reference <b>BUTION AMOUN</b> TAX AMOUNT 2019 \$79.19 \$24.88 \$273.86	s to this property. FORMATION pes) <sup>1</sup> tum) <sup>2</sup> TTS APPLICABI TAX AMOUNT 2020 \$75.73 \$23.15 \$259.78	\$634.00 \$34.90 <b>\$668.90</b> <b>JE TO THIS PR(</b> <b>TAX DIFFERENCE</b> <b>2019 - 2020</b> (\$3.46) (\$1.73) (\$14.08)	\$614. \$33.4 \$647. <b>DPERTY</b> <b>PERCY</b> <b>DIFFER</b> (4.37' (6.95' (5.14' (3.36)
Upward adjustment du Maximum tax that m TABLE 3: G TAXING AUTHORITY COUNTY LIBRARY SCHOOL SOLID WASTE	TA           2%, or 3% depend           ue to voter-approve           hay be imposed un           ROSS PROPERT           TAX RATE 2019           0.2498           0.0785           0.8639           0.0075	BLE 2: PROPER ing upon combina d projects and cha der cap Y TAX DISTRIE TAX RATE 2020 0.2467 0.0754 0.8462 0.0075	summary of other charge <b>RTY TAX CAP IN</b> ttion of property ty arges (e.g., reference <b>BUTION AMOUN</b> TAX AMOUNT 2019 \$79.19 \$24.88 \$273.86 \$2.38	s to this property. FORMATION pes) <sup>1</sup> tum) <sup>2</sup> TAX AMOUNT 2020 \$75.73 \$23.15 \$259.78 \$2.30	\$634.00 \$34.90 <b>\$668.90</b> <b>JE TO THIS PRO</b> <b>TAX DIFFERENCE</b> 2019 - 2020 (\$3.46) (\$1.73) (\$14.08) (\$0.08)	\$614.0 \$33.4 \$647.4 <b>DPERTY</b> PERCE DIFFERF (4.379 (6.959 (5.149) (5.149) (3.369)
Upward adjustment du Maximum tax that m TABLE 3: G TAXING AUTHORITY COUNTY LIBRARY SCHOOL SOLID WASTE	TA           2%, or 3% depend           ue to voter-approve           hay be imposed un           ROSS PROPERT           TAX RATE 2019           0.2498           0.0785           0.8639           0.0075	BLE 2: PROPER ing upon combina d projects and cha der cap Y TAX DISTRIE TAX RATE 2020 0.2467 0.0754 0.8462 0.0075	summary of other charge <b>RTY TAX CAP IN</b> ttion of property ty arges (e.g., reference <b>BUTION AMOUN</b> TAX AMOUNT 2019 \$79.19 \$24.88 \$273.86 \$2.38	s to this property. FORMATION pes) <sup>1</sup> tum) <sup>2</sup> TAX AMOUNT 2020 \$75.73 \$23.15 \$259.78 \$2.30 \$18.08 \$379.04	\$634.00 \$34.90 <b>\$668.90</b> <b>JE TO THIS PRO</b> <b>TAX DIFFERENCE</b> 2019 - 2020 (\$3.46) (\$1.73) (\$14.08) (\$0.08) \$8.95	\$614.0 \$33.4 \$647.4 PERCE DIFFERE (4.379 (6.959 (5.149 (3.369 98.03
Upward adjustment du Maximum tax that m TABLE 3: G TAXING AUTHORITY COUNTY LIBRARY SCHOOL SOLID WASTE TOWNSHIP TOWNSHIP TOTAL TABLE 4: OTH	TA           2%, or 3% depend           ue to voter-approve           nay be imposed un           ROSS PROPERT           TAX RATE 2019           0.2498           0.0785           0.8639           0.0075           0.0288           1.2285           HER CHARGES / ADJUS	BLE 2: PROPER ing upon combina d projects and cha der cap Y TAX DISTRIE TAX RATE 2020 0.2467 0.0754 0.8462 0.0075 0.0589 1.2347 TMENTS TO THIS PR	Summary of other charge RTY TAX CAP IN tion of property ty arges (e.g., reference SUTION AMOUNT TAX AMOUNT 2019 \$79.19 \$24.88 \$273.86 \$2.38 \$9.13 \$9.13 \$9.13 \$389.44 OPERTY	s to this property. FORMATION pes) <sup>1</sup> tum) <sup>2</sup> TAX AMOUNT 2020 \$75.73 \$23.15 \$259.78 \$2.30 \$18.08 \$379.04 TABLE 5: DEDUCT	\$634.00 \$34.90 <b>\$668.90</b> <b>E TO THIS PRO</b> <b>TAX DIFFERENCE</b> 2019 - 2020 (\$3.46) (\$1.73) (\$14.08) (\$0.08) \$8.95	\$614.( \$33.4 \$647.4 PERCY PERCE DIFFERE (4.379 (6.959 (5.149 (3.369 98.03 98.03
Upward adjustment du Maximum tax that m TABLE 3: G TAXING AUTHORITY COUNTY LIBRARY SCHOOL SOLID WASTE TOWNSHIP TOWNSHIP TOTAL TABLE 4: OTH LEVYING AUTHORITY	TA           2%, or 3% depend           ue to voter-approve           nay be imposed un           ROSS PROPERT           TAX RATE 2019           0.2498           0.0785           0.8639           0.0075           0.0288           1.2285           HER CHARGES / ADJUS           2019	BLE 2: PROPER ing upon combina d projects and cha der cap Y TAX DISTRIE TAX RATE 2020 0.2467 0.0754 0.8462 0.0075 0.0589 1.2347 TMENTS TO THIS PR 2020	Summary of other charge RTY TAX CAP IN tion of property ty arges (e.g., reference SUTION AMOUNT TAX AMOUNT 2019 \$79.19 \$24.88 \$273.86 \$2.38 \$9.13 \$9.13 \$389.44 OPERTY <u>% Change</u>	s to this property. FORMATION pes) <sup>1</sup> tum) <sup>2</sup> TAX AMOUNT 2020 \$75.73 \$23.15 \$259.78 \$2.30 \$18.08 \$379.04	\$634.00 \$34.90 <b>\$668.90</b> <b>E TO THIS PRO</b> <b>TAX DIFFERENCE</b> 2019 - 2020 (\$3.46) (\$1.73) (\$14.08) (\$0.08) \$8.95	\$614.( \$33.4 \$647.4 PERCY PERCE DIFFERE (4.379 (6.959 (5.149 (3.369 98.03 98.03
Upward adjustment du Maximum tax that m TABLE 3: G TAXING AUTHORITY COUNTY LIBRARY SCHOOL SOLID WASTE TOWNSHIP TOTAL TABLE 4: OTI LEVYING AUTHORITY 515 FLATCREEK	TA         2%, or 3% depend         ue to voter-approve         nay be imposed un         ROSS PROPERT         TAX RATE 2019         0.2498         0.0785         0.8639         0.0075         0.00288         1.2285         HER CHARGES / ADJUS         2019         \$34.48	BLE 2: PROPER ing upon combina d projects and cha der cap Y TAX DISTRIE TAX RATE 2020 0.2467 0.0754 0.8462 0.0075 0.0589 1.2347 TMENTS TO THIS PR 2020 \$0.00	Aummary of other charge RTY TAX CAP IN tion of property ty arges (e.g., reference BUTION AMOUN TAX AMOUNT 2019 \$79.19 \$24.88 \$273.86 \$2.38 \$9.13 \$9.13 \$389.44 OPERTY <u>% Change</u> (100.0)%	s to this property. FORMATION pes) <sup>1</sup> tum) <sup>2</sup> TAX AMOUNT 2020 \$75.73 \$23.15 \$259.78 \$2.30 \$18.08 \$379.04 TABLE 5: DEDUCT	\$634.00 \$34.90 <b>\$668.90</b> <b>E TO THIS PRO</b> <b>TAX DIFFERENCE</b> 2019 - 2020 (\$3.46) (\$1.73) (\$14.08) (\$0.08) \$8.95	\$614.( \$33.4 \$647 OPERTY PERCE DIFFERF (4.37) (6.95) (5.14) (3.36) 98.03
Upward adjustment du Maximum tax that m TABLE 3: G TAXING AUTHORITY COUNTY LIBRARY SCHOOL SOLID WASTE TOWNSHIP TOTAL TABLE 4: OTI LEVYING AUTHORITY 515 FLATCREEK 548 FLAT CRK TRIB	TA           2%, or 3% depend           ue to voter-approve           nay be imposed un           ROSS PROPERT           TAX RATE 2019           0.2498           0.0785           0.8639           0.0075           0.0288           1.2285           HER CHARGES / ADJUS           2019           \$34.48           \$10.00	BLE 2: PROPER ing upon combina d projects and cha der cap Y TAX DISTRIE TAX RATE 2020 0.2467 0.0754 0.8462 0.0075 0.0589 1.2347 TMENTS TO THIS PR 2020 \$0.00 \$10.00	Summary of other charge RTY TAX CAP IN tion of property ty arges (e.g., reference SUTION AMOUNT TAX AMOUNT 2019 \$79.19 \$24.88 \$273.86 \$2.38 \$9.13 \$9.13 \$389.44 OPERTY <u>% Change</u>	s to this property. FORMATION pes) <sup>1</sup> tum) <sup>2</sup> TAX AMOUNT 2020 \$75.73 \$23.15 \$259.78 \$2.30 \$18.08 \$379.04 TABLE 5: DEDUCT	\$634.00 \$34.90 <b>\$668.90</b> <b>E TO THIS PRO</b> <b>TAX DIFFERENCE</b> 2019 - 2020 (\$3.46) (\$1.73) (\$14.08) (\$0.08) \$8.95	\$614.0 \$33.4 \$647.4 <b>DIFFERT</b> (4.37' (6.95' (5.14' (3.36' 98.03 98.03
Maximum tax that m TABLE 3: G TAXING AUTHORITY COUNTY LIBRARY SCHOOL SOLID WASTE TOWNSHIP TOWNSHIP TOTAL TABLE 4: OTI LEVYING AUTHORITY 515 FLATCREEK	TA         2%, or 3% depend         ue to voter-approve         nay be imposed un         ROSS PROPERT         TAX RATE 2019         0.2498         0.0785         0.8639         0.0075         0.00288         1.2285         HER CHARGES / ADJUS         2019         \$34.48	BLE 2: PROPER ing upon combina d projects and cha der cap Y TAX DISTRIE TAX RATE 2020 0.2467 0.0754 0.8462 0.0075 0.0589 1.2347 TMENTS TO THIS PR 2020 \$0.00	Aummary of other charge RTY TAX CAP IN tion of property ty arges (e.g., reference BUTION AMOUN TAX AMOUNT 2019 \$79.19 \$24.88 \$273.86 \$2.38 \$9.13 \$9.13 \$389.44 OPERTY <u>% Change</u> (100.0)%	s to this property. FORMATION pes) <sup>1</sup> tum) <sup>2</sup> TAX AMOUNT 2020 \$75.73 \$23.15 \$259.78 \$2.30 \$18.08 \$379.04 TABLE 5: DEDUCT	\$634.00 \$34.90 <b>\$668.90</b> <b>E TO THIS PRO</b> <b>TAX DIFFERENCE</b> 2019 - 2020 (\$3.46) (\$1.73) (\$14.08) (\$0.08) \$8.95	\$614.( \$33.4 \$647 OPERTY PERCE DIFFERI (4.37' (6.95' (5.14' (3.36' 98.03 98.03
Upward adjustment du Maximum tax that m TABLE 3: G TAXING AUTHORITY COUNTY LIBRARY SCHOOL SOLID WASTE TOWNSHIP TOTAL TABLE 4: OTI LEVYING AUTHORITY 515 FLATCREEK 548 FLAT CRK TRIB	TA           2%, or 3% depend           ue to voter-approve           nay be imposed un           ROSS PROPERT           TAX RATE 2019           0.2498           0.0785           0.8639           0.0075           0.0288           1.2285           HER CHARGES / ADJUS           2019           \$34.48           \$10.00	BLE 2: PROPER ing upon combina d projects and cha der cap Y TAX DISTRIE TAX RATE 2020 0.2467 0.0754 0.8462 0.0075 0.0589 1.2347 TMENTS TO THIS PR 2020 \$0.00 \$10.00	Aummary of other charge RTY TAX CAP IN tion of property ty arges (e.g., reference BUTION AMOUN TAX AMOUNT 2019 \$79.19 \$24.88 \$273.86 \$2.38 \$9.13 \$9.13 \$389.44 OPERTY <u>% Change</u> (100.0)%	s to this property. FORMATION pes) <sup>1</sup> tum) <sup>2</sup> TAX AMOUNT 2020 \$75.73 \$23.15 \$259.78 \$2.30 \$18.08 \$379.04 TABLE 5: DEDUCT	\$634.00 \$34.90 <b>\$668.90</b> <b>E TO THIS PRO</b> <b>TAX DIFFERENCE</b> 2019 - 2020 (\$3.46) (\$1.73) (\$14.08) (\$0.08) \$8.95	\$614.( \$33.4 \$647.4 PERCY PERCE DIFFERE (4.379 (6.959 (5.149 (3.369 98.03 98.03
Upward adjustment du Maximum tax that m TABLE 3: G TAXING AUTHORITY COUNTY LIBRARY SCHOOL SOLID WASTE TOWNSHIP TOTAL TABLE 4: OTI LEVYING AUTHORITY 515 FLATCREEK 548 FLAT CRK TRIB	TA           2%, or 3% depend           ue to voter-approve           nay be imposed un           ROSS PROPERT           TAX RATE 2019           0.2498           0.0785           0.8639           0.0075           0.0288           1.2285           HER CHARGES / ADJUS           2019           \$34.48           \$10.00	BLE 2: PROPER ing upon combina d projects and cha der cap Y TAX DISTRIE TAX RATE 2020 0.2467 0.0754 0.8462 0.0075 0.0589 1.2347 TMENTS TO THIS PR 2020 \$0.00 \$10.00	Aummary of other charge RTY TAX CAP IN tion of property ty arges (e.g., reference BUTION AMOUN TAX AMOUNT 2019 \$79.19 \$24.88 \$273.86 \$2.38 \$9.13 \$9.13 \$389.44 OPERTY <u>% Change</u> (100.0)%	s to this property. FORMATION pes) <sup>1</sup> tum) <sup>2</sup> TAX AMOUNT 2020 \$75.73 \$23.15 \$259.78 \$2.30 \$18.08 \$379.04 TABLE 5: DEDUCT	\$634.00 \$34.90 <b>\$668.90</b> <b>E TO THIS PRO</b> <b>TAX DIFFERENCE</b> 2019 - 2020 (\$3.46) (\$1.73) (\$14.08) (\$0.08) \$8.95	\$614.0 \$33.4 \$647.4 PERCE DIFFERE (4.379 (6.959 (5.149 (3.369 98.03

2. Charges not subject to the property tax caps include property tax levies approved by voters through a referendum. When added to the base property tax cap amount for your property, this creates the effective tax cap. For more information, see the back of this document. Information regarding the referendums proposed during the most recent elections can be located online at <a href="http://www.in.gov/dlgf/8789.htm">www.in.gov/dlgf/8789.htm</a>.

3. If any circumstances have changed that would make you ineligible for a deduction that you have been granted per Table 5 of this tax bill, you must notify the county auditor. If such a change in circumstances has occurred and you have not notified the county auditor, the deduction will be disallowed and you may be liable for taxes and penalties on the amount deducted.

STATE FORM 53569 (R18 / 1-20) APPROVED BY STATE BOARD OF ACCOUNTS, 2020

TREASURER FORM TS-1A PRESCRIBED BY THE DEPARTMENT OF LOCAL GOVERNMENT FINANCE, IC 6-1.1-22-8.1

#### NOTICE OF PROPERTY TAX ASSESSMENTS

Name and Address of Taxpayer - The owner and mailing address of the owner of record as of the date of this notice. Date of Notice / Due Date - Date that the property tax bill was mailed and the date by which payment must be made in order to avoid late charges. Property Number (State / Local) - State mandated property number of the taxable real estate and the local parcel number, if applicable. Taxing District - The number assigned by the Department of Local Government Finance to the taxing district in which this property is located.

#### TABLE 1: SUMMARY OF YOUR TAXES

Tax Summary - The amounts involved with calculating your real estate property taxes. Taxes 2018 Pay 2019 - The summary of calculations based on tax rates for taxes payable last year. Taxes 2019 Pay 2020 - The summary of calculations based on this year's tax rates.

Tax Relief Credits - Credits are determined annually and are used to reduce property tax liabilities applicable to properties in this table.

- Local Property Tax Credits Relief credit generated by the local income tax, which can be used to reduce property tax bills.
- Over 65 Circuit Breaker Credit Credit for a calendar year if homestead qualifies and age, adjusted gross income, homestead assessed value, and other eligibility requirements are met. The credit caps the increase of the homestead property tax liability of credit recipient at two percent (2%).

#### **TABLE 2: PROPERTY TAX CAP INFORMATION**

Property Tax Cap - Property may not be taxed above caps prescribed by law, unless voters approve additional taxes. Those caps are 1% for homesteads, 2% for other residential property and farm land, and 3% for all other classes of property. When voters approve additional spending in a referendum, an adjustment to the cap is made to reflect the additional expense. This excess revenue is calculated as a separate value and added to the cap figure. This new value is considered your effective property tax cap or the maximum that may be imposed under the cap. Taxpayers should note that the circuit breaker cap amount is the combined cap amount for all classes of property applicable to a parcel.

### TABLE 3: GROSS PROPERTY TAX DISTRIBUTION AMOUNTS APPLICABLE TO THIS PROPERTY

Taxing Authority - The name of the unit levying the taxes.

Tax Rate 2019 - The tax rate per \$100 of assessed value for this property allocated to each taxing authority for 2019.

Tax Rate 2020 - The tax rate per \$100 of assessed value for this property allocated to each taxing authority for the current year.

Tax Amount 2019 - The amount of taxes for this property allocated to each taxing authority for 2019.

Tax Amount 2020 – The amount of taxes for this property allocated to each taxing authority for the current year.

Tax Difference 2019-2020 - The difference in dollars between current taxes and prior year taxes for each taxing authority.

Percent Difference - The percent change between last year's tax amount and this year's tax amount for each taxing authority.

#### TABLE 4: OTHER CHARGES / ADJUSTMENTS TO THIS PROPERTY

Levying Authority - The type of additional charge added to your property tax bill such as sewer, ditch, or other special assessment. Amount 2019 - The total amount of other charges added to your tax bill in 2019. Amount 2020 - The total amount of other charges added to your tax bill for the current year.

### TABLE 5: DEDUCTIONS APPLICABLE TO THIS PROPERTY

Type of Deduction – No deduction is automatic. All must be applied for with the appropriate office by the applicable due date. Various restrictions apply. For more information, call the county auditor at (260) 824-6470 or email auditor@wellscounty.org. Deductions documented in this bill can include, but are not limited to, the following:

- Abatement Deduction for eligible properties where taxes have been lowered or eliminated, generally through the action of the city council or county council. (IC 6-1 1-12 1)
- Blind/Disabled Deduction for the blind or disabled. Must supply proof from a doctor or Social Security awards letter. (IC 6-1.1-12-11, 12)
- Enterprise Zone Deduction for eligible properties located within a designated enterprise zone. (IC 6-1.1-12-40)
- Geothermal Deduction for eligible properties using geothermal devices. (IC 6-1.1-12-34, 35.5)
- Homestead Standard Deduction Deduction for owner-occupied primary residence. (IC 6-1.1-12-37)
- Supplemental Standard Deduction Additional deduction for homesteads after the application of the Homestead Standard Deduction. (IC 6-1.1-12-37.5)
- Mortgage Deduction for mortgaged property for eligible persons. (IC 6-1.1-12-1, 2)
- Nonprofit Exemption for eligible properties. (IC 6-1.1-10)
- Over 65 Deduction for individuals over 65 years of age; subject to income, residency, and assessed value limits. (IC 6-1.1-12-9, 10.1)
- Veterans Deduction for disabled veterans. Must supply proof of service, honorable discharge, and disability. (IC 6-1.1-12-13, 14, 15)

Amount 2019 - The amount deducted from your bill in 2019 for each benefit. Amount 2020 - The amount deducted from your bill this year for each benefit.

#### **Homestead Credits**

Wells County provides local property tax credits for certain taxpayers pursuant to IC 6-3.6-5 and/or 6-1.1-20.4. Taxpayers receiving a local property tax credit will see the credit amount in Box 4A on the Form TS-1A.

Information on the valuation of your property and a copy of the property record card can be obtained from your assessor at (260) 824-6476 or visit http://www.wellscounty.org.

To obtain a review of an assessment, the taxpayer must file an appeal via a Form 130. If the Form 11 is mailed before May 1 of the assessment year, the filing deadline for real property is June 15 of that year. If the Form 11 is mailed after April 30 of the assessment year, the filing deadline for real property is June 15 in the year that the tax statements are mailed. For personal property assessments, the filing deadline is not later than forty-five (45) days after the date on which the county mails the notice under IC 6-1.1-3-20.

NOTE: Failure to file a timely Form 130 can be grounds for dismissal of this appeal. The assessing official who receives an appeal filed by a taxpayer must: (1) immediately forward the notice to the county board; and (2) schedule a preliminary informal meeting with the taxpayer in order to resolve the appeal.

For further instructions on filing an appeal or correction of error, contact your assessor at (260) 824-6476

Please note that the appeal requires relevant evidence of the true tax value of the property as of the assessment date (January 1, 2020, for mobile homes assessed under IC 6-1.1-7 and January 1, 2019, for real property).

ATE FORM 53569 (R18 / 1-20) PROVED BY STATE BOARD OF ACCOUNTS, OUNTY: 90 - Wells			TREASURER FORM TS-1A ENT OF LOCAL GOVERNMENT FINANCE, IC 6-1.1-22-8.1 LMENT REMITTANCE COUPON
ARCEL NUMBER 90-03-17-300-004.000-019 AXING UNIT NAME Union	(COUNTY / DUPLICATE) NUMBER 1602898 LEGAL DESCRIPTION 17-28-11 40.122 NWSW	TAX YEAR 2019 Payable 2020	Late Payment Penalty: 5% penalty after May 11, 2020, if there is no delinquent amount; 10% penalty for previous delinquency or if payment is made after June 10, 2020.
		TOTAL AMOUNT DUE by May 11, 2020:	\$ 351.03
13271*50**G50**1.21**5/8**** GILBERT, KEITH L 1327 LAKELAND CV FORT WAYNE IN 46825-35	*****AUTOALL FOR AADC 467 73	,	ww.wellscounty.org and Make Check Payable to: asurer aite 204

### **COUNTY: 90 - Wells**

### FALL INSTALLMENT REMITTANCE COUPON

PARCEL NUMBER 90-03-17-300-004.000-019 TAXING UNIT NAME Union	(COUNTY / DUPLICATE) NUMBER 1602898 LEGAL DESCRIPTION 17-28-11 40.122 NWSW	TAX YEAR 2019 Payable 2020	Late Payment Penalty: 5% penalty after November 10, 2020, if there is no delinquent amount; 10% penalty for previous delinquency or if payment is made after December 10, 2020.						





\$ 351.03

GILBERT, KEITH L 1327 LAKELAND CV FORT WAYNE IN 46825-3573 Phone: (260)824-6512 Pay online at: www.wellscounty.org

Remit Payment and Make Check Payable to: Wells County Treasurer 102 W Market, Suite 204 Bluffton IN 46714

### COUNTY · 90 - Wells

### TAXPAYER'S COPY - KEEP FOR YOUR RECORDS

\$351.03

COUNTY: 90 - Wells		IAAPAYER	'S COPY - KEEP FOR	YOUR RECORDS
PARCEL NUMBER 90-03-17-300-004.000-019 TAXING UNIT NAME Union	(COUNTY / DUPLICATE) NUMBER 1602898 LEGAL DESCRIPTION 17-28-11 40.122 NWSW	TAX YEAR 2019 Payable 2020	DUE DATES SPRING - May FALL - Novem	
PROPERTY ADDRESS		DATE OF STATEMENT:		
500	W	TOTAL CHARGES	SPRING TOTAL	FALL TOTAL
	TOWNSHIP	Tax	\$337.08	\$337.08
Real	Union	Other Assessment(OA)	\$13.95	\$13.95
ACRES 40.1920	BILL CODE	Delinquent Tax	\$0.00	\$0.00
		Delinquent Penalty	\$0.00	\$0.00
LIT 1% Rate LIT Res Rate 24.464100 10.463700		Delinquent OA Tax	\$0.00	\$0.00
24.404100 10.403700		Delinquent OA Penalty	\$0.00	\$0.00
GILBERT, KEITH L		Fees	\$0.00	\$0.00
1327 LAKELAND CV		Tax Adjustments	\$0.00	\$0.00
FORT WAYNE IN 46825-35	0/3	OA Adjustments	\$0.00	\$0.00
		Payment Made	(\$0.00)	(\$0.00)

**Total Amount Due** 



\$351.03

### **PAYMENT OPTIONS:**

Pay in person: Bring property tax bill to the Treasurer's office - Hours 8 AM to 4:30 PM Monday-Friday.

Pay by mail: Send property tax bill with your payment to Wells County Treasurer, 102 W. Market St., Suite 204, Bluffton, IN 46714. If a receipt is requested, enclose a self-addressed, stamped envelope.

Pay at the following local banks: First Bank of Berne, Ossian State Bank, First Merchants Bank or 1<sup>st</sup> Source Bank.

Pay Online: Visit www.wellscounty.org for electronic billing. Fees will apply.

Pay by Phone: Call toll-free 1-(877) 690-3729 and use Jurisdiction Code: 2438

**IMPORTANT NOTICE:** If your property tax is not escrowed or you paid off your mortgage, pay from this bill!

### WHO DO I CONTACT WITH OUESTIONS

Tax Payments	Treasurer	(260) 824-6512
Exemptions & Rates, Address Changes	Auditor	(260) 824-6470
Assessments	Assessor	(260) 824-6476

Payment is considered on time when postmarked on or before the installment due date by the U.S. Post Office. Failure to receive a tax statement does not relieve taxpayer of the responsibility for payments and penalties when delinquent.

**NOTICE:** This tax bill is the only notice you will receive for payment of both installments for your 2019 pay 2020 taxes.

FOR YOUR RECORDS FIRST INSTALLMENT Check Date Amount Number Sent SECOND INSTALLMENT Check Date Amount Number Sent

	SPECIAI	L MESSAG	E TO PRO	PERTY OW	VNER	
Property taxes are cons						residential pr
and farmland, and 3%						
www.budgetnotices.in.g						
	Т	AXPAYER AND	PROPERTY INF	ORMATION		
Taxpayer Na		Address	Date of Noti		Number	Taxing Distr
Gilbert, Keith 1327 Lakeland		500 W Markle IN 46770	03/23/2020	90-03-17-30	0-004.000-019	019 Union
Fort Wayne IN		Warkle IIV 40770	5 F			
			<u>Duplicate Nu</u> 1602898		<u>D Number</u> 06196-01	
Legal Descripti		d Mortgage Company				Property Ty
17-28-11 40.122 NW	/SW					Real
Spring installme	nt due on or befo	ore May 11, 202	0 and Fall insta	llment due on o	r before Noven	10, 202
		TABLE 1: SUM	<b>IMARY OF YOU</b>	R TAXES		
ASSESSED VALUE AND TAX					2018 Pay 2019	2019 Pay 2
1a. Gross assessed v			10 1 1		\$0	\$0
1b. Gross assessed					\$56,400	\$54,60
1c. Gross assessed v 2. Equals total gross			personal property		\$0	\$0
2. Equals total gross 2a. Minus deduction					\$56,400	\$54,60
3. Equals subtotal of					\$0 \$56,400	\$0 \$54,60
3a. Multiplied by yo		orproperty			1.2285	1.2347
4. Equals gross tax li		3 below)			\$692.88	\$674.1
4a. Minus local pro					(\$0.00)	(\$0.00
4b. Minus savings d			nd footnotes below	v)	(\$0.00)	(\$0.00
4c. Minus savings d					(\$0.00)	(\$0.00
5. Total property tax	lighility (soo romi					(+
Free Pression and		-	r total amount du		\$692.88	
p	1	Please see Table 4 for a s	ummary of other charge	s to this property.	· · · · · ·	
	TA	Please see Table 4 for a s BLE 2: PROPER	ummary of other charge RTY TAX CAP IN	s to this property. FORMATION	\$692.88	\$674.1
Property tax cap (1%,	TA 2%, or 3% depend	Please see Table 4 for a s BLE 2: PROPER ing upon combina	ummary of other charge RTY TAX CAP IN tion of property ty	s to this property. FORMATION pes) <sup>1</sup>	\$692.88 \$1,128.00	\$674.1 \$1,092.0
Property tax cap (1%, Upward adjustment du	TA 2%, or 3% dependence to voter-approve	Please see Table 4 for a s BLE 2: PROPER ing upon combina d projects and cha	ummary of other charge RTY TAX CAP IN tion of property ty	s to this property. FORMATION pes) <sup>1</sup>	\$692.88 \$1,128.00 \$62.10	\$674.10 \$1,092.0 \$59.51
Property tax cap (1%, Upward adjustment du Maximum tax that m	TA 2%, or 3% depend to voter-approve tay be imposed un	Please see Table 4 for a s BLE 2: PROPER ing upon combina d projects and cha der cap	ummary of other charge <b>RTY TAX CAP IN</b> tion of property ty trges (e.g., reference	s to this property. FORMATION pes) <sup>1</sup> lum) <sup>2</sup>	\$692.88 \$1,128.00 \$62.10 \$1,190.10	\$674.1 \$1,092.0 \$59.51 \$1,151.5
Property tax cap (1%, Upward adjustment du Maximum tax that m TABLE 3: G	TA TA 2%, or 3% depend te to voter-approve nay be imposed un ROSS PROPERT	Please see Table 4 for a s BLE 2: PROPER ing upon combina d projects and cha der cap Y TAX DISTRIE	ummary of other charge <b>RTY TAX CAP IN</b> tion of property ty urges (e.g., reference <b>BUTION AMOUN</b>	s to this property. FORMATION pes) <sup>1</sup> lum) <sup>2</sup> ITS APPLICABI	\$692.88 \$1,128.00 \$62.10 \$1,190.10 E TO THIS PRO TAX DIFFERENCE	\$674.1 \$1,092.0 \$59.51 \$1,151.5 OPERTY PERCEN
Property tax cap (1%, Upward adjustment du Maximum tax that m TABLE 3: G TAXING AUTHORITY	TA 2%, or 3% depend te to voter-approve nay be imposed un ROSS PROPERT TAX RATE 2019	Please see Table 4 for a s BLE 2: PROPER ing upon combina d projects and cha der cap Y TAX DISTRIE TAX RATE 2020	ummary of other charge <b>RTY TAX CAP IN</b> tion of property ty arges (e.g., reference <b>BUTION AMOUN</b> TAX AMOUNT 2019	s to this property. FORMATION pes) <sup>1</sup> lum) <sup>2</sup> ITS APPLICABI TAX AMOUNT 2020	\$692.88 \$1,128.00 \$62.10 \$1,190.10 E TO THIS PRO TAX DIFFERENCE 2019 - 2020	\$674.1 \$1,092.0 \$59.51 \$1,151.5 OPERTY PERCEN DIFFEREN
Property tax cap (1%, Upward adjustment du Maximum tax that m TABLE 3: G TAXING AUTHORITY COUNTY	TA 2%, or 3% depend: te to voter-approve nay be imposed un ROSS PROPERT TAX RATE 2019 0.2498	Please see Table 4 for a s BLE 2: PROPER ing upon combina d projects and cha der cap Y TAX DISTRIE TAX RATE 2020 0.2467	ummary of other charge <b>XTY TAX CAP IN</b> tion of property ty arges (e.g., reference <b>UTION AMOUN</b> TAX AMOUNT 2019 \$140.89	s to this property. FORMATION pes) <sup>1</sup> lum) <sup>2</sup> TTS APPLICABI TAX AMOUNT 2020 \$134.70	\$692.88 \$1,128.00 \$62.10 \$1,190.10 E TO THIS PRO TAX DIFFERENCE 2019 - 2020 (\$6.19)	\$674.1 \$1,092.0 \$59.51 \$1,151.5 OPERTY PERCEN DIFFEREN (4.39%
Property tax cap (1%, Upward adjustment du <b>Maximum tax that m</b> <b>TABLE 3: G</b> TAXING AUTHORITY COUNTY LIBRARY	TA 2%, or 3% depend: te to voter-approve nay be imposed un ROSS PROPERT TAX RATE 2019 0.2498 0.0785	Please see Table 4 for a s BLE 2: PROPER ing upon combina d projects and cha der cap Y TAX DISTRIE TAX RATE 2020 0.2467 0.0754	ummary of other charge <b>XTY TAX CAP IN</b> tion of property ty arges (e.g., reference <b>UTION AMOUN</b> TAX AMOUNT 2019 \$140.89 \$44.27	s to this property. FORMATION pes) <sup>1</sup> lum) <sup>2</sup> TTS APPLICABI TAX AMOUNT 2020 \$134.70 \$41.17	\$692.88 \$1,128.00 \$62.10 \$1,190.10 E TO THIS PR( TAX DIFFERENCE 2019 - 2020 (\$6.19) (\$3.10)	\$674.1 \$1,092.0 \$59.51 \$1,151.5 OPERTY PERCEN DIFFEREN (4.39% (7.00%
Property tax cap (1%, Upward adjustment du <b>Maximum tax that m</b> <b>TABLE 3: G</b> TAXING AUTHORITY COUNTY LIBRARY SCHOOL	TA           2%, or 3% depend:           1e to voter-approve           nay be imposed un           ROSS PROPERT           TAX RATE 2019           0.2498           0.0785           0.8639	Please see Table 4 for a s BLE 2: PROPER ing upon combina d projects and cha der cap Y TAX DISTRIE TAX RATE 2020 0.2467 0.0754 0.8462	ummary of other charge <b>XTY TAX CAP IN</b> tion of property ty arges (e.g., reference <b>UTION AMOUN</b> <b>TAX AMOUNT 2019</b> \$140.89 \$44.27 \$487.25	s to this property. FORMATION pes) <sup>1</sup> tum) <sup>2</sup> TAX AMOUNT 2020 \$134.70 \$41.17 \$462.03	\$692.88 \$1,128.00 \$62.10 \$1,190.10 E TO THIS PRO TAX DIFFERENCE 2019 - 2020 (\$6.19) (\$3.10) (\$25.22)	\$674.1 \$1,092.0 \$59.51 \$1,151.5 OPERTY PERCEN DIFFEREN (4.39% (7.00% (5.18%
Property tax cap (1%, Upward adjustment du <b>Maximum tax that m</b> <b>TABLE 3: G</b> TAXING AUTHORITY COUNTY LIBRARY	TA 2%, or 3% depend: te to voter-approve nay be imposed un ROSS PROPERT TAX RATE 2019 0.2498 0.0785	Please see Table 4 for a s BLE 2: PROPER ing upon combina d projects and cha der cap Y TAX DISTRIE TAX RATE 2020 0.2467 0.0754	ummary of other charge <b>XTY TAX CAP IN</b> tion of property ty arges (e.g., reference <b>UTION AMOUN</b> TAX AMOUNT 2019 \$140.89 \$44.27	s to this property. FORMATION pes) <sup>1</sup> lum) <sup>2</sup> TTS APPLICABI TAX AMOUNT 2020 \$134.70 \$41.17	\$692.88 \$1,128.00 \$62.10 \$1,190.10 E TO THIS PR( TAX DIFFERENCE 2019 - 2020 (\$6.19) (\$3.10)	\$674.1 \$1,092.0 \$59.51 \$1,151.5 OPERTY PERCEN DIFFEREN (4.39% (7.00% (5.18% (3.07%)
Property tax cap (1%, Upward adjustment du <b>Maximum tax that m</b> <b>TABLE 3: G</b> <b>TAXING AUTHORITY</b> COUNTY LIBRARY SCHOOL SOLID WASTE	TA           2%, or 3% depend:           ie to voter-approve           ay be imposed un           ROSS PROPERT           TAX RATE 2019           0.2498           0.0785           0.8639           0.0075	Please see Table 4 for a s BLE 2: PROPER ing upon combina d projects and cha der cap Y TAX DISTRIE TAX RATE 2020 0.2467 0.0754 0.8462 0.0075	ummary of other charge <b>XTY TAX CAP IN</b> tion of property ty arges (e.g., reference <b>UTION AMOUN</b> <b>TAX AMOUNT 2019</b> \$140.89 \$44.27 \$487.25 \$4.23	s to this property. FORMATION pes) <sup>1</sup> tum) <sup>2</sup> TS APPLICABI TAX AMOUNT 2020 \$134.70 \$41.17 \$462.03 \$4.10	\$692.88 \$1,128.00 \$62.10 \$1,190.10 E TO THIS PRO TAX DIFFERENCE 2019 - 2020 (\$6.19) (\$3.10) (\$25.22) (\$0.13)	\$674.1 \$1,092.0 \$59.51 \$1,151.5 OPERTY PERCEN DIFFEREN (4.39% (7.00% (5.18% (3.07%)
Property tax cap (1%, Upward adjustment du <b>Maximum tax that m</b> <b>TABLE 3: G</b> <b>TAXING AUTHORITY</b> COUNTY LIBRARY SCHOOL SOLID WASTE	TA           2%, or 3% depend:           ie to voter-approve           ay be imposed un           ROSS PROPERT           TAX RATE 2019           0.2498           0.0785           0.8639           0.0075	Please see Table 4 for a s BLE 2: PROPER ing upon combina d projects and cha der cap Y TAX DISTRIE TAX RATE 2020 0.2467 0.0754 0.8462 0.0075	ummary of other charge <b>XTY TAX CAP IN</b> tion of property ty arges (e.g., reference <b>UTION AMOUN</b> <b>TAX AMOUNT 2019</b> \$140.89 \$44.27 \$487.25 \$4.23	s to this property. FORMATION pes) <sup>1</sup> tum) <sup>2</sup> TS APPLICABI TAX AMOUNT 2020 \$134.70 \$41.17 \$462.03 \$4.10	\$692.88 \$1,128.00 \$62.10 \$1,190.10 E TO THIS PRO TAX DIFFERENCE 2019 - 2020 (\$6.19) (\$3.10) (\$25.22) (\$0.13)	\$674.1 \$1,092.0 \$59.51 \$1,151.5 OPERTY PERCEN DIFFEREN (4.39% (7.00% (5.18% (3.07%
Property tax cap (1%, Upward adjustment du <b>Maximum tax that m</b> <b>TABLE 3: G</b> <b>TAXING AUTHORITY</b> COUNTY LIBRARY SCHOOL SOLID WASTE	TA           2%, or 3% depend:           ie to voter-approve           ay be imposed un           ROSS PROPERT           TAX RATE 2019           0.2498           0.0785           0.8639           0.0075	Please see Table 4 for a s BLE 2: PROPER ing upon combina d projects and cha der cap Y TAX DISTRIE TAX RATE 2020 0.2467 0.0754 0.8462 0.0075	ummary of other charge <b>XTY TAX CAP IN</b> tion of property ty arges (e.g., reference <b>UTION AMOUN</b> <b>TAX AMOUNT 2019</b> \$140.89 \$44.27 \$487.25 \$4.23	s to this property. FORMATION pes) <sup>1</sup> tum) <sup>2</sup> TS APPLICABI TAX AMOUNT 2020 \$134.70 \$41.17 \$462.03 \$4.10	\$692.88 \$1,128.00 \$62.10 \$1,190.10 E TO THIS PRO TAX DIFFERENCE 2019 - 2020 (\$6.19) (\$3.10) (\$25.22) (\$0.13)	\$674.10 \$1,092.0 \$59.51 \$1,151.5 OPERTY PERCEN DIFFEREN (4.39% (7.00% (5.18% (3.07%)
Property tax cap (1%, Upward adjustment du <b>Maximum tax that m</b> <b>TABLE 3: G</b> <b>TAXING AUTHORITY</b> COUNTY LIBRARY SCHOOL SOLID WASTE	TA           2%, or 3% depend:           ie to voter-approve           ay be imposed un           ROSS PROPERT           TAX RATE 2019           0.2498           0.0785           0.8639           0.0075	Please see Table 4 for a s BLE 2: PROPER ing upon combina d projects and cha der cap Y TAX DISTRIE TAX RATE 2020 0.2467 0.0754 0.8462 0.0075	ummary of other charge <b>XTY TAX CAP IN</b> tion of property ty arges (e.g., reference <b>UTION AMOUN</b> <b>TAX AMOUNT 2019</b> \$140.89 \$44.27 \$487.25 \$4.23	s to this property. FORMATION pes) <sup>1</sup> tum) <sup>2</sup> TS APPLICABI TAX AMOUNT 2020 \$134.70 \$41.17 \$462.03 \$4.10	\$692.88 \$1,128.00 \$62.10 \$1,190.10 E TO THIS PRO TAX DIFFERENCE 2019 - 2020 (\$6.19) (\$3.10) (\$25.22) (\$0.13)	\$674.1 \$1,092.0 \$59.51 \$1,151.5 OPERTY PERCEN DIFFEREN (4.39% (7.00% (5.18% (3.07%)
Property tax cap (1%, Upward adjustment du <b>Maximum tax that m</b> <b>TABLE 3: G</b> <b>TAXING AUTHORITY</b> COUNTY LIBRARY SCHOOL SOLID WASTE	TA           2%, or 3% depend:           ie to voter-approve           ay be imposed un           ROSS PROPERT           TAX RATE 2019           0.2498           0.0785           0.8639           0.0075	Please see Table 4 for a s BLE 2: PROPER ing upon combina d projects and cha der cap Y TAX DISTRIE TAX RATE 2020 0.2467 0.0754 0.8462 0.0075	ummary of other charge <b>XTY TAX CAP IN</b> tion of property ty arges (e.g., reference <b>UTION AMOUN</b> <b>TAX AMOUNT 2019</b> \$140.89 \$44.27 \$487.25 \$4.23	s to this property. FORMATION pes) <sup>1</sup> tum) <sup>2</sup> TS APPLICABI TAX AMOUNT 2020 \$134.70 \$41.17 \$462.03 \$4.10	\$692.88 \$1,128.00 \$62.10 \$1,190.10 E TO THIS PRO TAX DIFFERENCE 2019 - 2020 (\$6.19) (\$3.10) (\$25.22) (\$0.13)	\$674.1 \$1,092.0 \$59.51 \$1,151.5 OPERTY PERCEN DIFFEREN (4.39% (7.00% (5.18% (3.07%)
Property tax cap (1%, Upward adjustment du <b>Maximum tax that m</b> <b>TABLE 3: G</b> <b>TAXING AUTHORITY</b> COUNTY LIBRARY SCHOOL SOLID WASTE TOWNSHIP	TA           2%, or 3% depend:           1e to voter-approve           nay be imposed un           ROSS PROPERT           TAX RATE 2019           0.2498           0.0785           0.8639           0.0075           0.0288	Please see Table 4 for a s BLE 2: PROPER ing upon combina d projects and cha der cap Y TAX DISTRIE TAX RATE 2020 0.2467 0.0754 0.8462 0.0075 0.0589	ummary of other charge <b>XTY TAX CAP IN</b> tion of property ty arges (e.g., reference <b>UTION AMOUN</b> <b>TAX AMOUNT 2019</b> \$140.89 \$44.27 \$487.25 \$4.23 \$16.24	s to this property. FORMATION pes) <sup>1</sup> tum) <sup>2</sup> TTS APPLICABI TAX AMOUNT 2020 \$134.70 \$41.17 \$462.03 \$4.10 \$32.16	\$692.88 \$1,128.00 \$62.10 \$1,190.10 E TO THIS PRO TAX DIFFERENCE 2019 - 2020 (\$6.19) (\$3.10) (\$25.22) (\$0.13) \$15.92	\$674.1 \$1,092.0 \$59.51 \$1,151.5 OPERTY PERCEN DIFFEREN (4.39% (7.00% (5.18% (3.07% 98.03%
Property tax cap (1%, Upward adjustment du Maximum tax that m TABLE 3: G TAXING AUTHORITY COUNTY LIBRARY SCHOOL SOLID WASTE TOWNSHIP TOWNSHIP	TA           2%, or 3% depend:           ie to voter-approve           ay be imposed un           ROSS PROPERT           TAX RATE 2019           0.2498           0.0785           0.8639           0.0075	Please see Table 4 for a s BLE 2: PROPER ing upon combina d projects and cha der cap Y TAX DISTRIE TAX RATE 2020 0.2467 0.0754 0.8462 0.0075 0.0589	ummary of other charge <b>XTY TAX CAP IN</b> tion of property ty arges (e.g., reference <b>UTION AMOUN</b> <b>TAX AMOUNT 2019</b> \$140.89 \$44.27 \$487.25 \$4.23 \$16.24 \$16.24 \$16.24 \$16.24 \$16.24	s to this property. FORMATION pes) <sup>1</sup> tum) <sup>2</sup> TAX AMOUNT 2020 \$134.70 \$41.17 \$462.03 \$4.10 \$32.16 \$674.16	\$692.88 \$1,128.00 \$62.10 \$1,190.10 E TO THIS PRO TAX DIFFERENCE 2019 - 2020 (\$6.19) (\$3.10) (\$25.22) (\$0.13) \$15.92 (\$18.72)	\$674.10 \$1,092.0 \$59.51 \$1,151.5 OPERTY PERCEN DIFFEREN (4.39% (7.00% (5.18% (3.07% 98.03%
Property tax cap (1%, Upward adjustment du Maximum tax that m TABLE 3: G TAXING AUTHORITY COUNTY LIBRARY SCHOOL SOLID WASTE TOWNSHIP TOWNSHIP	TA           2%, or 3% depend:           1e to voter-approve           nay be imposed un           ROSS PROPERT           TAX RATE 2019           0.2498           0.0785           0.8639           0.0075           0.0288           1.2285           HER CHARGES / ADJUS	Please see Table 4 for a s BLE 2: PROPER ing upon combina d projects and cha der cap Y TAX DISTRIE TAX RATE 2020 0.2467 0.0754 0.8462 0.0075 0.0589 1.2347 TMENTS TO THIS PR	Aummary of other charge <b>RTY TAX CAP IN</b> tion of property ty arges (e.g., reference <b>BUTION AMOUN</b> <b>TAX AMOUNT 2019</b> \$140.89 \$44.27 \$487.25 \$4.23 \$16.24 \$170	s to this property. FORMATION pes) <sup>1</sup> tum) <sup>2</sup> TAX AMOUNT 2020 \$134.70 \$41.17 \$462.03 \$4.10 \$32.16 \$674.16	\$692.88 \$1,128.00 \$62.10 \$1,190.10 E TO THIS PRO TAX DIFFERENCE 2019 - 2020 (\$6.19) (\$3.10) (\$25.22) (\$0.13) \$15.92 (\$18.72) ONS APPLICABLE T	\$674.1 \$1,092.0 \$59.51 \$1,151.5 OPERTY PERCEN DIFFEREN (4.39% (7.00% (5.18% (3.07% 98.03% 98.03% (2.70% O THIS PROPEI
Property tax cap (1%, Upward adjustment du Maximum tax that m TABLE 3: G TAXING AUTHORITY COUNTY LIBRARY SCHOOL SOLID WASTE TOWNSHIP TOWNSHIP	TA           2%, or 3% depend:           1e to voter-approve           nay be imposed un           ROSS PROPERT           TAX RATE 2019           0.2498           0.0785           0.8639           0.0075           0.0288           1.2285	Please see Table 4 for a s BLE 2: PROPER ing upon combina d projects and cha der cap Y TAX DISTRIE TAX RATE 2020 0.2467 0.0754 0.8462 0.0075 0.0589	ummary of other charge <b>XTY TAX CAP IN</b> tion of property ty arges (e.g., reference <b>UTION AMOUN</b> <b>TAX AMOUNT 2019</b> \$140.89 \$44.27 \$487.25 \$4.23 \$16.24 \$16.24 \$16.24 \$16.24 \$16.24	s to this property. FORMATION pes) <sup>1</sup> tum) <sup>2</sup> TTS APPLICABI TAX AMOUNT 2020 \$134.70 \$41.17 \$462.03 \$4.10 \$32.16 \$674.16 TABLE 5: DEDUCT	\$692.88 \$1,128.00 \$62.10 \$1,190.10 E TO THIS PRO TAX DIFFERENCE 2019 - 2020 (\$6.19) (\$3.10) (\$25.22) (\$0.13) \$15.92 (\$18.72) ONS APPLICABLE T	\$674.1 \$1,092.0 \$59.51 \$1,151.5 OPERTY PERCEN DIFFEREN (4.39% (7.00% (5.18% (3.07% 98.03% 98.03% (2.70% O THIS PROPEI
Property tax cap (1%, Upward adjustment du Maximum tax that m TABLE 3: G TAXING AUTHORITY COUNTY LIBRARY SCHOOL SOLID WASTE TOWNSHIP TOWNSHIP TOTAL TABLE 4: OTT LEVYING AUTHORITY	TA           2%, or 3% depend:           1e to voter-approve           nay be imposed un           ROSS PROPERT           TAX RATE 2019           0.2498           0.0785           0.8639           0.0075           0.0288           1.2285           HER CHARGES / ADJUS           2019	Please see Table 4 for a s <b>BLE 2: PROPER</b> ing upon combina d projects and cha <b>der cap</b> <b>Y TAX DISTRIF</b> <b>TAX RATE 2020</b> 0.2467 0.0754 0.8462 0.0075 0.0589 1.2347 TMENTS TO THIS PR <u>2020</u>	Aummary of other charge <b>RTY TAX CAP IN</b> tion of property ty arges (e.g., reference <b>UTION AMOUN</b> <b>TAX AMOUNT 2019</b> \$140.89 \$44.27 \$487.25 \$4.23 \$16.24 \$170 \$16.24 \$170 \$16.24 \$16.24 \$170 \$16.24 \$170 \$16.24 \$170	s to this property. FORMATION pes) <sup>1</sup> tum) <sup>2</sup> TTS APPLICABI TAX AMOUNT 2020 \$134.70 \$41.17 \$462.03 \$4.10 \$32.16 \$674.16 TABLE 5: DEDUCT	\$692.88 \$1,128.00 \$62.10 \$1,190.10 E TO THIS PRO TAX DIFFERENCE 2019 - 2020 (\$6.19) (\$3.10) (\$25.22) (\$0.13) \$15.92 (\$18.72) ONS APPLICABLE T	\$674.1 \$1,092.0 \$59.51 \$1,151.5 OPERTY PERCEN DIFFEREN (4.39% (7.00% (5.18% (3.07% 98.03% 98.03% (2.70% O THIS PROPEI
Property tax cap (1%, Upward adjustment du Maximum tax that m TABLE 3: G TAXING AUTHORITY COUNTY LIBRARY SCHOOL SOLID WASTE TOWNSHIP TOWNSHIP TOTAL TABLE 4: OTT LEVYING AUTHORITY 515 FLATCREEK	TA           2%, or 3% depend:           ie to voter-approve           nay be imposed un           ROSS PROPERT           TAX RATE 2019           0.2498           0.0785           0.8639           0.0075           0.0288           1.2285           HER CHARGES / ADJUS           2019           \$50.24	Please see Table 4 for a s BLE 2: PROPER ing upon combina d projects and cha der cap Y TAX DISTRIE TAX RATE 2020 0.2467 0.0754 0.8462 0.0075 0.0589 	Aummary of other charge RTY TAX CAP IN tion of property ty arges (e.g., reference BUTION AMOUNT 2019 \$140.89 \$44.27 \$487.25 \$4.23 \$16.24 \$170	s to this property. FORMATION pes) <sup>1</sup> tum) <sup>2</sup> TTS APPLICABI TAX AMOUNT 2020 \$134.70 \$41.17 \$462.03 \$4.10 \$32.16 \$674.16 TABLE 5: DEDUCT	\$692.88 \$1,128.00 \$62.10 \$1,190.10 E TO THIS PRO TAX DIFFERENCE 2019 - 2020 (\$6.19) (\$3.10) (\$25.22) (\$0.13) \$15.92 (\$18.72) ONS APPLICABLE T	\$674.10 \$1,092.0 \$59.51 \$1,151.5 OPERTY PERCEN DIFFEREN (4.39% (7.00% (5.18% (3.07% 98.03% 98.03% (2.70% O THIS PROPER
Property tax cap (1%, Upward adjustment du Maximum tax that m TABLE 3: G TAXING AUTHORITY COUNTY LIBRARY SCHOOL SOLID WASTE TOWNSHIP TOWNSHIP TOTAL TABLE 4: OTH LEVYING AUTHORITY 515 FLATCREEK 548 FLAT CRK TRIB	TA           2%, or 3% depend:           ie to voter-approve           nay be imposed un           ROSS PROPERT           TAX RATE 2019           0.2498           0.0785           0.8639           0.0075           0.00288           1           1.2285           IER CHARGES / ADJUS           2019           \$50.24           \$27.90	Please see Table 4 for a s BLE 2: PROPER ing upon combina d projects and cha der cap Y TAX DISTRIE TAX RATE 2020 0.2467 0.0754 0.8462 0.0075 0.0589 1.2347 TMENTS TO THIS PR 2020 \$0.00 \$27.90	Aummary of other charge RTY TAX CAP IN tion of property ty arges (e.g., reference BUTION AMOUNT 2019 \$140.89 \$44.27 \$487.25 \$4.23 \$16.24 \$170	s to this property. FORMATION pes) <sup>1</sup> tum) <sup>2</sup> TTS APPLICABI TAX AMOUNT 2020 \$134.70 \$41.17 \$462.03 \$4.10 \$32.16 \$674.16 TABLE 5: DEDUCT	\$692.88 \$1,128.00 \$62.10 \$1,190.10 E TO THIS PRO TAX DIFFERENCE 2019 - 2020 (\$6.19) (\$3.10) (\$25.22) (\$0.13) \$15.92 (\$18.72) ONS APPLICABLE T	\$674.10 \$1,092.0 \$59.51 \$1,151.5 OPERTY PERCEN DIFFEREN (4.39% (7.00% (5.18% (3.07% 98.03% 98.03% (2.70% O THIS PROPER
Property tax cap (1%, Upward adjustment du Maximum tax that m TABLE 3: G TAXING AUTHORITY COUNTY LIBRARY SCHOOL SOLID WASTE TOWNSHIP TOWNSHIP TOTAL TABLE 4: OTH LEVYING AUTHORITY 515 FLATCREEK 548 FLAT CRK TRIB	TA           2%, or 3% depend:           ie to voter-approve           nay be imposed un           ROSS PROPERT           TAX RATE 2019           0.2498           0.0785           0.8639           0.0075           0.00288           1           1.2285           IER CHARGES / ADJUS           2019           \$50.24           \$27.90	Please see Table 4 for a s BLE 2: PROPER ing upon combina d projects and cha der cap Y TAX DISTRIE TAX RATE 2020 0.2467 0.0754 0.8462 0.0075 0.0589 1.2347 TMENTS TO THIS PR 2020 \$0.00 \$27.90	Aummary of other charge RTY TAX CAP IN tion of property ty arges (e.g., reference BUTION AMOUNT 2019 \$140.89 \$44.27 \$487.25 \$4.23 \$16.24 \$170	s to this property. FORMATION pes) <sup>1</sup> tum) <sup>2</sup> TTS APPLICABI TAX AMOUNT 2020 \$134.70 \$41.17 \$462.03 \$4.10 \$32.16 \$674.16 TABLE 5: DEDUCT	\$692.88 \$1,128.00 \$62.10 \$1,190.10 E TO THIS PRO TAX DIFFERENCE 2019 - 2020 (\$6.19) (\$3.10) (\$25.22) (\$0.13) \$15.92 (\$18.72) ONS APPLICABLE T	\$674.10 \$1,092.0 \$59.51 \$1,151.5 OPERTY PERCEN 01FFEREN (4.39% (7.00% (5.18% (3.07% 98.03%

2. Charges not subject to the property tax caps include property tax levies approved by voters through a referendum. When added to the base property tax cap amount for your property, this creates the effective tax cap. For more information, see the back of this document. Information regarding the referendums proposed during the most recent elections can be located online at <a href="https://www.in.gov/dlgf/8789.htm">www.in.gov/dlgf/8789.htm</a>.

3. If any circumstances have changed that would make you ineligible for a deduction that you have been granted per Table 5 of this tax bill, you must notify the county auditor. If such a change in circumstances has occurred and you have not notified the county auditor, the deduction will be disallowed and you may be liable for taxes and penalties on the amount deducted.

STATE FORM 53569 (R18 / 1-20) APPROVED BY STATE BOARD OF ACCOUNTS, 2020

TREASURER FORM TS-1A PRESCRIBED BY THE DEPARTMENT OF LOCAL GOVERNMENT FINANCE, IC 6-1.1-22-8.1

#### NOTICE OF PROPERTY TAX ASSESSMENTS

Name and Address of Taxpayer - The owner and mailing address of the owner of record as of the date of this notice. Date of Notice / Due Date - Date that the property tax bill was mailed and the date by which payment must be made in order to avoid late charges. Property Number (State / Local) - State mandated property number of the taxable real estate and the local parcel number, if applicable. Taxing District - The number assigned by the Department of Local Government Finance to the taxing district in which this property is located.

### TABLE 1: SUMMARY OF YOUR TAXES

Tax Summary - The amounts involved with calculating your real estate property taxes. Taxes 2018 Pay 2019 - The summary of calculations based on tax rates for taxes payable last year. Taxes 2019 Pay 2020 - The summary of calculations based on this year's tax rates.

Tax Relief Credits - Credits are determined annually and are used to reduce property tax liabilities applicable to properties in this table.

- Local Property Tax Credits Relief credit generated by the local income tax, which can be used to reduce property tax bills.
- Over 65 Circuit Breaker Credit Credit for a calendar year if homestead qualifies and age, adjusted gross income, homestead assessed value, and other eligibility requirements are met. The credit caps the increase of the homestead property tax liability of credit recipient at two percent (2%).

#### **TABLE 2: PROPERTY TAX CAP INFORMATION**

Property Tax Cap - Property may not be taxed above caps prescribed by law, unless voters approve additional taxes. Those caps are 1% for homesteads, 2% for other residential property and farm land, and 3% for all other classes of property. When voters approve additional spending in a referendum, an adjustment to the cap is made to reflect the additional expense. This excess revenue is calculated as a separate value and added to the cap figure. This new value is considered your effective property tax cap or the maximum that may be imposed under the cap. Taxpayers should note that the circuit breaker cap amount is the combined cap amount for all classes of property applicable to a parcel.

### TABLE 3: GROSS PROPERTY TAX DISTRIBUTION AMOUNTS APPLICABLE TO THIS PROPERTY

Taxing Authority - The name of the unit levying the taxes.

Tax Rate 2019 - The tax rate per \$100 of assessed value for this property allocated to each taxing authority for 2019.

Tax Rate 2020 - The tax rate per \$100 of assessed value for this property allocated to each taxing authority for the current year.

Tax Amount 2019 - The amount of taxes for this property allocated to each taxing authority for 2019.

Tax Amount 2020 – The amount of taxes for this property allocated to each taxing authority for the current year.

Tax Difference 2019-2020 - The difference in dollars between current taxes and prior year taxes for each taxing authority.

Percent Difference - The percent change between last year's tax amount and this year's tax amount for each taxing authority.

#### TABLE 4: OTHER CHARGES / ADJUSTMENTS TO THIS PROPERTY

Levying Authority - The type of additional charge added to your property tax bill such as sewer, ditch, or other special assessment. Amount 2019 - The total amount of other charges added to your tax bill in 2019. Amount 2020 - The total amount of other charges added to your tax bill for the current year.

### TABLE 5: DEDUCTIONS APPLICABLE TO THIS PROPERTY

Type of Deduction – No deduction is automatic. All must be applied for with the appropriate office by the applicable due date. Various restrictions apply. For more information, call the county auditor at (260) 824-6470 or email auditor@wellscounty.org. Deductions documented in this bill can include, but are not limited to, the following:

- Abatement Deduction for eligible properties where taxes have been lowered or eliminated, generally through the action of the city council or county council. (IC 6-1 1-12 1)
- Blind/Disabled Deduction for the blind or disabled. Must supply proof from a doctor or Social Security awards letter. (IC 6-1.1-12-11, 12)
- Enterprise Zone Deduction for eligible properties located within a designated enterprise zone. (IC 6-1.1-12-40)
- Geothermal Deduction for eligible properties using geothermal devices. (IC 6-1.1-12-34, 35.5)
- Homestead Standard Deduction Deduction for owner-occupied primary residence. (IC 6-1.1-12-37)
- Supplemental Standard Deduction Additional deduction for homesteads after the application of the Homestead Standard Deduction. (IC 6-1.1-12-37.5)
- Mortgage Deduction for mortgaged property for eligible persons. (IC 6-1.1-12-1, 2)
- Nonprofit Exemption for eligible properties. (IC 6-1.1-10)
- Over 65 Deduction for individuals over 65 years of age; subject to income, residency, and assessed value limits. (IC 6-1.1-12-9, 10.1)
- Veterans Deduction for disabled veterans. Must supply proof of service, honorable discharge, and disability. (IC 6-1.1-12-13, 14, 15)

Amount 2019 - The amount deducted from your bill in 2019 for each benefit. Amount 2020 - The amount deducted from your bill this year for each benefit.

#### **Homestead Credits**

Wells County provides local property tax credits for certain taxpayers pursuant to IC 6-3.6-5 and/or 6-1.1-20.4. Taxpayers receiving a local property tax credit will see the credit amount in Box 4A on the Form TS-1A.

Information on the valuation of your property and a copy of the property record card can be obtained from your assessor at (260) 824-6476 or visit http://www.wellscounty.org.

To obtain a review of an assessment, the taxpayer must file an appeal via a Form 130. If the Form 11 is mailed before May 1 of the assessment year, the filing deadline for real property is June 15 of that year. If the Form 11 is mailed after April 30 of the assessment year, the filing deadline for real property is June 15 in the year that the tax statements are mailed. For personal property assessments, the filing deadline is not later than forty-five (45) days after the date on which the county mails the notice under IC 6-1.1-3-20.

NOTE: Failure to file a timely Form 130 can be grounds for dismissal of this appeal. The assessing official who receives an appeal filed by a taxpayer must: (1) immediately forward the notice to the county board; and (2) schedule a preliminary informal meeting with the taxpayer in order to resolve the appeal.

For further instructions on filing an appeal or correction of error, contact your assessor at (260) 824-6476

Please note that the appeal requires relevant evidence of the true tax value of the property as of the assessment date (January 1, 2020, for mobile homes assessed under IC 6-1.1-7 and January 1, 2019, for real property).

	_D X	33			
STATE FORM 53569 (R20 / 1-21) APPROVED BY STATE BOARD OF ACCOUNTS, 2021			PR	ESCRIBED BY THE DEPA	TREASURER FORM TS-1A RTMENT OF LOCAL GOVERNMENT FINANCE IC 6-1 1-22-8 1
COUNTY: 90 - Wells					NT REMITTANCE COUPON
PARCEL NUMBER 90-03-17-300-003.000-019 TAXING UNIT NAME Union	DUPLICATE NUMBER 1602902 17-28-11 27.59A	legal i PT E.	TAX YI 2020 Paya Description	EAR	Late Payment Penalty: 5% penalty after May 10, 2021, if there is no delinquent amount; 10% penalty for previous delinquency or if payment
			SPRING AN	<b>IOUNT DUE</b>	is made after June 9, 2021 <b>\$ 168.92</b>
12995*39**G50**1.018**1/8*********AUTOALL FOR AADC 467 GILBERT, KEITH L 1327 LAKELAND CV FORT WAYNE IN 46825-3573			by N	Pay by phone: (8	4-6512 www.wellscounty.org 877) 690-3729 Jurisdiction Code: 2348 at and Make Check Payable to: Freasurer Suite 204

Please fold on perforation BEFORE tearing FALL INSTALLMENT REMITTANCE COUPON COUNTY: 90 - Wells PARCEL NUMBER DUPLICATE NUMBER TAX YEAR Late Payment Penalty: 5% penalty after November 10, 2021, if there is 90-03-17-300-003.000-019 1602902 2020 Payable 2021 TAXING UNIT NAME LEGAL DESCRIPTION no delinquent amount; 10% penalty for previous delinquency or if payment Union 17-28-11 27.59A PT E.S.W. is made after December 10, 2021 FALL AMOUNT DUE



GILBERT, KEITH L 1327 LAKELAND CV FORT WAYNE IN 46825-3573

by November 10, 2021:

Phone: (260)824-6512 Pay online at: www.wellscounty.org Pay by phone: (877) 690-3729 Jurisdiction Code: 2348

\$ 158.92

Remit Payment and Make Check Payable to: Wells County Treasurer 102 W Market, Suite 204 Bluffton IN 46714

### Please fold on perforation BEFORE tearing TAXPAVERS' COPY – KEEP FOR YOUR RECORDS COUNTY OF Walls

COUNTY: 90 - Wells		TAXPAYERS' COPY – KEEP FOR YOUR RECORDS				
PARCEL NUMBER	DUPLICATE NUMBER	TAX YEAR	DUE DATES			
90-03-17-300-003.000-019	1602902	2020 Payable 2021	CDDING M	10 2021		
TAXING UNIT NAME		LEGAL DESCRIPTION	SPRING - May	7 10, 2021		
Union	17-28-11 27.59A	PT E.S.W.	FALL - Novem	ber 10, 2021		
DATE OF STATEMENT: 0	3/26/2021	TOTAL DUE FOR 20 PAY	21: \$327.84			
PROPERTY						
900	N	ITEMIZED CHARGES	SPRING TOTAL	FALL TOTAL		
PROPERTY TYPE	TOWNSHIP	Tax	\$158.92	\$158.92		
Real	Union	Delinquent Tax	\$0.00	\$0.00		
ACRES	LIT 1% Rate LIT Res Rate	Delinquent Penalty	\$0.00	\$0.00		
27.5900	29.635000 12.773600	Other Assessment(OA)	\$10.00	\$0.00		
		Delinquent OA Tax	\$0.00	\$0.00		
		Delinquent OA Penalty	\$0.00	\$0.00		
GILBERT, KEITH L		Fees	\$0.00	\$0.00		
1327 LAKELAND CV		Adjustments	\$0.00	\$0.00		
FORT WAYNE IN 46825-3	573	Amount Due	\$168.92	\$158.92		
		Payment Received	(\$0.00)	(\$0.00)		
		Balance Due	\$168.92	\$158.92		

### **PAYMENT OPTIONS:**

Pay in person: Bring property tax bill to the Treasurer's office - Hours 8 AM to 4:30 PM Monday-Friday.

<u>Pay by mail:</u> Send property tax bill with your payment to Wells County Treasurer, 102 W. Market St., Suite 204, Bluffton, IN 46714. If a receipt is requested, enclose a self-addressed, stamped envelope.

Pay at the following local banks: First Bank of Berne, Ossian State Bank, First Merchants Bank or 1st Source Bank.

Pay Online: Visit www.wellscounty.org for electronic billing. Fees will apply.

Pay by Phone: Call toll-free 1(877) 690-3729 and use Jurisdiction Code: 2438


**IMPORTANT NOTICE:** If your property tax is not escrowed or you paid off your mortgage, pay from this bill!

### WHO DO I CONTACT WITH QUESTIONS

Tax Payments	Treasurer	(260) 824-6512
Deductions & Rates, Address Changes	Auditor	(260) 824-6470
Assessments	Assessor	(260) 824-6476

Payment is considered on time when postmarked on or before the installment due date by the U.S. Post Office. Failure to receive a tax statement does not relieve taxpayer of the responsibility for payments and penalties when delinquent.

**NOTICE:** This tax bill is the only notice you will receive for payment of both installments for your 2020 pay 2021 taxes.



	SPECIAI	MESSAG	E TO PRO	PERTY OW	NER	
Property taxes are con						sidential pro
and farmland, and 3%			-	-		
www.budgetnotices.in.g	ov. Additional inform	mation for how to r	ead your current t	ax bill can be located	d online at <u>www.in.</u>	gov/dlgf/85
	Т	AXPAYER AND	<b>PROPERTY IN</b>	FORMATION		
Taxpayer Na		Address 900 N	Date of No		Number	Taxing Dis
Gilbert, Keith 1327 Lakeland (	Cove	Markle IN 46770	03/26/202	90-03-17-30	0-003.000-019	019 Unio
Fort Wayne IN 4	6825		Duplicate N	Jumber Tax I	D Number	
			16029		06196-00	
Legal Description 17-28-11 27.59A	on <u>Bille</u> PT E.S	ed Mortgage Company				Property
.W.	F1 E.5					Real
Spring installme	nt due on or befo	ore May 10, 202				ber 10. 2
~pring instantio			IMARY OF YO			
ASSESSED VALUE AND TAY	K SUMMARY				2019 Pay 2020	2020 Pay
1a. Gross assessed v					\$0	\$0
1b. Gross assessed v					\$30,700	\$25,2
1c. Gross assessed v			personal property		\$0	\$0
2. Equals total gross a		· · ·			\$30,700	\$25,2
2a. Minus deduction					\$0	\$0
3. Equals subtotal of		e of property			\$30,700	\$25,2
3a. Multiplied by yo					1.2347	1.261
4. Equals gross tax lia		3 below)			\$379.04	\$317.
4a. Minus local prop					(\$0.00)	(\$0.0
4b. Minus savings d			nd footnotes belo	w)	(\$0.00)	(\$0.0
4c. Minus savings d					(\$0.00)	(\$0.0
5. Total property tax					\$379.04	\$317.
		Please see Table 4 for a se BLE 2: PROPER				
Property tax cap (1%,					\$614.00	\$504.
Upward adjustment du						\$304.
Maximum tax that m			iges (e.g., ieieiei	iduiii)	\$33.46 <b>\$647.46</b>	\$20.3 \$530.
			UTION AMOU	NTS APPLICABL		
					TAX DIFFERENCE	PERCI
TAXING AUTHORITY	TAX RATE 2020	TAX RATE 2021	TAX AMOUNT 2020		2020 - 2021	DIFFER
COUNTY	0.2467	0.2400	\$75.73	\$60.48	(\$15.25)	(20.14
LIBRARY	0.0754	0.0731	\$23.15	\$18.42	(\$4.73)	(20.43
SCHOOL	0.8462	0.8851	\$259.78	\$223.04	(\$36.74)	(14.14
SOLID WASTE	0.0075	0.0073	\$2.30	\$1.84	(\$0.46)	(20.00
TOWNSHIP	0.0589	0.0558	\$18.08	\$14.06	(\$4.02)	(22.23
TOTAL	1.2347	1.2613	\$379.04	\$317.84	(\$61.20)	(16.15
TADLE 4. OTH	IER CHARGES / ADJUS	TMENTS TO THIS PR	OPERTY	TABLE 5: DEDUCT	ONS APPLICABLE TO	THIS PROP
TABLE 4: OTH LEVYING AUTHORITY	2020	2021	% Change	TYPE OF DEDUCTION	<u>2020</u>	<u>202</u>
515 FLATCREEK	\$0.00	\$0.00	<u></u>			
548 FLAT CRK TRIB	\$10.00	\$10.00	0.0%			
570 LITTLE RIVER	\$0.00	\$0.00				
TOTAL ADJUSTMENTS	\$10.00	\$10.00	0.0%			

3. If any circumstances have changed that would make you ineligible for a deduction that you have been granted per Table 5 of this tax bill, you must notify the county auditor. If such a change in circumstances has occurred and you have not notified the county auditor, the deduction will be disallowed and you may be liable for taxes and penalties on the amount deducted.

STATE FORM 53569 (R20 / 1-21) APPROVED BY STATE BOARD OF ACCOUNTS, 2021

TREASURER FORM TS-1A PRESCRIBED BY THE DEPARTMENT OF LOCAL GOVERNMENT FINANCE IC 6-1.1-22-8.1

#### NOTICE OF PROPERTY TAX ASSESSMENTS

Name and Address of Taxpayer - The owner and mailing address of the owner of record as of the date of this notice. Date of Notice / Due Date - Date that the property tax bill was mailed and the date by which payment must be made in order to avoid late charges. Property Number (State / Local) - State mandated property number of the taxable real estate and the local parcel number, if applicable. Taxing District - The number assigned by the Department of Local Government Finance to the taxing district in which this property is located.

### TABLE 1: SUMMARY OF YOUR TAXES

Tax Summary - The amounts involved with calculating your real estate property taxes. Taxes 2019 Pay 2020 - The summary of calculations based on tax rates for taxes payable last year. Taxes 2020 Pay 2021 – The summary of calculations based on this year's tax rates.

Tax Relief Credits - Credits are determined annually and are used to reduce property tax liabilities applicable to properties in this table.

Local Property Tax Credits - Relief credit generated by the local income tax, which can be used to reduce property tax bills. Over 65 Circuit Breaker Credit - Credit for a calendar year if homestead qualifies and age, adjusted gross income, homestead assessed value, and other eligibility requirements are met. The credit caps the increase of the homestead property tax liability of credit recipient at two percent (2%).

### TABLE 2: PROPERTY TAX CAP INFORMATION

Property Tax Cap - Property may not be taxed above caps prescribed by law, unless voters approve additional taxes. Those caps are 1% for homesteads, 2% for other residential property and farm land, and 3% for all other classes of property. When voters approve additional spending in a referendum, an adjustment to the cap is made to reflect the additional expense. This excess revenue is calculated as a separate value and added to the cap figure. This new value is considered your effective property tax cap or the maximum that may be imposed under the cap. Taxpayers should note that the circuit breaker cap amount is the combined cap amount for all classes of property applicable to a parcel.

#### TABLE 3: GROSS PROPERTY TAX DISTRIBUTION AMOUNTS APPLICABLE TO THIS PROPERTY

Taxing Authority - The name of the unit levying the taxes.

Tax Rate 2020 – The tax rate per \$100 of assessed value for this property allocated to each taxing authority for 2020. Tax Rate 2021 – The tax rate per \$100 of assessed value for this property allocated to each taxing authority for the current year.

Tax Amount 2020 - The amount of taxes for this property allocated to each taxing authority for 2020.

Tax Amount 2021 - The amount of taxes for this property allocated to each taxing authority for the current year.

Tax Difference 2020-2021 - The difference in dollars between current taxes and prior year taxes for each taxing authority.

Percent Difference - The percent change between last year's tax amount and this year's tax amount for each taxing authority.

### TABLE 4: OTHER CHARGES / ADJUSTMENTS TO THIS PROPERTY

Levying Authority - The type of additional charge added to your property tax bill such as sewer, ditch, or other special assessment. Amount 2020 - The total amount of other charges added to your tax bill in 2020. Amount 2021 - The total amount of other charges added to your tax bill for the current year.

#### TABLE 5: DEDUCTIONS APPLICABLE TO THIS PROPERTY

Type of Deduction - No deduction is automatic. All must be applied for with the appropriate office by the applicable due date. Various restrictions apply. For more information, call the county auditor at (260) 824-6470 or email auditor@wellscounty.org. Deductions documented in this bill can include, but are not limited to, the following:

- Abatement Deduction for eligible properties where taxes have been lowered or eliminated, generally through the action of the city council or county council. (IC 6-1.1-12.1)
- Blind/Disabled Deduction for the blind or disabled. Must supply proof from a doctor or Social Security awards letter. (IC 6-1.1-12-11, 12)
- Enterprise Zone Deduction for eligible properties located within a designated enterprise zone. (IC 6-1.1-12-40)
- Geothermal Deduction for eligible properties using geothermal devices. (IC 6-1.1-12-34, 35.5)
- Homestead Standard Deduction Deduction for owner-occupied primary residence. (IC 6-1.1-12-37)
- Supplemental Standard Deduction Additional deduction for homesteads after the application of the Homestead Standard Deduction. (IC 6-1.1-12-37.5)
- Mortgage Deduction for mortgaged property for eligible persons. (IC 6-1.1-12-1, 2)
- Nonprofit Exemption for eligible properties. (IC 6-1.1-10)
- Over 65 Deduction for individuals over 65 years of age; subject to income, residency, and assessed value limits. (IC 6-1.1-12-9, 10.1)
- Veterans Deduction for disabled veterans. Must supply proof of service, honorable discharge, and disability. (IC 6-1.1-12-13, 14, 15)
- Amount 2020 The amount deducted from your bill in 2020 for each benefit.

Amount 2021 - The amount deducted from your bill this year for each benefit.

### **Homestead Credits**

Wells County provides local property tax credits for certain taxpayers pursuant to IC 6-3.6-5 and/or 6-1.1-20.4. Taxpayers receiving a local property tax credit will see the credit amount in Box 4A on the Form TS-1A.

Information on the valuation of your property and a copy of the property record card can be obtained from your assessor at (260) 824-6476 or visit http://www.wellscountv.org.

To obtain a review of an assessment, the taxpayer must file an appeal via a Form 130. If the Form 11 is mailed before May 1 of the assessment year, the filing deadline for real property is June 15 of that year. If the Form 11 is mailed after April 30 of the assessment year, the filing deadline for real property is June 15 in the year that the tax statements are mailed. For personal property assessments, the filing deadline is not later than forty-five (45) days after the date of the required notice (Form 11). NOTE: Failure to file a timely Form 130 can be grounds for dismissal of this appeal. The assessing official who receives an appeal filed by a taxpayer must: (1) immediately forward the notice to the county board; and (2) schedule a preliminary informal meeting with the taxpayer in order to resolve the appeal.

For further instructions on filing an appeal or correction of error, contact your assessor at (260) 824-6476.

Please note that the appeal requires relevant evidence of the true tax value of the property as of the assessment date (January 1, 2021, for mobile homes assessed under IC 6-1.1-7 and January 1, 2020, for real property).

12995 2/4 <sup>3-4-21\_v2</sup>

		در a_		
	ATE FORM 53569 (R20 / 1-21) PROVED BY STATE BOARD OF ACCOUNTS, 2021		PRESCRIBED BY THE DEPA	TREASURER FORM TS-1A RTMENT OF LOCAL GOVERNMENT FINANCE IC 6-1.1-22-8.1
	COUNTY: 90 - Wells			NT REMITTANCE COUPON
	PARCEL NUMBER	DUPLICATE NUMBER	TAX YEAR	Late Payment Penalty: 5% penalty after May 10, 2021, if there is no
	90-03-17-300-004.000-019	1602898	2020 Payable 2021	after May 10, 2021, if there is no
	TAXING UNIT NAME	LEGA	L DESCRIPTION	delinquent amount; 10% penalty for
	Union	17-28-11 40.122 NWSW		previous delinquency or if payment
				is made after June 9, 2021
			SPRING AMOUNT DUE by May 10, 2021:	\$ 296.48
_			Phone: (260)82	4-6512
	_			www.wellscounty.org
	12995*39**G50**1.018**5/8*****	****AUTOALL FOR AADC 467	Day by phone (	877) 690-3729 Jurisdiction Code: 2348
_	GILBERT, KEITH L		ray by phone. (a	5//) 090-5/29 Julisaicuoli Code. 2548
GILBERT, KEITH L 1327 LAKELAND CV FORT WAYNE IN 46825-3573		<b>Remit Paymen</b> Wells County 7	t and Make Check Payable to:	

 Please fold on perforation BEFORE tearing
 3-22-21\_v4

 COUNTY: 90 - Wells
 FALL INSTALLMENT REMITTANCE COUPON

 PARCEL NUMBER
 DUPLICATE NUMBER
 TAX YEAR
 Late Payment Penalty: 5% penalty

 90-03-17-300-004,000-019
 1602898
 2020 Payable 2021
 Late Payment Penalty: 5% penalty
 after November 10, 2021 if there is

90-03-17-300-004.000-019 TAXING UNIT NAME Union	1602898 Legal 17-28-11 40.122 NWSW	2020 Payable 2021 DESCRIPTION	after November 10, 2021, if there is no delinquent amount; 10% penalty for previous delinquency or if payment is made after December 10, 2021					



FALL AMOUNT DUE by November 10, 2021:

\$ 296.48

GILBERT, KEITH L 1327 LAKELAND CV FORT WAYNE IN 46825-3573 Phone: (260)824-6512 Pay online at: <u>www.wellscounty.org</u> Pay by phone: (877) 690-3729 Jurisdiction Code: 2348

Remit Payment and Make Check Payable to: Wells County Treasurer 102 W Market, Suite 204 Bluffton IN 46714

### COUNTY: 90 - Wells TAXPAYERS' COPY - KEEP FOR YOUR RECORDS

COUNTY: 90 - Wells		TAXFAYERS' COFY - KEEP FOR YOUR RECORDS			
PARCEL NUMBER	DUPLICATE NUMBER	TAX YEAR	DUE DATES		
90-03-17-300-004.000-019	1602898	2020 Payable 2021	SPDING M	- 10 2021	
TAXING UNIT NAME L		EGAL DESCRIPTION	SPRING - May	y 10, 2021	
Union	17-28-11 40.122 NWSW		FALL - Novem	10, 2021	
DATE OF STATEMENT: 03		<b>TOTAL DUE FOR 20 PAY</b>	21: \$592.96		
PROPERTY 500		ITEMIZED CHARGES	SPRING TOTAL	FALL TOTAL	
PROPERTY TYPE	TOWNSHIP	Tax	\$282.53	\$282.53	
Real	Union	Delinguent Tax	\$0.00	\$0.00	
ACRES	LIT 1% Rate LIT Res Rate	Delinquent Penalty	\$0.00	\$0.00	
40.1920	29.635000 12.773600	Other Assessment(OA)	\$13.95	\$13.95	
		Delinquent OA Tax	\$0.00	\$0.00	
		Delinquent OA Penalty	\$0.00	\$0.00	
GILBERT, KEITH L		Fees	\$0.00	\$0.00	
1327 LAKELAND CV FORT WAYNE IN 46825-3	572	Adjustments	\$0.00	\$0.00	
FORT WATNEIN 40825-5	575	Amount Due	\$296.48	\$296.48	
		Payment Received	(\$0.00)	(\$0.00)	
		Balance Due	\$296.48	\$296.48	

## **PAYMENT OPTIONS:**

Pay in person: Bring property tax bill to the Treasurer's office - Hours 8 AM to 4:30 PM Monday-Friday.

<u>Pay by mail:</u> Send property tax bill with your payment to Wells County Treasurer, 102 W. Market St., Suite 204, Bluffton, IN 46714. If a receipt is requested, enclose a self-addressed, stamped envelope.

Pay at the following local banks: First Bank of Berne, Ossian State Bank, First Merchants Bank or 1st Source Bank.

Pay Online: Visit www.wellscounty.org for electronic billing. Fees will apply.

Pay by Phone: Call toll-free 1(877) 690-3729 and use Jurisdiction Code: 2438


**IMPORTANT NOTICE:** If your property tax is not escrowed or you paid off your mortgage, pay from this bill!

## WHO DO I CONTACT WITH QUESTIONS

Tax Payments	Treasurer	(260) 824-6512
Deductions & Rates, Address Changes	Auditor	(260) 824-6470
Assessments	Assessor	(260) 824-6476

Payment is considered on time when postmarked on or before the installment due date by the U.S. Post Office. Failure to receive a tax statement does not relieve taxpayer of the responsibility for payments and penalties when delinquent.

**NOTICE:** This tax bill is the only notice you will receive for payment of both installments for your 2020 pay 2021 taxes.



STATE FORM 53569 (R20 / 1-21) APPROVED BY STATE BOARD O				RIBED BY THE DEPARTME		TREASURER FOR ENT FINANCE IC 6-1
	SPECIAI	L MESSAG	E TO PRO	PERTY OW	/NER	
Property taxes are con and farmland, and 3' www.budgetnotices.in.g	% for all other prop	erty. Please note the	at local government	unit annual budget	t notices are now a	vailable online
_	Т	AXPAYER AND	PROPERTY INI	FORMATION		
<u>Taxpayer N</u> Gilbert, Keit 1327 Lakeland	<u>ame</u> h L Cove	<u>Address</u> 500 W Markle IN 46770	Date of Not 03/26/202	ice Parcel	<u>Number</u> 0-004.000-019	Taxing Distri 019 Union
Fort Wayne IN Legal Descript 17-28-11 40.122 NW	ion Bille	ed Mortgage Company			<u>D Number</u> 06196-01	<u>Property Ty</u> Real
Spring installme	nt due en er hef	oro May 10-202				nhar 10 202
Spring instantie	ant due on or bei		1 and Fan hista 1MARY OF YOU		i belore Noven	ilber 10, 202
ASSESSED VALUE AND TA	X SUMMARY	TADLE 1. SUN	IMAINI OF TOU		2019 Pay 2020	2020 Pay 2
1a. Gross assessed		property			\$0	\$0
1b. Gross assessed	value of other resid	lential property an	d farmland		\$54,600	\$44.800
1c. Gross assessed	value of all other pr	roperty, including	personal property		<u>\$04,000</u> \$0	\$0
2. Equals total gross	assessed value of	property			\$54,600	\$44,800
2a. Minus deductio	ns (see Table 5 belo	ow)			\$0	\$0
3. Equals subtotal of		e of property			\$54,600	\$44,800
3a. Multiplied by y					1.2347	1.2613
4. Equals gross tax li		3 below)			\$674.16	\$565.06
4a. Minus local pro					(\$0.00)	(\$0.00)
4b. Minus savings			nd footnotes below	v)	(\$0.00)	(\$0.00)
4c. Minus savings				<u> </u>	(\$0.00)	(\$0.00)
5. Total property tax					\$674.16	\$565.06
		Please see Table 4 for a s				
Property tax cap (1%,		BLE 2: PROPER			¢1.002.00	¢207.00
Upward adjustment d					\$1,092.00 \$59.51	\$896.00
Maximum tax that n			inges (e.g., referen	uuiii)	\$1,151.51	\$46.91 <b>\$942.91</b>
	ROSS PROPERT		UTION AMOUN	<b>ITS APPLICABI</b>		
					TAX DIFFERENCE	PERCEN
TAXING AUTHORITY	TAX RATE 2020	TAX RATE 2021	TAX AMOUNT 2020	TAX AMOUNT 2021	2020 - 2021	DIFFEREN
COUNTY	0.2467	0.2400	\$134.70	\$107.52	(\$27.18)	(20.18%
LIBRARY	0.0754	0.0731	\$41.17	\$32.75	(\$8.42)	(20.45%
SCHOOL	0.8462	0.8851	\$462.03	\$396.52	(\$65.51)	(14.18%
SOLID WASTE TOWNSHIP	0.0075 0.0589	0.0073 0.0558	\$4.10 \$32.16	\$3.27 \$25.00	(\$0.83) (\$7.16)	(20.24%)
TOTAL	1.2347	1.2613	\$674.16	\$565.06	(\$109.10)	(16.18%
	HER CHARGES / ADJUS				ONS APPLICABLE T	
LEVYING AUTHORITY	2020	<u>2021</u>	<u>% Change</u>	TYPE OF DEDUCTION	<u>2020</u>	<u>2021</u>
515 FLATCREEK	\$0.00	\$0.00	0.0%			
548 FLAT CRK TRIB 570 LITTLE RIVER	\$27.90	\$27.90 \$0.00	0.0%			

2. Charges not subject to the property tax caps include property tax levies approved by voters through a referendum. When added to the base property tax cap amount for your property, this creates the effective tax cap. For more information, see the back of this document. Information regarding the referendums proposed during the most recent elections can be located online at: www.in.gov/dlgf/8789.htm.

3. If any circumstances have changed that would make you ineligible for a deduction that you have been granted per Table 5 of this tax bill, you must notify the county auditor. If such a change in circumstances has occurred and you have not notified the county auditor, the deduction will be disallowed and you may be liable for taxes and penalties on the amount deducted.

STATE FORM 53569 (R20 / 1-21) APPROVED BY STATE BOARD OF ACCOUNTS, 2021

TREASURER FORM TS-1A PRESCRIBED BY THE DEPARTMENT OF LOCAL GOVERNMENT FINANCE IC 6-1.1-22-8.1

### NOTICE OF PROPERTY TAX ASSESSMENTS

Name and Address of Taxpayer - The owner and mailing address of the owner of record as of the date of this notice. Date of Notice / Due Date - Date that the property tax bill was mailed and the date by which payment must be made in order to avoid late charges. Property Number (State / Local) - State mandated property number of the taxable real estate and the local parcel number, if applicable. Taxing District - The number assigned by the Department of Local Government Finance to the taxing district in which this property is located.

### TABLE 1: SUMMARY OF YOUR TAXES

Tax Summary - The amounts involved with calculating your real estate property taxes. Taxes 2019 Pay 2020 - The summary of calculations based on tax rates for taxes payable last year. Taxes 2020 Pay 2021 – The summary of calculations based on this year's tax rates.

Tax Relief Credits - Credits are determined annually and are used to reduce property tax liabilities applicable to properties in this table.

Local Property Tax Credits - Relief credit generated by the local income tax, which can be used to reduce property tax bills. Over 65 Circuit Breaker Credit - Credit for a calendar year if homestead qualifies and age, adjusted gross income, homestead assessed value, and other eligibility requirements are met. The credit caps the increase of the homestead property tax liability of credit recipient at two percent (2%).

### TABLE 2: PROPERTY TAX CAP INFORMATION

Property Tax Cap - Property may not be taxed above caps prescribed by law, unless voters approve additional taxes. Those caps are 1% for homesteads, 2% for other residential property and farm land, and 3% for all other classes of property. When voters approve additional spending in a referendum, an adjustment to the cap is made to reflect the additional expense. This excess revenue is calculated as a separate value and added to the cap figure. This new value is considered your effective property tax cap or the maximum that may be imposed under the cap. Taxpayers should note that the circuit breaker cap amount is the combined cap amount for all classes of property applicable to a parcel.

### TABLE 3: GROSS PROPERTY TAX DISTRIBUTION AMOUNTS APPLICABLE TO THIS PROPERTY

Taxing Authority - The name of the unit levying the taxes.

Tax Rate 2020 – The tax rate per \$100 of assessed value for this property allocated to each taxing authority for 2020. Tax Rate 2021 – The tax rate per \$100 of assessed value for this property allocated to each taxing authority for the current year.

Tax Amount 2020 - The amount of taxes for this property allocated to each taxing authority for 2020.

Tax Amount 2021 - The amount of taxes for this property allocated to each taxing authority for the current year.

Tax Difference 2020-2021 - The difference in dollars between current taxes and prior year taxes for each taxing authority.

Percent Difference - The percent change between last year's tax amount and this year's tax amount for each taxing authority.

### TABLE 4: OTHER CHARGES / ADJUSTMENTS TO THIS PROPERTY

Levying Authority - The type of additional charge added to your property tax bill such as sewer, ditch, or other special assessment. Amount 2020 - The total amount of other charges added to your tax bill in 2020. Amount 2021 - The total amount of other charges added to your tax bill for the current year.

### TABLE 5: DEDUCTIONS APPLICABLE TO THIS PROPERTY

Type of Deduction - No deduction is automatic. All must be applied for with the appropriate office by the applicable due date. Various restrictions apply. For more information, call the county auditor at (260) 824-6470 or email auditor@wellscounty.org. Deductions documented in this bill can include, but are not limited to, the following:

- Abatement Deduction for eligible properties where taxes have been lowered or eliminated, generally through the action of the city council or county council. (IC 6-1.1-12.1)
- Blind/Disabled Deduction for the blind or disabled. Must supply proof from a doctor or Social Security awards letter. (IC 6-1.1-12-11, 12)
- Enterprise Zone Deduction for eligible properties located within a designated enterprise zone. (IC 6-1.1-12-40)
- Geothermal Deduction for eligible properties using geothermal devices. (IC 6-1.1-12-34, 35.5)
- Homestead Standard Deduction Deduction for owner-occupied primary residence. (IC 6-1.1-12-37)
- Supplemental Standard Deduction Additional deduction for homesteads after the application of the Homestead Standard Deduction. (IC 6-1.1-12-37.5)
- Mortgage Deduction for mortgaged property for eligible persons. (IC 6-1.1-12-1, 2)
- Nonprofit Exemption for eligible properties. (IC 6-1.1-10)
- Over 65 Deduction for individuals over 65 years of age; subject to income, residency, and assessed value limits. (IC 6-1.1-12-9, 10.1)
- Veterans Deduction for disabled veterans. Must supply proof of service, honorable discharge, and disability. (IC 6-1.1-12-13, 14, 15)

Amount 2020 – The amount deducted from your bill in 2020 for each benefit. Amount 2021 - The amount deducted from your bill this year for each benefit.

## **Homestead Credits**

Wells County provides local property tax credits for certain taxpayers pursuant to IC 6-3.6-5 and/or 6-1.1-20.4. Taxpayers receiving a local property tax credit will see the credit amount in Box 4A on the Form TS-1A.

Information on the valuation of your property and a copy of the property record card can be obtained from your assessor at (260) 824-6476 or visit http://www.wellscountv.org.

To obtain a review of an assessment, the taxpayer must file an appeal via a Form 130. If the Form 11 is mailed before May 1 of the assessment year, the filing deadline for real property is June 15 of that year. If the Form 11 is mailed after April 30 of the assessment year, the filing deadline for real property is June 15 in the year that the tax statements are mailed. For personal property assessments, the filing deadline is not later than forty-five (45) days after the date of the required notice (Form 11). NOTE: Failure to file a timely Form 130 can be grounds for dismissal of this appeal. The assessing official who receives an appeal filed by a taxpayer must: (1) immediately forward the notice to the county board; and (2) schedule a preliminary informal meeting with the taxpayer in order to resolve the appeal.

For further instructions on filing an appeal or correction of error, contact your assessor at (260) 824-6476.

Please note that the appeal requires relevant evidence of the true tax value of the property as of the assessment date (January 1, 2021, for mobile homes assessed under IC 6-1.1-7 and January 1, 2020, for real property).

12995 4/4 <sup>3-4-21\_v2</sup>

STATE FORM 53569 (R21 / 1-22) APPROVED BY STATE BOARD OF ACCOUNTS, 2021 COUNTY: 90 - Wells	.88.	35	 	TREASURER FORM TS-1A RTMENT OF LOCAL GOVERNMENT FINANCE IC 6-1.1-22-8.1 NT REMITTANCE COUPON
PARCEL NUMBER         DUPLICATE NUMBER           90-03-17-300-003.000-019         1602902           TAXING UNIT NAME         Union           Union         17-28-11		legal des PT E.S.V		Late Payment Penalty: 5% penalty after May 10, 2022, if there is no delinquent amount; 10% penalty for previous delinquency or if payment is made after June 9, 2022
14017*41**G50**1.018**1/8**** GILBERT, KEITH L 1327 LAKELAND CV FORT WAYNE IN 46825-3573 I	3		Pay by phone: (	www.wellscounty.org 377) 690-3729 Jurisdiction Code: 2438 at and Make Check Payable to: Freasurer Suite 204

Please fold on perforation BEFORE te	earing	2-23-2
	FALL INSTALLM	ENT REMITTANCE COUPON
DUPLICATE NUMBER	TAX YEAR	Late Payment Penalty: 5% penalty
1602902	2021 Payable 2022	after November 10, 2022, if there is no
LEG	AL DESCRIPTION	delinquent amount; 10% penalty for
17-28-11 27.59A PT	E.S.W.	previous delinquency or if payment is made after December 12, 2022
	DUPLICATE NUMBER 1602902 LEG	DUPLICATE NUMBER         TAX YEAR           1602902         2021 Payable 2022           LEGAL DESCRIPTION

FALL AMOUNT DUE

by November 10, 2022:

----

- -- -

\_\_\_\_



GILBERT, KEITH L 1327 LAKELAND CV FORT WAYNE IN 46825-3573 Office Phone: (260)824-6512 Pay online at: <u>www.wellscounty.org</u>

Pay by phone: (877) 690-3729 Jurisdiction Code: 2438

\$ 161.95

Remit Payment and Make Check Payable to: Wells County Treasurer 102 W Market, Suite 204 Bluffton IN 46714

# COUNTY: 00 Walls Please fold on perforation BEFORE tearing TAXPAYERS' COPY - KEEP FOR YOUR RECORDS

COUNTY: 90 - Wells		TAAFATERS COPT-F	LEP FOR YOUR RECORDS
PARCEL NUMBER	DUPLICATE NUMBER	TAX YEAR	DUE DATES
90-03-17-300-003.000-019	1602902	2021 Payable 2022	SDDING Mar. 10, 2022
TAXING UNIT NAME	LEGAL	DESCRIPTION	SPRING - May 10, 2022
Union	17-28-11 27.59A PT E	.S.W.	FALL - November 10, 2022

### DATE OF STATEMENT: 03/10/2022

PROPERTY ADDRESS					
900 N, Markle IN 46770					
PROPERTY TYPE TOWNSHIP					
Real			Union		
ACRES	LIT 1% Rate		LIT Res Rate		
27.5900	17.683900		7.719400		

GILBERT, KEITH L 1327 LAKELAND CV FORT WAYNE IN 46825-3573

TOTAL DUE FOR 21 PAY 22: \$333.90							
ITEMIZED CHARGES	<b>SPRING TOTAL</b>	FALL TOTAL					
Tax	\$161.95	\$161.95					
Delinquent Tax	\$0.00	\$0.00					
Delinquent Penalty	\$0.00	\$0.00					
Other Assessment(OA)	\$10.00	\$0.00					
Delinquent OA Tax	\$0.00	\$0.00					
Delinquent OA Penalty	\$0.00	\$0.00					
Fees	\$0.00	\$0.00					
Adjustments	\$0.00	\$0.00					
Amount Due	\$171.95	\$161.95					
Payment Received	(\$0.00)	(\$0.00)					
Balance Due	\$171.95	\$161.95					

# **PAYMENT OPTIONS:**

Pay in person: Bring property tax bill to the Treasurer's office - Hours 8 AM to 4:30 PM Monday-Friday.

<u>Pay by mail:</u> Send property tax bill with your payment to Wells County Treasurer, 102 W. Market St., Suite 204, Bluffton, IN 46714. If a receipt is requested, enclose a self-addressed, stamped envelope.

Pay at the following local banks: First Bank of Berne, Farmers & Merchants Bank, First Merchants Bank or 1<sup>st</sup> Source Bank.

Pay Online: Visit www.wellscounty.org for electronic billing. Fees will apply.

Pay by Phone: Call toll-free 1(877) 690-3729 and use Jurisdiction Code: 2438

**IMPORTANT NOTICE:** If your property tax is not escrowed or you paid off your mortgage, pay from this bill!

## WHO DO I CONTACT WITH OUESTIONS

Tax Payments	Treasurer	(260) 824-6512
Deductions & Rates, Address Changes	Auditor	(260) 824-6470
Assessments	Assessor	(260) 824-6476

Payment is considered on time when postmarked on or before the installment due date by the U.S. Post Office. Failure to receive a tax statement does not relieve taxpayer of the responsibility for payments and penalties when delinquent.

**NOTICE:** This tax bill is the only notice you will receive for payment of both installments for your 2021 pay 2022 taxes.

 Please fol	d on perforation BEFOF	RE tearing	2-23-22_v2
FO	R YOUR RECOR	DS	
Check	RST INSTALLME Date	Amount	
Number	Sent	Amount	
SEC	OND INSTALLM	ENT	
Check Number	Date Sent	Amount	

APPROVED BY STATE BOARD O		MESSAC		RIBED BY THE DEPARTME		
Property taxes are con						esidential nr
and farmland, and 3%	% for all other prope	rty. Please note tha	t local government	unit annual budge	t notices are now a	available onli
<u>https://bud</u>	getnotices.in.gov. Ad	ditional information w.in.gov/dlgf/under			ll can be located o	nline at:
		AXPAYER AND				
Taxpayer Na		Address	Date of Not		Number	Taxing Dist
Gilbert, Keit 1327 Lakeland	h L	900 N Markle IN 46770	03/10/202		00-003.000-019	019 Unio
Fort Wayne IN		Markie IN 40770				
			Duplicate N 160290		D Number	
Legal Descript		d Mortgage Company		009	-06196-00	Property T
17-28-11 27.59A .W.	PT E.S					Real
Spring installme	nt due on or befo	ore May 10, 202	2 and Fall insta	allment due on o	or before Nover	nber 10, 20
		TABLE 1: SUM	IMARY OF YOU	JR TAXES		
ASSESSED VALUE AND TA	X SUMMARY				2020 Pay 2021	2021 Pay
1a. Gross assessed					\$0	\$0
1b. Gross assessed					\$25,200	\$25,40
	value of all other pr		personal property		\$0	\$0
2. Equals total gross		<u> </u>			\$25,200	\$25,4
2a. Minus deductio					\$0	\$0
3. Equals subtotal of		of property			\$25,200	\$25,4
3a. Multiplied by ye 4. Equals gross tax li		halaw			1.2613	1.275
4. Equals gross tax in 4a. Minus local pro		below)			\$317.84 (\$0,00)	\$323.
4b. Minus savings of		can (see Table ? a	nd footnotes belov	w)	(\$0.00)	(\$0.00
4c. Minus savings of			ild lootilotes below	~)	(\$0.00) (\$0.00)	(\$0.00
5. Total property tax			· total amount du	le)	\$317.84	\$323.
er rotar property tal		Please see Table 4 for a s			\$517.04	<i>\$323</i> .
	TA	BLE 2: PROPER	TY TAX CAP IN	FORMATION		
Property tax cap (1%,					\$504.00	\$508.0
Upward adjustment di					\$26.38	\$25.7
Maximum tax that n					\$530.38	\$533.7
TABLE 3: G	ROSS PROPERT	Y TAX DISTRIB	UTION AMOUN	NTS APPLICABI		
TAXING AUTHORITY	TAX RATE 2021	TAX RATE 2022	TAX AMOUNT 2021	TAX AMOUNT 2022	TAX DIFFERENCE 2021 - 2022	PERCE DIFFERE
COUNTY	0.2400	0.2576	\$60.48	\$65.43	\$4.95	8.189
LIBRARY	0.0731	0.0743	\$18.42	\$18.87	\$0.45	2.44%
SCHOOL	0.8851	0.8851	\$223.04	\$224.82	\$1.78	0.80%
SOLID WASTE	0.0073	0.0073	\$1.84	\$1.85	\$0.01	0.549
TOWNSHIP	0.0558	0.0509	\$14.06	\$12.93	(\$1.13)	(8.04)
	_					
TOTAL	1.2613	1.2752	\$317.84	\$323.90	\$6.06	1.91%
TABLE 4: OTI LEVYING AUTHORITY	HER CHARGES / ADJUS			TABLE 5: DEDUCT	IONS APPLICABLE T	
515 FLATCREEK	<u>2021</u> \$0.00	<u>2022</u> \$0.00	<u>% Change</u> 0.00%	<u>I TPE OF DEDUCTION</u>	2021	2022
JUL I LA I CALER	\$10.00	\$10.00	0.0%			
548 FLAT CRK TRIP	\$10.00	\$10.00	0.00%			
	-0.00	20.00	/			
548 FLAT CRK TRIB 570 LITTLE RIVER						

 Charges not subject to the property tax caps include property tax levies approved by voters through a referendum. When added to the base property tax cap amount for your property, this creates the effective tax cap. For more information, see the back of this document. Information regarding the referendums proposed during the most recent elections can be located online at: <u>www.in.gov/dlgfreferendum-information</u>.

3. If any circumstances have changed that would make you ineligible for a deduction that you have been granted per Table 5 of this tax bill, you must notify the county auditor. If such a change in circumstances has occurred and you have not notified the county auditor, the deduction will be disallowed and you may be liable for taxes and penalties on the amount deducted.

STATE FORM 53569 (R21 / 1-22) APPROVED BY STATE BOARD OF ACCOUNTS, 2021

TREASURER FORM TS-1A PRESCRIBED BY THE DEPARTMENT OF LOCAL GOVERNMENT FINANCE IC 6-1.1-22-8.1

### NOTICE OF PROPERTY TAX ASSESSMENTS

Name and Address of Taxpayer - The owner and mailing address of the owner of record as of the date of this notice. Date of Notice / Due Date - Date that the property tax bill was mailed and the date by which payment must be made in order to avoid late charges. Property Number (State / Local) - State mandated property number of the taxable real estate and the local parcel number, if applicable. Taxing District - The number assigned by the Department of Local Government Finance to the taxing district in which this property is located.

### TABLE 1: SUMMARY OF YOUR TAXES

Tax Summary - The amounts involved with calculating your real estate property taxes. Taxes 2020 Pay 2021 – The summary of calculations based on tax rates for taxes payable last year. **Taxes 2021 Pay 2022** – The summary of calculations based on this year's tax rates. Tax Relief Credits - Credits are determined annually and are used to reduce property tax liabilities applicable to properties in this table.

Local Property Tax Credits - Relief credit generated by the local income tax, which can be used to reduce property tax bills.

Over 65 Circuit Breaker Credit - Credit for a calendar year if homestead qualifies and age, adjusted gross income, homestead assessed value, and other eligibility requirements are met. The credit caps the increase of the homestead property tax liability of credit recipient at two percent (2%).

### **TABLE 2: PROPERTY TAX CAP INFORMATION**

Property Tax Cap - Property may not be taxed above caps prescribed by law, unless voters approve additional taxes. Those caps are 1% for homesteads, 2% for other residential property and farm land, and 3% for all other classes of property. When voters approve additional spending in a referendum, an adjustment to the cap is made to reflect the additional expense. This excess revenue is calculated as a separate value and added to the cap figure. This new value is considered your effective property tax cap or the maximum that may be imposed under the cap. Taxpayers should note that the circuit breaker cap amount is the combined cap amount for all classes of property applicable to a parcel.

### TABLE 3: GROSS PROPERTY TAX DISTRIBUTION AMOUNTS APPLICABLE TO THIS PROPERTY

Taxing Authority – The name of the unit levying the taxes.

**Tax Rate 2021** – The tax rate per \$100 of assessed value for this property allocated to each taxing authority for 2021. **Tax Rate 2022** – The tax rate per \$100 of assessed value for this property allocated to each taxing authority for the current year.

Tax Amount 2021 - The amount of taxes for this property allocated to each taxing authority for 2021.

Tax Amount 2022 - The amount of taxes for this property allocated to each taxing authority for the current year.

Tax Difference 2021-2022 - The difference in dollars between current taxes and prior year taxes for each taxing authority.

Percent Difference - The percent change between last year's tax amount and this year's tax amount for each taxing authority.

## TABLE 4: OTHER CHARGES / ADJUSTMENTS TO THIS PROPERTY

Levying Authority - The type of additional charge added to your property tax bill such as sewer, ditch, or other special assessment. Amount 2021 - The total amount of other charges added to your tax bill in 2021. Amount 2022 - The total amount of other charges added to your tax bill for the current year.

### TABLE 5: DEDUCTIONS APPLICABLE TO THIS PROPERTY

Type of Deduction – No deduction is automatic. All must be applied for with the appropriate office by the applicable due date. Various restrictions apply. For more information, call the county auditor at (260) 824-6470 or email auditor@wellscounty.org. Deductions documented in this bill can include, but are not limited to, the following:

- Abatement Deduction for eligible properties where taxes have been lowered or eliminated, generally through the action of the city council or
- county council. (IC 6-1.1-12.1)
- Blind/Disabled Deduction for the blind or disabled. Must supply proof from a doctor or Social Security awards letter. (IC 6-1.1-12-11, 12)
- Enterprise Zone Deduction for eligible properties located within a designated enterprise zone. (IC 6-1.1-12-40)
- Geothermal Deduction for eligible properties using geothermal devices. (IC 6-1.1-12-34, 35.5)
- Homestead Standard Deduction Deduction for owner-occupied primary residence. (IC 6-1.1-12-37)
- Supplemental Standard Deduction Additional deduction for homesteads after the application of the Homestead Standard Deduction. (IC 6-1,1-12-37,5)
- Mortgage Deduction for mortgaged property for eligible persons. (IC 6-1.1-12-1, 2)
- Nonprofit Exemption for eligible properties. (IC 6-1.1-10)
- Over 65 Deduction for individuals over 65 years of age; subject to income, residency, and assessed value limits. (IC 6-1.1-12-9, 10.1)
- Veterans Deduction for disabled veterans. Must supply proof of service, honorable discharge, and disability. (IC 6-1.1-12-13, 14, 15)

Amount 2021 – The amount deducted from your bill in 2021 for each benefit. Amount 2022 - The amount deducted from your bill this year for each benefit.

### **Homestead Credits**

Wells County provides local property tax credits for certain taxpayers pursuant to IC 6-3.6-5 and/or 6-1.1-20.4. Taxpayers receiving a local property tax credit will see the credit amount in Box 4A on the Form TS-1A.

Information on the valuation of your property and a copy of the property record card can be obtained from your assessor at (260) 824-6476 or visit http://www.wellscountv.org

To obtain a review of an assessment, the taxpayer must file an appeal via a Form 130. If the Form 11 is mailed before May 1 of the assessment year, the filing deadline for real property is June 15 of that year. If the Form 11 is mailed after April 30 of the assessment year, the filing deadline for real property is June 15 in the year that the tax statements are mailed. For personal property assessments, the filing deadline is not later than forty-five (45) days after the date of the required notice (Form 11). NOTE: Failure to file a timely Form 130 can be grounds for dismissal of this appeal. The assessing official who receives an appeal filed by a taxpayer must: (1) immediately forward the notice to the county board; and (2) schedule a preliminary informal meeting with the taxpayer in order to resolve the appeal.

For further instructions on filing an appeal or correction of error, contact your assessor at (260) 824-6476.

Please note that the appeal requires relevant evidence of the true tax value of the property as of the assessment date (January 1, 2022, for mobile homes assessed under IC 6-1.1-7 and January 1, 2021, for real property).

14017 2/4<sup>2-10-22\_v1</sup>

	ور ه		
STATE FORM 53569 (R21 / 1-22) APPROVED BY STATE BOARD OF ACCOUNTS, 2021		PRESCRIBED BY THE DEPA	TREASURER FORM TS-1A RTMENT OF LOCAL GOVERNMENT FINANCE IC 6-1.1-22-8.1
COUNTY: 90 - Wells			<b>NT REMITTANCE COUPON</b>
PARCEL NUMBER 90-03-17-300-004.000-019	duplicate number 1602898	TAX YEAR 2021 Payable 2022	Late Payment Penalty: 5% penalty after May 10, 2022, if there is no
		L DESCRIPTION	delinquent amount; 10% penalty for previous delinquency or if payment is made after June 9, 2022
		SPRING AMOUNT DUE by May 10, 2022:	\$ 302.15
14017*41**G50**1.018**5/8******AUTOALL FOR AADC 467 GILBERT, KEITH L 1327 LAKELAND CV FORT WAYNE IN 46825-3573			260)824-6512 <u>www.wellscounty.org</u> 377) 690-3729 Jurisdiction Code: 2438
		<b>Remit Paymen</b> Wells County T 102 W Market, Bluffton IN 46	Suite 204

Please fold on perforation BEFORE tearing COUNTY 90 - Wells FALL INSTALLMENT REMITTANCE COUPON

PARCEL NUMBER	DUPLICATE NUMBER	TAX YEAR	Late Payment Penalty: 5% penalty			
90-03-17-300-004.000-019			after November 10, 2022, if there is no			
TAXING UNIT NAME	TAXING UNIT NAME LEGAL DESCRIPTION					
Union	17-28-11 40.122 NWSW		delinquent amount; 10% penalty for previous delinquency or if payment is made after December 12, 2022			



FALL AMOUNT DUE by November 10, 2022:

\$ 302.15

GILBERT, KEITH L 1327 LAKELAND CV FORT WAYNE IN 46825-3573 Office Phone: (260)824-6512 Pay online at: <u>www.wellscounty.org</u> Pay by phone: (877) 690-3729 Jurisdiction Code: 2438

Remit Payment and Make Check Payable to: Wells County Treasurer 102 W Market, Suite 204 Bluffton IN 46714

# COUNTY: 00 Walls TAXPAYERS' COPY - KEEP FOR YOUR RECORDS

COUNTY: 90 - wens		IAAIAIEKS COII-I	<b>LEI FOR IOUR RECORDS</b>
PARCEL NUMBER	DUPLICATE NUMBER	TAX YEAR	DUE DATES
90-03-17-300-004.000-019	1602898	2021 Payable 2022	SDDING Mar 10 2022
TAXING UNIT NAME	LEGAL I	SPRING - May 10, 2022	
Union	17-28-11 40.122 NWSW		FALL - November 10, 2022

### DATE OF STATEMENT: 03/10/2022

PROPERTY ADDRESS					
500 W, Markle IN 46770					
PROPERTY TYPE TOWNSHIP					
Real	Union				
ACRES	LIT 1% Rate		LIT Res Rate		
40.1920	17.68	3900	7.719400		

GILBERT, KEITH L 1327 LAKELAND CV FORT WAYNE IN 46825-3573

TOTAL DUE FOR 21 PAY 22: \$604.30							
ITEMIZED CHARGES	<b>SPRING TOTAL</b>	FALL TOTAL					
Tax	\$288.20	\$288.20					
Delinquent Tax	\$0.00	\$0.00					
Delinquent Penalty	\$0.00	\$0.00					
Other Assessment(OA)	\$13.95	\$13.95					
Delinquent OA Tax	\$0.00	\$0.00					
Delinquent OA Penalty	\$0.00	\$0.00					
Fees	\$0.00	\$0.00					
Adjustments	\$0.00	\$0.00					
Amount Due	\$302.15	\$302.15					
Payment Received	(\$0.00)	(\$0.00)					
<b>Balance Due</b>	\$302.15	\$302.15					

# **PAYMENT OPTIONS:**

Pay in person: Bring property tax bill to the Treasurer's office - Hours 8 AM to 4:30 PM Monday-Friday.

<u>Pay by mail:</u> Send property tax bill with your payment to Wells County Treasurer, 102 W. Market St., Suite 204, Bluffton, IN 46714. If a receipt is requested, enclose a self-addressed, stamped envelope.

<u>Pay at the following local banks:</u> First Bank of Berne, Farmers & Merchants Bank, First Merchants Bank or 1<sup>st</sup> Source Bank.

Pay Online: Visit www.wellscounty.org for electronic billing. Fees will apply.

Pay by Phone: Call toll-free 1(877) 690-3729 and use Jurisdiction Code: 2438

**IMPORTANT NOTICE:** If your property tax is not escrowed or you paid off your mortgage, pay from this bill!

## WHO DO I CONTACT WITH OUESTIONS

Tax Payments	Treasurer	(260) 824-6512
Deductions & Rates, Address Changes	Auditor	(260) 824-6470
Assessments	Assessor	(260) 824-6476

Payment is considered on time when postmarked on or before the installment due date by the U.S. Post Office. Failure to receive a tax statement does not relieve taxpayer of the responsibility for payments and penalties when delinquent.

**NOTICE:** This tax bill is the only notice you will receive for payment of both installments for your 2021 pay 2022 taxes.

 Please fol	d on perforation BEFOR	RE tearing	2-23-22_v
FO	R YOUR RECOR	DS	
FIR	RST INSTALLME Date		
Number	Sent	Amount	
SEC	OND INSTALLM	ENT	
Check Number	Date Sent	Amount	

APPROVED BY STATE BOARD OF	2 S			RIBED BY THE DEPARTME		ENTFINANCEIC6-
D. J. J.				PERTY OW		
Property taxes are con and farmland, and 3% <u>https://bud</u>	% for all other prope <u>getnotices.in.gov</u> . Ad	rty. Please note tha Iditional informatio	t local government	unit annual budge your current tax bi	t notices are now a	available onlii
	Т	AXPAYER AND	PROPERTY INI	FORMATION		
Taxpayer Na Gilbert, Keitl		Address 500 W	Date of Not 03/10/2022		<u>Number</u> 0-004.000-019	Taxing Distr 019 Union
1327 Lakeland Fort Wayne IN		Markle IN 46770				019 01101
			Duplicate N 160289		<u>D Number</u> -06196-01	
<u>Legal Descripti</u> 17-28-11 40.122 NW		ed Mortgage Company				<u>Property Ty</u> Real
Spring installme	nt due on or befo	ore May 10, 202	2 and Fall insta	llment due on o	or before Nover	nber 10, 20
		TABLE 1: SUM	IMARY OF YOU	R TAXES		
ASSESSED VALUE AND TA					2020 Pay 2021	2021 Pay 2
1a. Gross assessed			d formal 1		\$0	\$0
1b. Gross assessed					\$44,800	\$45,20
2. Equals total gross			personal property		\$0	\$0
2a. Minus deduction					<b>\$44,800</b> \$0	\$45,20 \$0
3. Equals subtotal of					\$44.800	\$45,20
3a. Multiplied by yo		or property			1.2613	1.2752
4. Equals gross tax li		3 below)			\$565.06	\$576.4
4a. Minus local pro		,			(\$0.00)	(\$0.00
4b. Minus savings of	lue to property tax	cap (see Table 2 a	nd footnotes belov	v)	(\$0.00)	(\$0.00
4c. Minus savings d					(\$0.00)	(\$0.00
5. Total property tax	liability (see remi	ttance coupon for	r total amount du	e)	\$565.06	\$576.4
			ummary of other charge			
D (10/			TY TAX CAP IN		<b>A O O O O</b>	
Property tax cap (1%, Upward adjustment du					\$896.00	\$904.0
Maximum tax that m			iges (e.g., ieieiein	uuiii)	\$46.91 <b>\$942.91</b>	\$45.83 <b>\$949.8</b>
	ROSS PROPERT		UTION AMOUN	<b>ITS APPLICABI</b>		
					TAX DIFFERENCE	PERCEN
TAXING AUTHORITY	TAX RATE 2021	TAX RATE 2022	TAX AMOUNT 2021	TAX AMOUNT 2022	2021 - 2022	DIFFERE
COUNTY	0.2400	0.2576	\$107.52	\$116.44	\$8.92	8.30%
LIBRARY	0.0731	0.0743	\$32.75	\$33.58	\$0.83	2.53%
SCHOOL SOLID WASTE	0.8851	0.8851	\$396.52	\$400.07	\$3.55 \$0.03	0.90%
TOWNSHIP	0.0073	0.0509	\$3.27 \$25.00	\$3.30 \$23.01	(\$1.99)	(7.96%
TOTAL	1.2613	1.2752	\$565.06	\$576.40	\$11.34	2.01%
TABLE 4: OTI	HER CHARGES / ADJUS	STMENTS TO THIS PR	OPERTY	TABLE 5: DEDUCT	IONS APPLICABLE T	O THIS PROPE
LEVYING AUTHORITY	<u>2021</u>	<u>2022</u>	<u>% Change</u>	TYPE OF DEDUCTION	<u>2021</u>	<u>2022</u>
515 FLATCREEK	\$0.00	\$0.00	0.00%			
548 FLAT CRK TRIB	\$27.90	\$27.90	0.0%			
570 LITTLE RIVER	\$0.00	\$0.00	0.00%			
			1 I I I I I I I I I I I I I I I I I I I	1	1	

 Charges not subject to the property tax caps include property tax levies approved by voters through a referendum. When added to the base property tax cap amount for your property, this creates the effective tax cap. For more information, see the back of this document. Information regarding the referendums proposed during the most recent elections can be located online at: <u>www.in.gov/dlgfreferendum-information</u>.

3. If any circumstances have changed that would make you ineligible for a deduction that you have been granted per Table 5 of this tax bill, you must notify the county auditor. If such a change in circumstances has occurred and you have not notified the county auditor, the deduction will be disallowed and you may be liable for taxes and penalties on the amount deducted.

STATE FORM 53569 (R21 / 1-22) APPROVED BY STATE BOARD OF ACCOUNTS, 2021

TREASURER FORM TS-1A PRESCRIBED BY THE DEPARTMENT OF LOCAL GOVERNMENT FINANCE IC 6-1.1-22-8.1

### NOTICE OF PROPERTY TAX ASSESSMENTS

Name and Address of Taxpayer - The owner and mailing address of the owner of record as of the date of this notice. Date of Notice / Due Date - Date that the property tax bill was mailed and the date by which payment must be made in order to avoid late charges. Property Number (State / Local) - State mandated property number of the taxable real estate and the local parcel number, if applicable. Taxing District - The number assigned by the Department of Local Government Finance to the taxing district in which this property is located.

### TABLE 1: SUMMARY OF YOUR TAXES

Tax Summary - The amounts involved with calculating your real estate property taxes. Taxes 2020 Pay 2021 – The summary of calculations based on tax rates for taxes payable last year. **Taxes 2021 Pay 2022** – The summary of calculations based on this year's tax rates. Tax Relief Credits - Credits are determined annually and are used to reduce property tax liabilities applicable to properties in this table.

Local Property Tax Credits - Relief credit generated by the local income tax, which can be used to reduce property tax bills.

Over 65 Circuit Breaker Credit - Credit for a calendar year if homestead qualifies and age, adjusted gross income, homestead assessed value, and other eligibility requirements are met. The credit caps the increase of the homestead property tax liability of credit recipient at two percent (2%).

### **TABLE 2: PROPERTY TAX CAP INFORMATION**

Property Tax Cap - Property may not be taxed above caps prescribed by law, unless voters approve additional taxes. Those caps are 1% for homesteads, 2% for other residential property and farm land, and 3% for all other classes of property. When voters approve additional spending in a referendum, an adjustment to the cap is made to reflect the additional expense. This excess revenue is calculated as a separate value and added to the cap figure. This new value is considered your effective property tax cap or the maximum that may be imposed under the cap. Taxpayers should note that the circuit breaker cap amount is the combined cap amount for all classes of property applicable to a parcel.

### TABLE 3: GROSS PROPERTY TAX DISTRIBUTION AMOUNTS APPLICABLE TO THIS PROPERTY

Taxing Authority – The name of the unit levying the taxes.

**Tax Rate 2021** – The tax rate per \$100 of assessed value for this property allocated to each taxing authority for 2021. **Tax Rate 2022** – The tax rate per \$100 of assessed value for this property allocated to each taxing authority for the current year.

Tax Amount 2021 - The amount of taxes for this property allocated to each taxing authority for 2021.

Tax Amount 2022 - The amount of taxes for this property allocated to each taxing authority for the current year.

Tax Difference 2021-2022 - The difference in dollars between current taxes and prior year taxes for each taxing authority.

Percent Difference - The percent change between last year's tax amount and this year's tax amount for each taxing authority.

## TABLE 4: OTHER CHARGES / ADJUSTMENTS TO THIS PROPERTY

Levying Authority - The type of additional charge added to your property tax bill such as sewer, ditch, or other special assessment. Amount 2021 - The total amount of other charges added to your tax bill in 2021. Amount 2022 - The total amount of other charges added to your tax bill for the current year.

### TABLE 5: DEDUCTIONS APPLICABLE TO THIS PROPERTY

Type of Deduction – No deduction is automatic. All must be applied for with the appropriate office by the applicable due date. Various restrictions apply. For more information, call the county auditor at (260) 824-6470 or email auditor@wellscounty.org. Deductions documented in this bill can include, but are not limited to, the following:

- Abatement Deduction for eligible properties where taxes have been lowered or eliminated, generally through the action of the city council or
- county council. (IC 6-1.1-12.1)
- Blind/Disabled Deduction for the blind or disabled. Must supply proof from a doctor or Social Security awards letter. (IC 6-1.1-12-11, 12)
- Enterprise Zone Deduction for eligible properties located within a designated enterprise zone. (IC 6-1.1-12-40)
- Geothermal Deduction for eligible properties using geothermal devices. (IC 6-1.1-12-34, 35.5)
- Homestead Standard Deduction Deduction for owner-occupied primary residence. (IC 6-1.1-12-37)
- Supplemental Standard Deduction Additional deduction for homesteads after the application of the Homestead Standard Deduction. (IC 6-1,1-12-37,5)
- Mortgage Deduction for mortgaged property for eligible persons. (IC 6-1.1-12-1, 2)
- Nonprofit Exemption for eligible properties. (IC 6-1.1-10)
- Over 65 Deduction for individuals over 65 years of age; subject to income, residency, and assessed value limits. (IC 6-1.1-12-9, 10.1)
- Veterans Deduction for disabled veterans. Must supply proof of service, honorable discharge, and disability. (IC 6-1.1-12-13, 14, 15)

Amount 2021 – The amount deducted from your bill in 2021 for each benefit.

Amount 2022 - The amount deducted from your bill this year for each benefit.

### **Homestead Credits**

Wells County provides local property tax credits for certain taxpayers pursuant to IC 6-3.6-5 and/or 6-1.1-20.4. Taxpayers receiving a local property tax credit will see the credit amount in Box 4A on the Form TS-1A.

Information on the valuation of your property and a copy of the property record card can be obtained from your assessor at (260) 824-6476 or visit http://www.wellscountv.org

To obtain a review of an assessment, the taxpayer must file an appeal via a Form 130. If the Form 11 is mailed before May 1 of the assessment year, the filing deadline for real property is June 15 of that year. If the Form 11 is mailed after April 30 of the assessment year, the filing deadline for real property is June 15 in the year that the tax statements are mailed. For personal property assessments, the filing deadline is not later than forty-five (45) days after the date of the required notice (Form 11). NOTE: Failure to file a timely Form 130 can be grounds for dismissal of this appeal. The assessing official who receives an appeal filed by a taxpayer must: (1) immediately forward the notice to the county board; and (2) schedule a preliminary informal meeting with the taxpayer in order to resolve the appeal.

For further instructions on filing an appeal or correction of error, contact your assessor at (260) 824-6476.

Please note that the appeal requires relevant evidence of the true tax value of the property as of the assessment date (January 1, 2022, for mobile homes assessed under IC 6-1.1-7 and January 1, 2021, for real property).

14017 4/4 <sup>2-10-22\_v1</sup>



<b>COUNTY: 90 -</b>		Please fold on perforation B	EFORE tea	<sup>°</sup> TAXPAYERS' COPY	<i>I – KEEP FOR YO</i>	UR RECORDS
PARCEL NUM 90-03-17-300-00		duplicate number 1602902		TAX YEAR 2022 Payable 2023	DUE DATES SPRING - May	10 2022
TAXING UNIT Union		17-28-11 27.59A		E.S.W.	FALL - Novemb	
DATE OF STATE	MENT: 03/	09/2023		TOTAL DUE FOR 22 PAY 2	3: \$370.56	
	PROPERTY AI	DRESS		ITEMIZED CHARGES	SPRING TOTAL	FALL TOTAL
90	0 N, Markle	IN 46770		Tax	\$180.28	\$180.28
PROPERTY TYL	PE E	TOWNSHIP		Delinquent Tax	\$323.90	\$0.00
Real		Union		Delinquent Penalty	\$32.40	\$0.00
ACRES	LIT 1% Rat			Other Assessment(OA)	\$10.00	\$0.00
27.5900	17.47080	4.751800		Delinquent OA Tax	\$10.00	\$0.00
				Delinquent OA Penalty	\$1.00	\$0.00
				Fees	\$0.00	\$0.00
GILBERT, KEITH L 1327 LAKELAND CV				Adjustments	\$0.00	\$0.00
	E IN 46825-357	73		Amount Due	\$557.58	\$180.28
				Payment Received	(\$367.30)	(\$0.00)
				Balance Due	\$190.28	\$180.28

# **PAYMENT OPTIONS:**

Pay in person: Bring property tax bill to the Treasurer's office - Hours 8 AM to 4:30 PM Monday-Friday.

<u>Pay by mail:</u> Send property tax bill with your payment to Wells County Treasurer, 102 W. Market St., Suite 204, Bluffton, IN 46714. If a receipt is requested, enclose a self-addressed, stamped envelope.

Pay at the following local banks: First Bank of Berne, Farmers & Merchants Bank, First Merchants Bank or 1<sup>st</sup> Source Bank.

Pay Online: Visit www.wellscounty.org for electronic billing. Fees will apply.

Pay by Phone: Call toll-free 1(877) 690-3729 and use Jurisdiction Code: 2438


**IMPORTANT NOTICE:** If your property tax is not escrowed or you paid off your mortgage, pay from this bill!

## WHO DO I CONTACT WITH QUESTIONS

Tax Payments	Treasurer	(260) 824-6512
Deductions & Rates, Address Changes	Auditor	(260) 824-6470
Assessments	Assessor	(260) 824-6476

Payment is considered on time when postmarked on or before the installment due date by the U.S. Post Office. Failure to receive a tax statement does not relieve taxpayer of the responsibility for payments and penalties when delinquent.

**NOTICE:** This tax bill is the only notice you will receive for payment of both installments for your 2022 pay 2023 taxes.



APPROVED BY STATE BOARD OF		MESSAG		CRIBED BY THE DEPARTMINE		
Property taxes are con						dential proper
and agricultural land, 2024. Please note that	, and 3% for all other	property. The Mo	rtgage Deduction w	ill no longer apply	to tax bills beginnin	ng with 2023 P
information for ho	w to read your curren				tanding-your-tax-bi	ill/tax-bill-101
			PROPERTY IN			
<u>Taxpayer N</u> Gilbert, Kei 1327 Lakeland Fort Wayne IN	th L 1 Cove	Address 900 N Markle IN 46770	Date of Not 03/09/202		<u>Number</u> 00-003.000-019	Taxing Distric 019 Union
Fort wayne in	40823		Duplicate N	umber Tax I	ID Number	
Legal Descrip	tion Bille	ed Mortgage Company	160290	009	-06196-00	Property Typ
17-28-11 27.59A 1		s Fargo RE Tax Servic				Real
Spring installme	nt due on or befo	•			or before Novem	13, 202 nber 13, 202
		TABLE 1: SUN	<b>1MARY OF YOU</b>	JR TAXES		1
ASSESSED VALUE AND TA					2021 Pay 2022	2022 Pay 20
	value of homestead value of other reside		arrigultural land		\$0	\$0
	value of other reside				\$25,400 \$0	\$29,500 \$0
2. Equals total gross			personal property		\$25,400	\$0
	ns (see Table 5 belo				\$0	\$0
3. Equals subtotal or					\$25,400	\$29,500
3a. Multiplied by y	our local tax rate				1.2752	1.2789
4. Equals gross tax l		3 below)			\$323.90	\$377.28
4a. Minus local pro					(\$0.00)	(\$16.72)
	due to property tax c		nd footnotes below	v)	(\$0.00)	(\$0.00)
	tue to over 65 circui		n total amount di		(\$0.00) <b>\$323.90</b>	(\$0.00) \$360.56
5. Total property ta			ummary of other charge		\$323.90	\$300.30
			RTY TAX CAP IN			
Property tax cap (1%					\$508.00	\$590.00
Upward adjustment d					\$25.76	\$25.31
Maximum tax that					\$533.76	\$615.31
TABLE 3: C	GROSS PROPERT	Y TAX DISTRIE	<b>BUTION AMOUN</b>	NTS APPLICABI		
TAXING AUTHORITY	TAX RATE 2022	TAX RATE 2023	TAX AMOUNT 2022	TAX AMOUNT 2023	TAX DIFFERENCE 2022 - 2023	PERCENT
COUNTY	0.2576	0.2597	\$65.43	\$76.61	\$11.18	17.09%
LIBRARY	0.0743	0.0687	\$18.87	\$20.27	\$1.40	7.42%
SCHOOL	0.8851	0.8967	\$224.82	\$264.52	\$39.70	17.66%
SOLID WASTE	0.0073	0.0069	\$1.85	\$2.04	\$0.19	10.27%
TOWNSHIP	0.0509	0.0469	\$12.93	\$13.84	\$0.91	7.04%
TOTAL	1.2752	1.2789	\$323.90	\$377.28	\$53.38	16.48%
	1.4/34	1.2/07	\$525.9U	\$377. <b>2</b> 8	\$33 <b>.38</b>	10.48%
	HER CHARGES / ADJUS				IONS APPLICABLE TO	
LEVYING AUTHORITY	2022	<u>2023</u>	<u>% Change</u>	TYPE OF DEDUCTION	2022	<u>2023</u>
515 FLATCREEK	\$0.00	\$0.00	0.00%			
548 FLAT CRK TRIB	\$10.00	\$10.00 \$0.00	0.0%			
		ຈູປ.ບບ	0.00%			
570 LITTLE RIVER						

located online at: www.in.gov/dlgf/referendum-information.
3. If any circumstances have changed that would make you ineligible for a deduction that you have been granted per Table 5 of this tax bill, you must notify the county auditor. If such a change in circumstances has occurred and you have not notified the county auditor, the deduction will be disallowed and you may be liable for taxes and penalties on the amount deducted 13622 2/4

STATE FORM 53569 (R23 / 12-22) APPROVED BY STATE BOARD OF ACCOUNTS, 2022

TREASURER FORMTS-1A PRESCRIBED BY THE DEPARTMENT OF LOCAL GOVERNMENT FINANCE IC 6-1.1-22-8.1

### NOTICE OF PROPERTY TAX ASSESSMENTS

Name and Address of Taxpayer - The owner and mailing address of the owner of record as of the date of this notice. Date of Notice/Due Date - Date that the property tax bill was mailed and the date by which payment must be made in order to avoid late charges. Property Number (State/Local) - State mandated property number of the taxable real estate and the local parcel number, if applicable. Taxing District - The number assigned by the Department of Local Government Finance to the taxing district in which this property is located.

### TABLE 1: SUMMARY OF YOUR TAXES

Tax Summary - The amounts involved with calculating your real estate property taxes

**Taxes 2021 Pay 2022** – The summary of calculations based on tax rates for taxes payable last year. **Taxes 2022 Pay 2023** – The summary of calculations based on this year's tax rates.

Tax Relief Credits - Credits are determined annually and are used to reduce property tax liabilities applicable to properties in this table.

Local Property Tax Credits - Relief credit generated by the local income tax, which can be used to reduce property tax bills.

Over 65 Circuit Breaker Credit - Credit for a calendar year if homestead qualifies and age, adjusted gross income, homestead assessed value, and other eligibility requirements are met. The credit caps the increase of the homestead property tax liability of credit recipient at two percent (2%).

### TABLE 2: PROPERTY TAX CAP INFORMATION

Property Tax Cap - Property may not be taxed above caps prescribed by law, unless voters approve additional taxes. Those caps are 1% for homesteads, 2% for to the cap is made to reflect the additional expense. This excess revenue is calculated as a separate value and added to the cap figure. This new value is considered your effective property tax cap or the maximum that may be imposed under the cap. Taxpayers should note that the circuit breaker cap amount is the combined cap amount for all classes of property applicable to a parcel.

### TABLE 3: GROSS PROPERTY TAX DISTRIBUTION AMOUNTS APPLICABLE TO THIS PROPERTY

Taxing Authority - The name of the unit levying the taxes.

**Tax Rate 2022** – The tax rate per \$100 of assessed value for this property allocated to each taxing authority for 2022. **Tax Rate 2023** – The tax rate per \$100 of assessed value for this property allocated to each taxing authority for the current year.

Tax Amount 2022 - The amount of taxes for this property allocated to each taxing authority for 2022.

Tax Amount 2023 – The amount of taxes for this property allocated to each taxing authority for the current year.

Tax Difference 2022-2023 – The difference in dollars between current taxes and prior year taxes for each taxing authority.

Percent Difference - The percent change between last year's tax amount and this year's tax amount for each taxing authority.

### TABLE 4: OTHER CHARGES / ADJUSTMENTS TO THIS PROPERTY

Levying Authority - The type of additional charge added to your property tax bill such as sewer, ditch, or other special assessment.

Amount 2022 – The total amount of other charges added to your tax bill in 2022.

Amount 2023 - The total amount of other charges added to your tax bill for the current year.

### **TABLE 5: DEDUCTIONS APPLICABLE TO THIS PROPERTY**

Type of Deduction - No deduction is automatic. All must be applied for with the appropriate office by the applicable due date. Various restrictions apply. For more information, call the county auditor at (260) 824-6470 or email auditor@wellscounty.org. Deductions documented in this bill can include, but are not limited to, the following:

- Abatement Deduction for eligible properties where taxes have been lowered or eliminated, generally through the action of the city council or county
- council. (IC 6-1.1-12.1)
- Blind/Disabled Deduction for the blind or disabled. Must supply proof from a doctor or Social Security awards letter. (IC 6-1.1-12-11, 12)
- Enterprise Zone Deduction for eligible properties located within a designated enterprise zone. (IC 6-1.1-12-40)
- Geothermal Deduction for eligible properties using geothermal devices. (IC 6-1.1-12-34, 35.5)
- Homestead Standard Deduction Deduction for owner-occupied primary residence. (IC 6-1.1-12-37)
- Supplemental Standard Deduction Additional deduction for homesteads after the application of the Homestead Standard Deduction. (IC 6-1.1-12-37.5) Mortgage Deduction for mortgaged property for eligible persons. (IC 6-1.1-12-1, 2) [Deduction will no longer apply to tax bills beginning with 2023 Pay
- 2024] Nonprofit - Exemption for eligible properties. (IC 6-1.1-10)
- Over 65 Deduction for individuals over 65 years of age; subject to income, residency, and assessed value limits. (IC 6-1.1-12-9, 10.1)
- Veterans Deduction for disabled veterans. Must supply proof of service, honorable discharge, and disability. (IC 6-1.1-12-13, 14, 15)

Amount 2022 - The amount deducted from your bill in 2022 for each benefit. Amount 2023 - The amount deducted from your bill this year for each benefit.

### **Homestead Credits**

Wells County provides local property tax credits for certain taxpayers pursuant to IC 6-3.6-5 and/or 6-1.1-20.4. Taxpayers receiving a local property tax credit will see the credit amount in Box 4A on the Form TS-1A.

Information on the valuation of your property and a copy of the property record card can be obtained from your assessor at (260) 824-6476 or visit http://www.wellscounty.org.

To obtain a review of an assessment, the taxpayer must file an appeal via a Form 130. If the Form 11 is mailed before May 1 of the assessment year, the filing deadline for real property is June 15 of that year. If the Form 11 is mailed after April 30 of the assessment year, the filing deadline for real property is June 15 in the year that the tax statements are mailed. For personal property assessments, the filing deadline is not later than forty-five (45) days after the date of the required notice (Form 11).

NOTE: Failure to file a timely Form 130 can be grounds for dismissal of this appeal. The assessing official who receives an appeal filed by a taxpayer must: (1) immediately forward the notice to the county board; and (2) schedule a preliminary informal meeting with the taxpayer in order to resolve the appeal.

For further instructions on filing an appeal or correction of error, contact your assessor at (260) 824-6476.

Please note that the appeal requires relevant evidence of the true tax value of the property as of the assessment date (January 1, 2023, for mobile homes assessed under IC 6-1.1-7 and January 1, 2022, for real property).

STATE FORM 53569 (R23 / 12-22) APPROVED BY STATE BOARD OF ACCOUNTS, 2022	N, N,		TREASURER FORM TS-1A RTMENT OF LOCAL GOVERNMENT FINANCE IC 6-1 1-22-8 1
COUNTY: 90 - Wells			NT REMITTANCE COUPON
PARCEL NUMBER 90-03-17-300-004.000-019	duplicate number 1602898	TAX YEAR 2022 Payable 2023	Late Payment Penalty: 5% penalty after May 10, 2023, if there is no
		DESCRIPTION	delinquent amount; 10% penalty for previous delinquency or if payment is made after June 9, 2023
		SPRING AMOUNT DUE by May 10, 2023:	\$ 334.78
13622*40**G50**1.018**5/8***** GILBERT, KEITH L 1327 LAKELAND CV FORT WAYNE IN 46825-3573	***AUTOALL FOR AADC 467	Office Phone: ( Pay online at: Pay by phone: (	260)824-6512 <u>www.wellscounty.org</u> 377) 690-3729 Jurisdiction Code: 2438
FORT WATNE IN 40823-3373		<b>Remit Paymen</b> Wells County 7 102 W Market, Bluffton IN 46	Suite 204

Please fold on perforation BEFORE tearing

## FALL INSTALLMENT REMITTANCE COUPON

PARCEL NUMBER 90-03-17-300-004.000-019			Late Payment Penalty: 5% penalty after November 13, 2023, if there is no delinquent amount; 10% penalty for previous delinquency or if payment is made after December 13, 2023	
TAXING UNIT NAME Union	LEGAL DESCRIPTION 17-28-11 40.122 NWSW			
		FALL AMOUNT DUE by November 13, 2023:	\$ 334.78	

GILBERT, KEITH L 1327 LAKELAND CV FORT WAYNE IN 46825-3573

**COUNTY: 90 - Wells** 

Office Phone: (260)824-6512 Pay online at: <u>www.wellscounty.org</u> Pay by phone: (877) 690-3729 Jurisdiction Code: 2438

Remit Payment and Make Check Payable to: Wells County Treasurer 102 W Market, Suite 204 Bluffton IN 46714

# COUNTY: 90 - Wells TAXPAYERS' COPY - KEEP FOR YOUR RECORDS

0001111/0	· · · · · ·					
PARCEL NUM 90-03-17-300-00		duplicate number 1602898	TAX YEAR 2022 Payable 2023	DUE DATES		
TAXING UNIT NAME Union 17-		LEGAL DESCRIPTION 17-28-11 40.122 NWSW		SPRING - May 10, 2023 FALL - November 13, 2023		
DATE OF STATE	MENT: 03/	09/2023	TOTAL DUE FOR 22 PAY 2	23: \$669.56		
	PROPERTY AI	DRESS	ITEMIZED CHARGES	SPRING TOTAL	FALL TOTAL	
500 W, Markle IN 46770		Tax	\$320.83	\$320.83		
PROPERTY TYP	PE E	TOWNSHIP	Delinquent Tax	\$576.40	\$0.00	
Real		Union	Delinquent Penalty	\$57.64	\$0.00	
ACRES	LIT 1% Rate LIT 2% Rat		Other Assessment(OA)	\$13.95	\$13.95	
40.1920	17.47080	4.751800	Delinguent OA Tax	\$27.90	\$0.00	
			Delinquent OA Penalty	\$2.80	\$0.00	
			Fees	\$0.00	\$0.00	
GILBERT, KEITH L 1327 LAKELAND CV FORT WAYNE IN 46825-3573			Adjustments	\$0.00	\$0.00	
			Amount Due	\$999.52	\$334.78	
			Payment Received	(\$664.74)	(\$0.00)	
		Balance Due	\$334.78	\$334.78		

2-9-23\_v2

# **PAYMENT OPTIONS:**

Pay in person: Bring property tax bill to the Treasurer's office - Hours 8 AM to 4:30 PM Monday-Friday.

<u>Pay by mail:</u> Send property tax bill with your payment to Wells County Treasurer, 102 W. Market St., Suite 204, Bluffton, IN 46714. If a receipt is requested, enclose a self-addressed, stamped envelope.

<u>Pay at the following local banks:</u> First Bank of Berne, Farmers & Merchants Bank, First Merchants Bank or 1<sup>st</sup> Source Bank.

Pay Online: Visit www.wellscounty.org for electronic billing. Fees will apply.

Pay by Phone: Call toll-free 1(877) 690-3729 and use Jurisdiction Code: 2438

**IMPORTANT NOTICE:** If your property tax is not escrowed or you paid off your mortgage, pay from this bill!

## WHO DO I CONTACT WITH QUESTIONS

Tax Payments	Treasurer	(260) 824-6512
Deductions & Rates, Address Changes	Auditor	(260) 824-6470
Assessments	Assessor	(260) 824-6476

Payment is considered on time when postmarked on or before the installment due date by the U.S. Post Office. Failure to receive a tax statement does not relieve taxpayer of the responsibility for payments and penalties when delinquent.

**NOTICE:** This tax bill is the only notice you will receive for payment of both installments for your 2022 pay 2023 taxes.




TABLE 4: OTHE	R CHARGES / ADJUS	TMENTS TO THIS PR	OPERTY	TABLE 5: DEDUCT	IONS APPLICABLE TO	) D THIS P <u>ROPERT</u>
TOTAL	1.2752	1.2789	\$576.40	\$671.42	\$95.02	16.49%
SOLID WASTE TOWNSHIP	0.0073 0.0509	0.0069 0.0469	\$3.30 \$23.01	\$3.62 \$24.62	\$0.32 \$1.61	9.70% 7.00%
SCHOOL	0.8851	0.8967	\$400.07	\$470.77	\$70.70	17.67%
COUNTY LIBRARY	0.2576 0.0743	0.2597 0.0687	\$116.44 \$33.58	\$136.34 \$36.07	\$19.90 \$2.49	17.09% 7.42%
TAXING AUTHORITY	TAX RATE 2022	TAX RATE 2023	TAX AMOUNT 2022		TAX DIFFERENCE 2022 - 2023	
			BUTIO <u>N AMOUN</u>	NTS APPLICABI	4	
Upward adjustment due <b>Maximum tax that ma</b>			arges (e.g., reteren	iaum)~	\$45.83 <b>\$949.83</b>	\$45.04 \$1,095.04
Property tax cap (1%, 2					\$904.00 \$45.83	\$1,050.00 \$45.04
D			RTY TAX CAP IN		#00.1.00	¢1.050.00
			ummary of other charge			
5. Total property tax li	iability (see remi	ittance coupon fo			\$576.40	\$641.66
4c. Minus savings due				,	(\$0.00)	(\$0.00)
4b. Minus savings due		ap (see Table 2 at	nd footnotes below	v)	(\$0.00)	(\$29.70)
4. Equals gross tax hat 4a. Minus local proper		5 Delow)			\$576.40 (\$0.00)	\$671.42 (\$29.76)
3a. Multiplied by your 4. Equals gross tax liab		3 holow)			1.2752	1.2789
3. Equals subtotal of n		e of property			\$45,200	\$52,500
2a. Minus deductions					\$0	\$0
2. Equals total gross as					\$45,200	\$52,500
1c. Gross assessed val	lue of all other pro	operty, including p			\$0	\$0
1b. Gross assessed val			l agricultural land		\$45,200	\$52,500
1a. Gross assessed val		property			\$0	\$0
ASSESSED VALUE AND TAX S	SUMMARY	TABLE I: SUN	IMARY OF YOU	IAAES	2021 Pay 2022	2022 Pay 202
Spring installment	due on or befo	•			r before Noven	iber 13, 2023
Legal Description 17-28-11 40.122 NW		ed Mortgage Company			-06196-01	Property Type Real
1327 Lakeland Co Fort Wayne IN 468		Markle IN 46770	Duplicate N		D Number	
Gilbert, Keith L		500 W	03/09/202		00-004.000-019	019 Union
Taxpayer Nam		Address	PROPERTY IN Date of Not		Number	Taxing District

this creates the effective tax cap. For more information, see the back of this document. Information regarding the referendums proposed during the most recent elections can be located online at: www.in.gov/dlgt/referendum-information.

3. If any circumstances have changed that would make you ineligible for a deduction that you have been granted per Table 5 of this tax bill, you must notify the county auditor. If such a change in circumstances has occurred and you have not notified the county auditor, the deduction will be disallowed and you may be liable for taxes and penalties on the amount deducted. 3622 4/4

STATE FORM 53569 (R23 / 12-22) APPROVED BY STATE BOARD OF ACCOUNTS, 2022

TREASURER FORMTS-1A PRESCRIBED BY THE DEPARTMENT OF LOCAL GOVERNMENT FINANCE IC 6-1.1-22-8.1

### NOTICE OF PROPERTY TAX ASSESSMENTS

Name and Address of Taxpayer - The owner and mailing address of the owner of record as of the date of this notice. Date of Notice/Due Date - Date that the property tax bill was mailed and the date by which payment must be made in order to avoid late charges. Property Number (State/Local) - State mandated property number of the taxable real estate and the local parcel number, if applicable. Taxing District - The number assigned by the Department of Local Government Finance to the taxing district in which this property is located.

### TABLE 1: SUMMARY OF YOUR TAXES

Tax Summary - The amounts involved with calculating your real estate property taxes

**Taxes 2021 Pay 2022** – The summary of calculations based on tax rates for taxes payable last year. **Taxes 2022 Pay 2023** – The summary of calculations based on this year's tax rates.

- Tax Relief Credits Credits are determined annually and are used to reduce property tax liabilities applicable to properties in this table.
- Local Property Tax Credits Relief credit generated by the local income tax, which can be used to reduce property tax bills.
- Over 65 Circuit Breaker Credit Credit for a calendar year if homestead qualifies and age, adjusted gross income, homestead assessed value, and other eligibility requirements are met. The credit caps the increase of the homestead property tax liability of credit recipient at two percent (2%).

### TABLE 2: PROPERTY TAX CAP INFORMATION

Property Tax Cap - Property may not be taxed above caps prescribed by law, unless voters approve additional taxes. Those caps are 1% for homesteads, 2% for to the cap is made to reflect the additional expense. This excess revenue is calculated as a separate value and added to the cap figure. This new value is considered your effective property tax cap or the maximum that may be imposed under the cap. Taxpayers should note that the circuit breaker cap amount is the combined cap amount for all classes of property applicable to a parcel.

### TABLE 3: GROSS PROPERTY TAX DISTRIBUTION AMOUNTS APPLICABLE TO THIS PROPERTY

Taxing Authority - The name of the unit levying the taxes.

**Tax Rate 2022** – The tax rate per \$100 of assessed value for this property allocated to each taxing authority for 2022. **Tax Rate 2023** – The tax rate per \$100 of assessed value for this property allocated to each taxing authority for the current year.

Tax Amount 2022 - The amount of taxes for this property allocated to each taxing authority for 2022.

Tax Amount 2023 – The amount of taxes for this property allocated to each taxing authority for the current year.

Tax Difference 2022-2023 – The difference in dollars between current taxes and prior year taxes for each taxing authority.

Percent Difference - The percent change between last year's tax amount and this year's tax amount for each taxing authority.

### TABLE 4: OTHER CHARGES / ADJUSTMENTS TO THIS PROPERTY

Levying Authority - The type of additional charge added to your property tax bill such as sewer, ditch, or other special assessment.

Amount 2022 – The total amount of other charges added to your tax bill in 2022.

Amount 2023 - The total amount of other charges added to your tax bill for the current year.

### **TABLE 5: DEDUCTIONS APPLICABLE TO THIS PROPERTY**

**Type of Deduction** – No deduction is automatic. All must be applied for with the appropriate office by the applicable due date. Various restrictions apply. For more information, call the county auditor at (260) 824-6470 or email <u>auditor@wellscounty.org</u>. Deductions documented in this bill can include, but are not limited to, the following:

- Abatement Deduction for eligible properties where taxes have been lowered or eliminated, generally through the action of the city council or county
- council. (IC 6-1.1-12.1)
- Blind/Disabled Deduction for the blind or disabled. Must supply proof from a doctor or Social Security awards letter. (IC 6-1.1-12-11, 12)
- Enterprise Zone Deduction for eligible properties located within a designated enterprise zone. (IC 6-1.1-12-40)
- Geothermal Deduction for eligible properties using geothermal devices. (IC 6-1.1-12-34, 35.5)
- Homestead Standard Deduction Deduction for owner-occupied primary residence. (IC 6-1.1-12-37)
- Supplemental Standard Deduction Additional deduction for homesteads after the application of the Homestead Standard Deduction. (IC 6-1.1-12-37.5) Mortgage Deduction for mortgaged property for eligible persons. (IC 6-1.1-12-1, 2) [Deduction will no longer apply to tax bills beginning with 2023 Pay 2024]
- Nonprofit Exemption for eligible properties. (IC 6-1.1-10)
- Over 65 Deduction for individuals over 65 years of age; subject to income, residency, and assessed value limits. (IC 6-1.1-12-9, 10.1)
- Veterans Deduction for disabled veterans. Must supply proof of service, honorable discharge, and disability. (IC 6-1.1-12-13, 14, 15)

Amount 2022 - The amount deducted from your bill in 2022 for each benefit. Amount 2023 - The amount deducted from your bill this year for each benefit.

### **Homestead Credits**

Wells County provides local property tax credits for certain taxpayers pursuant to IC 6-3.6-5 and/or 6-1.1-20.4. Taxpayers receiving a local property tax credit will see the credit amount in Box 4A on the Form TS-1A.


Information on the valuation of your property and a copy of the property record card can be obtained from your assessor at (260) 824-6476 or visit http://www.wellscounty.org.

To obtain a review of an assessment, the taxpayer must file an appeal via a Form 130. If the Form 11 is mailed before May 1 of the assessment year, the filing deadline for real property is June 15 of that year. If the Form 11 is mailed after April 30 of the assessment year, the filing deadline for real property is June 15 in the year that the tax statements are mailed. For personal property assessments, the filing deadline is not later than forty-five (45) days after the date of the required notice (Form 11).

NOTE: Failure to file a timely Form 130 can be grounds for dismissal of this appeal. The assessing official who receives an appeal filed by a taxpayer must: (1) immediately forward the notice to the county board; and (2) schedule a preliminary informal meeting with the taxpayer in order to resolve the appeal.

For further instructions on filing an appeal or correction of error, contact your assessor at (260) 824-6476.

Please note that the appeal requires relevant evidence of the true tax value of the property as of the assessment date (January 1, 2023, for mobile homes assessed under IC 6-1.1-7 and January 1, 2022, for real property).



# COMMITMENT FOR TITLE INSURANCE

Issued By

Agents National Title Insurance

Agents National Title Insurance Company 1207 West Broadway Suite C Columbia, MO 65203 Phone 866-483-2763 Fax 573-442-3927 www.agentstitle.com

## NOTICE

**IMPORTANT—READ CAREFULLY:** THIS COMMITMENT IS AN OFFER TO ISSUE ONE OR MORE TITLE INSURANCE POLICIES. ALL CLAIMS OR REMEDIES SOUGHT AGAINST THE COMPANY INVOLVING THE CONTENT OF THIS COMMITMENT OR THE POLICY MUST BE BASED SOLELY IN CONTRACT.

THIS COMMITMENT IS NOT AN ABSTRACT OF TITLE, REPORT OF THE CONDITION OF TITLE, LEGAL OPINION, OPINION OF TITLE, OR OTHER REPRESENTATION OF THE STATUS OF TITLE. THE PROCEDURES USED BY THE COMPANY TO DETERMINE INSURABILITY OF THE TITLE, INCLUDING ANY SEARCH AND EXAMINATION, ARE PROPRIETARY TO THE COMPANY, WERE PERFORMED SOLELY FOR THE BENEFIT OF THE COMPANY, AND CREATE NO EXTRACONTRACTUAL LIABILITY TO ANY PERSON, INCLUDING A PROPOSED INSURED.

THE COMPANY'S OBLIGATION UNDER THIS COMMITMENT IS TO ISSUE A POLICY TO A PROPOSED INSURED IDENTIFIED IN SCHEDULE A IN ACCORDANCE WITH THE TERMS AND PROVISIONS OF THIS COMMITMENT. THE COMPANY HAS NO LIABILITY OR OBLIGATION INVOLVING THE CONTENT OF THIS COMMITMENT TO ANY OTHER PERSON.

## COMMITMENT TO ISSUE POLICY

Subject to the Notice; Schedule B, Part I—Requirements; Schedule B, Part II—Exceptions; and the Commitment Conditions, *Agents National Title Insurance Company*, a Missouri corporation (the "Company"), commits to issue the Policy according to the terms and provisions of this Commitment. This Commitment is effective as of the Commitment Date shown in Schedule A for each Policy described in Schedule A, only when the Company has entered in Schedule A both the specified dollar amount as the Proposed Policy Amount and the name of the Proposed Insured.

If all of the Schedule B, Part I-Requirements have not been met within 60 days after the Commitment Date, this Commitment terminates and the Company's liability and obligation end.

## COMMITMENT CONDITIONS

## 1. **DEFINITIONS**

- (a) "Knowledge" or "Known": Actual or imputed knowledge, but not constructive notice imparted by the Public Records.
- (b) "Land": The land described in Schedule A and affixed improvements that by law constitute real property. The term "Land" does not include any property beyond the lines of the area described in Schedule A, nor any right, title, interest, estate, or easement in abutting streets, roads, avenues, alleys, lanes, ways, or waterways, but this does not modify or limit the extent that a right of access to and from the Land is to be insured by the Policy.

licensees and ALTA members in good standing as of the date of use. All other uses are prohibited. Reprinted under license from the American Land Title Association.



COMMITMENT JACKET

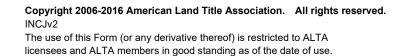
- (c) "Mortgage": A mortgage, deed of trust, or other security instrument, including one evidenced by electronic means authorized by law.
- (d) "Policy": Each contract of title insurance, in a form adopted by the American Land Title Association, issued or to be issued by the Company pursuant to this Commitment.
- (e) "Proposed Insured": Each person identified in Schedule A as the Proposed Insured of each Policy to be issued pursuant to this Commitment.
- (f) "Proposed Policy Amount": Each dollar amount specified in Schedule A as the Proposed Policy Amount of each Policy to be issued pursuant to this Commitment.
- (g) "Public Records": Records established under state statutes at the Commitment Date for the purpose of imparting constructive notice of matters relating to real property to purchasers for value and without Knowledge.
- (h) "Title": The estate or interest described in Schedule A.
- 2. If all of the Schedule B, Part I—Requirements have not been met within the time period specified in the Commitment to Issue Policy, this Commitment terminates and the Company's liability and obligation end.
- 3. The Company's liability and obligation is limited by and this Commitment is not valid without:
  - (a) the Notice;
  - (b) the Commitment to Issue Policy;
  - (c) the Commitment Conditions;
  - (d) Schedule A;
  - (e) Schedule B, Part I—Requirements;
  - (f) Schedule B, Part II—Exceptions; and
  - (g) a counter-signature by the Company or its issuing agent that may be in electronic form.

## 4. COMPANY'S RIGHT TO AMEND

The Company may amend this Commitment at any time. If the Company amends this Commitment to add a defect, lien, encumbrance, adverse claim, or other matter recorded in the Public Records prior to the Commitment Date, any liability of the Company is limited by Commitment Condition 5. The Company shall not be liable for any other amendment to this Commitment.

## 5. LIMITATIONS OF LIABILITY

- (a) The Company's liability under Commitment Condition 4 is limited to the Proposed Insured's actual expense incurred in the interval between the Company's delivery to the Proposed Insured of the Commitment and the delivery of the amended Commitment, resulting from the Proposed Insured's good faith reliance to:
  - (i) comply with the Schedule B, Part I—Requirements;
  - (ii) eliminate, with the Company's written consent, any Schedule B, Part II-Exceptions; or
  - (iii) acquire the Title or create the Mortgage covered by this Commitment.
- (b) The Company shall not be liable under Commitment Condition 5(a) if the Proposed Insured requested the amendment or had Knowledge of the matter and did not notify the Company about it in writing.
- (c) The Company will only have liability under Commitment Condition 4 if the Proposed Insured would not have incurred the expense had the Commitment included the added matter when the Commitment was first delivered to the Proposed Insured.
- (d) The Company's liability shall not exceed the lesser of the Proposed Insured's actual expense incurred in good faith and described in Commitment Conditions 5(a)(i) through 5(a)(iii) or the Proposed Policy Amount.
- (e) The Company shall not be liable for the content of the Transaction Identification Data, if any.
- (f) In no event shall the Company be obligated to issue the Policy referred to in this Commitment unless all of the Schedule B, Part I – Requirements have been met to the satisfaction of the Company.
- (g) In any event, the Company's liability is limited by the terms and provisions of the Policy.





All other uses are prohibited. Reprinted under license from the American Land Title Association.

### 6. LIABILITY OF THE COMPANY MUST BE BASED ON THIS COMMITMENT

- Only a Proposed Insured identified in Schedule A, and no other person, may make a claim under this (a) Commitment.
- (b) Any claim must be based in contract and must be restricted solely to the terms and provisions of this Commitment.
- (c) Until the Policy is issued, this Commitment, as last revised, is the exclusive and entire agreement between the parties with respect to the subject matter of this Commitment and supersedes all prior commitment negotiations, representations, and proposals of any kind, whether written or oral, express or implied, relating to the subject matter of this Commitment.
- The deletion or modification of any Schedule B, Part II-Exception does not constitute an agreement or (d) obligation to provide coverage beyond the terms and provisions of this Commitment or the Policy.
- Any amendment or endorsement to this Commitment must be in writing and authenticated by a person (e) authorized by the Company.
- (f) When the Policy is issued, all liability and obligation under this Commitment will end and the Company's only liability will be under the Policy.

### 7. IF THIS COMMITMENT HAS BEEN ISSUED BY AN ISSUING AGENT

The issuing agent is the Company's agent only for the limited purpose of issuing title insurance commitments and policies. The issuing agent is not the Company's agent for the purpose of providing closing or settlement services.

### **PRO-FORMA POLICY** 8.

The Company may provide, at the request of a Proposed Insured, a pro-forma policy illustrating the coverage that the Company may provide. A pro-forma policy neither reflects the status of Title at the time that the pro-forma policy is delivered to a Proposed Insured, nor is it a commitment to insure.

### 9. ARBITRATION

The Policy contains an arbitration clause. All arbitrable matters when the Proposed Policy Amount is \$2,000,000 or less shall be arbitrated at the option of either the Company or the Proposed Insured as the exclusive remedy of the parties. A Proposed Insured may review a copy of the arbitration rules at http://www.alta.org/arbitration.

IN WITNESS WHEREOF, AGENTS NATIONAL TITLE INSURANCE COMPANY has caused its corporate name and seal to be hereunto affixed by its duly authorized officers, the Commitment to become valid when countersigned by an authorized officer or agent, of the Company.



Attest:

David Townsend, President

Copyright 2006-2016 American Land Title Association. All rights reserved. INCJv2 The use of this Form (or any derivative thereof) is restricted to ALTA licensees and ALTA members in good standing as of the date of use.



Reprinted under license from the American Land Title Association

All other uses are prohibited.

American Land Title Association

Commitment for Title Insurance 2021 v. 01.00 (07-01-2021)



## ALTA COMMITMENT FOR TITLE INSURANCE issued by AGENTS NATIONAL TITLE INSURANCE COMPANY

## NOTICE

**IMPORTANT – READ CAREFULLY:** THIS COMMITMENT IS AN OFFER TO ISSUE ONE OR MORE TITLE INSURANCE POLICIES. ALL CLAIMS OR REMEDIES SOUGHT AGAINST THE COMPANY INVOLVING THE CONTENT OF THIS COMMITMENT OR THE POLICY MUST BE BASED SOLELY IN CONTRACT.

THIS COMMITMENT IS NOT AN ABSTRACT OF TITLE, REPORT OF THE CONDITION OF TITLE, LEGAL OPINION, OPINION OF TITLE, OR OTHER REPRESENTATION OF THE STATUS OF TITLE. THE PROCEDURES USED BY THE COMPANY TO DETERMINE INSURABILITY OF THE TITLE, INCLUDING ANY SEARCH AND EXAMINATION, ARE PROPRIETARY TO THE COMPANY, WERE PERFORMED SOLELY FOR THE BENEFIT OF THE COMPANY, AND CREATE NO EXTRACONTRACTUAL LIABILITY TO ANY PERSON, INCLUDING A PROPOSED INSURED.

THE COMPANY'S OBLIGATION UNDER THIS COMMITMENT IS TO ISSUE A POLICY TO A PROPOSED INSURED IDENTIFIED IN SCHEDULE A IN ACCORDANCE WITH THE TERMS AND PROVISIONS OF THIS COMMITMENT. THE COMPANY HAS NO LIABILITY OR OBLIGATION INVOLVING THE CONTENT OF THIS COMMITMENT TO ANY OTHER PERSON.

## COMMITMENT TO ISSUE POLICY

Subject to the Notice; Schedule B, Part I – Requirements; Schedule B, Part II – Exceptions; and the Commitment <u>Conditions</u>, Agents National Title Insurance Company, a(n) Missouri corporation (the "Company"), commits to issue the Policy according to the terms and provisions of this Commitment. This Commitment is effective as of the Commitment Date shown in Schedule A for each Policy described in Schedule A, only when the Company has entered in Schedule A both the specified dollar amount as the Proposed Amount of Insurance and the name of the Proposed Insured.

If all of the Schedule B, Part I – Requirements have not been met within 180 days after the Commitment Date, this Commitment terminates and the Company's liability and obligation end.

## COMMITMENT CONDITIONS

- 1. DEFINITIONS
  - a. "Discriminatory Covenant": Any covenant, condition, restriction, or limitation that is unenforceable under applicable law because it illegally discriminates against a class of individuals based on personal characteristics such as race, color, religion, sex, sexual orientation, gender identity, familial status, disability, national origin, or other legally protected class.
  - b. "Knowledge" or "Known": Actual knowledge or actual notice, but not constructive notice imparted by the Public Records.
  - c. "Land": The land described in Item 5 of Schedule A and improvements located on that land that by State law constitute real property. The term "Land" does not include any property beyond that described in Schedule A, nor any right, title, interest, estate, or easement in any abutting street, road, avenue, alley, lane, right-of-way, body of water, or waterway, but does not modify or limit the extent that a right of access to and from the Land is to be insured by the Policy.
  - d. "Mortgage": A mortgage, deed of trust, trust deed, security deed, or other real property security instrument, including one evidenced by electronic means authorized by law.
  - e. "Policy": Each contract of title insurance, in a form adopted by the American Land Title Association, issued or to be issued by the Company pursuant to this Commitment.
  - f. "Proposed Amount of Insurance": Each dollar amount specified in Schedule A as the Proposed Amount of Insurance of each Policy to be issued pursuant to this Commitment.
  - g. "Proposed Insured": Each person identified in Schedule A as the Proposed Insured of each Policy to be issued pursuant to this Commitment.
  - h. "Public Records": The recording or filing system established under State statutes in effect at the Commitment Date under which a document must be recorded or filed to impart constructive notice of matters relating to the Title to a purchaser for value without Knowledge. The term "Public Records" does not include any other recording or filing

This page is only a part of a 2021 ALTA Commitment for Title Insurance issued by Agents National Title Insurance Company. This Commitment is not valid without the Notice; the Commitment to Issue Policy; the Commitment Conditions; Schedule A; Schedule B, Part I – Requirements; and Schedule B, Part II – Exceptions; and a counter-signature by the Company or its issuing agent that may be in electronic form.



## American Land Title Association

Commitment for Title Insurance 2021 v. 01.00 (07-01-2021)

- system, including any pertaining to environmental remediation or protection, planning, permitting, zoning, licensing, building, health, public safety, or national security matters.
- i. "State": The state or commonwealth of the United States within whose exterior boundaries the Land is located. The term "State" also includes the District of Columbia, the Commonwealth of Puerto Rico, the U.S. Virgin Islands, and Guam.
- j. "Title": The estate or interest in the Land identified in Item 3 of Schedule A.
- 2. If all of the Schedule B, Part I Requirements have not been met within the time period specified in the Commitment to Issue Policy, this Commitment terminates and the Company's liability and obligation end.
- 3. The Company's liability and obligation is limited by and this Commitment is not valid without:
  - a. the Notice;
    - b. the Commitment to Issue Policy;
    - c. the Commitment Conditions;
    - d. Schedule A;
    - e. Schedule B, Part I Requirements;
    - f. Schedule B, Part II Exceptions; and
    - g. a counter-signature by the Company or its issuing agent that may be in electronic form.
- 4. COMPANY'S RIGHT TO AMEND

The Company may amend this Commitment at any time. If the Company amends this Commitment to add a defect, lien, encumbrance, adverse claim, or other matter recorded in the Public Records prior to the Commitment Date, any liability of the Company is limited by Commitment Condition 5. The Company is not liable for any other amendment to this Commitment.

- 5. LIMITATIONS OF LIABILITY
  - a. The Company's liability under Commitment Condition 4 is limited to the Proposed Insured's actual expense incurred in the interval between the Company's delivery to the Proposed Insured of the Commitment and the delivery of the amended Commitment, resulting from the Proposed Insured's good faith reliance to:
    - i. comply with the Schedule B, Part I Requirements;
    - ii. eliminate, with the Company's written consent, any Schedule B, Part II Exceptions; or
    - iii. acquire the Title or create the Mortgage covered by this Commitment.
  - b. The Company is not liable under Commitment Condition 5.a. if the Proposed Insured requested the amendment or had Knowledge of the matter and did not notify the Company about it in writing.
  - c. The Company is only liable under Commitment Condition 4 if the Proposed Insured would not have incurred the expense had the Commitment included the added matter when the Commitment was first delivered to the Proposed Insured.
  - d. The Company's liability does not exceed the lesser of the Proposed Insured's actual expense incurred in good faith and described in Commitment Condition 5.a. or the Proposed Amount of Insurance.
  - e. The Company is not liable for the content of the Transaction Identification Data, if any.
  - f. The Company is not obligated to issue the Policy referred to in this Commitment unless all of the Schedule B, Part I Requirements have been met to the satisfaction of the Company.
  - g. The Company's liability is further limited by the terms and provisions of the Policy to be issued to the Proposed Insured.
- 6. LIABILITY OF THE COMPANY MUST BE BASED ON THIS COMMITMENT; CHOICE OF LAW AND CHOICE OF FORUM
  - a. Only a Proposed Insured identified in Schedule A, and no other person, may make a claim under this Commitment.
  - b. Any claim must be based in contract under the State law of the State where the Land is located and is restricted to the terms and provisions of this Commitment. Any litigation or other proceeding brought by the Proposed Insured against the Company must be filed only in a State or federal court having jurisdiction.
  - c. This Commitment, as last revised, is the exclusive and entire agreement between the parties with respect to the subject matter of this Commitment and supersedes all prior commitment negotiations, representations, and proposals of any kind, whether written or oral, express or implied, relating to the subject matter of this Commitment.
  - d. The deletion or modification of any Schedule B, Part II Exception does not constitute an agreement or obligation to provide coverage beyond the terms and provisions of this Commitment or the Policy.

This page is only a part of a 2021 ALTA Commitment for Title Insurance issued by Agents National Title Insurance Company. This Commitment is not valid without the Notice; the Commitment to Issue Policy; the Commitment Conditions; Schedule A; Schedule B, Part I – Requirements; and Schedule B, Part II – Exceptions; and a counter-signature by the Company or its issuing agent that may be in electronic form.



## American Land Title Association

### Commitment for Title Insurance 2021 v. 01.00 (07-01-2021)

- e. Any amendment or endorsement to this Commitment must be in writing and authenticated by a person authorized by the Company.
- f. When the Policy is issued, all liability and obligation under this Commitment will end and the Company's only liability will be under the Policy.
- 7. IF THIS COMMITMENT IS ISSUED BY AN ISSUING AGENT

The issuing agent is the Company's agent only for the limited purpose of issuing title insurance commitments and policies. The issuing agent is not the Company's agent for closing, settlement, escrow, or any other purpose.

## 8. PRO-FORMA POLICY

The Company may provide, at the request of a Proposed Insured, a pro-forma policy illustrating the coverage that the Company may provide. A pro-forma policy neither reflects the status of Title at the time that the pro-forma policy is delivered to a Proposed Insured, nor is it a commitment to insure.

## 9. CLAIMS PROCEDURES

This Commitment incorporates by reference all Conditions for making a claim in the Policy to be issued to the Proposed Insured. Commitment Condition 9 does not modify the limitations of liability in Commitment Conditions 5 and 6.

## 10. CLASS ACTION

ALL CLAIMS AND DISPUTES ARISING OUT OF OR RELATING TO THIS COMMITMENT, INCLUDING ANY SERVICE OR OTHER MATTER IN CONNECTION WITH ISSUING THIS COMMITMENT, ANY BREACH OF A COMMITMENT PROVISION, OR ANY OTHER CLAIM OR DISPUTE ARISING OUT OF OR RELATING TO THE TRANSACTION GIVING RISE TO THIS COMMITMENT, MUST BE BROUGHT IN AN INDIVIDUAL CAPACITY. NO PARTY MAY SERVE AS PLAINTIFF, CLASS MEMBER, OR PARTICIPANT IN ANY CLASS OR REPRESENTATIVE PROCEEDING. ANY POLICY ISSUED PURSUANT TO THIS COMMITMENT WILL CONTAIN A CLASS ACTION CONDITION.

## **11.** ARBITRATION

The Policy contains an arbitration clause. All arbitrable matters when the Proposed Amount of Insurance is \$2,000,000 or less may be arbitrated at the election of either the Company or the Proposed Insured as the exclusive remedy of the parties. A Proposed Insured may review a copy of the arbitration rules at <a href="http://www.alta.org/arbitration">http://www.alta.org/arbitration</a>.

AGENTS NATIONAL TITLE INSURANCE COMPANY 1207 West Broadway Ste C, Columbia, MO 65203

MA-

By:\_\_\_\_\_ David Townsend, President

This page is only a part of a 2021 ALTA Commitment for Title Insurance issued by Agents National Title Insurance Company. This Commitment is not valid without the Notice; the Commitment to Issue Policy; the Commitment Conditions; Schedule A; Schedule B, Part I – Requirements; and Schedule B, Part II – Requirements; and Sched



## American Land Title Association

Commitment for Title Insurance 2021 v. 01.00 (07-01-2021)

# Transaction Identification Data, for which the Company assumes no liability as set forth in Commitment Condition 5.e.:

Issuing Agent: Wells County Land Title Co Inc Issuing Office: 116 South Main Street Bluffton, IN 46714 Issuing Office's ALTA® Registry ID: 1122133 Loan ID Number: Commitment Number: 23-178 Issuing Office File Number: 23-178 Property Address: 900 N, Markle, IN 46770 and 500 W, Markle, IN 46770 Revision Number:

## SCHEDULE A

- 1. Commitment Date: December 27, 2023 8:00 AM
- 2. Policy to be issued:
  - (a) 2021 ALTA Owner's Policy Proposed Insured: Proposed Amount of Insurance:
- The estate or interest in the Land at the Commitment Date is: Property 1: fee simple Property 2: fee simple
- 4. The Title is, at the Commitment Date, vested in: Property1: Keith L. Gilbert by warranty deed from Barbara A. Gilbert dated 04/06/2016 and recorded with Wells County Recording Office on 04/19/2016 in Book 156, Page 4. Property2: Keith L. Gilbert by deed from Grantor recorded with Wells County Recording Office.

\$0

 The land is described as follows: The land is described as set forth in Exhibit A attached hereto and made a part hereof.

## WELLS COUNTY LAND TITLE CO INC

116 South Main Street, Bluffton, IN 46714 Telephone: (260) 824-5263

Countersigned by:

Madeline Krill Wells County Land Title Co Inc, License #547700 By:

Marco

AGENTS NATIONAL TITLE INSURANCE COMPANY

1207 West Broadway Ste C, Columbia, MO 65203

David Townsend, President

This page is only a part of a 2021 ALTA Commitment for Title Insurance issued by Agents National Title Insurance Company. This Commitment is not valid without the Notice; the Commitment to Issue Policy; the Commitment Conditions; Schedule A; Schedule B, Part I – Requirements; and Schedule B, Part II – Requirements; and Sched



### American Land Title Association

Commitment for Title Insurance 2021 v. 01.00 (07-01-2021)

## SCHEDULE B, PART I – Requirements

All of the following Requirements must be met:

- 1. The Proposed Insured must notify the Company in writing of the name of any party not referred to in this Commitment who will obtain an interest in the Land or who will make a loan on the Land. The Company may then make additional Requirements or Exceptions.
- 2. Pay the agreed amount for the estate or interest to be insured.
- 3. Pay the premiums, fees, and charges for the Policy to the Company.
- 4. Documents satisfactory to the Company that convey the Title or create the Mortgage to be insured, or both, must be properly authorized, executed, delivered, and recorded in the Public Records.
- 5. Warranty Deed from Keith L. Gilbert to [buyer].

This page is only a part of a 2021 ALTA Commitment for Title Insurance issued by Agents National Title Insurance Company. This Commitment is not valid without the Notice; the Commitment to Issue Policy; the Commitment Conditions; Schedule A; Schedule B, Part I – Requirements; and Schedule B, Part II – Exceptions; and a counter-signature by the Company or its issuing agent that may be in electronic form.



American Land Title Association

Commitment for Title Insurance 2021 v. 01.00 (07-01-2021)

# SCHEDULE B, PART II – Exceptions

Some historical land records contain Discriminatory Covenants that are illegal and unenforceable by law. This Commitment and the Policy treat any Discriminatory Covenant in a document referenced in Schedule B as if each Discriminatory Covenant is redacted, repudiated, removed, and not republished or recirculated. Only the remaining provisions of the document will be excepted from coverage.

The Policy will not insure against loss or damage resulting from the terms and conditions of any lease or easement identified in Schedule A, and will include the following Exceptions unless cleared to the satisfaction of the Company:

- 1. Any defect, lien, encumbrance, adverse claim, or other matter that appears for the first time in the Public Records or is created, attaches, or is disclosed between the Commitment Date and the date on which all of the Schedule B, Part I—Requirements are met.
- 2. Rights or claims of parties in possession not shown by the Public Records.
- 3. Any encroachment, encumbrance, violation, variation, or adverse circumstance affecting the Title that would be disclosed by an accurate and complete land survey of the Land.
- 4. Easements, or claims of easements, not shown by the Public Records.
- 5. Any lien, or right to a lien, for services, labor or material heretofore or hereafter furnished, imposed by law and not shown by the Public Records.
- 6. Taxes or special assessments which are not shown as existing liens by the public records.
- 7. All taxes for the year 2023 and subsequent years, not yet due and payable.

## 8. Parcel 1:

Taxes for the year 2022 and thereafter. Assessed in the names of: Gilbert, Keith L. Parcel No. 90-03-17-300-003.000-019 Assessed Valuations: Land- \$29,500; Improvements- \$0; Exemptions- \$0. Spring 2022 taxes payable 2023 of \$180.28 paid; Fall 2022 taxes payable 2023 of \$180.28 paid. Taxes for the year 2023 payable 2024 are now a lien not yet due and payable. Ditch Assessment in the name of Flat Creek in the amount of \$10.00 paid.

Parcel 2: Taxes for the year 2022 and thereafter. Assessed in the names of: Gilbert, Keith L. Parcel No. 90-03-17-300-004.000-019 Assessed Valuations: Land- \$52,500; Improvements- \$0; Exemptions- \$0. Spring 2022 taxes payable 2023 of \$320.83 paid; Fall 2022 taxes payable 2023 of \$320.83 paid. Taxes for the year 2023 payable 2024 are now a lien not yet due and payable. Ditch Assessment in the name of Flat Creek in the amount of \$27.90 paid.

- 9. Any lease, grants, exceptions or reservations of minerals or mineral rights appearing in the public records.
- 10. Loss or damage arising out of irregularities in the electronic records in the Wells County Recorder's Office.

This page is only a part of a 2021 ALTA Commitment for Title Insurance issued by Agents National Title Insurance Company. This Commitment is not valid without the Notice; the Commitment to Issue Policy; the Commitment Conditions; Schedule A; Schedule B, Part I – Requirements; and Schedule B, Part II – Exceptions; and a counter-signature by the Company or its issuing agent that may be in electronic form.

**Copyright 2021 American Land Title Association. All rights reserved.** The use of this Form (or any derivative thereof) is restricted to ALTA licensees and ALTA members in good standing as of the date of use. All other uses are prohibited. Reprinted under license from the American Land Title Association.



## American Land Title Association

Commitment for Title Insurance 2021 v. 01.00 (07-01-2021)

- 11. The address listed in this Commitment is for informational purposes only. This title insurance commitment only applies to the legal description listed with Schedule C.
- 12. A Judgment Search was made in the names of Keith L Gilbert and no unreleased judgments were found.
- 13. NOTE: Acreage provided is for information purpose only. This commitment should not be construed as insuring the amount of acreage.

This page is only a part of a 2021 ALTA Commitment for Title Insurance issued by Agents National Title Insurance Company. This Commitment is not valid without the Notice; the Commitment to Issue Policy; the Commitment Conditions; Schedule A; Schedule B, Part I – Requirements; and Schedule B, Part II – Exceptions; and a counter-signature by the Company or its issuing agent that may be in electronic form.



## EXHIBIT "A"

The Land referred to herein below is situated in the County of Wells, State of Indiana, and is described as follows:

## Property 1

Part of the Southeast Quarter of the Southwest Quarter of Section 17, Township 28 North, Range 11 East, Union Township, Wells County, Indiana, described as follows:

Starting at the Southwest corner of said Southwest Quarter found per record witness; thence Easterly, 1523.36 feet along the South line of said Southwest Quarter to the Southeast Corner of the 3.14 acre tract described in Deed Record 150 Page 849 which shall be the place of beginning; thence Northeasterly, deflecting left 73 degrees 13 minutes 41 seconds, 1367.89 feet along the East line of said 3.14 acre tract, the East line of the 2.32 acre tract described in Deed Record 155 Page 182 and the East line of the 3.50 acre tract described in Deed Record 149 Page 551 to the North line of the Southeast Quarter of said Southwest Quarter; thence Easterly, deflecting right 73 degrees 23 minutes 53 seconds, 680.39 feet along said North line to the Northeast corner of the Southeast Quarter of said Southwest Quarter to the Southeast Corner of said Southwest Quarter to the Southeast corner of said Southwest Quarter found per record witness; thence Westerly, with an included angle of 87 degrees 04 minutes 31 seconds, 1141.92 feet along the South line of said Southwest Quarter to the place of beginning, containing 27.38 acres more or less.

SUBJECT to: the Right-of-way of Marzane Road, County Road 900 North, a legal open drain known as the "Flat Creek" and rights-of- way and easements of record.

## Property 2

The Northwest Quarter of the Southwest Quarter of Section 17, Township 28 North, Range 11 East, Wells County, Indiana, more particularly described as follows, to-wit: Beginning at the Northwest corner of said Southwest Quarter; thence S 02°-56°-40"E, (bearings in this description are based on an assumed bearing of S 90°-00'W from the South line of said Southwest Quarter), on and along the West line of said Southwest Quarter, being within the right-of-way of County Road #500W, a distance of 1317.55 feet to the Southwest corner of the Northwest Quarter of said Southwest Quarter; thence N 89°-58'E, on and along the South line of said Northwest Quarter, a distance of 1332.3 feet to the Southeast corner of said Northwest Quarter; thence N 02°-56'W, on and along the East line of said Northwest Quarter, a distance of 1309.2 feet to the Northeast corner of said Northwest Quarter; thence N 89°-40'- 30"W, on and along the North line of said Southwest Quarter, a distance of 1333.0 feet to the point of beginning, containing 40.122 acres of land, subject to legal right-of-way for County Road #500W and subject to all easements of record.

This page is only a part of a 2021 ALTA Commitment for Title Insurance issued by Agents National Title Insurance Company. This Commitment is not valid without the Notice; the Commitment to Issue Policy; the Commitment Conditions; Schedule A; Schedule B, Part I – Requirements; and Schedule B, Part II – Exceptions; and a counter-signature by the Company or its issuing agent that may be in electronic form.



			Rev. 12/21		
FACTS	WHAT DOES AGENTS NATIONAL TITLE	INSURANCE DO WITH YOUR PERSO	NAL INFORMATION?		
Why?	Your privacy is important to us. We have developed this policy to describe how we collect, use, share and				
	protect your personal information. Ple	ease read this notice carefully to un	derstand what we do.		
What?	for insurance. This may includ numbers, driver's license num Information about your transa claims	you, your representatives, or other de your social security number, nam ober, or other unique identifiers. actions with us, including informatic t entities, public records and other t	parties related to your application ne, address, financial account on related to your insurance chird-party sources		
How?	All financial companies need to share customers' personal information to run their everyday business. In the section below, we list the reasons financial companies can share their customers' personal information; the reasons Agents National Title Insurance chooses to share; and whether you can limit this sharing.				
Reasons we can shar	e your personal information	Does Agents National Title Insurance share?	Can you limit this sharing?		
For our everyday business purposes –		Yes	No		
such as to provide our services and products to you, to					
respond to your requests and inquiries, to comply with the					
law and industry standards, to respond to court orders and					
legal investigations, or to detect or prevent fraud					
For our marketing purposes – To offer our products and services to you		No	We don't share		
		No	We don't share		
For joint marketing with other financial companies For our affiliates' everyday business purposes -		Yes	No		
information about your transactions and experiences		162	NO		
For our affiliates everyday business purposes –		Νο	We don't share		
Information about your creditworthiness					
For our affiliates to		No	We don't share		
For our nonaffiliates		No	We don't share		
Questions	Call toll free at (866) 483-2763 or priva	cy@incenterms.com.			

12/21

### Page 2

Who we are			
Who is providing this notice?	Agents National Title Insurance		
What we do			
How does Agents National Title	To protect your personal information from unauthorized access and use, we use security		
Insurance protect my	measures that comply with federal law. These measures include computer safeguards a		
information?	secured files and buildings.		
How does Agents National Title	We collect your personal information, for example:		
Insurance collect my personal	<ul> <li>When you interact with us directly or through your attorney, agent, or</li> </ul>		
information?	representative		
	<ul> <li>When you make a claim against your insurance policy</li> </ul>		
	<ul> <li>When we receive it from other entities, such as government entities or public</li> </ul>		
	records providers.		
	We also collect your personal information from others, such as credit bureaus, affiliates, or		
	other companies.		
Why can't I limit all sharing?	Federal law gives you the right to limit only		
	<ul> <li>Sharing for affiliates everyday business purposes – information about your creditworthiness</li> </ul>		
	<ul> <li>Affiliates from using your information to market to you</li> </ul>		
	Sharing for nonaffiliates to market to you		
	State laws and individual companies may give you additional rights to limit sharing.		
Definitions			
Affiliates	Companies related by common ownership or control. They can be financial or nonfinancial companies.		
	Our affiliates include financial companies such as Boston National Title Agency, LLC,		
	companies with BNT in the name, The Closer, and Companies with Incenter in the		
	Name.		
Nonaffiliates	Companies not related by common ownership or control. They can be financial and nonfinancial companies.		
	<ul> <li>Agents National Title Insurance does not share with nonaffiliates so they can</li> </ul>		
	market to you,		
Joint Marketing	A formal agreement between nonaffiliated financial companies that together market		
0	financial products or services to you.		
	<ul> <li>Agents National Title Insurance doesn't jointly market.</li> </ul>		

## Other Important Information

**For Vermont Residents**: We will not disclose information about your creditworthiness to our affiliates and will not disclose your personal information, financial information, credit report, or health information to nonaffiliated third parties to market to you, other than as permitted by Vermont law, unless you authorize us to make those disclosures. Additional information concerning our privacy policies can be found on our website or by calling 1-(866) 483-2763.



116 S. Main St. Bluffton, IN 46714 260-824-5263 P | 260-824-4551 F

# **PRIVACY POLICY**

Title Companies, like other professionals who provide real estate settlement services, are now required by Federal law to inform their clients (customers) of their policies regarding privacy of client information.

We maintain every effort to ensure that unauthorized parties have no access to your information. We do not share information about you or your transaction with ANDREWS & CRELL, P.C. unless they are providing legal services associated with your file, and then only such information as is necessary is provided to them so that they may render services to you. (ANDREWS & CRELL, P.C. is bound by rules of professional conduct which prohibit them from disclosing any information that they acquire as part of their representation of a client.)

# **Types of Nonpublic Personal Information We Collect**

We collect nonpublic personal information about you from the following sources:

- Information we receive from you, such as your personal financial information, your name, address, telephone number, or social security;
- Information about your transactions with us, or others. We receive this information from your lender, accountant, attorney, real estate broker, etc.;
- Information we receive about you that is obtained by us with your authorization; and Information from public records.

# Parties to Whom We Disclose Information

For current and former clients, we do not disclose any nonpublic personal information obtained in the course of our practice to people outside our firm except as agreed to by you or as required or permitted by law. We restrict access to nonpublic personal information about you to people in our firm who need to know that information to provide products or services to you or requested by you or your Lender. We also provide information on a regular basis to our underwriter, AGENTS NATIONAL TITLE INSURANCE COMPANY. for their business purposes. In all such situations, we stress the confidential nature of information being shared.

# Protecting the Confidentiality and Security of Current and Former Clients' Information

We retain records relating to professional services that we provide so that we are better able to assist you with your professional needs and, in some cases, to comply with professional guidelines. In order to guard your nonpublic personal information, we maintain physical, electronic and procedural safeguards that comply with appropriate federal and state regulations and with our professional standards.



116 S. Main St. Bluffton, IN 46714 260-824-5263 P | 260-824-4551 F

# AFFILIATED BUSINESS ARRANGEMENT DISCLOSURE

This disclosure is to give you notice that there is an affiliation by and between Wells County Land Title and Andrews & Crell, P.C.

Because of this relationship, Andrews & Crell, P.C. may receive a financial or other benefit as the result of this referral.

The following services are available:

**Deed Preparation** 

THERE ARE OTHER SERVICE PROVIDERS AVAILABLE WITH SIMILAR SERVICES. YOU ARE FREE TO SHOP AROUND TO DETERMINE THAT YOU ARE RECEIVING THE BEST RATE FOR THESE SERVICES.































Real Estate and Auction Company, Inc.

SCHRADER REAL ESTATE & AUCTION CO., INC. 950 N. Liberty Dr., Columbia City, IN 46725 260-244-7606 or 800-451-2709 SchraderAuction.com

