

INFORMATION BOOKLET



TUESDAY, JULY 1 · 1PM

Held at the Memorial Hall - Hugoton, Kansas

LUND

Call 800.451.2709 SchraderAuction.com

DISCLAIMER:

This information booklet includes information obtained or derived from third-party sources. Although believed to be accurate and from reliable sources, such information is subject to verification and is not intended as a substitute for a prospective buyer's independent review and investigation of the property. Prospective buyers are responsible for completing their own due diligence.

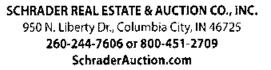
THIS PROPERTY IS OFFERED "AS IS, WHERE IS". NO WARRANTY OR REPRESENTATION, STATED OR IMPLIED, IS MADE CONCERNING THE PROPERTY. Without limiting the foregoing, Owner, Auction Company and Cooperating Broker, and their respective agents and representatives, assume no liability for (and disclaim any and all promises, representations and warranties with respect to) the information and reports contained herein.

Owner: 2717, LLC

Auction Company: Schrader Real Estate and Auction Company, Inc.

Cooperating Broker: The Lund Company







THE LUND COMPANY

120 Regency Parkway, Ste. 116, Omaha, NE 68114 402.548.4006 / 402.981.8831 www.lundco.com

BOOKLET INDEX

- BIDDER REGISTRATION FORM
- LOCATION MAPS
- AERIAL TRACT MAPS & PLAT MAPS
- SOIL MAPS AND SOIL INDEXES
- BUILDINGS & IMPROVEMENTS
- FSA INFORMATION
- TAX STATEMENTS
- WELL & WATER INFORMATION
- TITLE COMMITMENT



- •The subject property is located approximately 1.5 miles south of Moscow, Kansas and approximately 10 miles northeast of Hugoton, Kansas in the counties of Grant and Stevens. The property consists of five non-contiguous parcels of land that covers a five mile wide area, approximately four miles south of Moscow, KS to approximately four miles north of Moscow, KS.
- •The soils on the farm are predominantly Zella loam, Hugoton loam, and Atchison sandy clay loam.
- •The property has good access via Highway 56 and the Highway that runs from Hooker to Moscow. All parcels are accessible by either blacktop or well maintained county roads.
- •The water source for this farm is the Ogallala Aquifer, which underlays the property. This is located in the Groundwater Management District No. 3.

BIDDER PRE-REGISTRATION FORM

MOSCOW, KANSAS TUESDAY, JULY 1, 2014

This form must be received at Schrader Real Estate and Auction Company, Inc., P.O. Box 508, Columbia City, IN, 46725, Fax # 260-244-4431, no later than Tuesday, June 24, 2014

BIDDER INFORMATION

(FOR OFFICE USE ONLY)

| Name | Bidder # |
|--|--|
| Address | |
| City/State/Zip | |
| Telephone: (Res) (0 | |
| My Interest is in Property or Properties # | |
| · · · · · · · · · · · · · · · · · · · | |
| <u>BANKING IN</u> | |
| Check to be drawn on: (Bank Name) | |
| City, State, Zip: | |
| Contact: Phor | ne No: |
| | BOUT THIS AUCTION? ternet □ Radio □ TV □ Friend |
| WOULD YOU LIKE TO BE NOT | IFIED OF FUTURE AUCTIONS? |
| ☐ Regular Mail ☐ E-Mail | |
| Regular Man | • |
| | : |

Signature: _____ Date: _____

Online Auction Bidder Registration 2752± Acres • Moscow, Kansas Tuesday, July 1, 2014

This registration form is for the auction listed above only. The person signing this form is personally responsible for any bids placed on the auction site, whether bidding on behalf of their personal account or on behalf of a corporation or other third party. If you are bidding on behalf of a third party, you are responsible for obtaining the necessary documentation authorizing you to bid on behalf of the third party. Schrader Real Estate and Auction Co., Inc. will look to the herein registered bidder for performance on any bid placed on this auction if you are the successful high bidder.

As the registered bidder, I hereby agree to the following statements: 1. My name and physical address is as follows: My phone number is: 2. I have received the Real Estate Bidder's Package for the auction being held on Tuesday, July 1, 2014 at 1:00 PM. 3. I have read the information contained in the Real Estate Bidder's Package as mailed to me or by reading the documents on the website (www.schraderauction.com) and understand what I have read. 4. I hereby agree to comply with all terms of this sale, including paying all applicable buyer's premiums, and signing and performing in accordance with the Real Estate Purchase Agreement if I am the successful bidder. 5. I understand that Schrader Real Estate and Auction Co., Inc. represent the Seller in this transaction. 6. I am placing a deposit with Schrader Real Estate and Auction Co., Inc. Escrow in the amount of \$. I understand that the maximum bid or combination of bids I place may not exceed an amount equal to ten times the amount of my deposit. My deposit is being conveyed herewith in the form of a cashier's check payable to Schrader Real Estate and Auction, Co., Inc. Escrow or via wire transfer to the escrow account of Schrader Real Estate and Auction, Co., Inc. per the instructions enclosed with the Bidder's Package. I understand that my deposit money will be returned in full if I am not the successful high bidder on any tract or combination of tracts. My bank routing number and bank account number is: ______. (This for return of your deposit money). My bank name and address is:

- 7. **TECHNOLOGY DISCLAIMER:** Schrader Real Estate and Auction Co., Inc., its affiliates, partners and vendors, make no warranty or guarantee that the online bidding system will function as designed on the day of sale. Technical problems can and sometimes do occur. If a technical problem occurs and you are not able to place your bid during the live auction, Schrader Real Estate and Auction Co., Inc., its affiliates, partners and vendors will not be held liable or responsible for any claim of loss, whether actual or potential, as a result of the technical failure. I acknowledge that I am accepting this offer to place bids during a live outcry auction over the Internet *in lieu of actually attending the auction* as a personal convenience to me.
- 8. This document and your deposit money must be received in the office of Schrader Real Estate & Auction Co., Inc. by **4:00 PM**, **Tuesday**, **June 24**, **2014**. Send your deposit via wire transfer and return this form via fax to: **260-244-4431**.

| I understand and agree to the above statements. | |
|--|--|
| WITNESS the following duly authorized signature ar | nd seal: |
| | |
| Registered Bidder's signature | Date |
| Printed Name | _ |
| This document must be completed in full. | |
| Upon receipt of this completed form and your dopassword via e-mail. Please confirm your e-mail a | eposit money, you will be sent a bidder number and ddress below: |
| E-mail address of registered bidder: | |
| Thank you for your cooperation. We hope your onlin you have any comments or suggestions, please send t | 5 5 |

Jordan at 260-229-1904.



Mostly Irrigated Farmland

 Beautiful Home & Farm Headquarters

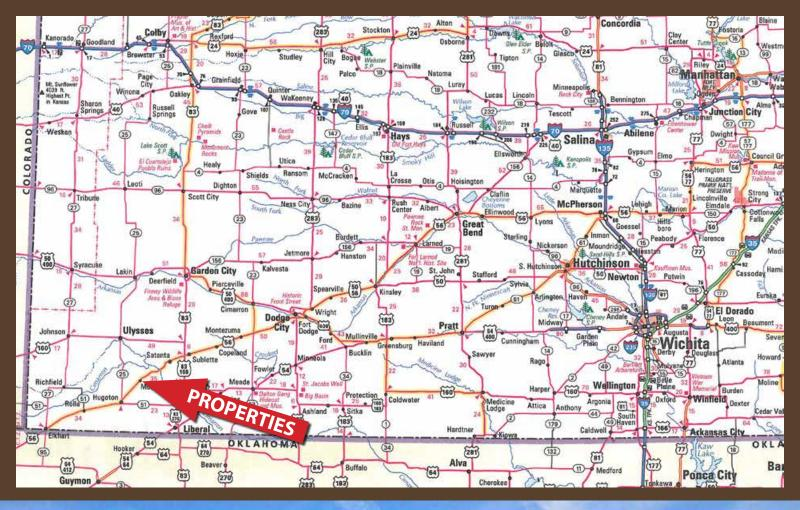
Investment Opportunity



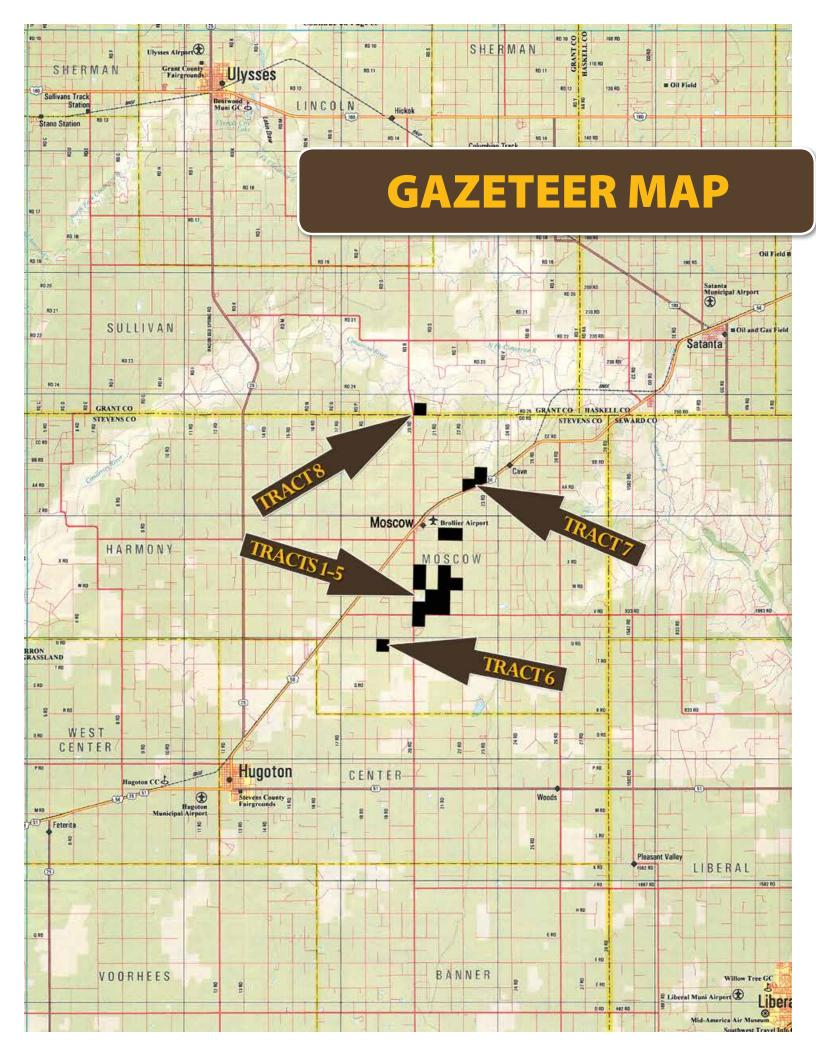
PROPERTY INFORMATION

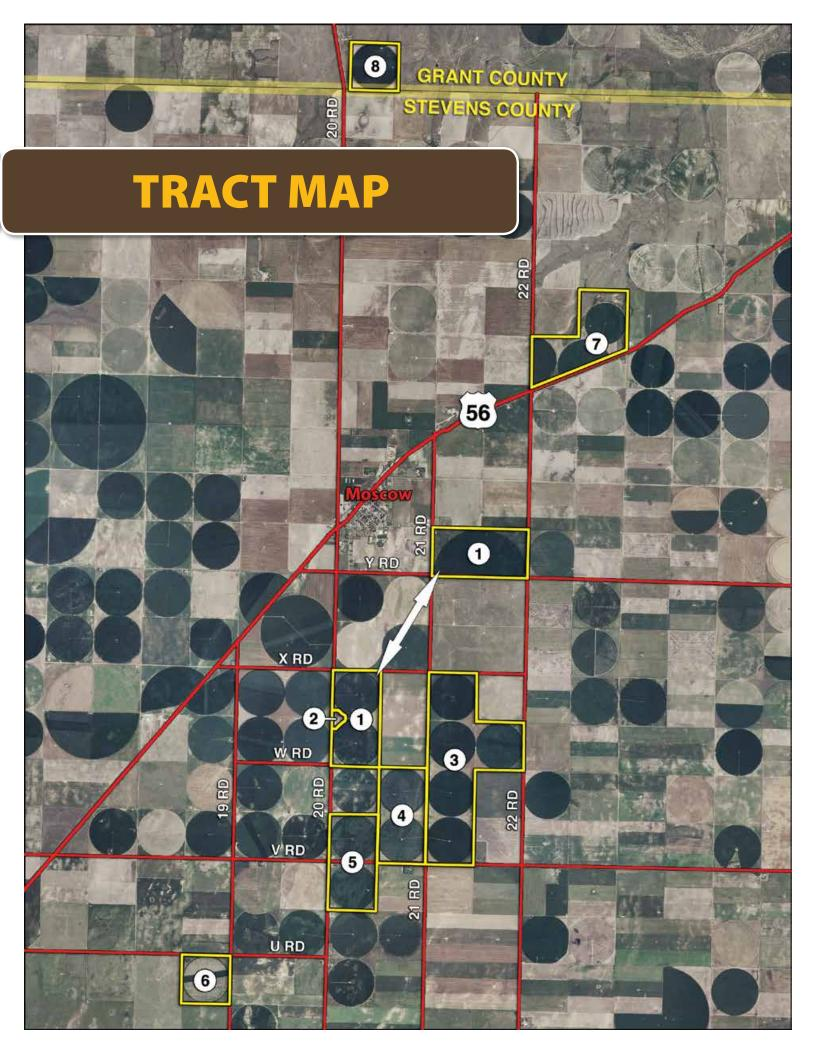
| Property Type | Acres |
|------------------------------|---------|
| Total Gross Acreage | 2,752.0 |
| Cropland | 2,616.0 |
| Irrigated | 2,094.3 |
| Dryland (Farmed/Fallowed) | 443.5 |
| Dryland (Grass) | 113.2 |
| Field Roads, Ditches & Waste | 104.0 |

INFORMATION PROVIDED BY: 2717, LLC

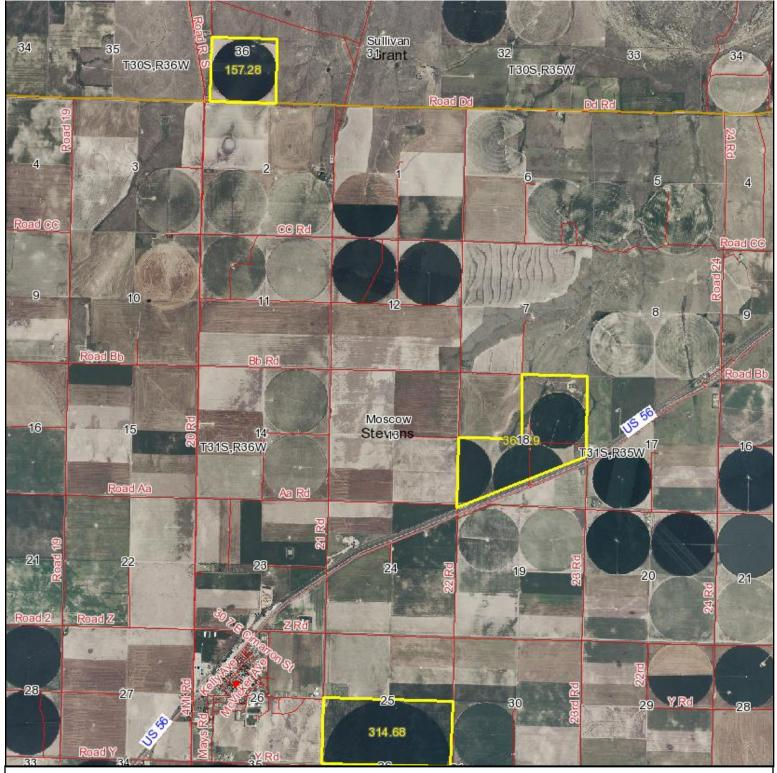








AERIAL MAP-TRACTS 1 (NORTH), 7 & 8



map center: 37° 21' 26.38, 101° 11' 10.36 scale: 53906


Maps provided by:

©AgriData, Inc. 2011 www.AgriDataInc.com 13-31S-36W Stevens County Kansas



12/7/2011

AERIAL MAP - TRACTS 1 - 6



map center: 37° 16' 31.58, 101° 12' 29.26 scale: 32744

Maps provided by:

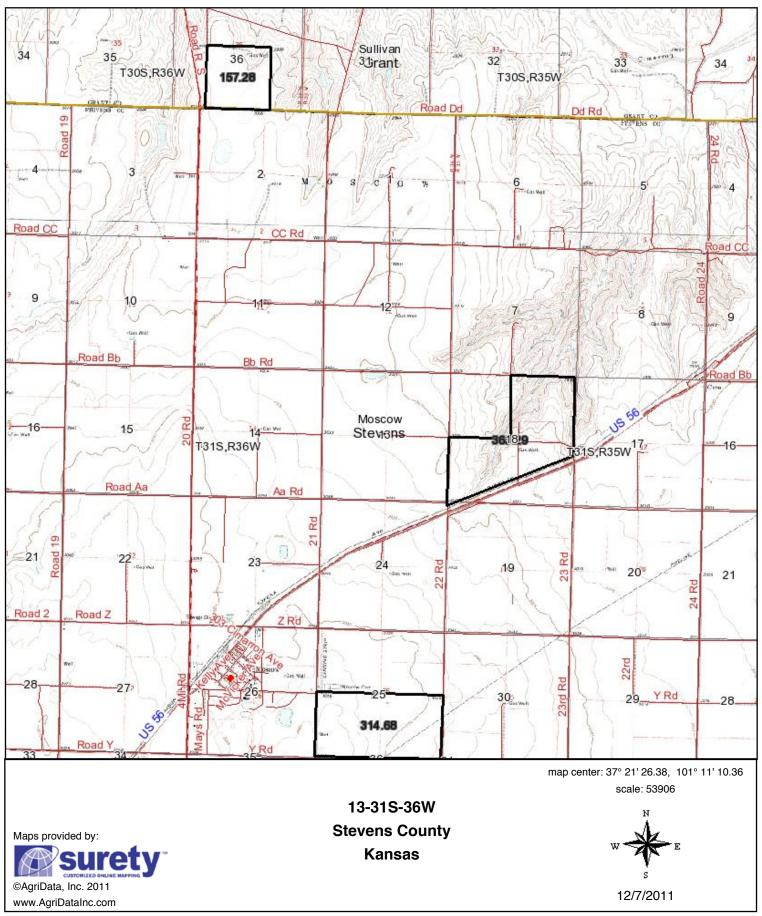
Surety

©AgriData, Inc. 2011 www.AgriDataInc.com 11-32S-36W Stevens County Kansas

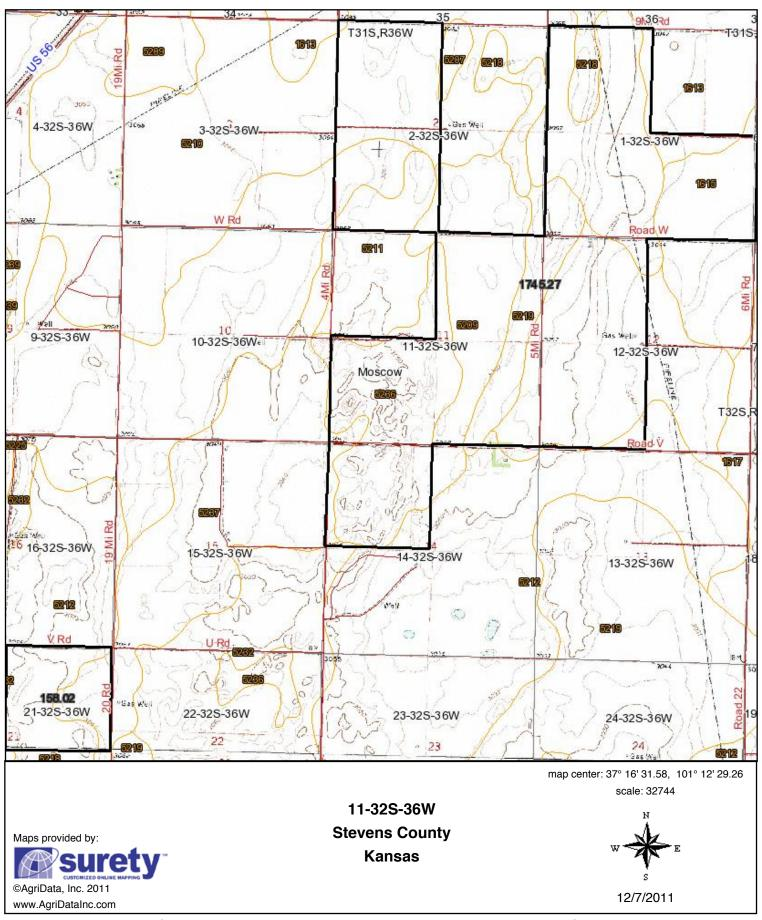


12/7/2011

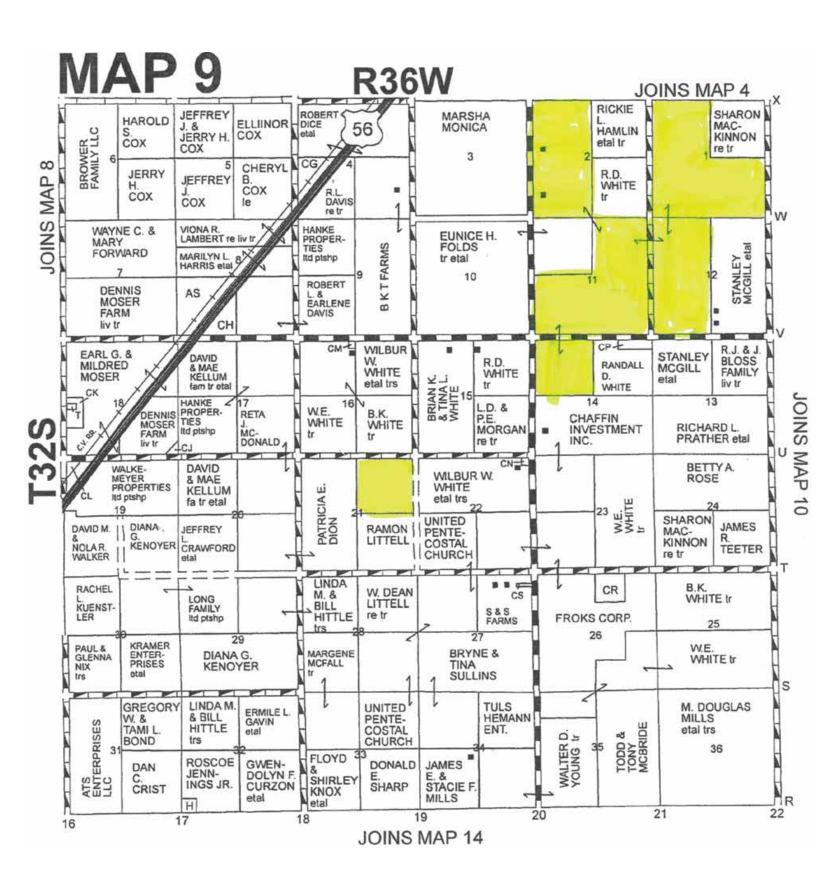
TOPO MAP-TRACTS 1 (NORTH), 7 & 8



TOPO MAP - TRACTS 1 - 6



PLAT MAP - TRACTS 1 - 6



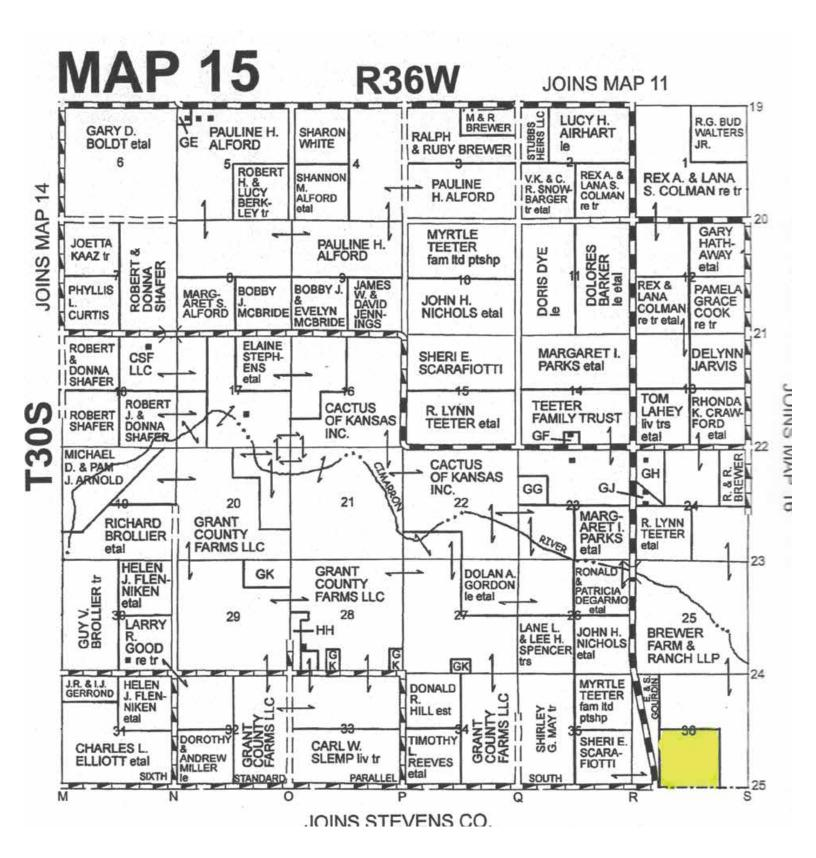
PLAT MAP - TRACT 1 (NORTH)

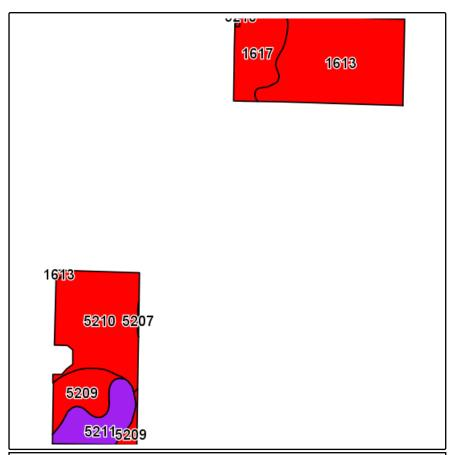


PLAT MAP - TRACT 7



PLAT MAP - TRACT 8





Field borders provided by Farm Service Agency as of 5/21/2008. Soils data provided by USDA and NRCS.



State: Kansas
County: Stevens
Location: 35-31S-36W
Township: Moscow
Acres: 613.2
Date: 9/27/2012






Maps provided by:

www.AgriDataInc.com

Surety

©AgriData, Inc 2012

| Code | Soil Description | | | | Irr Class |
|------|---|-------|-------|------|--------------|
| 1613 | Zella loam, 0 to 1 percent slopes | 234.1 | 38.2% | IIIc | I |
| 5210 | Belfon loam, 0 to 1 percent slopes | 173.4 | 28.3% | IIIc | I |
| 1617 | Hugoton loam, 0 to 1 percent slopes | 78.7 | 12.8% | IIIc | I |
| 5211 | Bigbow fine sandy loam, 0 to 1 percent slopes | 63.8 | 10.4% | IIIe | lle |
| 5209 | Belfon fine sandy loam, 0 to 1 percent slopes | 62.6 | 10.2% | IIIc | I |
| 5207 | Belfon-Canina loams, 0 to 3 percent slopes | 0.6 | 0.1% | IIIc | I |





Maps provided by:



©AgriData, Inc. 2012 www.AgriDataInc.com

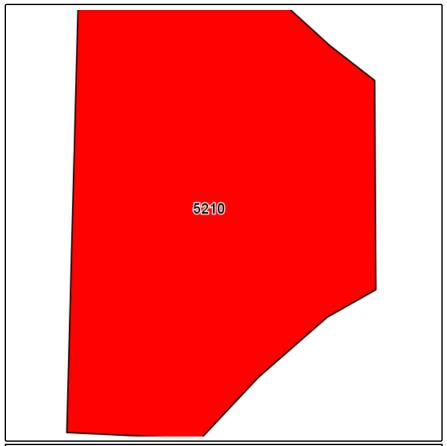
35-31S-36W **Stevens County Kansas**


map center: 37° 18' 15.46, 101° 11' 56.42

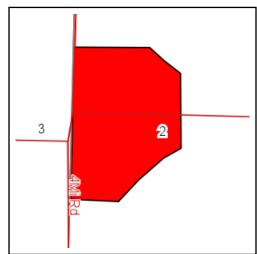
scale: 21037



9/27/2012







State: Kansas
County: Stevens
Location: 2-32S-36W
Township: Moscow
Acres: 10.7
Date: 9/10/2012





Maps provided by:

Surety

©AgriData, Inc 2012

| Code | Soil Description | Acres | l | | - | Irr Class |
|------|------------------------------------|-------|--------|---|------|--------------|
| 5210 | Belfon loam, 0 to 1 percent slopes | 10.7 | 100.0% | - | IIIc | |





Maps provided by:

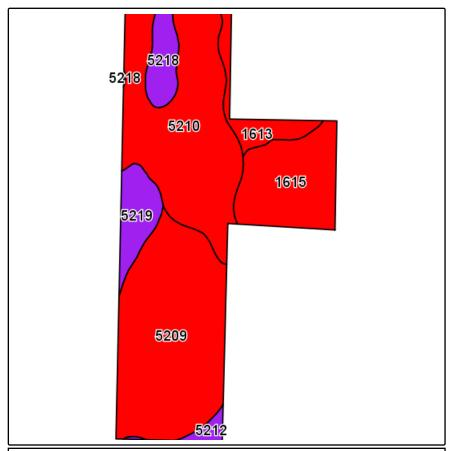


©AgriData, Inc. 2012 www.AgriDataInc.com

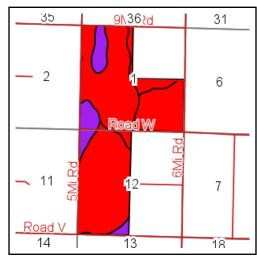
2-32S-36W Stevens County Kansas map center: 37° 17' 34.39, 101° 12' 40.96

scale: 2007





Field borders provided by Farm Service Agency as of 5/21/2008. Soils data provided by USDA and NRCS.



State: Kansas
County: Stevens
Location: 1-32S-36W
Township: Moscow
Acres: 788
Date: 9/10/2012






Maps provided by:

Surety

@AgriData, Inc 2012

www.AgriDataInc.com

| Code | Soil Description | | Percent of field | | | Irr Class |
|------|--|-------|------------------|--|------|--------------|
| 5209 | Belfon fine sandy loam, 0 to 1 percent slopes | 283.4 | 36.0% | | IIIc | I |
| 5210 | Belfon loam, 0 to 1 percent slopes | 260.4 | 33.0% | | IIIc | I |
| 1615 | Hugoton and Zella loams, 0 to 1 percent slopes | 119.2 | 15.1% | | IIIc | I |
| 5219 | Dalhart loamy fine sand, 0 to 3 percent slopes | 44 | 5.6% | | IIIe | lle |
| 1613 | Zella loam, 0 to 1 percent slopes | 37.2 | 4.7% | | IIIc | I |
| 5218 | Dalhart fine sandy loam, 1 to 3 percent slopes | 34.2 | 4.3% | | IIIe | lle |
| 5212 | Bigbow loamy fine sand, 0 to 3 percent slopes | 9.6 | 1.2% | | IIIe | lle |





Maps provided by:

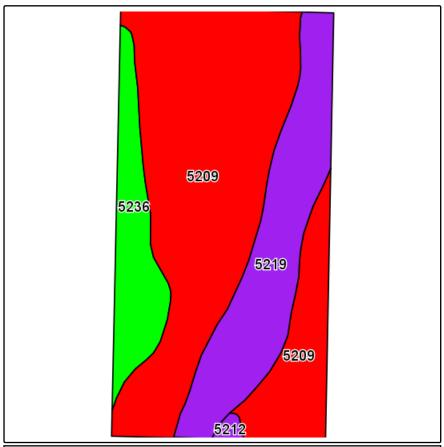


©AgriData, Inc. 2012 www.AgriDataInc.com

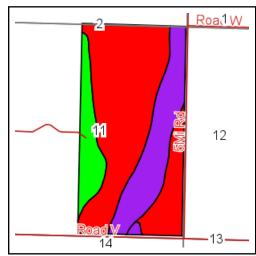
1-32S-36W Stevens County Kansas map center: 37° 17' 9.62, 101° 11' 7.28

scale: 17829





Field borders provided by Farm Service Agency as of 5/21/2008. Soils data provided by USDA and NRCS.



State: Kansas
County: Stevens
Location: 11-32S-36W
Township: Moscow
Acres: 313
Date: 9/10/2012





Maps provided by:

Surety

©AgriData, Inc 2012

| Code | Soil Description | | | _ | Irr Class |
|------|---|-------|-------|-------|--------------|
| 5209 | Belfon fine sandy loam, 0 to 1 percent slopes | 196.5 | 62.8% | IIIc | 1 |
| 5219 | Dalhart loamy fine sand, 0 to 3 percent slopes | 76.2 | 24.3% | IIIe | lle |
| 5236 | Eva-Optima loamy fine sands, 5 to 15 percent slopes | 38.4 | 12.3% | Ve | IIIe |
| 5212 | Bigbow loamy fine sand, 0 to 3 percent slopes | 1.9 | 0.6% | IIIe | lle |





Maps provided by:



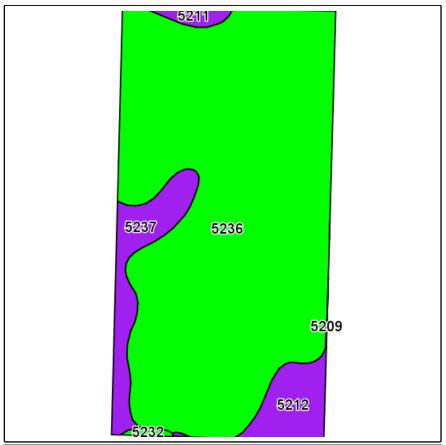
©AgriData, Inc. 2012 www.AgriDataInc.com

11-32S-36W **Stevens County** Kansas

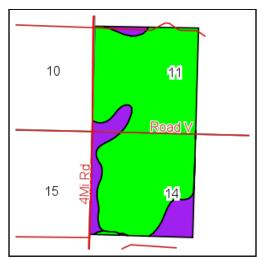
map center: 37° 16' 43.7, 101° 11' 56.76

scale: 8828





Field borders provided by Farm Service Agency as of 5/21/2008. Soils data provided by USDA and NRCS.



State: Kansas
County: Stevens
Location: 11-32S-36W
Township: Moscow
Acres: 311

Date: 9/10/2012






Maps provided by:

Surety

©AgriData, Inc 2012

| Code | Soil Description | | Percent of field | Non-Irr Class | Irr Class |
|------|---|-------|------------------|----------------------|--------------|
| 5236 | Eva-Optima loamy fine sands, 5 to 15 percent slopes | 266.3 | 85.6% | Ve | IIIe |
| 5237 | Forgan loam, 0 to 1 percent slopes | 22.9 | 7.4% | IIIc | llc |
| 5212 | Bigbow loamy fine sand, 0 to 3 percent slopes | 17 | 5.5% | IIIe | lle |
| 5211 | Bigbow fine sandy loam, 0 to 1 percent slopes | 3.6 | 1.2% | IIIe | lle |
| 5232 | Eva loamy fine sand, 1 to 3 percent slopes | 1.1 | 0.3% | IVe | IIIe |
| 5209 | Belfon fine sandy loam, 0 to 1 percent slopes | 0.1 | 0.0% | IIIc | I |





Maps provided by:



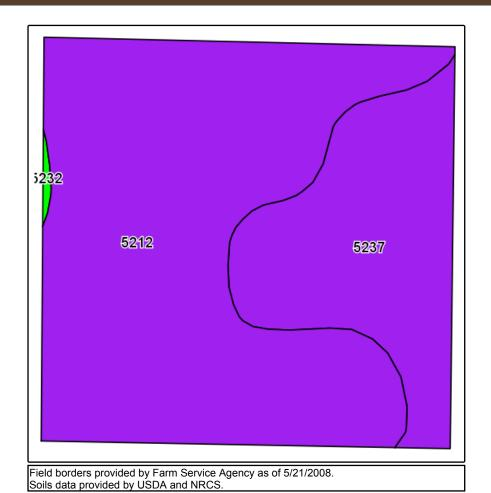
©AgriData, Inc. 2012 www.AgriDataInc.com

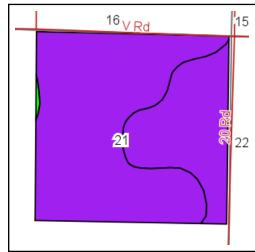
11-32S-36W **Stevens County Kansas**

map center: 37° 16' 17.35, 101° 12' 32.71

scale: 8828







State: Kansas
County: Stevens
Location: 21-32S-36W
Township: Moscow
Acres: 157.8
Date: 9/10/2012






Maps provided by:

©AgriData, Inc 2012 www.AgriDataInc.com

| Code | Soil Description | | Percent of field | - | Irr Class |
|------|---|------|------------------|-------|--------------|
| 5212 | Bigbow loamy fine sand, 0 to 3 percent slopes | 111 | 70.3% | IIIe | lle |
| 5237 | Forgan loam, 0 to 1 percent slopes | 46.3 | 29.4% | IIIc | llc |
| 5232 | Eva loamy fine sand, 1 to 3 percent slopes | 0.5 | 0.3% | IVe | IIIe |





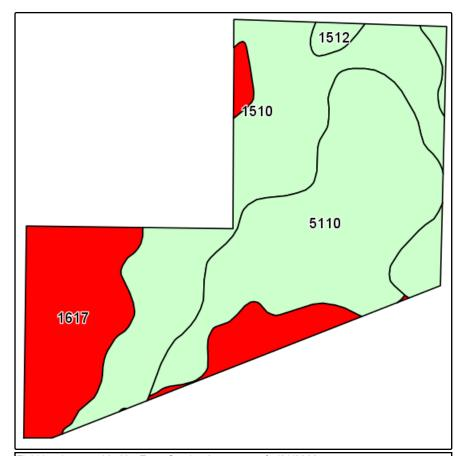
Maps provided by:



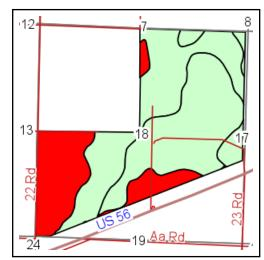
©AgriData, Inc. 2012 www.AgriDataInc.com 21-32S-36W Stevens County Kansas map center: 37° 15' 12.36, 101° 14' 7.07

scale: 4863





Field borders provided by Farm Service Agency as of 5/21/2008. Soils data provided by USDA and NRCS.



State: Kansas
County: Stevens
Location: 18-31S-35W
Township: Moscow
Acres: 354.9
Date: 9/10/2012





Maps provided by:

Surety

©AgriData, Inc 2012

| | | | | s www.A | griDataInc.com | |
|------|---|-------|-------|---------|------------------|--------------|
| Code | Soil Description | | | | Non-Irr Class | Irr Class |
| 1510 | Atchison clay loam, 3 to 6 percent slopes | 130.4 | 36.8% | | IIIe | |
| 5110 | Atchison fine sandy loam, 1 to 3 percent slopes | 128.3 | 36.1% | | IIIe | |
| 1617 | Hugoton loam, 0 to 1 percent slopes | 89 | 25.1% | | IIIc | I |
| 1512 | Atchison loam, 6 to 9 percent slopes | 7.2 | 2.0% | | IIIe | |





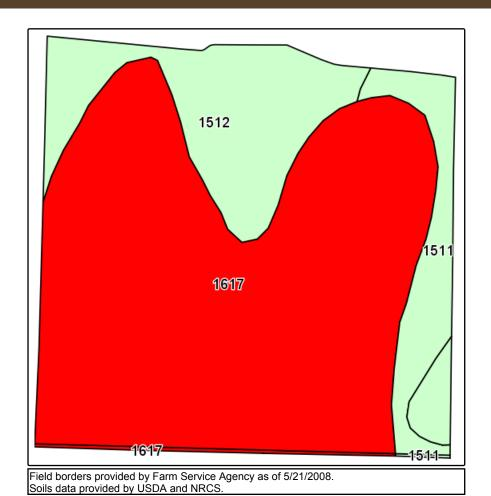
Maps provided by:

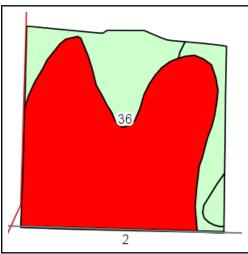


©AgriData, Inc. 2012 www.AgriDataInc.com 18-31S-35W Stevens County Kansas map center: 37° 21' 5.25, 101° 10' 4.95

scale: 8806







State: Kansas
County: Grant
Location: 36-30S-36W
Township: Sullivan
Acres: 153.9
Date: 9/10/2012






Maps provided by:

Surety

@AgriData, Inc 2012

www.AgriDataInc.com

| Code | Soil Description | | Percent of field | Irr class Legend | - | Irr Class |
|------|--------------------------------------|-------|------------------|---------------------|------|--------------|
| 1617 | Hugoton loam, 0 to 1 percent slopes | 109.4 | 71.1% | | IIIc | 1 |
| 1512 | Atchison loam, 6 to 9 percent slopes | 30.7 | 19.9% | | Ille | |
| 1511 | Atchison loam, 1 to 3 percent slopes | 12.6 | 8.2% | | Ille | |
| 1617 | Hugoton loam, 0 to 1 percent slopes | 1.1 | 0.7% | | IIIc | 1 |
| 1511 | Atchison loam, 1 to 3 percent slopes | 0.1 | 0.1% | | Ille | |





Maps provided by:



©AgriData, Inc. 2012 www.AgriDataInc.com

36-30S-36W **Grant County** Kansas

scale: 4607



BUILDINGS & IMPROVEMENTS

Buildings and Improvements

| | Size | Description |
|----------------|--------------|---|
| Storage Shed | 500 sq ft | Small heated storage shed |
| Machine Shed 1 | 11,154 sq ft | Metal with slab foundation (~1993) |
| Machine Shed 2 | 3,058 sq ft | Metal with slab foundation (~1993) |
| Main Dwelling | 2,320 sq ft | Frame, brick veener, on slab with full basement, slate roof (~1983) • 5 Bedrooms – 3 up / 2 down • 3 Bathrooms • Open Floor Plan • Walk-in Closets • Full Basement • 3 Car Attached Garage • Central Air with Gas Heat • Electric AC |
| Holding Pens | 2,820 sq ft | Standard holding pens (~1983) |





FSA INFORMATION

FSA 156 EZ - TRACTS 1 & 2

FARM: 3730

Kansas Stevens U.S. Department of Agriculture Farm Sorvice Agency

Prepared: 4/28/14 11:28 AM

Abbreviated 156 Farm Record

Crop Year: 2014 Page: 3 of 6

DISCLAIMER: This is data extracted from the web farm database. Because of potential messaging failures in MIDAS, this data is not guaranteed to be an accurate and complete representation of data contained in the MIDAS system, which is the system of record for Farm Records.

Tract Number: 1290 Description: W1/2 2-32-36 FAV/WR History

BIA Range Unit Number:

Report ID: FSA-156EZ

Ν

HEL Status: HEL: conservation system is being actively applied

Wetland Status: Wetland determinations not complete

WL Violations:

DCP CRP WBP WRP/EWP Cropland GRP Farmland Cropland Cropland 314.89 300.61 300.61 0.00.00.0 0.0 State Other Effective Double MPL/FWP Conservation Conservation DCP Cropland Cropped 0.0 0.0 300.61 0.0 0.0

| Стор | Base Direct Acroage Yiold | | CC Yleid | CCC-505 CRP Reduction | |
|---------------|------------------------------|-----|-------------|--------------------------|--|
| WHEAT | 9.1 | 42 | 75 | 0.0 | |
| CORN | 246.9 | 121 | 182 | 0.0 | |
| GRAIN SORGHUM | 7.8 | 96 | 61 | 0.0 | |

Total Base Acres: 263.8

Owners: 2717 LLC

Other Producers: None

Tract Number: 1982 Description: \$2.25-31-36 **FAV/WR** History N

BIA Range Unit Number:

HEL Status: HEL: conservation system is being actively applied

Wetland Status: Wotland determinations not complete

WL Violations:

| Farmland | Cropland | DCP Croplano | d d | WBP | WRP/EWP | CRP Cropland | GRP |
|-----------------------|-----------------------|-------------------------|-------------|--------------------------|---------|-----------------|-----|
| 312.3 | 311.05 | 311.05 | | 0.0 | 0.0 | 0.0 | 0.0 |
| State Conservation | Other Conservation | Effective DCP Gropta | | Double Cropped | MPL/FWP | | |
| 0.0 | 0.0 | 311.05 | | 0.0 | 0.0 | | |
| Crop | Base Acreago | Direct Yield | CC Yield | CCC-505 CRP Reduction | | | |
| WHEAT | 15.6 | 41 | 50 | 0.0 | | | |
| CORN | 251.0 | 121 | 187 | 0.0 | | | |
| GRAIN SORG | HUM 16,2 | 83 | 52 | 0.0 | | | |
| Total Base Ac | res: 282.8 | | | | | | |

Owners: 2717 LLC Other Producers: None

TR. 1 N.

FSA 156 EZ - TRACT 3

FARM: 3730

Kansas

U.S. Department of Agriculture

Prepared: 4/28/14 11:28 AM

Stevens

Farm Service Agency

Crop Year: 2014

Report ID: FSA-156EZ

Abbreviated 156 Farm Record

Page: 5 of 6

DISCLAIMER: This is data extracted from the web farm database. Because of potential messaging failures in MIDAS, this data is not guaranteed to be an accurate and complete representation of data contained in the MIDAS system, which is the system of record for Farm Records.

Tract Number: 2682

Description: NW/4 12-32-36

FAV/WR History

BIA Range Unit Number:

N

HEL Status: HEL: conservation system is being actively applied

154.43

Wetland Status: Wetland determinations not complete

Farmland

155.81

154.43

154.43

WL Violations:

CRP

| | DCP |
|----------|----------|
| Cropland | Cropland |

WRP/EWP 0.0

Cropland 0.0

GRP 0.0

| Stato | Other |
|--------------|--------------|
| Conservation | Conservation |
| 0.0 | 0.0 |

Effective Double **DCP Cropland** Cropped

MPL/FWP

|) | 0.0 | |
|---|-----|--|
| | | |

0.0

W8P

0.0

0.0

| Crop | Başç Açroage | Direct Yield | CÇ Yiəld | CCC-505 CRP Reduction |
|---------------|-----------------|-----------------|-------------|--------------------------|
| WHEAT | 13.1 | 41 | 43 | 0.0 |
| CORN . | 124.3 | 112 | 187 | 0.0 |
| GRAIN SORGHUM | 21 | 78 | 36 | 0.0 |

Total Base Acres: 139.5

Owners: 2717 LLC Other Producers: None

Description: W/2 & SE/4 1-32-36

FAV/WR History

BIA Range Unit Number:

Tract Number: 2683

N

HEL Status: HEL: conservation system is being actively applied

WL Violations:

WBP WRP/EWP 0.0 0.0

CRP Cropland 0.0

GRP 0.0

Farmland

Wetland Status: Wetland determinations not complete

Cropland

| 473.08 | 472.03 | | | |
|-----------------------|-----------------------|--|--|--|
| State Conservation | Other Conservation | | | |
| 0.0 | 0.0 | | | |

472.03 Effective OCP Cropland 472.03

Gropland

Double Cropped 0.0

| MPL/FWP |
|---------|
| 0.0 |
| |

| Crap | Basa Acreage | Direct Yfold | CC Yield | CCC-505 CRP Reduction | |
|---------------|-----------------|-----------------|-------------|--------------------------|--|
| WHEAT | 39,0 | 41 | 43 | 0.0 | |
| CORN | 368.9 | 112 | 187 | 0.0 | |
| GRAIN SORGHUM | 6.1 | 76 | 36 | 0.0 | |

Total Base Acres:

414.0

Owners: 2717 LLC

Other Producers: None

FSA 156 EZ - TRACTS 3 (SOUTH) & 4

FARM: 3730

Prepared: 4/28/14 11:28 AM

Crop Year: 2014 Page: 4 of 8

U.S. Department of Agriculture Farm Service Agency

Abbreviated 156 Farm Record

WBP

WBP

DISCLAIMER: This is data extracted from the web farm database. Because of potential messaging failures in MIDAS, this date is not guaranteed to be an accurate and complete representation of data contained in the MIDAS system, which is the system of record for Farm Records.

Tract Number: 2121

Report ID: FSA-156EZ

Kansas

Stevens

Description: E2 11-32-36

FAV/WR

BIA Range Unit Number:

HEL Status: HEL: conservation system is being actively applied

Cropland

Wetland Status: Wetland determinations not complete

WL Violations:

Farmland

CRP Cropland

0.0

CRP

Cropland

0.0

WRP/EWP

WRP/EWP

GRP 0.0

313,65 313.22 313.22 0.0 0.0 Effective Double Stato Other MPL/FWP DCP Cropland Conservation Conservation Cropped 0.0 0.0313.22 0.0 0.0

DCP

Cropland

| Сгор | Basa Acreage | Direct Yleld | CC Yield | CCC-505 CRP Reduction |
|---------------|-----------------|-----------------|-------------|--------------------------|
| WHEAT | 25.3 | 41 | 43 | 0.0 |
| CORN | 239.0 | 112 | 187 | 0.0 |
| GRAIN SORGHUM | 3.9 | 76 | 36 | D, 0 |

Total Base Acros: 268.2

Other Producers: None

Owners: 2717 LLC

Description: SW 12-32-36

FAVAVR History Ν

GRP

0.0

Tract Number: 2122 BIA Range Unit Number;

HEL Status: HEL: conservation system is being actively applied

Wetland Status: Wetland determinations not complete

Cropland

WL Violations:

Farmland

159.56 158.98 158.98 0.0 0.0 Effective Double State Other Conservation Conservation DCP Cropland Cropped MPL/FWP 158.98 0.0 0.0 0.0

ÐÇP

Cropland

| Grop | Base Acreage | Direct Yield | CC Yleid | CCC-505 CRP Reduction | |
|---------------|-----------------|-----------------|-------------|--------------------------|--|
| WHEAT | 13.0 | 41 | 43 | 0.0 | |
| CORN | 123.1 | 112 | 187 | 0.0 | |
| GRAIN SORGHUM | 2.0 | 76 | 36 | 0.0 | |

Total Base Acres: 138.1

Other Producers: None

Owners: 2717 LLC

TR. 3 South

TR. 4

History Ŋ

FSA 156 EZ - TRACTS 5 & 6

MPL/FWP

0.0

FARM: 3730

Kansas

U.S. Department of Agriculture

Prepared: 4/28/14 11:28 AM

Stevens

Farm Service Agency

Crop Year: 2014

Report ID: FSA-156EZ

Abbreviated 156 Farm Record

Page: 2 of 6

OISCLAIMER: This is date extracted from the web farm database. Because of potential messaging failures in MIDAS, this data is not guaranteed to be an accurate and complete representation of data contained in the MIDAS system, which is the system of record for Farm Records.

Description: NE 21-32-36

FAV/WR History Ν

BIA Range Unit Number:

HEL Status: HEL: conservation system is being actively applied

Wetland Status: Wetland determinations not complete

WL Violations:

| | | DCP | | CRP | | |
|----------|----------|----------|-----|---------|----------|-----|
| Farmland | Cropland | Cropland | WBP | WRP/EWP | Cropland | GRP |
| 158.54 | 143.0 | 143.0 | 0.0 | 0.0 | Q.D | 0.0 |

0.0

Other Effective Double State Conservation DCP Croptand Cropped Conservation 143.0 0.0 0.0 0.0

| Crop | Base Acreage | Direct Yield | CC Yield | CCC-505 CRP Reduction |
|-------|-----------------|-----------------|-------------|--------------------------|
| WHEAT | 4.6 | 42 | 75 | 0.0 |
| CORN | 125.9 | 121 | 182 | 0.0 |

Total Base Acres:

GRAIN SORGHUM

4.0 134.5

Other Producers: None

Tract Number: 1269

Description: NW 14-32-36, SW 11-32-36

FAV/WR History N

BIA Range Unit Number:

HEL Status: HEL: conservation system is being actively applied

Watland Status: Wetland determinations not complete

WL Violations: None

| anile | | | |
|-------|--|--|--|
| | | | |
| | | | |

| | | DCP | | | CRP | |
|-----------------------|-----------------------|---------------------------|-------------------|---------|----------|-----|
| Farmland | Cropland | Cropland | WBP | WRP/EWP | Cropland | GRP |
| 314.16 | 305.96 | 305.96 | 0.0 | 0.0 | 60.8 | 0.0 |
| State Conservation | Other Conservation | Effective DCP Cropland | Double Cropped | MPL/FWP | | |
| 0.0 | 0.0 | 245.16 | 0.0 | 0.0 | | |

| Crop | Base | Direct | CC | CCC-505 |
|------|---------|--------|-------|---------------|
| | Acreage | Yield | Yleid | CRP Reduction |
| COPN | 60.4 | 521 | 588 | nn |

Total Base Acres:

Owners: 2717 LLC Other Producers: None

TR. 6

TR. 5

FSA 156 EZ - TRACT 7

FARM: 3730

Kansas U.S. Department of Agriculture

Prepared: 4/28/14 11:28 AM

Stovens

Farm Service Agency

Crop Year: 2014

Report ID: FSA-156EZ

Abbreviated 156 Farm Record

Page: 1 of 6

DISCLAIMER: This is data extracted from the web farm database. Because of potential messaging failures in MIDAS, this data is not guaranteed to be an accurate and complete representation of data contained in the MIDAS system, which is the system of record for Farm Records.

Operator Name

Farm Identifier

Recon Number

2717 LLC

'12 Comb 3100 & 3318

2012 20189 98

Farms Associated with Operator:

None

CRP Contract Number(s): 1181D

| Farmland | Cropland | DCP Cropland | WBP | WRP/EWP | CRP Cropland | GRP | Farm \$tatus | Number of Tracts |
|-----------------------|-----------------------|---------------------------|-------------------|---------|-----------------|-----|-------------------|---------------------|
| 2713.24 | 2615.9 | 2615.9 | 0.0 | 0.0 | 60.8 | 0.0 | Active | 10 |
| State Conservation | Other Conservation | Effective DCP Cropland | Pouble Cropped | MPL/FWP | | | FAV/WR History | |
| 0.0 | 0.0 | 2555.1 | 0.0 | 0.0 | | | N | |

| Сгор | Base Acreage | Direct Yield | CC Yield | CCC-505 CRP Reduction |
|-------------------|-----------------|-----------------|-------------|--------------------------|
| WHEAT | 134.3 | 41 | 47 | 0.0 |
| CORN | 190 8.1 | 117 | 179 | 0.0 |
| GRAIN SORGHUM | 69.1 | 84 | 49 | 0.0 |
| Total Base Acres: | 2111.5 | | | |

Tract Number: 996

Description: SW/4 & E/2 OF 18-31-35

FAV/WR History N

BIA Range Unit Number:

HEL Status: HEL; conservation system is being actively applied

Wetland Status: Wetland determinations not complete

WL Violations: No

| Farmland | Cropland | DCP Cropland | i | WBP | WRP/EWP | CRP Gropland | GRP |
|-------------------------|-----------------------|-------------------------|-------------|--------------------------|---------|-----------------|-----|
| 357.4 | 302.75 | 302.75 | | 0.0 | 0.0 | 0.0 | 0.0 |
| State Conservation (| Other Conservation | Effective DCP Cropia | | Double Cropped | MPL/FWP | | |
| 0.0 | 0.0 | 302.75 | | 0.0 | 0.0 | | |
| Crop | Base Acreage | Direct Yield | CC Yield | CCC-505 CRP Reduction | | | |
| CORN | 242,5 | 121 | 175 | 0.0 | | | |
| GRAIN SORGE | KUM 16,3 | 83 | 27 | 0.0 | | | |

Total Base Acres:

258.6

Owners: 2717 LLC Other Producers: None

FSA 156 EZ - TRACT 8

FARM: 3730

Kansas

U,S. Department of Agriculture

Prepared: 4/28/14 11:28 AM

Stevens

Farm Service Agency

Crop Year: 2014

Report ID: FSA-156EZ

Abbreviated 156 Farm Record

Page: 6 of 6

DISCLAIMER: This is data extracted from the web farm database. Because of potential mossaging failures in MIDAS, this data is not guaranteed to be an accurate and complete representation of data contained in the MIDAS system, which is the system of record for Farm Records.

Tract Number: 2974 BIA Range Unit Number: Description: E/2 SW & W/2 SE 36-30-36

FAV/WR History

HEL Status: HEL: conservation system is being actively applied

N

Wetland Status: Wetland determinations not complete

WL Violations: None

| Farmland | Cropland | DCP Cropland | WBP | WRP/EWP | CRP Cropland | GRP |
|-----------------------|-----------------------|---------------------------|-------------------|---------------------------|-----------------|------|
| 153.87 | 153.87 | 153.87 | 0.0 | 0.0 | 0.0 | 0.0 |
| State Conservation | Other Conservation | Effective DCP Cropland | Double Cropped | M P L/F W P | | |
| 0.0 | 0.0 | 153.87 | 0.0 | 0.0 | | r ga |


| | | Direct | 66 | 0/10 505 |
|-------------------|-----------------|--------|-------------|--------------------------|
| Crop | Base Acreage | Yield | Yleld CC | CCC-505 CRP Reduction |
| WHEAT | 14.6 | 41 | 41 | 0.0 |
| CORN | 128.1 | 121 | 121 | 0.0 |
| GRAIN SORGHUM | 10.7 | 63 | 83 | 0.0 |
| Total Base Acres: | 151,4 | | | |

Owners: 2717 LLC Other Producers: None

FSA MAP - TRACTS 1& 2



Stevens County, Kansas



Common Land Unit
Cropland // Non-cropland Conservation Reserve Program

2-32-36

Map Created July 29, 2013

Farm 3730 Tract 1290

Wetland Determination Identifiors

- Restricted Use Limited Restrictions
- ✓ Limited Restrictions
 ☑ Exampl from Conservation Compliance Provisions


Tract Boundary Section Line 2012 NAIP Imagery

United States Department of Agriculture (USDA) Farm Service Agency (FSA) maps are for FSA Program administration only. This map does not rupresent a legal survey or reflect actual ownership; rather it deplots the Information provided directly from the producer and/or National Agricultural imagery Program (NAIP) integery. The producer accepts the data fasts and assumes all risks associated with its use. USDA-FSA assumes no responsibility for actual or consequential damage incurred as a result of any user's religince on this data outside FSA Programs. Welland Identifiers do not represent the size, shape, or specific datermination of the area. Refer to your original determination (CPA-026 and attached maps) for exact boundaries and determinations or contact USDA Natural Resources Conservation Service (NRCS).

FSA MAP - TRACT 1 NORTH



Stevens County, Kansas



Common Land Unit Cropland // Non-cropland Conscruation Reserve Program

Wetland Dotermination Identifiers

Restricted Use Limited Restrictions

25-31-36

Map Created July 29, 2013

Farm 3730 Tract 1982

Exempt from Conservation Compliance Provisions Tract Boundary Section Line 2012 NAIP Imagery


United States Department of Agriculturo (USDA) Farm Service Agency (FSA) maps are for FSA Program administration only. This map does not represent a legal survey or reflect actual ownership; rather it depicts the information provided directly from the producer and/or National Agricultural imagery Program (NAIP) imagery. The producer accepts the data has let and assumes all risks associated with its see. USDA-FSA assumes no responsibility for actual or consequential damage incurred as a result of any user's reliance on this data outside FSA Programs. Welland Identifiers do not represent the size, shape, or specific determination of the area. Refer to your original determination (CPA-026 and attached maps) for exact boundaries and determinations or contact USDA Natural Resources Conservation Service (NRCS).

FSA MAP - TRACT 3 NORTH



United States Department of

Stevens County, Kansas



Common Land Unit Cropland // Non-cropland Conservation Reserve Program

1-32-36

Map Created July 29, 2013

Wetland Determination Identifiers

- Restricted Use
- Limited Restrictions
- **Exempt from Conservation** Compliance Provisions

Tract Boundary ____ Section Line

2012 NAIP Imagery


Farm 3730 Tract 2683

USDA) Farm Service Agency (FSA) maps are for FSA Program administration only. This map does not represent a logal survey or reflect actual ownership; rather it depicts the information provided directly from the producer and/or National Agricultural imagery. Program (NAIP) imagery. The producer accepts the data as is and assumes all takes associated with its use. USDA-FSA assumes no responsibility for actual or consequential damage incurred as a result of any user's reliance on this data outside FSA Programs. Wetland teachilities do not represent the size, shape, or specific determination. Refer to your original determination (CPA-026 and attached maps) for exect boundaries and determinations or contact USDA Natural Resources Conservation Service (NRCS).

FSA MAP - TRACT 3 SOUTH



Stevens County, Kansas



Wetland Determination Identifiers Restricted Use Limited Restrictions

Exempl from Conservation

Farm 3730 Tract 2682

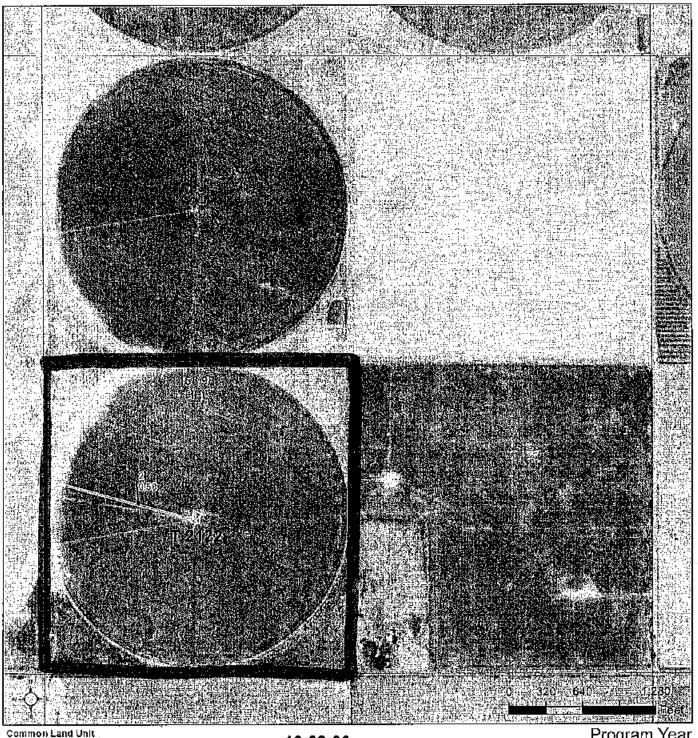
Exempl from Constructions
Compliance Provisions
Section Line 2012 NAIP Imagery fract Boundary

United States Department of Agriculture (USDA) Farm Service Agency (FSA) maps are for FSA Program administration only. This map does not represent a legal survey or reflect actual ownership; rather it depicts the information provided directly from the producer another Nethonal Agricultural Imagery Program (NAIP) imagery. The producer accepts the data has assumed as a second with its use. USDA-FSA assumes no responsibility for actual or consequential damage lucured as a result of any user's reliance on this data outside FSA Programs. Wetland identifiers do not represent the size, shape, or specific determination of the area. Refer to your original determination (CPA-026 and attached maps) for exact boundaries and determinations or contact USDA Natural Resources Conservation Service (NRCS).

FSA MAP - TRACT 3 SOUTH



Stevens County, Kansas



Common Land Unit
Cropland // Non-cropland
Conservation Reserve Program

12-32-36

Program Year Map Croated July 29, 2013

Wetland Determination Identifiers

Vetland Determination

■ Restricted Use

V Limited Restrictions

☑ Exempt from Conservation
 Compliance Provisions

Tract Boundary Section Line

2012 NAIP Imagery

Farm **3730** Tract **2122**


United States Department of Agriculture (USDA) Farm Service Agency (FSA) maps are for FSA Program administration only. This map does not represent a legal survey or reflect actual ownership; rather if depicts the information provided directly from the producer and/or National Agricultural Imagery Program (NAIP) imagery. The producer accepts the data laster and assumes all risks associated with its usa. USDA-FSA assumes no responsibility for actual or consequential damage incurred as a result of any user's minance on this data outside FSA Programs. Waitand Identifiers do not represent the size, shape, or specific determination of the area. Refer to your original determination (CPA-026 and attoched maps) for exact boundaries and determinations or contact USDA Natural Resources Conservation Service (NRCS).

FSA MAP-TRACT 4



Department of Agriculture

Stevens County, Kansas



11-32-36

Map Created July 29, 2013

Farm 3730 Tract 2121

🖟 Conservation Reserve Program Wetland Determination Identifiers

Restricted Use Limited Restrictions

Exempt from Conservation Compliance Provisions

Tract Boundary Section Line


2012 NAIP Imagery

United States Department of Agriculture (USDA) Farm Service Agency (FSA) maps are for FSA Program administration only. This map does not represent a legal survey or reflect actual ownership; rather it depicts the information provided directly from the producer and/or National Agricultural Imagery Program (NAIP) imagery. The producer accepts the data lasts' and assumes all risks associated with its use. USDA-FSA assumes no responsibility for actual or consequential damage incurred as a result of any user's reliance on this data outside FSA Programs. Welland identifiers do not represent the size, shape, or specific determination of the area. Refer to your original determination (CPA-026 and attached maps) for exact boundaries and determinations or contact USDA Natural Resources Conservation Service (NRCS).

FSA MAP - TRACT 5 NORTH



Stevens County, Kansas




United States Department of Agriculture (USDA) Form Service Agency (FSA) maps are for FSA Program administration only. This map does not represent a logal survey or reflect actual ownership; rather if depicts the information provided directly from the producer and/or National Agricultural imagery Program (NAIP) imagery. The producer accepts the data "as is" and assumes all risks associated with its use. USDA-FSA assumes no responsibility for actual or consequential damage incurred as a result of any user's reference on this data outside FSA Programs. Wetland identifiers do not represent the size, shape, or specific determination of the area. Refer to your original determination (CPA-026 and attached maps) for exact boundaries and determinations or contact USDA Natural Resources Conservation Service (NRCS).

FSA MAP - TRACT 5 SOUTH



Stevens County, Kansas



Common Land Unit
Cropland // Non-croptand
Conservation Reserve Program

14-32-36

Map Created July 29, 2013

Farm **3730** Tract **1249**

Wetland Determination Identifiors

■ Restricted Use

V Limited Restrictions

Exempt from Conservation
Compliance Provisions

Tract Boundary Section Line 2012 NAIP Imagery

United States Department of Agriculture (USDA) Farm Service Agency (FSA) maps are for FSA Program administration only. This map does not represent a legal survey or reflect actual ownership; rather it depicts the information provided directly from the producer and/or National Agricultural Imagery Program (NAIP) imagory. The producer accepts the date as is and assumes all risks associated with its use. USDA-FSA assumes no responsibility for actual or consequential deniego incurred as a result of any user's reliance on this data outside FSA Programs. Wotland identifiers do not represent the size, shape, or specific determination of the area. Refer to your original determination (CPA-028 and affached maps) for exact boundaries and determinations or contact USDA Natural Resources Conservation Service (NRCS).

FSA MAP - TRACT 6



Department of

Stevens County, Kansas



Common Land Unit Cropland // Non-cropland Conservation Reserve Program

21-32-36

Map Created July 29, 2013

Wetland Determination Identifiers

Restricted Use Limited Restrictions Exempt from Conservation Compliance Provisions

Tract Boundary ____ Section Line

2012 NAIP Imagery

Farm 3730 Tract 1211

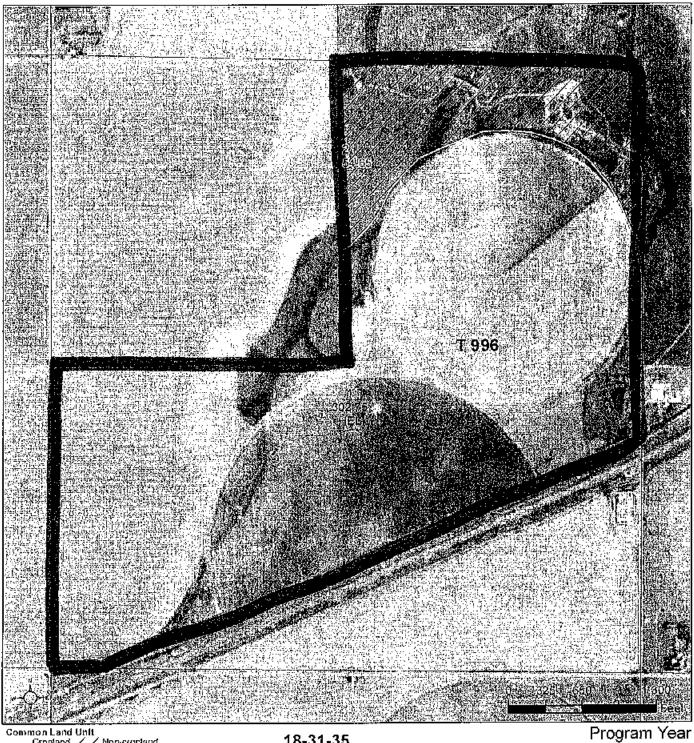
Unlied States Department of Agriculture (USDA) Farm Service Agency (FSA) maps are for FSA Program administration only. This map does not represent a logal survey or reflect actual ownership; rather it depicts the information provided directly from the producer and/or National Agricultural Imagery Program (NAIP) imagery. The producer accepts the data "as is" and assumes all risks associated with its use. USDA-FSA assumes no responsibility for actual or consequential damage incurred as a result of any user's reliance on this data outside FSA Programs. Wetland identifiers do not represent the size, shape, or specific determination of the area. Refer to your original determination (CPA-028 and attached maps) for exact boundaries and determinations or contact USDA Natural Resources Conservation Service (NRCS).

FSA MAP - TRACT 7



United States Department of

Stevens County, Kansas



Cropland / / Non-cropland 🦪 Conservation Reserve Program

18-31-35

Map Croated July 29, 2013

Farm 3730 Tract 996

Wetland Determination Identifiers

Restricted Use Limited Restrictions Exempt from Conservation Compliance Provisions

Tract Boundary Section Line


2012 NAIP Imagory

Unlied States Department of Agriculture (USDA) Farm Service Agoncy (FSA) maps are for FSA Program administration only. This map does not represent a legal survey or reflect actual ownership; rather it depicts the known provided directly from the producer and/or National Agricultural imagery Program (NAIP) imagery. The producer accepts the data assumes all risks associated with its use. USDA-FSA assumes no responsibility for actual or consequential damage incurred as a result of any user's reflance on this data outside FSA Frograms. Wotland (dontifiers do not represent the size, shape, or specific determination of the area. Refer to your original determination (CPA-028 and affached maps) for exact boundaries and determinations or contact USDA Natural Resources Conservation Service (NRCS).

FSA MAP - TRACT 8



Stevens County, Kansas



United States Deparment of Agriculture (USDA) Farm Service Agency (FSA) maps are for FSA Program administration only. This map does not represent a legal survey or reflect actual ownership; rather it depicts the information provided directly from the producer and/or National Agricultural Imagery Program (NAIP) imagery. The producer accepts the data its is and assumes all risks associated with its use. USDA-FSA assumes no responsibility for actual or consequential damage incurred as a result of any user's reliance on this data outside FSA Programs. Welfand identifiers do not represent the size, shape, or specific definitional or the area. Refer to your original determination (CPA-026 and attached maps) for exact boundaries and determinations or contact USDA Natural Resources Conservation Service (NRCS).

TAX STATEMENTS

PROPERTY TAX INFORMATION SHEET

THIS IS NOT A TAX BILL - FOR YOUR INFORMATION ONLY

STEVENS COUNTY TREASURER

Required by K.S.A. 79 2001

Statement: 11530 Tax Year: 2013

Tax Unit: 010

Date: 11/03/2013

TaxPayer:

2717 ње % FIRST NATIONAL BANK BOX 933 HUTCHINSON KS 67504-0913 Property Description:

 ${\rm S02}$, ${\rm T32}$, ${\rm R36W}$, ACRES 157.0 , NW LES ${\rm ROW}$

Prop Addr: 2146 ROAD 20 SEC: 02 TWP: 32 RNG: 36W Parcel ID: 091 02 0 00 00 002 00 A

| | YOUR | ASSESSED VA | LUE | |
|---------------------------|----------------|----------------|--------------|---------------|
| Property Class | 2012 | 2013 | Value Change | % Change |
| AGRICULTURAL FARMSTEAD | 2,946 2,919 | 3,519 3,055 | 573 136 | 19.5% 4.7% |
| Total | 5,865 | 6,574 | 709 | 12.1% |

* The first \$2,300 in residential assessed value is execut from the Statewide UGD Mill Sevy.

| YOUR MIL | L LEVIE | S | | | | YOUR TAXES | | |
|--|--|--|------------------------|------|--|--|---|---|
| Authority | 2012 | 2013 | Percent Change | | 2012 | 2013 | Dollar Change | Percent Change |
| Statewide USD* STATE STEVENS COUNTY USD209 MOSCOW CEMETERY | 20.000 1.500 48.875 16.787 1.667 | 20.000 1.500 55.438 18.355 1.934 | 13.4% 9.3% 16.0% | | 71.30 8.80 286.65 98.46 9.77 | 85.48 9.86 364.45 120.67 12.71 | 14.18 1.06 77.80 22.21 2.94 | 19.9% 12.0% 27.1% 22.6% 30.1% |
| | | | | | | | | |
| | . 1 si | | | ·: . | 1911 | | | |
| | | | | ļ | | | | |
| Total | 88.829 | 97.227 | 9.5% | | 474.98 | 593,17 | | 24.9% |

| | REVENUE FROM PRO | PERTY TAX LEV | /IES | |
|--|--|--|---|--|
| Taxing Authority | From 2012 | From 2013 | Dollar Change | Percent Change |
| Statewide USD* STATE STEVENS COUNTY USD209 MOSCOW CEMETERY | 925,046.86 69,794.77 2,274,160.17 781,100.93 77,560.35 | 751,372.27 56,767.56 2,098,067.06 694,648.59 73,188.09 | -173,674.59 -13,027.21 -176,093.11 -86,452.34 -4,372.26 | -18.8% -18.7% -7.7% -11.1% -5.6% |
| . Others | 5.27 | 7.77 | | 47.4% |
| Total | 4,127,668.35 | 3,674,051.34 | -453,617,01 | -11.0% |

TAX STATEMENT - TRACTS 1 SOUTH & 2

PROPERTY TAX INFORMATION SHEET

THIS IS NOT A TAX BILL - FOR YOUR INFORMATION ONLY

STEVENS COUNTY TREASURER

Required by K.S.A. 79 2001

Statement: 11531 Tax Year: 2013 Tax Unit: 010

Date: 11/03/2013

TaxPayer:

2717 LLC % PIRST NATIONAL BANK BOX 913 HUTCHINSON KS 67504-0913 Property Description:

S02 , T32 , R36W , ACRES 156.0 , SW LES ROW

Prop Addr: 2140 ROAD 20 SEC: 02 TWP: 32 RNG: 36W Parcel ID: 091 02 0 00 00 002 00 B

| | YOUR | ASSESSED V | ALUE | <u> </u> |
|--|--------------------------|---------------------------|-----------------|-----------------------|
| Property Class | 2012 | 2013 | Value Change | % Change |
| COMMERICAL/INDUST AGRICULTURAL PARMSTEAD | 2,625 9,304 12,303 | 2,628 10,300 12,828 | 3 996 525 | 0.1% 10.7% 4.3% |
| Total | 24,232 | 25,756 | 1,524 | 5.3% |

* The first \$2,300 in residential assessed value is exempt from the Statewide USD Mill Devy.

| YOUR MI | LL LEVIE | S | | | YOUR TAXES | | | |
|--|--|--|------------------------|--------------|--|--|--|---|
| Authority | 2012 | 2013 | Percent Change | } | 2013 | 2013 | Dollar Change | Percent Change |
| Statewide USD* STATE STEVENS COUNTY USD209 MOSCOW CEMETERY | 20.000 1.500 48.875 16.787 1.667 | 20.000 1.500 55.438 18.355 1.934 | 13.4% 9.3% 16.0% | i.:: | 438.64 36.35 1,184.34 406.78 40.39 | 469.12 38.63 1,427.86 472.75 49.81 | 30.48 2.28 243.52 65.97 9.42 | 6.9% 6.3% 20.6% 16.2% 23.3% |
| | - 49 - 19 | | | | · | | | |
| | | | | • | | | | |
| OTHERS | | | _ | | .s01 | .01 | | |
| Total | 88.829 | 97.227 | 9.5% | | 2,106.51 | 2,458.18 | | 16.7% |

| | REVENUE FROM PRO | OPERTY TAX LEV | | |
|--|--|--|---|---|
| Taxing Authority | From 2012 | From 2013 | Dollar Change | Percent Change |
| Statewide USD* STATE STEVENS COUNTY USD209 MOSCOW CEMETERY | 925,046.86 69,794.77 2,274.160.17 781,100.93 77,560.35 | 751,372.27 56,767.56 2,098,067.06 694,648.59 73,188.09 | -173,674.59 -13,027.21 -176,093.11 -86,452.34 -4,372.26 | -18.8% 18.7% -7.7% -11.1% -5.6% |
| OTHERS | .:: | 7.77 | | 47,4% |
| Total | 4,327,668.35 | 3,674,051.34 | 453,617.01 | -11.0% |

TAX STATEMENT - TRACT 1 NORTH

PROPERTY TAX INFORMATION SHEET

THIS IS NOT A TAX BILL - FOR YOUR INFORMATION ONLY

STEVENS COUNTY TREASURER

Required by K.S.A. 79-2001

Statement: 11525 Tax Year: 2013 Tax Unit: 010

Date: 11/03/2013

TaxPayer:

2717 LLC % FIRST NATIONAL BANK BOX 913 HUTCHINSON KS 67504-0913 Property Description:

\$25 , $\mathtt{T31}$, $\mathtt{R36W}$, ACRES 153.0 , SW LRS \mathtt{ROW}

SEC: 25 TWP: 31 RNC: 36W Parcel 10: 027 25 0 00 00 004 00 A

| | YOUR | ASSESSED V | ALUE | |
|----------------|-------|------------|--------------|----------|
| Property Class | 2012 | 2013 | Value Change | % Change |
| AGRICULTURAL | 3,009 | 4,143 | 1,134 | 37,7% |
| | | | | |
| Tota1 | 3,009 | 4,143 | 1,134 | 37.7% |

* The first \$2,200 in residential assessed value is exempt from the Statewick USD Mill Levy.

| YOUR M | ILL LEVIE | ES | | YOUR TAXES | | | |
|--|--|---------------------------|------------------------|-------------------------------------|-------------------------------|---|-------------------------|
| Authority | 2012 | 2013 | Percent Change | 201 2 | 2013 | Dollar Change | Percent Change |
| Statewide USD* STATE STEVENS COUNTY USD209 MOSCOW CEMETERY | 20.000 1.500 48.875 16.787 1.667 | 1.500 55,438 18,355 | 13.4% 9.3% 16.0% | 60.1 4.5 147.0 50.5 5.0 | 1 6.21 7 229.68 1 76.04 | 22.68 1.70 82.61 25.53 2.99 | 37.7% 56.2% 50.5% |
| | | | | | | | |
| OTHERS | j | | | | | | |
| OTHERS | | | | | .01 | | 100.0% |
| Total | 88.829 | 97.227 | 9.5% | 2,67,2 | 9 402.81 | | 50.7% |

| | DESIGNATE EDOM DD | ADDDDIE MAN FOR | 7 T T T T | |
|--|--|--|---|--|
| Taxing Authority | REVENUE FROM PR | Prom 2013 | /lES Dollar Change | Percent Change |
| Statewide USD* STATE STEVENS COUNTY USD209 MOSCOW CEMETERY | 925,046.86 69,794.77 2,274,160.17 781,100.93 77,560.35 | 751,372.27 56,767.56 2,098,067.06 694,648.59 73,188.09 | -173,674.59 -13,027.21 -176,093.11 -86,452.34 -4,372.26 | -18.8% -18.7% -7.7% -11.1% -5.6% |
| | # | | | |
| | | | | |
| OTHERS | 5.27 | 7.77 | | 47.1% |
| Total | 4,127,668.35 | 3,674,051.34 | -453,617.01 | -11.0% |

TAX STATEMENT - TRACT 1 NORTH

PROPERTY TAX INFORMATION SHEET

THIS IS NOT A TAX BILL - FOR YOUR INFORMATION ONLY

STEVENS COUNTY TREASURER Required by K.S.A. 79 2001 Statement: 11526 Tax Year: 2013 Tax Unit: 010 Date: 11/03/2013

TaxPayer:

2717 LLC % MIRST NATIONAL BANK BOX 913 HUTCHINSON KS 67504-0913 Property Description:

S25 , T31 , R36W , ACRES 154.0 , SM BES ROW

SEC: 25 TWP: 31 RNG: 36W Parcel 1D: 027 25 0 00 00 004 00 B

| | YOUR | ASSESSED V | ALUE | |
|-----------------|-------|------------|--------------|----------|
| Property Class | 2012 | 2013 | Value Change | % Change |
| AGR EQUI/PURAL. | 3,330 | 1,256 | 936 | 25.1% |
| Total | 3,330 | 4,266 | 936 | 28,1% |

* The first \$2,300 in residential assessed value is exempt from the Statewick USD Mill Lavy.

| YOUR MIL | L LEVIE: | S | : | | YOUR TAXES | 3 | |
|--|--|--|------------------------|--|--|---------------------------------------|---|
| Authority | 2012 | 2013 | Percent Change | 2012 | 2013 | | ercent Change |
| Statewide USD* STATE STEVENS COUNTY USD209 MOSCOW CEMETERY | 20.000 1.500 48.875 16.787 1.667 | 20.000 1.500 55.438 18.355 1.934 | 13.4% 9.3% 16.0% | 66.60 4,99 162.75 55.90 5.55 | 85.32 6.40 236.50 78.30 8.25 | $\frac{1.41}{73.75}$ $\frac{22.40}{}$ | 28.1% 28.3% 45.3% 40.1% 48.6% |
| | | | | | | | |
| OWNED S | | | : | . 4" | | -1 | 00.0% |
| Total | 88.829 | 97.227 | 9.5% | 295.80 | 414.77 | | 40.2% |

| | REVENUE FROM PRO | PERTY TAX LEV | /IES | |
|--|--|--|---|--|
| Taxing Authority | From 2012 | From 2013 | Dollar Change | Percent Change |
| Statewide USD* STATE STEVENS COUNTY USD209 MOSCOW CEMETERY | 925,046.86 69,794.77 2,274,160.17 781,100.93 77,560:35 | 751,372.27 56,767.56 2,098,067.06 694,648.59 73,188.09 | -173,674.59 -13,027.21 -176,093.11 -86,452.34 -4,372.26 | -18.8% -18.7% -7.7% -11.1% -5.6% |
| others | 78- 5.27 | 7.77 | | 47.4% |
| Total | 4,127,668.35 | 3,674,051.34 | -453,617.01 | •11.0% |

PROPERTY TAX INFORMATION SHEET

THIS IS NOT A TAX BILL - FOR YOUR INFORMATION ONLY

STEVENS COUNTY TREASURER Required by K.S.A. 79 2001 Statement: 11527 Tax Year: 2013 Tax Unit: 010

Date: 11/03/2013

TaxPayer:

2717 LLC % FIRST NATIONAL BANK BOX 913 HUTCHINSON KS 67504-0913 Property Description:

801 , T32 , R36W , ACRES 155.0 , NW LES

ROW

SEC: 01 TWP: 32 RNG: 36W Parcel ID: 091 01 0 00 00 002 00 A

| | YOUR | R ASSESSED VA | LUE | |
|----------------|-------|---------------|--------------|----------|
| Property Class | 2012 | 2013 | Value Change | % Change |
| AGRICULTURAL | 2,925 | 3,762 | 837 | 28.6% |
| | | | | |
| Total | 2,925 | 3,762 | 837 | 28.6% |

* The first \$2,300 in residential assessed value is exempt. From the Statewide USD Mil. Lovy.

| YOUR MIL | L LEVIE | S | | | | YOUR TAXES | 3 | |
|--|--|--|------------------------|-----|--|--|---|---|
| Authority | 2012 | 2013 | Percent Change | | 2012 | 2013 | Dollar Change | Percent Change |
| Statewide USD* STATE STEVENS COUNTY USD209 MOSCOW CEMETERY | 20.000 1.500 48.875 16.787 1.667 | 20.000 1.500 55.438 18.355 1.934 | 13.4% 9.3% 16.0% | | 58.50 4:39 142.96 49.10 4.87 | 75.24 5.64 208.56 69.05 7.28 | 16.74 1.25 65.60 19.95 2,41 | 28.6% 28.5% 45.9% 40.6% 49.5% |
| | | | | 114 | · ": | | | |
| , | | | | | :· | | | |
| | | | | | ¹ ·· | | | |
| Total | 88.829 | 97.227 | 9.5% | | 259.82 | 365.77 | | 40.8% |

| | REVENUE FROM PR | OPERTY TAX LEV | | _ |
|--|--|--|---|--|
| Taxing Authority | From 2012 | From 2013 | Dollar Change | Percent Change |
| Statewide USD* STATE STEVENS COUNTY USD209 MOSCOW CEMETERY | 925,046.86 69,794.77 2,274,160.17 781,100.93 77,560.35 | 751,372.27 56,767.56 2,098.067.06 694,648.59 73,188.09 | -173,674.59 -13,027.21 -176,093.11 -86,452.34 -4,372.26 | -18.8% -18.7% -7.7% -11.1% -5.6% |
| OTHERS | 5.27 | 7.77 | | 47.4% |
| Total | 4,127,668.35 | 3,674,051.34 | -453,617.01 | -11,0% |

THIS IS NOT A TAX BILL - FOR YOUR INFORMATION ONLY

Countyworks by Nex-Teen

PROPERTY TAX INFORMATION SHEET

THIS IS NOT A TAX BILL - FOR YOUR INFORMATION ONLY

STEVENS COUNTY TREASURER Required by K.S.A. 79-2001

Statement: 11528
Tax Year: 2013
Tax Unit: 010

Date: 11/03/2013

TaxPayer:

2717 LLC % FIRST NATIONAL BANK BOX 913 HUTCHINSON KS 67504-0913 Property Description:

S01 , T32 , R36W , ACRES 154.0 , SW LES

ROW

SEC: 01 TWP: 32 RNG: 36W Parcel 1D: 091 01 0 00 00 00 002 00 B

| | YOUR | ASSESSED VA | ALUE | |
|----------------|-------|-------------|--------------|----------|
| Property Class | 2012 | 2013 | Value Change | % Change |
| AGRICULTURAL | 2,871 | 3,498 | 627 | 21.8% |
| Total | 2,871 | 3,498 | 627 | 21.8% |

* The Cirst \$2,300 in residential assessed value is exempt from the Statewide USD Mill Devy.

| YOUR MIL | L LEVIE | s | | | Y | OUR TAXE | S | |
|--|--|--|------------------------|---|--|--|--|-------------------|
| Authority | 2012 | 2013 | Percent Change | | 2012 | 2013 | Dollar Change | Percent Change |
| Statewide USD* STATE STEVENS COUNTY USD209 MOSCOW CEMETERY | 20.000 1.500 48.675 16.787 1.667 | 20,000 1,500 55,438 18,355 1,934 | 13.4% 9.3% 16.0% | : | 57.42 4.31 140.32 48.20 4.78 | 69.96 5.25 193.92 64.21 6.76 | 12.54 .94 53.60 16.01 1.98 | 21.8% |
| | | | | | | | | : |
| | | | | | | | | |
| | | | | | | | | • |
| Total | 88.829 | 97,227 | 9.5% | | 255.03 | 340.10 | | 33.4% |

| | REVENUE FROM PR | OPERTY TAX LEV | | |
|--|--|--|---|--|
| Taxing Authority | From 2012 | From 2013 | Dollar Change | Percent Change |
| Statewide USU* STATE STEVENS COUNTY USD209 MOSCOW CEMETERY | 925,046.86 69,794.77 2,274,160.17 781,100.93 77,560.35 | 751,372.27 56,767.56 2,098,067.06 694,648.59 73,188.09 | -173,674.59 -13,027.21 -176,093.11 -86,452.34 -4,372.26 | -18,8% -18,7% -7,7% -11,1% -5,6% |
| | iii . | | | |
| | | | | |
| | | | | |
| | | | | |
| OTHERS | 5.27 | 7.77 | | 47.4% |
| Total | 4,127,668.35 | 3,674,051.34 | -453,617.01 | ·11.0% |

THIS IS NOT A TAX BILL - FOR YOUR INFORMATION ONLY

CountyWouks by Nex-Tech

PROPERTY TAX INFORMATION SHEET

THIS IS NOT A TAX BILL - FOR YOUR INFORMATION ONLY

STEVENS COUNTY TREASURER

Required by K.S.A. 79-2001

Statement: 11529 Tax Year: 2013

Tax Unit: 010

Date: 11/03/2013

TaxPayer:

2717 LLC % FIRST NATIONAL BANK BOX 913 HUTCHINSON KS 67504-0913 Property Description:

\$01 , T32 , R36W , ACRES 152.0 , SE LES

SEC: 01 TWP: 32 RNG: 36W Parcel ID: 091 01 0 00 00 002 00 C

| | | YOUR | ASSESSED V | ALUE | |
|----------------|-----|-------|------------|--------------|----------|
| Property Class | | 2012 | 2013 | Value Change | % Change |
| AGRICULTURAL | :-: | 3,327 | 4,617 | 1,290 | 38.8% |
| Total | | 3,327 | 4,617 | 1,290 | 38.8% |

* The first \$2,300 in residential assessed value is except from the Statewide USD Mill Levy.

| YOUR I | MILL LEVIE | S | | YOUR TAXES | | | | |
|--|--|--|------------------------|------------|--|--|---|---|
| Authority | 2012 | 2013 | Percent Change | | 2012 | 2013 | Dollar Change | Percent Change |
| Statewide USD* STATE STEVENS COUNTY USD209 MOSCOW CEMETHRY | 20.000 1.500 48.875 16.787 1.667 | 20.000 1.500 55.438 18.355 1.934 | 13,4% 9.3% 16,0% | | 66.54 4.99 162.60 55.85 5.55 | 92.34 6.93 255.96 84.75 8.92 | 25.80 1.94 93.35 28.90 3.37 | 38.8% 38.9% 57.4% 51.7% 60.7% |
| : | . j. ' | | | نب | ii. | | | |
| | | | | :" | | | | |
| | | | | | | | | |
| Total | 88.829 | 97.227 | 9.5% | | 295.53 | 448.90 | | 51.9% |

| | REVENUE FROM PROPERTY TAX LEVIES | | | | | | |
|--|--|--|---|--|--|--|--|
| Taxing Authority | From 2012 | From 2013 | Dollar Change | Percent Change | | | |
| Statewide USD* STATE STEVENS COUNTY USD209 MOSCOW CEMETERY | 925,046.86 69,794.77 2,274,160.17 781,100.93 74,560.35 | 751,372.27 56,767.56 2,098,067.06 694,648.59 73,188.09 | -173,674.59 -13,027.21 -176,093.11 -86,452.34 -4,372.26 | -18.8% -18.7% -7.7% -11.1% -5.6% | | | |
| | | | | | | | |
| | | | | | | | |
| OTHERS | 5,27 | 7,77 | | 47.4% | | | |
| Total | 4,127,668.35 | 3,674,051.34 | -453,617.01 | -11.0% | | | |

PROPERTY TAX INFORMATION SHEET

THIS IS NOT A TAX BILL - FOR YOUR INFORMATION ONLY

STEVENS COUNTY TREASURER

Required by K.S.A. 79-2001

Statement: 11535 Tax Year: 2013 Tax Unit: 010

Date: 11/03/2013

TaxPayer:

2717 LLC % FIRST NATIONAL BANK BOX 913 HUTCHINSON KS 67504-0913 Property Description:

\$12 , T32 , R36W , ACRES 157.0 , NW DES

ROW

SEC: 12 TWP: 32 RNG: 36W Parcel ID: 091 12 0 00 00 002 00 A

| - · · · · · | YOUR | ASSESSED V | ALUE | |
|----------------|-------|------------|--------------|----------|
| Property Class | 2012 | 2013 | Value Change | % Change |
| AGRICULTURAL | 2,745 | 4,212 | 1,467 | 53.4% |
| Total | 2,745 | 4,212 | 1,467 | 53.4% |

- The first \$2,300 in residential assessed value is exempt from the Statewide USD Mill Levy.

| YOUR MILL | LEVIE | ES | | | Y | OUR TAXE: | 3 | |
|--|--|--|------------------------|----|--|--|---|---|
| Authority | 2012 | 2013 | Percent Change | | 2012 | 2013 | Dollar Change | Percent Change |
| Statewide USD* STATE STEVENS COUNTY USD209 MOSCOW CEMETERY | 20.000 1.500 48.875 16.787 1.667 | 20.000 1.500 55.438 18.355 1,934 | 13.4% 9.3% 16.0% | · | 54.90 4.12 134.16 46.08 4.58 | 84.24 6.32 233.50 77.31 8.15 | 29.34 2.20 99.34 31.23 3.57 | 53.4% 53.4% 74.0% 67.8% 77.9% |
| | : !" | | | | | | | |
| | i.e | | : | | | | | |
| |] | | | | ::. | | | |
| Tota1 | 88.829 | 97.227 | 9.5% | ٠. | 243.84 | 409.52 | | 67.9% |

| | REVENUE FROM PRO | OPERTY TAX LEV | | Tanaan t |
|--|--|--|---|--|
| Taxing Authority | From 2012 | From 2013 | Dollar Change | Percent Change |
| Statewide USD* STATE STEVENS COUNTY USD209 MOSCOW CEMETERY | 925,046.86 69,794.77 2,274,160.17 781,100.93 77,560.35 | 751,372.27 56,767.56 2,098,067.06 694,648.59 73,188.09 | -173,674.59 -13,027.21 -176,093.11 -86,452.34 -4,372.26 | -18.8% -18.7% -7.7% -11.1% -5.6% |
| | | | | |
| OTHERS | ∵ 5.27 | 7.77 | | 47.4% |
| Total | 4,127,668.35 | 3,674,051.34 | -453,617.01 | ₹0.12° |

PROPERTY TAX INFORMATION SHEET

THIS IS NOT A TAX BILL - FOR YOUR INFORMATION ONLY

STEVENS COUNTY TREASURER

Required by K.S.A. 79 2001

Statement: 11536 Tax Year: 2013 Tax Unit: 010

Date: 11/03/2013

TaxPayer:

2717 LLC % FIRST NATIONAL BANK BOX 913 HUTCHINSON KS 67504-0913 Property Description:

812 , 932 , 836W , ACRES 155.0 , SW LES

SEC: 12 TWP: 32 RNG: 36W Parcel ID: 091 12 0 00 00 092 00 B

| | YOUR | ASSESSED | VALUE | |
|----------------|---------|----------|--------------|----------|
| Property Class | 2012 | 2013 | Value Change | % Change |
| AGRICULTURAL | 4,878 | 6,408 | 1,530 | 31,4% |
| | *** *** | | | |
| Total | 4,878 | 6,408 | 1,530 | 31.4% |

^{*} The first \$2,300 in residential assessed value is exempt from the Statewide USD Mill Levy.

| YOUR MIL | L LEVIE | S | | | | YOUR TAXES | 3 | |
|--|--|--|-------------------|----|--|---|--|---|
| Authority | 2012 | 2013 | Percent Change | | 2012 | 2013 | Dollar Change | Percent Change |
| Statewide USD* STATE STEVENS COUNTY USD209 MOSCOW CRMETERY | 20.000 1.500 48.875 16.787 1.667 | 20.000 1,500 55.438 18.355 1.934 | | | 97.56 7.32 238.41 81.89 8.13 | 128.16 9.61 355.25 117.62 12.39 | 30.60 2.29 116.84 35.73 4.26 | 31.4% 31.3% 49.0% 43.6% 52.4% |
| | | | | | | | | |
| | | | | .: | | | | |
| Total | 881829 | 97.227 | 9.5% | | 433.31 | 623.03 | | 43.8% |

| | REVENUE FROM PR | OPERTY TAX LEV | | |
|--|--|--|---|--|
| Taxing Authority | From 2012 | From 2013 | Dollar Change | Fercent Change |
| Statewide USD* STATE STEVENS COUNTY USD209 MOSCOW CEMETERY | 925,046.86 69,794.77 2,274,160.17 781,100.93 77,560.35 | 751,372,27 56,767.56 2,098,067.06 694,648.59 73,188.09 | -173,674.59 -13,027.21 -176,093.11 -86,452.34 -4,372.26 | -18.8% -18.7% -7.7% -11.1% -5.6% |
| OTHERS | | 7.77 | | 47.4% |
| Total | 4,127,668.35 | 3,674,051.34 | -453,617.01 | -11.0% |

THIS IS NOT A TAX BILL - FOR YOUR INFORMATION ONLY

TAX STATEMENT - TRACT 4 NORTH

PROPERTY TAX INFORMATION SHEET

THIS IS NOT A TAX BILL - FOR YOUR INFORMATION ONLY

STEVENS COUNTY TREASURER

Required by K.S.A. 79 2001

Statement: 11532 Tax Year: 2013

Tax Unit: 010 Date: 11/03/2013

TaxPayer:

2717 LLC % FIRST NATIONAL BANK BOX 913 HUTCHINSON KS 67504-0913 Property Description:

 $\mathtt{S12}$, $\mathtt{T32}$, $\mathtt{R36W}$, $\mathtt{ACRUS}~\mathtt{157.0}$, NE LES

ROW

SEC: 11 TWP: 32 RNG: 36W Parcol to: 091 11 0 00 00 00 001 00 A

| ·· | YOUR | ASSESSED | VALUE | |
|----------------|-------|----------|--------------|----------|
| Property Class | 2012 | 2013 | Value Change | % Change |
| AGRICULTURAL | 4,437 | 5,862 | 1,425 | 32.1% |
| Total | 4,437 | 5,862 | 1,425 | 32.1% |

* The limst \$2,300 in residential assessed value is exempt from the Statewide USD Mill Levy.

| YOUR MIL: | L LEVIE | S | | YOUR TAXES | | | |
|--|--|--|------------------------|--|---|--|---|
| Authority | 2012 | 2013 | Percent Change | 2012 | 2013 | Dollar Change | Percent Change |
| Statewide USD* STATE STEVENS COUNTY USD209 MOSCOW CEMETERY | 20.000 1.500 48.875 16.787 1.667 | 20.000 1.500 55.438 18.355 1.934 | 13.4% 9.3% 16.0% | 88.74 6.66 216.86 74.48 7.39 | 117,24 8,79 324,97 107,60 11,34 | 28.50 2.13 108.11 33.12 3.95 | 32.1% 32.0% 49.9% 44.5% 53.5% |
| | | | | # # P P P P P P P P P P P P P P P P P P | | | |
| | | | | | | | |
| Total | 88.829 | 97.227 | 9.5% | 394.13 | 569.94 | | 44.5% |

| | REVENUE FROM | PROPERTY TAX LE | VIES Dollar | Fercent |
|--|---|---|---|--|
| Taxing Authority | From 2012 | From 2013 | Change | <u>Change</u> |
| Statewide USD* STATE STEVENS COUNTY USD209 MOSCOW CEMETERY | 925,046.8 69,794.1 2,274,160.1 781,100.9 77,560.3 | 77 56,767.56 LV: 2,098,067.06 93 694,648.59 | -173,674.59 -13,027.21 -176,093.11 -86,452.34 -4,372.26 | -18,8% -18,7% -7,7% -11,1% -5,6% |
| OTHERS | 5.2 | | | 47.4% |
| OTREKS | | | | · · · · · · |
| Total | 4,127,668. | 3,674,051.34 | -453,617.01 | 11.0% |

TAX STATEMENT - TRACT 4 SOUTH

PROPERTY TAX INFORMATION SHEET

THIS IS NOT A TAX BILL - FOR YOUR INFORMATION ONLY

STEVENS COUNTY TREASURER

Recuired by K.S.A. 79-2001

Statement: 11534 Tax Year: 2013

Tax Unit: 010 Date: 11/03/2013

TaxPayer:

2717 LLC % FIRST NATIONAL BANK BOX 913 HUTCHINSON KS 67504-0913 Property Description:

S11 , T32 , R36W , ACRES 157.0 , SE LES

ROW

SEC: 11 TWP: 32 RNG: 36W Parcel ID: 091 11 0 00 00 001 00 C

| | YOUR | ASSESSED V | ALUE | |
|----------------|--------------|------------|--------------|----------|
| Property Class | 201 2 | 2013 | Value Change | % Change |
| AGRICULTURAL | 706 | 1,200 | 492 | 69.5% |
| Total | 708:- | 1,200 | 492 | 69.5% |

- The first 52,300 in residencial assessed value is exempt from the Sustawide USD Mill Levy.

| YOUR M | ILL LEVII | ES | | | 7 | YOUR TAXES | 3 | |
|--|--|--|------------------------|-----|---------------------------------|---|---------------------------------------|---|
| Authority | 2012 | 2013 | Percent Change | | 2012 | 2013 | Dollar Change | Percent Change |
| Statewide USD* STATE STEVENS COUNTY USD209 MOSCOW CEMETERY | 20.000 1.500 48.875 16.787 1.667 | 20.000 1.500 55.438 18.355 1.934 | 13.4% 9.3% 16.0% | .: | 14.16 1.06 34.60 11.89 | 24.00 1.80 65.52 22.03 2.32 | 9.84 .74 31.92 10.14 1.14 | 69.5% 69.8% 92.3% 85.3% 96.6% |
| Teath | | | | | | | | |
| X S S S S S S S S S S S S S S S S S S S | | | | | r. | | | |
| ks by | th i | | |] · | 12.1 | | | |
| Tota7 | ii: | | | | ## . | | | |
| ੈ Total | 887829 | 97.227 | 9.5% | | 62.89 | 116.67 | | 85.5% |

REVENUE FROM PROPERTY TAX LEVIES Dollar Percent From 2012 From 2013 Taxing Authority Change Change 925,946.86 751,372.27 -173,674.59 -18.8% Statewide USD* 56,767.56 2,098,067.06 -13,027.21 -18.7% -7.7% 69,794.77 STATE .176,093.11 STEVENS COUNTY 2,274,160.17 -86,452,34 -4,372,26 781,100.93 77,560.35 694,648.59 11.1% USD209 MOSCOW CEMETERY 73,188.09 5.6% •:: OTHERS . 5.27 7.77 47.483,674,051.34 -453,617.01 -11.0% 4,127,668.35 Total

TAX STATEMENT - TRACT 5 NORTH

PROPERTY TAX INFORMATION SHEET

THIS IS NOT A TAX BILL - FOR YOUR INFORMATION ONLY

STEVENS COUNTY TREASURER
Required by K.S.A. 79-2001

Statement: 11533 Tax Year: 2013 Tax Unit: 010

Date: 11/03/2013

TaxPayer:

2717 LLC % FIRST NATIONAL BANK BOX 913 HUTCHINSON KS 67504-0913 Property Description:

\$11 , T32 , R36W , ACRES 154.0 , SW LES

ROW

SEC: 11 TWF: 32 RNG: 36W Parcel TD: 091 11 0 00 00 001 00 B

| | YOUR | ASSESSED V | ALUE | |
|----------------|--------|------------|--------------|----------|
| Property Class | 2012 | 2013 | Value Change | % Change |
| AGRICULTURAL | 10,758 | 12,393 | 1,635 | 15.2% |
| | | | | |
| Total | 10,758 | 12,393 | 1,635 | 15.2% |

* The first \$2,300 in residential assessed value is exempt from the Statewide 000 Mi.i Levy.

| YOUR MI | LL LEVIE | SS | | | YOUR TAXE | S | |
|--|--|--------|------------------------|--|--|--|---|
| Authority | 2012 | 2013 | Percent Change | 2012 | 2013 | Dollar Change | Percent Change |
| Statowide USD* STATE STEVENS COUNTY USD209 MOSCOW CEMETERY | 20.000 1.500 48.875 16.787 1.667 | 1.500 | 13.4% 9.3% 16.0% | 215.16 16.14 525.80 180.59 17.93 | 247.86 58.59 687.04 227.47 23.97 | 32.70 2,45 161,24 46.88 6,04 | 15.2% 15.2% 30.7% 26.0% 33.7% |
| | | | | | | | |
| | | | | 概, 17 | | | |
| | | | | | | | |
| | | | | | | | |
| Total | 887829 | 97.227 | 9.5% | 955.62 | 1,204.93 | | 26.1% |
| | | | | | | | |

| | REVENUE FROM PRO | ENUE FROM PROPERTY TAX LEVIES | | | | | | |
|--|--|--|---|--|--|--|--|--|
| Taxing Authority | From 2012 | From 2013 | Dollar Change | Percent Change | | | | |
| Statewide USD* STATE STEVENS COUNTY US0209 MOSCOW CEMETERY | 925,046.86 69,794.77 2,274,160.17 781,100.93 77,560.35 | 751,372.27 56,767.56 2,098,067.06 694,648.59 73,188.09 | -173,674.59 -13,027.21 -176,092.11 -86,452.34 -4,372.26 | -18.8% -18.7% -7.7% -11.1% -5.6% | | | | |
| | tur tr | | | | | | | |
| | ini. | | | | | | | |
| CTHERS | | 7.77 | | 47.4% | | | | |
| Total | 4,127,668.35 | 3,674,051.34 | -453,617.01 | -11.0% | | | | |

TAX STATEMENT - TRACT 5 SOUTH

PROPERTY TAX INFORMATION SHEET

THIS IS NOT A TAX BILL - FOR YOUR INFORMATION ONLY

STEVENS COUNTY TREASURER

Required by K.S.A. 79 2001

Statement: 11538 Tax Year: 2013 Tax Unit: 010

Date: 11/03/2013

TaxPayer:

CountyWorks by Nex-Tech

2717 LLC % FIRST NATIONAL BANK BOX 913 HUTCHINGON KS 67504-0913 Property Description:

\$14 , T32 , R36W , ACRES 154.0 , NW LES

ROW

SEC: 14 TWP: 32 RNG: 36W Parcel 1D: 096 14 0 00 00 002 00 0

| | YOUR | ASSESSED V | ALUE | |
|----------------|-------|------------|--------------|----------|
| Property Class | 2012 | 2013 | Value Change | % Change |
| AGRICULTURAL | 6,852 | 8,325 | 1,473 | 21.5% |
| Total | 6,852 | 8,325 | 1,473 | 21.5% |

* The first \$2,500 in resident(a) assessed value is exempt from the Statewide OGD Mill Lovy.

| YOUR MILL | LEVIE | S | | | YOUR TAXES | } | |
|--|--|--|------------------------|--|--|--|---|
| Authority | 2012 | 2013 | Percent Change | 2012 | 2013 | Dollar Change | Percent Change |
| Statewide USD* STATE STEVENS COUNTY USD209 MOSCOW CEMETERY | 20,000 1,500 48,875 16,787 1,667 | 20.000 1.500 55.438 18.355 1.934 | 13.4% 9.3% 16.0% | 137.04 10.28 334.89 115.03 11.42 | 166.50 12.49 461.52 152.80 16.10 | 29.46 2.21 126.63 37.77 4.68 | 21,5% 21,5% 37,8% 32,8% 41,0% |
| | · | | | : | | | |
| | | | | : · | | | |
| Total | 88.829 | 97.227 | 9.5% | 608::66 | 809.41 | | 33.0% |

| | REVENUE FROM PRO | PERTY TAX LEV | | |
|--|--|--|---|---|
| Taxing Authority | From 2012 | From 2013 | Dollar Change | Percent Change |
| Statewide USD* STATE STEVENS COUNTY USD209 MOSCOW CEMETERY | 925,046.86 69,794.77 2,274,160.17 781,100.93 77,560.35 | 751,372,27 56,767.56 2,098,067.06 694,648.59 73,188.09 | -173,674.59 -13,027.21 -176,093.11 -86,452.34 -4,372.26 | 18.8% -18.7% -7.7% -11.1% -5.6% |
| others | 5.27 | 7.77 | | 17.4% |
| Total | 4,127,668.35 | 3,674,051.34 | -453,617.01 | -11.0% |

PROPERTY TAX INFORMATION SHEET

THIS IS NOT A TAX BILL - FOR YOUR INFORMATION ONLY

STEVENS COUNTY TREASURER

Required by K.S.A. 79-2001

Statement: 11537 Tax Year: 2013
Tax Unit: 010
Date: 11/03/2013

Property Description: TaxPager: 2717 LLC

% FIRST NATIONAL BANK BOX 913 HUTCHINSON KS 67504-0913 \$21 , T32 , R36W , ACRES 155.0 , NE LES RÓW

SEC: 21 TWP: 32 RNG: 36W Farcel ID: 095 21 0 00 00 001 00 0

| | YOUR | ASSESSED V | ALUE | |
|----------------|-------|------------|--------------|----------|
| Property Class | 2012 | 2013 | Value Change | % Change |
| AGRICULTURAL | 6,096 | 7,074 | 978 | 16.0% |
| Total | 6,096 | 7,074 | 978 | 16.0% |

* The first \$2,300 in residential assessed value is exempt from the Statewide USD Mill Levy.

| YOUR MILI | LEVIE | S | | | | YOUR TAXES | ; | |
|--|--|--|------------------------|-----|---|--|---|-------------------------|
| Authority | 2012 | 2013 | Percent Change | | 2012 | 2013 | Dollar Change | Percent Change |
| Statewide USD* STATE STEVENS COUNTY USD209 MOSCOW CEMETERY | 20.000 1.500 48.875 16.787 1.667 | 20.000 1,500 55.438 18.355 1,934 | 13.4% 9.3% 16.0% | | 121.92 9.14 297.94 102.33 10.16 | 141.48 10.61 392.17 129.84 13.68 | 19.56 1.47 94.23 27.51 3.52 | 16,1% 31,6% 25,9% |
| | | | | ş.a | | | | |
| | | | | | a. | | | |
| | . · | | | . " | | | | |
| OTHERS | | | | -:- | .01 | | | -100.0% |
| Total | 88.829 | 97.227 | 9.5% | | 541.50 | 687.78 | | 27.0% |

| | REVENUE FROM PRO | VENUE FROM PROPERTY TAX LEVIES | | | | |
|--|--|--|---|--|--|--|
| Taxing Authority | From 2012 | From 2013 | Dollar Change | Percent Change | | |
| Statewide USD* STATE STEVENS COUNTY USD209 MOSCOW CEMETERY | 925,046.86 69,794.77 2,274,160.17 781,100.93 77,560.35 | 751,372.27 56,767.56 2,098,067.06 694,648.59 73,188.09 | -173,674.59 -13,027.21 -176,093.11 -86,452.34 -4,372.26 | -18.8% -18.7% -7.7% -11.1% -5.6% | | |
| OTHERS | 5.27 | 7.77 | | 47.4% | | |
| Total | 4,127,668.35 | 3,674,051.34 | -453,617.01 | -11.0% | | |

PROPERTY TAX INFORMATION SHEET

THIS IS NOT A TAX BILL - FOR YOUR INFORMATION ONLY

STEVENS COUNTY TREASURER

Required by K.S.A. 79-2001

Statement: 11522
Tax Year: 2013

Tax Unit: 010 Date: 11/03/2013

TaxPayer:

2717 LLC % FIRST NATIONAL BANK ECX 913 HUTCHINSON KS 67504-0913 Property Description:

818 , T31 , R35W , ACRES 160.0 , NE

SEC: 18 TWP: 31 RNG: 35W Parcel ID: 014 18 0 00 00 00 00: 00 A

| · | YOUR | ASSESSED V | ALUE | |
|----------------|-------|------------|--------------|----------|
| Property Class | 2012 | 2013 | Value Change | % Change |
| AGRICULTURAL | 504 | 9:8 | 414 | 82.1% |
| Total | ; 504 | 918 | 414 | 82,1% |

* The first \$2,300 to residential assessed value is exempt from the Statewide USD Mill Lovy.

| YOUR MII | L LEVIE | S | | Y | OUR TAXES | 3 |
|--|-----------------|--|------------------------|--------------------------------------|---|---|
| Authority | 2012 | 2013 | Percent Change | 2012 | 2013 | Dollar Percent Change Change |
| Statewide USD* STATE STEVENS COUNTY USD209 MOSCOW CEMETERY | 1.500 48.875 | 20.000 1.500 55.438 18.355 1.934 | 13.4% 9.3% 16.0% | 10.08 :76 24.63 8.46 .84 | 18.36 1.38 50.89 16.85 1.77 | 8,28 82.1% ,62 81.6% 26.26 106.6% 8.39 99.2% ,93 110.7% |
| | | | | | | |
| | | | | etn. | | |
| | | | | | | |
| Total | 88.829 | 97. 2 27 | 9.5% | 44.77 | 89.25 | 99.4% |

| <u> </u> | REVENUE FROM PRO | PERTY TAX LEV | VIES Dollar | Percent |
|--|--|--|---|--|
| Taxing Authority | From 2012 | From 2013 | Change | Change |
| Stalewide USD* STATE STEVENS COUNTY USD209 MOSCOW CEMETERY | 925,046.86 69,794.77 2,274,160.17 781,100.93 77,560.35 | 751,372.27 56,767.56 2,098,067.06 694,648.59 73,188.09 | -173,674.59 -13,027.21 -176,093.11 -86,452.34 -4,372.26 | -18.8% -18.7% -7.7% -11.1% -5.6% |
| | | | | |
| | | | | |
| OTHERS | 5.27 | 7,77 | | 47.4% |
| Total | 4,127,668.35 | 3,674,051.34 | -453,617.01 | 11.0% |

THIS IS NOT A TAX BILL - FOR YOUR INFORMATION ONLY

поильтучества ву Мех-Тесh

PROPERTY TAX INFORMATION SHEET

THIS IS NOT A TAX BILL - FOR YOUR INFORMATION ONLY

STEVENS COUNTY TREASURER

Required by K.S.A. 79 2001

Statement: 11523 Tax Year: 2013 Tax Unit: 010

Date: 11/03/2013

TaxPayer:

2717 ELC % FIRST NATIONAL BANK POX 913 HUTCHINSON KS 67504-0913 Property Description:

\$18 , \$31 , \$35W , ACRES 132.0 , SW LYI G N OF RR ROW, LESS ROW

SEC: 18 TWF: 31 RNG: 35W Parcel 1D: 014 18 0 00 00 001 00 B

| | YOUR | ASSESSED V | ALUE | |
|----------------|-------|------------|--------------|----------|
| Property Class | 2012 | 2013 | Value Change | % Change |
| AGRICULTURAL | 2,781 | 3,789 | 1,008 | 36,2% |
| Total | 2,781 | 3,789 | 1,008 | 36.2% |

* The pirst \$2,300 in residential assessed value is exempt from the distemide USD Mill Levy.

| YOUR MIL | L LEVIE | S | | | YOUR TAXES | 3 | |
|--|--|--|------------------------|--|--|---|---|
| Authority | 2012 | 2013 | Percent Change | 2012 | 2013 | Dollar Change | Percent Change |
| Statewide USD* STATE STEVENS COUNTY USD209 MOSCOW CEMETERY | 20.000 1.500 48.875 16.787 1.667 | 20.000 1.500 55.438 18.355 1.934 | 13.4% 9.3% 16.0% | 55.62 4.17 135.92 46.68 4.64 | 75.78 5.68 210.05 69.55 7.33 | 20,16 1,51 74,13 22,87 2,69 | 36.2% 36.2% 54.5% 49.0% 58.0% |
| | | | | | | | |
| | - : ' : | | : | | | | |
| en de la companie de | 1111 | | : | : 5 | | | |
| Total | 88.629 | 97.227 | 9.5% | 247.03 | 368.39 | | 49.1% |

| | REVENUE FROM PRO | EVENUE FROM PROPERTY TAX LEVIES | | | | | |
|--|--|--|---|---|--|--|--|
| Taxing Authority | From 2012 | · | | | | | |
| Statewide USD* STATE STEVENS COUNTY USD209 MOSCOW CEMETERY | 925,046.86 69,794.77 2,274,160.17 781,100.93 77,560.35 | 751,372.27 56,767.56 2,098,067.06 694,648.59 73,188.09 | -173,674.59 -13,027.21 -176,093.11 -86,452.34 -4,372.26 | Change -18.8% -18.7% -7.7% -11.1% -5.6% | | | |
| OTHERS | 5.27 | 7.77 | | 47.4% | | | |
| Total | 4,127,668.35 | 3,674,051.34 | -453,517.01 | -11.0% | | | |

PROPERTY TAX INFORMATION SHEET

THIS IS NOT A TAX BILL - FOR YOUR INFORMATION ONLY

STEVENS COUNTY TREASURER Required by K.S.A. 79-2001 Statement: 11524 Tax Year: 2013 Tax Unit: 010

Date: 11/03/2013

TaxPayer:

2717 LLC % FIRST NATIONAL BANK BOX 913 HUTCHINSON KS 67504 . 0913 Property Description:

S18 , T31 , R35W , ACRES 70.0 , SE LYIN N OF RR ROW, LESS ROW

SEC: 18 TWP: 31 RNG: 35W Parcel ID: 014 18 0 00 00 001 00 C

| | YOUR | ASSESSED V | ALUE | |
|----------------|------|------------|--------------|----------|
| Property Class | 2012 | 2013 | Value Change | % Change |
| AGRICULTURAL | 792 | 1,185 | 393 | 49.5% |
| Total | 792 | 1,185 | 393 | 49.6% |

* The first \$2,300 in residential assessed value is exempt from the Statewide USD Mill Levy.

| YOUR MIL | r reale | S | | | | YOUR TAXE: | 3 | |
|--|--|--|------------------------|----|---|------------------------|-------------------------------------|-------------------|
| Authority | 2 012 | 2013 | Percent Change | | 2012 | 2013 | Dollar Change | Percent Change |
| Statewide USD* STATE STEVENS COUNTY USD209 MOSCOW CEMETERY | 20.000 1.500 48.875 16.787 1.667 | 20.000 1.500 55.438 18.355 1.934 | 13.4% 9.3% 16.0% | : | 15.84 1.19 38.71 13.29 1.32 | 1.78 65.69 21.75 | 7.86 .59 26.98 8.46 .97 | 19.6% 69.7% |
| | · · · · · · · · · · · · · · · · · · · | | | | ## · | | | |
| | | | | | | | | |
| Total | 88.829 | 97.227 | 9.5% | 1. | 70.35 | 115.21 | | 63.8% |

| | REVENUE FROM PRO | PERTY TAX LEV | | |
|--|--|--|--|--|
| Taxing Authority | From 2012 | From 2013 | Dollar Change | Percent Change |
| Statewide USD* STATE STEVENS COUNTY USD209 MOSCOW CEMETERY | 925,046.86 69,794.77 2,274,160.17 781,100.93 77,560.38 | 751,372.27 56,767.56 2,098,067.06 694,648.59 73,188.09 | 173,674.59 -13,027.21 -176,093.11 -86,452.34 -4,372.26 | -18.8% -18.7% -7.7% -11.1% -5.6% |
| OTHERS | 5.27 | 7.77 | | 47,4% |
| Total | 4,127,668.35 | 3,674,051.34 | -453,617.01 | -11,0% |

THIS IS NOT A TAX BILL - FOR YOUR INFORMATION ONLY

CountyWorks by Nex-Tech

TAX STATEMENT - TRACT 8

PROPERTY TAX INFORMATION SHEET

THIS IS NOT A TAX BILL - FOR YOUR INFORMATION ONLY

GRANT COUNTY TREASURER
Required by K.S.A. 79 2001

Statement: 10934 Tax Year: 2013 Tax Unit: 030

Date: 11/04/2013

TaxPayer:

2717 LLC PO BOX 913 FIRST NATH BANK HOTCHINSON KS 67504-0913 Property Description:

836, T30, R35W, ACRES 157.5, H2SW, W2SE

SEC: 36 TWF: 30 RNG: 36W Parcel TD: 157 36 0 00 00 004 01 0

| • | YOUR | ASSESSED V | ALUE | |
|----------------|--------|------------|--------------|----------|
| Property Class | 2012 | 2013 | Value Change | % Change |
| agržcultural | 11,304 | 13,116 | 1,812 | 16.0% |
| Total | 11,304 | 13,116 | 1,812 | 16.0% |

* The first \$2,300 in recidential assessed value is exempt from the Statewide OSD Mill bevy.

| YOUR MIL | YOUR MILL LEVIES | | | | | YOUR TAXES | | | |
|---|---|---|-----------------------|---|---|---|--|---|--|
| Authority | 201 2 | 2013 | Percent Change | | 2012 | 2013 | Dollar Change | Percent Change | |
| Statewide USD* STATE GRANT COUNTY USD 209 CEMETERY DISTRICT | 20.000 1.500 47.644 16.787 .490 | 20.000 1,500 50.403 18.355 .556 | 5.8% 9.3% 13.5% | | 226.08 16.96 538.57 189.76 5.53 | 262.32 19.67 661.09 240.74 7.29 | 36.24 2.71 122.52 50.98 1.76 | 16.0% 16.0% 22.7% 25.9% 31.8% | |
| | | | | | | | | | |
| | | | | | | | | | |
| | | | | | | | | | |
| OTHERS | | | | : | | .01 | | 100.0% | |
| Total | 85.421 | 90.814 | 5.1% | | 976,90 | 1,191.12 | | 21.9% | |

| | REVENUE FROM PRO | | IES Dollar | Percent |
|---|---|---|---|---|
| Taxing Authority | From 2012 | From 2013 | Change | Change |
| Statewide USD* STATE GRANT COUNTY USD 209 CEMETERY DISTRICT | 209,136.82 15,714.64 499,139.32 175,867.71 5,132.29 | 179,828.59 13,516.74 454,191.17 165,400.79 5,009.55 | -29,308.23 -2,197.90 -44,948.15 -10,466.92 122.74 | -14.0% -14.0% -9.0% -6.0% -2.4% |
| OTHERS | 1.19 | 1.35 | | 13.4% |
| Total | 904,991.97 | 817,948.19 | -87,043.78 | -9.6% |

THIS IS NOT A TAX BILL - FOR YOUR INFORMATION ONLY





WELL & WATER INFORMATION

PIVOT SUMMARY

| Tract # | Make | Model | Year | Serial # | Ac Irr |
|---------|--------|-------|------|----------|--------|
| | | I | | I | |
| 1 | Valley | 8000 | 2001 | 10093745 | 122 |
| 1 | Valley | 6000 | 1993 | 66333 | 122 |
| 1 | Valley | 8000 | 1998 | 2169998 | 247 |
| 3 | Valley | 6000 | 1993 | 66376 | 122 |
| 3 | Valley | 6000 | 1998 | 2169898 | 122 |
| 3 | Valley | 8000 | 1995 | 73001 | 122 |
| 3 | Valley | 6000 | 1990 | 55861 | 122 |
| 3 | Valley | 6000 | 1900 | 53470 | 122 |
| 4 | Valley | 6000 | 1993 | 66377 | 122 |
| 4 | Valley | 6000 | 1995 | 72945 | 122 |
| 5 | Valley | 8000 | 1996 | 79107 | 122 |
| 5 | Valley | 8000 | 2001 | 10093749 | 123 |
| 6 | Valley | 8000 | 1996 | N/A | 128 |
| 7 | Valley | 8000 | 1998 | 2169798 | 62 |
| 7 | Valley | 8000 | 1998 | 2170098 | 82 |
| 7 | Valley | 6000 | 1990 | 54949 | 100 |
| 8 | Valley | 8000 | 1996 | 81682 | 122 |

^{*} Information Provided by 2717, LLC.

FLOW TESTING - APRIL 2014

| FLOW TESTING | | | | | |
|--------------|--------------|------|------|----------|-------------|
| Tract | Test Date | RPM | GPM | Pressure | SWL 1/25/13 |
| 1-South | 04/22/14 | 1722 | 1307 | 25 | |
| 1-East | 04/16/14 | 1770 | 1844 | 35 | |
| 3-West | 04/16/14 | 1570 | 1547 | 10 | 316′ |
| 3-East | 04/16/14 | 1695 | 1320 | 10 | |
| 3-South | 04/16/14 | 1674 | 1527 | 15 | |
| 4 | 04/16/14 | 1650 | 1285 | 33 | 309′ |
| 5 | 04/22/14 | 1674 | 1441 | 24 | 298′ |
| 6 | 04/22/14 | 1660 | 563 | 23 | |
| 7-West | 04/22/14 | 1565 | 309 | 14 | |
| 7-East | 04/22/14 | 1725 | 1187 | 9 | |
| 8 | 09/12/12 | 1621 | 621 | 42 | |

^{*} Flow Testing Information April 2014 Provided by Mark Baker - GLB Meters 800-320-2389 - Work 620-544-8064 - Work 620-544-9137 -Cell glbmeter@pld.com PO Box 247, 1529 West 10th Hugoton, KS 67951

WATER PERMIT ALLOCATION

Updated 7/3/2012

| | Moss Irrigation Allocation - By Permit | | | | | | | | |
|---------|--|-------------|-----------|-----------|---|--------------------|--|--|--|
| | | Normal | Place of | | | | | | |
| | | Allocation | Use | Irrigated | | Group Limit | | | |
| | Permit | (Acre Feet) | (Section) | Acres | | Allocation | | | |
| ** | 44583 | 544.4 | 1 | 479.7 | | | | | |
| | | | 12 | 320.0 | | | | | |
| | 12972 | 499 | 1 | 479.7 | | | | | |
| | | | 12 | 320.0 | L | 1599.0 | | | |
| | 22719 | 320 | 1 | 479.7 | | 1599.0 | | | |
| | | | 12 | 320.0 | | | | | |
| ** | 34726 | 236 | 1 | 479.7 | | | | | |
| | | | 12 | 320.0 | J | | | | |
| *** | 34724 | 228 | 11 SE | 160.0 | | 228.0 | | | |
| *** | 34925 | 219 | 11 NE | 160.0 | _ | 219.0 | | | |
| | 44069 | 488 | 11 | 122.0 | L | 488.0 | | | |
| | | | 14 | 122.0 | | 466.0 | | | |
| | 21283 | 449.5 | 18 | 244.8 |] | 489.5 | | | |
| | 24525 | 40 | 18 | 244.8 | | 469.5 | | | |
| | 24496 | 520 | 2 | 320.0 | - | 520.0 | | | |
| | 25976 | 580 | 25 | 320.0 | | 580.0 | | | |
| | 21392 | 272 | 21 | 136.0 | | 272.0 | | | |
| | 17744 | 60 | 25 | 320.0 | | 60.0 | | | |
| | 34789 | 258 | 36 | 160.0 | | 258.0 | | | |
| Total I | Max Alloca | tion | | | • | 4713.5 | | | |

^{**} Permits 44583 and 34726 have the same well (point of dispersion)

^{***} Permits 34724 and 34925 have the same well (point of dispersion)

| Average Allocation by Section | | | | | | |
|-------------------------------|-----------|--------------------|--|--|--|--|
| | | Average Allocation | | | | |
| Section | Irr Acres | (Acre inches) | | | | |
| 1 | 366.0 | 31.5 | | | | |
| 12 | 244.0 | 31.5 | | | | |
| 11 SE | 122.0 | 22.4 | | | | |
| 11NE | 122.0 | 21.5 | | | | |
| 11SW | 123.2 | 23.9 | | | | |
| 14 | 122.0 | 23.9 | | | | |
| 2 | 244.0 | 25.6 | | | | |
| 18 | 251.0 | 23.4 | | | | |
| 21 | 125.0 | 26.1 | | | | |
| 25 | 244.0 | 31.5 | | | | |
| 36 | 123.0 | 25.2 | | | | |
| Total | 2086.2 | 27.1 | | | | |

| | Moss | Irrigation Allo | cation - By Se | ction | |
|---------|---------|-----------------|----------------|-------|-------------|
| | 111033 | | | | |
| | | Allocation | | | Group Limit |
| Section | Permits | (Acre Feet) | | | Allocation |
| 1 | 44583 | 640.0 | 544.0 | | |
| | overlap | (96.0) | | | |
| | 12972 | 499.0 | 499.0 | | |
| | 22719 | 320.0 | 320.0 | | |
| _ | 34726 | 236.0 | 236.0 | | |
| | Total | 1,599.0 | | | 1599.0 |
| | | | | | |
| 12 | 44583 | 640.0 | 544.0 | | |
| | overlap | (96.0) | | | |
| | 12972 | 499.0 | 499.0 | | |
| | 22719 | 320.0 | 320.0 | | |
| - | 34726 | 236.0 | 236.0 | ل | |
| | Total | 1,599.0 | | | |
| 11 | 34724 | 228.0 | 228.0 | | |
| 11 | 34724 | 219.0 | 219.0 | | |
| | 44069 | 488.0 | 219.0 | ٦ | |
| - | Total | 935.0 | | | 488.0 |
| | | 333.0 | | _ | 100.0 |
| 14 | 44069 | 488.0 | 488.0 | | |
| | 11005 | 100.0 | 100.0 | _ | |
| 2 | 24496 | 520.0 | 520.0 | | |
| | | | | | |
| | | | | | |
| 25 | 25976 | 580.0 | 580.0 | | |
| _ | 17744 | 60.0 | 60.0 | | |
| _ | Total | 640.0 | | | |
| | | | | | |
| 18 | 21283 | 449.5 | 489.5 | | |
| | 24525 | 489.5 | | | |
| | overlap | (449.5) | | | |
| | Total | 489.5 | | | |
| | | | | | |
| 21 | 21392 | 272.0 | 272.0 | | |
| 36 | 34789 | 258.0 | 258.0 | | |
| Total | | 4713.5 | | | |

INFORMATION PROVIDED BY:

Gary Baker GLB Service 620-544-2121

1026 S. Main St. Hugoton, KS 67951

WATER PERMIT ALLOCATION

Updated 7/3/2012

INFORMATION PROVIDED BY: Gary Baker GLB Service 620-544-2121

1026 S. Main St. Hugoton, KS 67951

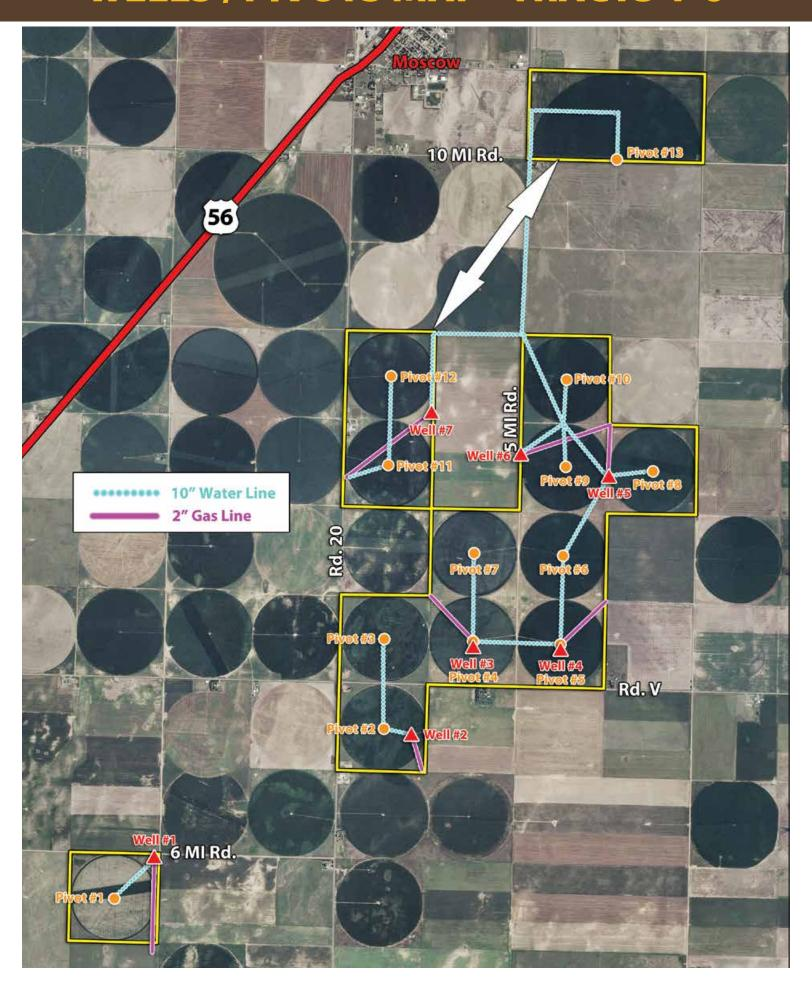
| Normal Avg. Allocation by Section | | | | | | |
|-----------------------------------|-----------|-----------------|--|--|--|--|
| | | Avg. Allocation | | | | |
| Section | Irr Acres | (Acre inches) | | | | |
| 1 | 366.0 | 31.5 | | | | |
| 12 | 244.0 | 31.5 | | | | |
| 11 SE | 122.0 | 22.0 | | | | |
| 11NE | 122.0 | 22.0 | | | | |
| 11SW | 123.2 | 23.9 | | | | |
| 14 | 122.0 | 23.9 | | | | |
| 2 | 244.0 | 25.6 | | | | |
| 18 | 251.0 | 23.4 | | | | |
| 21 | 125.0 | 26.1 | | | | |
| 25 | 244.0 | 31.5 | | | | |
| 36 | 123.0 | 25.2 | | | | |
| Total | 2,086.2 | 27.1 | | | | |

| | | Moss Irrigation Allocation - By Section | | | | | | |
|-------------|-------|---|-------|------------|----------|--------------|--|--|
| | | | | Normal | 2011 | 2012 | | |
| Section(s) | | Permits | | Allocation | End Use* | Allocation** | | |
| | | | | | | | | |
| 1, 12 | | | 12972 | 499.0 | 564.1 | 433.87 | | |
| | | | 22719 | 320.0 | - | 320.00 | | |
| | | 44583 | 34726 | 780.0 | 694.3 | 780.00 | | |
| | Total | | | 1,599.0 | 1,258.4 | 1,533.87 | | |
| | | | | | | | | |
| 11NE, 11 SE | Total | 34925 | 34724 | 447.0 | 613.0 | 281.03 | | |
| | | | | | | | | |
| 14, 11SW | Total | | 44069 | 488.0 | 550.8 | 425.16 | | |
| | | | | | | | | |
| 2 | Total | | 24496 | 520.0 | 541.3 | 498.70 | | |
| | | | | | | | | |
| 25 | | | 25976 | 580.0 | 786.7 | 373.29 | | |
| | | | 17744 | 60.0 | - | 60.00 | | |
| | Total | | | 640.0 | 786.7 | 433.29 | | |
| | | | | | | | | |
| 18 | Total | 24525 | 21283 | 489.5 | 573.1 | 405.91 | | |
| 21 | Total | | 21392 | 272.0 | 259.8 | 272.00 | | |
| 21 | TULAI | | 21332 | 272.0 | 233.8 | 272.00 | | |
| 36 | Total | | 34789 | 258.0 | 325.2 | 190.8 | | |
| | | | - | | , | | | |
| Total | Total | | | 4,713.5 | 4,908.4 | 4,040.7 | | |

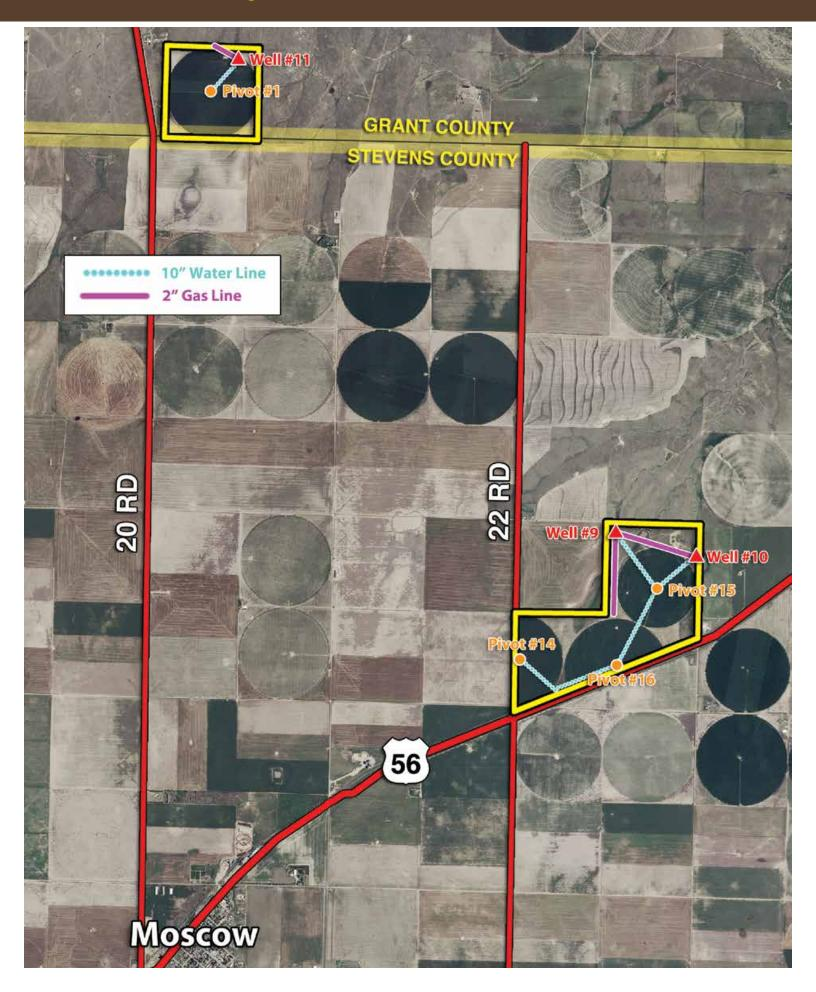
^{* 2011} End Use based on meter as of Dec, 2012

^{** 2012} Allocation: Due to the increased need for irrigation in the 2011 crop year, Moss Fm is operating under reduced water allocation in 2012. The 2012 Allocation column shows total allocation after 2011 drought term permit allowance.

WELLS / PIVOTS MAP - TRACTS 1-6



WELLS / PIVOTS MAP - TRACTS 7-8



Issued by: Union Title Company, LLC, 3800 Normal Bivd, Suite 100, Lincoln, NE 68506 / 402-323-1888 / Fax 402-488-2834

Old Republic National Title Insurance Company

COMMITMENT FOR TITLE INSURANCE

SCHEDULE A

Commitment No: C36095

1. Effective Date: May 9, 2014 at 9:00 am REVISION II

2. Policy (or Policies) to be issued:

(a) ALTA Owner's Policy (6-17-96) Policy Amount: To Be Determined

Premium: To Be Determined

Proposed Insured: To Be Determined

(b) ALTA Loan Policy (6-17-06) Policy Amount: N/A

Premium:

Endorsements: None

Proposed Insured: N/A

Fee Simple interest in the land described in this Commitment is owned, at the Commitment Date, by:

2717 LLC, a Kansas limited liability company

4. The land referred to in the Commitment is described as follows:

SEE ATTACHED "EXHIBIT A" FOR LEGAL DESCRIPTIONS

Escrow File No.: C36095

EXHIBIT "A"

SURFACE AND SURFACE RIGHTS ONLY in and to:

Tract 1: The South Half of Section 25, Township 31 South, Range 36 West of the 6th P.M., Stevens County, Kansas -AND- The West Half of Section 2, Township 32 South, Range 36 West of the 6th P.M., Stevens County, Kansas, EXCEPT a portion of the West Half of Section 2, Township 32 South, Range 36 West of the 6th P.M., Stevens County, Kansas, To Be Determined by Survey.

Tract 2: A portion of the West Half of Section 2, Township 32 South, Range 36 West of the 6th P.M., Stevens County, Kansas, To Be Determined by Survey.

Tract 3: The Southeast Quarter of Section 1, Township 32 South, Range 36 West of the 6th P.M., Stevens County, Kansas -AND- The West Half of Section 1, Township 32 South, Range 36 West of the 6th P.M., Stevens County, Kansas -AND- The West Half of Section 12, Township 32 South, Range 36 West of the 6th P.M., Stevens County, Kansas.

Tract 4: The East Half of Section 11, Township 32 South, Range 36 West of the 6th P.M., Stevens County, Kansas.

Tract 5: The Southwest Quarter of Section 11, Township 32 South, Range 36 West of the 6th P.M., Stevens County, Kansas -AND- The Northwest Quarter of Section 14, Township 32 South, Range 36 West of the 6th P.M., Stevens County, Kansas.

Tract 6: The Northeast Quarter of Section 21, Township 32 South, Range 36 West of the 6th P.M., Stevens County, Kansas.

Tract 7: All of that part of the South Half of Section 18, Township 31 South, Range 35 West of the 6th P.M., Stevens County, Kansas, lying North and West of Highway U.S. 56 and the Santa Fe Railroad right-of-way "AND" The Northcast Quarter of Section 18, Township 31 South, Range 35 West of the 6th P.M., Stevens County, Kansas.

Tract 8: The West Half of the Southeast Quarter and East Half of the Southwest Quarter of Section 36, Township 30 South, Range 36 West of the 6th P.M., Grant County, Kansas.

Old Republic National Title Insurance Company

COMMITMENT FOR TITLE INSURANCE

SCHEDULE B - SECTION I REQUIREMENTS

Commitment No: C36095

The following are the requirements to be complied with:

- Pay the agreed amounts for the interest in the land and/or the mortgage to be insured.
- Pay us the premium, fees and charges for the policy.
- You must tell us in writing the name of anyone not referred to in this Commitment who will get an interest in the land or who will make a loan on the land. We may then make additional requirements or exceptions.
- 4. Documents satisfactory to us creating the interest in the land and/or the mortgage to be insured must be signed, delivered and recorded as follows:
- The exact legal description by metes and bounds must be determined by a Survey for Tract 2, and a copy of the same submitted to the Title Company. The right is reserved to make additional requirements pending its' review.
- 6. Provide to the Title Company a copy of the Operating Agreement and Articles of Organization and all amendments thereto of 2717 LLC, a Kansas limited liability company. The Title Company reserves the right to make such additional requirements as it may deem necessary upon review of said Operating Agreement and Articles of Organization and Amendments.
- Warranty Deed executed by the duly authorized signatory for 2717 LLC, a Kansas limited liability company -to-Purchaser(s) To Be Determined.
- Execution of Seller's/Owner's Lien Affidavit and Indemnification Agreement.
- A verbal update must be requested prior to closing to insure no additional liens have been filed against the subject property.

Old Republic National Title Insurance Company

COMMITMENT FOR TITLE INSURANCE

SCHEDULE B - SECTION U EXCEPTIONS

Commitment No: C36095

The policy or policies to be issued will contain exceptions to the following unless the same are disposed of to the satisfaction of the Company:

- Facts which would be disclosed by an accurate and comprehensive survey of the premises herein described.
- Rights and claims of parties in possession.
- Construction, Mechanic's, Contractor's or Materialmen's liens and lien claims, if any, where no notice thereof appears of record.
- Any encroachment, encumbrance, violation, variation or adverse circumstance affecting the Title that would be disclosed by an accurate and complete land survey of the Land.
- Any lien or right to a lien, for services, labor, or material, heretofore or hereafter furnished, imposed by law and not shown by the public records.
- 6. The lieu of real estate taxes or assessments imposed on the Title by a governmental authority due or payable, but unpaid, and not shown in the public records.

Special Exceptions: (Special exceptions are those defects disclosed by a search of the title to this property for which no coverage is provided by this policy.)

- 1. Parcel ID #027250000000400B0000. 2013 Taxes, \$428.48, All Paid. (Tract 1 SE 25-31-36)
- Parcel ID #027250000000400A0000. 2013 Taxes, \$410.78, All Paid. (Tract 1 SW 25-31-36)
- Parcel ID #091020000000200A0000. 2013 Taxes, \$659.07, All Paid. (Tracts 1 & 2 NW 2-32-36)
- Parcel ID #091010000000200C0000. 2013 Taxes, \$488.87, All Paid. (Tract 3 SE 1-32-36)
- Parcel YD #091010000000200A0000. 2013 Taxes, \$373.73, All Paid. (Tract 3 NW 1-32-36)
- 7. Parcel ID #091010000000200B0000. 2013 Taxes, \$397.98, All Paid. (Tract 3 SW 1-32-36)
- Parcel ID #091120000000200A0000. 2013 Taxes, \$417.42, All Paid. (Tract 3 NW 12-32-36)
- Parcel ID #091120000000200B0000. 2013 Taxes, \$708.77, All Paid. (Tract 3 SW 12-32-36)
- Parcel ID #091110000000100C0000. 2013 Taxes, S124.45, All Paid. (Tract 4 SE 11-32-36)
- Parcel ID #091110000000100A0000. 2013 Taxes, \$577.88, All Paid. (Tract 4 NE 11-32-36)
- 12. Parcel ID #091110000000100B0000. 2013 Taxes, \$1,257.38, All Paid. (Tract 5 SW 11-32-36)
- Parcel ID #096140000000200000000. 2013 Taxes, \$881.29, All Paid. (Tract 5 NW 14-32-36)
- Parcel ID #095210000000100000000. 2013 Taxes, \$722.78, All Paid. (Tract 6 NE 21-32-36)
- Parcel ID #014810000000100A0000. 2033 Taxes, \$146.13, All Paid. (Tract 7 NE 18-31-35)
- Parcel ID #014180000000100B0000. 2013 Taxes, \$375.06, Ali Paid. (Tract 7 SW lying N of RR ROW)

- 17. Parcel ID #014180000000100C0000. 2013 Taxes, \$118.55, All Paid. (Tract 7 SE lying N of RR ROW)
- 18. Parcel ID #034-157-36-0-00-004.01-0-00. 2013 Taxes, \$1,224.80, All Paid. (Tract 8 E2SW, W2SE 36-30-36)
- Subsurface interests or the rights, if any, of the subsurface owners to use or disturb the surface.
- Water rights, claims or title to water, whether or not shown by the public record.
- 21. Oil, gas and other minerals.
- 22. Rights of way and easements for roadways, streets and highways, subject to the 30' road right of way pursuant to 1901 session laws, Chapter 298, relating to highways in Stevens County, Kansas (and other counties).
- 23. Oil & Gas Lease executed by and between Clyde H. Bunton and Helen Bunton, his wife -and- Northern Natural Gas Company recorded May 21, 1946 in Book 14, Page 199 in the office of the Register of Deeds of Stevens County, Kansas. (Tract 6)
- Oil & Gas Lease executed by and between W.H. Tilford and Cora B. Tilford, his wife -and- Northern Natural Gas Company recorded February 9, 1946 in Book 14, Page 91 in the office of the Register of Deeds of Stevens County, Kansas. (Tracts 3 & 5)
- 25. Oil & Gas Lease executed by and between W.H. Tilford and Cora B. Tilford, his wife -and- Northern Natural Gas Company recorded April 1, 1946 in Book 14, Page 145; Acknowledgement of Letter Agreement recorded November 2, 1999 in Book 189, Page 338 in the office of the Register of Deeds of Stevens County, Kansas. (Tract 4)
- Oil & Gas Lease executed by and between W.H. Tilford and Cora B. Tilford, his wife -and- Northern Natural Gas Company recorded April 1, 1946 in Book 14, Page 147 in the office of the Register of Deeds of Stevens County, Kansas. (Tract 4)
- 27. Oil & Gas Lease executed by and between Katie M. Boles, Trustee of the Estate of Charles E. Dudley, Deceased and Charles M. Dudley, a single man -and-Northern Natural Gas Company recorded February 9, 1946 in Book 14, Page 107 in the office of the Register of Deeds of Stevens County, Kansas. (Tract 3)
- 28. Oil & Gas Lease executed by and between Charles M. Dudley, a single man and Katie M. Boles, Trustee under will of Charles E. Dudley, Deceased -and- Northern Natural Gas Company recorded June 15, 1946 in Book 14, Page 259 in the office of the Register of Deeds of Stevens County, Kansas. (Tract 3)
- 29. Oil & Gas Lease executed by and between J.E. Cross and Edith Cross, his wife -and- Alf M. Landon and D.E. Ackers recorded June 23, 1945 in Book 13, Page 443 in the office of the Register of Deeds of Stevens County, Kansas. (Tracts 1 & 2)
- 30. Oil & Gas Lease executed by and between Dr. E.A. Loomis and Myra M. Loomis, his wife -and-Western Production Company a corp., recorded November 8, 1930 in Book M-3, Page 453 in the office of the Register of Deeds of Stevens County, Kansas. (Tracts I & 2)
- 31. Oil & Gas Lease executed by and between Dr. E.A. Loomis and Myra M. Loomis, his wife -and- Magnolia Petroleum Company recorded in Book 23, Page 101 in the office of the Register of Deeds of Stevens County, Kansas. (Tracts 1 & 2)
- 32. Oil & Gas Lease executed by and between O. G. Hinshaw and Lorena Hinshaw, his wife -and- A. C. Moorhead, recorded November 30, 1942 in Book 11, Page 464 in the office of the Register of Deeds of Stevens County, Kansas. (Tract 7)

- 33. Oil & Gas Lease executed by and between Sarah H. Cook, a widow and A. C. Moorhead recorded December 10, 1942 in Book 11, Page 467 in the office of the Register of Deeds of Stevens County, Kansas. (Tract 7)
- 34. Terms and provisions of Affidavit Declaring Ownership of Leasehold Interests recorded September 1, 2009 in Book 258, Page 528 in the office of the Register of Deeds of Stevens County, Kansas. (Tract 6)
- 35. Oil & Gas Lease executed by and between Winslow H. Tilford aka W.H. Tilford and Cora B. Tilford, his wife -and-Magnolia Petroleum Company dated July 2, 1937 and recorded in Book 8, Page 503; Affidavit of Production recorded December 20, 2010 in Book 268, Page 168 in the office of the Register of Deeds of Stevens County, Kansas. (Tracts 3 & 5)
- 36. Oil & Gas Lease executed by and between Guy Fairchild and Opal Fairchild his wife -and- A. C. Moorhead recorded January 30, 1943 in Book 6, Page 172 in the office of the Register of Deeds of Grant County, Kansas. (Tract 8)
- Terms and provisions of the Affidavit of Tenancy as to leasehold interest executed by and between Jimmy J. Moss and Jackie Moss, Lessors -and- John L. Brower and Donna Brower, Lessees, recorded November 16, 1999 in Book 189, Page 517 in the office of the Register of Deeds of Stevens County, Kansas. (Tracts 1, 2, 3, 4 & 7)
- 38. Terms and provisions of the Right of Way Agreement as to road or highway recorded April 16, 1947 in Misc. Book R, Page 393 in the office of the Register of Deeds of Stevens County, Kansas. (Tracts 1 & 2)
- 39. Easement granted to The Pioneer Telephone Association, Inc. recorded October 13, 1989 in Book 134, Page 323 in the office of the Register of Deeds of Stevens County, Kansas. (Tracts 1 & 2)
- 40. Right of Way Easement granted to The Pioneer Telephone Association, Inc. recorded July 22, 1996 in Book 169, Page 933 in the office of the Register of Deeds of Stevens County, Kansas. (Tracts 1 & 2)
- 41. Easement for Pipeline Right of Way granted to The United States of America recorded February, 1962 in Book 37, Page 148 in the office of the Register of Deeds of Stevens County, Kansas. (Tract 1)
- Facilities Easement granted to Mobil Oil Corporation recorded May 21, 1998 in Book 180, Page 208 in the office of the Register of Deeds of Stevens County, Kansas. (Tracts 1 & 2)
- 43. Easement granted to SWK1 Stevens NE Inc. by the Right of Way Grant recorded May 27, 1999 in Book 186, Page 923 in the office of the Register of Deeds of Stevens County, Kansas. (Tracts 1 & 2)
- 44. Easement granted to The Argus Pipe Line Company by the Pipe Line Right of Way recorded April 15, 1930 in Misc. Book I, Page 253 in the office of the Register of Deeds of Stevens County, Kansas. (Tract 3)
- 45. Easement granted to Northern Natural Gas Company recorded June 27, 1951 in Book 28, Page 558 in the office of the Register of Deeds of Stevens County, Kansas. (Tract 3)
- 46. Fasement granted to Mobil Oil Corporation by the Right of Way Agreement recorded September 12, 1985 in Book 112, Page 428 in the office of the Register of Deeds of Stevens County, Kansas. (Tract 3)
- 47. Terms and provisions of Right of Way Agreement recorded July 24, 1990 in Book 138, Page 325 in the office of the Register of Deeds of Stevens County, Kansas. (Tract 3)
- 48. Easement granted to The Argus Pipe Line Company by the Pipe Line Right of Way recorded April 15, 1930 in Misc. Book I, Page 251 in the office of the Register of Deeds of Stevens County, Kansas. (Tract 3)

- 49. Basement granted to Northern Natural Gas Company, Division of InterNorth, Inc., a Delaware corporation, by the Pipeline Right-of-Way recorded February 9, 1983 in Book 100, Page 74 in the office of the Register of Deeds of Stevens County, Kansas. (Tract 3)
- 50. Easement granted to Mobil Oil Corporation by the Right of Way Agreement recorded August 7, 1985 in Book 111, Page 119 in the office of the Register of Deeds of Stevens County, Kansas. (Tract 3)
- 51. Terms and provisions of Easement as to water line recorded March 2, 1978 in Book 80, Page 413 in the office of the Register of Deeds of Stevens County, Kansas. (Tract 3)
- 52. Pipeline Easement granted to Northern Natural Gas Company, Division of InterNorth, Inc., a Delaware corporation, recorded February 9, 1983 in Book 100, Page 80 in the office of the Register of Deeds of Stevens County, Kansas. (Tract 3)
- 53. Pipeline Easement granted to Mobil Oil Corporation recorded December 23, 1999 in Book 189, Page 1009 in the office of the Register of Deeds of Stevens County, Kansas. (Tract 3)
- 54. Right of Way Easement granted to Pioneer Electric Cooperative, Inc. recorded March 23, 2009 in Book 255, Page 343 in the office of the Register of Deeds of Stevens County, Kansas. (Tract 3)
- Easement granted to The Argus Pipe Line Company by the Pipe Line Right of Way recorded April 15, 1930 in Misc. Book I, Page 250 in the office of the Register of Deeds of Stevens County, Kansas. (Tract 4)
- Right of Way Easement granted to Pioneer Electric Cooperative, Inc. recorded March 23, 2009 in Book 255, Page 344 in the office of the Register of Deeds of Stevens County, Kansas. (Tract 4)
- Easement granted to The Argus Pipe Line Company by the Pipe Line Right of Way recorded April 15, 1930 in Misc. Book I, Page 249 in the office of the Register of Deeds of Stevens County, Kansas. (Tract 5)
- 58. Easement granted to Northern Natural Gas Company recorded June 29, 1945 in Misc. Book Q, Page 31 in the office of the Register of Deeds of Stevens County, Kansas. (Tract 5)
- 59. Easement as to road or highway granted to Stevens County, Kansas by the Right of Way Agreement recorded April 18, 1958 in Book 34, Page 379 in the office of the Register of Deeds of Stevens County, Kansas. (Tract 5)
- 60. Right of Way Easement granted to Northern Natural Gas Company recorded October 23, 1978 in Book 83, Page 125 in the office of the Register of Deeds of Stevens County, Kansas. (Tract 5)
- Facilities Easement granted to KN Energy, Inc. recorded June 9, 1998 in Book 180, Page 633 in the office of the Register of Deeds of Stevens County, Kansas. (Tract 5)
- Easement granted to ONEOK Field Services Company by the Grant of Right of Way recorded March 14, 1903 in Book 208, Page 493 in the office of the Register of Deeds of Stevens County, Kansas. (Tract 5)
- 63. Right of Way Easement granted to Pioneer Electric Cooperative, Inc. recorded March 23, 2009 in Book 255, Page 345 in the office of the Register of Deeds of Stevens County, Kansas. (Tract 5)
- 64. Pipeline Easement granted to Northern Natural Gas Company recorded August 14, 1979 in Book 86, Page 253 in the office of the Register of Deeds of Stevens County, Kansas. (Tract 6)
- 65. Easement granted to Mobil Oil Corporation by the Right of Way Agreement recorded October 1, 1984 in Book 106, Page 135 in the office of the Register of Deeds of Stevens County, Kansas. (Tract 7)

- 66. Easement granted to Mobil Oil Corporation by the Right of Way Agreement recorded February 25, 1987 in Book 122, Page 632 in the office of the Register of Deeds of Stevens County, Kansas. (Tract 7)
- 67. Easement granted to Mobil Oil Corporation by the Right of Way Agreement recorded August 14, 1991 in Book 146, Page 168 in the office of the Register of Deeds of Stevens County, Kansas. (Tract 7)
- 68. Terms and provisions of Surface Easement Agreement recorded April 20, 2007 in Book 240, Page 364 in the office of the Register of Deeds of Stevens County, Kansas. (Tract 7)
- 69. Easement granted to Magnolia Petroleum Company by the Right of Way Agreement recorded February 14, 1948 in Book 24, Page 23 in the office of the Register of Deeds of Stevens County, Kansas. (Tract 7)
- 70. Terms and provisions of Order as to water line for purpose of crossing public road, recorded in Book 81, Page 29 in the office of the Register of Deeds of Stevens County, Kansas. (Tract 3)
- Right of Way Easement granted to Richfield Gas Storage System, an Oklahoma General Partnership, recorded March 7, 1994 in Book 6, Page 432 in the office of the Register of Deeds of Grant County, Kansas. (Tract 8)
- 72. Terms and provisions of DWR Field Office Application for Approval to Change the Place of Use and/or the Point of Diversion recorded January 28, 2014 in Book 290, Page 166 in the office of the Register of Deeds of Stevens County, Kansas. (Tracts 1, 2, 3 & 4)
- 73. Terms and provisions of DWR Field Office Application for Approval to Change the Place of Use and/or the Point of Diversion recorded January 28, 2014 in Book 290, Page 172 in the office of the Register of Deeds of Stevens County, Kansas. (Tracts 1, 2, 3 & 4)
- 74. Terms and provisions of DWR Field Office Application for Approval to Change the Place of Use and/or the Point of Diversion recorded January 28, 2014 in Book 290, Page 179 in the office of the Register of Deeds of Stevens County, Kansas. (Tracts 1, 2, 3 & 4)
- 75. Terms and provisions of DWR Field Office Application for Approval to Change the Place of Use and/or the Point of Diversion recorded January 28, 2014 in Book 290, Page 185 in the office of the Register of Deeds of Stevens County, Kansas. (Tracts 1, 2, 3 & 4)
- 76. Terms and provisions of DWR Field Office Application for Approval to Change the Place of Use and/or the Point of Diversion recorded January 28, 2014 in Book 290, Page 158 in the office of the Register of Deeds of Stevens County, Kansas. (Tracts 1, 2, 3 & 4)
- 77. Terms and provisions of DWR Field Office Application for Approval to Change the Place of Use and/or the Point of Diversion recorded January 28, 2014 in Book 290, Page 152 in the office of the Register of Deeds of Stevens County, Kansas. (Tracts 1, 2, 3 & 4)
- 78. Terms and provisions of DWR Field Office Application for Approval to Change the Place of Use and/or the Point of Diversion recorded January 28, 2014 in Book 290, Page 146 in the office of the Register of Deeds of Stevens County, Kansas. (Tracts 1, 2, 3 & 4)
- 79. Terms and provisions of DWR Field Office Application for Approval to Change the Place of Use and/or the Point of Diversion recorded January 28, 2014 in Book 290, Page 140 in the office of the Register of Deeds of Stevens County, Kansas. (Tracts 1, 2, 3 & 4)
- Terms and provisions of Access Easement recorded August 8, 2013 in Book 13, Page 120 in the office of the Register of Deeds of Grant County, Kansas. (Tract 8)

- 81. Terms and provisions of Boundary Survey recorded April 23, 2013 in Book 4, Page 26 in the office of the Register of Deeds of Grant County, Kansas. (Tract 8)
- 82. The policy to be issued in furtherance of this commitment will contain the following exception: No coverage is provided under the terms of this policy for Financing Statements and/or Security Agreements filed with the Uniform Commercial Code Office of the Secretary of State.
- All reservations as reserved in the patents issued by the United States of America.
- 84. Rights of the public, State of Kansas, Counties of Stevens and Grant, in and to that portion of subject lands taken or used for road purposes, whether by easement or fee title.
- 85. The policy, when issued, will not insure the right to maintain any boundary wall or fence located beyond the subject property.

Commitment No: C36095

ALTA LAND TITLE ASSOCIATION UNION TITLE COMPANY

Old Republic National Title Insurance Company Fidelity National Title Insurance Company

Affiliates: Union Bank and Trust Company Privacy Policy Notice

PURPOSE OF THIS NOTICE

Title V of the Gramm-Leach-Bitley Act (GLBA) generally prohibits any financial institution, directly or through its affiliates, from sharing nonpublic personal information about you with a nonaffiliated third party unless the Institution provides you with a notice of its privacy policies and practices, such as the type of information that it collects about you and the categories of persons or entities to whom it may be disclosed. In compliance with the GLBA, we are providing you with this document, which notifies you of the privacy policy and practices of Union Title Company, Old Republic National Title Insurance Company, and Fidelity National Title Insurance Company.

We may collect nonpublic personal information about you from the following sources:

Information we receive from you such as on applications or other forms.

Information about your transactions we secure from our files, or from our affiliates or others.

Information we receive from a consumer reporting agency.

Information that we receive from others in your transaction, such as the real estate agent or lender.

Unless it is specifically stated otherwise in an amended Privacy Policy Notice, no additional nonpublic personal information will be collected about you.

We may disclose any of the above information that we collect about our customers or former customers to our affiliates or to nonaffiliated third parties as permitted by law.

We also may disclose this information about our customers or former customers to the following types of nonaffiliated companies that perform services on our behalf or with whom we have joint marketing agreements:

Financial service providers such as companies engaged in banking, consumer finance, securities and insurance.

Non-financial companies such as envelope stuffers and other fulfillment service providers.

WE DO NOT DISCLOSE ANY NONPUBLIC PERSONAL INFORMATION ABOUT YOU WITH ANYONE FOR ANY PURPOSE THAT IS NOT SPECIFICALLY PERMITTED BY LAW.

We restrict access to nonpublic information about you to those employees who need to know that information in order to provide products or services to you. We maintain physical, electronic and procedural safeguards that comply with federal regulations to guard your nonpublic personal information.







950 North Liberty Drive, Columbia City, IN 46725 800.451.2709 / 260.244.7606 www.schraderauction.com



120 Regency Parkway, Ste. 116, Omaha, NE 68114 402.548.4006 / 402.981.8831 www.lundco.com