

Goldsby, Oklahoma small acreages, home sites and farm

WEDNESDAY, JUNE 21 AT 2PM

held at Southwind Hills, Goldsby, Oklahoma

INFORMATION BOOKLET



DISCLAIMER

All information contained is believed to be accurate and from accurate resources. However, buyers are encouraged to do their own due diligence. Schrader Auction Company assumes no liability for the information provided.

AUCTION

BRENT WELLINGS • 972-768-5165 • brent@schraderauction.com



950 N. Liberty Dr., Columbia City, IN 46725 800.451.2709 | 260.244.7606 | www.schraderauction.com

Follow us and download our new Schrader iOS app









BOOKLET INDEX





Real Estate Auction Registration Forms
Tract Descriptions & Auction Terms
Location Map
Tract Map
Soils Map & Productivity Information
Topographic Map
Flood Zone Map
FSA Information
Tax Statements
Title Commitment
Residential Summary Sheet
House Photos
Irrigation Equipment Photos
Property Photos



BIDDER PRE-REGISTRATION FORM

WEDNESDAY, JUNE 21, 2017 1371 ACRES – GOLDSBY, OKLAHOMA 746 ACRES – NEW CASTLE, OKLAHOMA

This form must be received at Schrader Real Estate and Auction Company, Inc., P.O. Box 508, Columbia City, IN, 46725
Fax # 260-244-4431, no later than Wednesday, June 14, 2017.

BIDDER INFORMATION	
	(FOR OFFICE USE ONLY)
Name	Bidder #
Address	
City/State/Zip	
Telephone: (Res) (Office)	
My Interest is in Tract or Tracts #	
BANKING INFORMATION	
Check to be drawn on: (Bank Name)	
City, State, Zip:	
Contact: Phone No:	
HOW DID YOU HEAR ABOUT THIS A	UCTION?
☐ Brochure ☐ Newspaper ☐ Signs ☐ Internet ☐ Radio	o 🗆 TV 🗆 Friend
□ Other	
WOULD YOU LIKE TO BE NOTIFIED OF FUT	
☐ Regular Mail ☐ E-Mail	
□ Tillable □ Pasture □ Ranch □ Timber □ Recreation	onal Building Sites
What states are you interested in?	
Note: If you will be bidding for a partnership, corporation or other entity, y with you to the auction which authorizes you to bid and sign a Purchase Ag	
I hereby agree to comply with terms of this sale including, but not limited to, premiums, and signing and performing in accordance with the contract if I am Real Estate and Auction Company, Inc. represents the Seller in this transaction	the successful bidder. Schrader

Date: _____

Signature:

Online Auction Bidder Registration 1371± Acres • Goldsby, Oklahoma 746± Acres • Newcastle, Oklahoma Wednesday, June 21, 2017

This registration form is for the auction listed above only. The person signing this form is personally responsible for any bids placed on the auction site, whether bidding on behalf of their personal account or on behalf of a corporation or other third party. If you are bidding on behalf of a third party, you are responsible for obtaining the necessary documentation authorizing you to bid on behalf of the third party. Schrader Real Estate and Auction Co., Inc. will look to the herein registered bidder for performance on any bid placed on this auction if you are the successful high bidder.

As the registered bidder, I hereby agree to the following statements:

1.	My name and physical address is as follows:
	My phone number is:
2.	I have received the Real Estate Bidder's Package for the auction being held on Wednesday, June 21, 2017 at 2:00 PM.
3.	I have read the information contained in the Real Estate Bidder's Package as mailed to me or by reading the documents on the website (www.schraderauction.com) and understand what I have read.
4.	I hereby agree to comply with all terms of this sale, including paying all applicable buyer's premiums, and signing and performing in accordance with the Real Estate Purchase Agreement if I am the successful bidder.
5.	I understand that Schrader Real Estate and Auction Co., Inc. represent the Seller in this transaction.
6.	I am placing a deposit with Schrader Real Estate and Auction Co., Inc. Escrow in the amount of \$ I understand that the maximum bid or combination of bids I place may not exceed an amount equal to ten times the amount of my deposit. My deposit is being conveyed herewith in the form of a cashier's check payable to Schrader Real Estate and Auction, Co., Inc. Escrow or via wire transfer to the escrow account of Schrader Real Estate and Auction, Co., Inc. per the instructions below. I understand that my deposit money will be returned in full via wire transfer on the next business day if I am not the successful high bidder on any tract or combination of tracts.
	Schrader Real Estate & Auction Company, Inc. 950 North Liberty Drive / P.O. Box 508, Columbia City, IN 46725 Phone 260-244-7606; Fax 260-244-4431

7.	My bank routing number is and bank account number is
	(This for return of your deposit money). My bank name, address and phone number is:
8.	TECHNOLOGY DISCLAIMER: Schrader Real Estate and Auction Co., Inc., its affiliates, partners and vendors, make no warranty or guarantee that the online bidding system will function as designed on the day of sale. Technical problems can and sometimes do occur. If a technical problem occurs and you are not able to place your bid during the live auction, Schrader Real Estate and Auction Co., Inc., its affiliates, partners and vendors will not be held liable or responsible for any claim of loss, whether actual or potential, as a result of the technical failure. I acknowledge that I am accepting this offer to place bids during a live outcry auction over the Internet <i>in lieu of actually attending the auction</i> as a personal convenience to me.
9.	This document and your deposit money must be received in the office of Schrader Real Estate & Auction Co., Inc. by 4:00 PM , Wednesday , June 14 , 2017 . Send your deposit and return this form via fax to: 260-244-4431 .
unde	rstand and agree to the above statements.
Regist	ered Bidder's signature Date
Printe	d Name
This d	ocument must be completed in full.
_	receipt of this completed form and your deposit money, you will be sent a bidder number assword via e-mail. Please confirm your e-mail address below:
E-mai	l address of registered bidder:
conve	you for your cooperation. We hope your online bidding experience is satisfying and nient. If you have any comments or suggestions, please send them to: @schraderauction.com or call Kevin Jordan at 260-229-1904.

For wire instructions please call 1-800-451-2709.

TRACT DESCRIPTIONS



Goldsby, Oklahoma

SMALL ACREAGES, HOME SITES AND FARM

The Graham Parm is the headquarters of the famous Johnson Ranch and has never been offered to the public until now! Located just 8 miles south of downtown Norman, Oklahoma immediately off I-35 Ladd Road Exit 101. The property extends north and east from there, encompassing a ridgeline along Ladd Avenue, which overlooks the fertile cropland below. Many of the small acreage and potential home site tracts in this offering feature terrific views of the vast farmland and South Canadian River bottom on the east side of the property. With tracts ranging from 7± to 160± acres, there are options to explore in this exciting auction for all types of potential buyers. Whether you are searching from terrific potential home sites, unimproved investment land in the path of development or to acquire productive farmland with income producing potential take the time to explore the possibilities the Graham Farm has to offer. During the auction on June 21, you may place bids on any individual tract or combinations of parcels that best fit your needs.

WEDNESDAY, JUNE 21 AT 2PM

TRACT 1: 10± acres at the intersection of Ladd Rd and Ladd Ave.

TRACT 2: 10± acres off Ladd Rd that partially wooded with abundance of mature trees and impressive creek on the east side.

TRACT 3: 21± acres along Ladd Ave with gorgeous terrain and mature trees.

TRACT 4: 13± acres along Ladd Ave that is partially wooded with a nice rolling

TRACT 5: 13± acres along Ladd Ave with good elevation and views to the east.

TRACT 6: 12± acres along Ladd Ave with a mixture of pasture and mature trees.

TRACT 7: 20± acres along Ladd Ave with a mixture of pasture and mature trees with a nice creek.

TRACT 8: 72± acres along Ladd Ave that include the 2,757 SF Pre-1900 Historic Farm House with an impressive view of the farmland bottoms below to the east. Also included in this parcel are a open sided hay barn, bunk style two story barn, cattle working pens, 7 individually fenced traps, grain storage facilities, two farm labor homes and a domestic well.

TRACT 9: 26± acres at the intersection of Ladd Ave and 290th Street with terrific views to the east.

TRACT 10: 19± acres at the intersection of Ladd Ave and 290th Street with great views to the east.

TRACT 11: 7± acres along Ladd Ave with terrific views over the farmland below.

TRACT 12: 20± acres along Ladd Ave.

TRACT 13: 20± acres along Ladd Ave with mature trees lining the back fence.

TRACT 14: 20± acres along Ladd Ave with mature trees lining the back fence.

TRACT 15: 15± acres along Ladd Ave with mature trees and a nice creek on the east side.

TRACT 16: 12± acres along Ladd Ave with mature trees and a nice creek.

TRACT 17: 12± acres along Ladd Ave with mature trees and a nice creek.

TRACT 18: 65± acres "Swing Tract" that is currently planted to alfalfa that is a combination of Hawley Fine Sandy Loam and Miller Silty Clay soils. The north boundary of this parcel is lined with large mature trees and the South Canadian

TRACT 19: 150± acres along 290th Street, currently under center pivot irrigation and is planted to Bermuda for turf production. This parcel will include an existing irrigation well and is primarily Hawley Fine Sandy Loam, Miller Silty Clay and Keokuk Loam soils.

TRACT 20: 70± acres along 290th Street, currently there is a corn crop on this parcel and it is being dryland farmed. Soil types consist of Hawley Fine Sandy Loam and Miller Silty Clay.

TRACT 21: 160± acres currently planted to Alfalfa and being dryland farmed. Primary soil are Keokuk Loam and Miller Silty Clay on this parcel.

TRACT 22: 160± acres that are currently under center pivot irrigation and include an irrigation well, the rights to the existing well will remain solely with the Tract 22 buyer. Primary soil types include Miller Silty Clay and Keokuk Loam.

TRACT 23: 160± acres that are currently under center pivot irrigation, primary soil types are Miller Silty Clay, Hawley Fine Sandy Loam, Keokuk Loam and Gracemont Fine Sandy Loam.

TRACT 24: 152± acres along the banks of the South Canadian River. The parcel has outstanding potential for trophy deer, waterfowl and turkey hunting; along with some nice pasture land.

TRACT 25: 132± acres along the banks of the South Canadian River. This is another parcel with outstanding recreational potential, mature trees, thick cover and plenty of open space within minutes of the OKC metro.

PROCEDURE: Tracts 1 through 38 will be offered in individual tracts, in any combination of these tracts, or as a total unit per auction date and time. There will be open bidding on all tracts and combinations during the auctions as determined by the Auctioneer. Bids on tracts, tract combinations and the total property may compete. The property will be sold in the manner resulting in the highest total sale price.

MULTI-PROPERTY AUCTION: This brochure includes details on Tracts 26 through 38 of a multiple property auction that includes 38 total tracts. More details on Tracts 1 through 25 are available by visiting www.schraderauction.com or by calling 1-800-451-2709. BUYER'S PREMIUM: The contract purchase price will include a Buyer's Premium equal to 4% of the bid amount.

DOWN PAYMENT: 10% of the total contract purchase price will be due as a down payment on the day of auction, with the balance due in cash at closing. The down payment may be made in the form of cashier's check, personal check, or corporate check. YOUR BIDDING IS NOT CONDITIONAL UPON FINANCING, SO BE SURE YOU HAVE ARRANGED FINANCING, IF NEEDED, AND ARE CAPABLE OF PAYING CASH AT CLOSING.

APPROVAL OF BID PRICES: All successful bidders will be required to enter into purchase agreements at the auction site immediately following the close of the auction. The auction bids are subject to the acceptance or rejection by the Seller.

DEED: Seller shall be obligated to convey a merchantable title by Warranty Deed

EVIDENCE OF TITLE: Seller agrees to make available to bidder a preliminary title insurance commitment to review prior to auction. The cost of title insurance, if the buyer(s) elects to purchase the title insurance policy, will be the responsibility of the buyer(s). Seller agrees to provide merchantable title to the property subject to matters of record, general conditions of title, and similar related matters. All tracts sold "AS-IS".

CLOSING: The closing shall take place 45 days after the auction, or as soon thereafter as any necessary surveys are conducted and applicable closing documents are completed by Seller.

POSSESSION: Possession of the land shall be at closing, subject to rights of current tenants. Tracts 18, 20, 21, 22 and 23 are subject to a farm lease that expires at harvest of existing 2017 crops. Tract 19 is subject to a farm lease that expires June 30th, 2017. Tracts 26 through 38 are subject to a pasture lease that expires December 31st, 2017. REAL ESTATE TAXES: Real Estate taxes shall be prorated to the date

MINERALS: Seller will not specifically except or reserve any mineral rights, however; the Seller, Auction Company or its agents make no representation or warranty to the extent of mineral ownership, if any, held by Seller.

SURVEY: The Seller shall provide a new survey where there is no existing legal description or where new boundaries are created by the tract divisions in this auction. Any need for a new survey shall be determined solely by the Seller. Seller and successful bidder shall each pay half (50:50) of the cost of the survey. The type of survey performed shall be at the Seller's option and sufficient for providing title insurance. Closing prices shall be adjusted to reflect any difference between advertised and surveyed acres, if a new survey is determined to be necessary by the Seller

ACREAGE AND TRACTS: All acreages are approximate and have

been estimated based on current legal descriptions and/or aerial photos. Any corrections, additions, or deletions will be made known

prior to the auction. **AGENCY:** Schrader Real Estate and Auction Company, Inc. and their representatives are exclusive agents of the Seller

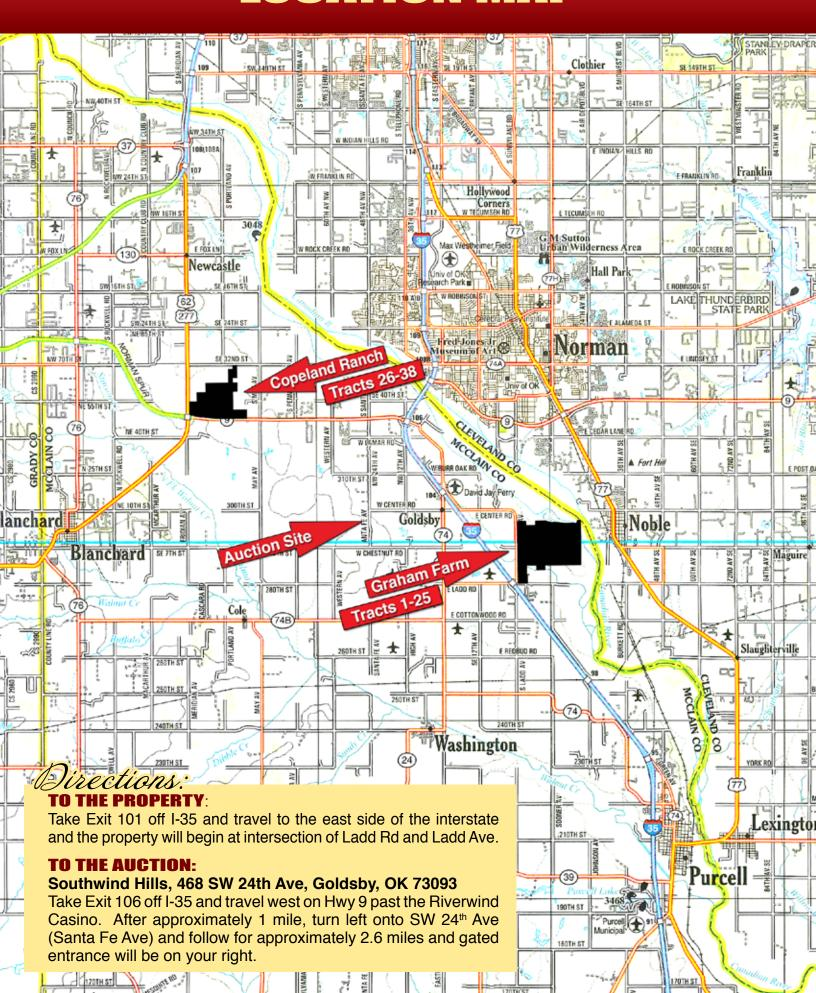
DISCLAIMER AND ABSENCE OF WARRANTIES: All information contained in this brochure and all related materials are subject to the terms and conditions outlined in the Purchase Agreement. The property is being sold on an "AS IS, WHERE IS" basis, and no warranty or representation, either expressed or implied, concerning the property is made by the Seller or the Auction Company. All sketches and dimensions in the brochure are approximate. Each potential bidder is responsible for conducting his or her own independent inspections, investigations, inquiries, and due diligence concerning the property. The information contained in this brochure is subject to verification by all parties relying on it. No liability for its accuracy, errors, or omissions is assumed by the Seller or the Auction Company. Conduct of the auction and increments of bidding are at the direction and discretion of the Auctioneer. The Seller and Selling Agents reserve the right to preclude any person from bidding if there is any question as to the person's credentials, fitness, etc. All decisions of the Auctioneer are final. ANY ANNOUNCEMENTS MADE THE DAY OF THE SALE TAKE PRECEDENCE OVER PRINTED MATERIAL OR ANY OTHER ORAL STATEMENTS MADE

NEW DATE, CORRECTIONS AND CHANGES: Please arrive prior to scheduled auction time to inspect any changes or additions to the property information.

OWNER: South Canadian Land, LLC

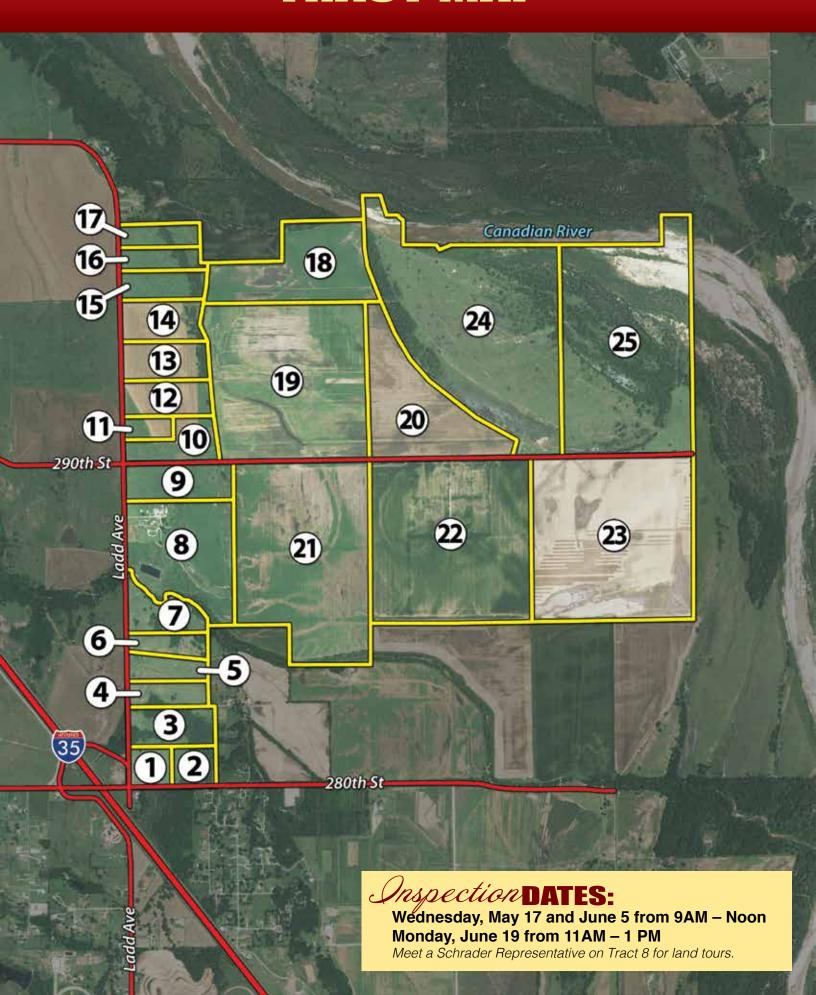
LOCATION MAP

LOCATION MAP



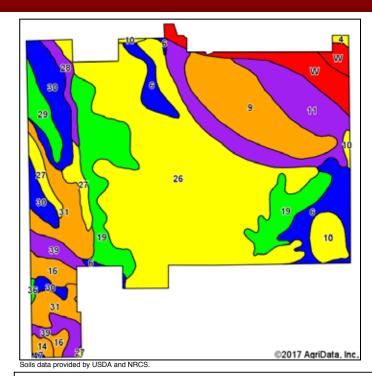
TRACT MAP

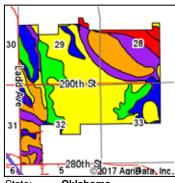
TRACT MAP



SOILS MAP

SOILS MAP





State: Oklahoma
County: McClain
Location: 32-8N-2W
Township: Purcell
Acres: 1450
Date: 5/15/2017

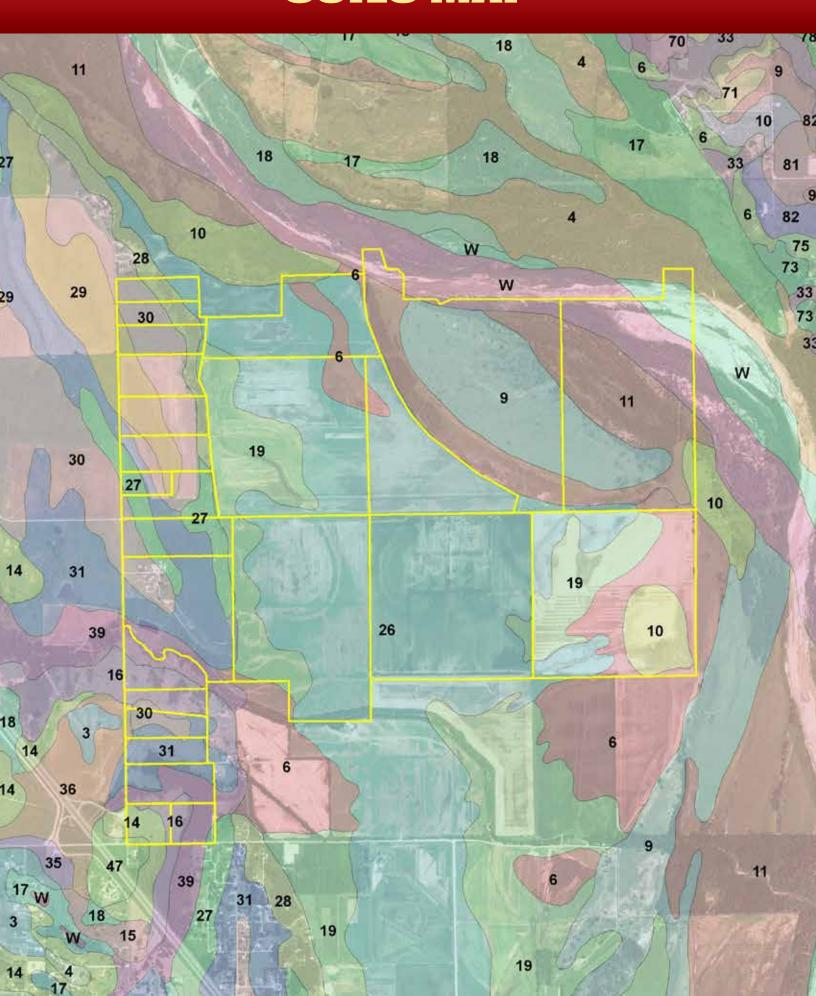






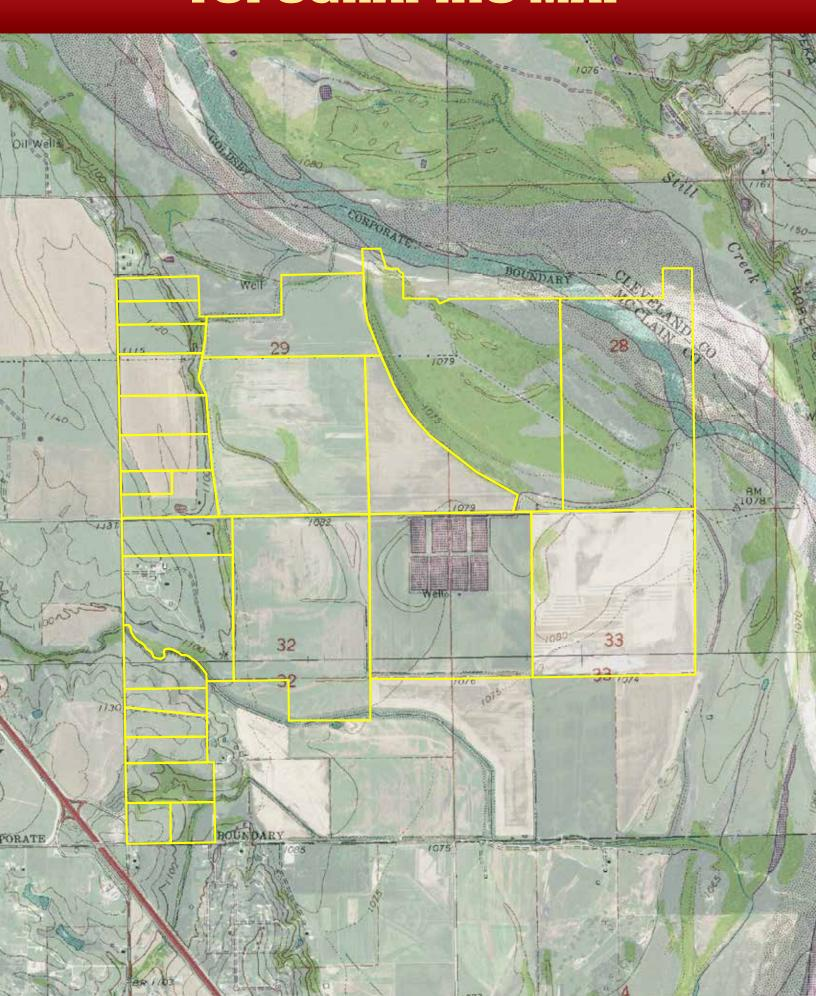
	Symbol: OK087, Soil A Soil Description	Acres	Percent	Non-Irr	Non-Irr	Irr	Grain	Improved	Wheat	Introduced	Caucasian	Peanuts	Cotton
			of field	Class Legend	Class	Class	sorghum	bermudagrass		bluestem	bluestem		lint
26	Miller silty clay, 0 to 1 percent slopes, occasionally flooded	525.43	36.2%		IVw		60	7	35	9	11		46
19	Keokuk loam, 0 to 1 percent slopes, rarely flooded	150.92	10.4%		le		64	9	35	9	11	1590	605
11	Gracemore loam, 0 to 1 percent slopes, frequently flooded	144.16	9.9%		Vw		2	7	1	7	8	65	
9	Gaddy-Gracemore complex, 0 to 1 percent slopes, occasionally flooded	135.41	9.3%		IIIe		30	6	19	5	6	780	
31	Minco silt loam, 3 to 5 percent slopes	81.61	5.6%		Ille		44	6	30	5	7	1575	440
6	Hawley fine sandy loam, 0 to 1 percent slopes, rarely flooded	79.73	5.5%		lle		56	8	35	6	8	1380	115
30	Minco silt loam, 1 to 3 percent slopes	76.59	5.3%		lle		46	6	30	5	6	1435	440
W	Water	54.22	3.7%		VIII								
39	Ashport, Port, and Pulaski soils, 0 to 1 percent slopes, frequently flooded	37.49	2.6%		Vw			8					
10	Gracemont fine sandy loam, 0 to 1 percent slopes, occasionally flooded	35.87	2.5%		IVw		34	9	24	4	1		304
27	Minco very fine sandy loam, 5 to 8 percent slopes	33.12	2.3%		IVe		4	5	23	5	6	110	30
16	Grant silt loam, 5 to 8 percent slopes, eroded	26.94	1.9%		Ille		31	5	21	4	5	85	234
29	Minco silt loam, 0 to 1 percent slopes	26.87	1.9%		le	le	50	6	35	5	6	1615	448
28	Minco very fine sandy loam, 8 to 30 percent slopes	17.89	1.2%		VIIe		2	4	1			55	15
W	Water	11.35	0.8%		VIII								
14	Grant silt loam, 3 to 5 percent slopes, eroded	7.08	0.5%		Ille		30	5	20	4	4		248
4	Gracemore-Gaddy complex, 0 to 1 percent slopes, occasionally flooded	2.77	0.2%		IVw		30	6	18	5	6	325	
36	Pond Creek silt loam, 1 to 3 percent slopes	1.64	0.1%		le	le	50	5	35	5		85	32
47	Teller loam, 1 to 3 percent slopes	0.91	0.1%		lle	lle	55	6	39	5	6	1496	24
				We	eighted A		42.1	6.7	25.8	6.7	8	521.5	308.

SOILS MAP



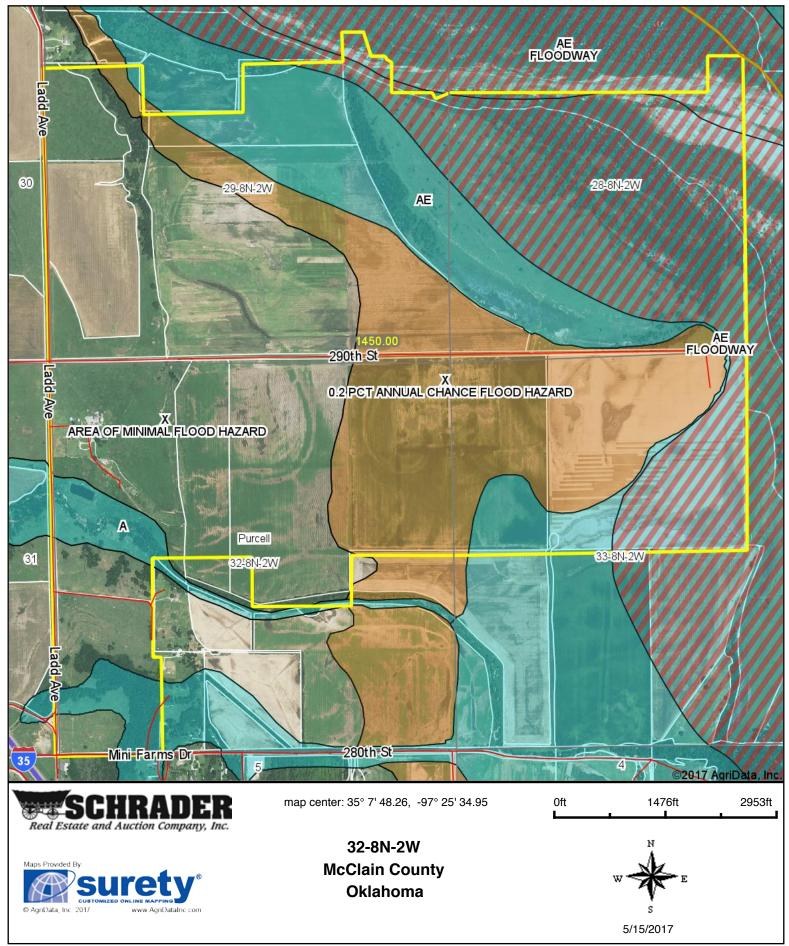
TOPOGRAPHIC MAP

TOPOGRAPHIC MAP



FLOOD ZONE MAP

FLOOD ZONE MAP



FSA INFORMATION

OKLAHOMA MCCLAIN

USDA

United States Department of Agriculture Farm Service Agency

FARM: 4717

Crop Year: 2017

Prepared: May 17, 2017

MCCLAIN
Form: FSA-156EZ

See Page 2 for non-discriminatory Statements.

Abbreviated 156 Farm Record

Operator Name

Farms Associated with Operator : 40-087-4717
CRP Contract Number(s) : None

	Farm Land Data								
Farmland	Cropland	DCP Cropland	WBP	WRP	CRP	GRP	Sugarcane	Farm Status	Number Of Tracts
665.15	124.67	124.67	0.00	0.00	0.00	0.00	0.00	Active	2
State Conservation	Other Conservation	Effective DCP Cropland	Double Cropped		MPL	Acre Election	EWP	DCP Ag. Rela	ated Activity
0.00	0.00	124.67	0.00		0.00	No	0.00	0.00	

Crop Election Choice						
ARC Individual	ARC County	Price Loss Coverage				
None	None	WHEAT, OATS, CORN, SORGH				

DCP Crop Data								
Crop Name	Base Acres	CCC-505 CRP Reduction Acres	CTAP Yield	PLC Yield	HIP			
Wheat	61.50	0.00	0	37				
Oats	3.90	0.00	0	53				
Corn	28.30	0.00	0	74				
Grain Sorghum	16.30	0.00	0	38				

TOTAL 110.00 0.00

NOTES

Tract Number : 9159

Description : Pt. 29 & 32-8N-2W

BIA Unit Range Number :

HEL Status : HEL determinations not completed for all fields on the tract

Wetland Status : Tract contains a wetland or farmed wetland

WL Violations : None

Owners : SOUTH CANADIAN LAND, LLC

Other Producers :

	Tract Land Data								
Farm Land	Cropland	DCP Cropland	WBP	WRP	CRP	GRP	Sugarcane		
371.09	124.67	124.67	0.00	0.00	0.00	0.00	0.00		
State Conservation	Other Conservation	Effective DCP Cropland	Double Cropped	MPL	EWP	DCP Ag. Related Activity			
0.00	0.00	124.67	0.00	0.00	0.00	0.00			

DCP Crop Data							
Crop Name	Base Acres	CCC-505 CRP Reduction Acres	CTAP Yield	PLC Yield			
Wheat	61.50	0.00	0	37			
Oats	3.90	0.00	0	53			
Corn	28.30	0.00	0	74			
Grain Sorghum	16.30	0.00	0	38			

OKLAHOMA MCCLAIN

Form: FSA-156EZ

USDA

United States Department of Agriculture Farm Service Agency

FARM: 4717 Prepared: May 17, 2017

Crop Year: 2017

Abbreviated 156 Farm Record

Tract 9159 Continued ...

TOTAL 110.00 0.00

NOTES

Tract Number : 9160

Description : Pt. 28 & 29-8N-2W

BIA Unit Range Number :

HEL Status : HEL determinations not completed for all fields on the tract

Wetland Status : Tract contains a wetland or farmed wetland

WL Violations : None

Owners : SOUTH CANADIAN LAND, LLC

Other Producers :

			Tract Land D	ata			
Farm Land	Cropland	DCP Cropland	WBP	WRP	CRP	GRP	Sugarcane
294.06	0.00	0.00	0.00	0.00	0.00	0.00	0.00
State Conservation	Other Conservation	Effective DCP Cropland	Double Cropped	MPL	EWP	DCP Ag. Rela	ated Activity
0.00	0.00	0.00	0.00	0.00	0.00	0.0	00

		DCP Crop Data		
Crop Name	Base Acres	CCC-505 CRP Reduction Acres	CTAP Yield	PLC Yield

NOTES

The U.S. Department of Agriculture (USDA) prohibits discrimination against its customers, employees, and applicants for employment on the basis of race, color, national origin, age, disability, sex, gender identity, religion, reprisal, and where applicable, political beliefs, marital status, familial or parental status, sexual orientation, or all or part of an individual's income is derived from any public assistance program, or protected genetic information in employment or in any program or activity conducted or funded by the Department. (Not all prohibited bases will apply to all programs and/or employment activities.) Persons with disabilities, who wish to file a program complaint, write to the address below or if you require alternative means of communication for program information (e.g., Braille, large print, audiotape, etc.) please contact USDA's TARGET Center at (202) 720-2800 (voice and TDD). Individuals who are deaf, hard of hearing, or have speech disabilities and wish to file either an EEO or program complaint, please contact USDA through the Federal Relay Service at (800) 877-8339 or (800) 845-6136 (in Spanish).

If you wish to file a Civil Rights program complaint of discrimination, complete the USDA Program Discrimination Complaint Form, found online at http://www.ascr.usda.gov/complaint_filing_cust.html, or at any USDA office, or call (1866) 632-9992 to request the form. You may also write a letter containing all of the information requested in the form. Send your completed complaint form or letter by mail to U.S. Department of Agriculture, Director, Office of Adjudication, 1400 Independence Avenue, S.W., Washington, D.C. 20250-9410, by fax (202) 690-7442 or email at program.intake@usda.gov. USDA is an equal opportunity provider and employer.

OKLAHOMA MCCLAIN

United States Department of Agriculture Farm Service Agency

FARM: 4718 Prepared: May 17, 2017

Crop Year: 2017

Form: FSA-156EZ

See Page 2 for non-discriminatory Statements.

Abbreviated 156 Farm Record

Operator Name

Farms Associated with Operator:

40-049-334, 40-087-422, 40-087-596, 40-087-684, 40-087-991, 40-087-1047, 40-087-1085, 40-049-1093, 40-087-1101, 40-087-1899, 40-087-1990, 40-087-2072, 40-087-2074, 40-087-2116, 40-087-2671, 40-087-2776, 40-087-3060,

40-087-3069, 40-087-3099, 40-087-3100, 40-049-3324, 40-051-3427, 40-087-3493, 40-087-3702, 40-087-3944, 40-087-4021, 40-049-4563, 40-087-4599, 40-087-4718, 40-087-4789, 40-087-4806, 40-087-4887, 40-087-4909, 40-087-5007, 40-087-5034, 40-087-5037, 40-049-5150, 40-087-5241, 40-087-5325, 40-087-5326, 40-049-5621, 40-049-6197, 40-049-6354, 40-049-6389, 40-049-6391, 40-049-6534, 40-049-6567, 40-049-6568, 40-049-6569,

 $40-049-6570,\, 40-049-6571,\, 40-049-6572,\, 40-049-6573,\, 40-049-6574,\, 40-049-6575,\, 40-049-6577,\,$

CRP Contract Number(s) None

	Farm Land Data										
Farmland	Cropland	DCP Cropland	WBP	WRP	CRP	GRP	Sugarcane	Farm Status	Number Of Tracts		
563.31	559.65	559.65	0.00	0.00	0.00	0.00	0.00	Active	1		
State Conservation	Other Conservation	Effective DCP Cropland	Double Cropped		MPL	Acre Election	EWP	DCP Ag. Rela	ated Activity		
0.00	0.00	559.65	0.0	00	0.00	No	0.00	0.0	00		

Crop Election Choice					
ARC Individual	ARC County	Price Loss Coverage			
None	WHEAT, CORN	None			

		DCP Crop Data			
Crop Name	Base Acres	CCC-505 CRP Reduction Acres	CTAP Yield	PLC Yield	HIP
Wheat	101.77	0.00	0	37	
Corn	387.53	0.00	0	84	

TOTAL 489.30 0.00

NOTES

Tract Number 9161

Description Pt. 28, 29, 32, 33-8N-2W

BIA Unit Range Number :

HEL Status HEL determinations not completed for all fields on the tract

Wetland Status Tract contains a wetland or farmed wetland

WL Violations None

Owners SOUTH CANADIAN LAND, LLC

Other Producers

			Tract Land D	ata			
Farm Land	Cropland	DCP Cropland	WBP	WRP	CRP	GRP	Sugarcane
563.31	559.65	559.65	0.00	0.00	0.00	0.00	0.00
State Conservation	Other Conservation	Effective DCP Cropland	Double Cropped	MPL	EWP	DCP Ag. Rela	ated Activity
0.00	0.00	559.65	0.00	0.00	0.00	0.0	00

DCP Crop Data									
Crop Name	Base Acres	CCC-505 CRP Reduction Acres	CTAP Yield	PLC Yield					
Wheat	101.77	0.00	0	37					
Corn	387.53	0.00	0	84					
TOTAL	489.30	0.00							

Page: 1 of 2

OKLAHOMA MCCLAIN

Form: FSA-156EZ

USDA United States Department of Agriculture Farm Service Agency

FARM: 4718

Prepared: May 17, 2017

Crop Year: 2017

Abbreviated 156 Farm Record
Tract 9161 Continued
NOTES
The U.S. Department of Agriculture (USDA) prohibits discrimination against its customers, employees, and applicants for employment on the basis of race, color, national origin, age, disability, sex, gender identity, religion, reprisal, and where applicable, political beliefs, marital status, familial or parental status, sexual orientation, or all or part of an individual's income is derived from any public assistance program, or protected genetic information in employment or in any program or activity conducted or funded by the Department. (Not all prohibited bases will apply to all programs and/or employment activities.) Persons with disabilities, who wish to file a program complaint, write to the address below or if you require alternative means of communication for program information (e.g., Braille, large print, audiotape, etc.) please contact USDA's TARGET Center at (202) 720-2600 (voice and TDD). Individuals who are deaf, hard of hearing, or have speech disabilities and wish to file either an EEO or program complaint, please contact USDA through the Federal Relay Service at (800) 877-8339 or (800) 845-6136 (in Spanish).
If you wish to file a Civil Rights program complaint of discrimination, complete the USDA Program Discrimination Complaint Form, found online at http://www.ascr.usda.gov/complaint_filing_cust.html, or at any USDA office, or call (866) 632-9992 to request the form. You may also write a letter containing all of the information requested in the form. Send your completed complaint form or letter by mail to U.S. Department of Agriculture, Director, Office of Adjudication, 1400 Independence Avenue, S.W., Washington, D.C. 20250-9410, by fax (202) 690-7442 or email at program.intake@usda.gov. USDA is an equal opportunity provider and employer.

FSA INFORMATION TRACT 19

OKLAHOMA MCCLAIN

United States Department of Agriculture Farm Service Agency

FARM: 4719 **Prepared:** May 17, 2017

Crop Year: 2017

Abbreviated 156 Farm Record

Form: FSA-156EZ

See Page 2 for non-discriminatory Statements.

Operator Name

Farms Associated with Operator: 40-087-4411, 40-087-4719

CRP Contract Number(s) None

	Farm Land Data										
Farmland	Cropland	DCP Cropland	WBP	WRP	CRP	GRP	Sugarcane	Farm Status	Number Of Tracts		
148.98	148.98	148.98	0.00	0.00	0.00	0.00	0.00	Active	1		
State Conservation	Other Conservation	Effective DCP Cropland	Double Cropped		MPL	Acre Election	EWP	DCP Ag. Rela	ated Activity		
0.00	0.00	148.98	0.0	00	0.00	No	0.00	0.0	00		

Crop Election Choice						
ARC Individual	ARC County	Price Loss Coverage				
None	WHEAT, OATS, CORN, SORGH	None				

DCP Crop Data									
Crop Name	Base Acres	CCC-505 CRP Reduction Acres	CTAP Yield	PLC Yield	HIP				
Wheat	76.00	0.00	0	37					
Oats	4.80	0.00	0	53					
Corn	34.90	0.00	0	74					
Grain Sorghum	20.10	0.00	0	38					

TOTAL 135.80 0.00

NOTES

Tract Number 9162

Description Pt. S2 29-8N82W

BIA Unit Range Number :

HEL Status : NHEL: No agricultural commodity planted on undetermined fields

Tract contains a wetland or farmed wetland **Wetland Status**

WL Violations None

Owners : AGAR TRUST

Other Producers : None

Tract Land Data									
Farm Land	Cropland	DCP Cropland	WBP	WRP	CRP	GRP	Sugarcane		
148.98	148.98	148.98	0.00	0.00	0.00	0.00	0.00		
State Conservation	Other Conservation	Effective DCP Cropland	Double Cropped	MPL	EWP	DCP Ag. Rela	ated Activity		
0.00	0.00	148.98	0.00	0.00	0.00	0.0	00		

DCP Crop Data					
Crop Name	Base Acres	CCC-505 CRP Reduction Acres	CTAP Yield	PLC Yield	
Wheat	76.00	0.00	0	37	
Oats	4.80	0.00	0	53	
Corn	34.90	0.00	0	74	
Grain Sorghum	20.10	0.00	0	38	

FSA INFORMATION TRACT 19

OKLAHOMA MCCLAIN

Form: FSA-156EZ

USDA United States Department of Agriculture Farm Service Agency

Abbreviated 156 Farm Record

FARM: 4719

Prepared: May 17, 2017

Crop Year: 2017

Tract 9162 Continued				
TOTAL	135.80	0.00		
		W0==0		
NOTES				

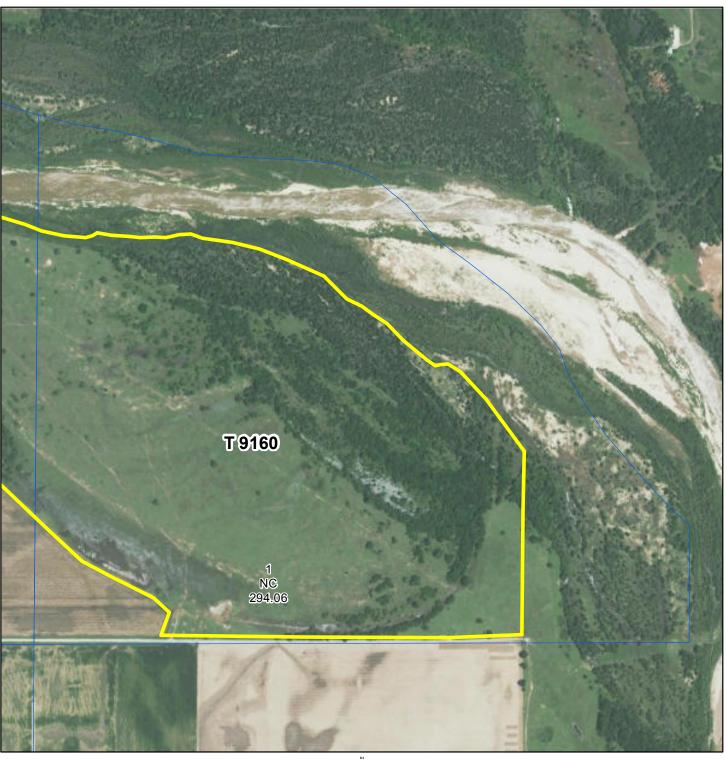
The U.S. Department of Agriculture (USDA) prohibits discrimination against its customers, employees, and applicants for employment on the basis of race, color, national origin, age, disability, sex, gender identity, religion, reprisal, and where applicable, political beliefs, marital status, familial or parental status, sexual orientation, or all or part of an individual's income is derived from any public assistance program, or protected genetic information in employment or in any program or activity conducted or funded by the Department. (Not all prohibited bases will apply to all programs and/or employment activities.) Persons with disabilities, who wish to file a program complaint, write to the address below or if you require alternative means of communication for program information (e.g., Braille, large print, audiotape, etc.) please contact USDA's TARGET Center at (202) 720-2600 (voice and TDD). Individuals who are deaf, hard of hearing, or have speech disabilities and wish to file either an EEO or program complaint, please contact USDA through the Federal Relay Service at (800) 877-8339 or (800) 845-6136 (in Spanish).

If you wish to file a Civil Rights program complaint of discrimination, complete the USDA Program Discrimination Complaint Form, found online at http://www.ascr.usda.gov/complaint_filing_cust.html, or at any USDA office, or call (866) 632-9992 to request the form. You may also write a letter containing all of the information requested in the form. Send your completed complaint form or letter by mail to U.S. Department of Agriculture, Director, Office of Adjudication, 1400 Independence Avenue, S.W., Washington, D.C. 20250-9410, by fax (202) 690-7442 or email at program.intake@usda.gov. USDA is an equal opportunity provider and employer.



McClain County, Oklahoma

28-T8N-R2W



2017 Program Year

Map Created September 26, 2016

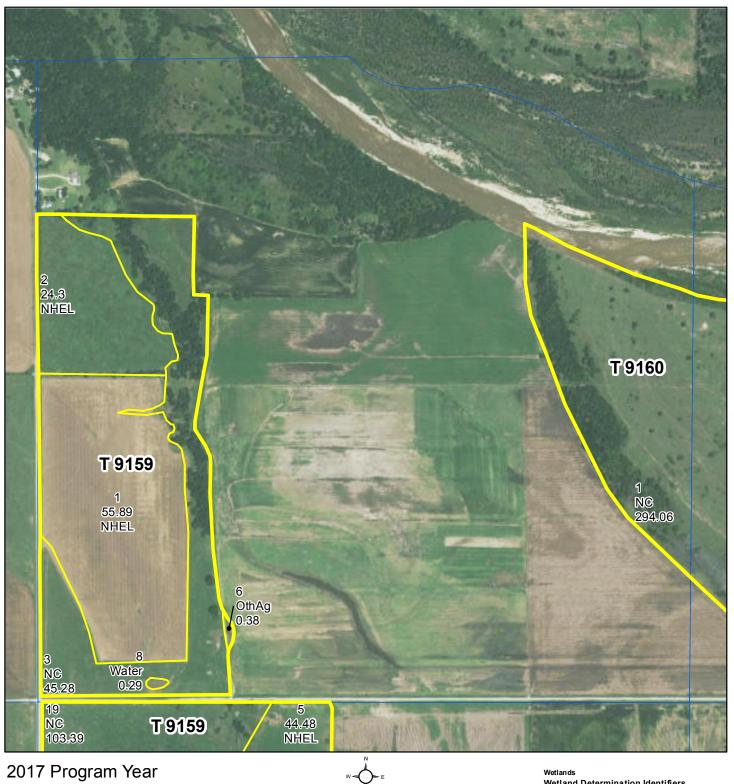
Farm **4717**





McClain County, Oklahoma

29-T8N-R2W



Map Created September 26, 2016

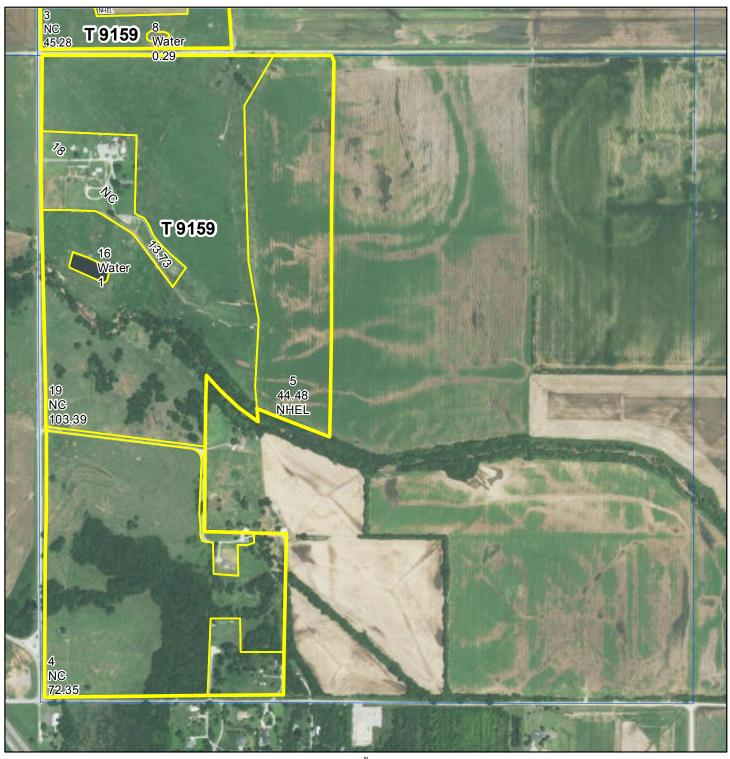
Farm **4717**





McClain County, Oklahoma

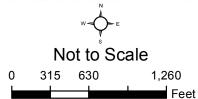
32-T8N-R2W



2017 Program Year

Map Created September 26, 2016

Farm **4717**

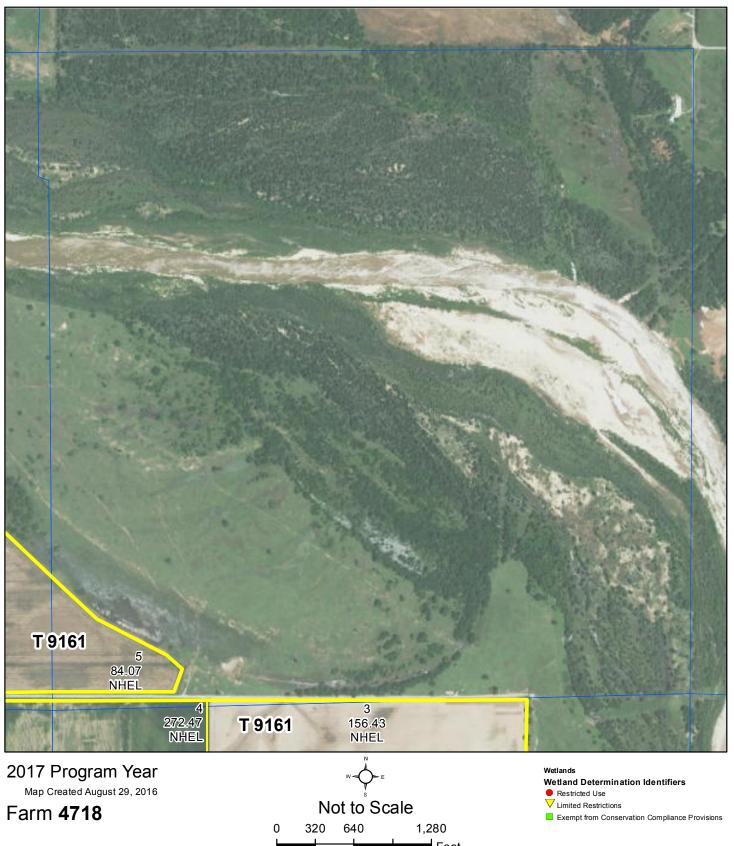


Wetlands
Wetland Determination Identifiers
■ Restricted Use
V Limited Restrictions
■ Exempt from Conservation Compliance Provisions



McClain County, Oklahoma

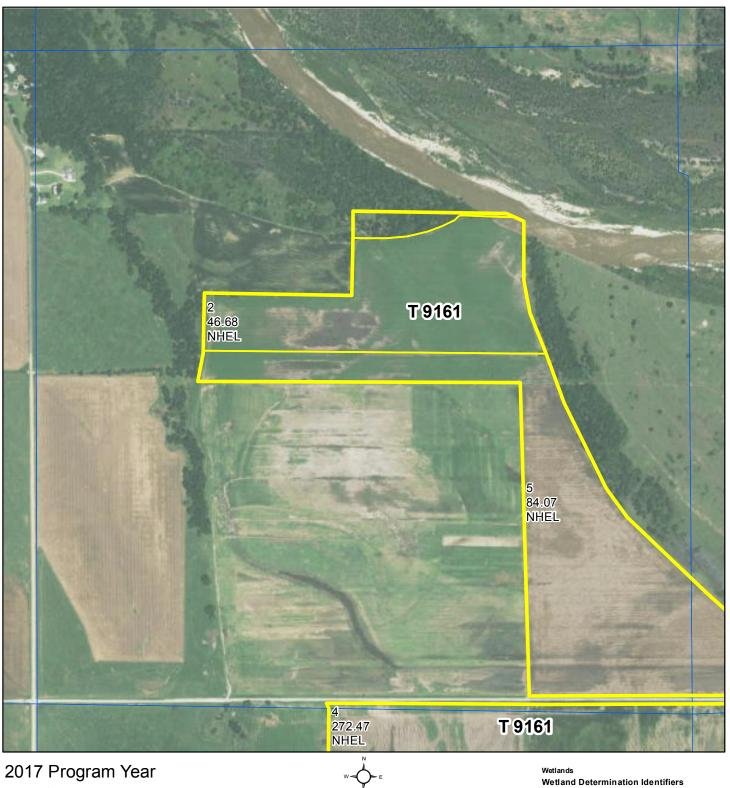
28-T8N-R2W






McClain County, Oklahoma

29-T8N-R2W



Map Created August 29, 2016

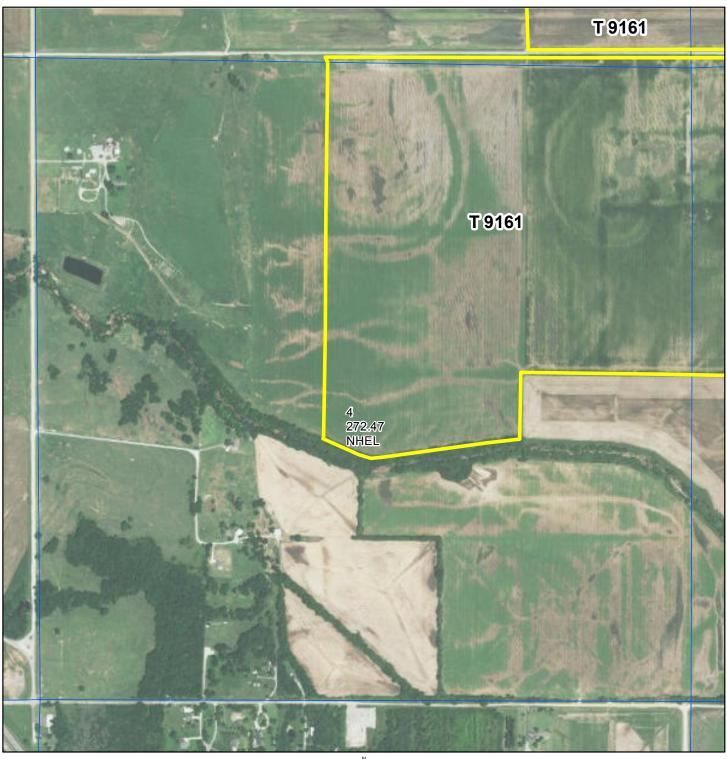
Farm **4718**





McClain County, Oklahoma

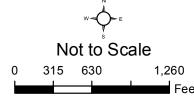
32-T8N-R2W



2017 Program Year

Map Created August 29, 2016

Farm **4718**



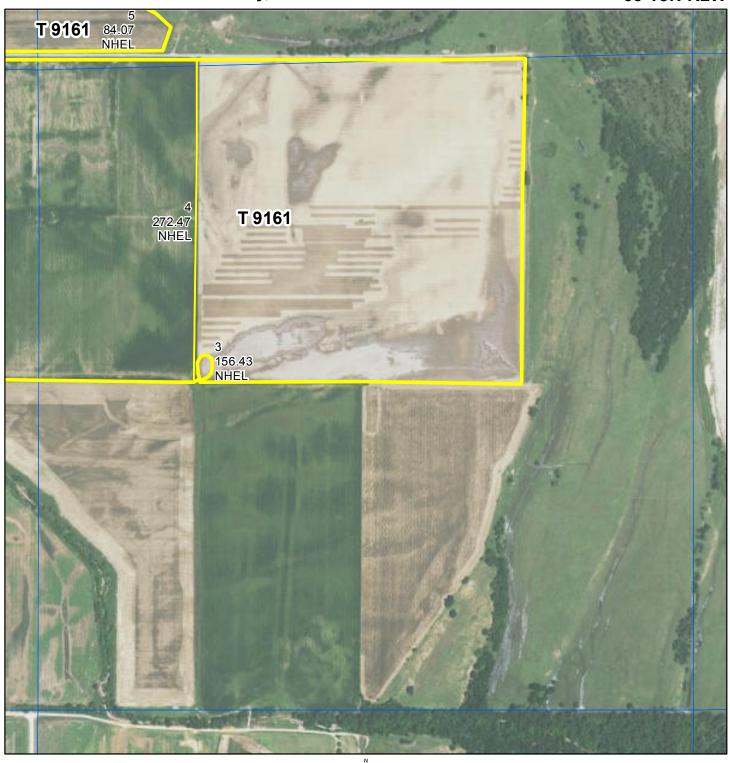
Wetlands
Wetland Determination Identifiers
Restricted Use
Limited Restrictions

Exempt from Conservation Compliance Provisions



McClain County, Oklahoma

33-T8N-R2W



2017 Program Year

Map Created August 29, 2016

Farm 4718

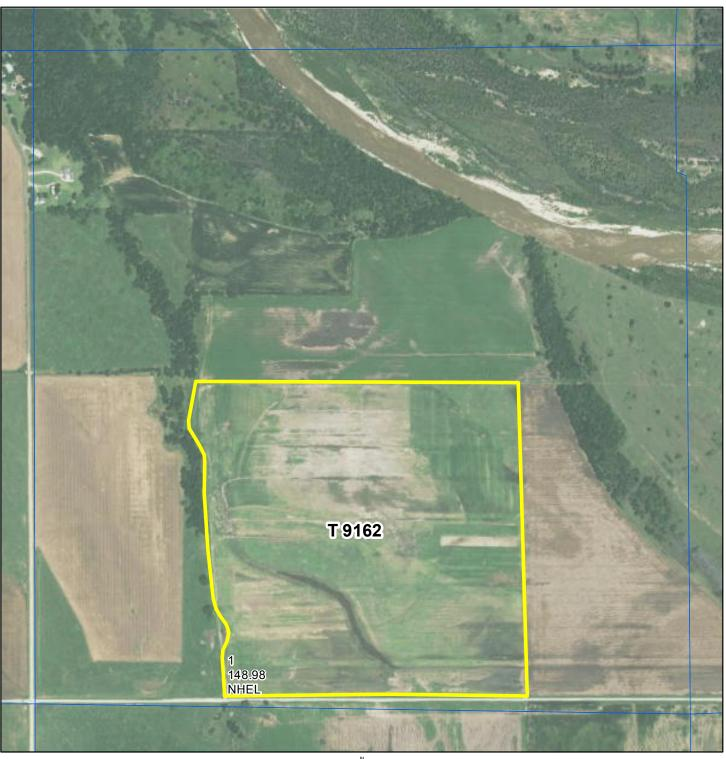


FSA INFORMATION TRACT 19



McClain County, Oklahoma

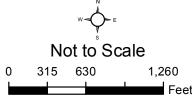
29-T8N-R2W



2017 Program Year

Map Created August 29, 2016

Farm **4719**



Wetlands
Wetland Determination Identifiers
■ Restricted Use
✓ Limited Restrictions
■ Exempt from Conservation Compliance Provisions

United States Deparment of Agriculture (USDA) Farm Service Agency (FSA) maps are for FSA Program administration only. This map does not represent a legal survey or reflect actual ownership; rather it depicts the information provided directly from the producer and/or National Agricultural Imagery Program (NAIP) imagery. The producer accepts the data 'as is' and assumes all risks associated with its use. USDA-FSA assumes no responsibility for actual or consequential damage incurred as a result of any user's reliance on this data outside FSA Programs. Wetland identifiers do not represent the size, shape, or specific determination of the area. Refer to your original determination (CPA-026 and attached maps) for exact boundaries and determinations or contact USDA Natural Resources Conservation Service (NRCS).

Tax Roll Inquiry







McClain County Treasurer

Teresa Jones, Treasurer

121 N. 2nd #318 Purcell, OK 73080

Phone: 405-527-3261

Fax: 0--

Email: mcclaintr@yahoo.com

Owner Name and Address

SOUTH CANADIAN LAND, LLC P O BOX 5419 NORMAN OK 73070-0000

Taxroll Information

Tax Year 2016

Property ID 0000-28-08N-02W-0-001-00

Location

School District 05 WASHINGTON RURAL Mills: 101.72

Type of Tax Real Estate
Taxroll_Item# 7074

Legal Description and Other Information:

STRIP IN NW NE & LOTS 12 & 13 & W 11.30 ACS & E 12.48 AC OF LOT 16 & ALL LOTS 14 & 15 LESS UNIFI 225.27 Acres

Assessed Valuations	Amount
Land	3204
Improvements	227
Exemptions	0
Net Assessed	3431

Tax Values	Amount
Base Tax	349.00
Penalty	0.00
Fees	0.00
Payments	349.00
Total Paid	349.00
Total Due	0.00



Tax payments updated through 2/21/17 business.

Date	Receipt	Paid with	Payment For	Amount	Paid By
12/30/2016	16817	Check	Taxes	349.00	SOUTH CANADIAN LAND, LLC->Check# 1246

Tax Roll Inquiry







McClain County Treasurer

Teresa Jones, Treasurer

121 N. 2nd #318 Purcell, OK 73080

Phone: 405-527-3261

Fax: 0--

Email: mcclaintr@yahoo.com

Owner Name and Address

SOUTH CANADIAN LAND, LLC P O BOX 5419 NORMAN OK 73070-0000

Taxroll Information

Tax Year 2016

Property ID 0000-33-08N-02W-0-001-00

Location

School District 05 WASHINGTON RURAL Mills: 101.72

Type of Tax Real Estate **Taxroll_Item#** 7137

Legal Description and Other Information:

W NE & NW 240.00 Acres

Assessed Valuations	Amount
Land	8424
Improvements	0
Exemptions	0
Net Assessed	8424

Tax Values	Amount
Base Tax	857.00
Penalty	0.00
Fees	0.00
Payments	857.00
Total Paid	857.00
Total Due	0.00



Tax payments updated through 2/21/17 business.

Date	Receipt	Paid with	Payment For	Amount	Paid By
12/30/2016	16814	Check	Taxes	857.00	SOUTH CANADIAN LAND, LLC->Check# 1246

Tax Roll Inquiry







McClain County Treasurer

Teresa Jones, Treasurer

121 N. 2nd #318 Purcell, OK 73080

Phone: 405-527-3261

Fax: 0--

Email: mcclaintr@yahoo.com

Owner Name and Address

SOUTH CANADIAN LAND, LLC P O BOX 5419 NORMAN OK 73070-0000

Taxroll Information

Tax Year 2016

Property ID 0000-32-08N-02W-0-001-00

Location

School District 05 WASHINGTON RURAL Mills: 101.72

Type of Tax Real Estate
Taxroll_Item# 7119

Legal Description and Other Information:

N & N NW SE & W SW & W 2.9 ACS OF W SE SW & 14.4 ACS IN NE SW N OF DIVERSION WATER WAY $\,$ 437.30 Acres

Assessed Valuations	Amount
Land	12118
Improvements	12490
Exemptions	0
Net Assessed	24608

Tax Values	Amount
Base Tax	2,503.00
Penalty	0.00
Fees	0.00
Payments	2,503.00
Total Paid	2,503.00
Total Due	0.00



Tax payments updated through 2/21/17 business.

Date	Receipt	Paid with	Payment For	Amount	Paid By
12/30/2016	16815	Check	Taxes	2,503.00	SOUTH CANADIAN LAND, LLC->Check# 1246

Tax Roll Inquiry







McClain County Treasurer

Teresa Jones, Treasurer

121 N. 2nd #318 Purcell, OK 73080

Phone: 405-527-3261

Fax: 0--

Email: mcclaintr@yahoo.com

Owner Name and Address

SOUTH CANADIAN LAND, LLC P O BOX 5419 NORMAN OK 73070-0000

Taxroll Information

Tax Year 2016

Property ID 0000-29-08N-02W-0-001-00

Location

School District 05 WASHINGTON RURAL Mills: 101.72

Type of Tax Real Estate
Taxroll_Item# 7077

Legal Description and Other Information:

BEG SE/C OF SEC REC'D BK 513 PG 363 468.50 Acres

Assessed Valuations	Amount
Land	12977
Improvements	734
Exemptions	0
Net Assessed	13711

Tax Values	Amount
Base Tax	1,395.00
Penalty	0.00
Fees	0.00
Payments	1,395.00
Total Paid	1,395.00
Total Due	0.00



Tax payments updated through 2/21/17 business.

Date	Receipt	Paid with	Payment For	Amount	Paid By
12/30/2016	16816	Check	Taxes	1,395.00	SOUTH CANADIAN LAND, LLC->Check# 1246

TITLE COMMITMENT

OLD REPUBLIC NATIONAL TITLE INSURANCE COMPANY

COMMITMENT FOR TITLE INSURANCE

Inquiries Should Be Directed To:

Michelle Roberts

(405) 232-6700 - Voice

(405) 239-2702 - Fax

American Eagle Title Group, L.L.C. 421 N.W. 13th Street, Suite 320 Oklahoma City, OK 73103

mroberts@ameagletitle.com

Commitment No. 1704-0013-68 (32-8N-2W)

SCHEDULE A

- 1. Effective Date: April 3, 2017 at 7:58 A.M.
- 2. Policy or policies to be issued:

AMOUNT

(a) ALTA OWNERS POLICY (6/17/2006) Proposed Insured:

Purchase price

Purchaser(s) named by endorsement

- 3. (a) The estate or interest in the land described in this commitment is:
 - Fee Simple
 - (b) Title to said estate or interest in said land is at the effective date hereof vested in:
 - South Canadian Land LLC, an Oklahoma limited liability company
- 4. The land referred to in this Commitment is located in the County of McClain, State of Oklahoma and is described on Exhibit A attached hereto.

Exhibit A

The north half; AND the west half of the southwest quarter; AND the west 2.9 acres of the southeast quarter of the southwest quarter; AND 14.4 acres lying north and east of water diversion ditch in the north half of the northeast quarter of the southwest quarter; AND the north half of the northwest quarter of the southeast quarter of Section 32, Township 8 North, Range 2 West, of the Indian Meridian, McClain County, Oklahoma.

LESS AND EXCEPT a strip, piece or parcel of land lying in part of the southwest quarter of the southwest quarter deeded to the State of Oklahoma for highway purposes being described by metes and bounds as follows:

Beginning at the southwest corner of said southwest quarter of the southwest quarter;

Thence North 89°49′15″ East along the south line of said southwest quarter of the southwest quarter a distance of 451.53 feet;

Thence North 00°10'45" West a distance of 16.50 feet;

Thence North 72°15'41" West a distance of 157.65 feet;

Thence South 89°49'15" West a distance of 265.00 feet;

Thence North 45°39'01" West a distance of 28.52 feet;

Thence South 89°49′15″ West a distance of 16.50 feet to a point on the west line of said southwest quarter of the southwest quarter;

Thence South 00°22′55″ East a distance of 85.00 feet to the point of beginning.

OLD REPUBLIC NATIONAL TITLE INSURANCE COMPANY

SCHEDULE B - PART I

Commitment No. 1704-0013-68

PART I. The following are the requirements to be complied with:

- 1. Submit proof of the payment to or for the account of the grantors and/or mortgagors of the full consideration for the estate or interest to be insured.
- 2. Proper documents creating the estate or interest to be insured must be executed and duly filed for record, to-wit:

Deed from South Canadian Land LLC, an Oklahoma limited liability company vesting fee simple title in Purchaser(s) named by endorsement.

Note: The State of Oklahoma requires the payment of a conveyance tax in the amount of \$00.75 per \$500.00 of consideration as a condition precedent to the recordation of any Deed as provided by 68 O.S. § 3201, subject to the exemptions provided for by 68 O.S. § 3202.

- 3. Return properly executed Lien Affidavit and Indemnity to the Company, and if required, satisfactory evidence that all bills for labor and materials furnished for the improvements of said premises have been or will be paid.
- 4. Satisfactory Affidavit of Possession executed by the seller(s).
- 5. In the event the proposed insured requires deletion of the general survey exception set forth in paragraph 7 of Schedule B Part II, we must be provided a satisfactory survey of the subject premises made in accordance with the Minimum Standard Detail Requirements for ALTA/NSPS Land Title Surveys (Effective February 23, 2016) [the "Survey Standards"], including Items 1, 2, 4, 7, 8, 9, 10, 11, 16 and 19, as set forth in Table A of the Survey Standards.

Note: Certain conditions or requirements of other parties to the transaction may require other Items in Table A of the Survey Standards be included in the survey.

OLD REPUBLIC NATIONAL TITLE INSURANCE COMPANY

SCHEDULE B - PART I

Commitment No. 1704-0013-68

- 6. Provide satisfactory affidavit to establish that:
 - (i) Mary Elizabeth Gardner, grantee in Deed recorded in Book 397, page 683 is one and the same person as Mary Gardner Barrow, grantor in Deed recorded in Book 423, page 275; and
 - (ii) Karen Kingsley, beneficiary of Trust Indenture recorded in Book 396, page 380 is one and the same person as Karen K. Kerr, grantor in Deed recorded in Book 423, page 275.
- 7. With respect to South Canadian Land LLC furnish the following: (a) copy of the articles of organization of the company, and any amendments thereto, bearing the filing stamp of the office of the Oklahoma Secretary of State; (b) copy of a duly executed operating agreement, and all amendments thereto, containing the identity of all members and their voting percentages; (c) copy of any instrument appointing a manager or managers; (d) copy of a written instrument signed by the members of the limited liability company evidencing the consent to the proposed insured transaction by either a majority of the member interests or such greater percentage as may be required under the written operating agreement, said instrument to contain specific authorizations for designated members or managers to execute all documents and perform all actions necessary to consummate the proposed insured transaction; and (e) evidence that the company is in good standing.
- 8. File a satisfactory affidavit as provided in Title 16 Okl. St. §76(b)(2) to extinguish any claim to the "surface" title arising under the following "stray" instrument(s) (SW/4 of NW/4):
 - a) Quit Claim Deed, filed August 15, 2014 recorded in Book 2185, page 544, Bettie M. Balke and William R. Balke, parties claiming an interest.
- 9. Satisfactory proof of identity must be furnished with regard to the parties executing all documents required hereunder. This may be in the form of a copy of the document(s) (driver's license, passport, etc.) relied upon by the Notary Public for identification of such parties.

OLD REPUBLIC NATIONAL TITLE INSURANCE COMPANY

SCHEDULE B - PART I-Continued

Commitment No. 1704-0013-68

10. The abstract covering the land, which was last certified on the date hereinafter shown, must be brought to date, as provided by Oklahoma Department of Insurance Regulations, if the insured transaction is not recorded within 180 days of April 3, 2017.

NOTE: The Company may make other requirements or exceptions upon its review of the proposed documents creating the estate or interest to be insured or otherwise ascertaining details of the transaction herein contemplated.

OLD REPUBLIC NATIONAL TITLE INSURANCE COMPANY

SCHEDULE B – PART II

Commitment No. 1704-0013-68

- Part II. Schedule B of the policy or policies to be issued will contain exceptions to the following matters unless the same are disposed of to the satisfaction of the Company:
 - 1. Defects, liens, encumbrances, adverse claims or other matters, if any, created, first appearing in the public records or attaching subsequent to the effective date hereof but prior to the date the proposed Insured acquires for value of record the estate or interest or mortgage thereon covered by this Commitment.
 - 2. Fees, taxes and assessments made by any taxing authority for the year 2017, which are not yet ascertainable, due or payable, and all subsequent years.
 - 3. Any claim to (a) ownership of or rights to minerals and similar substances, including but not limited to ores, metals, coal, lignite, oil, gas, uranium, clay, rock, limestone, sand, and gravel located in, on, or under the Land or produced from the Land, whether such ownership or rights arise by lease, grant, exception, conveyance, reservation, or otherwise; and (b) any rights, privileges, immunities, rights of way, and easements associated therewith or appurtenant thereto, whether or not the interests or rights excepted in (a) or (b) appear in the Public Records.
 - 4. Water rights, claims or title to water, whether or not shown by the public records.
 - 5. Any adverse matters which would be disclosed by a judgment search on the within named insured.
 - 6. Rights or claims of parties in possession or entitled to possession of the Land, or portions thereof, whose rights are not evidenced by documents recorded in the Public Records.
 - 7. Any encroachment, encumbrance, violation, variation, or adverse circumstance affecting the Title that would be disclosed by an accurate and complete land survey of the Land. The term "encroachment" includes encroachments of existing improvements located on the Land onto adjoining land, and encroachments onto the Land of existing improvements located on adjoining land.

Continued on next page

OLD REPUBLIC NATIONAL TITLE INSURANCE COMPANY

SCHEDULE B – PART II-Continued

Commitment No. 1704-0013-68

- 8. The dower, curtesy, homestead, community property or other statutory marital rights, if any, of the spouse of any individual insured.
- 9. Any lien, or right to a lien, for services, labor, or material heretofore or hereafter furnished, imposed by law and not shown by the public records.
- 10. Section line road easement created under the Act of April 26, 1906, (H.R. 5976) 34 Stat. at L. 137 (Choctaw, Chickasaw and Seminole Indian Treaty) and any rights therein granted to others by the Board of County Commissioners of the county in which the Land is located or by the city in which the Land is located.
- 11. Title to that portion of the Land, if any, that lies within the tract of land described in Warranty Deed recorded in Book 628, page 128.
- 12. Right of Way Easement recorded in Book 542, page 306.
- 13. Right of Way Easement in favor of Magnolia Petroleum Company recorded in Book 126, page 626, subject to Assignment of Right of Way Contract recorded in Book 277, page 222, Conveyance of Pipeline Property and Assignment of Rights of Way recorded in Book 1626, page 447, Telecommunication Rights Agreement evidenced by Memorandum of Transfer and Contribution of Telecommunication Rights recorded in Book 1533, page 667, Telecommunication Rights Agreement evidenced by Memorandum of Transfer and Contribution of Telecommunication Rights recorded in Book 1631, page 1, Conveyance of Pipeline Property and Assignment of Easements recorded in Book 1723, page 623 and Assignment, Conveyance and Bill of Sale recorded in Book 1754, page 410.
- 14. Right of Way Grant in favor of Interstate Oil Pipe Line Company recorded in Book 195, page 427, subject to Assignment of Pipe Line Rights of Way recorded in Book 220, page 124, Conveyance and Assignment recorded in Book 543, page 1, Bill of Sale and Assignment recorded in Book 1291, page 909, Bill of Sale and Assignment recorded in Book 1292, page 936 and Bill of Sale and Assignment recorded in Book 1296, page 750.

OLD REPUBLIC NATIONAL TITLE INSURANCE COMPANY

SCHEDULE B - PART II-Continued

Commitment No. 1704-0013-68

- 15. Right of Way Easement in favor of Oklahoma Electric Cooperative recorded in Book 208, page 162.
- 16. Easement recorded in Book 740, page 118.
- 17. Easement in favor of Larry Allison and Wilma Allison recorded in Book 1315, page 466.
- 18. Easement in favor of Goldsby Water Authority, a public trust recorded in Book 1343, page 112.
- 19. Right-of-Way Grant and Easement recorded in Book 2019, page 792.
- 20. Agreement between South Canadian Land, LLC, lessor and Tommie McPherson, Jr., lessee, attached to Affidavit of Mailing Address for Farm Lease recorded in Book 2358, page 795.

Countersigned

American Eagle Title Group, L.L.C.

Eric R. Offen

ODI License No. 51077

OLD REPUBLIC NATIONAL TITLE INSURANCE COMPANY

COMMITMENT FOR TITLE INSURANCE

Inquiries Should Be Directed To:

Michelle Roberts

(405) 232-6700 - Voice

(405) 239-2702 - Fax

American Eagle Title Group, L.L.C. 421 N.W. 13th Street, Suite 320 Oklahoma City, OK 73103

mroberts@ameagletitle.com

Commitment No. 1704-0013-68 (29-8N-2W)

SCHEDULE A

- 1. Effective Date: April 3, 2017 at 7:58 A.M.
- 2. Policy or policies to be issued:

AMOUNT

(a) ALTA OWNERS POLICY (6/17/2006) Proposed Insured:

Purchase price

Purchaser(s) named by endorsement

- 3. (a) The estate or interest in the land described in this commitment is:
 - Fee Simple
 - (b) Title to said estate or interest in said land is at the effective date hereof vested in:
 - South Canadian Land LLC, an Oklahoma limited liability company
- 4. The land referred to in this Commitment is located in the Counties of Cleveland and McClain, State of Oklahoma and is described on Exhibit A attached hereto.

Exhibit A

A tract of land located in Section 29, Township 8 North, Range 2 West of the Indian Meridian, Cleveland and McClain Counties, Oklahoma, described by metes and bounds as follows:

Beginning at the southeast corner of said Section 29;

Thence west 5280 feet;

Thence north 3960 feet;

Thence east 1320 feet;

Thence south 660 feet;

Thence east 1320 feet;

Thence North 660 feet;

Thence North 660 feet;

Thence east 1320 feet;

Thence east 561 feet;

Thence south 10° East for a distance of 594 feet;

Thence east 418 feet;

Thence South 19°30′ East for a distance of 112 feet;

Thence South 64°15′ East for a distance of 211 feet to a point in the east line of said section;

Thence south along the east line of said Section 29, 3762 feet to the place of beginning.

OLD REPUBLIC NATIONAL TITLE INSURANCE COMPANY

SCHEDULE B - PART I

Commitment No. 1704-0013-68

PART I. The following are the requirements to be complied with:

- 1. Submit proof of the payment to or for the account of the grantors and/or mortgagors of the full consideration for the estate or interest to be insured.
- 2. Proper documents creating the estate or interest to be insured must be executed and duly filed for record, to-wit:

Deed from South Canadian Land LLC, an Oklahoma limited liability company vesting fee simple title in Purchaser(s) named by endorsement.

Note: The State of Oklahoma requires the payment of a conveyance tax in the amount of \$00.75 per \$500.00 of consideration as a condition precedent to the recordation of any Deed as provided by 68 O.S. § 3201, subject to the exemptions provided for by 68 O.S. § 3202.

- 3. Return properly executed Lien Affidavit and Indemnity to the Company, and if required, satisfactory evidence that all bills for labor and materials furnished for the improvements of said premises have been or will be paid.
- 4. Satisfactory Affidavit of Possession executed by the seller(s).
- 5. In the event the proposed insured requires deletion of the general survey exception set forth in paragraph 7 of Schedule B Part II, we must be provided a satisfactory survey of the subject premises made in accordance with the Minimum Standard Detail Requirements for ALTA/NSPS Land Title Surveys (Effective February 23, 2016) [the "Survey Standards"], including Items 1, 2, 4, 7, 8, 9, 10, 11, 16 and 19, as set forth in Table A of the Survey Standards.

Note: Certain conditions or requirements of other parties to the transaction may require other Items in Table A of the Survey Standards be included in the survey.

OLD REPUBLIC NATIONAL TITLE INSURANCE COMPANY

SCHEDULE B - PART I-Continued

Commitment No. 1704-0013-68

- 6. The north half of the southwest quarter of the northeast quarter of Section 29, Township 8 North, Range 2 West (the "Billey Allotment") was a part of the allotment of Charley Columbus Billey, a full blood member of the Choctaw Tribe, Roll 892. By Warranty Deed recorded in Book 23, page 360, Guardian's Deed recorded in Book 25, page 188, Warranty Deed recorded in Book 23, page 358 and Warranty Deed recorded in Book 23, page 357, Annie Wilkerson, the guardian of the Estate of Pauline Billey, Nolie Billey, Martha Bob and Leanna Davis, purported heirs of Charley Columbus Billey, conveyed the Billey Allotment. There does not appear in the public records of McClain County a judicial determination of the heirs of Charley Columbus Billey. Institute and conclude proceedings in the District Court of McClain County, State of Oklahoma, in accordance with Oklahoma and Federal law, to quiet title against Charley Columbus Billey, full blood member of the Choctaw Tribe of Indians, Roll No. 892, if living or if deceased the unknown successors of Charley Columbus Billey.
- 7. The portion of the Land that lies in the west 20 acres of Lot 8, the southeast 10 acres of Lot 8 and the southwest 10 acres of Lot 7, (also described as the south half of the southeast quarter of the southeast quarter and the northwest quarter of the southeast quarter of the southeast quarter and southwest quarter of the northeast quarter of the southeast quarter) of Section 29, Township 8 North, Range 2 West (the "Noah Allotment") was a part of the allotment of Wilmon Noah, a full blood member of the Choctaw Tribe, Roll 977. By General Warranty Deed recorded in Book 4, page 275, the purported sole heirs of Wilmon Noah conveyed the Noah Allotment. There does not appear in the public records of McClain County a judicial determination of the heirs of Wilmon Noah. Institute and conclude proceedings in the District Court of McClain County, State of Oklahoma, in accordance with Oklahoma and Federal law, to quiet title against Wilmon Noah, full blood member of the Choctaw Tribe of Indians, Roll No. 977, if living or if deceased the unknown successors of Wilmon Noah.

OLD REPUBLIC NATIONAL TITLE INSURANCE COMPANY

SCHEDULE B - PART I-Continued

Commitment No. 1704-0013-68

- 8. Provide satisfactory affidavit to establish that:
 - (i) Mary Elizabeth Gardner, grantee in Deed recorded in Book 397, page 683 is one and the same person as Mary Gardner Barrow, grantor in Deed recorded in Book 423, page 275; and
 - (ii) Karen Kingsley, beneficiary of Trust Indenture recorded in Book 396, page 380 is one and the same person as Karen K. Kerr, grantor in Deed recorded in Book 423, page 275.
- 9. With respect to South Canadian Land LLC furnish the following: (a) copy of the articles of organization of the company, and any amendments thereto, bearing the filing stamp of the office of the Oklahoma Secretary of State; (b) copy of a duly executed operating agreement, and all amendments thereto, containing the identity of all members and their voting percentages; (c) copy of any instrument appointing a manager or managers; (d) copy of a written instrument signed by the members of the limited liability company evidencing the consent to the proposed insured transaction by either a majority of the member interests or such greater percentage as may be required under the written operating agreement, said instrument to contain specific authorizations for designated members or managers to execute all documents and perform all actions necessary to consummate the proposed insured transaction; and (e) evidence that the company is in good standing.
- 10. Satisfactory proof of identity must be furnished with regard to the parties executing all documents required hereunder. This may be in the form of a copy of the document(s) (driver's license, passport, etc.) relied upon by the Notary Public for identification of such parties.
- 11. The abstract covering the land, which was last certified on the date hereinafter shown, must be brought to date, as provided by Oklahoma Department of Insurance Regulations, if the insured transaction is not recorded within 180 days of April 3, 2017.

NOTE: The Company may make other requirements or exceptions upon its review of the proposed documents creating the estate or interest to be insured or otherwise ascertaining details of the transaction herein contemplated.

OLD REPUBLIC NATIONAL TITLE INSURANCE COMPANY

SCHEDULE B - PART II

Commitment No. 1704-0013-68

- Part II. Schedule B of the policy or policies to be issued will contain exceptions to the following matters unless the same are disposed of to the satisfaction of the Company:
 - 1. Defects, liens, encumbrances, adverse claims or other matters, if any, created, first appearing in the public records or attaching subsequent to the effective date hereof but prior to the date the proposed Insured acquires for value of record the estate or interest or mortgage thereon covered by this Commitment.
 - 2. Fees, taxes and assessments made by any taxing authority for the year 2017, which are not yet ascertainable, due or payable, and all subsequent years.
 - 3. Any claim to (a) ownership of or rights to minerals and similar substances, including but not limited to ores, metals, coal, lignite, oil, gas, uranium, clay, rock, limestone, sand, and gravel located in, on, or under the Land or produced from the Land, whether such ownership or rights arise by lease, grant, exception, conveyance, reservation, or otherwise; and (b) any rights, privileges, immunities, rights of way, and easements associated therewith or appurtenant thereto, whether or not the interests or rights excepted in (a) or (b) appear in the Public Records.
 - 4. Water rights, claims or title to water, whether or not shown by the public records.
 - 5. Any adverse matters which would be disclosed by a judgment search on the within named insured.
 - 6. Rights or claims of parties in possession or entitled to possession of the Land, or portions thereof, whose rights are not evidenced by documents recorded in the Public Records.
 - 7. Any encroachment, encumbrance, violation, variation, or adverse circumstance affecting the Title that would be disclosed by an accurate and complete land survey of the Land. The term "encroachment" includes encroachments of existing improvements located on the Land onto adjoining land, and encroachments onto the Land of existing improvements located on adjoining land.

Continued on next page

OLD REPUBLIC NATIONAL TITLE INSURANCE COMPANY

SCHEDULE B – PART II-Continued

Commitment No. 1704-0013-68

- 8. The dower, curtesy, homestead, community property or other statutory marital rights, if any, of the spouse of any individual insured.
- 9. Any lien, or right to a lien, for services, labor, or material heretofore or hereafter furnished, imposed by law and not shown by the public records.
- 10. Transmission Line Easement in favor of Western Electric Cooperative recorded in Book 200, page 4.
- 11. With respect to South Canadian River:
 - (i) change in its course, or channels thereof, in any manner, affecting title to the Land;
 - (ii) rights of others in and to the continued uninterrupted flow of the waters; and
 - (iii) riparian rights.
- 12. Title to that portion of the Land that was originally designated Government Lot 4 of Section 29, Township 8 North, Range 2 West of the Indian Meridian, Cleveland County, Oklahoma, according to the U. S. Government Survey dated May 29, 1899.
- 13. Terms and conditions of Stipulation and Agreement recorded in Book 280, page 310.
- 14. Terms and conditions of Agreement and Cross-Conveyance recorded in Book 429, page 193.

OLD REPUBLIC NATIONAL TITLE INSURANCE COMPANY

SCHEDULE B – PART II-Continued

Commitment No. 1704-0013-68

- 15. Right of Way Grant in favor of Koch Industries, Inc. recorded in Book 470, page 194, subject to Assignment of Right of Way Contracts and Related Contracts and Agreements recorded in Book 600, page 25, Telecommunication Rights Agreement evidenced by Memorandum of Transfer and Contribution of Telecommunication Rights recorded in Book 1533, page 667, Telecommunication Rights Agreement evidenced by Memorandum of Transfer and Contribution of Telecommunication Rights recorded in Book 1631, page 1, Conveyance of Pipeline Property and Assignment of Rights of Way recorded in Book 1626, page 447, Conveyance of Pipeline Property and Assignment of Rights of Way recorded in Book 1723, page 623, and Assignment, Conveyance and Bill of Sale recorded in Book 1754, page 410.
- 16. Conveyance of accretions and riparian rights by Warranty Deed recorded in Book 452, page 246.
- 17. Conveyance of accretions and riparian rights by Quit Claim Deed recorded in Book 1421, page 92.
- 18. Scraper Trap Easement in favor of Koch Gathering Systems, Inc. recorded in Book 1168, page 55, subject to Telecommunication Rights Agreement evidenced by Memorandum of Transfer and Contribution of Telecommunication Rights recorded in Book 1533, page 667, Telecommunication Rights Agreement evidenced by Memorandum of Transfer and Contribution of Telecommunication Rights recorded in Book 1631, page 1, Conveyance of Pipeline Property and Assignment of Rights of Way recorded in Book 1626, page 447, Conveyance of Pipeline Property and Assignment of Rights of Way recorded in Book 1723, page 623, and Assignment, Conveyance and Bill of Sale recorded in Book 1754, page 410.

OLD REPUBLIC NATIONAL TITLE INSURANCE COMPANY

SCHEDULE B – PART II-Continued

Commitment No. 1704-0013-68

- 19. Cathodic Protection Easement in favor of Mobil Pipe Line Company recorded in Book 426, page 351, subject to Telecommunication Rights Agreement evidenced by Memorandum of Transfer and Contribution of Telecommunication Rights recorded in Book 1533, page 667, Telecommunication Rights Agreement evidenced by Memorandum of Transfer and Contribution of Telecommunication Rights recorded in Book 1631, page 1, Conveyance of Pipeline Property and Assignment of Rights of Way recorded in Book 1626, page 447, Conveyance of Pipeline Property and Assignment of Rights of Way recorded in Book 1723, page 623, and Assignment, Conveyance and Bill of Sale recorded in Book 1754, page 410.
- 20. Right of Way Easement in favor of Oklahoma Electric Cooperative recorded in Book 208, page 162.
- 21. Agreement recorded in Book 478, page 610.

Countersigned

American Eagle Title Group, L.L.C.

By: ______ Eric R. Offen

ODI License No. 51077

OLD REPUBLIC NATIONAL TITLE INSURANCE COMPANY

COMMITMENT FOR TITLE INSURANCE

Inquiries Should Be Directed To:

Michelle Roberts (405) 232-6700 – Voice (405) 239-2702 – Fax American Eagle Title Group, L.L.C. 421 N.W. 13th Street, Suite 320 Oklahoma City, OK 73103

mroberts@ameagletitle.com

Commitment No. 1704-0013-68 (33-8N-2W)

SCHEDULE A

- 1. Effective Date: April 3, 2017 at 7:58 A.M.
- 2. Policy or policies to be issued:

AMOUNT

(a) ALTA OWNERS POLICY (6/17/2006) Proposed Insured:

Purchase price

- Purchaser(s) named by endorsement
- 3. (a) The estate or interest in the land described in this commitment is:

Fee Simple

- (b) Title to said estate or interest in said land is at the effective date hereof vested in:
 - South Canadian Land LLC, an Oklahoma limited liability company
- 4. The land referred to in this Commitment is located in the County of McClain, State of Oklahoma and is described as follows:

The northwest quarter and the west half of the northeast quarter of Section 33, Township 8 North, Range 2 West of the Indian Meridian, McClain County, Oklahoma.

OLD REPUBLIC NATIONAL TITLE INSURANCE COMPANY

SCHEDULE B - PART I

Commitment No. 1704-0013-68

PART I. The following are the requirements to be complied with:

- 1. Submit proof of the payment to or for the account of the grantors and/or mortgagors of the full consideration for the estate or interest to be insured.
- 2. Proper documents creating the estate or interest to be insured must be executed and duly filed for record, to-wit:

Deed from South Canadian Land LLC, an Oklahoma limited liability company vesting fee simple title in Purchaser(s) named by endorsement.

Note: The State of Oklahoma requires the payment of a conveyance tax in the amount of \$00.75 per \$500.00 of consideration as a condition precedent to the recordation of any Deed as provided by 68 O.S. § 3201, subject to the exemptions provided for by 68 O.S. § 3202.

- 3. Return properly executed Lien Affidavit and Indemnity to the Company, and if required, satisfactory evidence that all bills for labor and materials furnished for the improvements of said premises have been or will be paid.
- 4. Satisfactory Affidavit of Possession executed by the seller(s).
- 5. In the event the proposed insured requires deletion of the general survey exception set forth in paragraph 7 of Schedule B Part II, we must be provided a satisfactory survey of the subject premises made in accordance with the Minimum Standard Detail Requirements for ALTA/NSPS Land Title Surveys (Effective February 23, 2016) [the "Survey Standards"], including Items 1, 2, 4, 7, 8, 9, 10, 11, 16 and 19, as set forth in Table A of the Survey Standards.

Note: Certain conditions or requirements of other parties to the transaction may require other Items in Table A of the Survey Standards be included in the survey.

Continued on next page

OLD REPUBLIC NATIONAL TITLE INSURANCE COMPANY

SCHEDULE B - PART I

Commitment No. 1704-0013-68

- 6. Provide satisfactory affidavit to establish that:
 - (i) Mary Elizabeth Gardner, grantee in Deed recorded in Book 397, page 683 is one and the same person as Mary Gardner Barrow, grantor in Deed recorded in Book 423, page 275; and
 - (ii) Karen Kingsley, beneficiary of Trust Indenture recorded in Book 396, page 380 is one and the same person as Karen K. Kerr, grantor in Deed recorded in Book 423, page 275.
- 7. With respect to South Canadian Land LLC furnish the following: (a) copy of the articles of organization of the company, and any amendments thereto, bearing the filing stamp of the office of the Oklahoma Secretary of State; (b) copy of a duly executed operating agreement, and all amendments thereto, containing the identity of all members and their voting percentages; (c) copy of any instrument appointing a manager or managers; (d) copy of a written instrument signed by the members of the limited liability company evidencing the consent to the proposed insured transaction by either a majority of the member interests or such greater percentage as may be required under the written operating agreement, said instrument to contain specific authorizations for designated members or managers to execute all documents and perform all actions necessary to consummate the proposed insured transaction; and (e) evidence that the company is in good standing.
- 8. Satisfactory proof of identity must be furnished with regard to the parties executing all documents required hereunder. This may be in the form of a copy of the document(s) (driver's license, passport, etc.) relied upon by the Notary Public for identification of such parties.
- 9. The abstract covering the land, which was last certified on the date hereinafter shown, must be brought to date, as provided by Oklahoma Department of Insurance Regulations, if the insured transaction is not recorded within 180 days of April 3, 2017.

NOTE: The Company may make other requirements or exceptions upon its review of the proposed documents creating the estate or interest to be insured or otherwise ascertaining details of the transaction herein contemplated.

OLD REPUBLIC NATIONAL TITLE INSURANCE COMPANY

SCHEDULE B - PART II

Commitment No. 1704-0013-68

- Part II. Schedule B of the policy or policies to be issued will contain exceptions to the following matters unless the same are disposed of to the satisfaction of the Company:
 - 1. Defects, liens, encumbrances, adverse claims or other matters, if any, created, first appearing in the public records or attaching subsequent to the effective date hereof but prior to the date the proposed Insured acquires for value of record the estate or interest or mortgage thereon covered by this Commitment.
 - 2. Fees, taxes and assessments made by any taxing authority for the year 2017, which are not yet ascertainable, due or payable, and all subsequent years.
 - 3. Any claim to (a) ownership of or rights to minerals and similar substances, including but not limited to ores, metals, coal, lignite, oil, gas, uranium, clay, rock, limestone, sand, and gravel located in, on, or under the Land or produced from the Land, whether such ownership or rights arise by lease, grant, exception, conveyance, reservation, or otherwise; and (b) any rights, privileges, immunities, rights of way, and easements associated therewith or appurtenant thereto, whether or not the interests or rights excepted in (a) or (b) appear in the Public Records.
 - 4. Water rights, claims or title to water, whether or not shown by the public records.
 - 5. Any adverse matters which would be disclosed by a judgment search on the within named insured.
 - 6. Rights or claims of parties in possession or entitled to possession of the Land, or portions thereof, whose rights are not evidenced by documents recorded in the Public Records.
 - 7. Any encroachment, encumbrance, violation, variation, or adverse circumstance affecting the Title that would be disclosed by an accurate and complete land survey of the Land. The term "encroachment" includes encroachments of existing improvements located on the Land onto adjoining land, and encroachments onto the Land of existing improvements located on adjoining land.

Continued on next page

OLD REPUBLIC NATIONAL TITLE INSURANCE COMPANY

SCHEDULE B – PART II-Continued

Commitment No. 1704-0013-68

- 8. The dower, curtesy, homestead, community property or other statutory marital rights, if any, of the spouse of any individual insured.
- 9. Any lien, or right to a lien, for services, labor, or material heretofore or hereafter furnished, imposed by law and not shown by the public records.
- 10. Right of Way Grant in favor of Interstate Oil Pipe Line Company recorded in Book 195, page 427, subject to Assignment of Pipe Line Rights of Way recorded in Book 220, page 124, Conveyance and Assignment recorded in Book 543, page 1, Bill of Sale and Assignment recorded in Book 1291, page 909, Bill of Sale and Assignment recorded in Book 1292, page 936 and Bill of Sale and Assignment recorded in Book 1296, page 750.
- 11. Right of Way Grant in favor of Interstate Oil Company Pipe Line recorded in Book 173, page 325, subject to Assignment of Pipe Line Rights of Way recorded in Book 220, page 107, Conveyance and Assignment recorded in Book 543, page 1, Bill of Sale and Assignment recorded in Book 1291, page 909, Bill of Sale and Assignment recorded in Book 1292, page 936, Bill of Sale and Assignment recorded in Book 1296, page 750, Conveyance, Assignment and Bill of Sale recorded in Book 1523, page 726 and Confirmatory Assignment, Conveyance and Deed recorded in Book 1729, page 366.
- 12. Transmission Line Easement in favor of Western Electric Cooperative recorded in Book 200, page 2.
- 13. Right of Way in favor of Cities Service Gas Company recorded in Book 208, page 404.
- 14. Final Order by Oklahoma Water Resources Board recorded in Book 456, page 20.

OLD REPUBLIC NATIONAL TITLE INSURANCE COMPANY

SCHEDULE B – PART II-Continued

Commitment No. 1704-0013-68

15. Agreement between South Canadian Land, LLC, lessor and Tommie McPherson, Jr., lessee, attached to Affidavit of Mailing Address for Farm Lease recorded in Book 2358, page 795.

Countersigned

American Eagle Title Group, L.L.C.

By: ______ Eric R. Offen

ODI License No. 51077

OLD REPUBLIC NATIONAL TITLE INSURANCE COMPANY

COMMITMENT FOR TITLE INSURANCE

Inquiries Should Be Directed To:

Michelle Roberts (405) 232-6700 – Voice (405) 239-2702 – Fax American Eagle Title Group, L.L.C. 421 N.W. 13th Street, Suite 320 Oklahoma City, OK 73103

mroberts@ameagletitle.com

Commitment No. 1704-0013-68 (28-8N-2W)

SCHEDULE A

- 1. Effective Date: April 3, 2017 at 7:58 A.M.
- 2. Policy or policies to be issued:

AMOUNT

(a) ALTA OWNERS POLICY (6/17/2006) Proposed Insured:

Purchase price

- Purchaser(s) named by endorsement
- 3. (a) The estate or interest in the land described in this commitment is:

Fee Simple

(b) Title to said estate or interest in said land is at the effective date hereof vested in:

South Canadian Land LLC, an Oklahoma limited liability company

4. The land referred to in this Commitment is located in the Counties of Cleveland and McClain, State of Oklahoma and is described on Exhibit A attached hereto.

Exhibit A

A tract of land located in Section 28, Township 8 North, Range 2 West of the Indian Meridian, Cleveland and McClain Counties, Oklahoma, described by metes and bounds as follows:

Beginning at the southwest corner of said Section 28;

Thence east along the south boundary line of said section 3960 feet;

Thence north 3960 feet;

Thence west 660 feet;

Thence south 660 feet;

Thence west 1891.2 feet;

Thence South 62°15' West 440 feet;

Thence North 27°15' West 220 feet;

Thence west 924 feet to a point in the west boundary line of said section;

Thence south 3300 feet to the place of beginning.

OLD REPUBLIC NATIONAL TITLE INSURANCE COMPANY

SCHEDULE B - PART I

Commitment No. 1704-0013-68

PART I. The following are the requirements to be complied with:

- 1. Submit proof of the payment to or for the account of the grantors and/or mortgagors of the full consideration for the estate or interest to be insured.
- 2. Proper documents creating the estate or interest to be insured must be executed and duly filed for record, to-wit:

Deed from South Canadian Land LLC, an Oklahoma limited liability company vesting fee simple title in Purchaser(s) named by endorsement.

Note: The State of Oklahoma requires the payment of a conveyance tax in the amount of \$00.75 per \$500.00 of consideration as a condition precedent to the recordation of any Deed as provided by 68 O.S. § 3201, subject to the exemptions provided for by 68 O.S. § 3202.

- 3. Return properly executed Lien Affidavit and Indemnity to the Company, and if required, satisfactory evidence that all bills for labor and materials furnished for the improvements of said premises have been or will be paid.
- 4. Satisfactory Affidavit of Possession executed by the seller(s).
- 5. In the event the proposed insured requires deletion of the general survey exception set forth in paragraph 7 of Schedule B Part II, we must be provided a satisfactory survey of the subject premises made in accordance with the Minimum Standard Detail Requirements for ALTA/NSPS Land Title Surveys (Effective February 23, 2016) [the "Survey Standards"], including Items 1, 2, 4, 7, 8, 9, 10, 11, 16 and 19, as set forth in Table A of the Survey Standards.

Note: Certain conditions or requirements of other parties to the transaction may require other Items in Table A of the Survey Standards be included in the survey.

OLD REPUBLIC NATIONAL TITLE INSURANCE COMPANY

SCHEDULE B - PART I

Commitment No. 1704-0013-68

- 6. Provide satisfactory affidavit to establish that:
 - (i) Mary Elizabeth Gardner, grantee in Deed recorded in Book 397, page 683 is one and the same person as Mary Gardner Barrow, grantor in Deed recorded in Book 423, page 275; and
 - (ii) Karen Kingsley, beneficiary of Trust Indenture recorded in Book 396, page 380 is one and the same person as Karen K. Kerr, grantor in Deed recorded in Book 423, page 275.
- 7. With respect to South Canadian Land LLC furnish the following: (a) copy of the articles of organization of the company, and any amendments thereto, bearing the filing stamp of the office of the Oklahoma Secretary of State; (b) copy of a duly executed operating agreement, and all amendments thereto, containing the identity of all members and their voting percentages; (c) copy of any instrument appointing a manager or managers; (d) copy of a written instrument signed by the members of the limited liability company evidencing the consent to the proposed insured transaction by either a majority of the member interests or such greater percentage as may be required under the written operating agreement, said instrument to contain specific authorizations for designated members or managers to execute all documents and perform all actions necessary to consummate the proposed insured transaction; and (e) evidence that the company is in good standing.
- 8. Satisfactory proof of identity must be furnished with regard to the parties executing all documents required hereunder. This may be in the form of a copy of the document(s) (driver's license, passport, etc.) relied upon by the Notary Public for identification of such parties.
- 9. The abstract covering the land, which was last certified on the date hereinafter shown, must be brought to date, as provided by Oklahoma Department of Insurance Regulations, if the insured transaction is not recorded within 180 days of April 3, 2017.

NOTE: The Company may make other requirements or exceptions upon its review of the proposed documents creating the estate or interest to be insured or otherwise ascertaining details of the transaction herein contemplated.

OLD REPUBLIC NATIONAL TITLE INSURANCE COMPANY

SCHEDULE B – PART II

Commitment No. 1704-0013-68

- Part II. Schedule B of the policy or policies to be issued will contain exceptions to the following matters unless the same are disposed of to the satisfaction of the Company:
 - 1. Defects, liens, encumbrances, adverse claims or other matters, if any, created, first appearing in the public records or attaching subsequent to the effective date hereof but prior to the date the proposed Insured acquires for value of record the estate or interest or mortgage thereon covered by this Commitment.
 - 2. Fees, taxes and assessments made by any taxing authority for the year 2017, which are not yet ascertainable, due or payable, and all subsequent years.
 - 3. Any claim to (a) ownership of or rights to minerals and similar substances, including but not limited to ores, metals, coal, lignite, oil, gas, uranium, clay, rock, limestone, sand, and gravel located in, on, or under the Land or produced from the Land, whether such ownership or rights arise by lease, grant, exception, conveyance, reservation, or otherwise; and (b) any rights, privileges, immunities, rights of way, and easements associated therewith or appurtenant thereto, whether or not the interests or rights excepted in (a) or (b) appear in the Public Records.
 - 4. Water rights, claims or title to water, whether or not shown by the public records.
 - 5. Any adverse matters which would be disclosed by a judgment search on the within named insured.
 - 6. Rights or claims of parties in possession or entitled to possession of the Land, or portions thereof, whose rights are not evidenced by documents recorded in the Public Records.
 - 7. Any encroachment, encumbrance, violation, variation, or adverse circumstance affecting the Title that would be disclosed by an accurate and complete land survey of the Land. The term "encroachment" includes encroachments of existing improvements located on the Land onto adjoining land, and encroachments onto the Land of existing improvements located on adjoining land.

Continued on next page

OLD REPUBLIC NATIONAL TITLE INSURANCE COMPANY

SCHEDULE B – PART II-Continued

Commitment No. 1704-0013-68

- 8. The dower, curtesy, homestead, community property or other statutory marital rights, if any, of the spouse of any individual insured.
- 9. Any lien, or right to a lien, for services, labor, or material heretofore or hereafter furnished, imposed by law and not shown by the public records.
- 10. Right of Way Grant in favor of Interstate Oil Company Pipe Line recorded in Book 173, page 325, subject to Assignment of Pipe Line Rights of Way recorded in Book 220, page 107, Bill of Sale and Assignment recorded in Book 1291, page 909, Bill of Sale and Assignment recorded in Book 1296, page 750, Conveyance, Assignment and Bill of Sale recorded in Book 1523, page 726 and Confirmatory Assignment, Conveyance and Deed recorded in Book 1729, page 366.
- 11. Transmission Line Easement in favor of Western Electric Cooperative recorded in Book 200, page 3.
- 12. Right of Way in favor of Cities Service Gas Company recorded in Book 208, page 404.
- 13. With respect to South Canadian River:
 - (i) change in its course, or channels thereof, in any manner, affecting title to the Land;
 - (ii) rights of others in and to the continued uninterrupted flow of the waters; and
 - (iii) riparian rights.
- 14. Title to that portion of the Land that was originally designated Government Lots 6, 7, and 8 and the northwest quarter of the northwest quarter of Section 28, Township 8 North, Range 2 West of the Indian Meridian, Cleveland County, Oklahoma, according to the U. S. Government Survey dated January 3, 1874.

Continued on next page

OLD REPUBLIC NATIONAL TITLE INSURANCE COMPANY

SCHEDULE B - PART II-Continued

Commitment No. 1704-0013-68

- 15. Terms and conditions of Stipulation and Agreement recorded in Book 280, page 310.
- 16. Terms and conditions of Agreement and Cross-Conveyance recorded in Book 429, page 193.
- 17. Right of Way Grant in favor of Koch Industries, Inc. recorded in Book 470, page 194, subject to Assignment of Right of Way Contracts and Related Contracts and Agreements recorded in Book 600, page 25, Telecommunication Rights Agreement evidenced by Memorandum of Transfer and Contribution of Telecommunication Rights recorded in Book 1533, page 667, Telecommunication Rights Agreement evidenced by Memorandum of Transfer and Contribution of Telecommunication Rights recorded in Book 1631, page 1, Conveyance of Pipeline Property and Assignment of Rights of Way recorded in Book 1626, page 447, Conveyance of Pipeline Property and Assignment of Rights of Way recorded in Book 1723, page 623, and Assignment, Conveyance and Bill of Sale recorded in Book 1754, page 410.
- 18. Right of Way Grant in favor of Koch Industries, Inc. recorded in Book 470, page 200, subject to Assignment of Right of Way Contracts and Related Contracts and Agreements recorded in Book 600, page 25, Telecommunication Rights Agreement evidenced by Memorandum of Transfer and Contribution of Telecommunication Rights recorded in Book 1533, page 667, Telecommunication Rights Agreement evidenced by Memorandum of Transfer and Contribution of Telecommunication Rights recorded in Book 1631, page 1, Conveyance of Pipeline Property and Assignment of Rights of Way recorded in Book 1626, page 447, Conveyance of Pipeline Property and Assignment of Rights of Way recorded in Book 1723, page 623, and Assignment, Conveyance and Bill of Sale recorded in Book 1754, page 410.
- 19. Conveyance of accretions and riparian rights by Warranty Deed recorded in Book 452, page 246.
- 20. Conveyance of accretions and riparian rights by Quit Claim Deed recorded in Book 1421, page 92.

OLD REPUBLIC NATIONAL TITLE INSURANCE COMPANY

SCHEDULE B - PART II-Continued

Commitment No. 1704-0013-68

21. Agreement between South Canadian Land, LLC, lessor and Tommie McPherson, Jr., lessee, attached to Affidavit of Mailing Address for Farm Lease recorded in Book 2358, page 795.

Countersigned American Eagle Title Group, L.L.C.

By: ______Eric R. Offen

ODI License No. 51077

RESIDENTIAL SUMMARY SHEET

RESIDENTIAL SUMMARY SHEET

Historic Farm House Information

E.B. Johnson and his newlywed wife Mollie Graham Johnson built the house located on Auction Tract 8 in the late 19th Century. E.B. was the first son of Montford T. Johnson, the famous cattle rancher, pioneer and businessman who built an empire in the mid to late 1800's and is the main character of the book and motion picture "The Chickasaw Rancher". E.B. and Mollie raised their family in the house and operated this farm along with other holdings of the family in the area. Following the death of his father in 1896, E.B. took over all of his father's business ventures and helped raise his brothers and sisters who were still very young at the time. E.B. became very successful himself and after his death on Christmas Day, 1935 the farm has been passed through generations of the Johnson family until today. Many of the features of the original house are still present today, and other aspects of the house have been modernized over time.

Address: 23112 Hat Ranch Rd, Washington, Oklahoma

Lot Size: 72 Acres included with Auction Tract 8

Square Footage: 2,757

Total Rooms: 8

- 4 Bedrooms
- 2 Bathrooms
- 1 Living Area
- 1 Office
- Updated Kitchen
- Partial Basement
- Heat/Air: Central, 2 Units with dual thermostats for main level and 2nd story
- Age: Built in late 19th Century, approximately 1895
- High School: Washington High School
- Middle School: Washington Middle School
- Elementary School: Washington Elementary School
- Water: Well, water filtration/softener system installed
- Sewer: Septic
- Porch: Wraparound porch facing to the east for a beautiful view of the farmland below
- Taxes: \$4,292.41

HOUSE PHOTOS


























IRRIGATION EQUIPMENT PHOTOS

































PROPERTY PHOTOS



























































950 North Liberty Drive, Columbia City, IN 46725 800.451.2709 • 260.244.7606 • www.schraderauction.com

















