

DISCLAIMER:

This information booklet includes information obtained or derived from third-party sources. Although believed to be accurate and from reliable sources, such information is subject to verification and is not intended as a substitute for a prospective buyer's independent review and investigation of the property. Prospective buyers are responsible for completing their own due diligence.

THIS PROPERTY IS OFFERED "AS IS, WHERE IS". NO WARRANTY OR REPRESENTATION, STATED OR IMPLIED, IS MADE CONCERNING THE PROPERTY. Without limiting the foregoing, Owner and Auction Company and their respective agents and representatives, assume no liability for (and disclaim any and all promises, representations and warranties with respect to) the information and reports contained herein.

OWNER: Midwest Farms, LLC

AUCTION COMPANY: Schrader Real Estate and Auction Company, Inc.

AUCTION MANAGERS: Jim Hayworth, 765-427-1913 (cell), 888-808-8680 (office)

• Matt Wiseman, 219-689-4373 (cell), 866-419-7223 (office)

• Dean Retherford, 765-427-1244 (cell), 765-296-8475 (office)

Jimmy Hayworth, 219-869-0329



SCHRADER REAL ESTATE & AUCTION CO., INC.

950 N. Liberty Dr., Columbia City, IN 46725

260-244-7606 or 800-451-2709 SchraderAuction.com

TERMS AND CONDITIONS:

PROCEDURE: The property will be offered in 6 individual tracts, any combination of tracts and as a total 962± acre unit. There will be open bidding on all tracts and combinations during the auction as determined by the Auctioneer. Bids on tracts, tract combinations, and the total property may compete.

BUYER'S PREMIUM: The contract purchase price will include a Buyer's Premium equal to 2% of the bid amount. **DOWN PAYMENT:** 10% down payment on the day of auction for individual tracts or combinations of tracts. The down payment may be made in the form of cashier's check, personal check, or corporate check. YOUR BIDDING IS NOT CONDITIONAL UPON FINANCING, so be sure you have arranged financing, if needed, and are capable of paying cash at closing.

ACCEPTANCE OF BID PRICES: All final bid prices

are subject to the Seller's acceptance or rejection. All successful Bidders will be required to sign Purchase Agreements at the auction site immediately following the close of the auction

DEED: Seller shall provide a Special Warranty Deed sufficient to convey insurable title to the real estate. Real estate is sold subject to all rights of way, legal highways, leases, easements of public record, and all other matters of public record.

EVÎDENCE OF TITLE: Seller shall provide a preliminary title insurance commitment for review prior to auction. Seller agrees to furnish Buyer(s), at Seller's expense, an updated title commitment prior to closing. The cost of providing an Owner's Title Policy shall be paid for by Seller

closing.
CLOSING: The balance of the purchase price is due at closing. The targeted closing date is December 15, 2020. Costs for an administered closing shall be shared 50:50 between Buyer(s) and Seller. All lender costs shall be paid by the Buyer(s).

POSSESSION: Possession is at closing subject to tenant rights for the 2020 crop. The lease expires December 31,

REAL ESTATE TAXES: Seller shall pay all 2020 real estate taxes due and payable in 2021. Buyer shall assume any taxes thereafter. Buyer will pay all other assessments including drainage assessments, if any, that are last payable without a penalty after the date of closing.

ACREAGE: All tract acreages, dimensions, and proposed boundaries are approximate and have been estimated based on county GIS and/or aerial mapping.

SURVEY: The Seller shall provide a new survey where there is no existing legal description or where new boundaries are created by the tract divisions in this auction or where Seller otherwise determines a survey is appropriate. Any need for a new survey shall be determined solely by the Seller. Seller and successful Bidder(s) shall each pay Seller. Seller and successful bluder(s) shall each pay half (50:50) of the cost of the survey. The type of survey performed shall be at the Seller's option and sufficient for providing title insurance. If Seller determines a survey is needed, combined purchases will receive a perimeter survey only. Final sales price shall be adjusted to reflect any difference between advertised acres and surveyed acres, except with respect to Tract 4 or any combination that includes Tract 4

CONSERVATION RESERVE PROGRAM (CRP): Tracts 1, 2, 5 & 6 are subject to existing CRP contracts. The respective Buyer(s) of these tracts shall assume the obligations of the participant under the CRP contracts (to the extent such obligations pertain to the purchased tract/s) and shall timely sign all documents required by the FSA office in connection with such assumption. Any penalty, repayment and/or interest assessed due to termination, non-compliance and/or owner-ineligibility after closing shall be the responsibility of the Buyer. Buyer shall receive the CRP payments due in 2021 and thereafter. Any allocation of the annual contract payment between split

parcels shall be determined by the FSA office. **PROPERTY INSPECTION:** Each potential Bidder is responsible for conducting, at their own risk, their own independent inspections, investigations, inquiries and due diligence concerning the property. Inspection dates have been scheduled and will be staffed with auction personnel. Further, Seller disclaims any and all responsibility for Bidder's safety during any physical inspection of the property. No party shall be deemed an invitee of the property by virtue of the offering of the property for sale.

EASEMENTS: Subject to any and all existing easements.

AGENCY: Schrader Real Estate and Auction Company, Inc. and its representatives are exclusive agents of the Seller. DISCLAIMER AND ABSENCE OF WARRANTIES: All information contained in this brochure and all related materials are subject to the terms and conditions outlined in the Purchase Agreement. The property is being sold on an "AS IS, WHERE IS" basis, and no warranty or sold on an "AS IS, WHERE IS" basis, and no warranty or representation, either expressed or implied, concerning the property is made by the Seller or the Auction Company. All sketches and dimensions in the brochure are approximate. Each potential bidder is responsible for conducting his or her own independent inspections, investigations, inquiries, and due diligence concerning the property. The information contained in this brochure is subject to verification by all parties relying on it. No is subject to verification by all parties relying on it. No liability for its accuracy, errors, or omissions is assumed by the Seller or the Auction Company. Conduct of the auction and increments of bidding are at the direction and discretion of the Auctioneer. The Seller and Selling Agents reserve the right to preclude any person from bidding if there is any question as to the person's credentials, fitness, etc. All decisions of the Auctioneer are final. ANY ANNOUNCEMENTS MADE THE DAY OF THE SALE TAKE PRECEDENCE OVER PRINTED MATERIAL OR ANY OTHER ORAL STATEMENTS MADE.

BOOKLET INDEX

- BIDDER PRE-REGISTRATION FORM
- ONLINE BIDDING REGISTRATION FORM
- LOCATION & AERIAL TRACT MAPS
- PLAT MAP
- SOIL INFORMATION (Surety Soils, Wetland, Topography Maps)
- TILE MAP & IRRIGATION INFORMATION
- PRELIMINARY TITLE
- FSA INFORMATION & CRP MAPS
- ASSESSOR INFORMATION
- TAX INFORMATION
- PHOTOS



REGISTRATION FORMS

BIDDER PRE-REGISTRATION FORM

FRIDAY, OCTOBER 30, 2020 962 ACRES – WHITE & CASS COUNTY, INDIANA

For pre-registration, this form must be received at Schrader Real Estate and Auction Company, Inc., P.O. Box 508, Columbia City, IN, 46725,

Email to <u>auctions@schraderauction.com</u> or fax to 260-244-4431, no later than Friday, October 23, 2020. Otherwise, registration available onsite prior to the auction.

BIDDER INFORMATION

	(FOR OFFICE USE ONLY)
Name	Bidder #
Address_	
City/State/Zip	
Telephone: (Res) (Office) _	
My Interest is in Tract or Tracts #	
BANKING INFORMAT	TON
Check to be drawn on: (Bank Name)	
City, State, Zip:	
Contact: Phone No:	
HOW DID YOU HEAR ABOUT TH	HIS AUCTION?
☐ Brochure ☐ Newspaper ☐ Signs ☐ Internet ☐	Radio 🗆 TV 🗆 Friend
□ Other	
WOULD YOU LIKE TO BE NOTIFIED OF	FUTURE AUCTIONS?
☐ Regular Mail ☐ E-Mail	
□ Tillable □ Pasture □ Ranch □ Timber □ Re	creational Building Sites
What states are you interested in?	
Note: If you will be bidding for a partnership, corporation or other e with you to the auction which authorizes you to bid and sign a Purch	
I hereby agree to comply with terms of this sale including, but not limit premiums, and signing and performing in accordance with the contract Real Estate and Auction Company, Inc. represents the Seller in this trans-	if I am the successful bidder. Schrader
Signature:	Date:

Online Auction Bidder Registration 962± Acres • White & Cass County, Indiana Friday, October 30, 2020

This form and deposit are only required if you cannot attend the auction and wish to bid remotely through our online bidding system.

This registration form is for the auction listed above only. The person signing this form is personally responsible for any bids placed on the auction site, whether bidding on behalf of their personal account or on behalf of a corporation or other third party. If you are bidding on behalf of a third party, you are responsible for obtaining the necessary documentation authorizing you to bid on behalf of the third party. Schrader Real Estate and Auction Co., Inc. will look to the herein registered bidder for performance on any bid placed on this auction if you are the successful high bidder.

As the registered bidder, I hereby agree to the following statements:

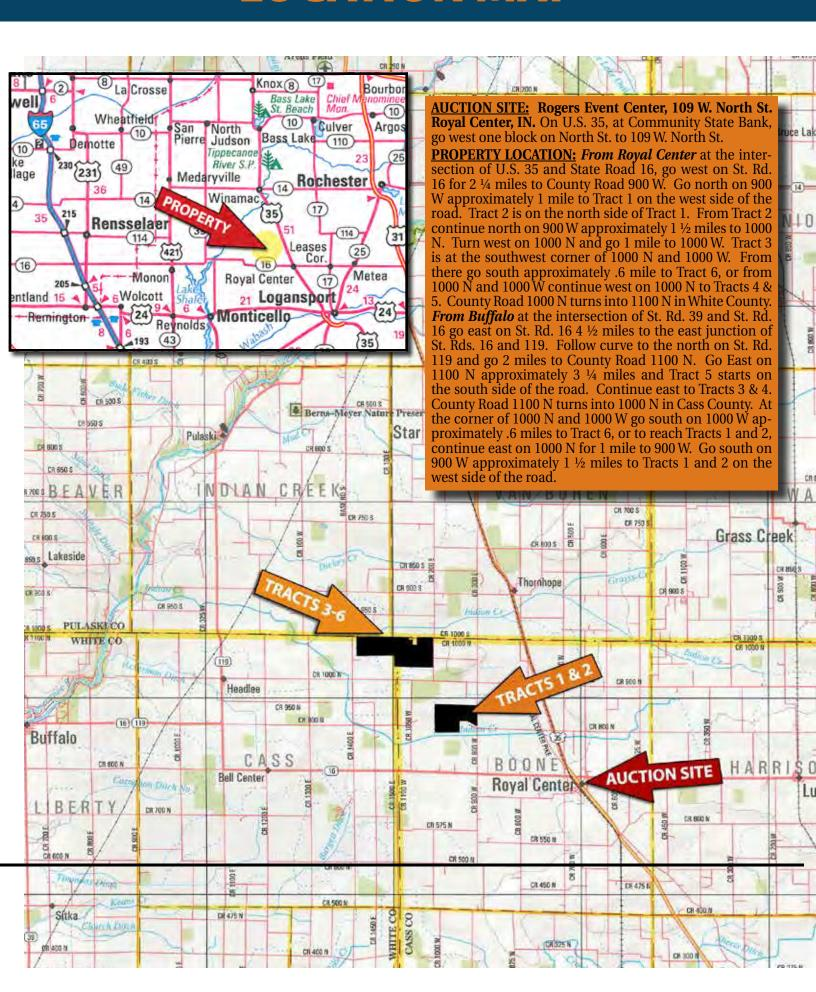
1.	My name and physical address is as follows:
	My phone number is:
2.	I have received the Real Estate Bidder's Package for the auction being held on Friday, October 30, 2020 at 10:00 AM.
3.	I have read the information contained in the Real Estate Bidder's Package as mailed to me or by reading the documents on the website (www.schraderauction.com) and understand what I have read.
4.	I hereby agree to comply with all terms of this sale, including paying all applicable buyer's premiums, and signing and performing in accordance with the Real Estate Purchase Agreement if I am the successful bidder.
5.	I understand that Schrader Real Estate and Auction Co., Inc. represent the Seller in this transaction.
6.	I am placing a deposit with Schrader Real Estate and Auction Co., Inc. Escrow in the amount of \$ I understand that the maximum bid or combination of bids I place may not exceed an amount equal to ten times the amount of my deposit. My deposit is being conveyed herewith in the form of a cashier's check payable to Schrader Real Estate and Auction, Co., Inc. Escrow or via wire transfer to the escrow account of Schrader Real Estate and Auction, Co., Inc. per the instructions below. I understand that my deposit money will be returned in full via wire transfer on the next business day if I am not the successful high bidder on any tract or combination of tracts.
	Schrader Real Estate & Auction Company, Inc. 950 North Liberty Drive / P.O. Box 508, Columbia City, IN 46725 Phone 260-244-7606; Fax 260-244-4431

For wire instructions please call 1-800-451-2709.

7.	My bank routing number is and bank account number is
	(This for return of your deposit money). My bank name, address and phone number is:
8.	TECHNOLOGY DISCLAIMER: Schrader Real Estate and Auction Co., Inc., its affiliates, partners and vendors, make no warranty or guarantee that the online bidding system will function as designed on the day of sale. Technical problems can and sometimes do occur. If a technical problem occurs and you are not able to place your bid during the live auction, Schrader Real Estate and Auction Co., Inc., its affiliates, partners and vendors will not be held liable or responsible for any claim of loss, whether actual or potential, as a result of the technical failure. I acknowledge that I am accepting this offer to place bids during a live outcry auction over the Internet <i>in lieu of actually attending the auction</i> as a personal convenience to me.
9.	This document and your deposit money must be received in the office of Schrader Real Estate & Auction Co., Inc. by 4:00 PM, Friday, October 23, 2020. Send your deposit and return this form via fax to: 260-244-4431.
I under	rstand and agree to the above statements.
Regist	ered Bidder's signature Date
Printed	d Name
This d	ocument must be completed in full.
-	receipt of this completed form and your deposit money, you will be sent a bidder number assword via e-mail. Please confirm your e-mail address below:
E-mail	address of registered bidder:
conver	you for your cooperation. We hope your online bidding experience is satisfying and nient. If you have any comments or suggestions, please send them to: @schraderauction.com or call Kevin Jordan at 260-244-7606.

LOCATION & AERIAL TRACT MAPS

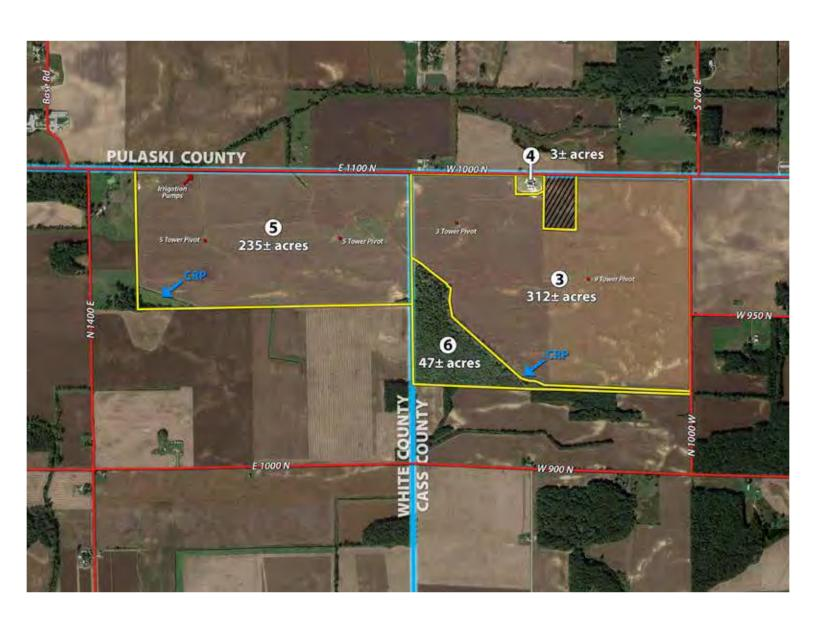
LOCATION MAP



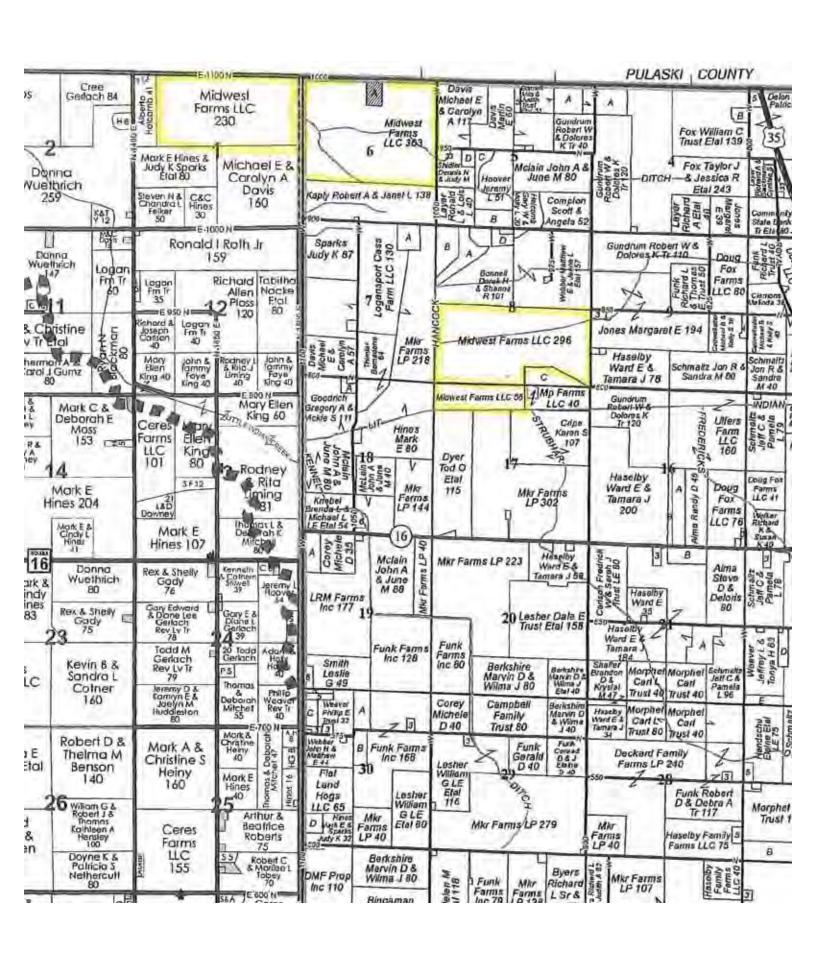
AERIAL MAP-TRACTS 1 & 2



AERIAL MAP - TRACTS 3-6



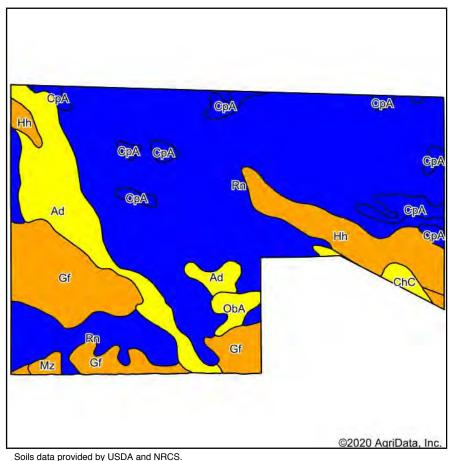
PLAT MAP

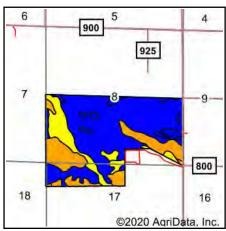




SOIL INFORMATION

SOIL MAP-TRACTS 1 & 2





State: Indiana County: Cass Location: 8-28N-1W Township: **Boone** 364.44 Acres: 9/14/2020 Date:



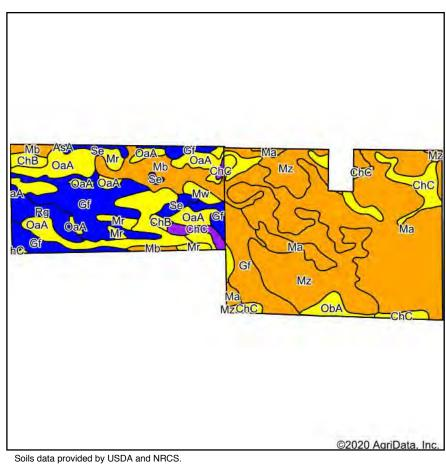


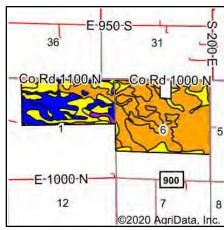
	©2020 AgriData, Inc.	Surety CUSTOMIZED ONLINE MAPPING
ils data provided by USDA and NRCS.	_	© AgriData, Inc. 2020 www.AgriDataInc.com

Code	Soil Description	Acres	Percent of field	Non-Irr Class Legend	Non-Irr Class	Corn	Grass legume hay	Pasture	Soybeans	Winter wheat
Rn	Rensselaer loam, till substratum	221.92	60.9%		llw	175	6	12	49	70
Gf	Gilford sandy loam, till plain, 0 to 2 percent slopes	46.26	12.7%		IIIw	146	5	10	33	59
Ad	Ackerman muck, drained	41.42	11.4%		IVw	144	5	10	35	58
Hh	Houghton muck, drained	27.72	7.6%		IIIw	159	5	11	42	64
СрА	Crosier loam, 0 to 3 percent slopes	17.04	4.7%		llw	150	5	10	49	68
ObA	Oakville loamy fine sand, 0 to 3 percent slopes	4.59	1.3%		IVs	85	3	6	30	38
ChC	Chelsea loamy fine sand, 4 to 12 percent slopes	3.50	1.0%		IVe	75	3	5	26	34
Mz	Morocco loamy fine sand, 0 to 2 percent slopes	1.99	0.5%		Ills	102	3	7	36	41
	Weighted Avera						5.6	11.2	44.3	65.8

Soils data provided by USDA and NRCS.

SOIL MAP - TRACTS 3-6





Indiana State: Cass County: Location: 6-28N-1W Township: Boone Acres: 596.55 Date: 9/14/2020

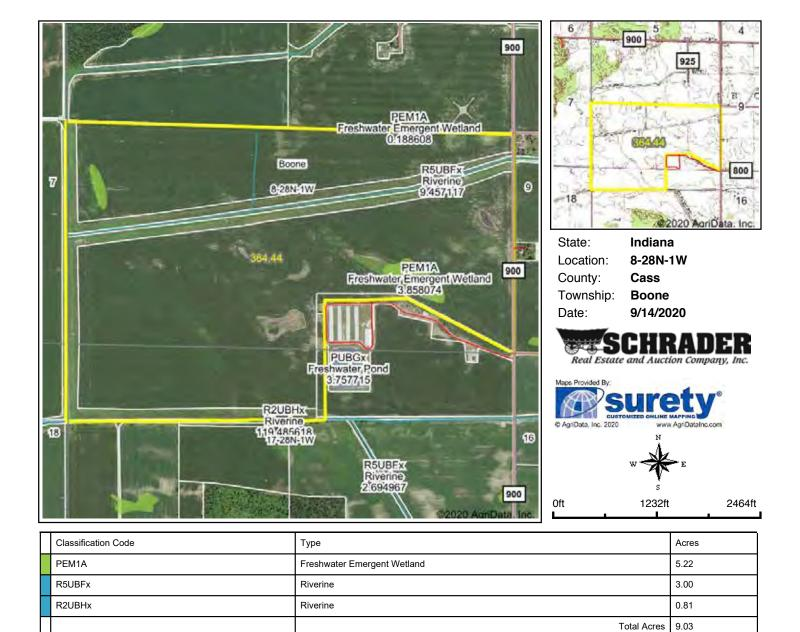






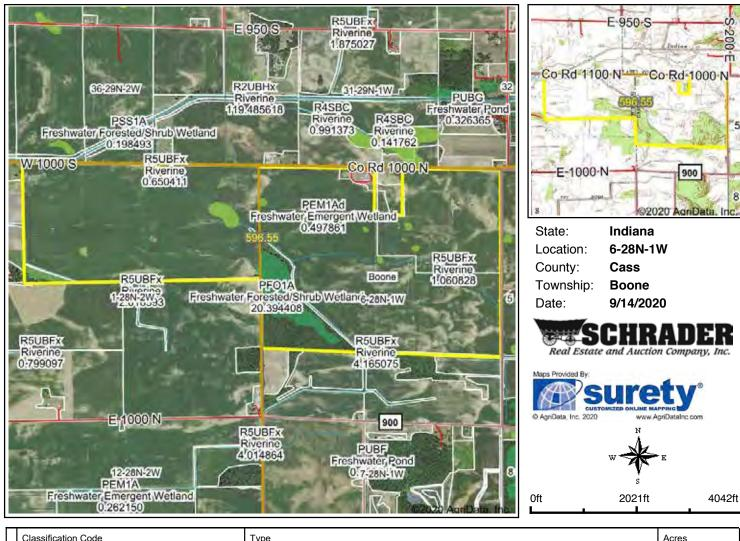
Area S	Symbol: IN017, Soil Area Version: 25 Symbol: IN181, Soil Area Version: 25		ı								
Code	Soil Description	Acres	Percent of field	Non-Irr Class Legend	Non-Irr Class	Cor n	Corn Irrigated	Grass legume hay	Pasture	Soybeans	Winter wheat
Ма	Maumee loamy fine sand, 0 to 1 percent slopes	178.08	29.9%		IIIw	134		5	9	47	54
Mz	Morocco loamy fine sand, 0 to 2 percent slopes	109.99	18.4%		IIIs	102		3	7	36	41
OaA	Oakville fine sand, wet substratum, 0 to 3 percent slopes	77.17	12.9%		IVs	82		3	6	29	42
Gf	Gilford fine sandy loam	62.98	10.6%		llw	148	6	5	10	33	59
Mb	Maumee loamy fine sand, 0 to 1 percent slopes	34.27	5.7%		IIIw	134		5	9	47	54
ChC	Chelsea loamy fine sand, 4 to 12 percent slopes	31.87	5.3%		IVe	75		3	5	26	34
Gf	Gilford sandy loam, till plain, 0 to 2 percent slopes	30.63	5.1%		IIIw	146		5	10	33	59
Rg	Rensselaer loam, sandy substratum	14.89	2.5%		llw	175		6	12	49	70
ObA	Oakville loamy fine sand, 0 to 3 percent slopes	12.39	2.1%		IVs	85		3	6	30	38
Mr	Morocco fine sand	12.15	2.0%		IVs	97		3	7	27	44
ChB	Chelsea fine sand, 2 to 6 percent slopes	10.19	1.7%		IVs	91		3	6	32	41
Se	Seafield fine sandy loam	10.13	1.7%		llw	122		4	8	35	55
ChC	Chelsea fine sand, 6 to 12 percent slopes	6.90	1.2%		VIs	82		3	5	29	37
Mw	Muskego muck	4.49	0.8%		IVw	138		5	9	36	55
AsA	Alvin fine sandy loam, 0 to 2 percent slopes	0.42	0.1%		lls	110		4	7	39	55
		•		Weight	ed Average	118	0.6	4.1	8	37.9	49.2

WETLANDS MAP-TRACTS 1 & 2



Data Source: National Wetlands Inventory website. U.S. Dol, Fish and Wildlife Service, Washington, D.C. http://www.fws.gov/wetlands/

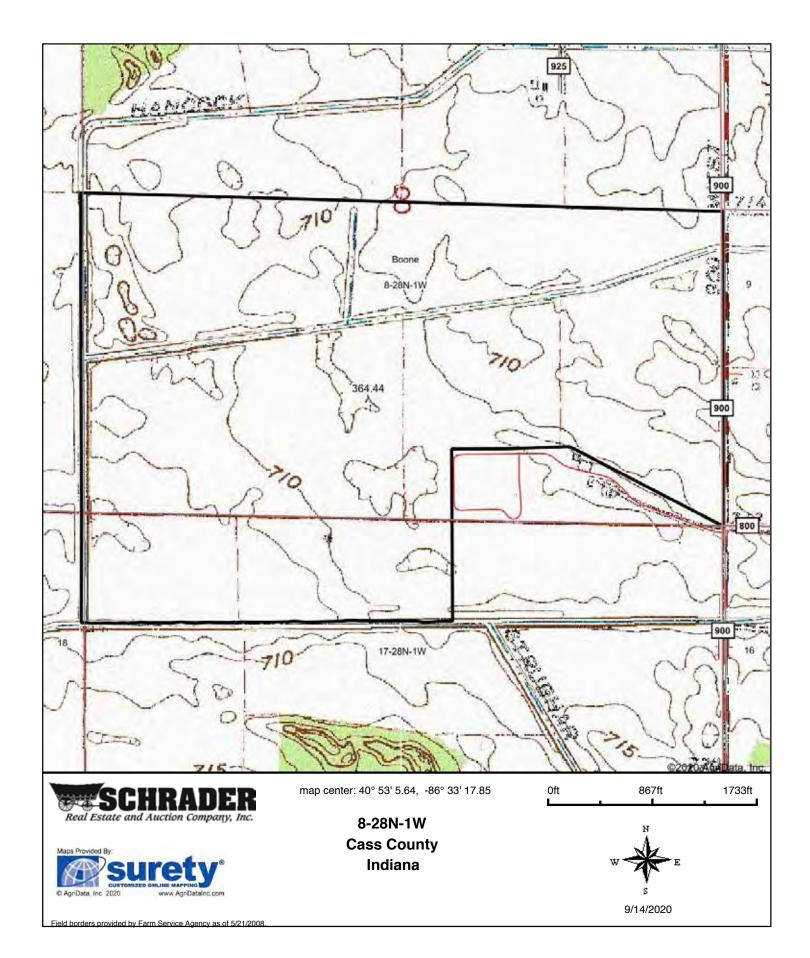
WETLANDS MAP - TRACTS 3-6



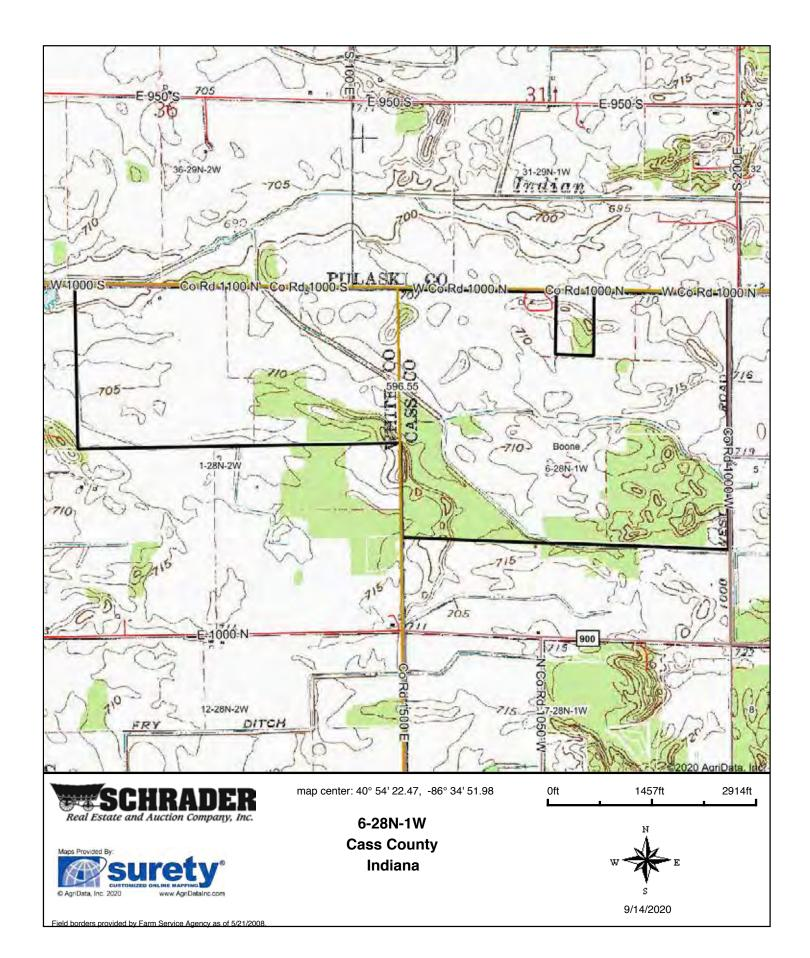
	Classification Code	Туре	Acres
	PFO1A	Freshwater Forested/Shrub Wetland	20.22
	PEM1A	Freshwater Emergent Wetland	5.89
	R5UBFx	Riverine	4.04
	PEM1Ad	Freshwater Emergent Wetland	0.50
Г		Total Acres	30.65

Data Source: National Wetlands Inventory website. U.S. Dol, Fish and Wildlife Service, Washington, D.C. http://www.fws.gov/wetlands/

TOPOGRAPHY MAP-TRACTS 1 & 2




TOPOGRAPHY MAP - TRACTS 3-6





TILE MAP & IRRIGATION INFORMATION

TILE MAP-TRACT 3



12 in 10 in 8 in 6 in 4 in



DeYoung
Drainage & Entry aring LLC
Drain, Tile a Salidarine, Taxas aring
Matternoon,
210,205-2124
Manager IN 9795-3

IRRIGATION INFORMATION

TRACT 3:

Zimmatic - Aims Basic 3 Tower - July 2000 Serial # L64028, Hrs. 7176.17

Zimmatic - Aims Basic 9 Tower - October 1999 Serial # L68318, Hrs. 10,526.81

TRACT 5:

Zimmatic - Aims Basic 5 Tower - 1998 Serial # L64058, Hrs. 9037.10

Zimmatic - Aims Basic 5 Tower - 1998 Serial # L64027, Hrs. 8808.39





ALTA Commitment for Title Insurance

ISSUED BY

First American Title Insurance Company

File No: NCS-1028112-WA1

COMMITMENT FOR TITLE INSURANCE

Issued By

FIRST AMERICAN TITLE INSURANCE COMPANY

NOTICE

IMPORTANT-READ CAREFULLY: THIS COMMITMENT IS AN OFFER TO ISSUE ONE OR MORE TITLE INSURANCE POLICIES. ALL CLAIMS OR REMEDIES SOUGHT AGAINST THE COMPANY INVOLVING THE CONTENT OF THIS COMMITMENT OR THE POLICY MUST BE BASED SOLELY IN CONTRACT.

THIS COMMITMENT IS NOT AN ABSTRACT OF TITLE, REPORT OF THE CONDITION OF TITLE, LEGAL OPINION, OPINION OF TITLE, OR OTHER REPRESENTATION OF THE STATUS OF TITLE. THE PROCEDURES USED BY THE COMPANY TO DETERMINE INSURABILITY OF THE TITLE, INCLUDING ANY SEARCH AND EXAMINATION, ARE PROPRIETARY TO THE COMPANY, WERE PERFORMED SOLELY FOR THE BENEFIT OF THE COMPANY, AND CREATE NO EXTRACONTRACTUAL LIABILITY TO ANY PERSON, INCLUDING A PROPOSED INSURED.

THE COMPANY'S OBLIGATION UNDER THIS COMMITMENT IS TO ISSUE A POLICY TO A PROPOSED INSURED IDENTIFIED IN SCHEDULE A IN ACCORDANCE WITH THE TERMS AND PROVISIONS OF THIS COMMITMENT. THE COMPANY HAS NO LIABILITY OR OBLIGATION INVOLVING THE CONTENT OF THIS COMMITMENT TO ANY OTHER PERSON.

COMMITMENT TO ISSUE POLICY

Subject to the Notice; Schedule B, Part I-Requirements; Schedule B, Part II-Exceptions; and the Commitment Conditions, *First American Title Insurance Company*, a Nebraska Corporation (the "Company"), commits to issue the Policy according to the terms and provisions of this Commitment. This Commitment is effective as of the Commitment Date shown in Schedule A for each Policy described in Schedule A, only when the Company has entered in Schedule A both the specified dollar amount as the Proposed Policy Amount and the name of the Proposed Insured.

If all of the Schedule B, Part I-Requirements have not been met within six months after the Commitment Date, this Commitment terminates and the Company's liability and obligation end.

First American Title Insurance Company

Dennis J. Gilmore, President

Greg L. Smith, Secretary

Guy L Smuth

If this jacket was created electronically, it constitutes an original document.

This page is only a part of a 2016 ALTA® Commitment for Title Insurance issued by First American Title Insurance Company. This Commitment is not valid without the Notice; the Commitment to Issue Policy; the Commitment Conditions; Schedule A; Schedule B, Part I-Requirements; Schedule B, Part II-Exceptions.

Copyright 2006-2016 American Land Title Association. All rights reserved.

Form 50004718 (8-23-18)	Page 1 of 17	ALTA Commitment for Title Insurance (8-1-16)
		Indiana

COMMITMENT CONDITIONS

1. DEFINITIONS

- (a) "Knowledge" or "Known": Actual or imputed knowledge, but not constructive notice imparted by the Public Records.
- (b) "Land": The land described in Schedule A and affixed improvements that by law constitute real property. The term "Land" does not include any property beyond the lines of the area described in Schedule A, nor any right, title, interest, estate, or easement in abutting streets, roads, avenues, alleys, lanes, ways, or waterways, but this does not modify or limit the extent that a right of access to and from the Land is to be insured by the Policy.
- (c) "Mortgage": A mortgage, deed of trust, or other security instrument, including one evidenced by electronic means authorized by law.
- (d) "Policy": Each contract of title insurance, in a form adopted by the American Land Title Association, issued or to be issued by the Company pursuant to this Commitment.
- (e) "Proposed Insured": Each person identified in Schedule A as the Proposed Insured of each Policy to be issued pursuant to this Commitment.
- (f) "Proposed Policy Amount": Each dollar amount specified in Schedule A as the Proposed Policy Amount of each Policy to be issued pursuant to this Commitment.
- (g) "Public Records": Records established under state statutes at the Commitment Date for the purpose of imparting constructive notice of matters relating to real property to purchasers for value and without Knowledge.
- (h) "Title": The estate or interest described in Schedule A.
- 2. If all of the Schedule B, Part I—Requirements have not been met within the time period specified in the Commitment to Issue Policy, this Commitment terminates and the Company's liability and obligation end.
- 3. The Company's liability and obligation is limited by and this Commitment is not valid without:
 - (a) the Notice;
 - (b) the Commitment to Issue Policy;
 - (c) the Commitment Conditions;
 - (d) Schedule A;
 - (e) Schedule B, Part I—Requirements; and
 - (f) Schedule B, Part II—Exceptions.

4. COMPANY'S RIGHT TO AMEND

The Company may amend this Commitment at any time. If the Company amends this Commitment to add a defect, lien, encumbrance, adverse claim, or other matter recorded in the Public Records prior to the Commitment Date, any liability of the Company is limited by Commitment Condition 5. The Company shall not be liable for any other amendment to this Commitment.

5. LIMITATIONS OF LIABILITY

- (a) The Company's liability under Commitment Condition 4 is limited to the Proposed Insured's actual expense incurred in the interval between the Company's delivery to the Proposed Insured of the Commitment and the delivery of the amended Commitment, resulting from the Proposed Insured's good faith reliance to:
 - (i) comply with the Schedule B, Part I—Requirements;
 - (ii) eliminate, with the Company's written consent, any Schedule B, Part II—Exceptions; or
 - (iii) acquire the Title or create the Mortgage covered by this Commitment.
- (b) The Company shall not be liable under Commitment Condition 5(a) if the Proposed Insured requested the amendment or had Knowledge of the matter and did not notify the Company about it in writing.
- (c) The Company will only have liability under Commitment Condition 4 if the Proposed Insured would not have incurred the expense had the Commitment included the added matter when the Commitment was first delivered to the Proposed Insured.
- (d) The Company's liability shall not exceed the lesser of the Proposed Insured's actual expense incurred in good faith and described in Commitment Conditions 5(a)(i) through 5(a)(iii) or the Proposed Policy Amount.
- (e) The Company shall not be liable for the content of the Transaction Identification Data, if any.
- (f) In no event shall the Company be obligated to issue the Policy referred to in this Commitment unless all of the Schedule B, Part I—Requirements have been met to the satisfaction of the Company.
- (g) In any event, the Company's liability is limited by the terms and provisions of the Policy.

This page is only a part of a 2016 ALTA® Commitment for Title Insurance issued by First American Title Insurance Company. This Commitment is not valid without the Notice; the Commitment to Issue Policy; the Commitment Conditions; Schedule A; Schedule B, Part I-Requirements; Schedule B, Part II-Exceptions.

$\label{lem:copyright 2006-2016} \textbf{American Land Title Association. All rights reserved.}$

Form 50004718 (8-23-18)	Page 2 of 17	ALTA Commitment for Title Insurance (8-1-16)
		Indiana

6. LIABILITY OF THE COMPANY MUST BE BASED ON THIS COMMITMENT

- (a) Only a Proposed Insured identified in Schedule A, and no other person, may make a claim under this Commitment.
- (b) Any claim must be based in contract and must be restricted solely to the terms and provisions of this Commitment.
- (c) Until the Policy is issued, this Commitment, as last revised, is the exclusive and entire agreement between the parties with respect to the subject matter of this Commitment and supersedes all prior commitment negotiations, representations, and proposals of any kind, whether written or oral, express or implied, relating to the subject matter of this Commitment.
- (d) The deletion or modification of any Schedule B, Part II—Exception does not constitute an agreement or obligation to provide coverage beyond the terms and provisions of this Commitment or the Policy.
- (e) Any amendment or endorsement to this Commitment must be in writing and authenticated by a person authorized by the Company.
- (f) When the Policy is issued, all liability and obligation under this Commitment will end and the Company's only liability will be under the Policy.

7. IF THIS COMMITMENT HAS BEEN ISSUED BY AN ISSUING AGENT

The issuing agent is the Company's agent only for the limited purpose of issuing title insurance commitments and policies. The issuing agent is not the Company's agent for the purpose of providing closing or settlement services.

8. PRO-FORMA POLICY

The Company may provide, at the request of a Proposed Insured, a pro-forma policy illustrating the coverage that the Company may provide. A pro-forma policy neither reflects the status of Title at the time that the pro-forma policy is delivered to a Proposed Insured, nor is it a commitment to insure.

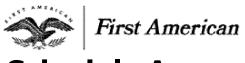
9. ARBITRATION

The Policy contains an arbitration clause. All arbitrable matters when the Proposed Policy Amount is \$2,000,000 or less shall be arbitrated at the option of either the Company or the Proposed Insured as the exclusive remedy of the parties. A Proposed Insured may review a copy of the arbitration rules at http://www.alta.org/arbitration.

This page is only a part of a 2016 ALTA® Commitment for Title Insurance issued by First American Title Insurance Company. This Commitment is not valid without the Notice; the Commitment to Issue Policy; the Commitment Conditions; Schedule A; Schedule B, Part I-Requirements; Schedule B, Part II-Exceptions.

Copyright 2006-2016 American Land Title Association. All rights reserved.

Form 50004718 (8-23-18)	Page 3 of 17	ALTA Commitment for Title Insurance (8-1-16)
		Indiana



Schedule A

ALTA Commitment for Title Insurance

ISSUED BY

First American Title Insurance Company

File No: NCS-1028112-WA1

Transaction Identification Data for reference only:

Issuing Agent: First American Title Insurance Company National Issuing Office: 920 Fifth Avenue, Suite 1200, Seattle,

Commercial Services

Office Phone: (206)615-3150

Property Address: Multiple APN's, , IN

Revision No.:

WA 98104

Issuing Office File No.: NCS-1028112-WA1

Escrow Officer/Assistant: Beth Peterson/Jessica Fossum

Phone: (206)615-3260/(206)615-3049

bethpeterson@firstam.com/JFossum@firstam.com Title Officer/Assistant: Jen Modjeska/Terri Nugent

Phone: (206)615-3270/(206)615-3041

Email: jmodjeska@firstam.com/tnugent@firstam.com

SCHEDULE A

- 1. Commitment Date: September 4, 2020 at 7:30 AM
- 2. Policy to be issued:
 - ☐ 2006 ALTA® Owner Policy

Proposed Insured: To Be Determined Proposed Policy Amount: \$1,000.00

☐ 2006 ALTA® Loan Policy

Proposed Insured:None Proposed Policy Amount: \$0.00

The estate or interest in the Land described or referred to in this Commitment is 3.

Fee Simple

The Title is, at the Commitment Date, vested in:

Midwest Farms, LLC, a Washington limited liability company

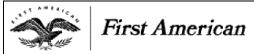
The Land is described as follows:

See Exhibit "A" attached hereto and made a part hereof

This page is only a part of a 2016 ALTA® Commitment for Title Insurance issued by First American Title Insurance Company. This Commitment is not valid without the Notice; the Commitment to Issue Policy; the Commitment Conditions; Schedule A; Schedule B, Part I-Requirements; Schedule B, Part

Copyright 2006-2016 American Land Title Association. All rights reserved.

Form 50004718 (8-23-18)	Page 4 of 17	ALTA Commitment for Title Insurance (8-1-16)
		Indiana



Schedule BI

ALTA Commitment for Title Insurance

ISSUED BY

First American Title Insurance Company

File No: NCS-1028112-WA1

Commitment No.: NCS-1028112-WA1

SCHEDULE B, PART I

Requirements

All of the following Requirements must be met:

- 1. The Proposed Insured must notify the Company in writing of the name of any party not referred to in this Commitment who will obtain an interest in the Land or who will make a loan on the Land. The Company may then make additional Requirements or Exceptions.
- 2. Pay the agreed amounts for the interest in the Land and/or the mortgage to be insured.
- 3. Pay us the premiums, fees and charges for the Policy.
- 4. Documents satisfactory to us creating the interest in the Land and/or the Mortgage to be insured must be signed.
- 5. You must tell us in writing the name of anyone not referred to in this Commitment who will get an interest in the Land or who will make a loan on the Land. We may then make additional requirements or exception.
- You must file a Disclosure of Sales Information forms prescribed by the State Board of Tax
 Commissioners pursuant to I.C. 6-1.1-5.5. The disclosure form must be filed with the county auditor's
 office prior to recording.
- 7. You should contact the local municipality to obtain information regarding unpaid sewer and/or municipal assessments that are not a recorded lien against the land. We are not responsible for collecting at closing such unpaid assessments unless otherwise instructed.
- 8. This commitment is not effective until you provide us with the name of the Proposed Insured(s) and the Policy amount(s). We limit our liability to \$250.00 until you provide us with the Policy Amount(s).
- 9. Vendor's and/or Mortgagor's Affidavits to be executed at the closing.
- 10. NEW CONSTRUCTION: You must advise us if construction has taken place on the Land within the past ninety (90) days, or constructions is being contemplated or will occur on the property additional information will be required before waiving or adding construction related coverages.

This page is only a part of a 2016 ALTA® Commitment for Title Insurance issued by First American Title Insurance Company. This Commitment is not valid without the Notice; the Commitment to Issue Policy; the Commitment Conditions; Schedule A; Schedule B, Part I-Requirements; Schedule B, Part II-Exceptions.

Copyright 2006-2016 American Land Title Association. All rights reserved.

Form 50004718 (8-23-18)	Page 5 of 17	ALTA Commitment for Title Insurance (8-1-16)
		Indiana



Schedule BI (Cont.)

ALTA Commitment for Title Insurance

ISSUED BY

First American Title Insurance Company

File No: NCS-1028112-WA1

Commitment No.: NCS-1028112-WA1

SCHEDULE B, PART I (Continued)

Requirements (Continued)

- 11. Effective July 1, 2006, no document executed in the State of Indiana may be accepted for recording unless the document includes the following affirmative statement: "I affirm, under the penalties of perjury, that I have taken reasonable care to redact each Social Security number in this document, unless required by law (name)." See Indiana Code 36-2-11-15.
- 12. By virtue of I.C. 27-7-3.6, a fee of \$5.00 will be collected from the purchaser of the policy for each policy issued in conjunction with a closing occurring on or after July 1, 2006. The fee should be designated in the Closing Disclosure and/or Settlement Statement as TIEFF (Title Insurance Enforcement Fund Fee) Charge.
- 13. **Note:** Effective July 1, 2013 Senate Enrolled Act 370 (P.L. 80-2013) requires title insurance companies to charge a fee for closing protection letters in real estate transaction in which the title insurance company or its authorized agent acts as the settlement agent. In a residential transaction, the closing protection letters are mandatory and must be issued to each party. Insurance Company's fee for closing protection letters is \$25 for a seller's letter, \$25 for a buyer's or borrower's letter and \$25 for a lender's letter.
- 14. **Note:** Effective July 1, 2009, HEA 1374 (enacting Indiana Code 27-7-3.7) requires Good Funds for real estate transactions. Funds received from any party to the transaction in an amount of \$10,000 or more must be in the forms of an irrevocable wire transfer. Funds received from any party in an amount less than \$10,000 may be in the form irrevocable wire transfer, cashier's check, certified check, check drawn on the escrow account of another closing agent, or check drawn on the trust account of a licensed real estate broker or other forms of Good Funds as referenced in Indiana Code 27-7-3.7. Personal checks may be accepted as provided under Indiana Code 27-7-3.7.
- 15. You must supply the Company with the written approval from the Office of the County Auditor and from appropriate Planning/Zoning Department when the transaction being insured will create a split/change of the current tax parcel legal description. The approval must state if prior to the deed being accepted for recording and for transfer of tax ownership whether or not any other action must be completed to the satisfaction of the governmental entity. The Company reserves the right to make further requirements and/or exceptions based on examination of the same.
- 16. Submit to the Company documentary evidence issued by the appropriate office in its state of domicile that Midwest Farms, LLC is a duly registered legal entity in good standing.
- 17. Submit to the Company the Operating Agreement, including any amendments thereto, of Midwest Farms, LLC, and the Certificate from the appropriate office in its state of domicile evidencing proper filing of the Articles of Organization.

This page is only a part of a 2016 ALTA® Commitment for Title Insurance issued by First American Title Insurance Company. This Commitment is not valid without the Notice; the Commitment to Issue Policy; the Commitment Conditions; Schedule A; Schedule B, Part I-Requirements; Schedule B, Part II-Exceptions.

Copyright 2006-2016 American Land Title Association. All rights reserved.

Form 50004718 (8-23-18)	Page 6 of 17	ALTA Commitment for Title Insurance (8-1-16)
		Indiana

The above must be submitted to the Company for review before closing. The Company reserves the right to make further requirements and/or exceptions based upon examination of same.

- 18. If the Articles of Organization do not appoint a Manager, we require a resolution signed by all members approving the execution of the Limited Liability Company Warranty Deed and appointing an individual to sign the Limited Liability Company Warranty Deed.
- 19. Documents satisfactory to the Company that convey the Title or create the interest to the insured, or both, must be properly authorized, executed, acknowledged, proved by a subscribing witness before a notarial officer pursuant to IC 32-21-2-3(a) effective July 1, 2020, and recorded in the Public Records.
- 20. Prior to closing, the Company must confirm whether the county recording office in which the Land is located has changed its access policies due to the COVID-19 outbreak. If recording has been restricted, specific underwriting approval is required; and, additional requirements or exceptions may be made.

This page is only a part of a 2016 ALTA® Commitment for Title Insurance issued by First American Title Insurance Company. This Commitment is not valid without the Notice; the Commitment to Issue Policy; the Commitment Conditions; Schedule A; Schedule B, Part I-Requirements; Schedule B, Part II-Exceptions.

$\label{lem:copyright 2006-2016} \textbf{ American Land Title Association. All rights reserved.}$

Form 50004718 (8-23-18)	Page 7 of 17	ALTA Commitment for Title Insurance (8-1-16)
()	g	1 =
		Indiana



ALTA Commitment for Title Insurance

ISSUED BY

First American Title Insurance Company

File No: NCS-1028112-WA1

Commitment No.: NCS-1028112-WA1

SCHEDULE B, PART II

Exceptions

THIS COMMITMENT DOES NOT REPUBLISH ANY COVENANT, CONDITION, RESTRICTION, OR LIMITATION CONTAINED IN ANY DOCUMENT REFERRED TO IN THIS COMMITMENT TO THE EXTENT THAT THE SPECIFIC COVENANT, CONDITION, RESTRICTION, OR LIMITATION VIOLATES STATE OR FEDERAL LAW BASED ON RACE, COLOR, RELIGION, SEX, SEXUAL ORIENTATION, GENDER IDENTITY, HANDICAP, FAMILIAL STATUS, OR NATIONAL ORIGIN.

The Policy will not insure against loss or damage resulting from the terms and provisions of any lease or easement identified in Schedule A, and will include the following Exceptions unless cleared to the satisfaction of the Company:

Part One:

- 1. Any defect, lien, encumbrance, adverse claim, or other matter that appears for the first time in the Public Records or is created, attaches, or is disclosed between the Commitment Date and the date on which all of the Schedule B, Part I-Requirements are met.
- Any discrepancies or conflicts in boundary lines, any shortages in area, or any encroachment or overlapping in improvements.
- Any facts, rights, interests or claims which are not shown by the Public Records but which could be ascertained by an accurate survey of the Land or by making inquiry of persons in possession of the Land.
- 4. Easements, liens or encumbrances or claims thereof, which are not shown by the Public Records.
- 5. Any lien or right to a lien for services, labor, material or equipment, unless such lien is shown by the Public Records at Date of Policy and not otherwise excepted from coverage herein.
- 6. Taxes or special assessments which are not shown as existing liens by the Public Records.
- 7. Minerals or mineral rights or any other subsurface substances (including, without limitation, oil, gas and coal), and all rights incident thereto, now or previously leased, granted, excepted or reserved.

This page is only a part of a 2016 ALTA® Commitment for Title Insurance issued by First American Title Insurance Company. This Commitment is not valid without the Notice; the Commitment to Issue Policy; the Commitment Conditions; Schedule A; Schedule B, Part I-Requirements; Schedule B, Part II-Exceptions.

Copyright 2006-2016 American Land Title Association. All rights reserved.

Form 50004718 (8-23-18)	Page 8 of 17	ALTA Commitment for Title Insurance (8-1-16)
		Indiana



ALTA Commitment for Title Insurance

ISSUED BY

First American Title Insurance Company

File No: NCS-1028112-WA1

Commitment No.: NCS-1028112-WA1

SCHEDULE B, PART II (Continued) Exceptions (Continued)

Part Two:

 Real estate taxes assessed for the year 2019 are a lien and are due in two installments payable May 11 and November 10, 2020 :

Assessed in the name of: Midwest Farms LLC

Parcel No.: 003-02-006-004 / State ID #: 09-04-06-400-004.000-003

Taxing Unit and Code: Boone

Land: \$95,700.00 Improvements: \$0.0 Exemptions: \$0.0

First installment of: \$874.72 Paid Second installment of: \$874.72 Paid

a. 2020 Indian Creek (121) Assessment to be paid with Real Estate Taxes: 1st installment in the amount of \$68.00, Paid. 2nd installment in the amount of \$68.00, Paid.

(Affects a portion of Tract 1, Parcel 1)

2. Real estate taxes assessed for the year 2019 are a lien and are due in two installments payable May 11 and November 10, 2020 :

Assessed in the name of: Midwest Farms LLC

Parcel No.: 003-02-006-006 / State ID #: 09-04-06-200-006.000-003

Taxing Unit and Code: Boone

Land: \$66,300.00 Improvements: \$0.0 Exemptions: \$0.0

First installment of: \$605.99 Paid Second installment of: \$605.99 Paid

a. 2020 Indian Creek (121) Assessment to be paid with Real Estate Taxes: 1st installment in the amount of \$50.15, Paid. 2nd installment in the amount of \$50.15, Paid.

This page is only a part of a 2016 ALTA® Commitment for Title Insurance issued by First American Title Insurance Company. This Commitment is not valid without the Notice; the Commitment to Issue Policy; the Commitment Conditions; Schedule A; Schedule B, Part I-Requirements; Schedule B, Part II-Exceptions.

Copyright 2006-2016 American Land Title Association. All rights reserved.

Form 50004718 (8-23-18)	Page 9 of 17	ALTA Commitment for Title Insurance (8-1-16)
		Indiana

(Affects a portion of Tract 1, Parcel 1)

3. Real estate taxes assessed for the year 2019 are a lien and are due in two installments payable May 11 and November 10, 2020 :

Assessed in the name of: Midwest Farms LLC

Parcel No.: 003-02-006-009 / State ID #: 09-04-06-200-009.000-003

Taxing Unit and Code: Boone

Land: \$43,400.00

Improvements: \$27,800.00

Exemptions: \$0.0

First installment of: \$650.78 Paid Second installment of: \$650.78 Paid

a. 2020 Indian Creek (121) Assessment to be paid with Real Estate Taxes: 1st installment in the amount of \$33.15, Paid. 2nd installment in the amount of \$33.15, Paid.

(Affects a portion of Tract 1, Parcel 1)

4. Real estate taxes assessed for the year 2019 are a lien and are due in two installments payable May 11 and November 10, 2020 :

Assessed in the name of: Midwest Farms LLC

Parcel No.: 003-02-006-008 / State ID #: 09-04-06-300-008.000-003

Taxing Unit and Code: Boone

Land: \$30,700.00 Improvements: \$0.0 Exemptions: \$0.0

First installment of: \$280.60 Paid Second installment of: \$280.60 Paid

a. 2020 Indian Creek (121) Assessment to be paid with Real Estate Taxes: 1st installment in the amount of \$50.15, Paid. 2nd installment in the amount of \$50.15, Paid.

(Affects a portion of Tract 1, Parcel 1)

5. Real estate taxes assessed for the year 2019 are a lien and are due in two installments payable May 11 and November 10, 2020 :

Assessed in the name of: Midwest Farms LLC

Parcel No.: 003-02-006-011 / State ID #: 09-04-06-100-007.001-003

Taxing Unit and Code: Boone

Land: \$4,000.00

Improvements: \$58,400.00

Exemptions: \$0.0

First installment of: \$570.34 Paid Second installment of: \$570.34 Paid

a. 2020 Indian Creek (121) Assessment to be paid with Real Estate Taxes: 1st installment in the amount of \$3.81, Paid. 2nd installment in the amount of \$3.81, Paid.

(Affects a portion of Tract 1, Parcel 1)

This page is only a part of a 2016 ALTA® Commitment for Title Insurance issued by First American Title Insurance Company. This Commitment is not valid without the Notice; the Commitment to Issue Policy; the Commitment Conditions; Schedule A; Schedule B, Part I-Requirements; Schedule B, Part II-Exceptions.

$\label{lem:copyright 2006-2016} \textbf{American Land Title Association. All rights reserved.}$

Form 50004718 (8-23-18)	Page 10 of 17	ALTA Commitment for Title Insurance (8-1-16)
		Indiana

6. Real estate taxes assessed for the year 2019 are a lien and are due in two installments payable May 11 and November 10, 2020 :

Assessed in the name of: Midwest Farms LLC

Parcel No.: 003-02-006-012 / State ID #: 09-04-06-100-005.001-003

Taxing Unit and Code: Boone

Land: \$39,400.00 Improvements: \$0.0 Exemptions: \$0.0

First installment of: \$360.12 Paid Second installment of: \$360.12 Paid

a. 2020 Indian Creek (121) Assessment to be paid with Real Estate Taxes: 1st installment in the amount of \$25.30, Paid. 2nd installment in the amount of \$25.30, Paid.

(Affects remainder of Tract 1, Parcel 1)

7. Real estate taxes assessed for the year 2019 are a lien and are due in two installments payable May 11 and November 10, 2020 :

Assessed in the name of: Midwest Farms LLC

Parcel No.: 003-02-017-011 / State ID #: 09-04-17-500-011.000-003

Taxing Unit and Code: Boone

Land: \$81,800.00 Improvements: \$0.0 Exemptions: \$0.0

First installment of: \$747.66 Paid Second installment of: \$747.66 Paid

- a. 2020 Indian Creek (121) Assessment to be paid with Real Estate Taxes: 1st installment in the amount of \$27.88, Paid. 2nd installment in the amount of \$27.88, Paid.
- b. 2020 Conn Blackburn Open (62) Assessment to be paid with Real Estate Taxes: 1st installment in the amount of \$27.88, Paid. 2nd installment in the amount of \$27.88, Paid.
- c. 2020 Hancock-Oswalt (88) Assessment to be paid with Real Estate Taxes: 1st installment in the amount of \$20.67, Paid. 2nd installment in the amount of \$20.67, Paid.

(Affects a portion of Tract 1, Parcel 2)

8. Real estate taxes assessed for the year 2019 are a lien and are due in two installments payable May 11 and November 10, 2020 :

Assessed in the name of: Midwest Farms LLC

Parcel No.: 003-02-008-005 / State ID #: 09-04-08-700-005.000-003

Taxing Unit and Code: Boone

Land: \$474,300.00 Improvements: \$0.0 Exemptions: \$0.0

First installment of: \$4,335.18 Paid Second installment of: \$4,335.18 Paid

This page is only a part of a 2016 ALTA® Commitment for Title Insurance issued by First American Title Insurance Company. This Commitment is not valid without the Notice; the Commitment to Issue Policy; the Commitment Conditions; Schedule A; Schedule B, Part I-Requirements; Schedule B, Part II-Exceptions.

Copyright 2006-2016 American Land Title Association. All rights reserved.

Form 50004718 (8-23-18)	Page 11 of 17	ALTA Commitment for Title Insurance (8-1-16)
		Indiana

- a. 2020 Indian Creek (121) Assessment to be paid with Real Estate Taxes: 1st installment in the amount of \$147.72, Paid. 2nd installment in the amount of \$147.72, Paid.
- b. 2020 Conn Blackburn Open (62) Assessment to be paid with Real Estate Taxes: 1st installment in the amount of \$147.72, Paid. 2nd installment in the amount of \$147.72, Paid.
- c. 2020 Hancock-Oswalt (88) Assessment to be paid with Real Estate Taxes: 1st installment in the amount of \$406.19, Paid. 2nd installment in the amount of \$406.19, Paid.

(Affects remainder of Tract 1, Parcel 2)

9. Real estate taxes assessed for the year 2019 are a lien and are due in two installments payable May 11 and November 10, 2020 :

Assessed in the name of: Midwest Farms LLC

Parcel No.: 003-02-006-005 / State ID #: 09-04-06-100-005.000-003

Taxing Unit and Code: Boone

Land: \$68,000.00 Improvements: \$0.0 Exemptions: \$0.0

First installment of: \$621.53 Paid Second installment of: \$621.53 Paid

a. 2020 Indian Creek (121) Assessment to be paid with Real Estate Taxes: 1st installment in the amount of \$42.70, Paid. 2nd installment in the amount of \$42.70, Paid.

(Affects a portion of Tract 1, Parcel 3)

10. Real estate taxes assessed for the year 2019 are a lien and are due in two installments payable May 11 and November 10, 2020 :

Assessed in the name of: Midwest Farms LLC

Parcel No.: 003-02-006-013 / State ID #: 09-04-06-100-007.002-003

Taxing Unit and Code: Boone

Land: \$50,400.00 Improvements: \$0.0 Exemptions: \$0.0

First installment of: \$460.66 Paid Second installment of: \$460.66 Paid

a. 2020 Indian Creek (121) Assessment to be paid with Real Estate Taxes: 1st installment in the amount of \$35.05, Paid. 2nd installment in the amount of \$35.05, Paid.

(Affects remainder of Tract 1, Parcel 3)

11. Real estate taxes assessed for the year 2019 are a lien and are due in two installments payable May 11 and November 10, 2020 :

Assessed in the name of: Midwest Farms LLC

Parcel No.: 002-08460-00 / State ID #: 91-82-01-000-000.500-003

Taxing Unit and Code: Cass Pioneer

Land: \$117,000.00 Improvements: \$0.0

This page is only a part of a 2016 ALTA® Commitment for Title Insurance issued by First American Title Insurance Company. This Commitment is not valid without the Notice; the Commitment to Issue Policy; the Commitment Conditions; Schedule B, Part I-Requirements; Schedule B, Part II-Exceptions.

Copyright 2006-2016 American Land Title Association. All rights reserved.

Form 50004718 (8-23-18)	Page 12 of 17	ALTA Commitment for Title Insurance (8-1-16)
		Indiana

Exemptions: \$0.0

First installment of: \$827.66 Paid Second installment of: \$827.66 Paid

a. 2020 622-E.F. Fry Assessment to be paid with Real Estate Taxes: 1st installment in the amount of \$35.50, Paid. 2nd installment in the amount of \$35.50, Paid.

b. 2020 736-Indian Creek Assessment to be paid with Real Estate Taxes: 1st installment in the amount of \$81.69, Paid. 2nd installment in the amount of \$81.69, Paid.

(Affects a portion of Tract 2)

12. Real estate taxes assessed for the year 2019 are a lien and are due in two installments payable May 11 and November 10, 2020 :

Assessed in the name of: Midwest Farms LLC

Parcel No.: 002-08470-00 / State ID #: 91-82-01-000-000.600-003

Taxing Unit and Code: Cass Pioneer

Land: \$141,700.00 Improvements: \$0.0 Exemptions: \$0.0

First installment of: \$1,002.38 Paid Second installment of: \$1,002.38 Paid

- a. 2020 622-E.F. Fry Assessment to be paid with Real Estate Taxes: 1st installment in the amount of \$18.00, Paid. 2nd installment in the amount of \$18.00, Paid.
- b. 2020 736-Indian Creek Assessment to be paid with Real Estate Taxes: 1st installment in the amount of \$111.95, Paid. 2nd installment in the amount of \$111.95, Paid.

(Affects remainder of Tract 2)

- 13. Real Estate Taxes for the year(s) 2020, (payable 2021) are a lien but not yet due and payable.
- 14. 75 foot right of entry; setback and use restrictions; possible assessments for maintenance and/or reconstruction, and all rights of others entitled to the continued uninterrupted flow of water through the Indian Creek, a legal drain established in accordance with I.C. 36-9-27-33.

(Affects Tracts 1 and 2)

15. 75 foot right of entry; setback and use restrictions; possible assessments for maintenance and/or reconstruction, and all rights of others entitled to the continued uninterrupted flow of water through the Conn Blackburn Open, a legal drain established in accordance with I.C. 36-9-27-33.

(Affects Tract 1)

16. 75 foot right of entry; setback and use restrictions; possible assessments for maintenance and/or reconstruction, and all rights of others entitled to the continued uninterrupted flow of water through the Hancock-Oswalt, a legal drain established in accordance with I.C. 36-9-27-33.

(Affects Tract 1)

This page is only a part of a 2016 ALTA® Commitment for Title Insurance issued by First American Title Insurance Company. This Commitment is not valid without the Notice; the Commitment to Issue Policy; the Commitment Conditions; Schedule A; Schedule B, Part I-Requirements; Schedule B, Part II-Exceptions.

Copyright 2006-2016 American Land Title Association. All rights reserved.

Form 50004718 (8-23-18)	Page 13 of 17	ALTA Commitment for Title Insurance (8-1-16)
		Indiana

17. 75 foot right of entry; setback and use restrictions; possible assessments for maintenance and/or reconstruction, and all rights of others entitled to the continued uninterrupted flow of water through the E.F. Fry, a legal drain established in accordance with I.C. 36-9-27-33.

(Affects Tract 2)

18. Easement for ingress and egress and right of way to deposit and spread animal waste as contained in Warranty Deed from Michael T. Schuler to Midwest Farms, LLC, recorded January 23, 2007 as Instrument 200700000444.

(Affects Tract 1, Parcel 2)

- 19. Rights of the Public, the State of Indiana and the Municipality in and to that part of the land, if any, taken and used for road purposes, including utility rights of way.
- 20. Rights of way for drainage tiles, ditches, feeders and laterals, if any.
- 21. Existing unrecorded leases, if any, and rights of all parties claiming thereunder.
- 22. The acreage stated in the legal description of the land is for description purposes only. The quantity of the land is not insured.

End of Schedule B JM

This page is only a part of a 2016 ALTA® Commitment for Title Insurance issued by First American Title Insurance Company. This Commitment is not valid without the Notice; the Commitment to Issue Policy; the Commitment Conditions; Schedule A; Schedule B, Part I-Requirements; Schedule B, Part II-Exceptions.

Copyright 2006-2016 American Land Title Association. All rights reserved.

Form 50004718 (8-23-18)	Page 14 of 17	ALTA Commitment for Title Insurance (8-1-16)
		Indiana



ISSUED BY

First American Title Insurance Company

File No: NCS-1028112-WA1

File No.: NCS-1028112-WA1

The Land referred to herein below is situated in the County of Cass, State of Indiana, and is described as follows:

Tract 1:

Parcel 1:

That portion of land situate being the north half of fractional Section number 6 and the north half of the south half of fractional Section number 6 in Township 28 North, Range 1 West of the Second Principal Meridian, in Cass County, Indiana, being more particularly described as follows:

Considering the south line of the Southeast quarter of Section number 31, Township 29 North, Range 1 West, as bearing South 88 degrees 51 '18" East with all other bearings herein contained relative thereto; Commencing at the northeast corner of said Section number 6, South 00 degrees 08'41" West 1.10 feet from a stone found; thence on the east line of said Northeast quarter, South 00 degrees 08'41" West 2000.00 feet to set rebar at the PLACE OF BEGINNING; thence continuing on said east line, South 00 degrees 08'41" West 291.73 feet to a found railroad spike at the southeast comer of the fractional northeast quarter of said Section number 6; thence on the east line of the southeast quarter of said Section number 6, South 00 degrees 08'33" West 1320.03 feet to a set rebar of the southeast corner of the north half of said southeast quarter; thence on the south line of the north half of said southeast quarter, North 87 degrees 19'07" West 4601.87 feet to a set rebar of the southwest corner of the north half of the fractional southwest quarter of said Section number 6; thence on the west line of the fractional southwest quarter of said Section number 6, North 00 degrees 47'53" West 1326.85 feet to a found wood corner post at the northwest corner of said fractional southwest quarter; thence on the west line of the fractional northwest quarter of said Section number 6, North 00 degrees 04' 12" West 2161.14 feet to the South line of the Southwest quarter of said Section number 31; thence on said south quarter Section line, South 88 degrees 53'09" East 2004.74 feet to a found railroad spike at the southwest corner of the southeast quarter of said Section number 31; thence on the south line of the southeast quarter of said Section number 31, South 88 degrees 51'18" East 217.43 feet to a set mag nail; thence South 00 degrees 08'41" West 1680.13 feet to a set rebar; thence South 88 degrees 51 '18" East 737.40 feet to a set rebar; thence South 00 degrees 08'41" West 319.87 feet to a set rebar, thence South 88 degrees 51'18" East 1668.37 to PLACE OF BEGINNING. Containing 271.24 acres.

Parcel 2:

The South 1/2 of Section 8, Township 28 North, Range 1 West, Boone Township, Cass County, Indiana, containing 320 acres more or less.

ALSO

All that part of Section 17, Township 28 North, Range 1 West, lying North of the Middle of Little Indiana Creek, Boone Township, Cass County, Indiana, containing 97 acres, more or less,

EXCEPTING THEREFROM

A fractional part of the South 1/2 of Section 8, Township 28 North, Range 1 West and also all that part of Section 17, Township 28 North, Range 1 West, lying North of the Middle of Little Indian Creek, Boone Township, Cass County, Indiana, more fully described as follows, to-wit:

This page is only a part of a 2016 ALTA® Commitment for Title Insurance issued by First American Title Insurance Company. This Commitment is not valid without the Notice; the Commitment to Issue Policy; the Commitment Conditions; Schedule A; Schedule B, Part I-Requirements; Schedule B, Part II-Exceptions.

Copyright 2006-2016 American Land Title Association. All rights reserved.

Form 50004718 (8-23-18)	Page 15 of 17	ALTA Commitment for Title Insurance (8-1-16)
		Indiana

Commencing at a R.R. Spike found marking the Southeast Corner of Section 8, said spike also marking the Northeast Corner of Section 17 said spike tying in the intersection of County Roads 800 North and 900 West; thence North 62 degrees 31 minutes 38 seconds West 1453.40 feet; thence North 90 degrees 00 minutes 00 seconds West, 501.40 feet to the Place of Beginning; thence North 90 degrees 00 minutes 00 seconds West, 448.60 feet; thence South 00 degrees 00 minutes 00 seconds West, 1457.85 feet to the middle of Little Indian Creek; thence North 89 degrees 44 minutes 52 seconds East, 448.60 feet along said middle of said Creek; thence North 00 degrees 00 minutes 00 seconds East, 1455.88 feet to the Place of Beginning, containing 15.003 acres, more or less (8.098 acres in Section 17 and 6.905 acres in Section 8).

Together with a 30 foot wide easement for ingress and egress, said easement lying 15 feet on each side of the following described centerline:

Commencing at a R.R. Spike found marking the Southeast Corner of Section 8, said spike also marking the Northeast Corner of Section 17, said spike lying in the intersection Of County Roads 800 North and 900 West; thence South 00 degrees 04 minutes 04 seconds East 16.92 feet to the centerline of said Easement, being the Place of Beginning; thence North 62 degrees 31 minutes 38 seconds West, 1457.55 feet along said centerline of said Easement; thence North 90 degrees 00 minutes 00 seconds West, 497.73 feet along said centerline of said Easement the termination of said easement. Which said real estate is described as "TRACT NUMBERED TWO (2)" in the Plat of Land Title Survey prepared by Thomas L. Newport, Registered Land Surveyor, Indiana Registration No. S0123, dated June 4, 1992, a copy of which said Survey is recorded in the Office of the Recorder of Cass County, Indiana on October 29, 1992 in Record Number 131, Page 182.

Also an easement and right of way to deposit and spread animal waste produced by Grantee's hog raising facilities to be constructed upon real property acquired from Grantor's for a term of 20 years upon, over and across the following described real estate located in Cass County, Indiana:

The South 1/2 of Section 8, Township 28 North, Range 1 West, and all that part of Section 17, Township 28 North, Range 1 West, lying North of the Middle of Little Indian Creek, excepting therefrom said real property hereby conveyed.

ALSO EXCEPTING THEREFROM

A fractional part of the South 1/2 of Section 8. Township 28 North, Range 1 West, and also that part of Section 17, Township 28 North, Range 1 West, lying North of the middle of Little Indiana Creek, Boone Township, Cass County, Indiana, more fully described as follows, to-wit:

Beginning at a R.R. Spike found marking the Southeast corner of Section 8, said spike also marking the Northeast Corner of Section, said spike lying in the intersection of County Road 800 North and 900 West; thence South 00 degrees 04 minutes 04 seconds East 777.50 feet along the East line of Section 17 and along said County Road 900 West to the middle of Little Indian Creek; thence South 89 degrees 44 minutes 52 seconds West, 1791.84 feet along said middle of said Creek; thence North 00 degrees 00 minutes 00 seconds East, 1455.88 feet; thence South 90 degrees 00 minutes 00 seconds East 501.40 feet; thence South 52 degrees 31 minutes 38 seconds East, 1453.40 feet to the Place of Beginning, containing 49.778 acres more or less (32.136 acres in Section 17 and 17.642 acres in Section 8).

Together with a 30 foot wide easement for ingress and egress, said easement tying 15 feet on each side of the following described centerline:

Commencing at a R.R. Spike found marking the Southeast Corner of Section 8, said spike also marking the Northeast Corner of Section 17, said spike lying in the intersection of County Roads 800 North and 900 West; thence South 00 degrees 04 minutes 04 seconds East 16.92 feet to the centerline of said Easement, being the Place of Beginning; thence North 62 degrees 31 minutes 38 seconds West, 1457.55 feet along said centerline of said Easement; thence North 90 degrees 00 minutes 00 seconds West, 497.73 feet along said centerline of said Easement the termination of said easement which said real estate is described as "TRACT NUMBERED ONE(1)" in the Plat of Land Title Survey prepared by Thomas L. Newport, Registered Land Surveyor, Indiana Registration No. S0123, dated June 4, 1992, a copy of which said Survey is recorded in the Office of the Recorder Of Cass County, Indiana, on October 29, 1992 in Record Number 131, Page 182.

This page is only a part of a 2016 ALTA® Commitment for Title Insurance issued by First American Title Insurance Company. This Commitment is not valid without the Notice; the Commitment to Issue Policy; the Commitment Conditions; Schedule A; Schedule B, Part I-Requirements; Schedule B, Part II-Exceptions.

Copyright 2006-2016 American Land Title Association. All rights reserved.

Form 50004718 (8-23-18)	Page 16 of 17	ALTA Commitment for Title Insurance (8-1-16)
		Indiana

Also an easement and right of way to deposit and spread animal waste produced by Grantee's hog raising facilities to be constructed upon real property acquired from Grantor's for a term of 20 years upon, over and across the following described real estate located in Cass County, Indiana:

The South 1/2 of Section 8, Township 28 North, Range 1 West, and all that part of Section 17. Township 28 North, Range 1 West, lying North of the middle of Little Indian Creek, excepting therefrom said real property hereby conveyed.

Parcel 3:

That portion of land situate in the fractional North Half of Section 6, Township 28 North, Range 1 West of the Second Principal Meridian, in Cass County, Indiana being described as follows:

Considering the South line of the Southeast Quarter of Section 31, Township 29 North, Range 1 West as bearing South 88 degrees 51' 18" East with all other bearings herein contained relative thereto; Beginning at the Northeast corner of said Section 6, South 00 degrees 08' 41" West 1.10 feet from a stone found; thence on the East line of the Northeast Quarter of said Section 6, South 00 degrees 08' 41" West 2000.00 feet to a set rebar on the South line of a 105.03 acre tract of land described in Instrument #201200000398; thence on said South line, North 88 degrees 51' 18" West 1668.37 feet to a set rebar, thence continuing on said South line, North 00 degrees 08' 41" East 319.87 feet to a set rebar; thence continuing on said South line, North 88 degrees 51' 18" West 737.40 feet to a set rebar on the West line of said Instrument #201200000398; thence on said West line, North 00 degrees 08' 41" East 835.13 feet to a set rebar; thence leaving said West line, South 88 degrees 51' 18" East 530.00 feet to a set rebar; thence North 00 degrees 08' 41" East 845.00 feet to a found mag nail on the North line of the Northeast Quarter of said Section 6; thence on said North line, South 88 degrees 51' 18" East 1875.77 feet to the PLACE OF BEGINNING. Containing 94.75 acres

Tract 2:

The North half of fractional Section number 1 in Township 28 North, Range 2 West of the Second Principal Meridian in White County, Indiana, except the West 41 acres thereof.

This page is only a part of a 2016 ALTA® Commitment for Title Insurance issued by First American Title Insurance Company. This Commitment is not valid without the Notice; the Commitment to Issue Policy; the Commitment Conditions; Schedule A; Schedule B, Part I-Requirements; Schedule B, Part II-Exceptions.

Copyright 2006-2016 American Land Title Association. All rights reserved.

Form 50004718 (8-23-18)	Page 17 of 17	ALTA Commitment for Title Insurance (8-1-16)
		Indiana

FSA INFORMATION CRP MAPS

INDIANA

CASS

USDA United States Department of Agriculture Farm Service Agency

FARM: 7163 Prepared: 9/1/20

20 1:50 PM

Crop Year: 2020

Form: FSA-156EZ

See Page 4 for non-discriminatory Statements.

Abbreviated 156 Farm Record

Operator Name

Farms Associated with Operator:

CRP Contract Number(s)

10075B, 11091B, 11188

Recon ID

18-017-2016-113

Transferred From

: None

ARCPLC G/I/F Eligibility

Eligible

		~~~
Farm	man of	Date
carm	Land	Date

Farmland	Cropland	DCP Cropland	WBP	WRP	CRP	GRP	Sugarcane	Farm Status	Number Of Tracts
949.58	894.36	894.36	0.00	0.00	54.50	0.00	0.00	Active	4
State Conservation	Other Conservation	Effective DCP Cropland	Double	Cropped	MPL	Acre Election	EWP	DCP Ag.Rel. Activity	Broken From Native Sod
0.00	0.00	839.86	(	0.00	0.00		0.00	0.00	0.00

#### **Crop Election Choice**

ARC Individual	ARC County	Price Loss Coverage
None	None	CORN, SOYBN

#### **DCP Crop Data**

Crop Name	Base Acres	CCC-505 CRP Reduction Acres	PLC Yield	HIP
Corn	638.73	0.00	158	
Soybeans	183.47	0.00	48	

TOTAL 822.20 0.00

#### NOTES

Tract Number : 18718

Description : 850N AND 1000W FSA Physical Location : INDIANA/CASS ANSI Physical Location : INDIANA/CASS

BIA Unit Range Number :

HEL Status : NHEL: No agricultural commodity planted on undetermined fields

Wetland Status : Wetland determinations not complete

WL Violations : None

Owners : MIDWEST FARMS LLC
Other Producers : MICHAEL T SCHULER

Recon ID : None

#### **Tract Land Data**

Farm Land	Cropland	DCP Cropland	WBP	WRP	CRP	GRP	Sugarcane
356.94	350.39	350.39	0.00	0.00	46,90	0.00	0.00
State Conservation	Other Conservation	Effective DCP Cropland	Double Cropped	MPL	EWP	DCP Ag. Rei Activity	Broken From Native Sod
0.00	0.00	303.49	0.00	0.00	0.00	0,00	0.00

INDIANA

Form: FSA-156EZ

CASS

United States Department of Agriculture
Farm Service Agency

FARM: 7163

Prepared: 9/1/20 1:50 PM

Crop Year: 2020

Abbreviated 156 Farm Record

DCP Crop Data

Tract 18718 Continued ...

Crop Name	Base Acres	CCC-505 CRP Reduction Acres	PLC Yield
Corn	223.19	0.00	158
Soybeans	74.43	0.00	48

TOTAL 297.62 0.00

NOTES

Tract Number : 20890

Description : 1000N AND 1000W FSA Physical Location : INDIANA/CASS ANSI Physical Location : INDIANA/CASS

BIA Unit Range Number :

HEL Status : NHEL: No agricultural commodity planted on undetermined fields

Wetland Status : Wetland determinations not complete

WL Violations : None

Owners : MIDWEST FARMS LLC

Other Producers : None
Recon ID : None

**Tract Land Data** 

Farm Land	Cropland	DCP Cropland	WBP	WRP	CRP	GRP	Sugarcane
91.80	91.80	91.80	0.00	0.00	0.00	0.00	0.00
State Conservation	Other Conservation	Effective DCP Cropland	Double Cropped	MPL	MPL EWP DCP Ag. F Activity		Broken From Native Sod
0.00	0.00	91.80	0.00	0.00	0.00	0.00	0.00

DCP Crop Data

Crop Name	Base Acres	CCC-505 CRP Reduction Acres	PLC Yield	
Corn	88.60	0.00	158	

TOTAL 88.60 0.00

NOTES

Tract Number : 21551

Description : 1000N AND 1000W FSA Physical Location : INDIANA/CASS ANSI Physical Location : INDIANA/CASS

BIA Unit Range Number :

HEL Status : HEL determinations not completed for all fields on the tract

Wetland Status : Wetland determinations not complete

WL Violations : None

Owners : MIDWEST FARMS LLC

INDIANA

Form: FSA-156EZ

CASS

United States Department of Agriculture
Farm Service Agency

FARM: 7163

Prepared: 9/1/20 1:50 PM

Crop Year: 2020

Abbreviated 156 Farm Record

Tract 21551 Continued ...

Other Producers : MICHAEL T SCHULER

Recon ID : 18-017-2019-66

Tract Land Data

Farm Land	Cropland	DCP Cropland	WBP	WRP	CRP	GRP	Sugarcane
270.88	223.41	223.41	0.00	0.00	3.70	0.00	0.00
State Conservation	Other Conservation	Effective DCP Cropland	Double Cropped	MPL	MPL EWP DCP Ag. Re Activity		Broken From Native Sod
0.00	0.00	219.71	0.00	0.00	0.00	0.00	0.00

**DCP Crop Data** 

Crop Name	Base Acres	CCC-505 CRP Reduction Acres	PLC Yield	
Com	161.58	0.00	158	
Soybeans	53.89	0.00	48	

TOTAL 215.47 0.00

#### NOTES

Tract Number : 21552

Description : 1000S AND 1100W (WHITE CO)

FSA Physical Location : INDIANA/WHITE
ANSI Physical Location : INDIANA/WHITE

BIA Unit Range Number :

HEL Status : HEL determinations not completed for all fields on the tract

Wetland Status : Wetland determinations not complete

WL Violations : None

Owners : MIDWEST FARMS LLC
Other Producers : MICHAEL T SCHULER

Recon ID : 18-017-2019-66

**Tract Land Data** 

Farm Land	Cropland	DCP Cropland	WBP	WRP	CRP	GRP	Sugarcane
229.96	228.76	228.76	0.00	0,00	3.90	0.00	0,00
State Conservation	Other Conservation	Effective DCP Cropland	Double Cropped	MPL	EWP	DCP Ag. Rel Activity	Broken From Native Sod
0.00	0.00	224.86	0.00	0,00	0.00	0.00	0.00

**DCP Crop Data** 

Crop Name	Base Acres	CCC-505 CRP Reduction Acres	PLC Yield
Corn	165.36	0.00	158
Soybeans	55.15	0.00	48

TOTAL 220.51 0.00

NOTES

INDIANA

CASS

Form: FSA-156EZ



United States Department of Agriculture

Farm Service Agency

FARM: 7163

Prepared: 9/1/20

1:50 PM

Crop Year: 2020


#### Abbreviated 156 Farm Record

In accordance with Federal civil rights law and U.S. Department of Agriculture (USDA) civil rights regulations and policies, the USDA, its Agencies, offices, and employees, and institutions participating in or administering USDA programs are prohibed from discriminating based on race, color, national origin, religion, sex, gander identity (including gender expression), sexual orientation, disability, age, mantal status, family/parental status, income derived from a public assistance program, postical beliefs, or reprisal or relatiation for prior civil rights activity, in any program or activity conducted or funded by USDA (not all bases apply to all programs). Remedies and complaint filing deadlines vary by program or incident.

Persons with disabilities who require atternstive means of communication for program information (e.g., Braille, large print, audiotape, American Sign Language, etc.) should contact the responsible Agency or USDA's TARGET Center at (202) 720-2600 (voice and TTY) or contact USDA through the Federal Relay Service at (800) 877-8339, Additionally, program information may be made available in languages other than English.

To the a program discrimination complete the USDA Program Discrimination Complete Form, AD-2027, found online at this player was runding gov/complete. The letter all of the information requested in the form. To request a copy of the complete form, call (866) 632-9992. Submit your completed form or letter to USDA by: (1) mail: U.S. Opportunity or Office of the Assistant Secretary for Ckell Rights 1400 Independence Avenue, SW Washington, D.C. 20250-9410; (2) fax; (202) 690-7442; or (3) e-mail: converse information under the Assistant Secretary for Ckell Rights 1400 Independence Avenue, SW Washington, D.C. 20250-9410; (2) fax; (202) 690-7442; or (3) e-mail: converse information under the Assistant Secretary for Ckell Rights 1400 Independence Avenue, SW Washington, D.C. 20250-9410; (2) fax; (202) 690-7442; or (3) e-mail: converse information under the Assistant Secretary for Ckell Rights 1400 Independence Avenue, SW Washington, D.C. 20250-9410; (2) fax; (202) 690-7442; or (3) e-mail: converse information under the Assistant Secretary for Ckell Rights 1400 Independence Avenue, SW Washington, D.C. 20250-9410; (2) fax; (202) 690-7442; or (3) e-mail: converse information under the Assistant Secretary for Ckell Rights 1400 Independence Avenue, SW Washington, D.C. 20250-9410; (2) fax; (202) 690-7442; or (3) e-mail: converse information under the Assistant Secretary for Ckell Rights 1400 Independence Avenue, SW Washington, D.C. 20250-9410; (2) fax; (202) 690-7442; or (3) e-mail: converse information under the Assistant Secretary for Ckell Rights 1400 Independence Avenue, SW Washington, D.C. 20250-9410; (2) fax; (202) 690-7442; or (3) e-mail: converse information under the Assistant Secretary for Ckell Rights 1400 Independence Avenue, SW Washington, D.C. 20250-9410; (2) fax; (202) 690-7442; or (3) e-mail: converse information under the Assistant Secretary for Ckell Rights 1400 Independence Avenue, SW Washington, D.C. 20250-9410; (2) fax; (2) f

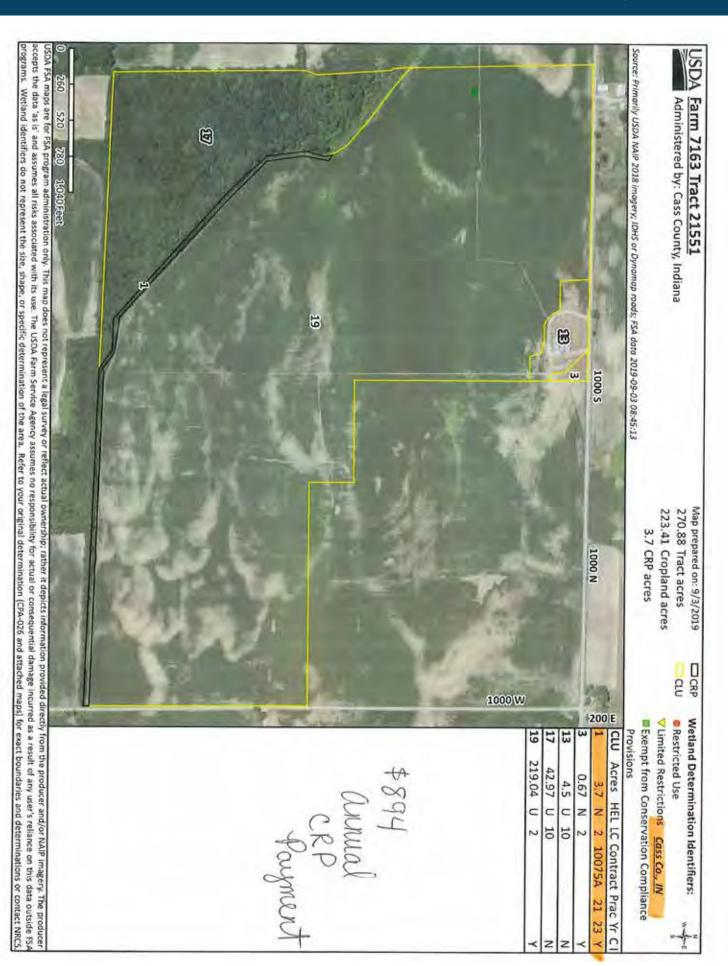
## FSA AERIAL & CRP MAP - TRACTS 1 & 2



## FSA AERIAL & CRP MAP - TRACT 5



## FSA AERIAL & CRP MAP - TRACTS 3, 4 & 6



## **FSA AERIAL - TRACT 3**





# ASSESSOR INFORMATION

## **ASSESSOR INFORMATION - TRACTS 1 & 2**

Public Utilities ERA Electricity [1] Streets or Roads 71.F Paved [1] Neighborhood Life Cycle Stage Static Printed Tuesday, Sypember 61, 2000 Review Group 2014 .	Topography Flood Hazard	-		Subdivision	Zoning	0008  Location Address (1) 900 W  ROYAL CENTER IN 45978	Neighborhood 9030001-003 Baone Township Section/Plat	District 003 (Local 003) BOONE TOWNSHIP School Corp 0775 PIONEER REGIONAL	Township BOONE TOWNSHIP	Year: 2021 Location Information County Cass	Property Class 100 Vacant Land	Routing Number 04-08-000-003	D9-D4-U8-700-D09,040-009 Local Parcel Number 003-02-008-005 Tax ID:	003
Data Source N/A	81A;;;;;;;;;H29 82 A H2O	> >		1.30 1.30 1.30 1.30 1.30	Land Pricing Soil Type Method ID	\$389,200 30 \$389,200 \$0	<del></del>	\$389,200 \$0 \$0 \$389,200 \$0 \$0	1.0000	202: WIP 07/01/2020 Indiana Cost Mod		S 1/2 8 28 1W 285.453A		Midwest Farms, LLC  Midwest Farms, LLC
		0 6			8	Total Total Res (1) Total Res (2) Total Non Res (2) Total Non Res (3)	Imp Res (1) Imp Non Res (2) Imp Non Res (3)	Land \$399,200 Land Res (1) \$0 Land Non-Res (2) \$389,200 Land Non-Res (3) \$389,200 Solution Non-Res (3) \$50 Improvement \$1	Equalization Factor Notice Required	Assessment Year Reason For Change As Of Date Valuation Method			Cccat	c ecapitit
Collector 08/02/2018	0.9000 0.50 0.9000 0.50	1.23		145	Size Factor	\$389,200 \$0 \$389,200 \$0	Imp Res (1) \$0 Imp Non Res (2) \$0 Imp Non Res (3) \$0 \$50	\$389,200 \$0 \$1389,200 \$0		2020 e Trending p4/05/2020 indiana Cost Mod	rk in Progress valu	-		900 W/
XX	\$1,280 \$640	<b>6</b>	\$1,260 \$1,306 \$1,260 \$1,421	\$1,280 \$1,280	Adj. Rate Rate	\$389,200 \$474,300 \$506,400 \$616,900 \$016,900 \$616,900 \$616,900 \$616,900 \$616,900 \$616,900 \$616,900 \$616,900 \$616,900 \$616,900 \$616,900 \$616,900 \$616,900 \$616,900 \$616,900 \$616,900 \$616,900 \$616,900 \$616,900 \$616,900 \$616,900 \$616,900 \$616,900 \$616,900 \$616,900 \$616,900 \$616,900 \$616,900 \$616,900 \$616,900 \$616,900 \$616,900 \$616,900 \$616,900 \$616,900 \$616,900 \$616,900 \$616,900 \$616,900 \$616,900 \$616,900 \$616,900 \$616,900 \$616,900 \$616,900 \$616,900 \$616,900 \$616,900 \$616,900 \$616,900 \$616,900 \$616,900 \$616,900 \$616,900 \$616,900 \$616,900 \$616,900 \$616,900 \$616,900 \$616,900 \$616,900 \$616,900 \$616,900 \$616,900 \$616,900 \$616,900 \$616,900 \$616,900 \$616,900 \$616,900 \$616,900 \$616,900 \$616,900 \$616,900 \$616,900 \$616,900 \$616,900 \$616,900 \$616,900 \$616,900 \$616,900 \$616,900 \$616,900 \$616,900 \$616,900 \$616,900 \$616,900 \$616,900 \$616,900 \$616,900 \$616,900 \$616,900 \$616,900 \$616,900 \$616,900 \$616,900 \$616,900 \$616,900 \$616,900 \$616,900 \$616,900 \$616,900 \$616,900 \$616,900 \$616,900 \$616,900 \$616,900 \$616,900 \$616,900 \$616,900 \$616,900 \$616,900 \$616,900 \$616,900 \$616,900 \$616,900 \$616,900 \$616,900 \$616,900 \$616,900 \$616,900 \$616,900 \$616,900 \$616,900 \$616,900 \$616,900 \$616,900 \$616,900 \$616,900 \$616,900 \$616,900 \$616,900 \$616,900 \$616,900 \$616,900 \$616,900 \$616,900 \$616,900 \$616,900 \$616,900 \$616,900 \$616,900 \$616,900 \$616,900 \$616,900 \$616,900 \$616,900 \$616,900 \$616,900 \$616,900 \$616,900 \$616,900 \$616,900 \$616,900 \$616,900 \$616,900 \$616,900 \$616,900 \$616,900 \$616,900 \$616,900 \$616,900 \$616,900 \$616,900 \$616,900 \$616,900 \$616,900 \$616,900 \$616,900 \$616,900 \$616,900 \$616,900 \$616,900 \$616,900 \$616,900 \$616,900 \$616,900 \$616,900 \$616,900 \$616,900 \$616,900 \$616,900 \$616,900 \$616,900 \$616,900 \$616,900 \$616,900 \$616,900 \$616,900 \$616,900 \$616,900 \$616,900 \$616,900 \$616,900 \$616,900 \$616,900 \$616,900 \$616,900 \$616,900 \$616,900 \$616,900 \$616,900 \$616,900 \$616,900 \$616,900 \$616,900 \$616,900 \$616,900 \$616,900 \$616,900 \$616,900 \$616,900 \$616,900 \$616,900 \$616,900 \$616,900 \$616,900 \$616,900 \$616,900 \$616,900 \$616,900 \$616,900 \$616,900 \$61	866	\$474,300 \$474,300 30	<u>О</u>	Trending Trending (04/18/2019)	Agricultural  Agricultural		01/23/2007 Midwest Falms, LLC 01/23/2007 SCHOLES, MICHAEL 03/17/1999 WILLIAMSON FARMS 03/01/1900 COMMONWER(III)	100, Vacant Land  100, Vacant Land
Appraiser 01/01/1900	\$14.942 \$576	d (1)			Ext Infl. %	\$506,400 30 \$506,400 \$0 \$0	888	9 0 5050390000		Z018 (1) (2) (2) (3) (4) (4) (4) (4) (4) (4) (4) (4) (4) (4	Agricultural		<b>1</b>	100, Vacant Land
0.08 1/10	-100% 0% 1,000	\$293,102	0% 1.0000 \$38,330 6 0% 1.0000 \$38,330	!	Res Market Elig % Factor	\$582,400 \$582,400 \$582,400	eta en sistemana e e e e e e e e e e e e e e e e e e	1122,221	<u> </u>	Toping Indiana Cost Mod India			WR \$1,285,008   1,007,000   1,007,000   1,007,000   1,007,000   1,007,000   1,007,000   1,007,000   1,007,000   1,007,000   1,007,000   1,007,000   1,007,000   1,007,000   1,007,000   1,007,000   1,007,000   1,007,000   1,007,000   1,007,000   1,007,000   1,007,000   1,007,000   1,007,000   1,007,000   1,007,000   1,007,000   1,007,000   1,007,000   1,007,000   1,007,000   1,007,000   1,007,000   1,007,000   1,007,000   1,007,000   1,007,000   1,007,000   1,007,000   1,007,000   1,007,000   1,007,000   1,007,000   1,007,000   1,007,000   1,007,000   1,007,000   1,007,000   1,007,000   1,007,000   1,007,000   1,007,000   1,007,000   1,007,000   1,007,000   1,007,000   1,007,000   1,007,000   1,007,000   1,007,000   1,007,000   1,007,000   1,007,000   1,007,000   1,007,000   1,007,000   1,007,000   1,007,000   1,007,000   1,007,000   1,007,000   1,007,000   1,007,000   1,007,000   1,007,000   1,007,000   1,007,000   1,007,000   1,007,000   1,007,000   1,007,000   1,007,000   1,007,000   1,007,000   1,007,000   1,007,000   1,007,000   1,007,000   1,007,000   1,007,000   1,007,000   1,007,000   1,007,000   1,007,000   1,007,000   1,007,000   1,007,000   1,007,000   1,007,000   1,007,000   1,007,000   1,007,000   1,007,000   1,007,000   1,007,000   1,007,000   1,007,000   1,007,000   1,007,000   1,007,000   1,007,000   1,007,000   1,007,000   1,007,000   1,007,000   1,007,000   1,007,000   1,007,000   1,007,000   1,007,000   1,007,000   1,007,000   1,007,000   1,007,000   1,007,000   1,007,000   1,007,000   1,007,000   1,007,000   1,007,000   1,007,000   1,007,000   1,007,000   1,007,000   1,007,000   1,007,000   1,007,000   1,007,000   1,007,000   1,007,000   1,007,000   1,007,000   1,007,000   1,007,000   1,007,000   1,007,000   1,007,000   1,007,000   1,007,000   1,007,000   1,007,000   1,007,000   1,007,000   1,007,000   1,007,000   1,007,000   1,007,000   1,007,000   1,007,000   1,007,000   1,007,000   1,007,000   1,007,000   1,007,000   1,007,000   1,007,000   1,007,000   1,007,000   1,007,000   1,007,000   1,	cant Land assirie ביי ביי ביי ביי ביי ביי ביי ביי ביי בי
表 Q Q 호 호 (4) (국 (1))	\$00 \$00					<del></del>	\$0000000000000000000000000000000000000	\$816,900 \$0 \$0 \$0 \$0		2016 Tranding D1/01/2016 Indiana Cost Mod		:		<del></del>
Fam (Classified Value \$389,200) Homesifie(s) Value 30 9 1792 Value 30 Supp. Page Land Value 340 CAP 3 Value \$389,200 CAP 3 Value \$389,200 Total Value \$389,200	Aug Harmland ValuerAcce 19389,170 Value of Farmland 9389,170 Classified Total 50	Measured Acroage 29545		82 Public Boads NV 0.90 83 UT Towers NV 0.00	Paroel Noreage 295.45 61 Legal Drain NV 23.35	Land Computations 319.71 Calculated Acreage 319.71 Adval Fontage 6							ากมุขอ (978); EDITEO LAID	Boone Township f 1/2  NONE 17203007 (NINE: MINERAL - GAS WELLS

# **ASSESSOR INFORMATION - TRACTS 1 & 2**

Paved  Neighborhood Life Cycle Stage Static  Princed Treaday, September 91, 2020 Review Group 2014	Public Utilities ERA Electricity [1] Streets or Roads Tife	Characterisis Topography Flood Hazard	Market Model 9030001 - Res	<u>.§</u>	Subdivision	Zoning	Location Address (1) 1050 W ROYAL CENTER, IN 46978	Section/Plat 0017	Neighborhood 9030001-003 Boone Township	BOONE TOWNSHIP  School Corp 0775  PIONEER REGIONAL	Township BOONE TOWNSHIP	Year: 2021  Location Information  County  Cass	Property Class 100 Vacant Land	Routing Number 04-17-000-005	09-04-17-500-011.000-003 Local Parcel Number 003-02-017-011 Tax ID:	09-04-17-500-011.000-003
Data Source N/A		72 A Rn		4 A N2 0 0.  A A OSS 0 2.  A A Rn 0 26.		Land Pricing Soil Act Type Method ID Front	\$67,100   Total Non Res (2)   \$67,100 \$0   Total Non Res (3)   \$0 		SO Imp Res (1) SO Imp Res (2) SO Imp No. Res (2)	- Long	1.0000 Equalization Factor Notice Required	2021 A VVIP R 07/01/2020 A Indiana Cost Mod V	Valuation Records (World	PT N 1/2 17 28 1W 55.765A	Legal	Midwest Farms, LLC
Collector 08/07/2018 KM		0.50 \$1,280 \$640 0.50 \$1,280 \$640	0.50 \$1,280	0.6890 0.68 \$1.500 \$870 21,370 0.51 \$1.500 \$653 26,9430 1.23 \$1.500 \$1,574	100	Size Factor Rate Adj.	\$67,400) \$18,1800 \$0 \$18,577,500 datd.Depth. RAS,720, Ct.720 Base U	\$81,800	7 4 5 6 0 C	\$81,800 \$00 \$87,800	1	2028 日本語 (日本語 ) 19 日本語 (日本語	k in Propless values are not cealified v		01/23/2007 Michaes Fairs, ILC V-1 01/23/2007 SCHULER, MICHAEL VV-1 03/17/1999 WILLIAMSON FARMS V-1 03/10/1/1900 COMMONWEXTH U	1050 W
Appraiser 01/01/1900		40% 9% 10000 40% 0% 1,000	€	\$1,260         \$870         \$690         0%         1,0000         \$600           \$1,250         \$653         \$1,395         10%         10%         1,0000         \$1,400           \$1,250         \$1,574         \$42,408         0%         0%         1,0000         \$42,410	\$1,250 \$986 \$4,029 0% 0% 1,000 \$4,030 \$1,250 \$1,308 \$177188 0% 0% 1,000 \$17,150	Ext. Infl. % Elig % Factor Value	10 × 0)	88	0.00	\$110,0		2013 2016 Trending Trending Trending 01/01/2016 01/01/2019 01/01/2017 01/01/2016 Indiana Cost Mod - Indiana Cost Mod Indiana Cost Mod	Agricultural		01/23/2007 M5-West Farms, LLC V-L W/R / \$1,285,008   01/23/2007 SCHULERY, WICHIEL V-V W/R / \$1,260,0000   03/17/1999 WILLIAMSON FARMS V-V W/R / \$0 01/01/1900 COOMAGNIVER LTH (1 V V W/R )	100, Vacant Land
Supp. Page Land Value  CAP 1 Value  CAP 2 Value  CAP 3 Value  CAP 3 Value  Total Value  \$67,000	Farm./ Clässifed Value. \$67. Homesite(s) Value 91/92 Value					•		\$0 Land Compulations			l s	<u>ሊ ቆ 6</u> 8				Boone Township / 1/2

	Parcel Number 09-04-06-400-004,000-003 Local Parcel Number 003-02-006-004 Tax ID: 04-08-000-006
2021 Assessment Year 2020  WP Reason For Change Trending 07/01/2020 As Of Date 04/08/2020 04/18/2019  Indiana Cost Mod Valuation Method Indiana Cost Mod Indiana Cost (2) \$78,500 \$95,700 \$0 \$0 \$0 \$0 \$0 \$0 \$0 \$0 \$0 \$0 \$0 \$0 \$	
Wild   Reason For Change   Trending   O7/01/2020   As Of Date   D4/08/2020   D4/18/2019   D4/1	
Indiana Cost Mod   Valuation Method   Indiana Cost Mod   Indiana Cos	formation
Notice Required	
\$78,500   Land   \$78,500   \$95,700   \$94,300   \$78,500   \$78,500   \$95,700   \$94,300   \$78,500   \$95,700   \$94,300   \$78,500   \$95,700   \$94,300   \$95,700   \$94,300   \$95,700   \$94,300   \$95,700   \$94,300   \$95,700   \$95,700   \$95,700   \$95,700   \$95,700   \$95,700   \$95,700   \$95,700   \$95,700   \$95,700   \$95,700   \$95,700   \$95,700   \$95,700   \$95,700   \$95,700   \$95,700   \$95,700   \$95,700   \$95,700   \$95,700   \$95,700   \$95,700   \$95,700   \$95,700   \$95,700   \$95,700   \$95,700   \$95,700   \$95,700   \$95,700   \$95,700   \$95,700   \$95,700   \$95,700   \$95,700   \$95,700   \$95,700   \$95,700   \$95,700   \$95,700   \$95,700   \$95,700   \$95,700   \$95,700   \$95,700   \$95,700   \$95,700   \$95,700   \$95,700   \$95,700   \$95,700   \$95,700   \$95,700   \$95,700   \$95,700   \$95,700   \$95,700   \$95,700   \$95,700   \$95,700   \$95,700   \$95,700   \$95,700   \$95,700   \$95,700   \$95,700   \$95,700   \$95,700   \$95,700   \$95,700   \$95,700   \$95,700   \$95,700   \$95,700   \$95,700   \$95,700   \$95,700   \$95,700   \$95,700   \$95,700   \$95,700   \$95,700   \$95,700   \$95,700   \$95,700   \$95,700   \$95,700   \$95,700   \$95,700   \$95,700   \$95,700   \$95,700   \$95,700   \$95,700   \$95,700   \$95,700   \$95,700   \$95,700   \$95,700   \$95,700   \$95,700   \$95,700   \$95,700   \$95,700   \$95,700   \$95,700   \$95,700   \$95,700   \$95,700   \$95,700   \$95,700   \$95,700   \$95,700   \$95,700   \$95,700   \$95,700   \$95,700   \$95,700   \$95,700   \$95,700   \$95,700   \$95,700   \$95,700   \$95,700   \$95,700   \$95,700   \$95,700   \$95,700   \$95,700   \$95,700   \$95,700   \$95,700   \$95,700   \$95,700   \$95,700   \$95,700   \$95,700   \$95,700   \$95,700   \$95,700   \$95,700   \$95,700   \$95,700   \$95,700   \$95,700   \$95,700   \$95,700   \$95,700   \$95,700   \$95,700   \$95,700   \$95,700   \$95,700   \$95,700   \$95,700   \$95,700   \$95,700   \$95,700   \$95,700   \$95,700   \$95,700   \$95,700   \$95,700   \$95,700   \$95,700   \$95,700   \$95,700   \$95,700   \$95,700   \$95,700   \$95,700   \$95,700   \$95,700   \$95,700   \$95,700   \$95,700   \$95,700   \$95,700   \$95,700   \$95,700   \$95,700   \$95,700   \$95,700	BOONE TOWNSHIP
S78,500   Land Non Rés (2)   S78,500   S95,700   S94,300   S95	BOONE TOWNSHIP
So Improvement So So So So So Imp Res (1) So	School Corp 0775 PIONEER REGIONAL
\$78,500   Total Res (3)   \$78,500   \$95,700   \$94,300   \$78,500   \$78,500   \$78,500   \$95,700   \$94,300   \$78,500   \$78,500   \$78,500   \$594,300   \$78,500   \$78,500   \$594,300   \$78,500   \$78,500   \$594,300   \$78,500   \$78,500   \$594,300   \$78,500   \$78,500   \$78,500   \$78,500   \$78,500   \$78,500   \$78,500   \$78,500   \$78,500   \$78,500   \$78,500   \$78,500   \$78,500   \$78,500   \$78,500   \$78,500   \$78,500   \$78,500   \$78,500   \$78,500   \$78,500   \$78,500   \$78,500   \$78,500   \$78,500   \$78,500   \$78,500   \$78,500   \$78,500   \$78,500   \$78,500   \$78,500   \$78,500   \$78,500   \$78,500   \$78,500   \$78,500   \$78,500   \$78,500   \$78,500   \$78,500   \$78,500   \$78,500   \$78,500   \$78,500   \$78,500   \$78,500   \$78,500   \$78,500   \$78,500   \$78,500   \$78,500   \$78,500   \$78,500   \$78,500   \$78,500   \$78,500   \$78,500   \$78,500   \$78,500   \$78,500   \$78,500   \$78,500   \$78,500   \$78,500   \$78,500   \$78,500   \$78,500   \$78,500   \$78,500   \$78,500   \$78,500   \$78,500   \$78,500   \$78,500   \$78,500   \$78,500   \$78,500   \$78,500   \$78,500   \$78,500   \$78,500   \$78,500   \$78,500   \$78,500   \$78,500   \$78,500   \$78,500   \$78,500   \$78,500   \$78,500   \$78,500   \$78,500   \$78,500   \$78,500   \$78,500   \$78,500   \$78,500   \$78,500   \$78,500   \$78,500   \$78,500   \$78,500   \$78,500   \$78,500   \$78,500   \$78,500   \$78,500   \$78,500   \$78,500   \$78,500   \$78,500   \$78,500   \$78,500   \$78,500   \$78,500   \$78,500   \$78,500   \$78,500   \$78,500   \$78,500   \$78,500   \$78,500   \$78,500   \$78,500   \$78,500   \$78,500   \$78,500   \$78,500   \$78,500   \$78,500   \$78,500   \$78,500   \$78,500   \$78,500   \$78,500   \$78,500   \$78,500   \$78,500   \$78,500   \$78,500   \$78,500   \$78,500   \$78,500   \$78,500   \$78,500   \$78,500   \$78,500   \$78,500   \$78,500   \$78,500   \$78,500   \$78,500   \$78,500   \$78,500   \$78,500   \$78,500   \$78,500   \$78,500   \$78,500   \$78,500   \$78,500   \$78,500   \$78,500   \$78,500   \$78,500   \$78,500   \$78,500   \$78,500   \$78,500   \$78,500   \$78,500   \$78,500   \$78,500   \$78,500   \$78,500   \$78,500   \$78,500   \$78,500   \$78,500   \$78,50	Neighborhood 9030001-003 Boone Township
Land Pricing Soil   Act   Size Factor   Rate   Value	Section/Plat 0006
Land Pricing Soil Act Size Factor Rate Adj. Ext. Type Method ID Front. Size Factor Rate Rate Value 4 A ChC 0 3.4690 0.50 \$1.280 \$54.0 \$2.220 4 A Ma 0 48.9340 0.94 \$1.280 \$1.203 \$58.868 4 A Mz 0 21.3110 0.68 \$1.280 \$87.0 \$18.541 4 A ObA 0 6.3160 0.51 \$1.280 \$863 \$4.124 81 A H2O 0 4.5153 0.50 \$1.280 \$640 \$2.890 82 A H2O 0 0.4539 0.50 \$1.280 \$640 \$2.890 ERA  TIF  TIF  Stage	1000 W LOGANSPORT, IN 46947
4 A ChC 0 3.4690 0.50 \$1,280 \$640 \$2,220 4 A Ma 0 48,9340 0.94 \$1,280 \$1,280 \$58,868 4 A Maz 0 21,3110 0.66 \$1,280 \$870 \$18,541 4 A ObA 0 6.3160 0.51 \$1,280 \$853 \$4,124 81 A H2O 0 4.5153 0.50 \$1,280 \$640 \$2,890 82 A H2O 0 0.4539 0.50 \$1,280 \$640 \$2,890 84 H2O 0 0.4539 0.50 \$1,280 \$640 \$2,890 85 TIF 86 TIF 87 A H2O 0 0.4539 0.50 \$1,280 \$1,280 \$1,280 \$1,280 \$1,280 \$1,280 \$1,280 \$1,280 \$1,280 \$1,280 \$1,280 \$1,280 \$1,280 \$1,280 \$1,280 \$1,280 \$1,280 \$1,280 \$1,280 \$1,280 \$1,280 \$1,280 \$1,280 \$1,280 \$1,280 \$1,280 \$1,280 \$1,280 \$1,280 \$1,280 \$1,280 \$1,280 \$1,280 \$1,280 \$1,280 \$1,280 \$1,280 \$1,280 \$1,280 \$1,280 \$1,280 \$1,280 \$1,280 \$1,280 \$1,280 \$1,280 \$1,280 \$1,280 \$1,280 \$1,280 \$1,280 \$1,280 \$1,280 \$1,280 \$1,280 \$1,280 \$1,280 \$1,280 \$1,280 \$1,280 \$1,280 \$1,280 \$1,280 \$1,280 \$1,280 \$1,280 \$1,280 \$1,280 \$1,280 \$1,280 \$1,280 \$1,280 \$1,280 \$1,280 \$1,280 \$1,280 \$1,280 \$1,280 \$1,280 \$1,280 \$1,280 \$1,280 \$1,280 \$1,280 \$1,280 \$1,280 \$1,280 \$1,280 \$1,280 \$1,280 \$1,280 \$1,280 \$1,280 \$1,280 \$1,280 \$1,280 \$1,280 \$1,280 \$1,280 \$1,280 \$1,280 \$1,280 \$1,280 \$1,280 \$1,280 \$1,280 \$1,280 \$1,280 \$1,280 \$1,280 \$1,280 \$1,280 \$1,280 \$1,280 \$1,280 \$1,280 \$1,280 \$1,280 \$1,280 \$1,280 \$1,280 \$1,280 \$1,280 \$1,280 \$1,280 \$1,280 \$1,280 \$1,280 \$1,280 \$1,280 \$1,280 \$1,280 \$1,280 \$1,280 \$1,280 \$1,280 \$1,280 \$1,280 \$1,280 \$1,280 \$1,280 \$1,280 \$1,280 \$1,280 \$1,280 \$1,280 \$1,280 \$1,280 \$1,280 \$1,280 \$1,280 \$1,280 \$1,280 \$1,280 \$1,280 \$1,280 \$1,280 \$1,280 \$1,280 \$1,280 \$1,280 \$1,280 \$1,280 \$1,280 \$1,280 \$1,280 \$1,280 \$1,280 \$1,280 \$1,280 \$1,280 \$1,280 \$1,280 \$1,280 \$1,280 \$1,280 \$1,280 \$1,280 \$1,280 \$1,280 \$1,280 \$1,280 \$1,280 \$1,280 \$1,280 \$1,280 \$1,280 \$1,280 \$1,280 \$1,280 \$1,280 \$1,280 \$1,280 \$1,280 \$1,280 \$1,280 \$1,280 \$1,280 \$1,280 \$1,280 \$1,280 \$1,280 \$1,280 \$1,280 \$1,280 \$1,280 \$1,280 \$1,280 \$1,280 \$1,280 \$1,280 \$1,280 \$1,280 \$1,280 \$1,280 \$1,280 \$1,280 \$1,280 \$1,280 \$1,280 \$1,280 \$1,280 \$1,280 \$1,280 \$1,280 \$1,280 \$1,280 \$1,280 \$1,280 \$1,280 \$1,280 \$1,280 \$1,280 \$1,280 \$1,280 \$1,280 \$1,280 \$1,280 \$1,280 \$1,280 \$1,280 \$1,280 \$1,280 \$1,280 \$1,280 \$	Zoning
4 A Ma: 0 48:940 0.94 \$1,380 \$1,203 \$58,868 4 A Ma: 0 21,3110 0.86 \$1,280 \$870 \$18,541 4 A ObA 0 6,3160 0.51 \$1,280 \$653 \$4,124 81 A H2O 0 4,5153 0.50 \$1,280 \$640 \$2,890 82 A H2O 0 0,4539 0.50 \$1,280 \$640 \$2,890 Flood Hazard Flood Hazard Flood Flood Floor Flood Floor Flore Floor Flore Floor Fl	
4 A ObA 0 6.3160 0.51 \$1280 \$853 \$4.124  81 A H2O 0 4.5153 0.50 \$1.280 \$640 \$2.890  82 A H2O 0 0.4539 0.50 \$1280 \$640 \$2.890  Flood Hazard  Flood Hazard  Flood Flood Hazard  Representation of the control of the contr	Subdivision
82 A H2O 0 0.4539 0.50 \$1,280 \$290	
herecurisities  Ty Flood Hazard  thes ERA  Roads TIF	Market Model 9030001 - Res
ities ERA  Roads TIF  rood Life Cycle Stage	actoris
Roads TIF	Public Utilities ERA Electricity ERA
nod Life Cycle Stage	Streets or Roads TIF
	C

Rolling Public Utilities ERA	ket Model 66 0001 - Res 6 Characteristics 84	VTER, IN 46978  Land Type 4 4 4	Parcel Number 09-04-06-200-003 Local Parcel Number 003-02-006-006 000-003 Local Parcel Number 003-02-006-006 Tax ID:  Ta	09-04-06-200-006.000-003 Midwest Farms LLC
	00000	Pricing Soil Act Method ID Front.  A Mz 0 2  A Gf 0 2  A ChC 0 2	Sessment Sessor For Cost Regularity Man Res (1) Imp Non Res (1	ımstLC
		Act Size Factor Front Size Factor 0 23.4300 0.68 0 5.1470 1.02 0 24.4240 0.94 0 0.0130 0.50	Date Own 01/09/2007 Midwa 04/20/2006 SCHU 04/15/1998 WILLU 01/01/1900 WATT 2020 Trending 154/05/2020 Indigna Cost Mod 1,0000 S54,400 S0 S54,400	CR 1000 N
	10	Adj. Rate Rate \$1,200 \$1,200 \$1,200 \$1,200 \$640	Owner  Midwest Farms LLC SCHULER, MICHAEL  WILLIAMSON FARMS WATT, DONALD G & 8  WATT, DONALD G & 8  WATT, DONALD G & 8  WATT SONALD G & 8  WATT SO	
	± 4 4 4	Ext. Infl. % Elig Value Infl. % Elig \$20,384 0% 0 \$6,722 0% 0 \$29,382 0% 0 \$08 0% 0	Doc ID Code Boo V-L WR V-L WR I L WR I L WR I L WR O 1/01/2018 Tranding 01/01/2018 Indiana Cost Mod Indiana 1,0000 \$555,400 \$0 \$555,400 \$0 \$555,400 \$0 \$555,400 \$0 \$555,400 \$0 \$555,400 \$0 \$555,400 \$0 \$555,400 \$0 \$555,400 \$0 \$555,400 \$0 \$555,400 \$0 \$555,400 \$0 \$555,400 \$0 \$555,400 \$0 \$555,400 \$0 \$555,400 \$0 \$555,400 \$0 \$555,400 \$0 \$555,400 \$0 \$555,400 \$0 \$555,400 \$0 \$555,400 \$0 \$555,400 \$0 \$555,400	
	0%%	Res Market Elig % Factor 0% 1,000 0% 1,000 0% 1,000	bk/Page Adj Salt   \$1.8   \$1.8   \$1.6   \$1.6   \$1.6   \$1.6   \$1.6   \$1.6   \$1.6   \$1.6   \$1.6   \$1.6   \$1.6   \$1.6   \$1.6   \$1.6   \$1.6   \$1.6   \$1.6   \$1.6   \$1.6   \$1.6   \$1.6   \$1.6   \$1.6   \$1.6   \$1.6   \$1.6   \$1.6   \$1.6   \$1.6   \$1.6   \$1.6   \$1.6   \$1.6   \$1.6   \$1.6   \$1.6   \$1.6   \$1.6   \$1.6   \$1.6   \$1.6   \$1.6   \$1.6   \$1.6   \$1.6   \$1.6   \$1.6   \$1.6   \$1.6   \$1.6   \$1.6   \$1.6   \$1.6   \$1.6   \$1.6   \$1.6   \$1.6   \$1.6   \$1.6   \$1.6   \$1.6   \$1.6   \$1.6   \$1.6   \$1.6   \$1.6   \$1.6   \$1.6   \$1.6   \$1.6   \$1.6   \$1.6   \$1.6   \$1.6   \$1.6   \$1.6   \$1.6   \$1.6   \$1.6   \$1.6   \$1.6   \$1.6   \$1.6   \$1.6   \$1.6   \$1.6   \$1.6   \$1.6   \$1.6   \$1.6   \$1.6   \$1.6   \$1.6   \$1.6   \$1.6   \$1.6   \$1.6   \$1.6   \$1.6   \$1.6   \$1.6   \$1.6   \$1.6   \$1.6   \$1.6   \$1.6   \$1.6   \$1.6   \$1.6   \$1.6   \$1.6   \$1.6   \$1.6   \$1.6   \$1.6   \$1.6   \$1.6   \$1.6   \$1.6   \$1.6   \$1.6   \$1.6   \$1.6   \$1.6   \$1.6   \$1.6   \$1.6   \$1.6   \$1.6   \$1.6   \$1.6   \$1.6   \$1.6   \$1.6   \$1.6   \$1.6   \$1.6   \$1.6   \$1.6   \$1.6   \$1.6   \$1.6   \$1.6   \$1.6   \$1.6   \$1.6   \$1.6   \$1.6   \$1.6   \$1.6   \$1.6   \$1.6   \$1.6   \$1.6   \$1.6   \$1.6   \$1.6   \$1.6   \$1.6   \$1.6   \$1.6   \$1.6   \$1.6   \$1.6   \$1.6   \$1.6   \$1.6   \$1.6   \$1.6   \$1.6   \$1.6   \$1.6   \$1.6   \$1.6   \$1.6   \$1.6   \$1.6   \$1.6   \$1.6   \$1.6   \$1.6   \$1.6   \$1.6   \$1.6   \$1.6   \$1.6   \$1.6   \$1.6   \$1.6   \$1.6   \$1.6   \$1.6   \$1.6   \$1.6   \$1.6   \$1.6   \$1.6   \$1.6   \$1.6   \$1.6   \$1.6   \$1.6   \$1.6   \$1.6   \$1.6   \$1.6   \$1.6   \$1.6   \$1.6   \$1.6   \$1.6   \$1.6   \$1.6   \$1.6   \$1.6   \$1.6   \$1.6   \$1.6   \$1.6   \$1.6   \$1.6   \$1.6   \$1.6   \$1.6   \$1.6   \$1.6   \$1.6   \$1.6   \$1.6   \$1.6   \$1.6   \$1.6   \$1.6   \$1.6   \$1.6   \$1.6   \$1.6   \$1.6   \$1.6   \$1.6   \$1.6   \$1.6   \$1.6   \$1.6   \$1.6   \$1.6   \$1.6   \$1.6   \$1.6   \$1.6   \$1.6   \$1.6   \$1.6   \$1.6   \$1.6   \$1.6   \$1.6   \$1.6   \$1.6   \$1.6   \$1.6   \$1.6   \$1.6   \$1.6   \$1.6   \$1.6   \$1.6   \$1.6   \$1.6   \$1.6   \$1.6   \$1.6   \$1.6   \$1.6   \$1.6   \$1.6   \$1.6   \$1.6   \$1.6   \$1.6   \$1.6   \$1.6   \$1.6   \$1.6   \$1.6   \$1.6   \$1.6   \$1.6	ă.
	\$100 \$1,380 \$500	Value \$20,380 \$6,720 \$29,380 \$10	\$ 500 00 00 00 00 00 00 00 00 00 00 00 00	
Classified Total Farm / Classified Value Homesite(s) Value 91/92 Value Supp. Page Land Value CAP 1 Value CAP 2 Value CAP 3 Value	91/92 Acres Total Acres Farmland Farmland Value Measured Acreage Avg Farmland Value/Acre	Developer Discount Parcel Acreage 81 Legal Drain NV 82 Public Roads NV 83 UT Towers NV 9 Homesite 91/92 Acres	End Computations Calculated Acreage Actual Frontage	Boone Township
\$54,400 \$0 \$0 \$54,400 \$554,400	55.30 557,980 59.00	59,00 0,00 0,00	tions 52,70	1 1/2

Serres Informacet Number 6-100-007 002-003 larcel Number 006-013	Ownershi	LC tranship	Date Ow 08/16/2012 Mid 01/01/1900 Sch	Owner Midwest Farms, LLC Schuler, Michael T	Pansier of Ownership Doc ID: Code Boo WR WR	k/Page AdjS	ale Price V/I S639,563
Tax ID: Routing Number 04-06-000-009	Legal 11.01/2 NE 1448 20 1w41.244	0931 v41.244					
Property Class 100 Vacant Land			fort in Progress with	es an pol cartille		Ural	
Year: 2021	2021	Assessment Year	ar 2020 2019 20	2019		18 2017	2016
Lecation Internation	dim	Reason For Change	Tr. og	Tranding	Trending	Trending	Trending
Cass	07/01/2020 Indiana Cost Mod	As Of Date Valuation Method	Indiana Cost Mod	Indiana Cost Mod	Indiana Cost Mod In	01/01/2017 Indiana Cost Mod Indi	Indiana Cost Mod
Township BOONE TOWNSHIP	1.0000	Equalization Factor Notice Required	or 1,0000	1,0000	1,000	1,0000	7,0000
District 003 (Local 003)	\$41,400	Land Res (1)	\$41,400	\$50,400	\$49,800	\$57,300	\$60,700
School Corp 0775	\$41,400 \$0	Land Non Res (2)	S41,400 30	\$50,400	\$49,800	\$57,300	\$60,700
Neighborhood 9030001-003	S S S	Improvement Imp Res (1) Imp Non Res (2)	s s s	S 5 50	8 8 <b>8</b>	s s s	888
Section/Plat	\$41,400	Imp Non Res (3)	\$41,400	\$50,400	\$49.800	\$57.300	\$60,700
0006 Location Address (1)	\$41,400	Total Res (1) Total Non Res (2)		\$50,400	\$49,800	\$57,300	\$60,700
NTER, IN 46978	-	Land Data	Standard Depth: Res	120° CI 120° B-s	Lot Res 0	X 0. Cl o' X o'l	1
Zoning L	Type Method ID	D Front.	Size Factor	Rate Rate	6	% Elig % Factor	Value
	>				\$3,138	0%	
Subdivision 4	<b>D</b> D	Ma 0	25.7170 0.94	\$1,280 \$640 \$1,203	\$30,938	0% 0% 1,000	\$30,940
Lot	D	Q			\$211 -10	0%	
Market Model							
Characteristics							
Public Utilities ERA							
Streets or Roads							
Neighborhood Life Cycle Stage Static							
Review Group 2014	Data Source NA		College				

09-04-06-100-005.001-003	Midwest Farms LLC	TTC	1000 W		100, Vacant Land	Land		Boone Township	1 1/2
Opposition of Parcel Number 09-04-06-100-005.001-003 Local Parcel Number 003-02-006-012	Midwest Farms LUC	C	Date Owner 01/09/2007 Midwest 01/01/1900 SCHULE	Owner Mowest Farms LLC SCHULER, MICHAEL	Doc ID Code V-L WR	Book/Page Ac	≦	MOTES: SPLIT FROM COCCOMICS: WITH SET LAND USE LAYER	SCOROS
Tax ID:	PUNE 1/4 6 28 1W 29/76A	Jegal Jegal							
Property Class 100 Vacant Land					Agricultural	tural	į.		
Year: 2021	Touc III	uation Records (W	10-11	are not certified values and are subject to change	values and are s	subject to change)	9000		
Location Information	MIM AIM	Reason For Change		Trending	Trending	Trending	Trending		
Cass	Indiana Cost Mod	Valuation Method	Indiana Cost Med		Indiana Cost Mod II	Indiana Cost Mod India	Indiana Cost Mod		
BOONE TOWNSHIP	1,0000	Equalization Factor	1.0000	1,0000	1,0000	1,0000	1,0000		
District 003 (Local 003) BOONE TOWNSHIP	\$32,300	Land Bas (1)	\$32,300	\$39,400	\$40,700	\$46,700	\$49,000		
School Corp 0775	\$32,300 \$0	Land Non Res (2) Land Non Res (3)	\$32,300	\$39,400	\$40,700	\$46,700	\$49,000		
Neighborhood 9030001-003 Boone Township	8888	Improvement Imp Res (1) Imp Non Res (2) Imo Non Res (3)	8 8 8 8 8 8 8 8	8888	N 65 63 69	S S S S	8888		
Section/Plat 0006	\$32,300	Total Total Res (1)	\$32,300	\$39,400	\$40,700	\$46,700 \$0	\$49,000	Land Computation	Ř
Location Address (1)	\$32,300 \$0	Total Non Res (2) Total Non Res (3)		\$20		150	\$49,000	C≝lculated Acreage Actual Frontage	29.89
ROYAL CENTER, 12 489/8	2.0		Factor Factor	120 8	Ext.	Infl % Res Market	Value	Developer Discount Parcel Acreage	29.76
Zoning		Front.	19.5640 0.94	Rate Rate \$1,203	Value \$23,535	0% 0% 1,0000	\$23,540	81 Legal Drain NV	0.00
Subdivision	85 A M2	000	10.2320 0.88	\$1,280 \$870 \$1,280 \$640	\$8,902	00001 %0 %0 %0	\$8,900	83 UT Towers NV	0,00
Lot								91/92 Acres	0.00
Market Model 9030001 - Res								Farmland Value	\$32,440
Characteristics								Avg Farmland Value/Acre	1089
Topography Flood Hazard Rolling								Value of Farmland	\$32,310
Public Utilities ERA Electricity								Farm / Classified Value	\$32,300
Streets or Roads TIF Paved								91/92 Value Supp. Page Land Value	
Neighborhood Life Cycle Stage Static								CAP 1 Value CAP 2 Value	\$32,300
	Data Source N/A		Collector 08/02/2018	KM	Appraiser 03/01/1900	00/01/1900		Total Value	\$32,300

General Information	Dwi	Ownership		Tana	er of Caynership			
Parcel Number 09-04-06-100-005-000-003	Midwest Farms, LLC	rc	Date Owner	Tanna III	Doc ID Code B	Code Book/Page Adj Sale Price	. ≦	28/2012 075P; SPLT 29.76A TO FARO 0302005005
Local Parcel Number 003-02-006-005				Schuler, Michael T	5 55 5	2 57 9		MIN900 19RS: ELEVATE LAND USE
Tax ID:		Legal		Midwest Ag Investment		8 9	\$546,156	
Routing Number 04-06-000-008	5 1/2 No 1/4 5/28 14 50 24A	224A	04/15/1998 WILLIA	WILLIAMSON FARMS	IL WR	/ 51.6	\$1,600,000 1	
Property Class 100 Vacant Land					Agricultural	2		
Year: 2021	2024	Assessment Year	ork in Progress value	are not destribe v	alues and are subj	are subject to change)	2048	
Location Information	Wild	Reason For Change	Tra	Trending	Trending	Trending	Tranding	
5	07/01/2020	As Of Date	0	DA/18/2019	01/01/2018		01/01/2016	
Cass	Indiana Cost Mod	Valuation Method	Indiana Cost Mod II				Indiana Cost Mod	
BOONE TOWNSHIP	1,0000	Equalization Factor	1:0000	1.0000	1,000	1,0000	1.0000	
District 003 (Local 003)	\$65,800	Land	\$55,800	\$68,000	\$65,600	\$75,500	\$79,900	
School Corp 0775	\$55,800	Land Non Res (2)	\$55,800	\$68,000	\$65,600	\$75,500	\$79,900	
PIONEER REGIONAL	50	Improvement	\$0	So	Solo	8 8	so	
Neighborhood 9030001-003	88	Imp Res (1)	888	881	583	888	888	
	\$6	Imp Non Res (3)	So	50	50	88	50	
0006	\$55,800	Total Res (1)	\$55,800	\$68,000	\$65,600	\$75,500 \$0	\$79,900	Land Computations
Location Address (1)	\$55,800	Total Non Res (2) Total Non Res (3)	\$55,800	\$68,000	\$65,600 \$0	\$75,500	\$79,900 \$0	Calculated Acreage
LOGANSPORT, IN 46947			Land Data (Standard Depth: Res. 120', Cl 120'	Bas	e Lot Res 0' X 0', Cl 0' X 0')	0 × 0′)		Developer Discount
Zoning	Type Method ID	Front.	Size Factor	Rate Rate	Value Infl. %	Res Market Elig % Factor	Value	Parcel Acresge
	Þ	Ma 0 4	0.94	\$1,280 \$1,203	\$50,936 0%		\$50,940	82 Public Roads NV
Subdivision		0	0.68			0%		83 UT Towers NV
Lot	82 A B	HZO 0	0.3655 0.50	\$1,280 \$640	\$4,472 0%	0% 1,0000	\$4,470	9 Homesite 91/92 Acres
Market Model 9030001 - Res								Total Acres Farmland Farmland Value
Characteristics								Avg Farmland Value/Acre
Rolling								Value of Farmland Classified Total
Public Utilities ERA Electricity								Farm / Classifed Value
Streets or Roads TIF								91/92 Value
Neighborhood Life Cycle Stage								Supp. Page Land Value CAP 1 Value
Printed Tuesday, September 01, 2020								CAP 3 Value
	Data Source N/A		Collector 08/02/2018 KM	KM	Appraiser 01/01/1900	1/1900		Total Walter

50,60 0 0 0 0,00 0,00 0,00 0,00 0,00 0,00 0,00 0,00 0,00 1119 50,24 1119 55,810 50,24 50,24 50,24 50,25 50,24 50,26 50,20 50,20 50,20 50,20 50,20 50,20 50,20 50,20 50,20 50,20 50,20 50,20 50,20 50,20 50,20 50,20 50,20 50,20 50,20 50,20 50,20 50,20 50,20 50,20 50,20 50,20 50,20 50,20 50,20 50,20 50,20 50,20 50,20 50,20 50,20 50,20 50,20 50,20 50,20 50,20 50,20 50,20 50,20 50,20 50,20 50,20 50,20 50,20 50,20 50,20 50,20 50,20 50,20 50,20 50,20 50,20 50,20 50,20 50,20 50,20 50,20 50,20 50,20 50,20 50,20 50,20 50,20 50,20 50,20 50,20 50,20 50,20 50,20 50,20 50,20 50,20 50,20 50,20 50,20 50,20 50,20 50,20 50,20 50,20 50,20 50,20 50,20 50,20 50,20 50,20 50,20 50,20 50,20 50,20 50,20 50,20 50,20 50,20 50,20 50,20 50,20 50,20 50,20 50,20 50,20 50,20 50,20 50,20 50,20 50,20 50,20 50,20 50,20 50,20 50,20 50,20 50,20 50,20 50,20 50,20 50,20 50,20 50,20 50,20 50,20 50,20 50,20 50,20 50,20 50,20 50,20 50,20 50,20 50,20 50,20 50,20 50,20 50,20 50,20 50,20 50,20 50,20 50,20 50,20 50,20 50,20 50,20 50,20 50,20 50,20 50,20 50,20 50,20 50,20 50,20 50,20 50,20 50,20 50,20 50,20 50,20 50,20 50,20 50,20 50,20 50,20 50,20 50,20 50,20 50,20 50,20 50,20 50,20 50,20 50,20 50,20 50,20 50,20 50,20 50,20 50,20 50,20 50,20 50,20 50,20 50,20 50,20 50,20 50,20 50,20 50,20 50,20 50,20 50,20 50,20 50,20 50,20 50,20 50,20 50,20 50,20 50,20 50,20 50,20 50,20 50,20 50,20 50,20 50,20 50,20 50,20 50,20 50,20 50,20 50,20 50,20 50,20 50,20 50,20 50,20 50,20 50,20 50,20 50,20 50,20 50,20 50,20 50,20 50,20 50,20 50,20 50,20 50,20 50,20 50,20 50,20 50,20 50,20 50,20 50,20 50,20 50,20 50,20 50,20 50,20 50,20 50,20 50,20 50,20 50,20 50,20 50,20 50,20 50,20 50,20 50,20 50,20 50,20 50,20 50,20 50,20 50,20 50,20 50,20 50,20 50,20 50,20 50,20 50,20 50,20 50,20 50,20 50,

Canaral Information	Switzshi Smitter	amashir ins cro	CK 1000 N	l'anci	TOO, Vacant Land	and		Boone Township
Parcel Number 09-04-06-300-008.000-003 Local Parcel Number 003-02-006-008	Midwest Farms LLC	, LLC	Date Owner 01/09/2007 Midwest 04/20/2006 SCHULE	Owner Midwest Farms LLC SCHULER, MICHAEL WILLIAMSON FARMS		Code Book/Page Adj Sale Price WR \$1,889,532 WR \$1,600,000	Sale Price V/I \$1,889,532 1 \$1,600,000 I	1717900 1985: ELEVATE LAND USE
Tax ID: Routing Number	H 1/2 SW 1/4 6/2 W S 5/1 M	Legal NVSAA		WATT, DONALD G		~	50	
Property Class 100 Vacant Land					Agricultural	Tal.		
Year: 2021	CO.C.	-12	In Progress	values are not certified values and are subject to change	Values and are su	uject to change)		
Location Information	diM LZnZ	_	ZGZO Treoding	2019	2018	2017	2016	
7 <del>7</del> III	07/01/2020	0 As Of Date	6	D4/18/2018	01/01/2018	01/01/2017	D1/01/2016	
Cass	Indiana Cost Mod	Valuation Method	Indiana Co				Indiana Cost Mod	
BOONE TOWNSHIP		_					7	
BOONE TOWNSHIP	\$25,200	-	\$25,200	\$30,700	\$35,800	\$41,100	\$43,500	
School Corp 0775	\$25,200 \$0	SO Land Non Res (2)	\$25,200	\$30,700 \$0	\$35,800	\$41,100 \$6	\$43,500	
Neighborhood 9030001-003	a ca en	SO Improvement SO Imp Res (1)	500	5 5 6	S 50	888	888	
Section/Plat	50.6		SO	SO	\$0	88	50 80	
0006	\$25,200	50 Total Res (1)	\$25,200	\$30,700	\$35,800	\$41,100	\$43,500	Land Computation
CR 1000 N LOGANSPORT IN 46947	\$	₩-	00\$ 150 150 150 H H H H H H H H H H H H H H H H H H H	30,700 \$0	\$0 Sec. 8 3 0 5 0 5 0 5 0 5 0 5 0 5 0 5 0 5 0 5 0	\$41,100	\$43,500	Actual Frontage
Zoning	Land Pricing Soil Type Method ID		Size Factor	- 1	Ext. Value	Infl. % Elig % Factor	Value	Parcel Acreage
			1,7120 0.94	\$1,280 \$1,203	\$2,060	6. 0% 1.0000	\$2,060	81 Legal Drain NV
Subdivision	A	ObA. 0	0.4880 0.51	\$1,380 \$653	\$319 0%	6 0% 1,000	\$320	83 UT Towers NV
		0	0.68	51,180 \$870	\$18,336 0%	6 0% 1,0000	\$18,340	9 Homesita
Lot		0		49	\$3,069		\$610	91/92 Acres
		0		\$1,280 \$640	\$3,221 -80%	6 0% 1.0000	\$640	Total Acres Farmland
Market Model		0	3	\$1,380 \$1,306	\$25,138	6 0% 1,0000	\$5,030	Farmland Value
1000			7,8700 0,58	\$1,280 \$870	\$6,847 -80%	6 0% 1,0000	\$1,370	Measured Acreage
Concernity Elood Havard		0	1.0220 0.51	\$1.380 \$853	\$667 -80%	6 036 1,0000	\$130	Avg Farmland Value/Acre
Rolling	81 A	H2O 0	6.8698 0.50	\$1,280 \$640	\$4,397 -100%	6 0% 1.0000	\$00	Value of Farmland
Public Utilities ERA								Farm / Classifed Value
								Homesite(s) Value
Streets or Roads TIF								91/92 Value
Neighborhood Life Cycle Stage								CAP 1 Value
Frinted Tuesday, September 01, 2020								CAP 2 Value
	Data Source N/A		Collector 08/02/2018	KM	Appraiser 01/01/1900	01/1900		Total Value

G-nepi Information	Ewnersh	Ownership				ranster of Owne	r of Ownesship	1		Notes	N.
-003	Midwest Farms LLC	is LTC	Date 01/09	/2007	Owner Midwest Farms LLC		Code Book/Page Adj Sale Price V/I V/R \$1,889,532	age Adj Sale Price / \$1,889,532		402007 07RS: 1/1/1900 15RS: REMDVE T21S & FLCCINC	CONC
Local Parcel Number 003-02-006-009			04/2	04/20/2006 SCHL 04/15/1998 WILLI	SCHULER, MICHAEL WILLIAMSON FARMS	= £	WR	\$1,600,000		17/1900 17GA: ADJUSTED LAND - LAND USE LAYER	AND U
Tax ID: Routing Number 04-06-000-012	PEEN IN WAREN MARINE	Pre-Mi 826	01/0	01/01/1900 WAT	WATT DONALD G		WR.	*		YTH 1900 HYLA: adjusted find, and ad-	8.
Property Class 199 Other Agricultural Use						1	Agricultural				
Year: 2021	2	-112	rds (Work In F	SHIPA SSAUDO	s (Work in Progress values are not earlied	value	or proletes a	change)			
Location information	Z021		Chance	Z020	Z019		Tree	2017	2016		
County	07/01/2020	020 As Of Date	Change	04/06/2020 04/06/2020	04/18/2019	01/01/2018	01		Trending 01/01/2016		
Cass	Indiana Cost Mod	lod Valuation Method		Indiana Cost Mod	Indiana Cost Mod	Indian	Indian	Indian	Indiana Cost Mod		
Township BOONE TOWNSHIP	1.0000		n Factor	1,0000	1.0000	1.0000		1.0000	1.0000		
District 003 (Local 003)	0000	-	died	003 263	- C	Ì		100			
BOONETOWNSHIP	50	-,	1)	50	50	50		50	\$0		
School Corp 0775	\$35,600	-	Res (2)	\$35,600	\$43,400				\$53,900		
TONERA ARGIONAL	\$25,000	=1	nt	\$25,000	\$27,800	1		\$65,400	\$65,400		
Roone Township	\$000,500	SO Imp Non Res (2)	es (2)	525,000	\$07 800			SS 400	\$6.400 \$0		
Section/Plat 0006	\$60,600	-1		\$60,600	\$71,200	Ì	59	Ì	\$119,300	I and Computation	Ž.
Location Address (1) CR 1000 N	\$35,600	-	Res (2) Res (3)	\$35,600	\$43,400	\$44,800		\$51,500		Calculated Acreage Actual Frontage	
ROYAL CENTER, IN 46978	-	100	and Data (Standard Depth: Res		120' Cl 120' B	Adi Res 0'	X 0', C1 0' X 0')	Market		Developer Discount	
Zoning	Type Method ID	T	ont Size	Factor	Rate	Rate Value	Infl. % Elig %	ig % Factor	Value	Parcel Acreage	
	4	ChC	0 2,2710	0.50	\$1.280	\$640 \$1,453	0% 0	0% 1,0000	\$1,450	82 Public Roads NV	
Subdivision	A	Ma	0 11,9200	0.94	\$1,280 \$1	\$1,203 \$14,340	0% 0	0% 1,0000	\$14,340	83 UT Towers NV	
	A	Mz	0 20.0540	0.68	\$1,280	\$870 \$17,447	0% 0	0% 1,0000	\$17,450	9 Homesite	
Lot	A	ObA	0 4,4530	0.51	\$1,780 \$	\$653 \$2,908		0% 1.0000	\$2,910	91/92 Acres	
		CHC	0 0.2670	0.50		40			\$100	Total Acres Farmland	
Market Model	71	MZ MZ						4		Farmland Value	\$36,270
Charácturistics	A	HZO	0.5860	0.50	AT JAO	\$640 \$439	-100% 0	0% 1,0000	\$00	Measured Acresge	
Topography Flood Hazard										Value of Farmland	\$36,630
Hillston										Classified Total	
Electricity ERA										Farm / Classifed Value	\$35,600
Streets or Roads TIF										91/92 Value	
Neighborhood Life Cycle Stage										CAP 1 Value	
Static Fuesday, September 01, 2020										CAP 3 Value	\$35,600
Baview Grown 2014	Data Source N/A	AUA	Collector	Collector 08/02/2018	KM	Apprais	iser 01/01/1900	9		Total Value	000 363

Improv Value \$12,500	Abn PC Nbhd Mrkt Obs 0% 100% 1,000 1,000 0% 100% 1,000 1,000		Remain. Value \$12,530 \$12,530	Norm Dep 55%	RCN \$27,837 \$27,837	Size 36' x 25'	CM Adj CM Rate	0.88	Base Rate	Age nd 21 A	Eff Year 1999	Grade Year C 1999		Construction	s Story ol Height	Res Eligibl 01 0%	Description 1: Steel Grain Bin R 01 2: Steel Grain Bin R 01	Description 1; Steel Grai 2: Steel Grai
\$0 \$0 \$0 \$27,837	Sub-Total, One Unit Sub-Total, 1 Units eatures (+)  90  Couality and Design Factor (Grade) Location Mulliplier Replacement Cost	9 J	Elevator (+)  Exterior Features (+)  Garages (+) 0 sqft  Quality and	Exte Gan	Value	Count	Specialty Plumbing	pecially		Description	Desc							
			Contin Int (-)  Ex Liv Units (+)  Rec Room (+)  Loft (+)  Fireplace (+)  No Heating (-)  A/C (+)  No Elec (-)  Plumbing (+/-)  Spec Plumb (+)	Ex Liv U Rec Roc Loft (+) Fireplao No Heat A/C (+) No Elec Plumbin Spec Pli		-				10		Value	Heat Type	State	offing halt er	9	ard hingle	Paneling Fiberboard Built-Up Wood Shingle
	Total Base Row Type Adj.		33/4 33/4 Adjustments	3/4 Attic Bsmt Crawl Slab		•						OF .	Accommodations ooms g Rooms g Rooms ly Rooms ly Rooms	Accomuna Bedrooms Living Rooms Dining Rooms Family Rooms Total Rooms	1	Tile Carpet Onfinished Other	oint CT	Earth Slab Sub & Joint Wood Parquet Well Plaster/Downall
				+ 4 6 4 6									of the	Full Bath Half Bath Kitchen Sinks Water Heaters Add Fixtures		Steel Grain Bin R 01 0 N/A	9 "	Description Story Height Style Finished Area Make
Totals	Socil-guder ase Finish Value	Base F	Floor Constr	Floo	gircultura	Fig.				C	,	뒦	Plumbing.	Plumbing.		Information Steel Grain Bin	General Info	General Information Occupancy Steel G

Total all pages \$25,000

Total this page

\$25,00

Midwest Farms LLC	Date Owner Do  Ol/09/2007 Mowest Farms LLC Ol/09/2007 Mowest Farms LLC Ol/09/2007 Mowest Farms LLC Ol/01/1900 SCHULER, MICHEAL  Responds (Mon. In Progress values are not cartified values sament Year 2000 SCHULER, MICHEAL  Trending Trending Trending Output/2020 Cartified Indiana Cart Mod Indiana
1000 N  Traffsför of G  Date Owner Doc  01/09/2007 Midwest Farms LLC  01/01/1900 SCHULER, MICHEAL  VIT Brograss values are not cartified yellos- a 2020 Z019  Trending Trending Tre  04/05/2020 04/18/2019 01/01  Indiana Cost Mod Indiana Cost Mod Indiana Cost 1,0000 1,0000 1  \$3,300 \$4,000 \$ \$53,000 \$58,400 \$14	1000 N  1000 N
Transitic V LER, MICHEAL  Transitic V LER, MICHEAL  2019 Trending Tre 04/18/2019 01/07 Indiana Cost Mod Indiana Cost 1,0000 1,0000 534,000 \$58,400 \$58,400 \$58,400 \$58,400	Transfer of Ger Doc st Farms LLC Values a 2019 Trending Trending Confident Cost Modern Cos
199,0 G Doc Doc V V V The CHO Conditions Conditions Conditions Conditions S S	199, ( Star of G  Doc  Doc  OND  Ter  Conditional Con  S
	Agricultural Using Ade Book/Page A WR / WR / WR / Onlor/2017 Indiana Cost Mod 1,0000 34,800 \$4,800 \$5,800 \$5,800 \$5,800 \$5,800
Sale Price \$1,889,532 \$0 Trend 01/01/26 Not No. 1.00 S3.7 \$3.7	
Sale P	

						ACO:00	V 17	BERL	CI 1999		1	0.00	40.4.4	San Thursday
\$800	0 0% 100% 1,0000 1,0000	55% \$750	\$1,673	8'X12'	0.88 \$20.85							2007	d ROS	B Littley Shed R 01
		d		0000								0.70	TO STATE OF	v oregi Gia
\$12 500	0 0% 100% 10000 10000	5502 512 530	\$27 837	36. × 35.	0 88	0	21 4					2000	Bin B Ot	S Steel Grain Bin B 04
\$10,900	0 0% 100% 1,0000 1,0000	55% \$10,890	\$24,209	36' x 21'	0.88	0.	21 A	1999	C 1999		+	0%	n Bin R 01	4: Steel Grain Bin R 01
912,000	0.001 0.00			62 X 00	0.00		W 17				- 4	9%0	DEN KUI	3. Steel Grain bin K ut
10.00	2000			200	2									
\$12.500	0 0% 100% 1,0000 1,0000	55% \$12.530	\$27.837	36' x 25'	0.88	0	21 A	1999	C 1999		+	260	Bin R O1	2: Steel Grain Rin R 01
\$3,800	0 0% 100% 1,000 1,000	55% \$3,790	58,431	20' x 40' x 18'	0.88 \$11.98	\$11.48 0.	21 VP 1	1999	C 1999	MOEL	_		(T3) R 01	1: Barn, Pole (T3) R 01
Value	e Obs PC Nahd Mrkt	Dep Value	RCN	Size	LCM Rate	Rate LC	Age nd	Year	Grade Built	Construction Gr	Story Cons	Res :		Description
	11113	ш		V.	nprovensent	Summary of Improvemen	¥	ı	I					
\$8,431	Replacement Cost													
	rocenou mampher													
0.88	Continuation Multiplier													
	Quality and Design Factor (Grade)	Quality												
	aft.	Garages (+) 0 sqft												
	1)	Exterior reatures (+)												
	Control of the last													
	Sub-Total, 1 Units													
	Sub-Total, One Unit		Value	Count			ption	Description						
		TALL INDADED		(8)	Shipping	- animple								
		Distrator (4)			- Iller Eller Heller									
		Spec Plumb (+)												
		L. J. J. Baumaine												1
		Diamaino (+ )-		1					Value	Area				Description
		No Elec (-)									Collinia	Parallines Litering		ı
		111 200							3			Ewillians En	-	
		DIC (4)										Contract	900	Taking poora
		No Heating (-)								7	11	1	a la	Winned Shi
		Tilepiace (*)								Tile	State	Asphalt	Metal	Built-Up
		Financiano (+)								J	ľ	Filtroom		1
		Loft (+)							3	-	١	Donalin		ĺ
		Kec Koom (+)												
														Fiberboard
		Ex Liv Units (+)								meat type		CHIE	Г	- dinging
		Unito Int (-)		•						The same of the same of			זר	
	Share and Contact									2000	and the chartest and a	Unfinished		Plaster/Drywall
	Row Type Adi	Adjustments								oms	Total Rooms	1	Wall Finish	
	Total Base									Rooms	Family Rooms			l
		CIBIC			M					Vooling	Citing Noons			- order
					"					-	The last		1	Parmiet
		Crawl								cooms	Living Rooms	Other	Q	Wood
		Bsmt								ns	Bedrooms	Cillingian		Out of John
										NAME AND ADDRESS OF THE OWNER, WHEN SHAPE AND AD		afin in hood		0 40
		Attic			•				φ.	Accommodation	AG	Carpet	Ca	Slab
		3/4										ā		Calth
											10001	1	/1	Each
		5					+				Total		Floor Finish	
		1/4								tures	Add Fixtures			Make
		4		ù						eaters	Water Heaters		.1	1
				,									ű	Finished Area
		ca .					•			Sinks	Kitchen Sinks	NA		Style
		N								מ	Half Bath			Story Height
				•								Dani, rue (ru/ Not		Description
												nle (T3) B 01	Ram Do	accrintian
Totals	Base Finish Value	Floor Constr							7	非		Bam, Pole (T3)	Ba	Occupancy
	Cost Ludder									Plumbing		tion	General Information	Gen
ŀ			A contractor of	The second secon			11 4444				ĺ			
-	Market and annual party annual party and annual party annual party and annual party an		The same of the same of	Too. Cuidi Die			A1 40 00			The same of the last			*** * * * * * * * * * * * * * * * * * *	

Total all pages

\$53,000

Total this page

# **ASSESSOR INFORMATION - TRACT 5**

		Webs bords		132,9200 132,9200	131. eros:	Street or Road: Paved, Unpaved Heighborhood: Stario	Electric ottlictes:	Topography: Level	Site Description		Acuting Sumber 1,500	District 003	Corporation 11	Jurisdiction 91 SHITH	Property Class 100 Agri Vacant land	930103 CASS THP	Property Address	Parent Parcel Number	PARCEL HUMBER TREORDATION PARCEL HUMBER PARC	01.82.01.000
			GINTGOOM GINTGOOM GINTGOOM GINTGOOM GINTGOOM	5 TILLABLE LAND 6 TILLABLE LAND 7 TILLABLE LAND 9 TILLABLE LAND	1 LEGAL DITCH 2 FUBLIC ROAD/ROW 3 TILLABLE LAND	Land Type					96	CASS PIONEER	CASS	WHITE	lund			ñ		
			See See Cl-D Cl-C NA Out	24.42	An A	Soil 10 Soil 10 Actual Froncess		THE PERSON NAMED IN	VALUATION	Appreise Value	MOLTANTAY	Reason for Change	Assessment Year	AUK	40				IVIIQWEST FAITHS LIC	
FARMLAND COMPUTATION FORCES IN CREASE  EL LOGAL DESIGN INV BY PUBLIC READS INV BY HOROSICOIS FALACRES FARMLAN TRUE TAX VALUE	HEAGURED ACKEAGE	Supplemen	5,6700 6,6700 2,6700 1,6700			Heasuced Tuble Acrosge 200 -or- Effective Effective Frontage Depth		186200		196200	1 186200		\$10¢/(0/20	AGRICULIURAL					° 6	
FARMIAND CONFUTATIONS Furcal Across el Logal Brain IV [-] el Public Roads IV [-] el Virgens IV [-] el Virgens IV [-] fl/42 Excess Acrosse  TOTAL ACRES FARMIAND TRUE TAX VALUE		Supplemental Cards	00000000000000000000000000000000000000	000000	1.00	Prod. Farther -or- Depth Fartor -or- Square Frot	IAND	186200	186200	0 00000	TREUDING		W.	UKAL					Tax ID 002-08470-00	
130.5710 130.5710	131,9200		1280.00 1037.00 1280.00 1037.00 1280.00 764.00 1280.00 640.00 1280.00 870.00		100	Hase Adjusted	DATA AND CAL	178000	178000	170000	TREMDING	ato training	R	11/06/1422	04/15/1998	04/15/1/98	04/21/2006	Date	A70-00 TRANSFER OF OWNERSHIP	
Measured Acreage Average True Tax Value/Acre TRUE TAX VALUE FARMLAND Classified Land Total Nomesire(s) Value Excess Acreage Value Supple					0000	ed Extended Value	CALCULATIONS	168000	168000	000000	DELIGITARI	110277011		FROM ODLE, HAV	WILLIAMSON, JOHN D	WATT, DOUBLD G	WILLIAMSON FARMS			
age EnsyLor  EnsyLor  EnsyLor  Alue  Value  Supplem  TOTAL  TOTAL	THUE TAX VALUE	Suppleme	30040 4700 0 -80% 1710 0 -80% 2320 0 -90% 2820 0 -80%	18870 9120 9120	1340 0 -1001	Influence		146200	146200	007067	Inhual	01/01/10/10		RJORIE	04, 1933	0401929	CHAEL T OTOLOGIAG FARMS		Printed 09/04/2020 card No. 1	
np (+) (+) (+) (-) (-) (-) (-) (-) (-) (-) (-) (-) (-	AVTAE	Supplemental Caros				or		141700	141700	000/161	DRIGHERT	01/01/2019							20 card No. 1	
132,9200 890 116210	118320		30040 6920 940 340 560	34830 8120 8120	158000	Value		116200	116200	116200	TRENDING	02/01/2020		so	so	\$402290	\$1600000		or 1	

# **ASSESSOR INFORMATION - TRACT 5**

		Bean sayor	Legal Across 161,9620 Admin Legal 46,467	Electric dr floats Photos dr floats Designorie dr Etalic Etalic	Site Description Tupography: Level Public Utilizies:	Section & Plat 01 Fouting Number 3.000	District 003	PARCEL HUMBER 91-83-91-000-000,500-003 Ferenc Parcel Humber Property Address 110 HORTH Heighporned 910103 CASE THE Property Class 189 Agra Other agricultural use TAXING DISTRICT INFOSMATION Jurisdiction 91 MHITE Area 002 CASE	91-82-01-000-000,500-003
			TITLYBEL TAND  ALTITYBE TAND  ALTITY				CASS PIONES	AHILE CYCL	
Taron  Furce  #1 co #1 co #3 co #3 co #4 c	SVEN	ddng	And 1.6990 And 2.4700 And 3.0700	Rolling Massing Soil to Atroage -oit Atroage Actual Effective Frontage Frontage	T 154	Appruism Value B 800	Assessment Your 03/01/2014	AGRICULTURAI	Midwest Farms Llc
TANCEL TAX VALUE	WEAGURED ACREAGE	Supplemental Cards	0000110011000 0000110000 0000110000	Tablo Prod. Factor  -OB Prod. Factor  Firector  Firector	154700 153800 900 154700	153800 14.	\$102/10/20		IIO NORTH
No. 1400 Average True Tak Value!  1.6950 TRUE TAX VALUE FRANKADE  0.9160 Clossific Land Total  Remonstried Value  14.3530 Encess Acrospe Value  16.6460			1240.00 1240.00 1240.00 1240.00 1240.00 1306.00 1240.00 1552.00 1240.00 1552.00 1240.00 1552.00 1240.00 1552.00 1240.00 1652.00 1240.00 1652.00	DATA AND CALCULATIONS  Date "Officer Extended Value		138861	/2017	STER OF OWNERSHIP  DUICE  DUIC	
Reasured Actuage Avoruge True Tak Value/Acte TAK VALUE FABULAUD Cloasified Land Total Remeatris) Value Encris Actuage Value Encris Actuage Value TOTAL LAND VALUE	THUS THE VALUE	Carry demand the Carry	100 - 1001 1001 - 1001 1001 - 1001 1001 - 1001 1001 - 1001 1001 - 1001 1001 - 1001	In Clayney Ewettar	120800 117000 120800 117000 120800 117000	73EUDING 120800 117000	01/01/2018 8102/10/10	Printed 09/03/2020 card sto. 1 70/10/10/146 70/10/19/29 604, 19/31 0044, 19/31 0044, 19/31	
05096 8107 8107	96660		1996 43190 4810 26280 1940 2770 190 190	Value	96100 96100 96100	00196 96100	01/01/2020	\$1999522 \$1696000 \$40250 \$0	199

# **ASSESSOR INFORMATION - TRACT 5**

		PHYSICAL CHARACTERISTICS
	SPECIAL FEATURES Description Value	
Date Collector/Date	Den Ct	Ą
Appraiser/Osco	SUMMERT SUMMERT STATE Treat Cond Const Year Cond	IMPROVEMENT DATA
Mslighborhood	Base IX	
Supplemental Carda	PROVENTS  Feat- Adj Size of Computed Thyrothetat a urus Raise Arca Value Depr Depr Adj Comp	210 x081
	Water 1 30	Eropeity Class

# TAX INFORMATION

## **TAX INFORMATION - TRACTS 1 & 2**

Property Tax System

09/01/2020 02:57 PM by displace1

Page 1

Midwest Farms, LLC		Property Class/Description 100 - AGRICULTURAL - VACANT LAND	- VACANT LAS	6		S 1/2 8 28 1w 295.453a	
Mailing Address		Property Address					
		900 W Royal Center IN 45978				Section: 0006 Township: 0026 Range: 1w	Parcel Acros: 295,453 Lot Number: Block/Sudiv:
Contract Buyer(s) of Record		Contract Mailing Address	ress			Contract Notes	
Send Bill to Contract Buyer:							
Assessed Values -		Billing Information —				Balanca Due	
Assd Land Value:	474,300	The same of the sa	Tax Bill	Adjustments	Balance	Tax & Penalty:	9 670 3
Assd improvements:	0	Spring Tax:	4,335,18	0.00	4,335.18	Other Assessments (+):	1.403.26
HMST Land Value:	0	Spring Penalty:	0.00	0.00	0.00	Fees (+):	0.00
HMST Improvements:	0	Spring Annual:	0.00	0.00	0.00	Subtotal:	
Non-HMST Land Value:	474,300	Fall Penalty:	4,335.18	0.00	4,335.18	Receipts:	10,073.62
	c	Fall Annual:	0,00	0.00	0.00	Total Due:	0.00
Total Exemptions/Deductions:	474,300	Delg NTS Taxe	0.00	0.00	0.00	Surplus Transfer:	0.00
Net Assessment	474,300	Delq TS Tax:	0.00	0.00	0.00	Account Balance:	0.00
		Delq TS Pen:	0.00	0.00	0,00		
Exemptions/Deductions		Other Assess:	1,403,26	0.00	1,403.26	To Whom Bill Was Sent -	
Description	Amount	Advert Fee:	0.00	0.00	0.00	Midwest Farms, LLC	
		Tax Sale Fee:	0.00	0.00	0.00		
	1	NSF Fee:	0.00	0.00	0,00	E-mail:	
		LIT Credits:	1,676.50	0.00	1,67E.50	Mtg Comp:	
		Circuit Breaker:	0.00	0.00	0.00		
		Over 65 CB:	0.00	0.00	0.00	Owner(s) of Record Payable 2022 Midwest Farms, LLC	le 2022

Property Profile Report for Property ID 1758 / Parcel Nbr 09-04-08-700-005.000-003 Payable 2020

Cass

### **TAX INFORMATION - TRACTS 1 & 2**

Property Tax System

09/01/2020 02:57 PM by daphne1

Page 1

Property Profile Report for Property ID 1962 / Parcel Nbr 09-04-17-500-011,000-003 Payable 2020

Cass

Midwest Farms, LLC		Property Class/Description	- VACANT LA	6		Legal Description Pt N 1/2 17 28 1w 55.7668	
Mailing Address		Property Address				Legal Information	
		1050 W Royal Center IN 46978				Section: 0017 Township: 0028 Range: 1W	Parcel Acres: 55,766 Lot Number: Block/Sudiv:
Contract Buyer(s) of Record		- Contract Mailing Address	ress			Contract Notes	
Send Bill to Contract Buyer:							
Assessed Values		- Billing Information -				- Balance Due	
Assd Land Value:	81,800	The second second	Tax Bill	Adjustments	Balance	Tax & Penalty:	1,495.32
Assd improvements:	0	Spring Tax:	747.66	0.00	747.66	Other Assessments (+):	152,88
HMST Land Value:	0	Spring Penalty:	0.00	0.00	0.00	Fees (+):	0,00
HMST Improvements:	0	Spring Annual:	0.00	0.00	0.00	Subtotal:	1.648.18
Non-HMST Land Value:	81,800	Fall Tax:	747.66	0.00	747.66	Receipts:	1,648.18
Non-HMST Improvements:	0	Fall Angualt	0,00	0.00	0.00	Total Due:	0.00
Total Assd Value:	81,800	Delq NTS Tax:	0.00	0.00	0,00	Surplus Transfer:	0,00
Total Exemptions/Deductions:	0	Delq NTS Pen:	0.00	0,00	0,00	Account Balance	000
Net Assessment:	81,800	Delq TS Tax:	0.00	0,00	0.00	Proceeding Designation.	and a
		Delg TS Pen:	0.00	0.00	0.00		
- Exemptions/Deductions		Other Assess:	152.86	0,00	152.86	To Whom Bill Was Sort -	
Description	Amount	Advert Fee:	0.00	0.00	0.00	Midwest Farms, LLC	
		Tax Sale Fee:	0,00	0.00	0.00		
		NSF Fee:	0.00	0.00	0.00	E-mail:	
		LIT Credits:	289.14	0.00	289 14	Mtg Comp:	
		Circuit Breaker:	0.00	0.00	0.00		
		Over 65 CB:	0.00	0.00	0.00	Owner(s) of Record Payable 2022 Midwest Farms, LLC	Sie 2022

Property Profile Report for Property ID 1745 / Parcel Nbr 09-04-06-400-004.000-003 Payable 2020

	Midwest Farms LLC						
2022	Owner(s) of Record Payable 2022 -	0,00	0.00	0,00	Over 65 CB:		
		0.00	0.00	0.00	Circuit Breaker:		
	Mtg Comp:	338.27	0.00	338.27	LIT Credits:		
	E-mail:	0,00	0.00	0,00	NSF Fee:		
		0.00	0.00	0,00	Tax Sale Fee:		
	Midwest Farms LLC	0.00	0.00	0.00	Advert Fee:	Amount	ermout pour i
	To Whom Bill Was Sent	136,00	0.00	136.00	Other Assess:		Description Personnel Pers
		0.00	0.00	0,00	Delq TS Pen:		n de la constant de l
0,00	Account Balance:	0.00	0.00	0.00	Delq TS Tax:	95,700	Net Assessment:
		0.00	0.00	0,00	Delq NTS Pen	6	Toma town personal actual control.
0.00	Surplus Transfer.	0,00	0.00	0.00	Delq NTS Tax:	00,700	Total Exemptions/Deductions
0,00	Total Due:	0,00	0.00	0.00	Fall Annual:	95 700	Total Assd Value:
1,885.44	Receipts:	0.00	0.00	0.00	Fall Penalty:	0	Non-HMST Improvements:
1,885,44	Subtocan	874.72	0,00	874.72	Fall Tax;	95,700	Non-HMST Land Value:
1 222	Cultivatel:	0.00	0.00	0,00	Spring Annual:	0	HMST Improvements:
0,00	Fees (+):	0.00	0.00	0.00	Spring Penalty:	0	HMST Land Value:
136.00	Other Assessments (+):	874.72	0.00	874.72	Spring Tax:	0	Assd improvements:
1,749.44	Tax & Penalty:	Balance	Adjustments	Tax Bill		95,700	Assd Land Value:
	Balance Due				Billing Information -		Assessed Values
							Send Bill to Contract Buyer:
	Contract Notes			ress	Contract Mailing Address		Contract Buyer(s) of Record
Lot Number: Block/Sudiv:	Township: 0028 Range: 1w				Logansport IN 46947		
	Social Done				1000 W		
	Legal Information				Property Address —		Mailing Address
	N 1/2 Se 1/4 6 28 1w 80a			- VACANT LAND	100 - AGRICULTURAL - VACANT LAND		Midwest Farms LLC
	- I man Description			ription	Property Class/Description		Owner(s) of Record
Status: Active		3 - Boone False	Tax Unit/Description: Government Owned:	Gove	Type: Agricultural	Property Type:	Parcel Number: 09-04-06-400-004-000-003

Property Tax System

09/01/2020 02:55 PM by dapline1

Midwest Farms LLC		Property Class/Description	- VACANT LAN	6		S 1/2 Nw 1/4 6 28 1w 59a	
Mailing Address		Property Address —				Legal Information	
		Cr 1000 N Royal Center IN 48978				Section: 0006 Township: 0028 Range: 1w	Parcel Acres: 59 Lot Number: Block/Sudiv:
Contract Buyer(s) of Record		Contract Mailing Address	ress			- Contract Notes	
Send Bill to Contract Buyer:							
Assessed Values		Billing Information —				Balance Due	
Assd Land Value:	66,300		Tax Bill	Adjustments	Balance	Tax & Penalty:	1,211.98
Assd Improvements:	0	Spring Tax:	805,99	0.00	605.99	Other Assessments (+):	100.30
HMST Land Value:	0	Spring Penalty:	0.00	0,00	0,00	Fees (+):	0.00
HMST Improvements:	0	Spring Annual:	0.00	0,00	0,00	Subtotal:	1,312,28
Non-HMST Land Value:	66,300	Fall Penalty:	0.00	0.00	0.00	Receipts:	1,312.28
The state of the s		Fall Annual:	0.00	0.00	0.00	Total Due:	0.00
Total Exemptions/Deductions:	66,300	Delq NTS Tax:	0.00	0.00	0,00	Surplus Transfer:	0.00
Net Assessment:	66.300	Deig TS Tax:	0.00	0.00	0,00	Account Balance:	0,00
	1	Delg TS Pen:	0,00	0.00	0.00		
Exemplions/Deductions		Other Assess:	100,30	0.00	100.30	To Whom Bill Was Sent -	
Description	Amount	Advert Fee:	0.00	0,00	0.00	Midwest Farms LLC	
		Tax Sale Feet	0,00	0,00	0.00		
1		NSF Fee:	0.00	0.00	0,00	E-mail:	
		LIT Credits:	234,35	0,00	234.35	Mtg Comp:	
		Circuit Breaker:	0,00	0,00	0.00		
		Over 65 CB:	000	0.00	0,00	- Owner(s) of Record Payable 2022 Midwest Farms LLC	ble 2022

Property Profile Report for Property ID 1747 / Parcel Nbr 09-04-06-200-006.000-003 Payable 2020

Property Tax System

09/01/2020 02:54 PM by daphne1

Page 1

Midwest Farms, LLC:		Property Class/Description ————————————————————————————————————	Pacant Las	VD .		Pt N 1/2 NE 1/4 6 28 1w 41-24A	
Walling Address		Cr 1000 N				Section: 0006 Parcel Acres:	Acres: 41.24
		Royal Center IN 46978				Township: 0028 Lot Number: Range: 1w Block/Sudiv:	mbers Sudiv:
Contract Buyer(s) of Record		Contract Mailing Address	600			Contract Notes	
A STATE OF THE STA						Common money	
Send Bill to Contract Buyer:							
Assessed Values		Billing Information —				- Balance Due	
Assd Land Value:	50,400		Tax Bill	Adjustments	Balance	Tax & Penalty:	921.32
Assd Improvements:	0	Spring Tax:	450,66	0.00	460.66	Other Assessments (+):	70.10
HMST Land Value:	0	Spring Penalty:	0.00	0.00	0.00	Fees (+):	0.00
HMST improvements:	0	Spring Annual:	0.00	0.00	0,00	Subtotal	26 120
Non-HMST Land Value:	50,400	Fall Tax:	460.66	0.00	460,66	Receipts	991.42
Non-HMST Improvements:	0	Fall Application	0.00	0.00	0.00	Total Disease	
Total Assd Value:	50,400	Delq NTS Tax:	0.00	0.00	0.00	Surplus Transfer	0.00
lotal exemptions/peductions:	0	Deig NTS Pen:	0.00	0.00	0.00		
Net Assessment:	50,400	Delg TS Tax:	0.00	0.00	0.00	Account Balance:	0.00
		Delq TS Pent	0.00	0.00	0.00		
Exemptions/Deductions		Other Assess:	70,10	0,00	70,10	To Whom Bill Was Sent	
Description	Amount	Advert Fee:	0.00	0.00	0.00	Midwest Farms, LLC	
		Tax Sale Fee:	0.00	0,00	0.00		
		NSF Fee:	0.00	0.00	0,00	E-mail:	
		LIT Credits:	178.15	0.00	178.15	Mtg Comp:	
		Circuit Breaker:	0.00	0.00	0,00	7	
		Over 65 CB:	0.00	0.00	0.00	Owner(s) of Record Payable 2022 — Midwest Farms, LLC	

Property Profile Report for Property ID 8804036 / Parcel Nbr 09-04-06-100-007.002-003 Payable 2020

Midwest Farms LLC		Property Class/Description	- VACANT LAN	ð		Pt NE 1/4 6 28 1W 29.78A	
Mailing Address		- Properly Address -				Legal Information	
		1000 N Royal Center IN 46978				Section: 0005 Township: 0028	Parcel Acres: 29.76 Lot Number:
Contract Buyer(s) of Record		- Contract Mailing Address	ress			Contract Notes	
Send Bill to Contract Buyer:							
Assessed Values -		- Billing Information -				- Balance Due -	
Assd Land Value:	39,400		Tax Bill	Adjustments	Balance	Tax & Penalty:	720.24
Assd improvements:	0	Spring Tax:	360.12	0.00	360.12	Other Assessments (+):	50.60
HMST Land Value:	0	Spring Penalty:	0.00	0.00	0.00	Fees (+);	0.00
HMST improvements:	0	Spring Annual:	0.00	0,00	0.00	Subtotal	770 84
Non-HMST Land Value:	39,400	Fall Tax:	560,12	0.00	360.12	Receipts:	770.84
Non-HMST improvements:	0	Fall Penalty:	0.00	6.66	0.00	* that Price	
Total Assd Value:	39,400	Delq NTS Tax:	0.00	0,00	0.00	Surplus Transfer:	0.00
Total Exemptions/Deductions:	0	Delq NTS Pen:	0.00	0,00	0.00	Account Balance:	
Net Assessment:	39,400	Delq TS Tax:	0.00	0,00	0.00	Oweding Continue.	0,000
		Delq TS Pen:	0.00	0.00	0.00		
Exemptions/Deductions	7	Other Assess:	50.60	0,00	50.60	To Whom Bill Was Sent -	
Description	Amount	Advert Fee:	0.00	0.00	0.00	Midwest Farms LLC	
		Tax Sale Fee:	0.00	0.00	0.00		
		NSF Fee:	0.00	0.00	0.00	E-mail:	
		LIT Credits:	139.27	0,00	139.27	Mtg Comp:	
		Circuit Breaker:	0.00	0.00	0.00		
		Over 65 CB:	0.00	0,00	0.00	Owner(s) of Record Payable 2022	2022

Property Profile Report for Property ID 3719439 / Parcel Nbr 09-04-06-100-005.001-003 Payable 2020

09/01/2020 02:53 PM by daphne1

Property Tax System

Tax ID Number: 003-02-006-005

Property Profile Report for Property ID 1746 / Parcel Nbr 09-04-06-100-005,000-003 Payable 2020

Tax Unit/Description: 3 - Boone

Property Tax System

09/01/2020 02:53 PM by daphne1

- Owner(s) of Record		- Property Class/Description	VACANT LANE	0		S 1/2 Ne 1/4 6 28 1w 50.24A	*
- Mailing Address		- Property Address 1000 W Logansport IN 46947				Legal Information ————————————————————————————————————	Parcel Acres: 50.24 Lot Number: Block/Sudiv:
- Contract Buyer(s) of Record -		Contract Mailing Address	G.			- Contract Notes	
Assessed Values		Billing Information —				-Balance Due -	
Assd Land Value:	58,000		Tax Bill	Adjustments	Balance	Tax & Penalty:	1,243,06
Assd Improvements:	0	Spring Tax:	621.53	0.00	621.53	Other Assessments (+):	85 40
HMST Land Value:	o	Spring Penalty:	0.00	0,00	0,00	Fees (+):	0,00
HMST Improvements:	58,000	Fall Tax:	621.53	0.00	621.53	Subtotal:	1,328.46
Non-HMST Improvements:	0	Fall Penalty:	0.00	0.00	0.00	neceipus:	1,520,1
The same of the sa	2000	Fall Annual:	0.00	0.00	0.00	Total Due:	0,00
Total Exemptions/Deductions:	000,88	Delq NTS Tax:	0.00	0.00	0.00	Surplus Transfer:	0.00
Not Assessment	88,000	Delq IS Tax:	0.00	0.00	0.00	Account Balance:	0.00
	Sandas	Delq TS Pen:	0.00	0.00	0,00		
- Exemptions/Deductions -		Other Assess:	85.40	0.00	85,40	To Whom Bill Was Sent -	
Description	Amount	Advert Fee:	9.00	0.00	0,00	Midwest Farms, LLC	
		Tax Sale Fee:	0.00	0,00	0,00		
	9	NSF Fee:	0,00	0.00	0,00	E-mail:	
		LIT Credits:	240.36	0.00	240,36	Mtg Comp:	
		Circuit Breaker:	0,00	0.00	0.00		
		Over 65 CB:	0,00	0.00	0.00	- Owner(s) of Record Payable 2022 Midwest Farms, LLC	able 2022

Property Tax System

09/01/2020 02:54 PM by daphne1

Page 1

Midwest Famis LLC	1	Property Class/Description  199 - AGRICULTURAL - OTHER AGRICULTURAL USE	OTHER AGR	IGULTURAL USE		Pt NE 1/4 6 28 1W 4.48A
- Mailing Address		Property Address —				Legal Information —
		10503 W 1000 N Royal Center IN 45978				Section: 0006 Township: 0028 Range: 1w
Contract Buyer(s) of Record		Contract Mailing Address	lress -			- Contract Notes
Send Bill to Contract Buyer:						
Assessed Values -		Billing Information —				- Balance Due
Assd Land Value:	4,000		Tax Bill	Adjustments	Balance	Tax & Penalty:
Assd improvements:	58,400	Spring Tax:	570.34	0.00	570.34	Other Assessments (+):
HMST Land Value:	0	Spring Penalty:	0.00	0.00	0,00	Fees (+):
HMST improvements:	0	Spring Annual:	0,00	0.00	0.00	Subtotal:
Non-HMST Land Value:	4,000	Fall Tax:	570.34	0,00	570.34	Receipts
Non-HMST Improvements:	58,400	Fall Penalty:	0.00	0.00	0.00	
Total Assd Value:	62.400	Fall Annual:	0.00	0.00	0.00	Total Due:
Total Exemptions/Deductions:	0	Delq NTS Tax:	0.00	0.00	0.00	Surplus Transfer:
Net Assessment:	62,400	Dolg TS Tax:	0.00	0.00	0.00	Account Balance:
		Deig TS Pen:	0.00	0.00	0.00	
Exemptions/Deductions		Other Assess:	7.62	0.00	7.62	To Whom Bill Was Sent -
Description	Amount	Advert Fee:	0.00	0.00	0.00	Midwest Farms LLC
		Tax Sale Fee:	0.00	0.00	0.00	
		NSF Fee:	0.00	0.00	0.00	E-mailt
		LIT Credits:	220.57	0,00	220.57	Mtg Comp:
		Circuit Breaker:	0.00	0.00	0,00	
		Over 65 CB:	0.00	0.00	0.00	Owner(s) of Record Payable 2022

Property Profile Report for Property ID 3719425 / Parcel Nbr 09-04-06-100-007,001-003 Payable 2020

Property Tax System

09/01/2020 02:55 PM by daphnet

Page 1

Property Profile Report for Property ID 1750 / Parcel Nbr 09-04-06-200-009.000-003 Payable 2020

Property Tax System

09/01/2020 02:56 PM by daphne1

Page 1

- Owner(s) of Record		Property Class/Description ————————————————————————————————————	VACANT LAN	ō		N 1/2 Sw 1/4 6 28 1w 59a	
- Mailing Address		Property Address -				Legal Information	
		Cr 1000 N Logansport IN 46947				Section: 0006 Parcel Acres: Township: 0028 Lot Number: Range: 1w Block/Sudiv:	X 7 89
- Contract Buyer(s) of Record		Contract Mailing Address	ress			Contract Notes	
Assessed Values		Billing Information —				Balance Due	
Assd Land Value:	30,700	The same of the same of	Tax Bill	Adjustments	Balance	Tax & Penalty:	561.20
Assd Improvements:	0	Spring Tax:	280.60	0.00	280.60	Other Assessments (+):	100.30
HMST Land Value:	0	Spring Penalty:	0.00	0.00	0,00	Fees (+):	0.00
HMST Improvements:	0	Spring Annual:	0.00	0.00	0.00	Subtotal:	661.50
Non-HMST Land Value:	30,700	Fall Penalty:	0.00	0.00	280,00	Receipts:	661.50
Tonring improvements.		Fall Annual:	0.00	0.00	0.00	Total Due:	0.00
Total Exemptions/Deductions:	0,700	Delq NTS Tax:	0.00	0,00	0.00	Surplus Transfer:	0.00
Net Assessment:	30,700	Delq TS Tax:	0.00	0.00	0.00	Account balance:	0.00
Exemptions/Deductions		Other Assess:	100.30	0.00	100.30	To Whom Bill Was Sent	
Description	Amount	Advert Feet	0.00	0.00	0.00	Midwest Farms LLC	
	Ì	Tax Sale Fee:	0.00	0.00	0.00		
		NSF Fee:	0.00	0.00	0,00	E-mail:	
		LIT Credits:	108,51	0.00	108.51	Mtg Comp:	
		Circuit Breaker:	0.00	0.00	0.00		
		Over 65 CB:	0.00	0.00	0.00	Owner(s) of Record Payable 2022 —————————————————————————————————	

Property Profile Report for Property ID 1749 / Parcel Nbr 09-04-06-300-008.000-003 Payable 2020

Cass

### **TAX INFORMATION - TRACT 5**

	94
	u
	-
	ο.
	77
	×
	132
	_
-	-
	Property Profile Report for
	-
	u
	7
	0
	A.
	=
	m
	100
	77
	~
- 4	77
	=
	u
	_
	*
	-
	0
	-
	2
	TO
	-
	o.
	$\simeq$
	U
	rto.
	-
	+
	-
	=
	o
	30
	0
	=
	-
	-
	R.I
	-
	=
	-
	-
	P
	P
	Pa
	Pare
	Parc
	Parce
	Parcel
	Parcel
	Parcel N
	Parcel No
	Parcel Nbr
	Parcel Nbr
	Parcel Nbr 9
	Parcel Nbr 91
Section of the sectio	Parcel Nbr 91-
AND THE PERSON NAMED IN COLUMN	Parcel Nbr 91-8
	Parcel Nbr 91-82
	Parcel Nbr 91-82
	Parcel Nbr 91-82-
	Parcel Nbr 91-82-0
A STATE OF THE PARTY OF THE PAR	Parcel Nbr 91-82-01
The second secon	Parcel Nbr 91-82-01-
	Parcel Nbr 91-82-01-0
	Parcel Nbr 91-82-01-00
	Parcel Nbr 91-82-01-000
	Parcel Nbr 91-82-01-000-
	Parcel Nbr 91-82-01-000-0
A STATE OF THE STA	Parcel Nbr 91-82-01-000-00
The second secon	Parcel Nbr 91-82-01-000-00
	Parcel Nbr 91-82-01-000-000
	Parcel Nbr 91-82-01-000-000.
	Parcel Nbr 91-82-01-000-000.6
	Parcel Nbr 91-82-01-000-000.60
	Parcel Nbr 91-82-01-000-000.600
The second secon	Parcel Nbr 91-82-01-000-000.600-
	Parcel Nbr 91-82-01-000-000.600-0
	Parcel Nbr 91-82-01-000-000.600-00
	Parcel Nbr 91-82-01-000-000.600-00
The second of th	Parcel Nbr 91-82-01-000-000.600-003
	Parcel Nbr 91-82-01-000-000.500-003
	Parcel Nbr 91-82-01-000-000.600-003 P
The second secon	Parcel Nbr 91-82-01-000-000.600-003 Pa
	Parcel Nbr 91-82-01-000-000.500-003 Pay
The second secon	Parcel Nbr 91-82-01-000-000.500-003 Pay
	Parcel Nbr 91-82-01-000-000.600-003 Paya
	Parcel Nbr 91-82-01-000-000.600-003 Payab
	Parcel Nbr 91-82-01-000-000.500-003 Payabl
	Parcel Nbr 91-82-01-000-000.600-003 Payable
The second of th	Parcel Nbr 91-82-01-000-000.600-003 Payable
	Parcel Nbr 91-82-01-000-000.500-003 Payable 2
Control of the Contro	Parcel Nbr 91-82-01-000-000.600-003 Payable 20
	Parcel Nbr 91-82-01-000-000.600-003 Payable 202
A CONTRACTOR OF THE STATE OF TH	Parcel Nbr 91-82-01-000-000.500-003 Payable 2021
Control of the Contro	Report for Property ID 1091210 / Parcel Nbr 91-82-01-000-000,500-003 Payable 2020

Owner(s) of Record		- Property Class/Description	ption			Legal Description	0
rail/raides polition riv		TOTAL TOTAL STREET, ST	Total Control	į		7000	
Mailing Address		Property Address —				Legal Information	
		1100 North Royal Center IN 48978				Section: 01 Township: 28N Range: 02	Parcel Acres: 132.92 Lot Number: Block/Sudiv:
Contract Buyer(s) of Record		Contract Mailing Address	ress			Contract Notes	
Send Bill to Contract Buyer:							
Assessed Values		Eilling Information —				Ralance Due	
Assd Land Value:	141,700		Tax Bill	Adjustments	Balance	Tax & Penalty:	2,004,76
Assd Improvements:	0	Spring Tax:	1,002.38	0.00	1,002.38	Other Assessments (+):	259.90
HMST Land Value:	d	Spring Penalty:	0.00	0,00	0,00	rees (+):	0,00
HMST improvements:	0	Fall Tax:	1.002,38	0,00	1,002,38	Subtotal:	2,264.66
Non-IMST Improvements	000,000	Fall Penalty:	0.00	0.00	0,00	Receipts:	2,294,00
Month in the Comment	-	Fall Annual:	0.00	0,00	0.00	Total Due:	0.00
Total Assd Value: Total Exemptions/Deductions:	141,700	Delq NTS Tax:	0.00	0.00	0.00	Surplus Transfer:	0.00
NAT Assessment	141.700	Delq TS Tax:	0.00	0.00	0,00	Account Balance:	00.0
		Delq TS Pen:	0.00	0,00	0,00		
- Exemplions/Deductions		Other Assess:	259.90	0.00	259.90	To Whom Bill Was Sent -	
Description	Amount	Advert Fee:	0.00	0.00	0,00	Midwest Fame Lic	
		Tax Sale Fee:	0.00	0.00	0.00		
		NSF Fee:	0.00	0,00	0,00	E-mail:	
		LIT Credits:	0.00	0.00	0.00	Mtg Comp:	
		Over 65 CB:	0.00	0.00	0,00	Owner(s) of Record Payable 2022	ble 2022

Page 1

### TAX INFORMATION - TRACT 5

Parcel Number: 91-82-01-000-000.500-003 Tax ID Number: 002-08460-00 Properly Profile Report for Property ID 1091208 / Parcel Nbr 91-82-01-000-000.500-003 Payable 2020 Send Bill to Contract Buyer: Midwest Farms Lic Assd Improvements: Assd Land Value: Non-HMST Improvements: HMST Improvements: HMST Land Value: Non-HMST Land Value: Assessed Values Owner(s) of Record **Mailing Address** Contract Buyer(s) of Record -117,000 117,000 Property Type: Tax Type: Property Class/Description Spring Penalty 199 - AGRICULTURAL - OTHER AGRICULTURAL USE Fall Penalty: Fall Tax: Spring Annual Spring Tax: Billing Information Contract Mailing Address Royal Center IN 46978-7014 TIDE North St Property Address Agricultural Real Tax Bill 827.66 827,66 0:00 0.00 0.00 Government Owned: Tax Unit/Description: Adjustments 0.00 0.00 0.00 0.00 0.00 False 3 - Cass Township Pigneer Regional Balance **827.66** 827.66 0.00 0.00 0.00 Range: Section: E/S NW 1-28-2 96.96 622 736 Subtotal: Other Assessments (+): Tax & Penalty: Balance Due Contract Notes Township: Legal Information Legal Description Receipts: Fees (+) 28N 93 8 Lot Number: Parcel Acres: Status: Active 96,96 1,889,70 1,889.70 1,655.32 234.38 0.00 White

Property Tax System

Description

Amount

Other Assess Advert Fee:

Tax Sale Fee:

Exemptions/Deductions

Total Exemptions/Deductions:

Total Assd Value:

Net Assessment:

117,000

Fall Annual:
Delq NTS Tax:
Delq NTS Pen
Delq TS Tax:

0.00

0.00

Surplus Transfer:

0.00

0.00

Account Balance:

Total Due:

0.00

Delq TS Pen:

234.35

0,00

0.00

234.38

To Whom Bill Was Sent Midwest Farms Llc 117,000

09/04/2020 10:13 AM by jarmstrong2

Page 1

NSF Fee: LIT Credits: Circuit Breaker: Over 65 CB:

0.00

0.00

0.00

Mtg Comp

0.00

Midwest Farms Lic

Owner(s) of Record Payable 2022

0,00

0000

0.00

000

0,00




























#### SCHRADER REAL ESTATE & AUCTION CO., INC. 950 N. Liberty Dr., Columbia City, IN 46725 260-244-7606 or 800-451-2709 SchraderAuction.com

