
# Enid Area and Auction Pasture • Tillable • Homesites

# INFORMATION BOOK

160 deres

Offered in 5 Tracts

Tuesday, October 24 • 6pm





405.332.5505 4% Buyer's Premium www.SchraderAuction.com

Predominantly Kirkland Pawhuska Soils
 Rural Water Lines on East & South

• 3 Miles Southeast of Downtown Enid

#### **DISCLAIMER:**

This information booklet includes information obtained or derived from third-party sources. Although believed to be accurate and from reliable sources, such information is subject to verification and is not intended as a substitute for a prospective buyer's independent review and investigation of the property. Prospective buyers are responsible for completing their own due diligence.

THIS PROPERTY IS OFFERED "AS IS, WHERE IS". NO WARRANTY OR REPRESENTATION, STATED OR IMPLIED, IS MADE CONCERNING THE PROPERTY. Without limiting the foregoing, Owner and Auction Company and their respective agents and representatives, assume no liability for (and disclaim any and all promises, representations and warranties with respect to) the information and reports contained herein.



#### **SCHRADER REAL ESTATE & AUCTION CO., INC.**

950 N. Liberty Dr., Columbia City, IN 46725 260-244-7606 or 800-451-2709 SchraderAuction.com

#### **TERMS & CONDITIONS:**

**PROCEDURE:** Tracts 1 through 5 will be offered in individual tracts, in any combination of these tracts, or as a total unit per auction date & time. There will be open bidding on all tracts & combinations during the auction as determined by the Auctioneer. Bids on tracts, tract combinations & the total property may compete. The property will be sold in the manner resulting in the highest total sale price.

**BUYER'S PREMIUM:** The purchase price will be the bid amount plus a 4% buyer's premium.

**DOWN PAYMENT:** 10% of the total contract purchase price will be due as a down payment on the day of auction, w/ the balance due in cash at closing. The down payment may be made in the form of cashier's check, personal check, or corporate check. YOUR BIDDING IS NOT CONDITIONAL UPON FINANCING, SO BE SURE YOU HAVE ARRANGED FINANCING, IF NEEDED, & ARE CAPABLE OF PAYING CASH AT CLOSING.

**APPROVAL OF BID PRICES:** All successful bidders will be required to enter into purchase agreements at the auction site immediately following the close of the auction. The auction bids are subject to the acceptance or rejection by the Seller.

**DEED:** Seller shall be obligated only to convey a merchantable title by Warranty Deed or an appropriate form of Fiduciary Deed, as applicable.

**EVIDENCE OF TITLE:** Seller agrees to make available to bidder a preliminary title insurance commitment to review prior to auction. The cost of title insurance, if the buyer(s) elects to purchase the title insurance policy, will be the responsibility of the buyer(s). Seller agrees to provide merchantable title to the property subject to matters of record, general conditions of title, & similar related matters. All tracts sold "AS-IS".

**CLOSING:** The closing shall take place 45 days after the auction or as soon thereafter as applicable closing documents are completed by Seller.

**POSSESSION:** Possession of Auction Tracts 1-4 shall be at closing, current tenant will retain possession of Tract 5 until December 31st, 2023.

**REAL ESTATE TAXES:** 2023 taxes shall be prorated to the date of closing. **MINERALS:** Seller specifically excepts & reserves all minerals, including without limitation, oil, gas, coal, coalbed methane, & all other hydrocarbons, lignite, & all metallic minerals, etc., if any, associated w/ the referenced real estate, & the term "Property" shall not include any mineral rights.

**ACREAGE & TRACTS:** All acreages & dimensions are approximate & have been estimated based on current legal descriptions, property tax records and/or aerial photos. Any corrections, additions, or deletions will be made known prior to the auction.

**AGENCY:** Schrader Real Estate & Auction Company, Inc. & their representatives are exclusive agents of the Seller.

**DISCLAIMER & ABSENCE OF WARRANTIES:** All information contained in this brochure & all related materials are subject to the terms & conditions outlined in the Purchase Agreement. The property is being sold on an "AS IS, WHERE IS" basis, & no warranty or representation, either expressed or implied, concerning the property is made by the Seller or the Auction Company. All sketches & dimensions in the brochure are approximate. Each potential bidder is responsible for conducting his or her own independent inspections, investigations, inquiries, & due diligence concerning the property. The information contained in this brochure is subject to verification by all parties relying on it. No liability for its accuracy, errors, or omissions is assumed by the Seller or the Auction Company. Conduct of the auction & increments of bidding are at the direction & discretion of the Auctioneer. The Seller & Selling Agents reserve the right to preclude any person from bidding if there is any question as to the person's credentials, fitness, etc. All decisions of the Auctioneer are final. ANY ANNOUNCEMENTS MADE THE DAY OF THE SALE TAKE PRECEDENCE OVER PRINTED MATERIAL OR ANY OTHER ORAL STATEMENTS MADE.

**NEW DATE, CORRECTIONS & CHANGES:** Please arrive prior to scheduled auction time to inspect any changes or additions to the property information.

# **BOOKLET INDEX**

<ul> <li>REGISTRATION FORMS</li> </ul>	PAGE 4
<ul> <li>LOCATION &amp; TRACT MAPS</li> </ul>	PAGE 9
• SOILS MAP	PAGE 13
• TOPOGRAPHY MAP	PAGE 15
• TAX STATEMENTS	PAGE 17
• PHOTOS	PAGE 19



# **REGISTRATION FORMS**

#### **BIDDER PRE-REGISTRATION FORM**

#### TUESDAY, OCTOBER 24, 2023 160± ACRES – ENID, OKLAHOMA

For pre-registration, this form must be received at Schrader Real Estate and Auction Company, Inc., P.O. Box 508, Columbia City, IN, 46725,

Email to <u>auctions@schraderauction.com</u> or <u>brent@schraderauction.com</u> no later than Tuesday, October 17, 2023.

Otherwise, registration available onsite prior to the auction.

#### BIDDER INFORMATION (FOR OFFICE USE ONLY) Bidder # Address City/State/Zip \_\_\_\_ **Telephone:** (Res) \_\_\_\_\_\_ (Office) \_\_\_\_\_ My Interest is in Tract or Tracts # **BANKING INFORMATION** Check to be drawn on: (Bank Name)\_\_\_\_\_ City, State, Zip: Contact: \_\_\_\_\_ Phone No: \_\_\_\_ HOW DID YOU HEAR ABOUT THIS AUCTION? $\square$ Brochure $\square$ Newspaper $\square$ Signs $\square$ Internet $\square$ Radio $\square$ TV $\square$ Friend □ Other \_\_\_\_\_ WOULD YOU LIKE TO BE NOTIFIED OF FUTURE AUCTIONS? ☐ Regular Mail ☐ E-Mail E-Mail address: $\Box$ Tillable $\Box$ Pasture $\square$ Ranch $\square$ Timber ☐ Recreational ☐ Building Sites What states are you interested in?\_\_\_\_\_ Note: If you will be bidding for a partnership, corporation or other entity, you must bring documentation with you to the auction which authorizes you to bid and sign a Purchase Agreement on behalf of that entity. I hereby agree to comply with terms of this sale including, but not limited to, paying all applicable buyer's premiums, and signing and performing in accordance with the contract if I am the successful bidder. Schrader Real Estate and Auction Company, Inc. represents the Seller in this transaction. Signature: \_\_\_\_\_\_ Date: \_\_\_\_\_

#### Online Auction Bidder Registration 160± Acres • Garfield County, Oklahoma Tuesday, October 24, 2023

This form and deposit are only required if you cannot attend the auction and wish to bid remotely through our online bidding system.

This registration form is for the auction listed above only. The person signing this form is personally responsible for any bids placed on the auction site, whether bidding on behalf of their personal account or on behalf of a corporation or other third party. If you are bidding on behalf of a third party, you are responsible for obtaining the necessary documentation authorizing you to bid on behalf of the third party. Schrader Real Estate and Auction Co., Inc. will look to the herein registered bidder for performance on any bid placed on this auction if you are the successful high bidder.

As the registered bidder, I hereby agree to the following statements:

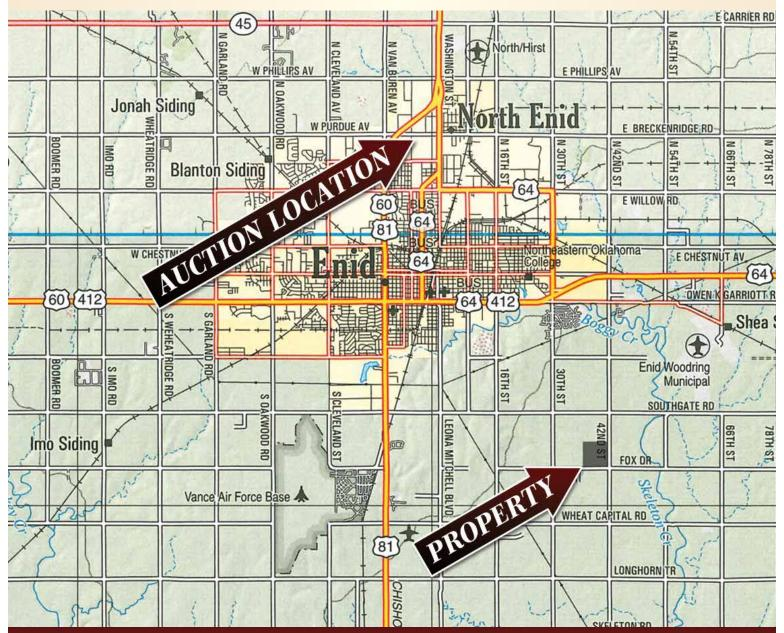
1.	My name and physical address is as follows:
	My phone number is:
2.	I have received the Real Estate Bidder's Package for the auction being held on Tuesday, October 24, 2023 at 6:00 PM. (CST)
3.	I have read the information contained in the Real Estate Bidder's Package as mailed to me or by reading the documents on the website (www.schraderauction.com) and understand what I have read.
4.	I hereby agree to comply with all terms of this sale, including paying all applicable buyer's premiums, and signing and performing in accordance with the Real Estate Purchase Agreement if I am the successful bidder.
5.	I understand that Schrader Real Estate and Auction Co., Inc. represent the Seller in this transaction.
6.	I am placing a deposit with Schrader Real Estate and Auction Co., Inc. Escrow in the amount of \$ I understand that the maximum bid or combination of bids I place may not exceed an amount equal to ten times the amount of my deposit. My deposit is being conveyed herewith in the form of a cashier's check payable to Schrader Real Estate and Auction, Co., Inc. Escrow or via wire transfer to the escrow account of Schrader Real Estate and Auction, Co., Inc. per the instructions below. I understand that my deposit money will be returned in full via wire transfer on the next business day if I am not the successful high bidder on any tract or combination of tracts.
	Schrader Real Estate & Auction Company, Inc. 950 North Liberty Drive / P.O. Box 508, Columbia City, IN 46725 Phone 260-244-7606; email: auctions@schraderauction.com

For wire instructions please call 1-800-451-2709.

(This for return of your deposit money). My ba	
function as designed on the day of sale. Technical problem occurs and you are not a Schrader Real Estate and Auction Co., Inc., its liable or responsible for any claim of loss, technical failure. I acknowledge that I am acce	Real Estate and Auction Co., Inc., its affiliates, guarantee that the online bidding system will nical problems can and sometimes do occur. If a ble to place your bid during the live auction, a affiliates, partners and vendors will not be held whether actual or potential, as a result of the epting this offer to place bids during a live outcry tending the auction as a personal convenience to
This document and your deposit money must be a Auction Co., Inc. by <b>4:00 PM</b> , <b>Tuesday</b> , <b>October</b> via fax or email to: <b>brent@schraderauction.com</b>	17, 2023. Send your deposit and return this form
I understand and agree to the above statements.	
Registered Bidder's signature	Date
Printed Name	-
This document must be completed in full.	
Upon receipt of this completed form and your dep and password via e-mail. Please confirm your e-ma	
E-mail address of registered bidder:	

# LOCATION & TRACT MAPS

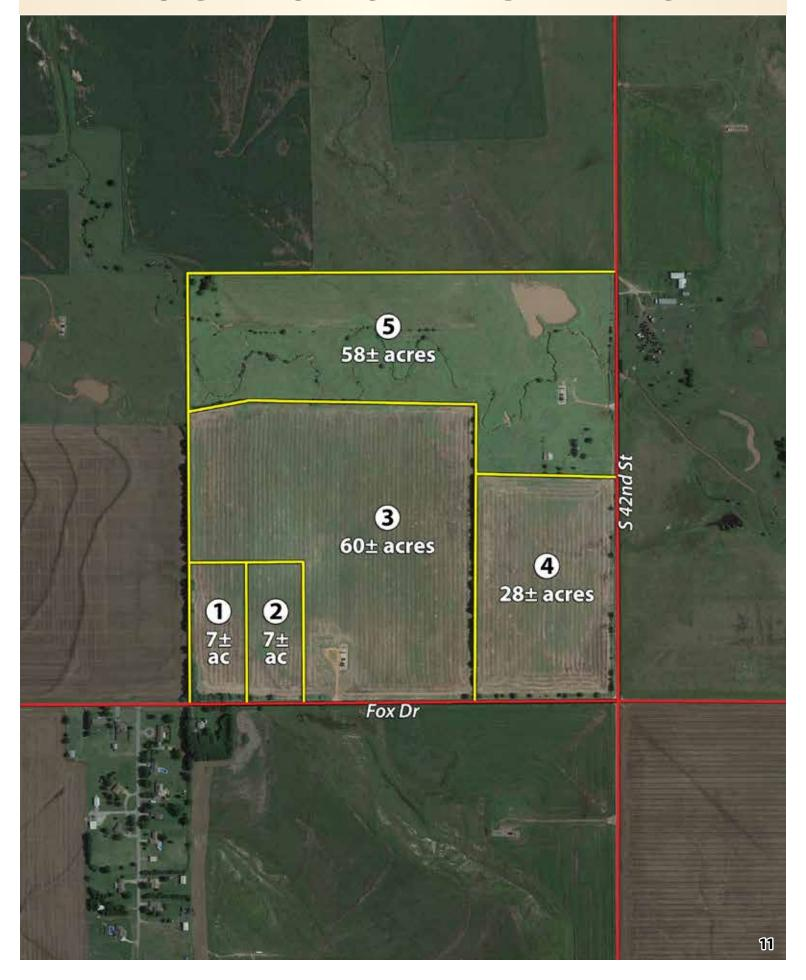
### **LOCATION & TRACT MAPS**



Auction Location: Held at Chisholm Trail Expo Center - 111 W Purdue Ave, Enid, OK 73701 (Held in the Board Room - NE Corner of Arena)

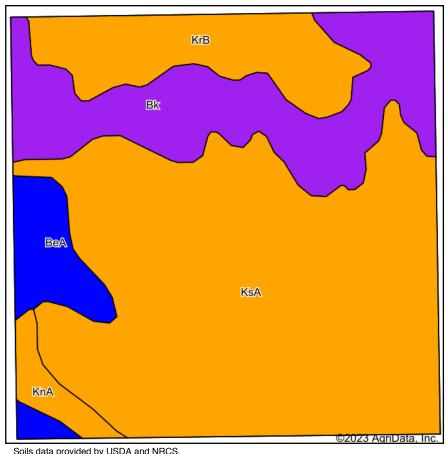
Property Location: Corner of Fox Dr & S 42nd St in Garfield County - Enid, OK

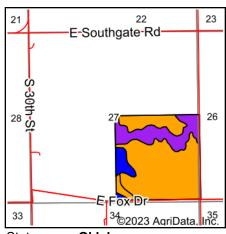
# **LOCATION & TRACT MAPS**



# **SOILS MAP**

### **SURETY SOILS MAP**





State: Oklahoma Garfield County: Location: 27-22N-6W

Township: Enid Acres: 160.3 8/2/2023 Date:







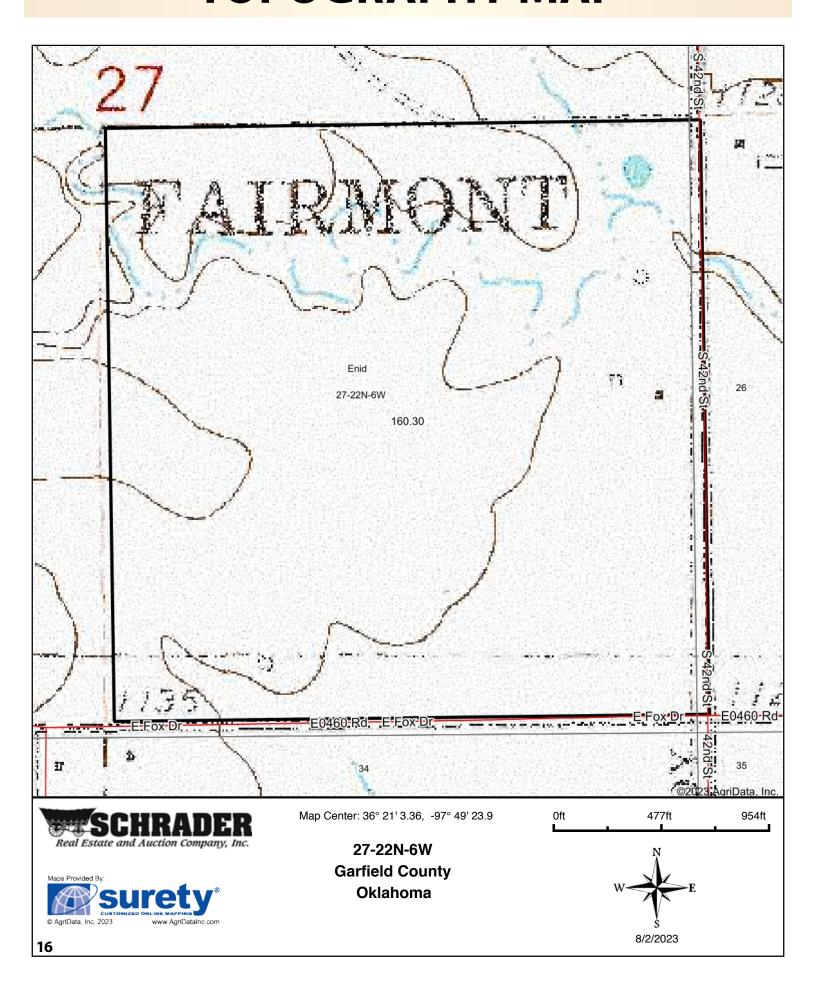
Soils data provided by USDA and NRCS	S.
--------------------------------------	----

Area	Area Symbol: OK047, Soil Area Version: 19														
Code	Soil Description	Acres	Percent of field	Non-Irr Class Legend	Non- Irr Class	Irr Class	Barley Bu	Cotton lint Lbs	Grain sorghum Bu	Improved bermudagrass AUM	Introduced bluestem AUM	Oats Bu	Sorghum hay Tons	Wheat Bu	Wheat grazeout AUM
KsA	Kirkland- Pawhuska complex, 0 to 3 percent slopes	93.82	58.5%		Ills	Ills	2	51	27	4	4	23	3	29	3
Bk	Grainola, Ashport frequently flooded, and Grant soils, 0 to 20 percent slopes	33.20	20.7%		Vle					5	1				
KrB	Kirkland- Renfrow complex, 1 to 3 percent slopes	19.67	12.3%		Ille		12	238	32	4		2		28	
BeA	Bethany silt loam, 0 to 1 percent slopes	9.46	5.9%		lls	lle	2	276	44	5	5	2		31	
KnA	Kirkland silt loam, 0 to 1 percent slopes, cool	4.15	2.6%		IIIs	Ills	4	22	35	4	5	34	5	34	4
•	Weighted Average			l Average	3.56	*-	2.9	75.9	23.2	4.3	3	14.7	1.9	23.1	1.9

 $<sup>^\</sup>star\text{-}$  Irr Class weighted average cannot be calculated on the current soils data due to missing data. Soils data provided by USDA and NRCS.

# **TOPOGRAPHY MAP**

### **TOPOGRAPHY MAP**



# **TAX STATEMENTS**

### TAX STATEMENTS

#### **Tax Roll Inquiry**

#### **Garfield County Treasurer**

**Kevin Postier, Treasurer** 

114 W. Broadway, Room 104 Enid, OK 73701

Phone: 580-237-0246 Fax: 580-548-2460

E-Mail: kpostier@gctreasurer.org



#### **Owner Name and Address**

CURBY-BLAKE FAMILY TRUST %BRENT BLAKE

12660 HILLCREST RD CONDO #3203

**DALLAS TX 73230-0000** 

#### **Taxroll Information**

Tax Year: 2022

Property ID: 0000-27-22N-06W-4-100-00

Location: 4110 S 42 ND ST

School District: R56 RURAL 56 Mills: 89.81

Type of Tax : Real Estate
Tax ID : 233943

#### Legal Description and Other Information:

SE/4 27-22-6 Acres-160 sd-R56 160.00 Acres

Assessed Valuations	Amount	Tax Values	Amount
Land	4695	Base Tax	422.00
Improvements	0	Penalty	0.00
Net Assessed	4695	Fees	0.00
		Payments	422.00
		Total Paid	428.33
		Total Due	0.00

Date	Receipt	Paid With	Payment For	Amount	Paid By
01/25/2023	33303	Other	Penalty	6.33	
01/25/2023	33303	Other	Taxes	422.00	BARBARA BLAKE->814381A4-A93F-45B7-BE3A- 495369







































































#### SCHRADER REAL ESTATE & AUCTION CO., INC.

950 N. Liberty Dr., Columbia City, IN 46725 260-244-7606 or 800-451-2709 SchraderAuction.com





