SIERRA TITLE INSURANCE GUARANTY COMPANY, INC.

SCHEDULE A

Effective Date: August 31, 2023

GF No.: 0003199364

Commitment No. 0003199364, issued September 13, 2023, 08:00 AM

- 1. The policy or policies to be issued are:
 - a. OWNER'S POLICY OF TITLE INSURANCE (Form T-1) (Not applicable for improved one-to-four family residential real estate)

Policy Amount: PROPOSED INSURED:

 TEXAS RESIDENTIAL OWNER'S POLICY OF TITLE INSURANCE ONE-TO-FOUR FAMILY RESIDENCES (Form T-1R)

Policy Amount: \$0.00 PROPOSED INSURED:

c. LOAN POLICY OF TITLE INSURANCE (Form T-2)

Policy Amount: \$0.00 PROPOSED INSURED: , and each successor in ownership of the indebtedness secured by the insured mortgage, except a successor who is an obligor under the provisions of Section 12(c) of the Conditions.

Proposed Borrower:

d. TEXAS SHORT FORM RESIDENTIAL LOAN POLICY OF TITLE INSURANCE (Form T-2R)

Policy Amount: PROPOSED INSURED: Proposed Borrower:

e. LOAN TITLE POLICY BINDER ON INTERIM CONSTRUCTION LOAN (Form T-13)

Binder Amount: PROPOSED INSURED: Proposed Borrower:

f. OTHER

Policy Amount: PROPOSED INSURED:

2. The interest in the land covered by this Commitment is:

Fee Simple

3. Record title to the land on the Effective Date appears to be vested in:

SUMNER FAMILY PARTNERSHIP, LTD.

4. Legal description of land:

The North ten (10) acres of Lot 15, Block 62, **MISSOURI-TEXAS LAND AND IRRIGATION COMPANY SUBDIVISION**, Hidalgo County, Texas, according to the Plat or Map thereof recorded in Volume 1, Page 29, Map Records of Hidalgo County, Texas.

NOTE: The Company is prohibited from insuring the area or quantity of land described herein. Any statement in the above legal description is not a representation that such area or quantity is correct, but is made only for informational and/or identification purposes and does not override or alter the insuring provisions of item two (2) of Schedule B hereof.

SCHEDULE B

Commitment No.: 0003199364

EXCEPTIONS FROM COVERAGE

In addition to the Exclusions and Conditions and Stipulations, your Policy will not cover loss, costs, attorney's fees, and expenses resulting from:

- 1. The following restrictive covenants of record itemized below:
- 2. Any discrepancies, conflicts, or shortages in area or boundary lines, or any encroachments or protrusions, or any overlapping of improvements.
- 3. Homestead or community property or survivorship rights, if any of any spouse of any insured. (Applies to the Owner's Policy only.)
- 4. Any titles or rights asserted by anyone, including, but not limited to, persons, the public, corporations, governments or other entities,
 - a. to tidelands, or lands comprising the shores or beds of navigable or perennial rivers and streams, lakes, bays, gulfs or oceans, or
 - b. to lands beyond the line of the harbor or bulkhead lines as established or changed by any government, or
 - c. to filled-in lands, or artificial islands, or
 - d. to statutory water rights, including riparian rights, or
 - e. to the area extending from the line of mean low tide to the line of vegetation, or the rights of access to that area or easement along and across that area.

(Applies to the Owner's Policy only.)

- 5. Standby fees, taxes and assessments by any taxing authority for the year 2023, and subsequent years; and subsequent taxes and assessments by any taxing authority for prior years due to change in land usage or ownership, but not those taxes or assessments for prior years because of an exemption granted to a previous owner of the property under Section 11.13, Texas Tax Code, or because of improvements not assessed for a previous tax year. (If Texas Short form Residential Loan Policy (T-2R) is issued, that policy will substitute "which become due and payable subsequent to Date of Policy" in lieu of "for the year 2023, and subsequent years.")
- 6. The terms and conditions of the documents creating your interest in the land.
- 7. Materials furnished or labor performed in connection with planned construction before signing and delivering the lien document described in Schedule A, if the land is part of the homestead of the owner. (Applies to the Loan Title Policy Binder on Interim Construction Loan only, and may be deleted if satisfactory evidence is furnished to us before a binder is issued.)
- 8. Liens and leases that affect the title to the land, but that are subordinate to the lien of the insured mortgage. (Applies to Loan Policy (T-2) only.)

SCHEDULE B

(Continued)

- 9. The Exceptions from Coverage and Express Insurance in Schedule B of the Texas Short Form Residential Loan Policy of Title Insurance (T-2R). (Applies to Texas Short Form Residential Loan Policy of Title Insurance (T-2R) only.) Separate exceptions 1 through 8 of this Schedule B do not apply to the Texas Short Form Residential Loan Policy of Title Insurance (T-2R).
- 10. The following matters and all terms of the documents creating or offering evidence of the matters:
 - a. Rights of parties in possession. (Owner's Policy Only)
 - b. Reservation of right of occupy and use all roads, highways, lot and block property lines for the purpose of constructing operating, and maintaining canals, laterals, drains, and drainage ways, pipelines, poles, and lines of wire for telegraph and telephone, and pipe lines for the conveyance of water, oil, gas, heat, light, power, and for electric and steam railroad, and sewer purposes, as shown on plat recorded in Volume 1, Page 29, Map Records of Hidalgo County, Texas.
 - c. Easements, rights, rules and regulations in favor of Delta Lake Irrigation District.
 - d. Easements or claims of easements which are not a part of the public record.
 - e. Reservation as to one-half of one-eighth (1/2 of 1/8) non-participating royalty interest in all oil, gas, and other minerals, together with all rights relative thereto, express or implied, reserved to grantor in Deeds dated January 6, 1947, filed for record in the Office of the County Clerk of Hidalgo County, Texas in Volume 613, Page 301, dated December 31, 1941, recorded in Volume 490, Page 67, and dated December 31, 1956, recorded in Volume 973, Page 318, all in Deed Records Hidalgo County, Texas, and dated April 18, 1986, recorded in Volume 2299, Page 118 and Volume 2299, Page 122, Official Records of Hidalgo County, Texas, reference to which instrument is made for all intents and purposes. Title to said interest not checked subsequent to the date of the aforesaid instrument.
 - f. Any unrecorded leases or rental agreements, written or oral, together with the rights of any tenant thereunder or tenant at will.
 - g. Any claim or allegation that the land described in Schedule A of this policy, was conveyed in violation of V.A.T.C Local Government Code, Sections 212.004, et seq. or 232.001, or in violation of any county or municipal ordinance affecting subdivisions, or any loss of the use of the land by reason thereof.

SCHEDULE B

(Continued)

h. Any and all liens arising by reason of unpaid bills or claims for work performed or materials furnished in connection with improvements placed, or to be placed, upon the subject land. However, the Company does insure the Insured against loss, if any, sustained by the Insured under this policy if such liens have been filed with the County Clerk of Hidalgo County, Texas, prior to the date hereof.

Liability hereunder at the date hereof is limited to \$. Liability shall increase as contemplated improvements are made, so that any loss payable hereunder shall be limited to said sum plus the amount actually expended by the Insured as improvements at the time the loss occurs. Any expenditures made for improvements, subsequent to the date of this policy, will be deemed made as of the date of this policy. In no event shall the liability of the Company hereunder exceed the face amount of this policy.Nothing contained in this paragraph shall be construed as limiting any exception or any printed provision of this policy.

(OWNER POLICY ONLY)

EXCEPTION MAY BE DELETED IF PROPOSED TRANSACTION DOES NOT INCLUDE COST OF CONTEMPLATED IMPROVEMENTS, CONSTRUCTION OR REPAIRS).

i. Any and all liens arising by reason of unpaid bills or claims for work performed or materials furnished in connection with improvements placed, or to be placed, upon the subject land. However, the Company does insure the Insured against loss, if any, sustained by the Insured under this Policy if such liens have been filed with the County Clerk of Hidalgo County, Texas, prior to the date heretofrom;

Pending disbursement of the full proceeds of the loan secured by the lien instrument set forth under Schedule A hereof, this policy insures only to the extent of the amount actually disbursed, but increases as each disbursement is made in good faith and without knowledge of any defects in, or objections to, the title up to the face amount of the policy. Nothing contained in this paragraph shall be construed as limiting any exception under Schedule B, or any printed provision of this policy.

(LOAN POLICY ONLY)

EXCEPTION MAY BE DELETED IF PROPOSED TRANSACTION DOES NOT INCLUDE COST OF CONTEMPLATED IMPROVEMENTS, CONSTRUCTION OR REPAIRS AND LOAN PROCEEDS ARE FULLY DISBURSED).

j. Any encroachment, encumbrance, violation, variation, or adverse circumstance affecting the title that would be disclosed by an accurate and complete land survey of the land.
 (Note: Upon receipt of a survey acceptable to Company, this exception will be deleted. Company reserves the right to add additional exceptions per its examination of said survey.)

SCHEDULE C

Commitment No.: 0003199364

Your Policy will not cover loss, costs, attorney's fees, and expenses resulting from the following requirements that will appear as Exceptions in Schedule B of the Policy, unless you dispose of these matters to our satisfaction, before the date the Policy is issued:

- 1. Documents creating your title or interest must be approved by us and must be signed, notarized and filed for record.
- 2. Satisfactory evidence must be provided that:
 - a. no person occupying the land claims any interest in that land against the persons named in paragraph 3 of Schedule A,
 - b. all standby fees, taxes, assessments and charges against the property have been paid,
 - c. all improvements or repairs to the property are completed and accepted by the owner, and that all contractors, sub-contractors, laborers and suppliers have been fully paid, and that no mechanic's, laborer's or materialmen's liens have attached to the property,
 - d. there is legal right of access to and from the land,
 - e. (on a Loan Policy only) restrictions have not been and will not be violated that affect the validity and priority of the insured mortgage.
- 3. You must pay the seller or borrower the agreed amount for your property or interest.
- 4. Any defect, lien or other matter that may affect title to the land or interest insured, that arises or is filed after the effective date of this Commitment.
- 5. With respect to Sumner Family Limited Partnership, Ltd., a limited partnership, the Title Company will require:

a) A copy of the Limited Partnership Agreement, together with all amendments thereto, if any, to determine the authority of the party(ies) to act on behalf of the limited partnership.

b) Satisfactory evidence that the Certificate of Limited Partnership or the Statement of Foreign Qualifications of a Foreign Limited Partnership has been filed with the office of the Secretary of State to verify that the limited partnership has qualified as such and to identify all of the general partners.

- 6. Upon sale of subject property, you should secure executed letter from the Purchasers stating that they are aware of the Commissioners' Court Subdivision Regulations and of the City's Zoning Ordinances and Subdivision Regulations.
- 7. In accordance with Procedural Rule P-30 (Guaranty Assessment Recoupment Charge), a Policy Guaranty Fee of \$2.00 for each Owner's Policy and Loan Policy issued must be collected at time of closing and remitted by the Title Company on all transactions closed on or after May 1, 2019. The Policy Guaranty Fee will be disclosed on the Closing Disclosure and/or the Texas Disclosure Form (Form T-64) as appropriate.
- 8. (Upon delivery of an acceptable approved survey) An acceptable approved survey having been furnished, and upon payment of the applicable premium in the case of an Owner Policy, Item 2 of Schedule B will be amended to read in its entirety: Shortages in area.

SCHEDULE C

(Continued)

- 9. Title Company reserves the right to revise any proposed insuring provision herein or make additional requirements upon its review of any additional documentation or information, including but not limited to a qualified approved survey.
- Beginning January 1, 2004, all deeds, mortgages, and deeds of trust must include the following Notice on the front of the documents: NOTICE OF CONFIDENTIALITY RIGHTS: IF YOU ARE A NATURAL PERSON, YOU MAY REMOVE OR STRIKE ANY OF THE FOLLOWING INFORMATION FROM THIS INSTRUMENT BEFORE IT IS FILED FOR RECORD IN THE PUBLIC RECORDS: YOUR SOCIAL SECURITY NUMBER OR YOUR DRIVERS LICENSE NUMBER.
- 11. NOTICE TO BUYER: This property is being purchased by a contract referred to as a TREC contract. Pursuant to Section 6b of said contract, Seller is to deliver to Buyer this Commitment of Title Insurance, and, at Buyer's expense, copies of documents listed as exceptions in this Title Commitment. If Buyer wishes delivery of such documents, Buyer must supply the Title Company with a written request for such documents. Upon receipt of such written request, the Title Company will prepare and estimate of such cost, and upon payment of said cost, will deliver such documents.
- 12. The Earnest Money Contract you entered into to purchase the land, may provide that the standard title policy contains an exception as to discrepancies, conflicts, shortages in area or boundary lines, encroachments or protrusions, or overlapping improvements, and that Parties, at Parties expense, may have the exception amended to read, shortages in area, thereby giving you coverage for those matters. The Texas Title Insurance Information portion of the Commitment for Title Insurance advises that an Owner's Policy will insure against loss because of discrepancies or conflicts in boundary lines, encroachments or protrusions, or overlapping improvements if an additional premium for the coverage. Any Owner's Policy issued in connection with the closing of the proposed transaction will contain this coverage and an additional premium will be charged unless on or before the date of closing the Company is advised in writing that this coverage is rejected.
- 13. NOTICE TO LENDER: If lender requires verification of the length of time current owner has been vested in title, Title Company will supply lender with copies of said vesting Deed or Deeds at NO CHARGE. If a complete chain of Title is requested from the Title Company for any specific time period, the Title Company will charge a fee for said chain of title.

SCHEDULE D

Commitment No.: 0003199364

GF No.: 0003199364

Pursuant to the requirements of Rule P-21, Basic Manual of Rules, Rates and Forms for the writing of Title Insurance in the State of Texas, the following disclosures are made:

A-1. The following individuals are Directors and/or Officers of **SIERRA TITLE INSURANCE GUARANTY COMPANY, INC.**:

DIRECTORS John Robert King Elizabeth King John C. DeLoach Peter Murphy Jordan R. King William D. Moschel Neel Fulghum III OFFICERS John Robert King Elizabeth King John C. DeLoach Jordan King

President Vice President/Secretary Chief Underwriting Officer Treasurer

A-2. The following individuals and entities are shareholders owning or controlling, directly or indirectly, ten percent (10%) or more of the shares of **SIERRA TITLE INSURANCE GUARANTY COMPANY, INC.**

John R. and Elizabeth King; Sierra Title Company, Inc.; Sierra Title of Hidalgo County, Inc.; Sierra Title Company of Cameron, Willacy & Kenedy Counties, Inc.

A-3. Individuals, firms, partnerships, associations, corporations, trusts or other entities owning ten percent (10%) or more of those entities referred to in item no. A-2 herein above as of the last day of the year preceding the date hereinabove set forth are as follows:

John King; Elizabeth King; W. D. Moschel; James M. Moffitt.

- 2. As to Sierra Title of Hidalgo County, Inc. (Title Insurance Agent), the following disclosures are made:
- B-1. Shareholders, owners, partners or other persons having, owning or controlling 1% or more of Title Insurance Agent are as follows: James M. Moffitt, John Robert King, Elizabeth King, W. D. Moschel, Lynda Moore, Estate of Sadie Friedrichs.
- B-2. Shareholders, owners, partners, or other persons having, owning or controlling 10% or more of any entity that has, owns, or controls 1% or more of Title Insurance Agent are as follows:
- B-3. If Title Insurance Agent is a corporation, the following is a list of the members of the Board of Directors: James M. Moffitt, W. D. Moschel, John Robert King.
- B-4. If Title Insurance Agent is a corporation, the following is a list of its officers:

John Robert King	Chief Executive Officer	Marielsa Pulido	Vice President, Operations
Elizabeth Anné King	Chief Operations Officer,	Matthew T. Wilson	Vice President, Escrow
	Secretary, Treasurer	James M. Moffitt	Chairman of the Board
W.D. Moschel	Vice President		

3. You are entitled to receive advance disclosure of settlement charges in connection with the proposed transaction to which this commitment relates. Upon your request, such disclosure will be made to you. Additionally, the name of any person, firm or corporation receiving any sum from the settlement of this transaction will be disclosed on the closing or settlement statement.

SCHEDULE D

(Continued)

You are further advised that the estimated title premium* is:

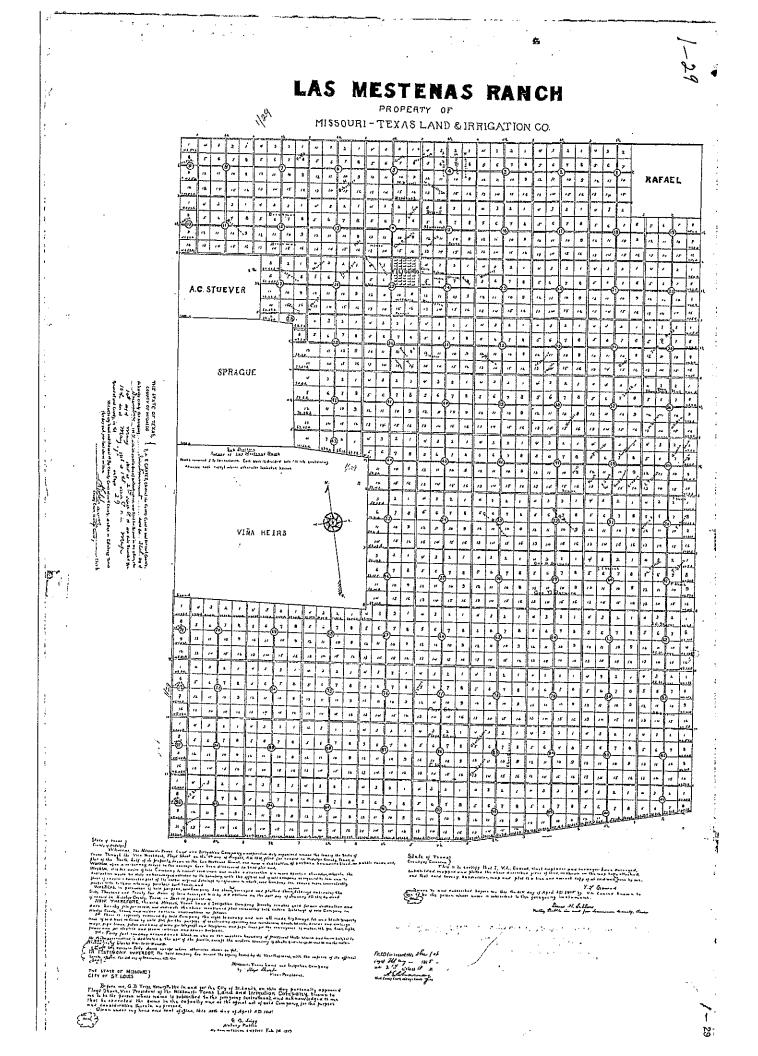
	Loan Policy	\$ 100.00
Total		\$ 100.00

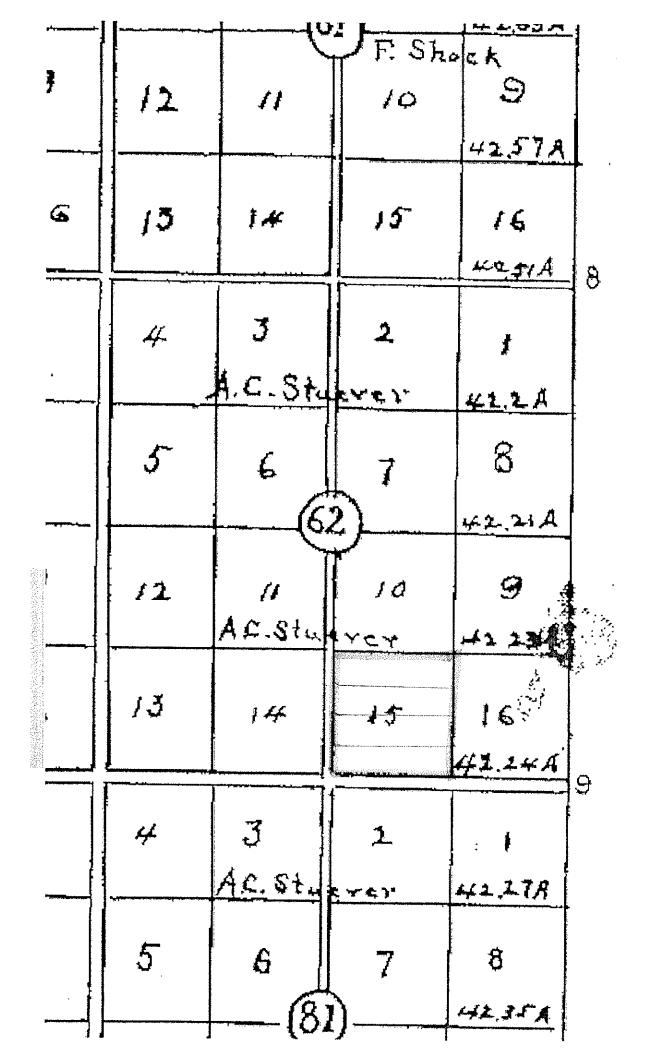
Of this total amount: 15% will be paid to the policy issuing Title Insurance Company; <u>85</u>% will be retained by the issuing Title Insurance Agent; and the remainder of the estimated premium will be paid to other parties as follows:

Amount	To Whom	For Services
%		Services Rendered

*The estimated premium is based upon information furnished to us as of the date of this Commitment for Title Insurance. Final determination of the amount of the premium will be made at closing in accordance with the Rules and Regulations adopted by the Commissioner of Insurance.

This commitment is invalid unless the insuring provisions and Schedules A, B, and C are attached.





# 7173	WARRANTY DEED		
BENTSEN DEVELOPMENT COM		BENTSEN BROTHERS INC.	
THE STATE OF TEXAS)			
COUNTY OF HIDALGO) KNOW	ALL MEN BY THESE PRESENTS:		

That Lloyd M. Bentsen and Elmer C. Bentsen, individually and Co-partners, as Bentsen Development Company of the County of Hidalgo, State of Texas, for and in consideration of the sum of ten and no/100 dollars and other valuable considerations, cash in hand paid by Bentsen Brothers Inc., a corporation, the receipt of which is hereby acknowledged, have granted, sold and conveyed, and by these presents do grant, sell and convey, unto the said BENTSEN BROTHERS.INC., a corporation, of the County of Hidalgo, State of Texas, all that certain Lot, tract or parcel of land, situated, lying and being in Hidalgo County, Texas, to-wit:

All of lot Number Fifteen (15), out of Section Sixty-two (62), of the Missouri-Texas Land and Irrigation Company's subdivision of Las Mestenas Grant in Hidalgo County, Texas, according to map or plat of said subdivision now appearing of record in the office of the County Clerk of Said Hidalgo County, Texas, containing forty (40) acres of land, more or less, including the parts thereof underlying roadways, canal rights-of-way and drainage ditches, easements for which have been heretofore reserved; SAVE AND EXCEPT any and all oil, gas, and other minerals underlying or that may be recovered or produced from said lands and premises, which is hereby especially reserved, together with the right of ingress and egress for the purpose of prospecting for and removing the same, except there is hereby conveyed to Grantee, their heirs and assigns, one-half of the customary one-eighth royalty interest, such interest to be non-participating as to lease money, bonuses, delay rentals, etc.

TO HAVE AND TO HOLD the above described premises, together with all and singular the rights and appurtenances thereto in anywise belonging unto the said Bentsen Brothers Inc., its successors and assigns forever and we do hereby bind ourselves, our heirs, executors and administrators, to Warrant and Forever defend, all and singular the said premises unto the said Bentsen Brothers, Inc., its successors and assigns, against every person whomsoever lawfully claiming, or to claim the same, our any part thereof.

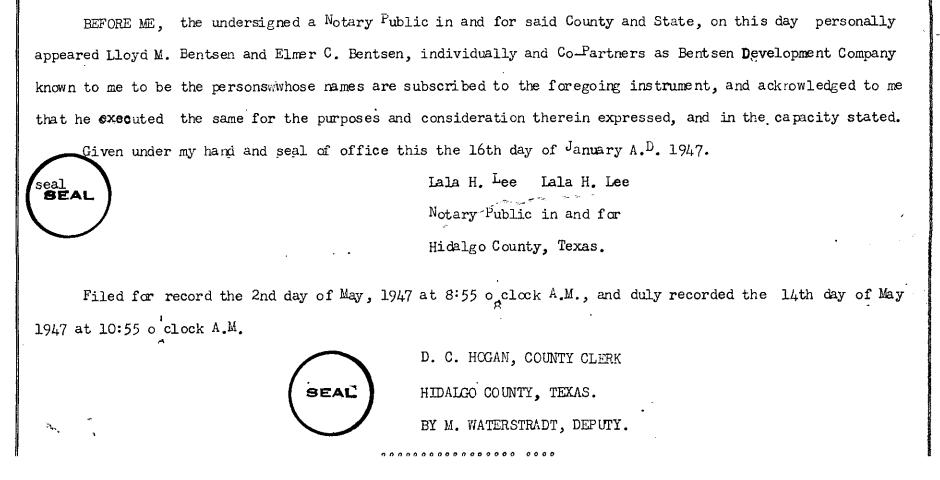
IN WITNESS WHEREOF the above named grantor has caused these presents to be executed this 16th day of January, 1947.

Lloyd M. Bentsen Elmer C. Bentsen Individually and Co-Partners as Bentsen Covelopment Development Company

SINGLE ACKNOWLEDGMENT

THE STATE OF TEXAS,)

COUNTY OF HIDALGO)



#11311

SPECIAL WARRANTY DEED

TO

FIRST TRUST JOINT STOCK LAND BANK OF CHICAGO'

NOAH O. FRY. (#2656-Forbes)

THE STATE OF TEXAS)

COUNTY OF HIDALGO) KNOW ALL MEN BY THESE PRESENTS:

THAT First Trust Joint Stock Land Bank of Chicago, a corporation, duly incorporated and existing under the laws of the United States of America, for and in consideration of the sum of TEN THOUSAND AND NO/100(\$10,000.00) - - - - DOLLARS to it in hand paid by Nosh O.Fry, as follows:

\$2500:00 - -Cash, receipt of which is hereby acknowledged and confessed, and the execution and delivery by the said Noah O. Fry and wife, Willie Belle Fry, to First Trust Joint Stock Land Bank of Chicago, of their one certain promissory note in the principal sum of \$7500.00 bearing interest from September 1st, 1942 at the rate of six (6) per cent per annum, both principal and interest on said note being due and payable on an emortization plan in nine (9) equal annual installments of \$1018.95 each, and one final installment of \$1020.23, all due and payable as follows:

\$1018.95 being due and payable on or before the first day of September, A.D.1943, and a like sum of \$1018.95 being due and payable on or before the first day of each succeeding September thereafter, to and including the first day of September, A.D.1951 and a final installment of \$1020.23, being due and payable on or before the first day of September, A.D.1952, said note containing the usual provisions as to attorney's fees, atc., and being further secured by a deed of trust of even date herewith, executed by Noah O. Fry and wife, Willie Belle Fry to C. B. Jennett, Trustee, has GRANTED, SOLD AND CONVEYED, and by these presents, does GRANT, SELL AND CONVEY unto the said Noah O. Fry of the County of Hidalgo, State of Texas, all that certain lot, tract or parcel of land lying and being situated in the county of Hidalgo, State of Texas, to-wit:

Being out of the Missouri-Texes Land & Irrigation Company's Subdivision of lands out of the Las Mestenas Grant, in Hidalgo County, Texes, according to the map or plat of such subdivision as the same appears of record in the office of the County Clerk of Hidalgo County, Texes, there being 300.68 acres of land, more or less, in the First Tract, hereinafter described, and there is a gross acreage out of Lot No.3 hereinafter described of 5.72 acres, with easement covering canel right-of-way of 1.61 acres, making net acreage out of Lot No.3 of 4.11 acres; there being 5.71 acres gross in the tract hereinafter described out of Lot No.6, easement for canel right-of-way covering 1.21 acres, making net acreage conveyed out of said Lot 6 of 4.50 acres, described as follows:

FIRST TRACT: All of wots Nos.1,2,7,8,9,10,15 and 16 in Block 62, except that part of said lots which has heretofore been conveyed to Willacy County Water Control & Improvement District No.1 by The Delta Davelopment Company by deed dated June 20,1930, and duly of record in the Deed Records of Hidelgo County, Texas, in Volume 325, Pages 535, et seq.

SECOND TRACT: A triangular shaped piece of land out of Lots Nos.3 and 6, Block 62 described as follows: A tract of land out of Lot 3, Block 62, Missouri-Texas 4and & Irrigation Company

\$

Subdivision, Southeast of Willacy County Water Control and Improvement District Number One, Canal A-21-A, described by mates and bounds as follows: BEGINNING at the poutheast corner of asid Lot 3; THENCE Westerly with the South boundary line of said Lot 3, a distance of 692.9 feet to a point in the center line of said Canal A-21-A; THENCE making an angle of 133 degrees 40 minutes to the right, Northeasterly with the center line of said cenal, a distance of 905 feet to a point; THENCE making an angle of 46 degrees 20 minutes to the right, Easterly 6 distance of 68 feet to a point in the East boundary line of said Lot 3; THENCE making an angle of 90 degrees 00 minutes to the right, southerly with the East boundary line of said Lot 3, a distance of 654.7 feet to the point of beginning.

A tract of land out of Lot 6, Block 62, Missouri-Texas Land & Irrigation Company Survey; Northeast of Willacy County Water Control and Improvement District Number One, Canal A-21-A, desoribed by metes and bounds as follows: BEGINNING at a point in the North line of said Lot 6, a distance of 692.9 feet Westerly from its Northeast corner, same being an angle point in the center line of said Canal A-21-A; THENCE Easterly with the North boundary line of said Lot 6, a distance of 692.9 feet to the Northeast corner of said Lot 6; THENCE making an angle to the right of 90 degrees 00 minutes, southerly with the East boundary line of said Lot 6, a distance of 670 feet to a point; THENCE making an Flack to the right of 90 degrees 00 minutes, Westerly, a distance of 50 feet to a point in the center line of said Canal A-21-A; THENCE making an angle to the right of 45 degrees 58 minutes, Northwesterly with the center line of said Canal A-21-A, a distance of 925.0 feet to the place of beginning.

The conveyance of the triangular strip of land hereinabove described out of Lots Nos.3 and 6 is made subject to the following exceptions:

Resement given by First-Trust Joint Stock Lend Bank of Chicago to Willacy County Water Control & Improvement District No.1 by instrument dated July 8,1938, and duly of record in the Deed Records of Hidalgo County, Texas, in Volume 448, Pages 481, et seq.

There is expressly reserved from this conveyance one-half of the one-eighth royalty in all cil,gas, sulphur and other minerals in and under the above described land, which said $\sqrt{}$ undivided one-sixteenth of the minerals is to be what is commonly known as a non-participating interest. The grantee herein, his heirs and assigns, shall have the right to lease the above described land for prospecting for oil,gas, sulphur and other minerals, without the joinder of the owner or holder of the undivided one-sixteenth interest herein retained, and the owner of the above described land shall have the right to receive and retain all bonuses which may be received for leases, as well as all delay rentals which may accrue under any leases; but the owner of the undivided one-half of the one-eighth royalty herein retained shall be entitled to receive one-half of one-eighth of all oil,gas, sulphur and other minerals which may be produced and saved from the above described land.

\$11.00 U.S.Rev.Stamps. Attached and Cancelled. Jan.14,1942. O.D.KIRKLAND, County Clerk.

THIS conveyance is further made subject to (a) any and all sales of oil, gas and other minerals heretofore shown of record; (b) all rights of way and easements, if any, for public roads or other purposes, now existing on, over or under said land.

TO HAVE AND TO HOL! the above described property, together with all and singular the rights and appurtemances thereunto in anywise belonging who the seid Mosh O. Fry, his heirs and assigns forever, and the said Corporation does hereby bind itself, its successors and essigns, to warrant and forever defend all and singular, the said premises unto the said Nosh O. Fry his heirs and assigns against every person whomsoever lawfully claiming, or to claim the same, or any part thereof, by, through or under it, but none other.

TAXES for the year 1942 and all prior years are to be paid by Orantor; taxes for 1943 are sseumed and to be paid by Grantes. THE above described property is now under a rental contract with Sam Bingham and/or Ray Bagel which expires September 1st, 1942, and ell rents and revenues under said contract for the year 1942, are to be received by Grantor. IT IS EXPRESSLY STIPULATED AND AGREED that a vendor's lien is retained against the above described property, premises and improvements to secure the full and final payment of the above described note for the unpaid purchase price of said property, when and whereupon this deed shall become absolute. ere and the second IN WITNESS WHEREOF, the First Trust Joint Stock Land Bank of Chicago, has caused these presents to be signed by its duly authorized officers, and to be sealed with the seal of the Corporation at Chicago, Illinois, this the 31st day of December A.D.1941. BEAL. FIRST TRUST JOINT STOCK LAND BANK OF CHICAGO. mn (SEAL) \Im BY: C. W. Weldon, ATTEST: L. J. Berry Vice-President. Asst. Secretary. STATE OF ILLINOIS) COUNTY OF COOK 1 BEFORE ME, the undersigned authority, a Notary Public in and for said Cook County, Illinois, on this day personally appeared C. W. Weldon, Vice-President of the First Trust Joint Stock Land Bank of Chicago, known to me to be the person and the officer whose name is subscribed to the foregoing instrument, and acknowledged to me that the same was the act and deed of the First Trust Joint Stock Land Benk of Chicago, a corporation, and that he executed the same as the act of such corporation for the purposes and consideration therein expressed, and in the capacity therein stated. GIVEN UNDER MY HAND AND SEAL OF OFFICE this the 31st day of December, A. D. 1941. Dorothy Berg SEAL Notary Public, in and for Cook County, Illinois (SEAL) DOROTHY BERG My commission Expires March 10th, 1945. FILED for record this the 14th day of January, A.D. 1942 at 3:54 o'clock P.M. and duly RECORDED this the 26th day of January, A.D. 1942 at 3:40 o'clock P.M. O. D. KIRKLAND, COUNTY CLERK HIDALGO COUNTY, TEXAS. BY: G. A. WEBER, DEPUTY.

	and any series for the second s	2192	1-	Texas Standard For
		527	6	2.
he State		Know all M	en hy These	Presents:
		JR., not joined s not consittute		
f the County of H	idalgo,	State of Texas,	for a	nd in consideratio
f the sum of	TEN A	ND NO/100 (\$10.00)	
o me in hand pai	id by ELSIE J.	consideration, FOSTER, a widow, by acknowledged a	nd confessed	DOLLAR
nave Granted, Sold an				
	d Conveyed, and by	these presents do Grant,	Sell and Convey, a	into the said
•		these presents do Grant, FOSTER, a widow,	. •	into the said
ot, tract or p cribed as foll Lot Fourteen feet thereof McAllen, Hid of the South of Lot Three Hidalgo Cana Hidalgo Coun ed in Volume SAVE AND EXC erved unto Gra SUBJECT to e	ELSIE J. Hidalgo, arcel of land ows, to wit: (14), in Blo (14), in Blo (13), in Blo (14), in Blo (13), in Blo (13), in Blo (14), in Blo (13), in Blo (14), in Blo (13), in Blo (14), in Blo		exas, lgo County, <u>PT</u> the East ition to the Subdivision redths (S. 1 4) of Sectic Porciones 6 Palms Subdiv ords of Hida erals which ing restrict	all that certai Texas, and d Five (E. 5) City of being out 7.45) acres on Ten (10), 4, 65 and 66 ision record lgo County,T are hereby r
lot, tract or p scribed as foll Lot Fourteen feet thereof McAllen, Hid of the South of Lot Three Hidalgo Cana Hidalgo Cana Hidalgo Coun ed in Volume SAVE AND EXC served unto Gra SUBJECT to e SUBJECT to e ninerals;	ELSIE J. Hidalgo, arcel of land ows, to wit: (14), in Blo , of Palms Su algo County, Seventeen an (3), Northwe 1 Company's S ty, Texas, as 13, at page EPT all oil, ntor, his hei xisting easem	FOSTER, a widow, State of T I situated in Hida ock Four (4), EXCE Ibdivision, an add Texas; said Palms ad Forty-five Hund est Quarter (NW-1/ Subdivision out of per map of said 16 of the Map Rec gas and other min rs and assigns; ments and to build	exas, lgo County, <u>PT</u> the East ition to the Subdivision redths (S. 1 4) of Sectic Porciones 6 Palms Subdiv ords of Hida erals which ing restrict d for oil, g	all that certain Texas, and d Five (E. 5) City of being out 7.45) acres on Ten (10), 4, 65 and 66 tision record lgo County, are hereby re- tions of record as and other
lot, tract or p scribed as foll Lot Fourteen feet thereof McAllen, Hid of the South of Lot Three Hidalgo Cana Hidalgo Coun ed in Volume SAVE AND EXC served unto Gra SUBJECT to e SUBJECT to e minerals; TO HAVE ANI	ELSIE J. Hidalgo, arcel of land ows, to wit: (14), in Blo , of Palms Su algo County, Seventeen an (3), Northwe 1 Company's S ty, Texas, as 13, at page EPT all oil, ntor, his hei xisting easem xisting lease	FOSTER, a widow, State of T I situated in Hida ock Four (4), <u>EXCE</u> Ibdivision, an add Texas; said Palms ad Forty-five Hund st Quarter (NW-1/ Subdivision out of per map of said 16 of the Map Rec gas and other min rs and assigns; nents and to build thereon of recor	exas, lgo County, <u>PT</u> the East ition to the Subdivision redths (S. 1 4) of Sectic Porciones 6 Palms Subdiv ords of Hida erals which ing restrict d for oil, g	all that certain Texas, and de Five (E. 5) City of being out 7.45) acres on Ten (10), 4, 65 and 66 tision record lgo County, Te are hereby re ions of record as and other
ot, tract or p cribed as foll Lot Fourteen feet thereof McAllen, Hid of the South of Lot Three Hidalgo Cana Hidalgo Cana Hidalgo Coun ed in Volume SAVE AND EXC served unto Gra SUBJECT to e SUBJECT to e ninerals; TO HAVE ANI	ELSIE J. Hidalgo, arcel of land ows, to wit: (14), in Blo , of Palms Su algo County, Seventeen an (3), Northwe 1 Company's S ty, Texas, as 13, at page EPT all oil, ntor, his hei xisting easem xisting lease D TO HOLD the above erete in anywise be ELSIE J. H	FOSTER, a widow, State of T I situated in Hida ock Four (4), <u>EXCE</u> I bdivision, an add Texas; said Palms ad Forty-five Hund st Quarter (NW-1/ Subdivision out of per map of said 16 of the Map Rec gas and other min rs and assigns; ments and to build thereon of recor ove described premises, tog longing unto the said FOSTER, her	exas, lgo County, <u>PT</u> the East ition to the Subdivision redths (S. 1 4) of Sectic Porciones 6 Palms Subdiv ords of Hida erals which ing restrict d for oil, g	all that certain Texas, and de Five (E. 5) City of being out 7.45) acres on Ten (10), 4, 65 and 66 tision record lgo County, Te are hereby re ions of record as and other
ot, tract or p cribed as foll Lot Fourteen feet thereof McAllen, Hid of the South of Lot Three Hidalgo Cana Hidalgo Cana Hidalgo Coun ed in Volume SAVE AND EXC erved unto Gra SUBJECT to e SUBJECT to e suBJECT to e ninerals; TO HAVE ANI	ELSIE J. Hidalgo, arcel of land ows, to wit: (14), in Blo , of Palms Su algo County, Seventeen an (3), Northwe 1 Company's S ty, Texas, as 13, at page EPT all oil, ntor, his hei xisting easem xisting lease DTO HOLD the above ELSIE J. He ver and I do I	FOSTER, a widow, State of T I situated in Hida ock Four (4), EXCE Ibdivision, an add Texas; said Palms ad Forty-five Hund st Quarter (NW-1/ bubdivision out of per map of said 16 of the Map Rec gas and other min rs and assigns; nents and to build thereon of recor	exas, lgo County, <u>PT</u> the East ition to the Subdivision redths (S. 1 4) of Sectic Porciones 6 Palms Subdiv ords of Hida erals which ing restrict d for oil, g	all that certain Texas, and de Five (E. 5) City of being out 7.45) acres on Ten (10), 4, 65 and 66 tision record lgo County,Te are hereby re ions of record as and other

.

heirs and assigns, against every person whomsoever lawfully claiming, or to claim the same, or any part thereof.


1960.

В.

Thornton,

my hand at McAllen, Texas WITNESS

18thday of February, this Witness at request of Grantor:






SINGLE ACKNOWLEDGEMENT

THE STATE OF TEXAS,	BEFORE ME. the undersigned, a Notary Public,
	, in and for said County, Texas, on this day personally appeared
W. B. THORNTON, JR.	-
known to me to be the person whose name is	subscribed to the foregoing instrument, and acknowledged to
me that the executed the same for the purposes an GIVEN UNDER MY HAND AND SEAL OF OFF	
IOINT &	CKNOWLEDGEMENT
Filed for Record on the 10 day of 22(arch A. D. 1960, at 11 o'clock C.M.
Duly Recorded this the day of Ma	A. D. 19 GO at 2 o'clock M.
Instrument No. 5276	GEO. L. ANDERSON, County Clerk
	Hidalgo County, Texas
	By and Deputy

STC-GF#42294 TGC:sf

> Prepared by the State Bar of Texas for use by lawyers only. Reviewed 1-1-76. Revised to include grantee's address (art. 6626, RCS) 1-1-82.



of the County of	Hidalgo	and State	of Texa:	5 for and in
consideration of the sum of	Ten and No/100	(\$10.00)		<i></i>
				DOLLARS
and other valuable consideration	ation to the undersigne	ed paid by the grantee	herein named	, the receipt of which
is hereby acknowledged,				

have GRANTED, SOLD AND CONVEYED, and by these presents do GRANT, SELL AND CONVEY unto CARL C. CONLEY

of the County of Hidalgo and State of Texas , all of Hidalyo the following described real property in County, Texas, to-wit: All of Lot 15, Block 62, Missouri-Texas Land and Irrigation Company

Subdivision, Hidalgo County, Texas, according to Map thereof recorded in Volume 1, Page 29 of the Map Records, Hidalgo County, Texas.

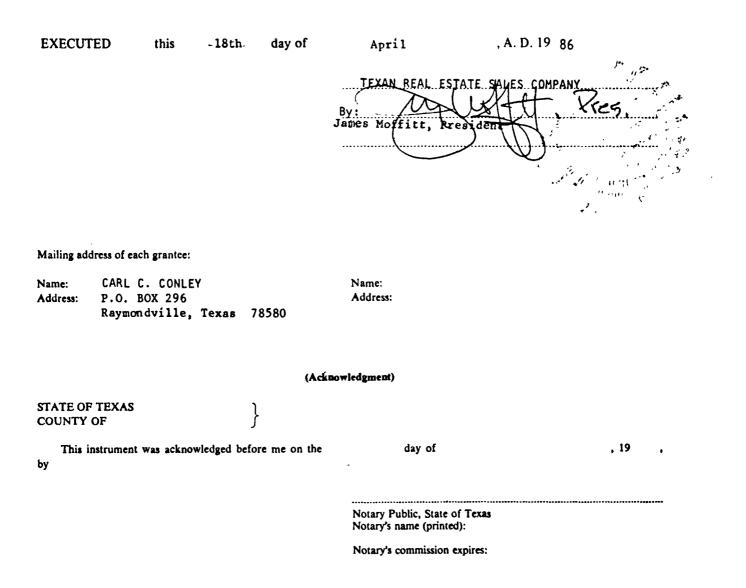
Official Record 2299 Page 118

THIS CONVEYANCE IS MADE SUBJECT TO THE FOLLOWING:

- 1. All oil, gas, and other minerals reserved in Deeds recorded in Volume 613, Page 301, Volume 490, Page 67 and Volume 973, Page 218, Deed Records, (as to the NiO acres) 2.
- Save and except all oil, gas and other minerals.
- 1/2 of 1/8 non-participating royalty reserved in Deed recorded in Volum 490, Page 67, Deed Records. (as to all of Lot 15)
 Easement for road along the South and West sides of said Lot, per Plat,
 Rihgt of Way Easement dated 9-5-69 from Carl C. Conley to North Alamo Water Supply Corporation, recorded in Volume 1260, Page 498, Deed Records.
 Easements, rights, rules and regulations in favor of Delta Lake Irrigation District

- Easements, rights, rules and regulations in favor of Delta Lake Irrigation District and all visible easements.

VOL 2299 1120



	(Ackno	WOL 22	299 (# 121
STATE OF TEXAS COUNTY OF	}		
This instrument was acknowle by	dged before me on the	day of	, 19 ,
		Notary Public, State of Texas Notary's name (printed):	
		Notary's commission expires:	
	(Ackno	owledgment)	
STATE OF TEXAS COUNTY OF	}		
This instrument was acknowle by	dged before me on the	day of	, 19 ,
		Notary Public, State of Texas Notary's name (printed):	
		Notary's commission expires:	
	(Corporate	Acknowledgment)	
STATE OF TEXAS COUNTY OF HIDALGO	}	The act	
This instrument was acknowle by James Moffitt, Pres of TEXAN REAL ESTATE SA a Texas corpora	ident	9th day of -April	······································
			Therein
		Notary Public, State of Texas Notary's name (printed): Tom AS A	5. ALANIZ
Charge: Stewart Title		Notary's commission expires: 2 - 4	-90
AFTER RECORDING RETURN Mr. Carl C. Conley	TO:	PREPARED IN THE LAW OFFICE (OF:
C/O Raymondville Title 565 W. Hidalgo Avnue Raymondville, Texas 78		KING & PUENTE 3409 N. 10th, Suite 100 McAllen, Texas 78501	
9			
157726	O COUNTY, TEXAS		
16,	LING HUDON		
	СО 01 ЦК 9 КЛ		
	- n()	1. 78	

Official Record 2299 Page 121

(w)nw.

Prepared by the State Bar of Texas for use by lawyers only. Reviewed 1-1-76. Revised to include grantee's address (art. 6626, RCS) 1-1-82.

VOL 2299 FACT 122 WARRA	15772 NTY Ng form)	-		
THE STATE OF TEXAS COUNTY OF HIDALGO	<pre> KNOW</pre>	ALL MEN BY	THESE PRESENT	۲ S :
That I, CARL C. CONLEY, a single man				
of the County of Willacy		and State of	Texas	for and in

and other valuable consideration to the understand noid by the surface of burgers and the surface of the surfac

consideration of the sum of TEN AND NO/100 (\$10.00)------

and other valuable consideration to the undersigned paid by the grantee s herein named, the receipt of which is hereby acknowledged,

have GRANTED, SOLD AND CONVEYED, and by these presents do GRANT, SELL AND CONVEY unto

LAVERNE SUMNER and wife, THELMA M. SUMNER, whose address is Route 2, Box 12, Rush Springs, OKLAHOMA, 73082 of the County of Grady and State of Oklahoma , all of

Willacv

County, Texas, to-wit:

All of Lot Fifteen (15), Block Sixty-Two (62), MISSOURI-TEXAS LAND AND IRRIGATION COMPANY SUBDIVISION, Hidalgo County, Texas, according to the Map thereof, recorded in Volume 1, Page 29, of the Map Records, Hidalgo County, Texas.

SUBJECT TO:

the following described real property in

- All oil, gas, and other minerals reserved in Deed recorded in Volume 613, Page 301, Volume 490, Page 67 and Volume 973, Page 218, Deed Records, Hidalgo County, Texas. (as to the North 10 acres)
- Save and except all oil, gas, and other minerals (over)

Official Record 2299 Page 122

- One-Half of One-eighth (1/2 of 1/8) Non-Participating Royalty reserved in Deed recorded in Volume 490, Page 67, Deed Records, Hidalgo County, Texas. (as to all of Lot 15)
- 4. Easement for road along the South and West sides of said Lot as shown per plat recorded in Volume 1, Page 29, of the Map Records of Hidalgo County, Texas.
- 5. Right-of-way easement dated September 5, 1969, from Carl C. Conley to North Alamo Water Supply Corporation, recorded in Volume 1260, Page 498, Deed Records, Hidalgo County, Texas.
- 6. Easements, rights, rules, and regulations in favor of Delta Lake Irrigation District.
- 7. All visible easements.
- 8. Taxes for the year 1986 and subsequent years, which Grantees agree to pay.

VOL 2299 124

TO HAVE AND TO HOLD the above described premises, together with all and singular the rights and appurtenances thereto in anywise belonging, unto the said grantee s , their heirs and assigns forever; and I do'hereby bind myself, my heirs, executors and administrators to WARRANT AND FOREVER DEFEND all and singular the said premises unto the said grantee s , their heirs and assigns, against every person whomsoever lawfully claiming or to claim the same or any part thereof.

EXECUTED	this	18th	day of	April (Carl	C. Conley)	, A. D. 1986.	
Address: Rt. 2,	E SUMNER	3082		Name: Address:	THELMA SUM Rt. 2, Box Rush Sprin	12	
			(Ackpo	wledgment)			
STATE OF TEXAS COUNTY OF WII This instrument by CARL C.		edged befor	e me on the	Notary Pub Notary's nam	Inc, State of Texa	pril Yan Cha ORMA JEAN CHAVE 4/19/87	, 19 86 , US z

Official Record 2299 Page 124

	(Ackno	owledgment)	
STATE OF TEXAS COUNTY OF	}`	vol 2299	** 125
This instrument was ackn by	owledged before me on the	day of	, 19
		Notary Public, State of Texas Notary's name (printed):	
		Notary's commission expires:	
	(Ackb	owledgment)	
STATE OF TEXAS COUNTY OF	}		
This instrument was ackr by	nowledged before me on the	day of	, 19 ,
		Notary Public, State of Texas Notary's name (printed):	
		Notary's commission expires:	
	(Corporate	Acknowledgment)	
STATE OF TEXAS COUNTY OF	}		
This instrument was ack by of	nowledged before me on the	day of	, 19
	prporation, on behalf of said co	rporation.	
		Notary Public, State of Texas Notary's name (printed):	
		Notary's commission expires:	
AFTER RECORDING RETU	URN TO:	PREPARED IN THE LAW OFFICE OF:	
MR. LAVERNE SUMNER Rt. 2, Box 12 Rush Springs, OK 7	3082	CARL C. CONLEY 565 West Hidalgo Raymondville, TX 78580	

157727

FILEP FOR PCORP Saconary Clerk County Clerk County Clerk Saconary, Texas

Official Record 2299 Page 125

-